Phase I Environmental Site Assessment 13860 El Camino Real San Diego, San Diego County, California APN 304-650-37-00

Prepared for:

PMB

3394 Carmel Mountain Road, Suite 200 San Diego, California 92121 *Contact: Nolan Weinberg*

Prepared by:

DUDEK Corporate Office: 605 Third Street Encinitas, California 92024

Glenna McMahon, PE Environmental Engineer

Xiomara Rosenblatt, GIT Geologist

JANUARY 2021

Printed on 30% post-consumer recycled material.

Table of Contents

SECTION

PAGE NO.

ACRON	YMS		III			
1	EXECUTIVE SUMMARY1					
2	INTRODUCTION					
_	2.1	Assessment Procedure and Scope of Investigation				
	2.2	Qualifications of Environmental Professionals				
3	SITE LO	DCATION	7			
4	ENVIRO	NMENTAL SETTING	9			
5		1EWS				
Ŭ	5.1					
	5.2	User-Provided Information				
	5.3	Local Agency Interviews				
		5.3.1 San Diego County				
		5.3.2 Department of Agriculture, Weights, and Measures				
		5.3.3 San Diego Regional Water Quality Control Board				
		5.3.4 San Diego Department of Toxic Substance Control				
		5.3.5 California Environmental Protection Agency				
		5.3.6 California Department of Pesticide Regulation	14			
		5.3.7 National Pipeline Mapping System	14			
		5.3.8 Solid Waste Information System	14			
6	SITE RE	ECONNAISSANCE	15			
7	HISTOR	RICAL AERIAL PHOTOGRAPHS	21			
8	HISTOR	RICAL TOPOGRAPHIC MAPS	25			
9	SITE HIS	STORY	27			
	9.1	Fire Insurance Maps	27			
	9.2	City Directory	27			
	9.3	Previous Investigations	27			
	9.4	Title Information/Environmental Liens	27			
10	PUBLICA	AGENCY RECORDS SEARCH REVIEW	29			
	10.1	Subject Property				
	10.2	Adjacent/Nearby Properties				
	10.3	Environmental Data Resources Proprietary Historical Databases				
	10.4	Unmapped/Orphan Sites				

11	VAPOR ENCROACHMENT SCREENING	33
12	POTENTIAL HAZARDS AND ENVIRONMENTAL CONCERNS	35
13	FINDINGS AND CONCLUSIONS	37
14	LIMITATIONS	39
15	REFERENCES	41

APPENDICES

- A Qualifications of Environmental Professionals
- B Regulatory Database Search Report
- C Site Representative Interview
- D Regulatory Agency Records
- E Site Photographs
- F Historical Aerial Photographs
- G Historical Topographic Map Report
- H Certified Sanborn Map Report
- I City Directory
- J Environmental Lien and Activity Use Limitation Report
- K Vapor Encroachment Screen Report

FIGURES

1	Project Location	3
2	Subject Property	19

TABLES

1	Summary of Aerial Photograph Review	21
	Summary of Topographic Map Review	
3	Summary of Regulatory Databases Searched	29

Acronyms

Acronym	Definition	
APN	Assessor's Parcel Number	
ASTM	American Society for Testing and Materials	
CERCLA	Comprehensive Environmental Response, Compensation, and Liability Act	
DTSC	San Diego Department of Toxic Substance Control	
EDR	Environmental Data Resources	
ESA	Environmental Site Assessment	
REC	recognized environmental condition	
UST	underground storage tank	

1 Executive Summary

A Phase I Environmental Site Assessment (ESA) was conducted for the property located at 13860 El Camino Real, San Diego, California (subject property). The subject property consists of approximately 3.97 acres of land situated on Assessor's Parcel Number 304-650-37-00 (Figure 1, Project Location). The subject property is primarily undeveloped and currently occupied by a former rail car, a mobile home, and three shipping containers. The former rail car is located on the eastern border of the subject property, the mobile home is just north of the rail car, and the shipping containers are north of the mobile home on the eastern border.

The findings of this investigation are based on a review of historical source information, a search of regulatory agency databases, review of available local agency records, interviews, and a site reconnaissance.

Information gathered for this report indicated the following:

- The subject property appears undeveloped from at least 1928 to 1943; the exact date of original site development is unknown. One small building was present on the subject property in 1943, in the southeastern corner; it was removed in 2009. An additional building was observed in the northeastern corner from 1979 to 1985. The current building was brought to the subject property by 2012. Based on an aerial review on Google Earth (Google Earth 2020), the mobile home that is currently on the subject property was brought there in 2018. The ages of these structures currently on the subject property are unknown. If hazardous building materials (e.g., asbestos containing materials, lead based paint) are present in either structure, they would need to be disposed of in accordance with applicable state and local requirements.
- The subject property was used as a residence from approximately 1943 to 2009. A horse park was present on most of the subject property in 2008.
- The subject property was used for agriculture from at least 1949 until approximately 1953 and from 2014 to 2016. Organochlorine pesticides may have been used during the earlier period of agriculture use; however, given the limited time the agriculture was present, that it has been approximately 70 years since then, and that the subject property has been graded, it is unlikely that residual organochlorine pesticides, if present, would be above regulatory screening levels. Adjoining properties have consisted of undeveloped land, agricultural land, residential housing, and roadways. Surrounding properties have also included light commercial use.
- Based on the documents reviewed, site inspection, and visual observation of neighboring properties from the subject property and public right-of-way, it is unlikely that adjacent or nearby properties have impacted the environmental conditions at the subject property.

Dudek performed this Phase I ESA of the subject property in conformance with the scope and limitations of American Society for Testing and Materials Practice E1527-13. This report summarizes the research and findings of the Phase I ESA. This assessment revealed no evidence of recognized environmental conditions (RECs) in connection with the subject property. This assessment revealed no evidence of historical RECs or controlled RECs in connection with the subject property. Dudek did not identify any vapor encroachment conditions in connection with the subject property.

Dudek identified the following items of potential concern:

• The wetland on the eastern portion of the subject property is registered with the U.S. Fish and Wildlife Service National Wetland Inventory. Appropriate permits would need to be obtained prior to any development of the subject property.



SOURCE: ESRI

FIGURE 1 **Project Location** 13860 El Camino Real Phase I ESA

2 Introduction

This Phase I Environmental Site Assessment (ESA) was performed in accordance with the guidelines stipulated in the American Society for Testing and Materials (ASTM) Standard E1527-13, Standard Practice for Environmental Site Assessments: Phase I Environmental Site Assessment Process. This Phase I ESA was conducted as part of environmental due diligence for the property located at 13860 El Camino Real, San Diego, California (subject property).

2.1 Assessment Procedure and Scope of Investigation

Phase I ESAs assist in identifying past and present land use, including identification of possible releases or disposal of manufacturing or other wastes, if such information is contained within regulatory reports or files and/or is currently visible on site. The assessment reviews local, county, state, and U.S. Environmental Protection Agency lists of known or potentially hazardous waste sites, landfills, and sites currently under investigation for environmental violations that may be of concern to a site.

The scope of this environmental investigation consists of (1) a reconnaissance of the subject property; (2) a search of regulatory agency records; (3) review of available historical aerial photographs, topographic maps, Sanborn fire insurance maps, city directory listings, and building department records; (4) an environmental lien search; (5) interview of the property owner and/or representative; and (6) preparation of this Phase I ESA report detailing the findings of the investigation.

These activities were conducted to identify recognized environmental conditions (RECs). The term "recognized environmental condition" (or RECs) means the presence or likely presence of any hazardous substances or petroleum products on the subject property under conditions that indicate an existing release, a past release, or a material threat of a future release to the environment (e.g., soil, soil vapor, groundwater, or surface water). The term is not intended to include de minimis conditions. De minimis conditions are conditions that generally do not present a material risk of harm to public health or the environment and would not be the subject of an enforcement action if brought to the attention of governmental agencies.

The term "controlled recognized environmental condition" (controlled REC) is an environmental condition that would have been considered a REC in the past, but which has been remediated and received risk-based closure by a regulatory agency (i.e., no further action letter) where residual contamination remains in place. Furthermore, "controlled REC" is used if the property is subject to a control or use restriction (i.e., property use restrictions, activity and use limitations, institutional controls, or engineering controls) due to residual on-site contamination.

The term "historical recognized environmental condition" (historical REC) is an environmental condition that would have been considered a REC in the past, but which has been remediated and received unrestricted residential use closure by the regulatory agency. Therefore, no controls or use restrictions have been applied to the property.

2.2 Qualifications of Environmental Professionals

This Phase I ESA was prepared by Glenna McMahon, environmental engineer, and Xiomara Rosenblatt, geologist. Qualifications for Ms. McMahon and Ms. Rosenblatt are presented in Appendix A.

I, Glenna McMahon, declare that, to the best of my professional knowledge and belief, I meet the definition of environmental professional as defined in Section 312.10 of 40 Code of Federal Regulations Part 312. I have the specific qualifications based on education, training, and experience to assess a property of the nature, history, and setting of the subject property. I have developed and performed all appropriate inquiries in conformance with the standards and practices set forth in 40 Code of Federal Regulations Part 312.

3 Site Location

The subject property consists of 3.94 acres of land located at 13860 El Camino Real in San Diego, California. The subject property (Assessor's Parcel Number [APN] 304-650-37-00) is located on the east side of El Camino Real in San Diego County, California, directly east of the Harvest Evangelical Church, 0.24 miles southwest of Gonzales Canyon, 0.84 miles south of the San Dieguito River, and 0.29 miles west of Rancho El Camino Equestrian (Figure 1, Project Location). The subject property is part of unincorporated San Diego County. The subject property is currently undeveloped; several structures/containers are located on the eastern boarder of the parcel. At the time of this Phase I ESA both the building and the mobile home were unoccupied.

4 Environmental Setting

The subject property is located within the California Batholith on the south side of the San Dieguito River Valley and the west end of Gonzales Canyon. This area is primarily composed of Cenozoic-era Pleistocene Paralic deposits.

General topographic information for the subject property and the surrounding area was obtained from a review of the Del Mar 7.5×7.5 -minute U.S. Geological Survey topographic map (USGS, 2020), from the Environmental Data Resources (EDR) report (Appendix B), and from a site visit. The topography of the subject property is characterized by an overall north slope, toward the San Dieguito River. The elevation of the subject property ranges from 34 feet above mean sea level to 43 feet above mean sea level.

No subsurface geologic investigations were performed as part of this Phase I ESA. According to the U.S. Department of Agriculture Natural Cooperative Soil Survey, the subject property is underlain by Las Flores fine sandy loam. These soils are generally described as poorly drained, clayey soils with low infiltration rates.

Based on sources searched by EDR, 52 water wells were mapped within 1 mile of the subject property. Of the 52 wells, 9 are located within 0.25 miles of the subject property. The 9 wells are divided into three clusters, wells A1 and A2, B3–B7, and C7–C9. Well clusters B and C are downslope to the north and Well cluster A is to the west of the subject property. Well clusters A and B are managed by the Department of Water Resources and Well cluster C is managed by the U.S. Geological Survey. The reported well depth for one of the wells is 36.6 feet below ground surface; the depth to water is reported as 0.80 feet below ground surface. The most recent measurement was in 1983. There are no details for the other wells.

During the site reconnaissance, one water well was observed in the southeast corner of the subject property; it supplies water to the residences on the subject property.

Based on the Federal Emergency Management Agency Flood Zone Map, the subject property lies within an area depicted as Flood Zone X, Area of Minimal Flood Hazard (FEMA 2020).

The California Geologic Energy Management Division online database was reviewed for wells on or near the subject property (CalGEM 2020). According to this database, which shows known oil and gas wells in the state, no oil, gas, or geothermal wells are/were located on, or within 1 mile of, the subject property.

5.1 Site Representative Interview

Mr. Harry Krikorian, representative of the owner of the subject property, St. John Garabed Church, responded to a property background questionnaire provided by Dudek (Appendix C). Mr. Krikorian stated that the church has owned the subject property since 2017 and it has been unused during that time; he noted that a construction trailer is on the subject property. He responded that there were no prior industrial uses of the subject property and that he does not know if past uses included dumping, burying, or burning hazardous wastes/materials. Mr. Krikorian stated that hazardous substances have not been stored on the subject property in quantities greater than 5 gallons and there have been no spills of hazardous substances during the time the church has owned the subject property. Mr. Krikorian stated that subject property is served by a private well and a water tank is present; the water tank was installed in approximately 2014. He does not know if a septic tank is located on the subject property. Mr. Krikorian stated that pesticides have not been applied on the subject property. Mr. Krikorian stated that he is not aware of any environmental lawsuits, environmental liens, or land use limitations related to environmental issues.

5.2 User-Provided Information

In accordance with ASTM Standard E 1527-13, to qualify for one of the Landowner Liability Protections offered by the Small Business Liability Relief and Brownfields Revitalization Act of 2001, the user must provide the following information (if available) to the environmental professional. Dudek sent the following questions to Nolan Weinberg of PMB, and received the following responses on January 12, 2020:

1. **Question:** Are you aware of any environmental cleanup liens against the property that are filed or recorded under federal, tribal, state, or local law?

Response: No.

2. **Question**: Are you aware of any activity and land use limitations, such as engineering controls, land use restrictions, or institutional controls that are in place at the site and/or have been filed or recorded in a registry under federal, tribal, state, or local law?

Response: No.

3. **Question**: As the user of this ESA, do you have any specialized knowledge or experience related to the property or nearby properties? For example, are you involved in the same line of business as the current or former occupants of the property or an adjoining property so that you would have specialized knowledge of the chemicals and processes used by this type of business?

Response: No.

4. **Question**: Does the purchase price being paid for this property reasonably reflect the fair market value of the property? If you conclude that there is a difference, have you considered whether the lower purchase price is because contamination is known or believed to be present at the property?

Response: Purchase price is fair market value. PBM is not aware of any contamination present at the property.

5. **Question**: Are you aware of commonly known or reasonably ascertainable information about the property that would help the environmental professional to identify conditions indicative of releases or threatened releases? For example, as user, (a) do you know the past uses of the property, (b) do you know of specific chemicals that are present or once were present at the property, (c) do you know of spills or other chemical releases that have taken place at the property, (d) or do you know of any environmental cleanups that have taken place at the property?

Response: (a) Vacant land, maybe some agricultural uses. (b)No. (c) No. (d) No.

6. **Question**: As the user of this ESA, based on your knowledge and experience related to the property, are there any obvious indicators that point to the presence or likely presence of contamination at the property?

Response: No.

- 5.3 Local Agency Interviews
- 5.3.1 San Diego County
- 5.3.1.1 Department of Environmental Health

San Diego Department of Environmental Health is the Certified Unified Program Agency for the subject property. The Certified Unified Program Agency is responsible for implementation of the Unified Program, which includes regulations regarding aboveground storage tanks, accidental release prevention, hazardous material business plans, management and inventory of hazardous materials and hazardous wastes, and underground storage tanks (USTs). Dudek contacted the San Diego Department of Environmental Health to obtain information about spills, tanks, or chemicals used that may have impacted the environmental conditions on the subject property. The San Diego Department of Environmental Health responded on December 11, 2020, stating that is has no records for the subject property (Appendix D).

5.3.1.2 Planning & Development Services

Dudek searched San Diego County Planning & Development Services online database to obtain information available on the subject property (PDS 2020). The online database provides information from Air Pollution Control District; Agriculture, Weights, and Measures; San Diego Department of Environmental Health; Department of Public Works; and Planning & Development Services. The online database did not identify any sites on or within a 1-mile radius of the subject property.

5.3.2 Department of Agriculture, Weights, and Measures

Dudek requested information from the San Diego County Department of Agriculture, Weights, and Measures on December 12, 2020. This request was submitted based on the high groundwater conditions at the subject property and historical agriculture. Agriculture, Weights, and Measures responded on December 16, 2020, stating that it has no records for the subject property (Appendix D).

5.3.3 San Diego Regional Water Quality Control Board

Dudek contacted the San Diego Regional Water Quality Control Board to obtain records of spills, tanks, or other releases that may have impacted the environmental conditions on the subject property. The Regional Water Quality Control Board responded on December 17, 2020, stating it does not have records for the subject property (Appendix D).

Dudek accessed GeoTracker to search online records pertaining to Regional Water Quality Control Board sites (SWRCB 2020). The database did not have record of sites on the subject property or within 1 mile of the subject property.

5.3.4 San Diego Department of Toxic Substance Control

Dudek contacted the San Diego Department of Toxic Substance Control (DTSC) to obtain records of spills, tanks, or chemicals used that may have impacted the environmental conditions on the subject property. DTSC responded in an email dated December 14, 2020, that it does not have records for the subject property (Appendix D).

Dudek accessed EnviroStor to search online records pertaining to DTSC sites (DTSC 2020). The following records were identified within 1 mile of the subject property.

- Chevron and Rancho Car Wash at 2661 Via De La Valle, Del Mar, California 92014 are 0.87 miles to the northwest of the subject property, both registered as Recovered Government Archives leaking UST sites. Site assessment began with the Rancho Car Wash in 1994 when 5 soil borings and 3 groundwater monitoring wells were installed in the vicinity of the USTs. Petroleum hydrocarbon and benzene concentrations were discovered in the groundwater. In April 1997, four 10,000-gallon USTs were removed along with 3500 cubic yards of impacted soil. From 1994 to 2001, 11 monitoring wells were installed; in 2009, the site conceptual model and corrective action plan recommended remediation by natural attenuation with no further monitoring. Based on the first quarterly groundwater monitoring report in 2009, the hydraulic gradient was 0.013 feet per foot to the west-southwest. In 2016, a Shallow Baseline Assessment was conducted at the Chevron station; hydrocarbons were found during the sampling. In 2017, the Department of Environmental Health Site Assessment and Mitigation Program determined that the hydrocarbons found in the 2016 investigation did not represent a new release but were residual hydrocarbons from the original release from Rancho Car Wash site. The Rancho Car Wash case was closed in October 2010 and Chevron closed in 2017. Based on the distance and regulatory database, this site does not appear to have impacted the environmental condition of the subject property.
- U.S. Navy Military Evaluation. Potential for lead contaminants; inactive and needs evaluation as of July 1st, 2005. Additional information is provided in Section 10.2, Adjacent/Nearby Properties.
- Fairbanks/Highland Middle School Site Number 6 was plotted within 1 mile of the subject property; however, after further investigation, the address of the school is approximately 2.75 miles to the southeast of the subject property. Based on the distance and regulatory database, this site does not appear to have impacted the environmental condition of the subject property.

5.3.5 California Environmental Protection Agency

The California Environmental Protection Agency maintains an online database that combines information about environmentally regulated sites and facilities in California (CalEPA 2020). Information includes sites listed in the California Environmental Reporting System, California Department of Toxic Substances Control EnviroStor, State Water Resources Control Board GeoTracker, California Integrated Water Quality System, and Toxic Release Inventory. The online database had records for the subject property; these are discussed in Section 5.3.4. There were no records for sites within 1 mile of the subject property.

5.3.6 California Department of Pesticide Regulation

The California Department of Pesticide Regulation's California Pesticide Information Portal provides information on pesticide-related issues from multiple data sources. Dudek queried the California Pesticide Information Portal database for pesticide use or documentation for the subject property (CalPIP 2020). The subject property was not identified in the available records from 1990 to 2018.

5.3.7 National Pipeline Mapping System

The National Pipeline Mapping System Public Map Viewer is an online application that maps gas transmission and hazardous liquid pipelines, liquefied natural gas plants, and breakout tanks that are under the regulation of the Department of Transportation Pipeline and Hazardous Material Safety Administration. Dudek accessed this online application on December 11, 2020 (NPMS 2020). The National Pipeline Mapping System map did not show any liquefied natural gas plants, breakout tanks, accidents, or incidents on or within 1 mile of the subject property. However, it did show gas transmission or hazardous liquid pipelines 0.4 miles to the east of the subject property.

5.3.8 Solid Waste Information System

The California Department of Solid Waste Information Portal provides information on solid waste facilities, operations, and disposal sites throughout the State of California. Dudek queried the Solid Waste Information Portal database online on December 11, 2020 (CalRecycle 2020), for landfills, transfer stations, composting sites, invessel digestion sites, engineered municipal solid waste conversion facilities, transformation facilities, and closed disposal sites or documentation for the subject property. The Solid Waste Information Portal did not show data on or within 1 mile of the subject property.

6 Site Reconnaissance

Xiomara Rosenblatt of Dudek conducted a site reconnaissance of the subject property on December 18, 2020. The site reconnaissance consisted of walking transects of the site, recording observations, and taking photographs. Photographs are presented in Appendix E; key site features are shown on Figure 2, Subject Property.

The subject property can be accessed from the north via a dirt road off of El Camino Real (Photograph 1). The dirt roadway passes through an active construction site. The subject property appears to have been recently graded and grubbed, with tall grasses and the top layer of soil being removed and piled in the center of the parcel (Photograph 2). The topography slopes from the southeast to the north and west. Gonzales Canyon is to the east of the subject property at a significantly lower elevation.

The subject property was undeveloped except for a rail car that appears to have been converted to a building and an abandon trailer home on the northeastern side of the subject property (Photographs 3 through 6). Neither the building nor the mobile home was occupied. The rail car was raised on stilts and had electricity running to it for an air conditioning unit and electric car charging station. A portable toilet was located between the building and the mobile home. The portable toilet located on the subject property is associated with the construction project to the north (Photograph 6).

A water storage tank and well were located on the southeastern corner of the subject property (Photograph 7). The well and pump were located in a covered and fenced structure (Photograph 8); the well did not appear to be currently in use. Surrounding the water tank and well are piles of debris including metal cabinets, PVC piping, rubber tubing, rusting pipes, and wood (Photographs 9, 10, and 11). PVC piping connected to the water tank and a spigot were located next to the building; the pipe was not buried (Photograph 12).

The subject property is provided electricity by San Diego Gas and Electric. One electrical pole located in the southeastern corner contains two transformers. The transformers appeared in good condition with no leaking or rusting (Photograph 13). Electrical lines are tied directly into a smaller electrical pole housing the meter box for the subject property (Photograph 14). Electrical lines run along the eastern boundary south to north (Photograph 15) and along the western boundary south to north (Photograph 16 and 17).

Three large shipping containers are located on the northeastern side of the subject property north of the building and mobile home. The containers were locked and appeared to be associated with the ongoing construction (Photograph 18). Several areas on the subject property were used to store construction materials and equipment (Photographs 19 through 21).

The surrounding properties include a gated community of residential homes to the south (Photograph 22), the Harvest Evangelical Church and parking lot to the west, an active construction site for a church to the north (Photograph 23), and Gonzales Canyon to the east (Photograph 24).

Summary of Observations

Wetlands and Natural Waterways

A wetland area is located on the eastern portion of the subject property and extends to the east of the subject property (Photograph 24).

Surface Water Discharge

Surface water generated from excess rainfall collects and drains to the northwest or to the east into Gonzales Canyon.

Distressed Vegetation

The seasonally dry weather conditions and recent clearing of tall grasses observed during the site reconnaissance made it difficult to discern unnaturally distressed vegetation. No distressed vegetation was observed during the site reconnaissance. However, the soil and vegetation had recently been disturbed by construction activities.

Indications of Solid Debris Storage

There are multiple areas of solid debris storage. There were piles of debris surrounding the water tank and well including metal cabinets, PVC piping, rubber tubing, rusting pipes, and wood (Photographs 9, 10, and 11). Debris likely associated with construction to the north was also observed. Several areas on the subject property were used to store construction materials and equipment (Photographs 19 through 21). (Appendix E, Photograph Log)

Chemical Storage or Use

No chemical storage areas were observed, though one car battery was observed (Photograph 25).

Unnaturally Colored Water

No unnaturally discolored pools or flowing water were observed on the subject property.

Groundwater Wells, Cisterns, Cesspools, or Septic Tanks

One groundwater well was located in the southeast corner of the subject property; it provides water for the subject property (Photographs 7 and 8).

Sumps or Ponds

No sumps or ponds were observed on the subject property.

Transformers

Two pole mounted transformers were observed in the southeastern corner of the subject property. No leaking or rusting was observed on the transformers (Photograph 13).

Abnormal Odor

No abnormal odors were noted on the subject property.

Soil Disturbances

The topsoil and tall grasses appeared to be disturbed. The subject property appears to have been recently graded and grubbed; small soil and grass debris piles were observed in the center of the parcel (Photograph 2).

Storage Tanks

No evidence of USTs was observed on the subject property during the site reconnaissance. A water storage tank was located in the southeastern corner of the subject property (Photograph 7).

Pipelines

Pieces of small-diameter PVC piping were observed near the well on the southeast portion of the subject property (Photographs 10 and 12).

Stained Soil

No signs of stained soil were observed on the subject property.

Utilities

The subject property is powered by San Diego Gas and Electric. One electrical pole located in the southeastern corner houses two transformers. The transformers appeared in good condition with no leaking or rusting (Photograph 13). Electrical lines are tied directly into a smaller electrical pole housing the meter box for the subject property (Photograph 14). Electrical lines run along the eastern boundary south to north (Photograph 15) and along the western boundary south to north (Photographs 16 and 17).



SOURCE: ESRI, National Wetlands Inventory

Figure 2 Subject Property 13860 El Camino Real Phase I ESA

7 Historical Aerial Photographs

Dudek reviewed historical aerial photographs from EDR for 1928, 1939, 1949, 1953, 1964, 1966, 1970, 1979, 1985, 1989, 1990, 1994, 1996, 2002, 2005, 2009, 2012, and 2016 (Appendix F). The photographs provided background information to assess the possibility of past activities that could indicate environmental concerns. The aerial photographs are described in Table 1.

Date	Description	Surrounding Area Description
1928	The subject property appears to be undeveloped with a single dirt road crossing from the southeast to the northwest. There is a darker, vegetated area on the eastern portion of the subject property.	To the north of the subject property is the San Dieguito River and San Dieguito River Valley, this area appears to be divided into sections possibly for agricultural uses. To the east a low laying wetland appears along with sectioned agricultural plots. To the south appears one residence surrounded by a large cleared area, a stream flowing east to west, and row crops. To the west appears additional agricultural area. A few dirt roads transect the area.
1939	The subject property appears to be undeveloped. There is no longer a dirt road transecting the middle of the subject property. A dirt road runs along the southern boundary of the subject property.	To the west a stream appears to be draining into the lowland/wetland area, and additional row crops have been planted. To the south and west, additional row crops are observed around the stream.
1949	The subject property appears to be used for agriculture and has row crops planted.	The stream to the west is no longer there. To the south three new residences appeared and three small buildings. Agriculture is present in the surrounding areas.
1953	A residence appears in the southeastern corner of the subject property. Roadways are present along the southern and western borders. The row crops appear to be gone.	Additional row crops are seen north of the subject property. The row crops to the south appear to be cleared.
1964	Six small buildings appear to the north of the residence on the eastern portion of the subject property.	Development to the far southeast appears to have increased with additional residences, roads, and agricultural plots. Main roads to the east appear to be paved.
1966	Two small buildings remain north of the residence. Otherwise the subject property condition is similar to 1964.	The aerial image appears similar as compared to the 1964 aerial image.
1970	The aerial image appears similar as compared to the 1966 aerial image.	The aerial image appears similar as compared to the 1966 aerial image.
1979	A second residence appears to the north of the residence built in 1953.	The residences to the south of the subject property appear to have been removed. The stream to the east appears to be flowing north into a flat lowland area. A pond is present to the northwest. Development has increased in the southeast of the subject property with additional roads, and residences.

Table 1. Summary of Aerial Photograph Review

 Table 1. Summary of Aerial Photograph Review

Date	Description	Surrounding Area Description
1985	A dirt road appears to transect the eastern portion of the subject property. Otherwise, the condition of the subject property is similar to 1979.	The low land area to the northeast appears to have more trees and brush. A large building surrounded by large cleared lot is present to the east. A rectangular row crop field is apparent to the north. The small pond to the northeast appears to be drying up.
1989	The subject property appears to only have one residence in the southeastern corner and a few trees. The residence in the northeast is no longer there.	El Camino Real is built and paved to the west. The surrounding area to the northwest, west, and southwest is agriculturally developed with plots of row crops. The large cleared lot to the east has an additional five buildings and one large rectangular animal agriculture barn. To the southeast of the subject property, seven long rectangular animal agricultural barns appear with outdoor paddocks, 19 small square barns, and associated large farm buildings.
1990	The condition of the subject property appears similar to the 1989 aerial photograph.	To the east of the subject property the farm appears to have expanded adding three farm plots. To the northwest, west, and southwest it appears most of the small plots have been consolidated to a few large plots for row crops. The small pond to the northwest appears to have dried and the stream to the south appears to also be drying up.
1994	The roads that bounded the subject property on the south and west appear to not be maintained anymore. Otherwise conditions on the subject property appear similar to 1990.	A large rectangular building appears to the west of southwest of the subject property. The farm to the southeast appears to have removed the large rectangular barns and square barns. Row crops appear to be delineated into smaller plots to the west and southwest of the subject property.
1996	The condition of the subject property appears similar to the 1994 aerial photograph.	The wetland area to the northeast appears to have expanded with more trees and brush.
2002	The condition of the subject property appears similar to the 1996 aerial photograph.	To the southwest a horse training facility appears to be built. To the south of the subject property 16 homes and 11 building pads associated with a new private road appear off El Camino Real. A small pond has appeared southeast of the subject property. Further south on El Camino Real an additional housing development appears to have been built. The farm east of the subject property appears to have two large parking lots built.
2005	The condition of the subject property appears similar to the 2002 aerial photograph.	To the south of the subject property, all homes appear to be built on the private road off El Camino Real.

Date	Description	Surrounding Area Description
2009	The condition of the subject property appears similar to the 2005 aerial photograph.	To the west of the subject property a church and associated parking lot appear to be being constructed. The farm plots to the west and southwest appear to have been cleared and graded.
2012	The small residence in the southeastern corner of the subject property appears to have been demolished.	To the west of the subject property the church and associated parking lot appear to be completed. Surrounding conditions are similar to 2009.
2016	At least the western half of the subject property is covered in row crops. The current building configuration has appeared, one long rectangular shaped building and one mobile home along the eastern boundary of the subject property.	The aerial image appears similar as compared to the 2012 aerial image. Row crops are also present adjacent to the subject property to the north.

Table 1. Summary of Aerial Photograph Review

Dudek reviewed available Google Earth images of the subject property from 1994 to present. The following observations were noted for the subject property. Between 1994 and early 2003, the subject property was primarily undeveloped. In March 2003 through June 2004, the subject property is graded with rows, which appear to be for agriculture; there is some vegetation on the west side in the 2003 images. In 2008, the subject property appears to be used for a horse park. There are several vehicles and a semi-truck on the eastern end of the subject property. There are three covered structures to the north and another horse park north of the structures; all of these features are razed by June 2009. In 2010, the subject property is entirely vacant. In 2012, there is a long structure on the east side of the subject property. In November 2013, the subject property has been graded in a row formation indicative of agriculture use; however, there is no vegetation. The long rectangular structure and some other items are present on the east side. The conditions are similar until December 2014, when the site is covered in vegetation. Rows of crops are present on most of the subject property and the property to the north. Irrigation lines are also visible. Conditions are similar through 2016, though in 2016 the configuration of the rows changes. The rows are visible through 2019, though it appears they may not have been actively used for agriculture after 2016. The subject property is cleared in March 2020, with the exception of some areas of equipment and/or debris near the center and the structures on the east side.

8 Historical Topographic Maps

Dudek reviewed historical topographic maps from 1903, 1930, 1943, 1953, 1967, 1975, 1994, and 2012 (Appendix G). The topographic maps are a historical source that can be used to document the prior use of the subject property and surrounding area. The topographic maps are described in Table 2.

Date	Scale	Description Subject Property	Description Surrounding Area
1903	1:63,360	The subject property is depicted as undeveloped with a stream flowing from Gonzales Canyon east to west along the western boundary of the subject property. The land generally slopes from east to west.	The subject property is depicted as on the southern edge of the San Dieguito River Valley, with the San Dieguito River to the north, a small stream paralleling the river to the north, and wetland to the west. Main roadways appear to transect the surrounding area with a few residences.
1930	1:63,360	The subject property is depicted as similar as compared to the 1903 topographic map.	The condition of the surrounding area appears similar to the 1903 topographic map.
1943	1:24,000	The subject property is depicted as having an unimproved road along the southern boundary. The stream that bounded the west side of the subject property has diverted off the property to the north.	The San Dieguito Valley wetlands have reduced in size and two small ponds appear to the northwest of the subject property. A few more roads appear to transect the area with several new residences. Via de la Valle is depicted as a primary highway to the north. A well spring is depicted 1 mile southeast of the subject property. To the west the Del Mar Airport is depicted.
1953	1:24,000	The condition of the subject property appears similar to the 1943 topographic map.	The topographic map appears similar as compared to the 1943 topographic map. Via de la Valle to the north is depicted as a secondary highway.
1967	1:24,000	The topographic map appears similar as compared to the 1953 topographic map. A structure is depicted on the southeast corner of the subject property. The intermittent stream previously depicted adjacent to the northeast corner of the subject property has been replaced by small areas of vegetation.	To the southeast of the subject site, more residences are depicted. Two small ponds are depicted to the west of the subject property. The Del Mar Airport to the west is no longer present. A freeway (Interstate 5) is depicted to the west. A "sewage disposal pond" is shown just west of Interstate 5. El Camino Real to the east and Via de la Valle to the north

Date	Scale	Description Subject Property	Description Surrounding Area
			are depicted as secondary highways.
1975	1:24,000	The condition of the subject property appears similar to the 1967 topographic map.	The condition of the surrounding area appears similar to the 1967 topographic map.
1994	1:24,000	The condition of the subject property appears similar to the 1975 topographic map.	El Camino Real is depicted as a light duty road and a portion of it has been reconstructed and now passes to the west of the subject property. Of the small ponds to the west and southwest the southernmost pond has expanded in size substantially. The road depicted as leading to the subject property from the south is no longer shown. Substantial residential development is depicted on the surrounding foothills.
2012	1:24,000	The small residence is no longer depicted in the southeastern corner of the subject property. The subject property is depicted as generally flat, sloping to the north- northwest as in its current state.	Directly south of the subject property a private road is depicted. No buildings are depicted on the 2012 topography.

Table 2. Summary of Topographic Map Review

9 Site History

Based on review of the historical aerial photographs and topographic maps, agency records, and the site representative interview, the subject property was undeveloped from at least 1928 to 1943; the exact date of original site development is unknown. One small building was present on the subject property in 1943 near the southeastern corner of the subject property; it was removed in 2009. An additional building was observed in the northeastern corner between 1979 and 1985. The current building was brought to the subject property by 2012. The property was used for agriculture from at least 1949 until approximately 1953 and from 2014 to 2016.

Adjoining properties have consisted of undeveloped land, agricultural land, residential housing, and roadways. Surrounding properties have also included light commercial use. The Harvest Evangelical Church adjacent to the west has been present since 2009.

9.1 Fire Insurance Maps

Historical Sanborn fire insurance maps were requested from EDR. Sanborn maps provide information regarding the historical uses of the subject property and surrounding properties. Sanborn maps typically exist for cities with populations of 2,000 or more; the coverage is dependent on the location of the subject site within the city limits. The Sanborn Map Report lists the subject property as an unmapped property; no additional information was included in the report (Appendix H).

9.2 City Directory

City directory listings were provided by EDR for the years 1989, 1991, 1992, 1994, 1995, 1999, 2000, 2004, 2006, 2009, 2014, and 2017 (Appendix I). The subject property address, 13860 El Camino Real, was unlisted in the from 1989 to 1995 and 2014 to 2017. Listings between 1999 and 2009 identify the occupant as Wesley Royal.

9.3 Previous Investigations

No information or reports regarding previous environmental investigations for the subject property were provided to Dudek.

9.4 Title Information/Environmental Liens

An environmental lien search of APN 304-650-37-00 was conducted on December 14, 2020, to satisfy the requirements of the All Appropriate Inquiries Rule for Comprehensive Environmental Response, Compensation, and Liability Act (CERCLA) liability. No environmental liens or activity use limitations were identified for the subject property parcels (Appendix J).

According to the Environmental Lien and Activity Use Limitation Search Report (Appendix J), the subject property APN 304-650-37-00 is currently owned by St. John Garabed Armenian Apostolic Church Trust Fund. The deed was transferred in 2017 from the previous owners, Jack N. Kalaydijan as trustee of the Jack N. and Maro J. Kalaydjian Family Trust.

DUDEK

10 Public Agency Records Search Review

The regulatory database search gives a listing of sites within up to a 1-mile radius of the subject property ("target property" is the term used by EDR) that are known to be chemical handlers or hazardous waste generators or that have reported releases of hazardous substances or petroleum products. Information in these listings includes the location of the site relative to the subject property, type of potential environmental concern present, and the status of the site. EDR conducted the database search for this Phase I ESA in November 2020; the report is included in Appendix B.

Table 3 summarizes the environmental databases that are required to be searched by ASTM Standard E1527-13. Additional environmental databases that provide information on hazardous materials and petroleum products on the subject property were searched. The comprehensive list of databases is included in the EDR report (Appendix B).

Acronym	Database	Search Distance	Subject Property Listed?	Number of Sites Listed
NPL	National Priorities List (including proposed NPL sites and NPL Liens [target property only])	1 mile	No	0
Proposed NPL		1 mile	No	0
Delisted NPL	National Priority List Deletions	1 mile	No	0
CERCLIS - Federal Facility		0.5 miles	No	3
CERCLIS - SEMS	CERCLA Superfund Enterprise Management System	0.5 miles	No	0
CERCLIS NFRAP (SEMS ARCHIVE)	CERCLA Superfund Enterprise Management System Archive	0.5 miles	No	0
CORRACTS	Resource Conservation and Recovery Act (RCRA) Corrective Action	1 mile	No	0
RCRA TSDF	RCRA - Transportation, Storage, and Disposal Facilities	0.5 miles	No	0
RCRA-LQG	RCRA Large Quantity Generators	0.25 miles	No	1
RCRA-SQG	RCRA Small Quantity Generators	0.25 miles	No	4
RCRA-VSQG	RCRA Very Small Quantity Generators	0.25 miles	No	0
ERNS	Emergency Response Notification System	Target Property	No	0
LUCIS	Institutional Control/Engineering Control	0.5 miles	No	0
US ENG CONTROLS	Sites with Engineering Controls	0.5 miles	No	0
US INST CONTROLS	Sites with Institutional Controls	0.5 miles	No	0
RESPONSE	State-and Tribal-Equivalent NPL	1 mile	No	0
ENVIROSTOR	State- and Tribal-Equivalent CERCLIS	1 mile	No	3
SWF/LF	State and Tribal Landfill and/or Solid Waste Disposal Site	0.5 miles	No	0
LUST	State Leaking Underground Storage Tank	0.5 miles	No	1
Indian LUST	Tribal Leaking Underground Storage Tank	0.5 miles	No	0

Table 3. Summary of Regulatory Databases Searched

Acronym	Database	Search Distance	Subject Property Listed?	Number of Sites Listed
AST	State and Tribal Registered Aboveground Storage Tank	0.25 miles	No	2
UST	State and Tribal Registered Underground Storage Tank	0.25 miles	No	1
CPS-SLIC	Cleanup Program Sites	0.5 mile	No	0
Indian UST	Registered Underground Storage Tank on Tribal Land	0.25 miles	No	0
FEMA UST	FEMA-owned Registered Storage Tank	0.25 miles	No	0
Indian VCP	Voluntary Cleanup on Tribal Land	0.5 miles	No	0
VCP	State and Tribal Voluntary Cleanup	0.5 miles	No	0
Brownfields	State and Tribal Brownfields	0.5 miles	No	0
Additional Environmental Records, including local lists	Varies	Yes	No	1

Table 3. Summary of Regulatory Databases Searched

Note: The search distances in the EDR report and listed in this table are equal to or greater than the search distances required by ASTM Standard E 1527-13.

The subject property was not listed in the regulatory databases searched by EDR. Sites within the specified search areas were identified in the EDR report; they are discussed below.

10.1 Subject Property

The subject property was not listed in the federal, state, or local regulatory databases searched by EDR.

10.2 Adjacent/Nearby Properties

Four nearby sites within the ASTM-specified search distances were identified in the EDR report; details for these sites are discussed as follows:

- School site No. 6 on Old El Camino Real, San Diego, California 92130, is 0.369 miles to the southeast of the subject property at a lower elevation. It was listed in the EnviroStor, SCH, and CERS database. This site was investigated as required of any school site that is using state funds for development or reconstruction. Former agriculture was identified as a concern for organochloride pesticide use. There may be hydrocarbons in soil in a small area surrounding a fertilizer mixer located in the middle of the property. The case status is listed as "Inactive-Withdrawn." Based on the available information, it does not appear that this site has impacted the environmental conditions of the subject property.
- Fairbanks/Highland Middle School Site Number 6 was plotted within 1 mile of the subject property; however, review of the documents available online indicates that the school is approximately 2.75 miles to the southeast of the subject property. Based on the distance and regulatory database, this site does not appear to have impacted the environmental condition of the subject property.

Navy Dirigible, Del Mar, California, is 0.893 miles to the southwest subject property at a lower elevation. It is part of the Navy Dirigible Base 5 Ordnance Magazine Site at Del Mar, California, which is 0.898 miles to the southwest of the subject property at a lower elevation. They are both listed in the EnviroStor database. Navy Dirigible site one is classified as inactive-needs evaluation as of July 2005 and Navy Dirigible site two is listed as a UXO (unexploded ordinance) storage area. Based upon the available information, these sites are unlikely to have impacted the environmental conditions of the subject property.

10.3 Environmental Data Resources Proprietary Historical Databases

The subject property was not listed in the EDR proprietary historical databases searched.

10.4 Unmapped/Orphan Sites

Unmapped sites are flagged by EDR but not mapped due to insufficient address information. They are usually included in the database search report because they are in the same zip code as the subject property. Ten unmapped sites were identified: six in the water quality permit database, CIWQS; one in the NPDES database; and one in the San Diego Co. HMMD database.

- All six of the CIWQS (California Integrated Water Quality System) listings were for stormwater construction along El Camino Real. Based on the distances and regulatory database, these do not appear to have impacted the environmental condition of the subject property.
- Of the two Recovered Government Archives leaking USTs, the first one, Shell El Camino Real, is located approximately 18 miles north of the subject property and the second site, El Camino Rental, is approximately 17 miles north of the subject property. Based on the distances and regulatory database, these do not appear to have impacted the environmental condition of the subject property.
- El Camino Real widening is listed in the NPDES database as a construction permit to widen the El Camino Real. Based on the distances and regulatory database, these do not appear to have impacted the environmental condition of the subject property.
- Leslie Farms Inc is listed as located at El Camino Real and Der, San Diego, California 92130, and is listed in the HMMD San Diego (Hazardous Materials Management Division Database). Based on the distances and regulatory database, these do not appear to have impacted the environmental condition of the subject property.

INTENTIONALLY LEFT BLANK

11 Vapor Encroachment Screening

A vapor encroachment screen report was prepared using EDR's vapor encroachment worksheet (Appendix K). A "Tier I" vapor encroachment screening was performed for the subject property, in accordance with ASTM E 2600-15, Standard Guide for Vapor Encroachment Screening on Property Involved in Real Estate Transactions, to evaluate whether there is a potential for vapors originating from contaminated soil and/or groundwater to occur in the subsurface below the existing and potential future structures.

Dudek reviewed a list of sites identified in federal, state, and local databases as they relate to the subject property. Information obtained from other sources (historical reports, geologic and hydrogeological information, site reconnaissance, interviews, local regulatory agency responses), as discussed in this report, were also considered. Based on the information reviewed, there are no reports of volatile organic compound contamination in soil or groundwater adjacent to, or on, the subject property that could impact the environmental condition of the subject property. As such, a vapor encroachment condition was not identified.

Based on this screening, a vapor encroachment condition does not exist for the subject property (Appendix K).

INTENTIONALLY LEFT BLANK

12 Potential Hazards and Environmental Concerns

Information regarding potential sources of hazards and hazardous material releases from the interview, site reconnaissance, and review of regulatory agency records is as follows.

Agricultural Use

Based on a review of historical aerial photographs and Google Earth images, the subject property was used as agricultural land from at least 1949 until approximately 1953 and 2014 to 2016. While pesticides of concern may have been used during the earlier period of agriculture use, given the limited time the agriculture was present, that it has been approximately 70 years since the earlier agriculture use, and that the subject property has been graded, it is unlikely that residual pesticides of concern, if present, would be above regulatory screening levels.

Off-Site Sources

Based on the review of regulatory agency records, it is unlikely that off-site sources have impacted the environmental conditions of the subject property.

Residential Use

Based on a review of historical aerial photographs, topographic maps, google earth imagery, and the background questionnaire, the subject property has been used for residential purposes since at least 1939. The original residence appeared to have been removed in 2009, but the exact demolition and removal date is unknown. Based on the site reconnaissance, the historical structures have been removed. The current building was brought on the subject property in 2012. The mobile home appears to have been brought on to the property in 2018, but the exact date is unknown. The ages of these structures are unknown. If hazardous building materials (e.g., asbestos containing materials, lead based paint) are present in either structure, they would need to be disposed of in accordance with applicable state and local requirements.

Polychlorinated Biphenyl Items

Two transformers or other equipment that could contain polychlorinated biphenyls were observed on the subject property. No rust, staining, or leaking was observed from the transformers.

Fill Material

No fill material was observed on the subject property during the site reconnaissance.

Debris

Multiple debris piles consisting of wood and metal scraps were observed on the subject property.

Chemical Use

One car battery was observed on the subject property during the site reconnaissance. No other chemicals were observed during the site reconnaissance. Information provided in the background questionnaire indicated that there was no significant chemical use on the subject property.

Tanks

One water tank was observed, which is supplied by the on-site water well. Information provided in the background questionnaire stated it was unknown if a septic tank or cesspool was on the subject property.

Radon

The EDR report presents radon test results for the vicinity of the subject property. In all, 32 sites within zip code 92019 were evaluated. The radon concentration at each of the 32 sites was less than 4 Pico curies per liter, which is the federal action level for radon. The federal Environmental Protection Agency Radon Zone for San Diego County is 3, which corresponds with indoor average radon levels of less than 2 Pico curies per liter.

Wetlands

Dudek consulted the U.S. Fish and Wildlife Service National Wetlands Inventory online mapper (USFWS 2020). On the subject property eastern boundary and directly adjacent to the east of the subject property is a Freshwater Forested/Shrub Wetland (Classification code Palustrine, Scrub-Shrub, Temporarily Flooded); the U.S. Fish and Wildlife Service classified the 3.84-acre wetland as a Palustrine environment that is non tidal and dominated by trees and shrubs.

13 Findings and Conclusions

A Phase I ESA was conducted for the subject property. The subject property consists of approximately 3.97 acres of land situated on APN 304-650-37-00 (Figure 1). The subject property is primarily undeveloped and currently occupied by a former rail car, a mobile home, and three shipping containers. The former rail car is located on the eastern border of the subject property, the mobile home is just north of the rail car, and the shipping containers are north of the mobile home on the eastern border.

The findings of this investigation are based on a review of historical source information, a search of regulatory agency databases, review of available local agency records, interviews, and a site reconnaissance.

Information gathered for this report indicated the following:

- The subject property appears undeveloped from at least 1928 to 1943; the exact date of original site development is unknown. One small building was present on the subject property in 1943, in the southeastern corner; it was removed in 2009. An additional building was observed in the northeastern corner from 1979 to 1985. The current building was brought to the subject property by 2012. Based on an aerial review on Google Earth (Google Earth 2020), the mobile home that is currently on the subject property was brought there in 2018. The ages of these structures currently on the subject property are unknown. If hazardous building materials (e.g., asbestos containing materials, lead based paint) are present in either structure, they would need to be disposed of in accordance with applicable state and local requirements.
- The subject property was used as a residence from approximately 1943 to 2009. A horse park was present on most of the subject property in 2008.
- The subject property was used for agriculture from at least 1949 until approximately 1953 and from 2014 to 2016. Organochlorine pesticides may have been used during the earlier period of agriculture use; however, given the limited time the agriculture was present, that it has been approximately 70 years since then, and that the subject property has been graded, it is unlikely that residual organochlorine pesticides, if present, would be above regulatory screening levels. Adjoining properties have consisted of undeveloped land, agricultural land, residential housing, and roadways. Surrounding properties have also included light commercial use.
- Based on the documents reviewed, site inspection, and visual observation of neighboring properties from the subject property and public right-of-way, it is unlikely that adjacent or nearby properties have impacted the environmental conditions at the subject property.

Dudek performed this Phase I ESA of the subject property in conformance with the scope and limitations of ASTM Practice E1527-13. This report summarizes the research and findings of the Phase I ESA. This assessment revealed no evidence of RECs in connection with the subject property. This assessment revealed no evidence of historical RECs or controlled RECs in connection with the subject property. Dudek did not identify any vapor encroachment conditions in connection with the subject property.

Dudek identified the following items of potential concern:

• The wetland on the eastern portion of the subject property is registered with the U.S. Fish and Wildlife Service National Wetland Inventory. Appropriate permits would need to be obtained prior to any development of the subject property.

DUDEK

INTENTIONALLY LEFT BLANK

14 Limitations

Dudek identified the following data gaps:

• Dudek was not able to access the interior of the building or mobile home.

Based on current and historical information obtained and reviewed for the subject property, Dudek has determined this data gap is less than significant.

The findings and conclusions presented in this report are professional opinions based solely on the indicated data described in this report, visual observations of the subject property and vicinity, and our interpretation of the available historical information and documents reviewed. Dudek makes no warranty as to the accuracy of statements made by others or the accuracy of information included in documentation reviewed in connection with this study. This study was not intended to be a definitive investigation of potential contamination at the subject property, and the recommendations do not necessarily include all conditions that may be present. Because the scope of the investigation was limited, it is possible that currently unrecognized conditions or contamination might exist at the subject property.

No warranties or guarantees or representations, expressed or implied, are made by Dudek, except that this report has been prepared in accordance with current generally accepted practices and standards consistent with the level of care and skill exercised under similar circumstances by other professionals performing the same or similar services. The conclusions are intended exclusively for the purpose outlined herein and may not be suitable to satisfy the needs of other users. Thus, any use or reuse of this document is at the sole risk of said user.

In accordance with ASTM Standard E 1527-13, this Phase I ESA is valid for 180 days. After 180 days, this report, or the information presented in this report, must be updated in accordance with the ASTM Standard.

INTENTIONALLY LEFT BLANK

15 References

- CalEPA (California Environmental Protection Agency). 2020. CalEPA Regulated Site Portal [online database]. Accessed December 11, 2020. https://siteportal.calepa.ca.gov/nsite/dashboard.
- CalPIP (California Pesticide Information Portal). 2020. California Pesticide Information Portal (CalPIP) [online database]. Accessed December 11, 2020. https://calpip.cdpr.ca.gov/main.cfm.
- CalRecycle (California Department of Resources Recycling and Recovery). 2020. SWIS Facility/Site Search [online database]. Accessed December 11, 2020. https://www2.calrecycle.ca.gov/SolidWaste/Site/Search
- CalGEM (California Department of Geologic Energy Management). 2020. Well Finder CalGEM GIS [online database]. Last updated December 10, 2020. Accessed December 11, 2020. https://maps.conservation.ca.gov/ doggr/wellfinder/#close.
- DTSC (California Department of Toxic Substances Control). 2020. Envirostor [online database]. Accessed December 11, 2020. https://www.envirostor.dtsc.ca.gov/public/.
- FEMA (Federal Emergency Management Agency). 2020. National Flood Hazard Layer (NFHL) Viewer. Accessed December 12, 2020. https://hazards-fema.maps.arcgis.com/apps/webappviewer/index.html.
- Google Earth. 2020. Accessed December 20, 2020. https://www.google.com/earth/.NPMS (National Pipeline Mapping System). 2020. NPMS Public Viewer [online database]. Accessed December 11, 2020. https://pvnpms.phmsa.dot.gov/PublicViewer/.
- NPMS (National Pipeline Mapping System). 2020. NPMS Public Map Viewer [online map viewer]. Accessed December 12, 2020. https://pvnpms.phmsa.dot.gov/PublicViewer/.
- PDS (San Diego County Planning & Development Services). 2020. Citizen Access Portal [online database]. Accessed December 11, 2020. https://publicservices.sdcounty.ca.gov/CitizenAccess.
- SWRCB (State Water Resources Control Board). 2020. GeoTracker [online database]. Accessed December 11, 2020. http://geotracker.waterboards.ca.gov/.
- USFWS (U.S. Fish and Wildlife Service). 2020. National Wetland Inventory Wetlands Mapper [online mapping system of surface water and wetlands]. Accessed December 11, 2020.https://www.fws.gov/wetlands/data/mapper.html.
- USGS (U.S. Geological Survey). 2020. The National Map [online data viewer]. USGS National Geospatial Program. Accessed December 11, 2020. https://viewer.nationalmap.gov/advanced-viewer/.

INTENTIONALLY LEFT BLANK

Appendix A

Qualifications of Environmental Professionals

APPENDIX A Qualifications of Environmental Professionals

Environmental Professional	Professional License	Degree(s)	Years' Experience	Task Performed
Glenna McMahon	Professional Engineer, State of California	B.S., Environmental Engineering, University of Vermont	21	Report Preparation/Review, QA/QC
Xiomara Rosenblatt	Geologist in Training, State of California	B.S., General Geology, San Diego State University	3	Site Reconnaissance, Report Preparation

INTENTIONALLY LEFT BLANK

Appendix B

Regulatory Database Search Report

El Camino Senior Housing

13860 El Camino Real San Diego, CA 92130

Inquiry Number: 6298052.2s December 10, 2020

The EDR Radius Map[™] Report with GeoCheck[®]



6 Armstrong Road, 4th floor Shelton, CT 06484 Toll Free: 800.352.0050 www.edrnet.com

FORM-LBC-KKT

TABLE OF CONTENTS

SECTION

PAGE

Executive Summary	ES1
Overview Map	2
Detail Map	3
Map Findings Summary	4
Map Findings	9
Orphan Summary	17
Government Records Searched/Data Currency Tracking	GR-1

GEOCHECK ADDENDUM

Physical Setting Source Addendum	A-1
Physical Setting Source Summary	A-2
Physical Setting SSURGO Soil Map	A-5
Physical Setting Source Map	A-16
Physical Setting Source Map Findings	A-18
Physical Setting Source Records Searched	PSGR-1

Thank you for your business. Please contact EDR at 1-800-352-0050 with any questions or comments.

Disclaimer - Copyright and Trademark Notice

This Report contains certain information obtained from a variety of public and other sources reasonably available to Environmental Data Resources, Inc. It cannot be concluded from this Report that coverage information for the target and surrounding properties does not exist from other sources. NO WARRANTY EXPRESSED OR IMPLIED, IS MADE WHATSOEVER IN CONNECTION WITH THIS REPORT. ENVIRONMENTAL DATA RESOURCES, INC. SPECIFICALLY DISCLAIMS THE MAKING OF ANY SUCH WARRANTIES, INCLUDING WITHOUT LIMITATION, MERCHANTABILITY OR FITNESS FOR A PARTICULAR USE OR PURPOSE. ALL RISK IS ASSUMED BY THE USER. IN NO EVENT SHALL ENVIRONMENTAL DATA RESOURCES, INC. BE LIABLE TO ANYONE, WHETHER ARISING OUT OF ERRORS OR OMISSIONS, NEGLIGENCE, ACCIDENT OR ANY OTHER CAUSE, FOR ANY LOSS OF DAMAGE, INCLUDING, WITHOUT LIMITATION, SPECIAL, INCIDENTAL, CONSEQUENTIAL, OR EXEMPLARY DAMAGES. ANY LIABILITY ON THE PART OF ENVIRONMENTAL DATA RESOURCES, INC. IS STRICTLY LIMITED TO A REFUND OF THE AMOUNT PAID FOR THIS REPORT. Purchaser accepts this Report "AS IS". Any analyses, estimates, ratings, environmental risk levels or risk codes provided in this Report are provided for illustrative purposes only, and are not intended to provide, nor should they be interpreted as providing any facts regarding, or prediction or forecast of, any environmental risk for any property. Only a Phase I Environmental St Assessment performed by an environmental professional can provide information regarding the environmental risk for any property. Additionally, the information provided in this Report is not to be construed as legal advice.

Copyright 2020 by Environmental Data Resources, Inc. All rights reserved. Reproduction in any media or format, in whole or in part, of any report or map of Environmental Data Resources, Inc., or its affiliates, is prohibited without prior written permission.

EDR and its logos (including Sanborn and Sanborn Map) are trademarks of Environmental Data Resources, Inc. or its affiliates. All other trademarks used herein are the property of their respective owners.

A search of available environmental records was conducted by Environmental Data Resources, Inc (EDR). The report was designed to assist parties seeking to meet the search requirements of EPA's Standards and Practices for All Appropriate Inquiries (40 CFR Part 312), the ASTM Standard Practice for Environmental Site Assessments (E 1527-13), the ASTM Standard Practice for Environmental Site Assessments for Forestland or Rural Property (E 2247-16), the ASTM Standard Practice for Limited Environmental Due Diligence: Transaction Screen Process (E 1528-14) or custom requirements developed for the evaluation of environmental risk associated with a parcel of real estate.

TARGET PROPERTY INFORMATION

ADDRESS

13860 EL CAMINO REAL SAN DIEGO, CA 92130

COORDINATES

Latitude (North):	32.9705320 - 32° 58' 13.91"
Longitude (West):	117.2377390 - 117° 14' 15.86''
Universal Tranverse Mercator:	Zone 11
UTM X (Meters):	477783.5
UTM Y (Meters):	3647854.2
Elevation:	43 ft. above sea level

USGS TOPOGRAPHIC MAP ASSOCIATED WITH TARGET PROPERTY

Target Property Map: Version Date: 5622814 DEL MAR, CA 2012

Southwest Map: 5622846 DEL MAR OE W, CA Version Date: 2012

AERIAL PHOTOGRAPHY IN THIS REPORT

Portions of Photo from:	20140603
Source:	USDA

Target Property Address: 13860 EL CAMINO REAL SAN DIEGO, CA 92130

Click on Map ID to see full detail.

MAP	

MAP				RELATIVE	DIST (ft. & mi.)
ID	SITE NAME	ADDRESS	DATABASE ACRONYMS	ELEVATION	DIRECTION
1	SCHOOL SITE NO. 6	OLD EL CAMINO REAL	ENVIROSTOR, SCH, CERS	Higher	1949, 0.369, SE
2	FAIRBANKS/HIGHLANDS	CARMEL VALLEY ROAD/C	ENVIROSTOR, SCH	Lower	2583, 0.489, NNW
A3	NAVY DIRIGIBLE		ENVIROSTOR	Lower	4713, 0.893, WSW
A4	NAVY DIRIGIBLE BASE		UXO	Lower	4740, 0.898, WSW

TARGET PROPERTY SEARCH RESULTS

The target property was not listed in any of the databases searched by EDR.

DATABASES WITH NO MAPPED SITES

No mapped sites were found in EDR's search of available ("reasonably ascertainable ") government records either on the target property or within the search radius around the target property for the following databases:

STANDARD ENVIRONMENTAL RECORDS

Federal NPL site list

NPL	_ National Priority List
Proposed NPL	Proposed National Priority List Sites
NPL LIENS	- Federal Superfund Liens

Federal Delisted NPL site list

Delisted NPL_____ National Priority List Deletions

Federal CERCLIS list

FEDERAL FACILITY______ Federal Facility Site Information listing SEMS______ Superfund Enterprise Management System

Federal CERCLIS NFRAP site list

SEMS-ARCHIVE...... Superfund Enterprise Management System Archive

Federal RCRA CORRACTS facilities list

CORRACTS..... Corrective Action Report

Federal RCRA non-CORRACTS TSD facilities list

RCRA-TSDF..... RCRA - Treatment, Storage and Disposal

Federal RCRA generators list

RCRA-LQG	RCRA - Large Quantity Generators
RCRA-SQG	RCRA - Small Quantity Generators
RCRA-VSQG	RCRA - Very Small Quantity Generators (Formerly Conditionally Exempt Small Quantity
	Generators)

Federal institutional controls / engineering controls registries

LUCIS...... Land Use Control Information System

US ENG CONTROLS	Engineering Controls Sites List
US INST CONTROLS	Institutional Controls Sites List

Federal ERNS list

ERNS_____ Emergency Response Notification System

State- and tribal - equivalent NPL

RESPONSE..... State Response Sites

State and tribal landfill and/or solid waste disposal site lists

SWF/LF_____ Solid Waste Information System

State and tribal leaking storage tank lists

LUST	Geotracker's Leaking Underground Fuel Tank Report
SAN DIEGO CO. SAM	
	Leaking Underground Storage Tanks on Indian Land
CPS-SLIC	

State and tribal registered storage tank lists

FEMA UST	Underground Storage Tank Listing
UST	_ Active UST Facilities
AST	Aboveground Petroleum Storage Tank Facilities
INDIAN UST	. Underground Storage Tanks on Indian Land

State and tribal voluntary cleanup sites

State and tribal Brownfields sites

BROWNFIELDS..... Considered Brownfieds Sites Listing

ADDITIONAL ENVIRONMENTAL RECORDS

Local Brownfield lists

US BROWNFIELDS..... A Listing of Brownfields Sites

Local Lists of Landfill / Solid Waste Disposal Sites

WMUDS/SWAT	Waste Management Unit Database
SWRCY	Recycler Database
	Registered Waste Tire Haulers Listing
INDIAN ODI	Report on the Status of Open Dumps on Indian Lands
ODI	
	Torres Martinez Reservation Illegal Dump Site Locations
IHS OPEN DUMPS	Open Dumps on Indian Land

Local Lists of Hazardous waste / Contaminated Sites

US HIST CDL..... Delisted National Clandestine Laboratory Register

HIST Cal-Sites	
SCH	. School Property Evaluation Program
CDL	Clandestine Drug Labs
San Diego Co. HMMD	Hazardous Materials Management Division Database
Toxic Pits	Toxic Pits Cleanup Act Sites
CERS HAZ WASTE	CERS HAZ WASTE
US CDL	National Clandestine Laboratory Register
PFAS	PFAS Contamination Site Location Listing

Local Lists of Registered Storage Tanks

SWEEPS UST	. SWEEPS UST Listing
HIST UST	Hazardous Substance Storage Container Database
CA FID UST	- Facility Inventory Database
CERS TANKS	California Environmental Reporting System (CERS) Tanks

Local Land Records

LIENS	Environmental Liens Listing
LIENS 2	
DEED	Deed Restriction Listing

Records of Emergency Release Reports

HMIRS	Hazardous Materials Information Reporting System
	California Hazardous Material Incident Report System
LDS.	Land Disposal Sites Listing
MCS	Military Cleanup Sites Listing
SPILLS 90	. SPILLS 90 data from FirstSearch

Other Ascertainable Records

SCRD DRYCLEANERSState Coalition for Remediation of Drycleaners Listing US FIN ASSURFinancial Assurance Information EPA WATCH LISTEPA WATCH LIST 2020 COR ACTION2020 Corrective Action Program List TSCAToxic Substances Control Act TRISSection 7 Tracking Systems RODRecords Of Decision RMPRisk Management Plans RAATSRCRA Administrative Action Tracking System
2020 COR ACTION 2020 Corrective Action Program List TSCA Toxic Substances Control Act TRIS Toxic Chemical Release Inventory System SSTS Section 7 Tracking Systems ROD Records Of Decision RMP Risk Management Plans
TSCA
TRIS Toxic Chemical Release Inventory System SSTS Section 7 Tracking Systems ROD Records Of Decision RMP Risk Management Plans
SSTS Section 7 Tracking Systems ROD Records Of Decision RMP Risk Management Plans
RODRecords Of Decision RMPRisk Management Plans
RMP Risk Management Plans
RAATS RCRA Administrative Action Tracking System
PRPPotentially Responsible Parties
PADS PCB Activity Database System
ICIS Integrated Compliance Information System
FTTS FIFRA/ TSCA Tracking System - FIFRA (Federal Insecticide, Fungicide, & Rodenticide
Act)/TSCA (Toxic Substances Control Act)
Act)/TSCA (Toxic Substances Control Act) MLTS Material Licensing Tracking System
COAL ASH DOE Steam-Electric Plant Operation Data
COAL ASH EPA Coal Combustion Residues Surface Impoundments List
PCB TRANSFORMER PCB Transformer Registration Database
RADINFO Radiation Information Database

	_ FIFRA/TSCA Tracking System Administrative Case Listing
DOT OPS	Incident and Accident Data
	Superfund (CERCLA) Consent Decrees
INDIAN RESERV	_ Indian Reservations
	Formerly Utilized Sites Remedial Action Program
UMTRA	Uranium Mill Tailings Sites
LEAD SMELTERS	Lead Smelter Sites
	Aerometric Information Retrieval System Facility Subsystem
US MINES	
ABANDONED MINES	
	. Facility Index System/Facility Registry System
	Learning muex System/Facility Registry System
	- Hazardous Waste Compliance Docket Listing
	Enforcement & Compliance History Information
	EPA Fuels Program Registered Listing
CA BOND EXP. PLAN	Bond Expenditure Plan
	Cortese" Hazardous Waste & Substances Sites List
CUPA Listings	_ CUPA Resources List
DRYCLEANERS	
EMI	
ENF	Enforcement Action Listing
Financial Assurance	Financial Assurance Information Listing
HAZNET	Facility and Manifest Data
ICE	
HIST CORTESE	Hazardous Waste & Substance Site List
	EnviroStor Permitted Facilities Listing
	Registered Hazardous Waste Transporter Database
MINES	
	_ Medical Waste Management Program Listing
NPDES.	NDDES Dermite Listing
	Pesticide Regulation Licenses Listing
	Certified Processors Database
Notify 65	Proposition 65 Percende
WASTEWATER PITS	
WDS	Waste Discharge System
WIP	Well Investigation Program Case List
	_ MILITARY PRIV SITES (GEOTRACKER)
	PROJECT (GEOTRACKER)
	Waste Discharge Requirements Listing
SAN DIEGO CO LOP	Local Oversight Program Listing
	California Integrated Water Quality System
CERS	_ CERS
NON-CASE INFO	NON-CASE INFO (GEOTRACKER)
OTHER OIL GAS	_ OTHER OIL & GAS (GEOTRACKER)
	PROD WATER PONDS (GEOTRACKER)
SAMPLING POINT	SAMPLING POINT (GEOTRACKER)
	Well Stimulation Project (GEOTRACKER)
MINES MRDS	_ Mineral Resources Data System
HWTS	Hazardous Waste Tracking System

EDR HIGH RISK HISTORICAL RECORDS

EDR Exclusive Records

EDR MGP..... EDR Proprietary Manufactured Gas Plants

EDR Hist Auto_____ EDR Exclusive Historical Auto Stations EDR Hist Cleaner_____ EDR Exclusive Historical Cleaners

EDR RECOVERED GOVERNMENT ARCHIVES

Exclusive Recovered Govt. Archives

RGA LF_____ Recovered Government Archive Solid Waste Facilities List RGA LUST_____ Recovered Government Archive Leaking Underground Storage Tank

SURROUNDING SITES: SEARCH RESULTS

Surrounding sites were identified in the following databases.

Elevations have been determined from the USGS Digital Elevation Model and should be evaluated on a relative (not an absolute) basis. Relative elevation information between sites of close proximity should be field verified. Sites with an elevation equal to or higher than the target property have been differentiated below from sites with an elevation lower than the target property. Page numbers and map identification numbers refer to the EDR Radius Map report where detailed data on individual sites can be reviewed.

Sites listed in **bold italics** are in multiple databases.

Unmappable (orphan) sites are not considered in the foregoing analysis.

STANDARD ENVIRONMENTAL RECORDS

State- and tribal - equivalent CERCLIS

ENVIROSTOR: The Department of Toxic Substances Control's (DTSC's) Site Mitigation and Brownfields Reuse Program's (SMBRP's) EnviroStor database identifes sites that have known contamination or sites for which there may be reasons to investigate further. The database includes the following site types: Federal Superfund sites (National Priorities List (NPL)); State Response, including Military Facilities and State Superfund; Voluntary Cleanup; and School sites. EnviroStor provides similar information to the information that was available in CalSites, and provides additional site information, including, but not limited to, identification of formerly-contaminated properties that have been released for reuse, properties where environmental deed restrictions have been recorded to prevent inappropriate land uses, and risk characterization information that is used to assess potential impacts to public health and the environment at contaminated sites.

A review of the ENVIROSTOR list, as provided by EDR, and dated 07/27/2020 has revealed that there are 3 ENVIROSTOR sites within approximately 1 mile of the target property.

Equal/Higher Elevation	Address	Direction / Distance	Map ID	Page	
SCHOOL SITE NO. 6OLD EL CAMINO RFacility Id: 37010013Status: Inactive - Withdrawn		REAL SE 1/4 - 1/2 (0.369 mi.)		9	
Lower Elevation	Address	Direction / Distance	Map ID	Page	
FAIRBANKS/HIGHLANDS Facility Id: 37010011 Status: No Further Action	CARMEL VALLEY ROAD/C	NNW 1/4 - 1/2 (0.489 mi.)	2	11	
NAVY DIRIGIBLE		WSW 1/2 - 1 (0.893 mi.)	A3	15	

Facility Id: 80000918 Status: Inactive - Needs Evaluation

ADDITIONAL ENVIRONMENTAL RECORDS

Other Ascertainable Records

UXO: A listing of unexploded ordnance site locations

A review of the UXO list, as provided by EDR, and dated 12/31/2018 has revealed that there is 1 UXO site within approximately 1 mile of the target property.

Lower Elevation	Address	Direction / Distance	Map ID	Page
NAVY DIRIGIBLE BASE		WSW 1/2 - 1 (0.898 mi.)	A4	16

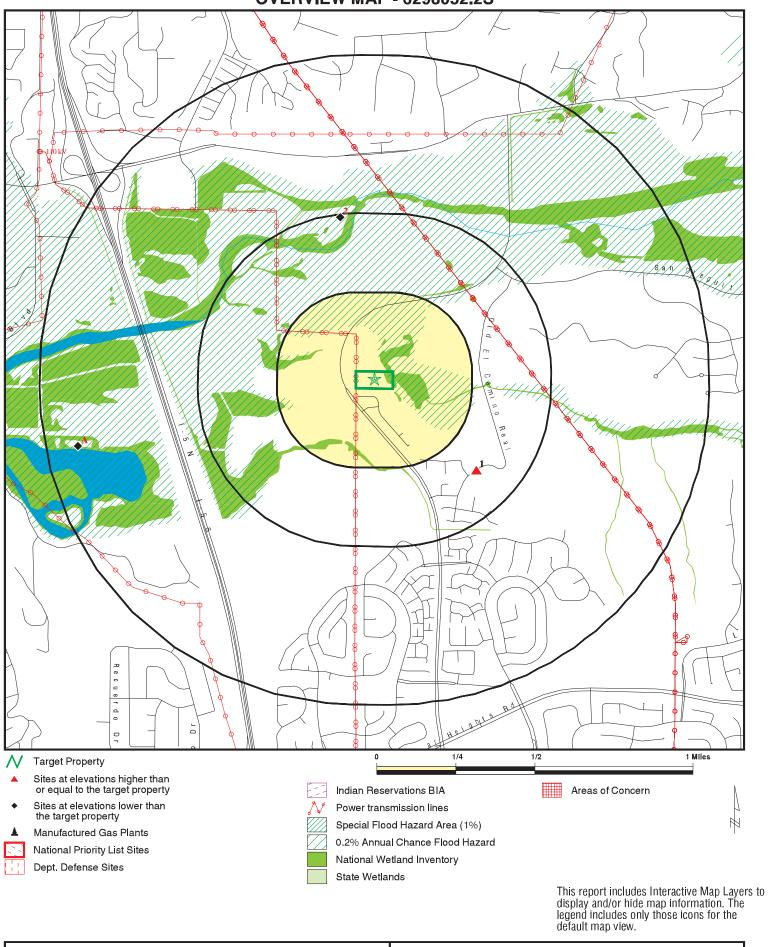
Due to poor or inadequate address information, the following sites were not mapped. Count: 10 records.

Site Name

EL CAMINO REAL DERBY DOWNS RD 1100 EL CAMINO REAL EL CAMINO REAL EL CAMINO REAL ARROYO SORRENTO E EL CAMINO REAL ARROYO SORRENTO E EL CAMINO REAL N VALLEY CNTR VALLEY CENTRE DR EL CAMINO SHELL- EL CAMINO REAL EL CAMINO RENTAL EL CAMINO REAL WIDENING LESLIE FARMS INC Database(s)

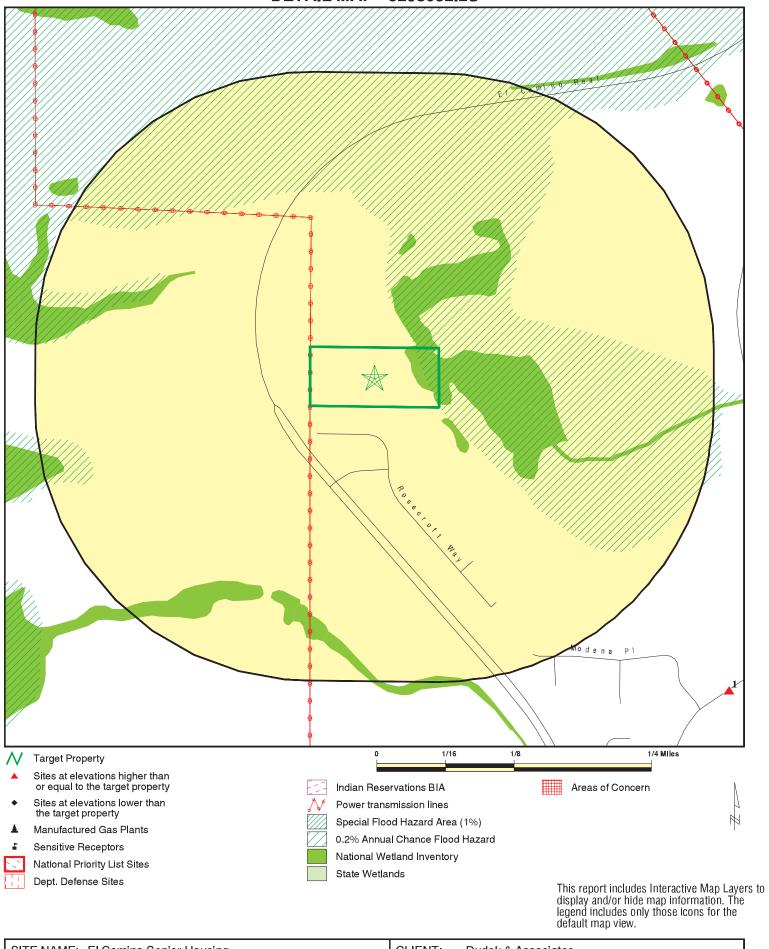
CIWQS CIWQS CIWQS CIWQS CIWQS CIWQS RGA LUST RGA LUST NPDES San Diego Co. HMMD

OVERVIEW MAP - 6298052.2S



			Dudek & Associates Xiomara Rosenblatt
474 0010			6298052.2s
_AT/LONG:	32.970532 / 117.237739	DATE:	December 10, 2020

DETAIL MAP - 6298052.2S



ADDRESS: 13860 El Camino Real San Diego CA 92130	CLIENT: Dudek & Associates CONTACT: Xiomara Rosenblatt INQUIRY #: 6298052.2s DATE: December 10, 2020 7:57 pm
---	---

Database	Search Distance (Miles)	Target Property	< 1/8	1/8 - 1/4	1/4 - 1/2	1/2 - 1	>1	Total Plotted
STANDARD ENVIRONMEN	TAL RECORDS							
Federal NPL site list								
NPL Proposed NPL NPL LIENS	1.000 1.000 1.000		0 0 0	0 0 0	0 0 0	0 0 0	NR NR NR	0 0 0
Federal Delisted NPL sit	te list							
Delisted NPL	1.000		0	0	0	0	NR	0
Federal CERCLIS list								
FEDERAL FACILITY SEMS	0.500 0.500		0 0	0 0	0 0	NR NR	NR NR	0 0
Federal CERCLIS NFRA	P site list							
SEMS-ARCHIVE	0.500		0	0	0	NR	NR	0
Federal RCRA CORRAC	TS facilities li	st						
CORRACTS	1.000		0	0	0	0	NR	0
Federal RCRA non-COR	RACTS TSD f	acilities list						
RCRA-TSDF	0.500		0	0	0	NR	NR	0
Federal RCRA generators list								
RCRA-LQG RCRA-SQG RCRA-VSQG	0.250 0.250 0.250		0 0 0	0 0 0	NR NR NR	NR NR NR	NR NR NR	0 0 0
Federal institutional controls / engineering controls registries								
	0.500		0	0	0	NR	NR	0
US ENG CONTROLS US INST CONTROLS	0.500 0.500		0 0	0 0	0 0	NR NR	NR NR	0 0
Federal ERNS list								
ERNS	0.001		0	NR	NR	NR	NR	0
State- and tribal - equiva	alent NPL							
RESPONSE	1.000		0	0	0	0	NR	0
State- and tribal - equiva	alent CERCLIS	5						
ENVIROSTOR	1.000		0	0	2	1	NR	3
State and tribal landfill a solid waste disposal site								
SWF/LF	0.500		0	0	0	NR	NR	0
State and tribal leaking	storage tank l	ists						
LUST	0.500		0	0	0	NR	NR	0

Database	Search Distance (Miles)	Target Property	< 1/8	1/8 - 1/4	1/4 - 1/2	1/2 - 1	> 1	Total Plotted
SAN DIEGO CO. SAM INDIAN LUST CPS-SLIC	0.500 0.500 0.500		0 0 0	0 0 0	0 0 0	NR NR NR	NR NR NR	0 0 0
State and tribal registere	ed storage ta	nk lists						
FEMA UST UST AST INDIAN UST	0.250 0.250 0.250 0.250		0 0 0	0 0 0 0	NR NR NR NR	NR NR NR NR	NR NR NR NR	0 0 0 0
State and tribal voluntar	ry cleanup sit	es						
INDIAN VCP VCP	0.500 0.500		0 0	0 0	0 0	NR NR	NR NR	0 0
State and tribal Brownfie	elds sites							
BROWNFIELDS	0.500		0	0	0	NR	NR	0
ADDITIONAL ENVIRONMEN	NTAL RECORD	s						
		-						
Local Brownfield lists								
US BROWNFIELDS	0.500		0	0	0	NR	NR	0
Local Lists of Landfill / S Waste Disposal Sites	Solid							
WMUDS/SWAT SWRCY HAULERS INDIAN ODI ODI DEBRIS REGION 9 IHS OPEN DUMPS	0.500 0.500 0.001 0.500 0.500 0.500 0.500		0 0 0 0 0 0	0 0 NR 0 0 0 0	0 0 NR 0 0 0 0	NR NR NR NR NR NR	NR NR NR NR NR NR	0 0 0 0 0 0
Local Lists of Hazardous Contaminated Sites	s waste /							
US HIST CDL HIST Cal-Sites SCH CDL San Diego Co. HMMD Toxic Pits CERS HAZ WASTE US CDL PFAS	0.001 1.000 0.250 0.001 0.001 1.000 0.250 0.001 0.500		0 0 0 0 0 0 0 0 0 0	NR 0 NR 0 0 NR 0 0 0 0	NR 0 NR NR 0 NR 0 NR 0	NR 0 NR NR 0 NR NR NR	NR NR NR NR NR NR NR NR	0 0 0 0 0 0 0 0 0 0
Local Lists of Registered	d Storage Tai	nks						
SWEEPS UST HIST UST CA FID UST CERS TANKS	0.250 0.250 0.250 0.250		0 0 0	0 0 0 0	NR NR NR NR	NR NR NR NR	NR NR NR NR	0 0 0 0
Local Land Records								
LIENS	0.001		0	NR	NR	NR	NR	0

Database	Search Distance (Miles)	Target Property	< 1/8	1/8 - 1/4	1/4 - 1/2	1/2 - 1	> 1	Total Plotted
LIENS 2 DEED	0.001 0.500		0 0	NR 0	NR 0	NR NR	NR NR	0 0
Records of Emergency R	Release Repo	rts						
HMIRS CHMIRS LDS MCS SPILLS 90	0.001 0.001 0.001 0.001 0.001		0 0 0 0	NR NR NR NR NR	NR NR NR NR NR	NR NR NR NR NR	NR NR NR NR NR	0 0 0 0
Other Ascertainable Rec	ords							
RCRA NonGen / NLR FUDS DOD SCRD DRYCLEANERS US FIN ASSUR EPA WATCH LIST 2020 COR ACTION TSCA TRIS SSTS ROD RMP RAATS PRP PADS ICIS FTTS MLTS COAL ASH DOE COAL ASH DOE COAL ASH DOE COAL ASH EPA PCB TRANSFORMER RADINFO HIST FTTS DOT OPS CONSENT INDIAN RESERV FUSRAP UMTRA LEAD SMELTERS US AIRS US AIRS US MINES ABANDONED MINES FINDS DOCKET HWC	0.250 1.000 0.500 0.001 0.250 0.001 0			0 0 0 0 RR 0 RR 0 R RR RR RR R 0 RR RR 0 0 0 0 0 RR 0 0 RR 0 RR RR	NR 0 0 0 RR RR R 0 RR RR RR RR R 0 RR RR	NR 0 0 NR NR NR 0 NR	NR N	
ECHO UXO FUELS PROGRAM CA BOND EXP. PLAN Cortese CUPA Listings	0.001 1.000 0.250 1.000 0.500 0.250		0 0 0 0 0	NR 0 0 0 0 0	NR 0 NR 0 NR	NR 1 NR 0 NR NR	NR NR NR NR NR	0 1 0 0 0

Database	Search Distance (Miles)	Target Property	< 1/8	1/8 - 1/4	1/4 - 1/2	1/2 - 1	> 1	Total Plotted
			< 1/0	1/0 - 1/4	1/4 - 1/2	1/2 - 1		Tiotteu
DRYCLEANERS	0.250		0	0	NR	NR	NR	0
EMI	0.001		Õ	NR	NR	NR	NR	Õ
ENF	0.001		0	NR	NR	NR	NR	0
Financial Assurance	0.001		0	NR	NR	NR	NR	0
HAZNET	0.001		0	NR	NR	NR	NR	0
ICE	0.001		0	NR	NR	NR	NR	0
HIST CORTESE	0.500		0	0	0	NR	NR	0
HWP	1.000		0	0	0	0	NR	0
HWT	0.250		0	0	NR	NR	NR	0
MINES	0.250		0	0	NR	NR	NR	0
MWMP	0.250		0	0	NR	NR	NR	0
NPDES	0.001		0	NR	NR	NR	NR	0
PESTLIC	0.001		0	NR	NR	NR	NR	0
PROC	0.500		0	0	0	NR	NR	0
Notify 65	1.000		0	0	0	0	NR	0
UIC	0.001		0	NR	NR	NR	NR	0
	0.001		0	NR	NR	NR NR	NR	0
WASTEWATER PITS WDS	0.500		0	0 NR	0 NR	NR	NR NR	0
WIP	0.001 0.250		0 0	0	NR	NR	NR	0 0
MILITARY PRIV SITES	0.230		0	NR	NR	NR	NR	0
PROJECT	0.001		0	NR	NR	NR	NR	0
WDR	0.001		0	NR	NR	NR	NR	0
SAN DIEGO CO LOP	0.001		0	NR	NR	NR	NR	Õ
CIWQS	0.001		0	NR	NR	NR	NR	0 0
CERS	0.001		Õ	NR	NR	NR	NR	Õ
NON-CASE INFO	0.001		Õ	NR	NR	NR	NR	Õ
OTHER OIL GAS	0.001		Ō	NR	NR	NR	NR	0
PROD WATER PONDS	0.001		Ō	NR	NR	NR	NR	Ō
SAMPLING POINT	0.001		0	NR	NR	NR	NR	0
WELL STIM PROJ	0.001		0	NR	NR	NR	NR	0
MINES MRDS	0.001		0	NR	NR	NR	NR	0
HWTS	TP		NR	NR	NR	NR	NR	0
EDR HIGH RISK HISTORICAL RECORDS								
EDR Exclusive Records								
EDR MGP	1.000		0	0	0	0	NR	0
EDR Hist Auto	0.125		0	NR	NR	NR	NR	0
EDR Hist Cleaner	0.125		0	NR	NR	NR	NR	0
EDR RECOVERED GOVERN	MENT ARCHIV	/ES						
Exclusive Recovered Go	vt. Archives							
RGA LF	0.001		0	NR	NR	NR	NR	0
RGA LUST	0.001		0	NR	NR	NR	NR	0
- Totals		0	0	0	2	2	0	4

	Search							
Database	Distance (Miles)	Target Property	< 1/8	1/8 - 1/4	1/4 - 1/2	1/2 - 1	> 1	Total Plotted
	(.,, .			

NOTES:

TP = Target Property

NR = Not Requested at this Search Distance

Sites may be listed in more than one database

Database(s)

EDR ID Number EPA ID Number

1 SE 1/4-1/2 0.369 mi. 1949 ft.	SCHOOL SITE NO. 6 OLD EL CAMINO REAL SAN DIEGO, CA 92130		ENVIROSTOR SCH CERS	S107737297 N/A
	ENVIROSTOR: Name: Address: City,State,Zip: Facility ID: Status: Status Date: Site Code: Site Type: Site Type Detailed: Acres: NPL: Regulatory Agencies: Lead Agency: Program Manager: Supervisor: Division Branch: Assembly: Senate: Special Program: Restricted Use: Site Mgmt Req: Funding: Latitude: Longitude: APN: Past Use: Potential COC: Confirmed COC: Potential Description: Alias Name: Alias Type: Alias Name: Ali			
	Completed Area Name: Completed Sub Area Na Completed Document Ty Completed Date:	•		

Database(s)

EDR ID Number EPA ID Number

SCHOOL SITE NO. 6 (Continued)

Comments:	Not reported
Future Area Name:	Not reported
Future Sub Area Name:	Not reported
Future Document Type:	Not reported
Future Due Date:	Not reported
Schedule Area Name:	Not reported
Schedule Sub Area Name:	Not reported
Schedule Document Type:	Not reported
Schedule Due Date:	Not reported
Schedule Revised Date:	Not reported

SCH:

SCHOOL SITE NO. 6 Name: Address: OLD EL CAMINO REAL SAN DIEGO, CA 92130 City,State,Zip: Facility ID: 37010013 Site Type: School Investigation Site Type Detail: School Site Mgmt. Req.: NONE SPECIFIED Acres: 10 National Priorities List: NO SMBRP Cleanup Oversight Agencies: SMBRP Lead Agency: DTSC - Site Cleanup Program Lead Agency Description: Project Manager: Not reported Supervisor: * Rebecca Chou Southern California Schools & Brownfields Outreach Division Branch: Site Code: 404136 Assembly: 77 Senate: 39 Special Program Status: Not reported Status: Inactive - Withdrawn Status Date: 09/22/2000 NO Restricted Use: Funding: School District Latitude: 32.96639 -117.2321 Longitude: APN: NONE SPECIFIED Past Use: AGRICULTURAL - ROW CROPS Potential COC: NONE SPECIFIED Confirmed COC: NONE SPECIFIED NONE SPECIFIED Potential Description: OLD EL CAMINO REAL Alias Name: Alias Type: Alternate Name SCHOOL SITE NO. 6 (PROPOSED) Alias Name: Alias Type: Alternate Name SOLANA BEACH SD-PROPOSED SCHOOL #6 Alias Name: Alias Type: Alternate Name Alias Name: SOLANO BEACH SCHOOL DISTRICT Alias Type: Alternate Name Alias Name: 404136 Alias Type: Project Code (Site Code) Alias Name: 37010013 Alias Type: Envirostor ID Number

MAP FINDINGS

Database(s)

EDR ID Number EPA ID Number

SCHOOL SITE NO. 6 (Continued)

S107737297

	-	
	Completed Info: Completed Area Name: Completed Sub Area Name Completed Document Type Completed Date: Comments:	•
	Completed Area Name: Completed Sub Area Name Completed Document Type Completed Date: Comments:	•
	Future Area Name: Future Sub Area Name: Future Document Type: Future Due Date: Schedule Area Name: Schedule Sub Area Name: Schedule Document Type: Schedule Due Date: Schedule Revised Date:	Not reported Not reported Not reported Not reported Not reported Not reported Not reported Not reported Not reported
	CERS: Name: Address: City,State,Zip: Site ID: CERS ID: CERS Description:	SCHOOL SITE NO. 6 OLD EL CAMINO REAL SAN DIEGO, CA 92130 342765 37010013 School Investigation
	Affiliation: Affiliation Type Desc: Entity Name: Entity Title: Affiliation Address: Affiliation City: Affiliation Country: Affiliation Zip: Affiliation Phone:	Supervisor * Rebecca Chou Not reported Not reported Not reported Not reported Not reported Not reported
2 NNW 1/4-1/2 0.489 mi. 2583 ft.	FAIRBANKS/HIGHLANDS MIDI CARMEL VALLEY ROAD/CAMI SAN DIEGO, CA 92130	
Relative: Lower Actual: 12 ft.	Address:CCity,State,Zip:SFacility ID:3Status:NStatus Date:0	AIRBANKS/HIGHLANDS MIDDLE SCHOOL NO. 6 ARMEL VALLEY ROAD/CAMINO RUIZ AN DIEGO, CA 92130-2545 7010011 Io Further Action 4/02/2001 04119

S107736312

N/A

ENVIROSTOR SCH

Database(s)

EDR ID Number EPA ID Number

FAIRBANKS/HIGHLANDS MIDDLE SCHOOL NO. 6 (Continued)

			(
	Site Type:	Sch	ool Investigation
	Site Type Detailed:	Sch	lool
	Acres:	27	
	NPL:	NO	
	Regulatory Agencies:		BRP
	Lead Agency:		BRP
	Program Manager:		reported
	Supervisor:	Jav	ier Hinojosa
	Division Branch:		thern California Schools & Brownfields Outreach
	Assembly:	77	
	Senate:	39	
	Special Program:		reported
	Restricted Use:	NO	
	Site Mgmt Req:	-	NE SPECIFIED
	Funding:		ool District
	Latitude:	32.9	
	Longitude:		7.2396
	APN:		NE SPECIFIED
	Past Use:		RICULTURAL - ROW CROPS
	Potential COC:		palt Selenium
	Confirmed COC:		NE SPECIFIED
	Potential Description:	SO	
	Alias Name:		FAIRBANKS/HIGHLANDS MID. SCH. #6 (PROP)
	Alias Type:		
	Alias Name:		MIDDLE SCH. #6-TORREY HIGHLANDS (PROP)
	Alias Type:		Alternate Name
	Alias Name:		MIDDLE SCHOOL NO. 6 - TORREY HIGHLANDS
	Alias Type:		
	Alias Name:		POWAY UNIFIED SCHOOL DISTRICT
	Alias Type:		
	Alias Name:		POWAY USD-MID SCH #6/FAIRBANKS HIGHL/CDE
	Alias Type:		
	Alias Name:		POWAY USD/MID SCH#6-TORREY HIGHLANDS/VCA Alternate Name
	Alias Type: Alias Name:		404083
	Alias Type:		
	Alias Type. Alias Name:		Project Code (Site Code) 404119
	Alias Type:		Project Code (Site Code)
	Alias Name:		37010011
	Alias Type:		Envirostor ID Number
	Allas Type.		
С	ompleted Info:		
	Completed Area Name:		PROJECT WIDE
	Completed Sub Area Na		Not reported
	Completed Document Ty	/pe:	
	Completed Date:		04/02/2001
	Comments:		Not reported
	Completed Area Name:		PROJECT WIDE
	Completed Sub Area Na		Not reported
	Completed Document Ty	pe.	Phase 1
	Completed Date: Comments:		05/03/2000
	Comments:		Not reported
	Completed Area Name:		PROJECT WIDE
	Completed Sub Area Na	me.	Not reported
	Completed Sub Area Na Completed Document Ty		Preliminary Endangerment Assessment Workplan
	Completed Date:	P0.	10/18/2000
	Completed Dute.		

EDR ID Number Database(s) EPA ID Number

FAIRBANKS/HIGHLANDS MIDDLE SCHOOL NO. 6 (Continued) Comments: DTSC comments to approve the DTSC Workplan

Completed Area Name:	PROJECT WIDE
Completed Sub Area Name:	Not reported
Completed Document Type:	Other Report
Completed Date:	02/11/2002
Comments:	Mitigated Negative Declaration
Completed Area Name:	PROJECT WIDE
Completed Sub Area Name:	Not reported
Completed Document Type:	Environmental Oversight Agreement
Completed Date:	08/02/2000
Comments:	Not reported

Completed Area Name:	PROJECT WIDE
Completed Sub Area Name:	Not reported
Completed Document Type:	Cost Recovery Closeout Memo
Completed Date:	05/23/2002
Comments:	Not reported

Future Area Name: Future Sub Area Name:	Not reported Not reported
Future Document Type:	Not reported
Future Due Date:	Not reported
Schedule Area Name:	Not reported
Schedule Sub Area Name:	Not reported
Schedule Document Type:	Not reported
Schedule Due Date:	Not reported
Schedule Revised Date:	Not reported

SCH:

	Name: Address: City,State,Zip: Facility ID: Site Type: Site Type Detail: Site Mgmt. Req.: Acres: National Priorities List: Cleanup Oversight Agencies: Lead Agency: Lead Agency: Lead Agency Description: Project Manager: Supervisor: Division Branch: Site Code: Assembly: Senate: Special Program Status: Status: Status Date: Restricted Use: Funding: Latitude:	SMBRP DTSC - Site Cleanup Program Not reported Javier Hinojosa Southern California Schools & Brownfields Outreach 404119 77 39 Not reported No Further Action 04/02/2001 NO School District 32.978
Longitude: -117.2396	Longitude:	-117.2396

Database(s)

EDR ID Number EPA ID Number

FAIRBANKS/HIGHLANDS MIDDLE SCHOOL NO. 6 (Continued)

AIRBANKS/HIGHLANDS MIDDLE SCHOOL NO. 6 (Continued)		
APN:	NONE SPECIFIED	
Past Use:	AGRICULTURAL - ROW CROPS	
Potential COC:	Cobalt, Cobalt, Selenium	
Confirmed COC:	NONE SPECIFIED	
Potential Description:	SOIL	
Alias Name:	FAIRBANKS/HIGHLANDS MID. SCH. #6 (PROP)	
Alias Type:	Alternate Name	
Alias Name:	MIDDLE SCH. #6-TORREY HIGHLANDS (PROP)	
Alias Type:	Alternate Name	
Alias Name:	MIDDLE SCHOOL NO. 6 - TORREY HIGHLANDS	
Alias Type:	Alternate Name	
Alias Name:	POWAY UNIFIED SCHOOL DISTRICT	
Alias Type:	Alternate Name	
Alias Name:	POWAY USD-MID SCH #6/FAIRBANKS HIGHL/CDE	
Alias Type:	Alternate Name	
Alias Name:	POWAY USD/MID SCH#6-TORREY HIGHLANDS/VCA	
Alias Type:	Alternate Name	
Alias Name:	404083 Device the Code (Cite Code)	
Alias Type:	Project Code (Site Code)	
Alias Name: Alias Type:	404119 Project Code (Site Code)	
Alias Name:	37010011	
Alias Type:	Envirostor ID Number	
Completed Info:		
Completed Area Name:	PROJECT WIDE	
Completed Sub Area Name:	Not reported	
Completed Document Type:	Preliminary Endangerment Assessment Report	
Completed Date:	04/02/2001	
Comments:	Not reported	
Completed Area Name:	PROJECT WIDE	
Completed Sub Area Name:	Not reported	
Completed Document Type:	Phase 1	
Completed Date:	05/03/2000	
Comments:	Not reported	
Completed Area Name:	PROJECT WIDE	
Completed Sub Area Name:	Not reported	
Completed Document Type:	Preliminary Endangerment Assessment Workplan	
Completed Date: Comments:	10/18/2000	
Comments.	DTSC comments to approve the DTSC Workplan	
Completed Area Name:	PROJECT WIDE	
Completed Sub Area Name:	Not reported	
Completed Document Type:	Other Report	
Completed Date:	02/11/2002	
Comments:	Mitigated Negative Declaration	
Completed Area Name:	PROJECT WIDE	
Completed Sub Area Name:	Not reported	
Completed Document Type:	Environmental Oversight Agreement	
Completed Date:	08/02/2000	
Comments:	Not reported	
Completed Area Name:	PROJECT WIDE	
Completed Sub Area Name:	Not reported	
Completed Document Type:	Cost Recovery Closeout Memo	
	-	

Database(s)

EDR ID Number EPA ID Number

S107736312

FAIRBANKS/HIGHLANDS MIDDLE SCHOOL NO. 6 (Continued)

Completed Date:	05/23/2002
Comments:	Not reported
Future Area Name:	Not use sets a
Future Area Name:	Not reported
Future Sub Area Name:	Not reported
Future Document Type:	Not reported
Future Due Date:	Not reported
Schedule Area Name:	Not reported
Schedule Sub Area Name:	Not reported
Schedule Document Type:	Not reported
Schedule Due Date:	Not reported
Schedule Revised Date:	Not reported

Alias Name:

Alias Type: Completed Info:

Completed Area Name:

				0407700000
A3 WSW	NAVY DIRIGIBLE		ENVIROSTOR	S107736862 N/A
1/2-1 0.893 mi.	DEL MAR, CA			
4713 ft.	Site 1 of 2 in cluster A			
Relative: Lower Actual: 15 ft.	ENVIROSTOR: Name: Address: City,State,Zip:	NAVY DIRIGIBLE Not reported DEL MAR, CA		
	Facility ID: Status: Status Date: Site Code: Site Type: Site Type Detailed: Acres: NPL: Regulatory Agencies: Lead Agency: Program Manager:	80000918 Inactive - Needs Evaluation 07/01/2005 Not reported Military Evaluation FUDS 0 NO SMBRP SMBRP Not reported		
	Supervisor: Division Branch: Assembly: Senate: Special Program: Restricted Use: Site Mgmt Req: Funding: Latitude: Longitude: APN: Past Use: Potential COC: Confirmed COC: Potential Description:	Not reported Douglas Bautista Cleanup Cypress 78 39 Not reported NO NONE SPECIFIED DERA 32.9675 -117.2538 NONE SPECIFIED NONE SPECIFIED NONE SPECIFIED NONE SPECIFIED NONE SPECIFIED NONE SPECIFIED		
	Alias Name: Alias Type: Alias Name: Alias Type: Alias Name:	CA99799FA06000 Federal Facility ID J09CA7237 INPR		

80000918

Envirostor ID Number

PROJECT WIDE

Database(s)

EDR ID Number EPA ID Number

NAVY DIRIGIBLE (Continued)

Completed Sub Area Name: Completed Document Type: Completed Date: Comments:	Not reported Inventory Project Report (INPR) 09/29/1999 Not reported
Future Area Name:	Not reported
Future Sub Area Name:	Not reported
Future Document Type:	Not reported
Future Due Date:	Not reported
Schedule Area Name:	Not reported
Schedule Sub Area Name:	Not reported
Schedule Document Type:	Not reported
Schedule Due Date:	Not reported
Schedule Revised Date:	Not reported

A4 NAVY DIRIGIBLE BASE 5 ORDNANCE MAGAZINES WSW 1/2-1 DEL MAR, CA 0.898 mi.

Site 2 of 2 in cluster A

DoD Component: Installation Name:

UXO:

Name:

Address:

Address 2:

Site Type:

Latitude: Longitude:

City,State,Zip: Site ID:

4740 ft. Relative: Lower

Actual: 15 ft. FUDS NAVY DIRIGIBLE BASE NAVY DIRIGIBLE BASE 5 ORDNANCE MAGAZINES Not reported DEL MAR, CA 010EW Storage Area 32.967500 -117.253889

S107736862

UXO 1024714152 N/A

Count: 10 records.

ORPHAN SUMMARY

City	EDR ID	Site Name	Site Address	Zip	Database(s)
DEL MAR	S121636306	EL CAMINO REAL DERBY DOWNS RD	EL CAMINO REAL DERBY DOWNS RD		CIWQS
SAN DIEGO	S126214201	EL CAMINO REAL WIDENING	13800 BLOCK OF EL CAMINO REAL	92130	NPDES
SAN DIEGO	S114689066	SHELL- EL CAMINO REAL	2590 EL CAMINO REAL		RGA LUST
SAN DIEGO	S114613981	EL CAMINO RENTAL	5701 EL CAMINO REAL		RGA LUST
SAN DIEGO	S121612861	1100 EL CAMINO REAL	1100 EL CAMINO REAL	92130	CIWQS
SAN DIEGO	S121636315	EL CAMINO REAL	EL CAMINO REAL	92130	CIWQS
SAN DIEGO	S121636303	EL CAMINO REAL ARROYO SORRENTO	EL CAMINO REAL ARROYO SORRENTO	92130	CIWQS
SAN DIEGO	S106070154	LESLIE FARMS INC	EL CAMINO REAL & DER	92130	San Diego Co. HMMD
SAN DIEGO	S121635411	E EL CAMINO REAL N VALLEY CNTR	E EL CAMINO REAL N VALLEY CNTR	92130	CIWQS
SAN DIEGO	S121687996	VALLEY CENTRE DR EL CAMINO	VALLEY CENTRE DR EL CAMINO		CIWQS

To maintain currency of the following federal and state databases, EDR contacts the appropriate governmental agency on a monthly or quarterly basis, as required.

Number of Days to Update: Provides confirmation that EDR is reporting records that have been updated within 90 days from the date the government agency made the information available to the public.

STANDARD ENVIRONMENTAL RECORDS

Federal NPL site list

NPL: National Priority List

National Priorities List (Superfund). The NPL is a subset of CERCLIS and identifies over 1,200 sites for priority cleanup under the Superfund Program. NPL sites may encompass relatively large areas. As such, EDR provides polygon coverage for over 1,000 NPL site boundaries produced by EPA's Environmental Photographic Interpretation Center (EPIC) and regional EPA offices.

Date of Government Version: 10/28/2020 Date Data Arrived at EDR: 11/05/2020 Date Made Active in Reports: 11/25/2020 Number of Days to Update: 20 Source: EPA Telephone: N/A Last EDR Contact: 12/02/2020 Next Scheduled EDR Contact: 01/11/2021 Data Release Frequency: Quarterly

NPL Site Boundaries

Sources:

EPA's Environmental Photographic Interpretation Center (EPIC) Telephone: 202-564-7333

EPA Region 1 Telephone 617-918-1143

EPA Region 3 Telephone 215-814-5418

EPA Region 4 Telephone 404-562-8033

EPA Region 5 Telephone 312-886-6686

EPA Region 10 Telephone 206-553-8665 EPA Region 6 Telephone: 214-655-6659

EPA Region 7 Telephone: 913-551-7247

EPA Region 8 Telephone: 303-312-6774

EPA Region 9 Telephone: 415-947-4246

Proposed NPL: Proposed National Priority List Sites

A site that has been proposed for listing on the National Priorities List through the issuance of a proposed rule in the Federal Register. EPA then accepts public comments on the site, responds to the comments, and places on the NPL those sites that continue to meet the requirements for listing.

Date of Government Version: 10/28/2020 Date Data Arrived at EDR: 11/05/2020 Date Made Active in Reports: 11/25/2020 Number of Days to Update: 20 Source: EPA Telephone: N/A Last EDR Contact: 12/02/2020 Next Scheduled EDR Contact: 01/11/2021 Data Release Frequency: Quarterly

NPL LIENS: Federal Superfund Liens

Federal Superfund Liens. Under the authority granted the USEPA by CERCLA of 1980, the USEPA has the authority to file liens against real property in order to recover remedial action expenditures or when the property owner received notification of potential liability. USEPA compiles a listing of filed notices of Superfund Liens.

Date of Government Version: 10/15/1991 Date Data Arrived at EDR: 02/02/1994 Date Made Active in Reports: 03/30/1994 Number of Days to Update: 56 Source: EPA Telephone: 202-564-4267 Last EDR Contact: 08/15/2011 Next Scheduled EDR Contact: 11/28/2011 Data Release Frequency: No Update Planned

Federal Delisted NPL site list

Delisted NPL: National Priority List Deletions

The National Oil and Hazardous Substances Pollution Contingency Plan (NCP) establishes the criteria that the EPA uses to delete sites from the NPL. In accordance with 40 CFR 300.425.(e), sites may be deleted from the NPL where no further response is appropriate.

Date of Government Version: 10/28/2020 Date Data Arrived at EDR: 11/05/2020 Date Made Active in Reports: 11/25/2020 Number of Days to Update: 20 Source: EPA Telephone: N/A Last EDR Contact: 12/02/2020 Next Scheduled EDR Contact: 01/11/2021 Data Release Frequency: Quarterly

Federal CERCLIS list

FEDERAL FACILITY: Federal Facility Site Information listing

A listing of National Priority List (NPL) and Base Realignment and Closure (BRAC) sites found in the Comprehensive Environmental Response, Compensation and Liability Information System (CERCLIS) Database where EPA Federal Facilities Restoration and Reuse Office is involved in cleanup activities.

Date of Government Version: 04/03/2019 Date Data Arrived at EDR: 04/05/2019 Date Made Active in Reports: 05/14/2019 Number of Days to Update: 39 Source: Environmental Protection Agency Telephone: 703-603-8704 Last EDR Contact: 10/02/2020 Next Scheduled EDR Contact: 01/11/2021 Data Release Frequency: Varies

SEMS: Superfund Enterprise Management System

SEMS (Superfund Enterprise Management System) tracks hazardous waste sites, potentially hazardous waste sites, and remedial activities performed in support of EPA's Superfund Program across the United States. The list was formerly know as CERCLIS, renamed to SEMS by the EPA in 2015. The list contains data on potentially hazardous waste sites that have been reported to the USEPA by states, municipalities, private companies and private persons, pursuant to Section 103 of the Comprehensive Environmental Response, Compensation, and Liability Act (CERCLA). This dataset also contains sites which are either proposed to or on the National Priorities List (NPL) and the sites which are in the screening and assessment phase for possible inclusion on the NPL.

Date of Government Version: 10/28/2020 Date Data Arrived at EDR: 11/05/2020 Date Made Active in Reports: 11/25/2020 Number of Days to Update: 20 Source: EPA Telephone: 800-424-9346 Last EDR Contact: 12/02/2020 Next Scheduled EDR Contact: 01/25/2021 Data Release Frequency: Quarterly

Federal CERCLIS NFRAP site list

SEMS-ARCHIVE: Superfund Enterprise Management System Archive

SEMS-ARCHIVE (Superfund Enterprise Management System Archive) tracks sites that have no further interest under the Federal Superfund Program based on available information. The list was formerly known as the CERCLIS-NFRAP, renamed to SEMS ARCHIVE by the EPA in 2015. EPA may perform a minimal level of assessment work at a site while it is archived if site conditions change and/or new information becomes available. Archived sites have been removed and archived from the inventory of SEMS sites. Archived status indicates that, to the best of EPA's knowledge, assessment at a site has been completed and that EPA has determined no further steps will be taken to list the site on the National Priorities List (NPL), unless information indicates this decision was not appropriate or other considerations require a recommendation for listing at a later time. The decision does not necessarily mean that there is no hazard associated with a given site; it only means that. based upon available information, the location is not judged to be potential NPL site.

Date of Government Version: 10/28/2020 Date Data Arrived at EDR: 11/05/2020 Date Made Active in Reports: 11/25/2020 Number of Days to Update: 20

Source: EPA Telephone: 800-424-9346 Last EDR Contact: 12/02/2020 Next Scheduled EDR Contact: 01/25/2021 Data Release Frequency: Quarterly

Federal RCRA CORRACTS facilities list

CORRACTS: Corrective Action Report

CORRACTS identifies hazardous waste handlers with RCRA corrective action activity.

Date of Government Version: 06/15/2020	Source: EPA
Date Data Arrived at EDR: 06/22/2020	Telephone: 800-424-9346
Date Made Active in Reports: 09/17/2020	Last EDR Contact: 09/22/2020
Number of Days to Update: 87	Next Scheduled EDR Contact: 01/04/2021
	Data Release Frequency: Quarterly

Federal RCRA non-CORRACTS TSD facilities list

RCRA-TSDF: RCRA - Treatment, Storage and Disposal

RCRAInfo is EPA's comprehensive information system, providing access to data supporting the Resource Conservation and Recovery Act (RCRA) of 1976 and the Hazardous and Solid Waste Amendments (HSWA) of 1984. The database includes selective information on sites which generate, transport, store, treat and/or dispose of hazardous waste as defined by the Resource Conservation and Recovery Act (RCRA). Transporters are individuals or entities that move hazardous waste from the generator offsite to a facility that can recycle, treat, store, or dispose of the waste. TSDFs treat, store, or dispose of the waste.

Date of Government Version: 06/15/2020 Date Data Arrived at EDR: 06/22/2020 Date Made Active in Reports: 09/18/2020 Number of Days to Update: 88

Source: Environmental Protection Agency Telephone: (415) 495-8895 Last EDR Contact: 09/22/2020 Next Scheduled EDR Contact: 01/04/2021 Data Release Frequency: Quarterly

Federal RCRA generators list

RCRA-LQG: RCRA - Large Quantity Generators

RCRAInfo is EPA's comprehensive information system, providing access to data supporting the Resource Conservation and Recovery Act (RCRA) of 1976 and the Hazardous and Solid Waste Amendments (HSWA) of 1984. The database includes selective information on sites which generate, transport, store, treat and/or dispose of hazardous waste as defined by the Resource Conservation and Recovery Act (RCRA). Large quantity generators (LQGs) generate over 1,000 kilograms (kg) of hazardous waste, or over 1 kg of acutely hazardous waste per month.

Date of Government Version: 06/15/2020 Date Data Arrived at EDR: 06/22/2020 Date Made Active in Reports: 09/18/2020 Number of Days to Update: 88

Source: Environmental Protection Agency Telephone: (415) 495-8895 Last EDR Contact: 09/22/2020 Next Scheduled EDR Contact: 01/04/2021 Data Release Frequency: Quarterly

RCRA-SQG: RCRA - Small Quantity Generators

RCRAInfo is EPA's comprehensive information system, providing access to data supporting the Resource Conservation and Recovery Act (RCRA) of 1976 and the Hazardous and Solid Waste Amendments (HSWA) of 1984. The database includes selective information on sites which generate, transport, store, treat and/or dispose of hazardous waste as defined by the Resource Conservation and Recovery Act (RCRA). Small quantity generators (SQGs) generate between 100 kg and 1,000 kg of hazardous waste per month.

Date of Government Version: 06/15/2020 Date Data Arrived at EDR: 06/22/2020 Date Made Active in Reports: 09/18/2020 Number of Days to Update: 88 Source: Environmental Protection Agency Telephone: (415) 495-8895 Last EDR Contact: 09/22/2020 Next Scheduled EDR Contact: 01/04/2021 Data Release Frequency: Quarterly

RCRA-VSQG: RCRA - Very Small Quantity Generators (Formerly Conditionally Exempt Small Quantity Generators) RCRAInfo is EPA's comprehensive information system, providing access to data supporting the Resource Conservation and Recovery Act (RCRA) of 1976 and the Hazardous and Solid Waste Amendments (HSWA) of 1984. The database includes selective information on sites which generate, transport, store, treat and/or dispose of hazardous waste as defined by the Resource Conservation and Recovery Act (RCRA). Very small quantity generators (VSQGs) generate less than 100 kg of hazardous waste, or less than 1 kg of acutely hazardous waste per month.

Date of Government Version: 06/15/2020 Date Data Arrived at EDR: 06/22/2020 Date Made Active in Reports: 09/18/2020 Number of Days to Update: 88 Source: Environmental Protection Agency Telephone: (415) 495-8895 Last EDR Contact: 09/22/2020 Next Scheduled EDR Contact: 01/04/2021 Data Release Frequency: Quarterly

Federal institutional controls / engineering controls registries

LUCIS: Land Use Control Information System

LUCIS contains records of land use control information pertaining to the former Navy Base Realignment and Closure properties.

Date of Government Version: 08/06/2020Source: Department of the NavyDate Data Arrived at EDR: 08/21/2020Telephone: 843-820-7326Date Made Active in Reports: 11/11/2020Last EDR Contact: 11/05/2020Number of Days to Update: 82Next Scheduled EDR Contact: 02/22/2021Data Release Frequency: Varies

US ENG CONTROLS: Engineering Controls Sites List

A listing of sites with engineering controls in place. Engineering controls include various forms of caps, building foundations, liners, and treatment methods to create pathway elimination for regulated substances to enter environmental media or effect human health.

Date of Government Version: 10/28/2020	Source: Environmental Protection Agency
Date Data Arrived at EDR: 11/05/2020	Telephone: 703-603-0695
Date Made Active in Reports: 11/18/2020	Last EDR Contact: 11/05/2020
Number of Days to Update: 13	Next Scheduled EDR Contact: 03/08/2021
	Data Release Frequency: Varies

US INST CONTROLS: Institutional Controls Sites List

A listing of sites with institutional controls in place. Institutional controls include administrative measures, such as groundwater use restrictions, construction restrictions, property use restrictions, and post remediation care requirements intended to prevent exposure to contaminants remaining on site. Deed restrictions are generally required as part of the institutional controls.

Date of Government Version: 10/28/2020 Date Data Arrived at EDR: 11/05/2020 Date Made Active in Reports: 11/18/2020 Number of Days to Update: 13 Source: Environmental Protection Agency Telephone: 703-603-0695 Last EDR Contact: 11/05/2020 Next Scheduled EDR Contact: 03/08/2021 Data Release Frequency: Varies

Federal ERNS list

ERNS: Emergency Response Notification System

Emergency Response Notification System. ERNS records and stores information on reported releases of oil and hazardous substances.

Date of Government Version: 06/15/2020 Date Data Arrived at EDR: 06/22/2020 Date Made Active in Reports: 09/17/2020 Number of Days to Update: 87 Source: National Response Center, United States Coast Guard Telephone: 202-267-2180 Last EDR Contact: 09/22/2020 Next Scheduled EDR Contact: 01/04/2021 Data Release Frequency: Quarterly

State- and tribal - equivalent NPL

RESPONSE: State Response Sites

Identifies confirmed release sites where DTSC is involved in remediation, either in a lead or oversight capacity. These confirmed release sites are generally high-priority and high potential risk.

Date of Government Version: 07/27/2020	Source: Department of Toxic Substances Control
Date Data Arrived at EDR: 07/27/2020	Telephone: 916-323-3400
Date Made Active in Reports: 10/08/2020	Last EDR Contact: 10/26/2020
Number of Days to Update: 73	Next Scheduled EDR Contact: 02/08/2021
	Data Release Frequency: Quarterly

State- and tribal - equivalent CERCLIS

ENVIROSTOR: EnviroStor Database

The Department of Toxic Substances Control's (DTSC's) Site Mitigation and Brownfields Reuse Program's (SMBRP's) EnviroStor database identifes sites that have known contamination or sites for which there may be reasons to investigate further. The database includes the following site types: Federal Superfund sites (National Priorities List (NPL)); State Response, including Military Facilities and State Superfund; Voluntary Cleanup; and School sites. EnviroStor provides similar information to the information that was available in CalSites, and provides additional site information, including, but not limited to, identification of formerly-contaminated properties that have been released for reuse, properties where environmental deed restrictions have been recorded to prevent inappropriate land uses, and risk characterization information that is used to assess potential impacts to public health and the environment at contaminated sites.

Date of Government Version: 07/27/2020 Date Data Arrived at EDR: 07/27/2020 Date Made Active in Reports: 10/08/2020 Number of Days to Update: 73 Source: Department of Toxic Substances Control Telephone: 916-323-3400 Last EDR Contact: 10/26/2020 Next Scheduled EDR Contact: 02/08/2021 Data Release Frequency: Quarterly

State and tribal landfill and/or solid waste disposal site lists

SWF/LF (SWIS): Solid Waste Information System

Active, Closed and Inactive Landfills. SWF/LF records typically contain an inventory of solid waste disposal facilities or landfills. These may be active or i nactive facilities or open dumps that failed to meet RCRA Section 4004 criteria for solid waste landfills or disposal sites.

Date of Government Version: 05/11/2020 Date Data Arrived at EDR: 05/12/2020 Date Made Active in Reports: 07/27/2020 Number of Days to Update: 76 Source: Department of Resources Recycling and Recovery Telephone: 916-341-6320 Last EDR Contact: 11/10/2020 Next Scheduled EDR Contact: 02/22/2021 Data Release Frequency: Quarterly

State and tribal leaking storage tank lists

LUST REG 6V: Leaking Underground Storage Tar Leaking Underground Storage Tank locations	nk Case Listing s. Inyo, Kern, Los Angeles, Mono, San Bernardino counties.
Date of Government Version: 06/07/2005 Date Data Arrived at EDR: 06/07/2005 Date Made Active in Reports: 06/29/2005 Number of Days to Update: 22	Source: California Regional Water Quality Control Board Victorville Branch Office (6) Telephone: 760-241-7365 Last EDR Contact: 09/12/2011 Next Scheduled EDR Contact: 12/26/2011 Data Release Frequency: No Update Planned
Dorado, Fresno, Glenn, Kern, Kings, Lake, La	s Database s. Alameda, Alpine, Amador, Butte, Colusa, Contra Costa, Calveras, El assen, Madera, Mariposa, Merced, Modoc, Napa, Nevada, Placer, Plumas, stanislaus, Sutter, Tehama, Tulare, Tuolumne, Yolo, Yuba counties.
Date of Government Version: 07/01/2008 Date Data Arrived at EDR: 07/22/2008 Date Made Active in Reports: 07/31/2008 Number of Days to Update: 9	Source: California Regional Water Quality Control Board Central Valley Region (5) Telephone: 916-464-4834 Last EDR Contact: 07/01/2011 Next Scheduled EDR Contact: 10/17/2011 Data Release Frequency: No Update Planned
LUST REG 4: Underground Storage Tank Leak Lis Los Angeles, Ventura counties. For more curr Board's LUST database.	st rent information, please refer to the State Water Resources Control
Date of Government Version: 09/07/2004 Date Data Arrived at EDR: 09/07/2004 Date Made Active in Reports: 10/12/2004 Number of Days to Update: 35	Source: California Regional Water Quality Control Board Los Angeles Region (4) Telephone: 213-576-6710 Last EDR Contact: 09/06/2011 Next Scheduled EDR Contact: 12/19/2011 Data Release Frequency: No Update Planned
LUST REG 3: Leaking Underground Storage Tank Leaking Underground Storage Tank locations	: Database s. Monterey, San Benito, San Luis Obispo, Santa Barbara, Santa Cruz counties.
Date of Government Version: 05/19/2003 Date Data Arrived at EDR: 05/19/2003 Date Made Active in Reports: 06/02/2003 Number of Days to Update: 14	Source: California Regional Water Quality Control Board Central Coast Region (3) Telephone: 805-542-4786 Last EDR Contact: 07/18/2011 Next Scheduled EDR Contact: 10/31/2011 Data Release Frequency: No Update Planned
LUST REG 2: Fuel Leak List Leaking Underground Storage Tank locations Clara, Solano, Sonoma counties.	s. Alameda, Contra Costa, Marin, Napa, San Francisco, San Mateo, Santa
Date of Government Version: 09/30/2004 Date Data Arrived at EDR: 10/20/2004 Date Made Active in Reports: 11/19/2004 Number of Days to Update: 30	Source: California Regional Water Quality Control Board San Francisco Bay Region (2) Telephone: 510-622-2433 Last EDR Contact: 09/19/2011 Next Scheduled EDR Contact: 01/02/2012 Data Release Frequency: No Update Planned
	EOTRACKER) Sites included in GeoTracker. GeoTracker is the Water Boards data management ntial to impact, water quality in California, with emphasis on groundwater.
Date of Government Version: 09/08/2020 Date Data Arrived at EDR: 09/08/2020 Date Made Active in Reports: 11/30/2020 Number of Days to Undate: 83	Source: State Water Resources Control Board Telephone: see region list Last EDR Contact: 12/04/2020 Next Scheduled EDR Contact: 03/22/2021

Date of Government Version: 09/08/2020	Source: State Water Resources Control Board
Date Data Arrived at EDR: 09/08/2020	Telephone: see region list
Date Made Active in Reports: 11/30/2020	Last EDR Contact: 12/04/2020
Number of Days to Update: 83	Next Scheduled EDR Contact: 03/22/2021
	Data Release Frequency: Quarterly

LUST REG 1: Active Toxic Site Investigation

Del Norte, Humboldt, Lake, Mendocino, Modoc, Siskiyou, Sonoma, Trinity counties. For more current information, please refer to the State Water Resources Control Board's LUST database.

	please lefer to the State Water Resources Co	million board 3 2001 database.
	Date of Government Version: 02/01/2001 Date Data Arrived at EDR: 02/28/2001 Date Made Active in Reports: 03/29/2001 Number of Days to Update: 29	Source: California Regional Water Quality Control Board North Coast (1) Telephone: 707-570-3769 Last EDR Contact: 08/01/2011 Next Scheduled EDR Contact: 11/14/2011 Data Release Frequency: No Update Planned
LU	ST REG 8: Leaking Underground Storage Tanks California Regional Water Quality Control Boa to the State Water Resources Control Board's	rd Santa Ana Region (8). For more current information, please refer
	Date of Government Version: 02/14/2005 Date Data Arrived at EDR: 02/15/2005 Date Made Active in Reports: 03/28/2005 Number of Days to Update: 41	Source: California Regional Water Quality Control Board Santa Ana Region (8) Telephone: 909-782-4496 Last EDR Contact: 08/15/2011 Next Scheduled EDR Contact: 11/28/2011 Data Release Frequency: No Update Planned
LU	ST REG 9: Leaking Underground Storage Tank Orange, Riverside, San Diego counties. For m Control Board's LUST database.	Report ore current information, please refer to the State Water Resources
	Date of Government Version: 03/01/2001 Date Data Arrived at EDR: 04/23/2001 Date Made Active in Reports: 05/21/2001 Number of Days to Update: 28	Source: California Regional Water Quality Control Board San Diego Region (9) Telephone: 858-637-5595 Last EDR Contact: 09/26/2011 Next Scheduled EDR Contact: 01/09/2012 Data Release Frequency: No Update Planned
LU	ST REG 6L: Leaking Underground Storage Tanl For more current information, please refer to the	< Case Listing he State Water Resources Control Board's LUST database.
	Date of Government Version: 09/09/2003 Date Data Arrived at EDR: 09/10/2003 Date Made Active in Reports: 10/07/2003 Number of Days to Update: 27	Source: California Regional Water Quality Control Board Lahontan Region (6) Telephone: 530-542-5572 Last EDR Contact: 09/12/2011 Next Scheduled EDR Contact: 12/26/2011 Data Release Frequency: No Update Planned
LU	ST REG 7: Leaking Underground Storage Tank Leaking Underground Storage Tank locations.	Case Listing Imperial, Riverside, San Diego, Santa Barbara counties.
	Date of Government Version: 02/26/2004 Date Data Arrived at EDR: 02/26/2004 Date Made Active in Reports: 03/24/2004 Number of Days to Update: 27	Source: California Regional Water Quality Control Board Colorado River Basin Region (7) Telephone: 760-776-8943 Last EDR Contact: 08/01/2011 Next Scheduled EDR Contact: 11/14/2011 Data Release Frequency: No Update Planned
INE	DIAN LUST R10: Leaking Underground Storage LUSTs on Indian land in Alaska, Idaho, Orego	
	Date of Government Version: 04/14/2020 Date Data Arrived at EDR: 05/20/2020 Date Made Active in Reports: 08/12/2020 Number of Days to Update: 84	Source: EPA Region 10 Telephone: 206-553-2857 Last EDR Contact: 10/23/2020 Next Scheduled EDR Contact: 02/01/2021 Data Release Frequency: Varies
INE	DIAN LUST R1: Leaking Underground Storage T	

A listing of leaking underground storage tank locations on Indian Land.

Date of Government Version: 04/29/2020 Date Data Arrived at EDR: 05/20/2020 Date Made Active in Reports: 08/12/2020 Number of Days to Update: 84	Source: EPA Region 1 Telephone: 617-918-1313 Last EDR Contact: 10/23/2020 Next Scheduled EDR Contact: 02/01/2021 Data Release Frequency: Varies	
INDIAN LUST R4: Leaking Underground Storage Table LUSTs on Indian land in Florida, Mississippi ar		
Date of Government Version: 04/14/2020 Date Data Arrived at EDR: 05/26/2020 Date Made Active in Reports: 08/12/2020 Number of Days to Update: 78	Source: EPA Region 4 Telephone: 404-562-8677 Last EDR Contact: 10/23/2020 Next Scheduled EDR Contact: 02/01/2021 Data Release Frequency: Varies	
INDIAN LUST R5: Leaking Underground Storage Table Leaking underground storage tanks located on	anks on Indian Land I Indian Land in Michigan, Minnesota and Wisconsin.	
Date of Government Version: 04/14/2020 Date Data Arrived at EDR: 05/20/2020 Date Made Active in Reports: 08/12/2020 Number of Days to Update: 84	Source: EPA, Region 5 Telephone: 312-886-7439 Last EDR Contact: 10/23/2020 Next Scheduled EDR Contact: 02/01/2021 Data Release Frequency: Varies	
INDIAN LUST R9: Leaking Underground Storage T LUSTs on Indian land in Arizona, California, N		
Date of Government Version: 04/08/2020 Date Data Arrived at EDR: 05/20/2020 Date Made Active in Reports: 08/12/2020 Number of Days to Update: 84	Source: Environmental Protection Agency Telephone: 415-972-3372 Last EDR Contact: 10/23/2020 Next Scheduled EDR Contact: 02/01/2021 Data Release Frequency: Varies	
INDIAN LUST R8: Leaking Underground Storage T LUSTs on Indian land in Colorado, Montana, N	anks on Indian Land Jorth Dakota, South Dakota, Utah and Wyoming.	
Date of Government Version: 04/14/2020 Date Data Arrived at EDR: 05/20/2020 Date Made Active in Reports: 08/12/2020 Number of Days to Update: 84	Source: EPA Region 8 Telephone: 303-312-6271 Last EDR Contact: 10/23/2020 Next Scheduled EDR Contact: 02/01/2021 Data Release Frequency: Varies	
INDIAN LUST R7: Leaking Underground Storage Tanks on Indian Land LUSTs on Indian land in Iowa, Kansas, and Nebraska		
Date of Government Version: 04/15/2020 Date Data Arrived at EDR: 05/20/2020 Date Made Active in Reports: 08/12/2020 Number of Days to Update: 84	Source: EPA Region 7 Telephone: 913-551-7003 Last EDR Contact: 10/23/2020 Next Scheduled EDR Contact: 02/01/2021 Data Release Frequency: Varies	
INDIAN LUST R6: Leaking Underground Storage Tanks on Indian Land LUSTs on Indian land in New Mexico and Oklahoma.		
Date of Government Version: 04/08/2020 Date Data Arrived at EDR: 05/20/2020 Date Made Active in Reports: 08/12/2020 Number of Days to Update: 84	Source: EPA Region 6 Telephone: 214-665-6597 Last EDR Contact: 10/23/2020 Next Scheduled EDR Contact: 02/01/2021 Data Release Frequency: Varies	

CPS-SLIC: Statewide SLIC Cases (GEOTRACKER)

Cleanup Program Sites (CPS; also known as Site Cleanups [SC] and formerly known as Spills, Leaks, Investigations, and Cleanups [SLIC] sites) included in GeoTracker. GeoTracker is the Water Boards data management system for sites that impact, or have the potential to impact, water quality in California, with emphasis on groundwater.

siles that impact, of have the potential to impa	ci, water quality in Camornia, with emphasis on groundwater.
Date of Government Version: 09/08/2020 Date Data Arrived at EDR: 09/08/2020 Date Made Active in Reports: 11/30/2020 Number of Days to Update: 83	Source: State Water Resources Control Board Telephone: 866-480-1028 Last EDR Contact: 12/04/2020 Next Scheduled EDR Contact: 03/22/2021 Data Release Frequency: Varies
SLIC REG 1: Active Toxic Site Investigations The SLIC (Spills, Leaks, Investigations and Cle from spills, leaks, and similar discharges.	eanup) program is designed to protect and restore water quality
Date of Government Version: 04/03/2003 Date Data Arrived at EDR: 04/07/2003 Date Made Active in Reports: 04/25/2003 Number of Days to Update: 18	Source: California Regional Water Quality Control Board, North Coast Region (1) Telephone: 707-576-2220 Last EDR Contact: 08/01/2011 Next Scheduled EDR Contact: 11/14/2011 Data Release Frequency: No Update Planned
SLIC REG 2: Spills, Leaks, Investigation & Cleanup The SLIC (Spills, Leaks, Investigations and Cle from spills, leaks, and similar discharges.	o Cost Recovery Listing eanup) program is designed to protect and restore water quality
Date of Government Version: 09/30/2004 Date Data Arrived at EDR: 10/20/2004 Date Made Active in Reports: 11/19/2004 Number of Days to Update: 30	Source: Regional Water Quality Control Board San Francisco Bay Region (2) Telephone: 510-286-0457 Last EDR Contact: 09/19/2011 Next Scheduled EDR Contact: 01/02/2012 Data Release Frequency: No Update Planned
SLIC REG 3: Spills, Leaks, Investigation & Cleanup The SLIC (Spills, Leaks, Investigations and Cle from spills, leaks, and similar discharges.	Cost Recovery Listing eanup) program is designed to protect and restore water quality
Date of Government Version: 05/18/2006 Date Data Arrived at EDR: 05/18/2006 Date Made Active in Reports: 06/15/2006 Number of Days to Update: 28	Source: California Regional Water Quality Control Board Central Coast Region (3) Telephone: 805-549-3147 Last EDR Contact: 07/18/2011 Next Scheduled EDR Contact: 10/31/2011 Data Release Frequency: No Update Planned
SLIC REG 4: Spills, Leaks, Investigation & Cleanup The SLIC (Spills, Leaks, Investigations and Cle from spills, leaks, and similar discharges.	o Cost Recovery Listing eanup) program is designed to protect and restore water quality
Date of Government Version: 11/17/2004 Date Data Arrived at EDR: 11/18/2004 Date Made Active in Reports: 01/04/2005 Number of Days to Update: 47	Source: Region Water Quality Control Board Los Angeles Region (4) Telephone: 213-576-6600 Last EDR Contact: 07/01/2011 Next Scheduled EDR Contact: 10/17/2011 Data Release Frequency: No Update Planned
SLIC REG 5: Spills, Leaks, Investigation & Cleanup The SLIC (Spills, Leaks, Investigations and Cle from spills, leaks, and similar discharges.	o Cost Recovery Listing eanup) program is designed to protect and restore water quality
Date of Government Version: 04/01/2005 Date Data Arrived at EDR: 04/05/2005 Date Made Active in Reports: 04/21/2005 Number of Days to Update: 16	Source: Regional Water Quality Control Board Central Valley Region (5) Telephone: 916-464-3291 Last EDR Contact: 09/12/2011 Next Scheduled EDR Contact: 12/26/2011 Data Release Frequency: No Update Planned

SLIC REG 6V: Spills, Leaks, Investigation & Clea The SLIC (Spills, Leaks, Investigations and C from spills, leaks, and similar discharges.	nup Cost Recovery Listing Cleanup) program is designed to protect and restore water quality
Date of Government Version: 05/24/2005 Date Data Arrived at EDR: 05/25/2005 Date Made Active in Reports: 06/16/2005 Number of Days to Update: 22	Source: Regional Water Quality Control Board, Victorville Branch Telephone: 619-241-6583 Last EDR Contact: 08/15/2011 Next Scheduled EDR Contact: 11/28/2011 Data Release Frequency: No Update Planned
SLIC REG 6L: SLIC Sites The SLIC (Spills, Leaks, Investigations and 0 from spills, leaks, and similar discharges.	Cleanup) program is designed to protect and restore water quality
Date of Government Version: 09/07/2004 Date Data Arrived at EDR: 09/07/2004 Date Made Active in Reports: 10/12/2004 Number of Days to Update: 35	Source: California Regional Water Quality Control Board, Lahontan Region Telephone: 530-542-5574 Last EDR Contact: 08/15/2011 Next Scheduled EDR Contact: 11/28/2011 Data Release Frequency: No Update Planned
SLIC REG 7: SLIC List The SLIC (Spills, Leaks, Investigations and 0 from spills, leaks, and similar discharges.	Cleanup) program is designed to protect and restore water quality
Date of Government Version: 11/24/2004 Date Data Arrived at EDR: 11/29/2004 Date Made Active in Reports: 01/04/2005 Number of Days to Update: 36	Source: California Regional Quality Control Board, Colorado River Basin Region Telephone: 760-346-7491 Last EDR Contact: 08/01/2011 Next Scheduled EDR Contact: 11/14/2011 Data Release Frequency: No Update Planned
SLIC REG 8: Spills, Leaks, Investigation & Clean The SLIC (Spills, Leaks, Investigations and 0 from spills, leaks, and similar discharges.	up Cost Recovery Listing Cleanup) program is designed to protect and restore water quality
Date of Government Version: 04/03/2008 Date Data Arrived at EDR: 04/03/2008 Date Made Active in Reports: 04/14/2008 Number of Days to Update: 11	Source: California Region Water Quality Control Board Santa Ana Region (8) Telephone: 951-782-3298 Last EDR Contact: 09/12/2011 Next Scheduled EDR Contact: 12/26/2011 Data Release Frequency: No Update Planned
SLIC REG 9: Spills, Leaks, Investigation & Clean The SLIC (Spills, Leaks, Investigations and C from spills, leaks, and similar discharges.	up Cost Recovery Listing Cleanup) program is designed to protect and restore water quality
Date of Government Version: 09/10/2007 Date Data Arrived at EDR: 09/11/2007 Date Made Active in Reports: 09/28/2007 Number of Days to Update: 17	Source: California Regional Water Quality Control Board San Diego Region (9) Telephone: 858-467-2980 Last EDR Contact: 08/08/2011 Next Scheduled EDR Contact: 11/21/2011 Data Release Frequency: No Update Planned
State and tribal registered storage tank lists	
FEMA UST: Underground Storage Tank Listing A listing of all FEMA owned underground sto	irane tanks
Date of Government Version: 07/21/2020	Source: FEMA

Date of Government Version: 07/21/2020	Source: FEMA
Date Data Arrived at EDR: 09/03/2020	Telephone: 202-646-5797
Date Made Active in Reports: 11/25/2020	Last EDR Contact: 10/01/2020
Number of Days to Update: 83	Next Scheduled EDR Contact: 01/18/2021 Data Release Frequency: Varies

MILITARY UST SITES: Military UST Sites (GEOTRACKER) Military ust sites

Date of Government Version: 09/08/2020 Date Data Arrived at EDR: 09/08/2020 Date Made Active in Reports: 11/30/2020 Number of Days to Update: 83 Source: State Water Resources Control Board Telephone: 866-480-1028 Last EDR Contact: 12/04/2020 Next Scheduled EDR Contact: 03/22/2021 Data Release Frequency: Varies

UST: Active UST Facilities

Active UST facilities gathered from the local regulatory agencies

Date of Government Version: 09/08/2020	Source: SWRCB
Date Data Arrived at EDR: 09/08/2020	Telephone: 916-341-5851
Date Made Active in Reports: 11/30/2020	Last EDR Contact: 12/04/2020
Number of Days to Update: 83	Next Scheduled EDR Contact: 03/22/2021
	Data Release Frequency: Semi-Annually

UST CLOSURE: Proposed Closure of Underground Storage Tank (UST) Cases

UST cases that are being considered for closure by either the State Water Resources Control Board or the Executive Director have been posted for a 60-day public comment period. UST Case Closures being proposed for consideration by the State Water Resources Control Board. These are primarily UST cases that meet closure criteria under the decisional framework in State Water Board Resolution No. 92-49 and other Board orders. UST Case Closures proposed for consideration by the Executive Director pursuant to State Water Board Resolution No. 2012-0061. These are cases that meet the criteria of the Low-Threat UST Case Closure Policy. UST Case Closure Review Denials and Approved Orders.

Date of Government Version: 09/03/2020 Date Data Arrived at EDR: 09/08/2020 Date Made Active in Reports: 12/03/2020 Number of Days to Update: 86 Source: State Water Resources Control Board Telephone: 916-327-7844 Last EDR Contact: 12/08/2020 Next Scheduled EDR Contact: 03/22/2021 Data Release Frequency: Varies

AST: Aboveground Petroleum Storage Tank Facilities

A listing of aboveground storage tank petroleum storage tank locations.

су

INDIAN UST R8: Underground Storage Tanks on Indian Land

The Indian Underground Storage Tank (UST) database provides information about underground storage tanks on Indian land in EPA Region 8 (Colorado, Montana, North Dakota, South Dakota, Utah, Wyoming and 27 Tribal Nations).

Date of Government Version: 04/14/2020	Source: EPA Region 8
Date Data Arrived at EDR: 05/20/2020	Telephone: 303-312-6137
Date Made Active in Reports: 08/13/2020	Last EDR Contact: 10/23/2020
Number of Days to Update: 85	Next Scheduled EDR Contact: 02/01/2021
	Data Release Frequency: Varies

INDIAN UST R1: Underground Storage Tanks on Indian Land

The Indian Underground Storage Tank (UST) database provides information about underground storage tanks on Indian land in EPA Region 1 (Connecticut, Maine, Massachusetts, New Hampshire, Rhode Island, Vermont and ten Tribal Nations).

Date of Government Version: 04/29/2020SouDate Data Arrived at EDR: 05/20/2020TelDate Made Active in Reports: 08/12/2020LasNumber of Days to Update: 84Net

Source: EPA, Region 1 Telephone: 617-918-1313 Last EDR Contact: 10/23/2020 Next Scheduled EDR Contact: 02/01/2021 Data Release Frequency: Varies

INDIAN UST R6: Underground Storage Tanks on Indian Land The Indian Underground Storage Tank (UST) database provides information about underground storage tanks on Indian Iand in EPA Region 6 (Louisiana, Arkansas, Oklahoma, New Mexico, Texas and 65 Tribes).

Date of Government Version: 04/08/2020	Source: I
Date Data Arrived at EDR: 05/20/2020	Telephon
Date Made Active in Reports: 08/12/2020	Last EDR
Number of Days to Update: 84	Next Sch

Source: EPA Region 6 Telephone: 214-665-7591 Last EDR Contact: 10/23/2020 Next Scheduled EDR Contact: 02/01/2021 Data Release Frequency: Varies

INDIAN UST R7: Underground Storage Tanks on Indian Land

The Indian Underground Storage Tank (UST) database provides information about underground storage tanks on Indian land in EPA Region 7 (Iowa, Kansas, Missouri, Nebraska, and 9 Tribal Nations).

Date of Government Version: 04/03/2020	Source: EPA Region 7
Date Data Arrived at EDR: 05/20/2020	Telephone: 913-551-7003
Date Made Active in Reports: 08/12/2020	Last EDR Contact: 10/23/2020
Number of Days to Update: 84	Next Scheduled EDR Contact: 02/01/2021
	Data Release Frequency: Varies

INDIAN UST R9: Underground Storage Tanks on Indian Land

The Indian Underground Storage Tank (UST) database provides information about underground storage tanks on Indian land in EPA Region 9 (Arizona, California, Hawaii, Nevada, the Pacific Islands, and Tribal Nations).

Date of Government Version: 04/08/2020 Date Data Arrived at EDR: 05/20/2020 Date Made Active in Reports: 08/12/2020 Number of Days to Update: 84 Source: EPA Region 9 Telephone: 415-972-3368 Last EDR Contact: 10/23/2020 Next Scheduled EDR Contact: 02/01/2021 Data Release Frequency: Varies

INDIAN UST R4: Underground Storage Tanks on Indian Land

The Indian Underground Storage Tank (UST) database provides information about underground storage tanks on Indian land in EPA Region 4 (Alabama, Florida, Georgia, Kentucky, Mississippi, North Carolina, South Carolina, Tennessee and Tribal Nations)

Date of Government Version: 04/14/2020 Date Data Arrived at EDR: 05/26/2020 Date Made Active in Reports: 08/12/2020 Number of Days to Update: 78 Source: EPA Region 4 Telephone: 404-562-9424 Last EDR Contact: 10/23/2020 Next Scheduled EDR Contact: 02/01/2021 Data Release Frequency: Varies

INDIAN UST R5: Underground Storage Tanks on Indian Land

The Indian Underground Storage Tank (UST) database provides information about underground storage tanks on Indian land in EPA Region 5 (Michigan, Minnesota and Wisconsin and Tribal Nations).

Date of Government Version: 04/14/2020	Source: EPA Region 5
Date Data Arrived at EDR: 05/20/2020	Telephone: 312-886-6136
Date Made Active in Reports: 08/12/2020	Last EDR Contact: 10/23/2020
Number of Days to Update: 84	Next Scheduled EDR Contact: 02/01/2021
	Data Release Frequency: Varies

INDIAN UST R10: Underground Storage Tanks on Indian Land

The Indian Underground Storage Tank (UST) database provides information about underground storage tanks on Indian land in EPA Region 10 (Alaska, Idaho, Oregon, Washington, and Tribal Nations).

Date of Government Version: 04/14/2020	Source: EPA Region 10
Date Data Arrived at EDR: 05/20/2020	Telephone: 206-553-2857
Date Made Active in Reports: 08/12/2020	Last EDR Contact: 10/23/2020
Number of Days to Update: 84	Next Scheduled EDR Contact: 02/01/2021
	Data Release Frequency: Varies

State and tribal voluntary cleanup sites

INDIAN VCP R7: Voluntary Cleanup Priority Lisitng A listing of voluntary cleanup priority sites loca	
Date of Government Version: 03/20/2008	Source: EPA, Region 7
Date Data Arrived at EDR: 04/22/2008	Telephone: 913-551-7365
Date Made Active in Reports: 05/19/2008	Last EDR Contact: 04/20/2009
Number of Days to Update: 27	Next Scheduled EDR Contact: 07/20/2009
	Data Release Frequency: Varies

INDIAN VCP R1: Voluntary Cleanup Priority Listing

A listing of voluntary cleanup priority sites located on Indian Land located in Region 1.

Date of Government Version: 07/27/2015	Source: EPA, Region 1
Date Data Arrived at EDR: 09/29/2015	Telephone: 617-918-1102
Date Made Active in Reports: 02/18/2016	Last EDR Contact: 09/16/2020
Number of Days to Update: 142	Next Scheduled EDR Contact: 01/04/2021
	Data Release Frequency: Varies

VCP: Voluntary Cleanup Program Properties

Contains low threat level properties with either confirmed or unconfirmed releases and the project proponents have request that DTSC oversee investigation and/or cleanup activities and have agreed to provide coverage for DTSC's costs.

Date of Government Version: 07/27/2020 Date Data Arrived at EDR: 07/27/2020 Date Made Active in Reports: 10/08/2020 Number of Days to Update: 73 Source: Department of Toxic Substances Control Telephone: 916-323-3400 Last EDR Contact: 10/26/2020 Next Scheduled EDR Contact: 02/08/2021 Data Release Frequency: Quarterly

State and tribal Brownfields sites

BROWNFIELDS: Considered Brownfieds Sites Listing

A listing of sites the SWRCB considers to be Brownfields since these are sites have come to them through the MOA Process.

Date of Government Version: 06/22/2020 Date Data Arrived at EDR: 06/22/2020 Date Made Active in Reports: 09/04/2020 Number of Days to Update: 74 Source: State Water Resources Control Board Telephone: 916-323-7905 Last EDR Contact: 09/22/2020 Next Scheduled EDR Contact: 01/04/2021 Data Release Frequency: Quarterly

ADDITIONAL ENVIRONMENTAL RECORDS

Local Brownfield lists

US BROWNFIELDS: A Listing of Brownfields Sites

Brownfields are real property, the expansion, redevelopment, or reuse of which may be complicated by the presence or potential presence of a hazardous substance, pollutant, or contaminant. Cleaning up and reinvesting in these properties takes development pressures off of undeveloped, open land, and both improves and protects the environment. Assessment, Cleanup and Redevelopment Exchange System (ACRES) stores information reported by EPA Brownfields grant recipients on brownfields properties assessed or cleaned up with grant funding as well as information on Targeted Brownfields Assessments performed by EPA Regions. A listing of ACRES Brownfield sites is obtained from Cleanups in My Community provides information on Brownfields properties for which information is reported back to EPA, as well as areas served by Brownfields grant programs.

Date of Government Version: 06/01/2020 Date Data Arrived at EDR: 06/02/2020 Date Made Active in Reports: 06/09/2020 Number of Days to Update: 7 Source: Environmental Protection Agency Telephone: 202-566-2777 Last EDR Contact: 09/15/2020 Next Scheduled EDR Contact: 12/28/2020 Data Release Frequency: Semi-Annually

Local Lists of Landfill / Solid Waste Disposal Sites

WMUDS/SWAT: Waste Management Unit Database

Waste Management Unit Database System. WMUDS is used by the State Water Resources Control Board staff and the Regional Water Quality Control Boards for program tracking and inventory of waste management units. WMUDS is composed of the following databases: Facility Information, Scheduled Inspections Information, Waste Management Unit Information, SWAT Program Information, SWAT Report Summary Information, SWAT Report Summary Data, Chapter 15 (formerly Subchapter 15) Information, Chapter 15 Monitoring Parameters, TPCA Program Information, RCRA Program Information, Closure Information, and Interested Parties Information.

Date of Government Version: 04/01/2000 Date Data Arrived at EDR: 04/10/2000 Date Made Active in Reports: 05/10/2000 Number of Days to Update: 30	Source: State Water Resources Control Board Telephone: 916-227-4448 Last EDR Contact: 10/20/2020 Next Scheduled EDR Contact: 02/08/2021 Data Release Frequency: No Update Planned
SWRCY: Recycler Database A listing of recycling facilities in California.	
Date of Government Version: 09/08/2020 Date Data Arrived at EDR: 09/08/2020 Date Made Active in Reports: 11/30/2020 Number of Days to Update: 83	Source: Department of Conservation Telephone: 916-323-3836 Last EDR Contact: 12/08/2020 Next Scheduled EDR Contact: 03/22/2021 Data Release Frequency: Quarterly
HAULERS: Registered Waste Tire Haulers Listing A listing of registered waste tire haulers.	
Date of Government Version: 05/28/2020 Date Data Arrived at EDR: 05/29/2020 Date Made Active in Reports: 08/12/2020 Number of Days to Update: 75	Source: Integrated Waste Management Board Telephone: 916-341-6422 Last EDR Contact: 11/05/2020 Next Scheduled EDR Contact: 02/22/2021 Data Release Frequency: Varies
INDIAN ODI: Report on the Status of Open Dumps Location of open dumps on Indian land.	on Indian Lands
Date of Government Version: 12/31/1998 Date Data Arrived at EDR: 12/03/2007 Date Made Active in Reports: 01/24/2008 Number of Days to Update: 52	Source: Environmental Protection Agency Telephone: 703-308-8245 Last EDR Contact: 10/20/2020 Next Scheduled EDR Contact: 02/08/2021 Data Release Frequency: Varies
ODI: Open Dump Inventory An open dump is defined as a disposal facility Subtitle D Criteria.	that does not comply with one or more of the Part 257 or Part 258
Date of Government Version: 06/30/1985 Date Data Arrived at EDR: 08/09/2004 Date Made Active in Reports: 09/17/2004 Number of Days to Update: 39	Source: Environmental Protection Agency Telephone: 800-424-9346 Last EDR Contact: 06/09/2004 Next Scheduled EDR Contact: N/A Data Release Frequency: No Update Planned
DEBRIS REGION 9: Torres Martinez Reservation I A listing of illegal dump sites location on the T County and northern Imperial County, Califorr	orres Martinez Indian Reservation located in eastern Riverside
Date of Government Version: 01/12/2009 Date Data Arrived at EDR: 05/07/2009 Date Made Active in Reports: 09/21/2009 Number of Days to Update: 137	Source: EPA, Region 9 Telephone: 415-947-4219 Last EDR Contact: 10/13/2020 Next Scheduled EDR Contact: 02/01/2021 Data Release Frequency: No Update Planned

IHS OPEN DUMPS: Open Dumps on Indian Land

A listing of all open dumps located on Indian Land in the United States.

Date of Government Version: 04/01/2014	Source: Department of Health & Human Serivces, Indian Health Service
Date Data Arrived at EDR: 08/06/2014	Telephone: 301-443-1452
Date Made Active in Reports: 01/29/2015	Last EDR Contact: 10/30/2020
Number of Days to Update: 176	Next Scheduled EDR Contact: 02/08/2021
	Data Release Frequency: Varies

Local Lists of Hazardous waste / Contaminated Sites

US HIST CDL: National Clandestine Laboratory Register

A listing of clandestine drug lab locations that have been removed from the DEAs National Clandestine Laboratory Register.

Date of Government Version: 03/18/2020 Date Data Arrived at EDR: 03/19/2020 Date Made Active in Reports: 06/09/2020 Number of Days to Update: 82 Source: Drug Enforcement Administration Telephone: 202-307-1000 Last EDR Contact: 11/16/2020 Next Scheduled EDR Contact: 03/08/2021 Data Release Frequency: No Update Planned

HIST CAL-SITES: Calsites Database

The Calsites database contains potential or confirmed hazardous substance release properties. In 1996, California EPA reevaluated and significantly reduced the number of sites in the Calsites database. No longer updated by the state agency. It has been replaced by ENVIROSTOR.

Date of Government Version: 08/08/2005 Date Data Arrived at EDR: 08/03/2006 Date Made Active in Reports: 08/24/2006 Number of Days to Update: 21 Source: Department of Toxic Substance Control Telephone: 916-323-3400 Last EDR Contact: 02/23/2009 Next Scheduled EDR Contact: 05/25/2009 Data Release Frequency: No Update Planned

SCH: School Property Evaluation Program

This category contains proposed and existing school sites that are being evaluated by DTSC for possible hazardous materials contamination. In some cases, these properties may be listed in the CalSites category depending on the level of threat to public health and safety or the environment they pose.

Date of Government Version: 07/27/2020 Date Data Arrived at EDR: 07/27/2020 Date Made Active in Reports: 10/08/2020 Number of Days to Update: 73 Source: Department of Toxic Substances Control Telephone: 916-323-3400 Last EDR Contact: 10/26/2020 Next Scheduled EDR Contact: 02/08/2021 Data Release Frequency: Quarterly

CDL: Clandestine Drug Labs

A listing of drug lab locations. Listing of a location in this database does not indicate that any illegal drug lab materials were or were not present there, and does not constitute a determination that the location either requires or does not require additional cleanup work.

Date of Government Version: 06/30/2019 Date Data Arrived at EDR: 05/28/2020 Date Made Active in Reports: 08/12/2020 Number of Days to Update: 76 Source: Department of Toxic Substances Control Telephone: 916-255-6504 Last EDR Contact: 11/11/2020 Next Scheduled EDR Contact: 01/18/2021 Data Release Frequency: Varies

CERS HAZ WASTE: CERS HAZ WASTE

List of sites in the California Environmental Protection Agency (CalEPA) Regulated Site Portal which fall under the Hazardous Chemical Management, Hazardous Waste Onsite Treatment, Household Hazardous Waste Collection, Hazardous Waste Generator, and RCRA LQ HW Generator programs.

Date of Government Version: 07/20/2020 Date Data Arrived at EDR: 07/21/2020 Date Made Active in Reports: 10/07/2020 Number of Days to Update: 78 Source: CalEPA Telephone: 916-323-2514 Last EDR Contact: 10/19/2020 Next Scheduled EDR Contact: 02/01/2021 Data Release Frequency: Quarterly

TOXIC PITS: Toxic Pits Cleanup Act Sites

Toxic PITS Cleanup Act Sites. TOXIC PITS identifies sites suspected of containing hazardous substances where cleanup has not yet been completed.

Date of Government Version: 07/01/1995 Date Data Arrived at EDR: 08/30/1995 Date Made Active in Reports: 09/26/1995 Number of Days to Update: 27 Source: State Water Resources Control Board Telephone: 916-227-4364 Last EDR Contact: 01/26/2009 Next Scheduled EDR Contact: 04/27/2009 Data Release Frequency: No Update Planned

US CDL: Clandestine Drug Labs

A listing of clandestine drug lab locations. The U.S. Department of Justice ("the Department") provides this web site as a public service. It contains addresses of some locations where law enforcement agencies reported they found chemicals or other items that indicated the presence of either clandestine drug laboratories or dumpsites. In most cases, the source of the entries is not the Department, and the Department has not verified the entry and does not guarantee its accuracy. Members of the public must verify the accuracy of all entries by, for example, contacting local law enforcement and local health departments.

Date of Government Version: 03/18/2020 Date Data Arrived at EDR: 03/19/2020 Date Made Active in Reports: 06/09/2020 Number of Days to Update: 82 Source: Drug Enforcement Administration Telephone: 202-307-1000 Last EDR Contact: 11/16/2020 Next Scheduled EDR Contact: 03/08/2021 Data Release Frequency: Quarterly

PFAS: PFAS Contamination Site Location Listing

A listing of PFAS contaminated sites included in the GeoTracker database.

Date of Government Version: 09/08/2020Source: State Water Resources Control BoardDate Data Arrived at EDR: 09/08/2020Telephone: 866-480-1028Date Made Active in Reports: 12/01/2020Last EDR Contact: 12/08/2020Number of Days to Update: 84Next Scheduled EDR Contact: 03/22/2021Data Release Frequency: Varies

Local Lists of Registered Storage Tanks

SWEEPS UST: SWEEPS UST Listing

Statewide Environmental Evaluation and Planning System. This underground storage tank listing was updated and maintained by a company contacted by the SWRCB in the early 1990's. The listing is no longer updated or maintained. The local agency is the contact for more information on a site on the SWEEPS list.

 Date of Government Version: 06/01/1994
 Source: State Water Resources Control Board

 Date Data Arrived at EDR: 07/07/2005
 Telephone: N/A

 Date Made Active in Reports: 08/11/2005
 Last EDR Contact: 06/03/2005

 Number of Days to Update: 35
 Next Scheduled EDR Contact: N/A

 Data Release Frequency: No Update Planned

UST MENDOCINO: Mendocino County UST Database

A listing of underground storage tank locations in Mendocino County.

Date of Government Version: 05/20/2020	Source: Department of Public Health
Date Data Arrived at EDR: 05/20/2020	Telephone: 707-463-4466
Date Made Active in Reports: 08/06/2020	Last EDR Contact: 11/16/2020
Number of Days to Update: 78	Next Scheduled EDR Contact: 03/08/2021
	Data Release Frequency: Annually

HIST UST: Hazardous Substance Storage Contain The Hazardous Substance Storage Container source for current data.	er Database Database is a historical listing of UST sites. Refer to local/county	
Date of Government Version: 10/15/1990 Date Data Arrived at EDR: 01/25/1991 Date Made Active in Reports: 02/12/1991 Number of Days to Update: 18	Source: State Water Resources Control Board Telephone: 916-341-5851 Last EDR Contact: 07/26/2001 Next Scheduled EDR Contact: N/A Data Release Frequency: No Update Planned	
SAN FRANCISCO AST: Aboveground Storage Tar Aboveground storage tank sites	nk Site Listing	
Date of Government Version: 08/03/2020 Date Data Arrived at EDR: 08/05/2020 Date Made Active in Reports: 10/22/2020 Number of Days to Update: 78	Source: San Francisco County Department of Public Health Telephone: 415-252-3896 Last EDR Contact: 10/28/2020 Next Scheduled EDR Contact: 02/15/2021 Data Release Frequency: Varies	
CERS TANKS: California Environmental Reporting System (CERS) Tanks List of sites in the California Environmental Protection Agency (CalEPA) Regulated Site Portal which fall under the Aboveground Petroleum Storage and Underground Storage Tank regulatory programs.		
Date of Government Version: 07/20/2020 Date Data Arrived at EDR: 07/21/2020 Date Made Active in Reports: 10/07/2020 Number of Days to Update: 78	Source: California Environmental Protection Agency Telephone: 916-323-2514 Last EDR Contact: 10/19/2020 Next Scheduled EDR Contact: 02/01/2021 Data Release Frequency: Quarterly	
	s a historical listing of active and inactive underground storage Control Board. Refer to local/county source for current data.	
Date of Government Version: 10/31/1994 Date Data Arrived at EDR: 09/05/1995 Date Made Active in Reports: 09/29/1995 Number of Days to Update: 24	Source: California Environmental Protection Agency Telephone: 916-341-5851 Last EDR Contact: 12/28/1998 Next Scheduled EDR Contact: N/A Data Release Frequency: No Update Planned	
Local Land Records		
LIENS: Environmental Liens Listing A listing of property locations with environmen	tal liens for California where DTSC is a lien holder.	
Date of Government Version: 08/26/2020 Date Data Arrived at EDR: 08/28/2020 Date Made Active in Reports: 11/17/2020 Number of Days to Update: 81	Source: Department of Toxic Substances Control Telephone: 916-323-3400 Last EDR Contact: 11/23/2020 Next Scheduled EDR Contact: 03/15/2021	

LIENS 2: CERCLA Lien Information

A Federal CERCLA ('Superfund') lien can exist by operation of law at any site or property at which EPA has spent Superfund monies. These monies are spent to investigate and address releases and threatened releases of contamination. CERCLIS provides information as to the identity of these sites and properties.

Data Release Frequency: Varies

Date of Government Version: 10/28/2020	Source: Environmental Protection Agency
Date Data Arrived at EDR: 11/05/2020	Telephone: 202-564-6023
Date Made Active in Reports: 11/25/2020	Last EDR Contact: 12/02/2020
Number of Days to Update: 20	Next Scheduled EDR Contact: 01/11/2021
	Data Release Frequency: Semi-Annually

DEED: Deed Restriction Listing

Site Mitigation and Brownfields Reuse Program Facility Sites with Deed Restrictions & Hazardous Waste Management Program Facility Sites with Deed / Land Use Restriction. The DTSC Site Mitigation and Brownfields Reuse Program (SMBRP) list includes sites cleaned up under the program's oversight and generally does not include current or former hazardous waste facilities that required a hazardous waste facility permit. The list represents deed restrictions that are active. Some sites have multiple deed restrictions. The DTSC Hazardous Waste Management Program (HWMP) has developed a list of current or former hazardous waste facilities that have a recorded land use restriction at the local county recorder's office. The land use restrictions on this list were required by the DTSC HWMP as a result of the presence of hazardous substances that remain on site after the facility (or part of the facility) has been closed or cleaned up. The types of land use restriction include deed notice, deed restriction, or a land use restriction that binds current and future owners.

Date of Government Version: 08/31/2020 Date Data Arrived at EDR: 08/31/2020 Date Made Active in Reports: 11/20/2020 Number of Days to Update: 81 Source: DTSC and SWRCB Telephone: 916-323-3400 Last EDR Contact: 12/01/2020 Next Scheduled EDR Contact: 03/15/2021 Data Release Frequency: Semi-Annually

Records of Emergency Release Reports

HMIRS: Hazardous Materials Information Reporting System

Hazardous Materials Incident Report System. HMIRS contains hazardous material spill incidents reported to DOT.

Date of Government Version: 06/22/2020	Source: U.S. Department of Transportation
Date Data Arrived at EDR: 06/23/2020	Telephone: 202-366-4555
Date Made Active in Reports: 09/17/2020	Last EDR Contact: 09/22/2020
Number of Days to Update: 86	Next Scheduled EDR Contact: 01/04/2021
	Data Release Frequency: Quarterly

CHMIRS: California Hazardous Material Incident Report System

California Hazardous Material Incident Reporting System. CHMIRS contains information on reported hazardous material incidents (accidental releases or spills).

Date of Government Version: 06/30/2020 Date Data Arrived at EDR: 07/21/2020 Date Made Active in Reports: 10/07/2020 Number of Days to Update: 78 Source: Office of Emergency Services Telephone: 916-845-8400 Last EDR Contact: 10/19/2020 Next Scheduled EDR Contact: 02/01/2021 Data Release Frequency: Semi-Annually

LDS: Land Disposal Sites Listing (GEOTRACKER)

Land Disposal sites (Landfills) included in GeoTracker. GeoTracker is the Water Boards data management system for sites that impact, or have the potential to impact, water quality in California, with emphasis on groundwater.

Date of Government Version: 09/08/2020	Source: State Water Qualilty Control Board
Date Data Arrived at EDR: 09/08/2020	Telephone: 866-480-1028
Date Made Active in Reports: 11/30/2020	Last EDR Contact: 12/04/2020
Number of Days to Update: 83	Next Scheduled EDR Contact: 03/22/2021
	Data Release Frequency: Quarterly

MCS: Military Cleanup Sites Listing (GEOTRACKER)

Military sites (consisting of: Military UST sites; Military Privatized sites; and Military Cleanup sites [formerly known as DoD non UST]) included in GeoTracker. GeoTracker is the Water Boards data management system for sites that impact, or have the potential to impact, water quality in California, with emphasis on groundwater.

Date of Government Version: 09/08/2020 Date Data Arrived at EDR: 09/08/2020 Date Made Active in Reports: 11/30/2020 Number of Days to Update: 83 Source: State Water Resources Control Board Telephone: 866-480-1028 Last EDR Contact: 12/04/2020 Next Scheduled EDR Contact: 03/22/2021 Data Release Frequency: Quarterly

SPILLS 90: SPILLS90 data from FirstSearch

Spills 90 includes those spill and release records available exclusively from FirstSearch databases. Typically, they may include chemical, oil and/or hazardous substance spills recorded after 1990. Duplicate records that are already included in EDR incident and release records are not included in Spills 90.

Date of Government Version: 06/06/2012Source: FirstSearchDate Data Arrived at EDR: 01/03/2013Telephone: N/ADate Made Active in Reports: 02/22/2013Last EDR Contact: 01/03/2013Number of Days to Update: 50Next Scheduled EDR Contact: N/AData Release Frequency: No Update Planned

Other Ascertainable Records

RCRA NonGen / NLR: RCRA - Non Generators / No Longer Regulated

RCRAInfo is EPA's comprehensive information system, providing access to data supporting the Resource Conservation and Recovery Act (RCRA) of 1976 and the Hazardous and Solid Waste Amendments (HSWA) of 1984. The database includes selective information on sites which generate, transport, store, treat and/or dispose of hazardous waste as defined by the Resource Conservation and Recovery Act (RCRA). Non-Generators do not presently generate hazardous waste.

Date of Government Version: 06/15/2020 Date Data Arrived at EDR: 06/22/2020 Date Made Active in Reports: 09/18/2020 Number of Days to Update: 88 Source: Environmental Protection Agency Telephone: (415) 495-8895 Last EDR Contact: 09/22/2020 Next Scheduled EDR Contact: 01/04/2021 Data Release Frequency: Quarterly

FUDS: Formerly Used Defense Sites

The listing includes locations of Formerly Used Defense Sites properties where the US Army Corps of Engineers is actively working or will take necessary cleanup actions.

Date of Government Version: 08/05/2020 Date Data Arrived at EDR: 08/13/2020 Date Made Active in Reports: 10/21/2020 Number of Days to Update: 69 Source: U.S. Army Corps of Engineers Telephone: 202-528-4285 Last EDR Contact: 11/17/2020 Next Scheduled EDR Contact: 03/01/2021 Data Release Frequency: Varies

DOD: Department of Defense Sites

This data set consists of federally owned or administered lands, administered by the Department of Defense, that have any area equal to or greater than 640 acres of the United States, Puerto Rico, and the U.S. Virgin Islands.

Date of Government Version: 12/31/2005	
Date Data Arrived at EDR: 11/10/2006	
Date Made Active in Reports: 01/11/2007	
Number of Days to Update: 62	

Source: USGS Telephone: 888-275-8747 Last EDR Contact: 10/13/2020 Next Scheduled EDR Contact: 01/25/2021 Data Release Frequency: Semi-Annually

FEDLAND: Federal and Indian Lands

Federally and Indian administrated lands of the United States. Lands included are administrated by: Army Corps of Engineers, Bureau of Reclamation, National Wild and Scenic River, National Wildlife Refuge, Public Domain Land, Wilderness, Wilderness Study Area, Wildlife Management Area, Bureau of Indian Affairs, Bureau of Land Management, Department of Justice, Forest Service, Fish and Wildlife Service, National Park Service.

Date of Government Version: 04/02/2018	
Date Data Arrived at EDR: 04/11/2018	
Date Made Active in Reports: 11/06/2019	
Number of Days to Update: 574	

Source: U.S. Geological Survey Telephone: 888-275-8747 Last EDR Contact: 10/08/2020 Next Scheduled EDR Contact: 01/18/2021 Data Release Frequency: N/A

SCRD DRYCLEANERS: State Coalition for Remediation of Drycleaners Listing

The State Coalition for Remediation of Drycleaners was established in 1998, with support from the U.S. EPA Office of Superfund Remediation and Technology Innovation. It is comprised of representatives of states with established drycleaner remediation programs. Currently the member states are Alabama, Connecticut, Florida, Illinois, Kansas, Minnesota, Missouri, North Carolina, Oregon, South Carolina, Tennessee, Texas, and Wisconsin.

Date of Government Version: 01/01/2017 Date Data Arrived at EDR: 02/03/2017 Date Made Active in Reports: 04/07/2017 Number of Days to Update: 63 Source: Environmental Protection Agency Telephone: 615-532-8599 Last EDR Contact: 11/09/2020 Next Scheduled EDR Contact: 02/22/2021 Data Release Frequency: Varies

US FIN ASSUR: Financial Assurance Information

All owners and operators of facilities that treat, store, or dispose of hazardous waste are required to provide proof that they will have sufficient funds to pay for the clean up, closure, and post-closure care of their facilities.

Date of Government Version: 06/15/2020 Date Data Arrived at EDR: 06/22/2020 Date Made Active in Reports: 09/10/2020 Number of Days to Update: 80 Source: Environmental Protection Agency Telephone: 202-566-1917 Last EDR Contact: 09/22/2020 Next Scheduled EDR Contact: 01/04/2021 Data Release Frequency: Quarterly

EPA WATCH LIST: EPA WATCH LIST

EPA maintains a "Watch List" to facilitate dialogue between EPA, state and local environmental agencies on enforcement matters relating to facilities with alleged violations identified as either significant or high priority. Being on the Watch List does not mean that the facility has actually violated the law only that an investigation by EPA or a state or local environmental agency has led those organizations to allege that an unproven violation has in fact occurred. Being on the Watch List does not represent a higher level of concern regarding the alleged violations that were detected, but instead indicates cases requiring additional dialogue between EPA, state and local agencies - primarily because of the length of time the alleged violation has gone unaddressed or unresolved.

Date of Government Version: 08/30/2013 Date Data Arrived at EDR: 03/21/2014 Date Made Active in Reports: 06/17/2014 Number of Days to Update: 88 Source: Environmental Protection Agency Telephone: 617-520-3000 Last EDR Contact: 11/02/2020 Next Scheduled EDR Contact: 02/15/2021 Data Release Frequency: Quarterly

2020 COR ACTION: 2020 Corrective Action Program List

The EPA has set ambitious goals for the RCRA Corrective Action program by creating the 2020 Corrective Action Universe. This RCRA cleanup baseline includes facilities expected to need corrective action. The 2020 universe contains a wide variety of sites. Some properties are heavily contaminated while others were contaminated but have since been cleaned up. Still others have not been fully investigated yet, and may require little or no remediation. Inclusion in the 2020 Universe does not necessarily imply failure on the part of a facility to meet its RCRA obligations.

Date of Government Version: 09/30/2017 Date Data Arrived at EDR: 05/08/2018 Date Made Active in Reports: 07/20/2018 Number of Days to Update: 73 Source: Environmental Protection Agency Telephone: 703-308-4044 Last EDR Contact: 11/06/2020 Next Scheduled EDR Contact: 02/15/2021 Data Release Frequency: Varies

TSCA: Toxic Substances Control Act

Toxic Substances Control Act. TSCA identifies manufacturers and importers of chemical substances included on the TSCA Chemical Substance Inventory list. It includes data on the production volume of these substances by plant site.

Date of Government Version: 12/31/2016 Date Data Arrived at EDR: 06/17/2020 Date Made Active in Reports: 09/10/2020 Number of Days to Update: 85 Source: EPA Telephone: 202-260-5521 Last EDR Contact: 09/18/2020 Next Scheduled EDR Contact: 12/28/2020 Data Release Frequency: Every 4 Years

TRIS: Toxic Chemical Release Inventory System

Toxic Release Inventory System. TRIS identifies facilities which release toxic chemicals to the air, water and land in reportable quantities under SARA Title III Section 313.

Date of Government Version: 12/31/2018 Date Data Arrived at EDR: 08/14/2020 Date Made Active in Reports: 11/04/2020 Number of Days to Update: 82 Source: EPA Telephone: 202-566-0250 Last EDR Contact: 11/17/2020 Next Scheduled EDR Contact: 03/01/2021 Data Release Frequency: Annually

SSTS: Section 7 Tracking Systems

Section 7 of the Federal Insecticide, Fungicide and Rodenticide Act, as amended (92 Stat. 829) requires all registered pesticide-producing establishments to submit a report to the Environmental Protection Agency by March 1st each year. Each establishment must report the types and amounts of pesticides, active ingredients and devices being produced, and those having been produced and sold or distributed in the past year.

Date of Government Version: 07/20/2020 Date Data Arrived at EDR: 07/21/2020 Date Made Active in Reports: 10/08/2020 Number of Days to Update: 79 Source: EPA Telephone: 202-564-4203 Last EDR Contact: 10/19/2020 Next Scheduled EDR Contact: 02/01/2021 Data Release Frequency: Annually

ROD: Records Of Decision

Record of Decision. ROD documents mandate a permanent remedy at an NPL (Superfund) site containing technical and health information to aid in the cleanup.

Date of Government Version: 10/28/2020 Date Data Arrived at EDR: 11/05/2020 Date Made Active in Reports: 11/25/2020 Number of Days to Update: 20 Source: EPA Telephone: 703-416-0223 Last EDR Contact: 12/02/2020 Next Scheduled EDR Contact: 03/15/2021 Data Release Frequency: Annually

RMP: Risk Management Plans

When Congress passed the Clean Air Act Amendments of 1990, it required EPA to publish regulations and guidance for chemical accident prevention at facilities using extremely hazardous substances. The Risk Management Program Rule (RMP Rule) was written to implement Section 112(r) of these amendments. The rule, which built upon existing industry codes and standards, requires companies of all sizes that use certain flammable and toxic substances to develop a Risk Management Program, which includes a(n): Hazard assessment that details the potential effects of an accidental release, an accident history of the last five years, and an evaluation of worst-case and alternative accidental releases; Prevention program that includes safety precautions and maintenance, monitoring, and employee training measures; and Emergency response program that spells out emergency health care, employee training measures and procedures for informing the public and response agencies (e.g the fire department) should an accident occur.

Date of Government Version: 07/24/2020 Date Data Arrived at EDR: 08/03/2020 Date Made Active in Reports: 10/21/2020 Number of Days to Update: 79 Source: Environmental Protection Agency Telephone: 202-564-8600 Last EDR Contact: 10/14/2020 Next Scheduled EDR Contact: 02/01/2021 Data Release Frequency: Varies

RAATS: RCRA Administrative Action Tracking System

RCRA Administration Action Tracking System. RAATS contains records based on enforcement actions issued under RCRA pertaining to major violators and includes administrative and civil actions brought by the EPA. For administration actions after September 30, 1995, data entry in the RAATS database was discontinued. EPA will retain a copy of the database for historical records. It was necessary to terminate RAATS because a decrease in agency resources made it impossible to continue to update the information contained in the database.

Date of Government Version: 04/17/1995 Date Data Arrived at EDR: 07/03/1995 Date Made Active in Reports: 08/07/1995 Number of Days to Update: 35 Source: EPA Telephone: 202-564-4104 Last EDR Contact: 06/02/2008 Next Scheduled EDR Contact: 09/01/2008 Data Release Frequency: No Update Planned

PRP: Potentially Responsible Parties A listing of verified Potentially Responsible Parties		
Date of Government Version: 04/27/2020 Date Data Arrived at EDR: 05/06/2020 Date Made Active in Reports: 06/09/2020 Number of Days to Update: 34	Source: EPA Telephone: 202-564-6023 Last EDR Contact: 12/02/2020 Next Scheduled EDR Contact: 02/15/2021 Data Release Frequency: Quarterly	
PADS: PCB Activity Database System PCB Activity Database. PADS Identifies gener of PCB's who are required to notify the EPA of	rators, transporters, commercial storers and/or brokers and disposers f such activities.	
Date of Government Version: 10/09/2019 Date Data Arrived at EDR: 10/11/2019 Date Made Active in Reports: 12/20/2019 Number of Days to Update: 70	Source: EPA Telephone: 202-566-0500 Last EDR Contact: 10/02/2020 Next Scheduled EDR Contact: 01/18/2021 Data Release Frequency: Annually	
	m (ICIS) supports the information needs of the national enforcement e needs of the National Pollutant Discharge Elimination System (NPDES)	
Date of Government Version: 11/18/2016 Date Data Arrived at EDR: 11/23/2016 Date Made Active in Reports: 02/10/2017 Number of Days to Update: 79	Source: Environmental Protection Agency Telephone: 202-564-2501 Last EDR Contact: 10/01/2020 Next Scheduled EDR Contact: 01/18/2021 Data Release Frequency: Quarterly	
FTTS tracks administrative cases and pesticid	deral Insecticide, Fungicide, & Rodenticide Act)/TSCA (Toxic Substances Control Act) le enforcement actions and compliance activities related to FIFRA, Community Right-to-Know Act). To maintain currency, EDR contacts the	
Date of Government Version: 04/09/2009 Date Data Arrived at EDR: 04/16/2009 Date Made Active in Reports: 05/11/2009 Number of Days to Update: 25	Source: EPA/Office of Prevention, Pesticides and Toxic Substances Telephone: 202-566-1667 Last EDR Contact: 08/18/2017 Next Scheduled EDR Contact: 12/04/2017 Data Release Frequency: No Update Planned	
FTTS INSP: FIFRA/ TSCA Tracking System - FIFRA (Federal Insecticide, Fungicide, & Rodenticide Act)/TSCA (Toxic Substances Control Act) A listing of FIFRA/TSCA Tracking System (FTTS) inspections and enforcements.		
Date of Government Version: 04/09/2009 Date Data Arrived at EDR: 04/16/2009 Date Made Active in Reports: 05/11/2009 Number of Days to Update: 25	Source: EPA Telephone: 202-566-1667 Last EDR Contact: 08/18/2017 Next Scheduled EDR Contact: 12/04/2017 Data Release Frequency: No Update Planned	
	y Commission and contains a list of approximately 8,100 sites which th are subject to NRC licensing requirements. To maintain currency, s.	
Date of Government Version: 08/05/2020 Date Data Arrived at EDR: 08/10/2020 Date Made Active in Reports: 10/08/2020 Number of Days to Update: 59	Source: Nuclear Regulatory Commission Telephone: 301-415-7169 Last EDR Contact: 10/12/2020 Next Scheduled EDR Contact: 01/31/2021 Data Release Frequency: Quarterly	

COAL ASH DOE: Steam-Electric Plant Operation Data A listing of power plants that store ash in surface ponds.

Date of Government Version: 12/31/2018	Source: Department of Energy
Date Data Arrived at EDR: 12/04/2019	Telephone: 202-586-8719
Date Made Active in Reports: 01/15/2020	Last EDR Contact: 12/01/2020
Number of Days to Update: 42	Next Scheduled EDR Contact: 03/15/2021 Data Release Frequency: Varies

COAL ASH EPA: Coal Combustion Residues Surface Impoundments List A listing of coal combustion residues surface impoundments with high hazard potential ratings.

-	
Date of Government Version: 01/12/2017	Source: Environmental Protection Agency
Date Data Arrived at EDR: 03/05/2019	Telephone: N/A
Date Made Active in Reports: 11/11/2019	Last EDR Contact: 11/30/2020
Number of Days to Update: 251	Next Scheduled EDR Contact: 03/15/2021
	Data Release Frequency: Varies

PCB TRANSFORMER: PCB Transformer Registration Database

The database of PCB transformer registrations that includes all PCB registration submittals.

Date of Government Version: 09/13/2019	Source: Environmental Protection Agency
Date Data Arrived at EDR: 11/06/2019	Telephone: 202-566-0517
Date Made Active in Reports: 02/10/2020	Last EDR Contact: 11/06/2021
Number of Days to Update: 96	Next Scheduled EDR Contact: 02/15/2021
	Data Release Frequency: Varies

RADINFO: Radiation Information Database

The Radiation Information Database (RADINFO) contains information about facilities that are regulated by U.S. Environmental Protection Agency (EPA) regulations for radiation and radioactivity.

Date of Government Version: 07/01/2019 Date Data Arrived at EDR: 07/01/2019 Date Made Active in Reports: 09/23/2019 Number of Days to Update: 84 Source: Environmental Protection Agency Telephone: 202-343-9775 Last EDR Contact: 09/24/2020 Next Scheduled EDR Contact: 01/11/2021 Data Release Frequency: Quarterly

HIST FTTS: FIFRA/TSCA Tracking System Administrative Case Listing

A complete administrative case listing from the FIFRA/TSCA Tracking System (FTTS) for all ten EPA regions. The information was obtained from the National Compliance Database (NCDB). NCDB supports the implementation of FIFRA (Federal Insecticide, Fungicide, and Rodenticide Act) and TSCA (Toxic Substances Control Act). Some EPA regions are now closing out records. Because of that, and the fact that some EPA regions are not providing EPA Headquarters with updated records, it was decided to create a HIST FTTS database. It included records that may not be included in the newer FTTS database updates. This database is no longer updated.

Date of Government Version: 10/19/2006	Source: Environmental Protection Agency
Date Data Arrived at EDR: 03/01/2007	Telephone: 202-564-2501
Date Made Active in Reports: 04/10/2007	Last EDR Contact: 12/17/2007
Number of Days to Update: 40	Next Scheduled EDR Contact: 03/17/2008
	Data Release Frequency: No Update Planned

HIST FTTS INSP: FIFRA/TSCA Tracking System Inspection & Enforcement Case Listing

A complete inspection and enforcement case listing from the FIFRA/TSCA Tracking System (FTTS) for all ten EPA regions. The information was obtained from the National Compliance Database (NCDB). NCDB supports the implementation of FIFRA (Federal Insecticide, Fungicide, and Rodenticide Act) and TSCA (Toxic Substances Control Act). Some EPA regions are now closing out records. Because of that, and the fact that some EPA regions are not providing EPA Headquarters with updated records, it was decided to create a HIST FTTS database. It included records that may not be included in the newer FTTS database updates. This database is no longer updated.

	Date of Government Version: 10/19/2006 Date Data Arrived at EDR: 03/01/2007 Date Made Active in Reports: 04/10/2007 Number of Days to Update: 40	Source: Environmental Protection Agency Telephone: 202-564-2501 Last EDR Contact: 12/17/2008 Next Scheduled EDR Contact: 03/17/2008 Data Release Frequency: No Update Planned
DOT	OPS: Incident and Accident Data Department of Transporation, Office of Pipeline	e Safety Incident and Accident data.
	Date of Government Version: 01/02/2020 Date Data Arrived at EDR: 01/28/2020 Date Made Active in Reports: 04/17/2020 Number of Days to Update: 80	Source: Department of Transporation, Office of Pipeline Safety Telephone: 202-366-4595 Last EDR Contact: 10/27/2020 Next Scheduled EDR Contact: 02/08/2021 Data Release Frequency: Quarterly
CONSENT: Superfund (CERCLA) Consent Decrees Major legal settlements that establish responsibility and standards for cleanup at NPL (Superfund) sites. Released periodically by United States District Courts after settlement by parties to litigation matters.		
	Date of Government Version: 06/30/2020 Date Data Arrived at EDR: 07/15/2020 Date Made Active in Reports: 07/21/2020 Number of Days to Update: 6	Source: Department of Justice, Consent Decree Library Telephone: Varies Last EDR Contact: 10/01/2020 Next Scheduled EDR Contact: 01/18/2021 Data Release Frequency: Varies
BRS: Biennial Reporting System The Biennial Reporting System is a national system administered by the EPA that collects data on the generation and management of hazardous waste. BRS captures detailed data from two groups: Large Quantity Generators (LQG) and Treatment, Storage, and Disposal Facilities.		
	Date of Government Version: 12/31/2017 Date Data Arrived at EDR: 06/22/2020 Date Made Active in Reports: 11/20/2020 Number of Days to Update: 151	Source: EPA/NTIS Telephone: 800-424-9346 Last EDR Contact: 09/22/2020 Next Scheduled EDR Contact: 01/04/2021 Data Release Frequency: Biennially
INDI	AN RESERV: Indian Reservations This map layer portrays Indian administered la than 640 acres.	nds of the United States that have any area equal to or greater
	Date of Government Version: 12/31/2014 Date Data Arrived at EDR: 07/14/2015 Date Made Active in Reports: 01/10/2017 Number of Days to Update: 546	Source: USGS Telephone: 202-208-3710 Last EDR Contact: 10/06/2020 Next Scheduled EDR Contact: 01/18/2021 Data Release Frequency: Semi-Annually
FUSRAP: Formerly Utilized Sites Remedial Action Program DOE established the Formerly Utilized Sites Remedial Action Program (FUSRAP) in 1974 to remediate sites where radioactive contamination remained from Manhattan Project and early U.S. Atomic Energy Commission (AEC) operations.		
	Date of Government Version: 08/08/2017 Date Data Arrived at EDR: 09/11/2018 Date Made Active in Reports: 09/14/2018 Number of Days to Update: 3	Source: Department of Energy Telephone: 202-586-3559 Last EDR Contact: 11/06/2020 Next Scheduled EDR Contact: 02/15/2021 Data Release Frequency: Varies
UMT	RA: Uranium Mill Tailings Sites	for federal government use in national defense programs. When the mills

Uranium ore was mined by private companies for federal government use in national defense programs. When the mills shut down, large piles of the sand-like material (mill tailings) remain after uranium has been extracted from the ore. Levels of human exposure to radioactive materials from the piles are low; however, in some cases tailings were used as construction materials before the potential health hazards of the tailings were recognized.

Date of Government Version: 08/30/2019 Date Data Arrived at EDR: 11/15/2019 Date Made Active in Reports: 01/28/2020 Number of Days to Update: 74	Source: Department of Energy Telephone: 505-845-0011 Last EDR Contact: 11/20/2020 Next Scheduled EDR Contact: 03/01/2021 Data Release Frequency: Varies	
LEAD SMELTER 1: Lead Smelter Sites A listing of former lead smelter site locations.		
Date of Government Version: 10/28/2020 Date Data Arrived at EDR: 11/05/2020 Date Made Active in Reports: 11/25/2020 Number of Days to Update: 20	Source: Environmental Protection Agency Telephone: 703-603-8787 Last EDR Contact: 12/02/2020 Next Scheduled EDR Contact: 01/11/2021 Data Release Frequency: Varies	
	re secondary lead smelting was done from 1931and 1964. These sites estion or inhalation of contaminated soil or dust	
Date of Government Version: 04/05/2001 Date Data Arrived at EDR: 10/27/2010 Date Made Active in Reports: 12/02/2010 Number of Days to Update: 36	Source: American Journal of Public Health Telephone: 703-305-6451 Last EDR Contact: 12/02/2009 Next Scheduled EDR Contact: N/A Data Release Frequency: No Update Planned	
US AIRS (AFS): Aerometric Information Retrieval System Facility Subsystem (AFS) The database is a sub-system of Aerometric Information Retrieval System (AIRS). AFS contains compliance data on air pollution point sources regulated by the U.S. EPA and/or state and local air regulatory agencies. This information comes from source reports by various stationary sources of air pollution, such as electric power plants, steel mills, factories, and universities, and provides information about the air pollutants they produce. Action, air program, air program pollutant, and general level plant data. It is used to track emissions and compliance data from industrial plants.		
Date of Government Version: 10/12/2016 Date Data Arrived at EDR: 10/26/2016 Date Made Active in Reports: 02/03/2017 Number of Days to Update: 100	Source: EPA Telephone: 202-564-2496 Last EDR Contact: 09/26/2017 Next Scheduled EDR Contact: 01/08/2018 Data Release Frequency: Annually	
US AIRS MINOR: Air Facility System Data A listing of minor source facilities.		
Date of Government Version: 10/12/2016 Date Data Arrived at EDR: 10/26/2016 Date Made Active in Reports: 02/03/2017 Number of Days to Update: 100	Source: EPA Telephone: 202-564-2496 Last EDR Contact: 09/26/2017 Next Scheduled EDR Contact: 01/08/2018 Data Release Frequency: Annually	
MINES VIOLATIONS: MSHA Violation Assessmen Mines violation and assessment information.	t Data Department of Labor, Mine Safety & Health Administration.	
Date of Government Version: 09/10/2020 Date Data Arrived at EDR: 09/15/2020 Date Made Active in Reports: 11/20/2020 Number of Days to Update: 66	Source: DOL, Mine Safety & Health Admi Telephone: 202-693-9424 Last EDR Contact: 11/24/2020 Next Scheduled EDR Contact: 03/15/2021 Data Release Frequency: Quarterly	
US MINES: Mines Master Index File	d for mines active or opened since 1971. The data also includes	

Contains all mine identification numbers issued for mines active or opened since 1971. The data also includes violation information.

Date of Government Version: 08/04/2020 Date Data Arrived at EDR: 08/25/2020 Date Made Active in Reports: 11/18/2020 Number of Days to Update: 85 Source: Department of Labor, Mine Safety and Health Administration Telephone: 303-231-5959 Last EDR Contact: 11/23/2020 Next Scheduled EDR Contact: 03/08/2021 Data Release Frequency: Semi-Annually

US MINES 2: Ferrous and Nonferrous Metal Mines Database Listing

This map layer includes ferrous (ferrous metal mines are facilities that extract ferrous metals, such as iron ore or molybdenum) and nonferrous (Nonferrous metal mines are facilities that extract nonferrous metals, such as gold, silver, copper, zinc, and lead) metal mines in the United States.

Date of Government Version: 05/06/2020	Source: USGS
Date Data Arrived at EDR: 05/27/2020	Telephone: 703-648-7709
Date Made Active in Reports: 08/13/2020	Last EDR Contact: 11/25/2020
Number of Days to Update: 78	Next Scheduled EDR Contact: 03/08/2021
	Data Release Frequency: Varies

US MINES 3: Active Mines & Mineral Plants Database Listing

Active Mines and Mineral Processing Plant operations for commodities monitored by the Minerals Information Team of the USGS.

Date of Government Version: 04/14/2011 Date Data Arrived at EDR: 06/08/2011 Date Made Active in Reports: 09/13/2011 Number of Days to Update: 97 Source: USGS Telephone: 703-648-7709 Last EDR Contact: 11/25/2020 Next Scheduled EDR Contact: 03/08/2021 Data Release Frequency: Varies

ABANDONED MINES: Abandoned Mines

An inventory of land and water impacted by past mining (primarily coal mining) is maintained by OSMRE to provide information needed to implement the Surface Mining Control and Reclamation Act of 1977 (SMCRA). The inventory contains information on the location, type, and extent of AML impacts, as well as, information on the cost associated with the reclamation of those problems. The inventory is based upon field surveys by State, Tribal, and OSMRE program officials. It is dynamic to the extent that it is modified as new problems are identified and existing problems are reclaimed.

Date of Government Version: 06/22/2020 Date Data Arrived at EDR: 06/22/2020 Date Made Active in Reports: 09/10/2020 Number of Days to Update: 80 Source: Department of Interior Telephone: 202-208-2609 Last EDR Contact: 12/01/2020 Next Scheduled EDR Contact: 03/22/2021 Data Release Frequency: Quarterly

FINDS: Facility Index System/Facility Registry System

Facility Index System. FINDS contains both facility information and 'pointers' to other sources that contain more detail. EDR includes the following FINDS databases in this report: PCS (Permit Compliance System), AIRS (Aerometric Information Retrieval System), DOCKET (Enforcement Docket used to manage and track information on civil judicial enforcement cases for all environmental statutes), FURS (Federal Underground Injection Control), C-DOCKET (Criminal Docket System used to track criminal enforcement actions for all environmental statutes), FFIS (Federal Facilities Information System), STATE (State Environmental Laws and Statutes), and PADS (PCB Activity Data System).

Date of Government Version: 09/04/2020 Date Data Arrived at EDR: 09/15/2020 Date Made Active in Reports: 11/20/2020 Number of Days to Update: 66 Source: EPA Telephone: (415) 947-8000 Last EDR Contact: 12/01/2020 Next Scheduled EDR Contact: 03/15/2021 Data Release Frequency: Quarterly

ECHO: Enforcement & Compliance History Information

ECHO provides integrated compliance and enforcement information for about 800,000 regulated facilities nationwide.

Date of Government Version: 06/27/2020 Date Data Arrived at EDR: 07/02/2020 Date Made Active in Reports: 09/28/2020 Number of Days to Update: 88 Source: Environmental Protection Agency Telephone: 202-564-2280 Last EDR Contact: 10/06/2020 Next Scheduled EDR Contact: 01/18/2021 Data Release Frequency: Quarterly

DOCKET HWC: Hazardous Waste Compliance Do A complete list of the Federal Agency Hazard	
Date of Government Version: 05/31/2018 Date Data Arrived at EDR: 07/26/2018 Date Made Active in Reports: 10/05/2018 Number of Days to Update: 71	Source: Environmental Protection Agency Telephone: 202-564-0527 Last EDR Contact: 11/17/2020 Next Scheduled EDR Contact: 03/08/2021 Data Release Frequency: Varies
UXO: Unexploded Ordnance Sites A listing of unexploded ordnance site location	s
Date of Government Version: 12/31/2018 Date Data Arrived at EDR: 07/02/2020 Date Made Active in Reports: 09/17/2020 Number of Days to Update: 77	Source: Department of Defense Telephone: 703-704-1564 Last EDR Contact: 10/08/2020 Next Scheduled EDR Contact: 01/25/2021 Data Release Frequency: Varies
FUELS PROGRAM: EPA Fuels Program Registere This listing includes facilities that are registere Programs. All companies now are required to	ed under the Part 80 (Code of Federal Regulations) EPA Fuels
Date of Government Version: 08/17/2020 Date Data Arrived at EDR: 08/17/2020 Date Made Active in Reports: 10/21/2020 Number of Days to Update: 65	Source: EPA Telephone: 800-385-6164 Last EDR Contact: 11/13/2020 Next Scheduled EDR Contact: 03/01/2021 Data Release Frequency: Quarterly
CA BOND EXP. PLAN: Bond Expenditure Plan Department of Health Services developed a s Hazardous Substance Cleanup Bond Act fund	ite-specific expenditure plan as the basis for an appropriation of ds. It is not updated.
Date of Government Version: 01/01/1989 Date Data Arrived at EDR: 07/27/1994 Date Made Active in Reports: 08/02/1994 Number of Days to Update: 6	Source: Department of Health Services Telephone: 916-255-2118 Last EDR Contact: 05/31/1994 Next Scheduled EDR Contact: N/A Data Release Frequency: No Update Planned
CORTESE: "Cortese" Hazardous Waste & Substan The sites for the list are designated by the Sta Board (SWF/LS), and the Department of Toxi	ate Water Resource Control Board (LUST), the Integrated Waste
Date of Government Version: 06/22/2020 Date Data Arrived at EDR: 06/22/2020 Date Made Active in Reports: 09/04/2020 Number of Days to Update: 74	Source: CAL EPA/Office of Emergency Information Telephone: 916-323-3400 Last EDR Contact: 09/23/2020 Next Scheduled EDR Contact: 01/04/2021 Data Release Frequency: Quarterly
CUPA LIVERMORE-PLEASANTON: CUPA Facility list of facilities associated with the various CU	, ,
Date of Government Version: 05/01/2019 Date Data Arrived at EDR: 05/14/2019 Date Made Active in Reports: 07/17/2019 Number of Days to Update: 64	Source: Livermore-Pleasanton Fire Department Telephone: 925-454-2361 Last EDR Contact: 11/13/2020 Next Scheduled EDR Contact: 02/22/2021 Data Release Frequency: Varies
DRYCLEAN SOUTH COAST: South Coast Air Qua	ality Management District Drycleaner Listing

DRYCLEAN SOUTH COAST: South Coast Air Quality Management District Drycleaner Listing A listing of dry cleaners in the South Coast Air Quality Management District

Date of Government Version: 08/19/2020 Date Data Arrived at EDR: 08/21/2020 Date Made Active in Reports: 09/04/2020 Number of Days to Update: 14	Source: South Coast Air Quality Management District Telephone: 909-396-3211 Last EDR Contact: 11/16/2020 Next Scheduled EDR Contact: 03/08/2021 Data Release Frequency: Varies	
DRYCLEAN AVAQMD: Antelope Valley Air Quality Management District Drycleaner Listing A listing of dry cleaners in the Antelope Valley Air Quality Management District.		
Date of Government Version: 08/25/2020 Date Data Arrived at EDR: 08/26/2020 Date Made Active in Reports: 11/13/2020 Number of Days to Update: 79	Source: Antelope Valley Air Quality Management District Telephone: 661-723-8070 Last EDR Contact: 11/23/2020 Next Scheduled EDR Contact: 03/15/2021 Data Release Frequency: Varies	
power laundries, family and commercial; gar	EPA ID numbers. These are facilities with certain SIC codes: ment pressing and cleaner's agents; linen supply; coin-operated laundries s; carpet and upholster cleaning; industrial launderers; laundry and	
Date of Government Version: 08/06/2020 Date Data Arrived at EDR: 08/28/2020 Date Made Active in Reports: 11/17/2020 Number of Days to Update: 81	Source: Department of Toxic Substance Control Telephone: 916-327-4498 Last EDR Contact: 11/23/2020 Next Scheduled EDR Contact: 03/15/2021 Data Release Frequency: Annually	
EMI: Emissions Inventory Data Toxics and criteria pollutant emissions data of	collected by the ARB and local air pollution agencies.	
Date of Government Version: 12/31/2018 Date Data Arrived at EDR: 06/16/2020 Date Made Active in Reports: 08/28/2020 Number of Days to Update: 73	Source: California Air Resources Board Telephone: 916-322-2990 Last EDR Contact: 09/18/2020 Next Scheduled EDR Contact: 12/28/2020 Data Release Frequency: Varies	
ENF: Enforcement Action Listing A listing of Water Board Enforcement Actions Violation, Expedited Payment Letter, and Sta	s. Formal is everything except Oral/Verbal Communication, Notice of ff Enforcement Letter.	
Date of Government Version: 07/20/2020 Date Data Arrived at EDR: 07/21/2020 Date Made Active in Reports: 10/07/2020 Number of Days to Update: 78	Source: State Water Resoruces Control Board Telephone: 916-445-9379 Last EDR Contact: 10/19/2020 Next Scheduled EDR Contact: 02/01/2021 Data Release Frequency: Varies	
Financial Assurance 1: Financial Assurance Inforr Financial Assurance information	nation Listing	
Date of Government Version: 07/13/2020 Date Data Arrived at EDR: 07/16/2020 Date Made Active in Reports: 09/29/2020 Number of Days to Update: 75	Source: Department of Toxic Substances Control Telephone: 916-255-3628 Last EDR Contact: 10/13/2020 Next Scheduled EDR Contact: 02/01/2021 Data Release Frequency: Varies	
Financial Assurance 2: Financial Assurance Inform	nation Listing	

A listing of financial assurance information for solid waste facilities. Financial assurance is intended to ensure that resources are available to pay for the cost of closure, post-closure care, and corrective measures if the owner or operator of a regulated facility is unable or unwilling to pay.

Date of Government Version: 08/05/2020 Date Data Arrived at EDR: 08/05/2020 Date Made Active in Reports: 10/23/2020 Number of Days to Update: 79 Source: California Integrated Waste Management Board Telephone: 916-341-6066 Last EDR Contact: 11/04/2020 Next Scheduled EDR Contact: 02/22/2021 Data Release Frequency: Varies

HAZNET: Facility and Manifest Data

Facility and Manifest Data. The data is extracted from the copies of hazardous waste manifests received each year by the DTSC. The annual volume of manifests is typically 700,000 - 1,000,000 annually, representing approximately 350,000 - 500,000 shipments. Data are from the manifests submitted without correction, and therefore many contain some invalid values for data elements such as generator ID, TSD ID, waste category, and disposal method. This database begins with calendar year 1993.

Date of Government Version: 12/31/2019Source: California Environmental Protection AgencyDate Data Arrived at EDR: 04/15/2020Telephone: 916-255-1136Date Made Active in Reports: 07/02/2020Last EDR Contact: 10/05/2020Number of Days to Update: 78Next Scheduled EDR Contact: 01/18/2021Data Release Frequency: Annually

ICE: ICE

Contains data pertaining to the Permitted Facilities with Inspections / Enforcements sites tracked in Envirostor.

Source: Department of Toxic Subsances Control
Telephone: 877-786-9427
Last EDR Contact: 11/13/2020
Next Scheduled EDR Contact: 03/01/2021
Data Release Frequency: Quarterly

HIST CORTESE: Hazardous Waste & Substance Site List

The sites for the list are designated by the State Water Resource Control Board [LUST], the Integrated Waste Board [SWF/LS], and the Department of Toxic Substances Control [CALSITES]. This listing is no longer updated by the state agency.

Date of Government Version: 04/01/2001 Date Data Arrived at EDR: 01/22/2009 Date Made Active in Reports: 04/08/2009 Number of Days to Update: 76 Source: Department of Toxic Substances Control Telephone: 916-323-3400 Last EDR Contact: 01/22/2009 Next Scheduled EDR Contact: N/A Data Release Frequency: No Update Planned

HWP: EnviroStor Permitted Facilities Listing

Detailed information on permitted hazardous waste facilities and corrective action ("cleanups") tracked in EnviroStor.

Date of Government Version: 08/17/2020 Date Data Arrived at EDR: 08/17/2020	Source: Department of Toxic Substances Control Telephone: 916-323-3400
Date Made Active in Reports: 11/05/2020	Last EDR Contact: 11/13/2020
Number of Days to Update: 80	Next Scheduled EDR Contact: 03/01/2021 Data Release Frequency: Quarterly

HWT: Registered Hazardous Waste Transporter Database

A listing of hazardous waste transporters. In California, unless specifically exempted, it is unlawful for any person to transport hazardous wastes unless the person holds a valid registration issued by DTSC. A hazardous waste transporter registration is valid for one year and is assigned a unique registration number.

Date of Government Version: 07/06/2020 Date Data Arrived at EDR: 07/07/2020 Date Made Active in Reports: 09/17/2020 Number of Days to Update: 72 Source: Department of Toxic Substances Control Telephone: 916-440-7145 Last EDR Contact: 10/06/2020 Next Scheduled EDR Contact: 01/18/2021 Data Release Frequency: Quarterly

MINES: Mines Site Location Listing		
A listing of mine site locations from the Office Date of Government Version: 09/08/2020 Date Data Arrived at EDR: 09/08/2020 Date Made Active in Reports: 11/30/2020 Number of Days to Update: 83	of Mine Reclamation. Source: Department of Conservation Telephone: 916-322-1080 Last EDR Contact: 12/08/2020 Next Scheduled EDR Contact: 03/22/2021 Data Release Frequency: Quarterly	
	WMP) ensures the proper handling and disposal of medical waste by permitting int Facilities (PDF) and Transfer Stations (PDF) throughout the	
Date of Government Version: 08/31/2020 Date Data Arrived at EDR: 08/31/2020 Date Made Active in Reports: 11/20/2020 Number of Days to Update: 81	Source: Department of Public Health Telephone: 916-558-1784 Last EDR Contact: 12/01/2020 Next Scheduled EDR Contact: 03/15/2021 Data Release Frequency: Varies	
NPDES: NPDES Permits Listing A listing of NPDES permits, including stormwater.		
Date of Government Version: 08/10/2020 Date Data Arrived at EDR: 08/10/2020 Date Made Active in Reports: 10/29/2020 Number of Days to Update: 80	Source: State Water Resources Control Board Telephone: 916-445-9379 Last EDR Contact: 11/09/2020 Next Scheduled EDR Contact: 02/22/2021 Data Release Frequency: Quarterly	
	the Department of Pesticide Regulation. The DPR issues licenses s that apply or sell pesticides; Pest control dealers and brokers; applications.	
Date of Government Version: 08/31/2020 Date Data Arrived at EDR: 08/31/2020 Date Made Active in Reports: 11/20/2020 Number of Days to Update: 81	Source: Department of Pesticide Regulation Telephone: 916-445-4038 Last EDR Contact: 12/01/2020 Next Scheduled EDR Contact: 03/15/2021 Data Release Frequency: Quarterly	
PROC: Certified Processors Database A listing of certified processors.		
Date of Government Version: 09/08/2020 Date Data Arrived at EDR: 09/08/2020 Date Made Active in Reports: 12/01/2020 Number of Days to Update: 84	Source: Department of Conservation Telephone: 916-323-3836 Last EDR Contact: 12/08/2020 Next Scheduled EDR Contact: 03/22/2021 Data Release Frequency: Quarterly	
	d to counties by the State Water Resources Control Board and the atabase is no longer updated by the reporting agency.	
Date of Government Version: 08/21/2020 Date Data Arrived at EDR: 08/21/2020 Date Made Active in Reports: 08/27/2020 Number of Days to Update: 6	Source: State Water Resources Control Board Telephone: 916-445-3846 Last EDR Contact: 12/07/2020 Next Scheduled EDR Contact: 03/29/2021 Data Release Frequency: No Lindate Planned	

Data Release Frequency: No Update Planned

UIC: UIC Listing

A listing of wells identified as underground injection wells, in the California Oil and Gas Wells database.

Date of Government Version: 09/08/2020 Date Data Arrived at EDR: 09/08/2020 Date Made Active in Reports: 12/01/2020 Number of Days to Update: 84 Source: Deaprtment of Conservation Telephone: 916-445-2408 Last EDR Contact: 12/08/2020 Next Scheduled EDR Contact: 03/22/2021 Data Release Frequency: Varies

UIC GEO: Underground Injection Control Sites (GEOTRACKER) Underground control injection sites

Date of Government Version: 09/08/2020 Date Data Arrived at EDR: 09/08/2020 Date Made Active in Reports: 11/30/2020 Number of Days to Update: 83

Source: State Water Resource Control Board Telephone: 866-480-1028 Last EDR Contact: 12/04/2020 Next Scheduled EDR Contact: 03/22/2021 Data Release Frequency: Varies

WASTEWATER PITS: Oil Wastewater Pits Listing

Water officials discovered that oil producers have been dumping chemical-laden wastewater into hundreds of unlined pits that are operating without proper permits. Inspections completed by the Central Valley Regional Water Quality Control Board revealed the existence of previously unidentified waste sites. The water boards review found that more than one-third of the region's active disposal pits are operating without permission.

Date of Government Version: 11/19/2019 Date Data Arrived at EDR: 01/07/2020 Date Made Active in Reports: 03/09/2020 Number of Days to Update: 62 Source: RWQCB, Central Valley Region Telephone: 559-445-5577 Last EDR Contact: 10/09/2020 Next Scheduled EDR Contact: 01/18/2021 Data Release Frequency: Varies

WDS: Waste Discharge System

Sites which have been issued waste discharge requirements.

Date of Government Version: 06/19/2007	Source: State Water Resources Control Board
Date Data Arrived at EDR: 06/20/2007	Telephone: 916-341-5227
Date Made Active in Reports: 06/29/2007	Last EDR Contact: 11/13/2020
Number of Days to Update: 9	Next Scheduled EDR Contact: 03/01/2021 Data Release Frequency: No Update Planned

WIP: Well Investigation Program Case List

Well Investigation Program case in the San Gabriel and San Fernando Valley area.

Date of Government Version: 07/03/2009	Source: Los Angeles Water Quality Control Board
Date Data Arrived at EDR: 07/21/2009	Telephone: 213-576-6726
Date Made Active in Reports: 08/03/2009	Last EDR Contact: 09/16/2020
Number of Days to Update: 13	Next Scheduled EDR Contact: 01/04/2021
	Data Release Frequency: No Update Planned

MILITARY PRIV SITES: Military Privatized Sites (GEOTRACKER) Military privatized sites

Date of Government Version: 09/08/2020 Date Data Arrived at EDR: 09/08/2020 Date Made Active in Reports: 11/30/2020 Number of Days to Update: 83 Source: State Water Resources Control Board Telephone: 866-480-1028 Last EDR Contact: 12/04/2020 Next Scheduled EDR Contact: 03/22/2021 Data Release Frequency: Varies

PROJECT: Project Sites (GEOTRACKER) Projects sites

Date of Government Version: 09/08/2020 Date Data Arrived at EDR: 09/08/2020 Date Made Active in Reports: 11/30/2020 Number of Days to Update: 83 Source: State Water Resources Control Board Telephone: 866-480-1028 Last EDR Contact: 12/04/2020 Next Scheduled EDR Contact: 03/22/2021 Data Release Frequency: Varies

WDR: Waste Discharge Requirements Listing

In general, the Waste Discharge Requirements (WDRs) Program (sometimes also referred to as the "Non Chapter 15 (Non 15) Program") regulates point discharges that are exempt pursuant to Subsection 20090 of Title 27 and not subject to the Federal Water Pollution Control Act. Exemptions from Title 27 may be granted for nine categories of discharges (e.g., sewage, wastewater, etc.) that meet, and continue to meet, the preconditions listed for each specific exemption. The scope of the WDRs Program also includes the discharge of wastes classified as inert, pursuant to section 20230 of Title 27.

Date of Government Version: 09/08/2020 Date Data Arrived at EDR: 09/08/2020 Date Made Active in Reports: 12/01/2020 Number of Days to Update: 84 Source: State Water Resources Control Board Telephone: 916-341-5810 Last EDR Contact: 12/08/2020 Next Scheduled EDR Contact: 03/22/2021 Data Release Frequency: Quarterly

CIWQS: California Integrated Water Quality System

The California Integrated Water Quality System (CIWQS) is a computer system used by the State and Regional Water Quality Control Boards to track information about places of environmental interest, manage permits and other orders, track inspections, and manage violations and enforcement activities.

Date of Government Version: 08/31/2020 Date Data Arrived at EDR: 08/31/2020 Date Made Active in Reports: 11/20/2020 Number of Days to Update: 81 Source: State Water Resources Control Board Telephone: 866-794-4977 Last EDR Contact: 12/01/2020 Next Scheduled EDR Contact: 03/01/2021 Data Release Frequency: Varies

CERS: CalEPA Regulated Site Portal Data

The CalEPA Regulated Site Portal database combines data about environmentally regulated sites and facilities in California into a single database. It combines data from a variety of state and federal databases, and provides an overview of regulated activities across the spectrum of environmental programs for any given location in California. These activities include hazardous materials and waste, state and federal cleanups, impacted ground and surface waters, and toxic materials

Date of Government Version: 07/20/2020 Date Data Arrived at EDR: 07/21/2020 Date Made Active in Reports: 10/07/2020 Number of Days to Update: 78 Source: California Environmental Protection Agency Telephone: 916-323-2514 Last EDR Contact: 10/19/2020 Next Scheduled EDR Contact: 02/01/2021 Data Release Frequency: Varies

NON-CASE INFO: Non-Case Information Sites (GEOTRACKER) Non-Case Information sites

Date of Government Version: 09/08/2020 Date Data Arrived at EDR: 09/08/2020 Date Made Active in Reports: 11/30/2020 Number of Days to Update: 83 Source: State Water Resources Control Board Telephone: 866-480-1028 Last EDR Contact: 12/04/2020 Next Scheduled EDR Contact: 03/22/2021 Data Release Frequency: Varies

OTHER OIL GAS: Other Oil & Gas Projects Sites (GEOTRACKER) Other Oil & Gas Projects sites

Date of Government Version: 09/08/2020	Source: State Water Resources Control Board
Date Data Arrived at EDR: 09/08/2020	Telephone: 866-480-1028
Date Made Active in Reports: 11/30/2020	Last EDR Contact: 12/04/2020
Number of Days to Update: 83	Next Scheduled EDR Contact: 03/22/2021
	Data Release Frequency: Varies

PROD WATER PONDS: Produced Water Ponds Si Produced water ponds sites	tes (GEOTRACKER)
Date of Government Version: 09/08/2020 Date Data Arrived at EDR: 09/08/2020 Date Made Active in Reports: 11/30/2020 Number of Days to Update: 83	Source: State Water Resources Control Board Telephone: 866-480-1028 Last EDR Contact: 12/04/2020 Next Scheduled EDR Contact: 03/22/2021 Data Release Frequency: Varies
SAMPLING POINT: Sampling Point ? Public Sites (Sampling point - public sites	GEOTRACKER)
Date of Government Version: 09/08/2020 Date Data Arrived at EDR: 09/08/2020 Date Made Active in Reports: 11/30/2020 Number of Days to Update: 83	Source: State Water Resources Control Board Telephone: 866-480-1028 Last EDR Contact: 12/04/2020 Next Scheduled EDR Contact: 03/22/2021 Data Release Frequency: Varies
	is, a depiction of the monitoring network, and the facilities, boundaries, and the features (oil and gas wells, produced water ponds, UIC
Date of Government Version: 09/08/2020 Date Data Arrived at EDR: 09/08/2020 Date Made Active in Reports: 11/30/2020 Number of Days to Update: 83	Source: State Water Resources Control Board Telephone: 866-480-1028 Last EDR Contact: 12/04/2020 Next Scheduled EDR Contact: 03/22/2021 Data Release Frequency: Varies
	on system that contains data on National Pollutant Discharge Elimination tracks the permit, compliance, and enforcement status of NPDES
Date of Government Version: 07/14/2011 Date Data Arrived at EDR: 08/05/2011 Date Made Active in Reports: 09/29/2011 Number of Days to Update: 55	Source: EPA, Office of Water Telephone: 202-564-2496 Last EDR Contact: 10/02/2020 Next Scheduled EDR Contact: 01/18/2021 Data Release Frequency: Semi-Annually
PCS INACTIVE: Listing of Inactive PCS Permits An inactive permit is a facility that has shut dow	wn or is no longer discharging.
Date of Government Version: 11/05/2014 Date Data Arrived at EDR: 01/06/2015 Date Made Active in Reports: 05/06/2015 Number of Days to Update: 120	Source: EPA Telephone: 202-564-2496 Last EDR Contact: 10/02/2020 Next Scheduled EDR Contact: 01/18/2021 Data Release Frequency: Semi-Annually
PCS ENF: Enforcement data No description is available for this data	
Date of Government Version: 12/31/2014 Date Data Arrived at EDR: 02/05/2015 Date Made Active in Reports: 03/06/2015 Number of Days to Update: 29	Source: EPA Telephone: 202-564-2497 Last EDR Contact: 10/02/2020 Next Scheduled EDR Contact: 01/18/2021 Data Release Frequency: Varies
MINES MRDS: Mineral Resources Data System Mineral Resources Data System	

Date of Government Version: 04/06/2018 Date Data Arrived at EDR: 10/21/2019 Date Made Active in Reports: 10/24/2019 Number of Days to Update: 3 Source: USGS Telephone: 703-648-6533 Last EDR Contact: 11/25/2020 Next Scheduled EDR Contact: 03/08/2021 Data Release Frequency: Varies

HWTS: Hazardous Waste Tracking System

DTSC maintains the Hazardous Waste Tracking System that stores ID number information since the early 1980s and manifest data since 1993. The system collects both manifest copies from the generator and destination facility.

Date of Government Version: 10/13/2020 Date Data Arrived at EDR: 10/14/2020 Date Made Active in Reports: 11/03/2020 Number of Days to Update: 20 Source: Department of Toxic Substances Control Telephone: 916-324-2444 Last EDR Contact: 10/01/2020 Next Scheduled EDR Contact: 01/18/2021 Data Release Frequency: Varies

EDR HIGH RISK HISTORICAL RECORDS

EDR Exclusive Records

EDR MGP: EDR Proprietary Manufactured Gas Plants

The EDR Proprietary Manufactured Gas Plant Database includes records of coal gas plants (manufactured gas plants) compiled by EDR's researchers. Manufactured gas sites were used in the United States from the 1800's to 1950's to produce a gas that could be distributed and used as fuel. These plants used whale oil, rosin, coal, or a mixture of coal, oil, and water that also produced a significant amount of waste. Many of the byproducts of the gas production, such as coal tar (oily waste containing volatile and non-volatile chemicals), sludges, oils and other compounds are potentially hazardous to human health and the environment. The byproduct from this process was frequently disposed of directly at the plant site and can remain or spread slowly, serving as a continuous source of soil and groundwater contamination.

Date of Government Version: N/A Date Data Arrived at EDR: N/A Date Made Active in Reports: N/A Number of Days to Update: N/A Source: EDR, Inc. Telephone: N/A Last EDR Contact: N/A Next Scheduled EDR Contact: N/A Data Release Frequency: No Update Planned

EDR Hist Auto: EDR Exclusive Historical Auto Stations

EDR has searched selected national collections of business directories and has collected listings of potential gas station/filling station/service station sites that were available to EDR researchers. EDR's review was limited to those categories of sources that might, in EDR's opinion, include gas station/filling station/service station establishments. The categories reviewed included, but were not limited to gas, gas station, gasoline station, filling station, auto, automobile repair, auto service station, service station, etc. This database falls within a category of information EDR classifies as "High Risk Historical Records", or HRHR. EDR's HRHR effort presents unique and sometimes proprietary data about past sites and operations that typically create environmental concerns, but may not show up in current government records searches.

Date of Government Version: N/A Date Data Arrived at EDR: N/A Date Made Active in Reports: N/A Number of Days to Update: N/A Source: EDR, Inc. Telephone: N/A Last EDR Contact: N/A Next Scheduled EDR Contact: N/A Data Release Frequency: Varies

EDR Hist Cleaner: EDR Exclusive Historical Cleaners

EDR has searched selected national collections of business directories and has collected listings of potential dry cleaner sites that were available to EDR researchers. EDR's review was limited to those categories of sources that might, in EDR's opinion, include dry cleaning establishments. The categories reviewed included, but were not limited to dry cleaners, cleaners, laundry, laundromat, cleaning/laundry, wash & dry etc. This database falls within a category of information EDR classifies as "High Risk Historical Records", or HRHR. EDR's HRHR effort presents unique and sometimes proprietary data about past sites and operations that typically create environmental concerns, but may not show up in current government records searches.

Date of Government Version: N/A Date Data Arrived at EDR: N/A Date Made Active in Reports: N/A Number of Days to Update: N/A Source: EDR, Inc. Telephone: N/A Last EDR Contact: N/A Next Scheduled EDR Contact: N/A Data Release Frequency: Varies

EDR RECOVERED GOVERNMENT ARCHIVES

Exclusive Recovered Govt. Archives

RGA LF: Recovered Government Archive Solid Waste Facilities List

The EDR Recovered Government Archive Landfill database provides a list of landfills derived from historical databases and includes many records that no longer appear in current government lists. Compiled from Records formerly available from the Department of Resources Recycling and Recovery in California.

Date of Government Version: N/A Date Data Arrived at EDR: 07/01/2013 Date Made Active in Reports: 01/13/2014 Number of Days to Update: 196 Source: Department of Resources Recycling and Recovery Telephone: N/A Last EDR Contact: 06/01/2012 Next Scheduled EDR Contact: N/A Data Release Frequency: Varies

RGA LUST: Recovered Government Archive Leaking Underground Storage Tank

The EDR Recovered Government Archive Leaking Underground Storage Tank database provides a list of LUST incidents derived from historical databases and includes many records that no longer appear in current government lists. Compiled from Records formerly available from the State Water Resources Control Board in California.

Date of Government Version: N/A Date Data Arrived at EDR: 07/01/2013 Date Made Active in Reports: 12/30/2013 Number of Days to Update: 182 Source: State Water Resources Control Board Telephone: N/A Last EDR Contact: 06/01/2012 Next Scheduled EDR Contact: N/A Data Release Frequency: Varies

COUNTY RECORDS

ALAMEDA COUNTY:

CS ALAMEDA: Contaminated Sites

A listing of contaminated sites overseen by the Toxic Release Program (oil and groundwater contamination from chemical releases and spills) and the Leaking Underground Storage Tank Program (soil and ground water contamination from leaking petroleum USTs).

Date of Government Version: 01/09/2019 Date Data Arrived at EDR: 01/11/2019 Date Made Active in Reports: 03/05/2019 Number of Days to Update: 53 Source: Alameda County Environmental Health Services Telephone: 510-567-6700 Last EDR Contact: 10/01/2020 Next Scheduled EDR Contact: 01/18/2021 Data Release Frequency: Semi-Annually

UST ALAMEDA: Underground Tanks

Underground storage tank sites located in Alameda county.

Date of Government Version: 06/30/2020	Source: Alameda County Environmental Health Services
Date Data Arrived at EDR: 07/01/2020	Telephone: 510-567-6700
Date Made Active in Reports: 07/17/2020	Last EDR Contact: 10/01/2020
Number of Days to Update: 16	Next Scheduled EDR Contact: 01/18/2021
	Data Release Frequency: Semi-Annually

AMADOR COUNTY:

CUPA AMADOR: CUPA Facility List Cupa Facility List

> Date of Government Version: 05/18/2020 Date Data Arrived at EDR: 05/19/2020 Date Made Active in Reports: 06/01/2020 Number of Days to Update: 13

BUTTE COUNTY:

CUPA BUTTE: CUPA Facility Listing Cupa facility list.

> Date of Government Version: 04/21/2017 Date Data Arrived at EDR: 04/25/2017 Date Made Active in Reports: 08/09/2017 Number of Days to Update: 106

Source: Amador County Environmental Health Telephone: 209-223-6439 Last EDR Contact: 10/19/2020 Next Scheduled EDR Contact: 02/15/2021 Data Release Frequency: Varies

Source: Public Health Department Telephone: 530-538-7149 Last EDR Contact: 10/01/2020 Next Scheduled EDR Contact: 01/18/2021 Data Release Frequency: No Update Planned

CALVERAS COUNTY:

CUPA CALVERAS: CUPA Facility Listing Cupa Facility Listing

> Date of Government Version: 06/17/2020 Date Data Arrived at EDR: 06/18/2020 Date Made Active in Reports: 09/02/2020 Number of Days to Update: 76

Source: Calveras County Environmental Health Telephone: 209-754-6399 Last EDR Contact: 10/01/2020 Next Scheduled EDR Contact: 01/04/2021 Data Release Frequency: Quarterly

COLUSA COUNTY:

CUPA COLUSA: CUPA Facility List Cupa facility list.

> Date of Government Version: 04/06/2020 Date Data Arrived at EDR: 04/23/2020 Date Made Active in Reports: 07/10/2020 Number of Days to Update: 78

Source: Health & Human Services Telephone: 530-458-0396 Last EDR Contact: 10/28/2020 Next Scheduled EDR Contact: 02/15/2021 Data Release Frequency: Semi-Annually

CONTRA COSTA COUNTY:

SL CONTRA COSTA: Site List

List includes sites from the underground tank, hazardous waste generator and business plan/2185 programs.

Date of Government Version: 07/16/2020 Date Data Arrived at EDR: 07/22/2020 Date Made Active in Reports: 10/08/2020 Number of Days to Update: 78 Source: Contra Costa Health Services Department Telephone: 925-646-2286 Last EDR Contact: 10/20/2020 Next Scheduled EDR Contact: 02/08/2021 Data Release Frequency: Semi-Annually

DEL NORTE COUNTY:

CUPA DEL NORTE: CUPA Facility List Cupa Facility list

Date of Government Version: 06/08/2020 Date Data Arrived at EDR: 08/13/2020 Date Made Active in Reports: 10/22/2020 Number of Days to Update: 70

Source: Del Norte County Environmental Health Division Telephone: 707-465-0426 Last EDR Contact: 10/20/2020 Next Scheduled EDR Contact: 02/08/2021 Data Release Frequency: Varies

EL DORADO COUNTY:

CUPA EL DORADO: CUPA Facility List CUPA facility list.

> Date of Government Version: 08/13/2020 Date Data Arrived at EDR: 08/13/2020 Date Made Active in Reports: 10/22/2020 Number of Days to Update: 70

Source: El Dorado County Environmental Management Department Telephone: 530-621-6623 Last EDR Contact: 10/20/2020 Next Scheduled EDR Contact: 02/08/2021 Data Release Frequency: Varies

FRESNO COUNTY:

CUPA FRESNO: CUPA Resources List

Certified Unified Program Agency. CUPA's are responsible for implementing a unified hazardous materials and hazardous waste management regulatory program. The agency provides oversight of businesses that deal with hazardous materials, operate underground storage tanks or aboveground storage tanks.

Date of Government Version: 06/30/2020 Date Data Arrived at EDR: 07/01/2020 Date Made Active in Reports: 09/17/2020 Number of Days to Update: 78 Source: Dept. of Community Health Telephone: 559-445-3271 Last EDR Contact: 10/02/2020 Next Scheduled EDR Contact: 01/11/2021 Data Release Frequency: Semi-Annually

GLENN COUNTY:

CUPA GLENN: CUPA Facility List Cupa facility list

> Date of Government Version: 01/22/2018 Date Data Arrived at EDR: 01/24/2018 Date Made Active in Reports: 03/14/2018 Number of Days to Update: 49

Source: Glenn County Air Pollution Control District Telephone: 830-934-6500 Last EDR Contact: 10/13/2020 Next Scheduled EDR Contact: 02/01/2021 Data Release Frequency: No Update Planned

HUMBOLDT COUNTY:

CUPA HUMBOLDT: CUPA Facility List CUPA facility list.

> Date of Government Version: 08/13/2020 Date Data Arrived at EDR: 08/17/2020 Date Made Active in Reports: 11/05/2020 Number of Days to Update: 80

Source: Humboldt County Environmental Health Telephone: N/A Last EDR Contact: 11/11/2020 Next Scheduled EDR Contact: 03/01/2021 Data Release Frequency: Semi-Annually

IMPERIAL COUNTY:

CUPA IMPERIAL: CUPA Facility List Cupa facility list.

> Date of Government Version: 07/14/2020 Date Data Arrived at EDR: 07/16/2020 Date Made Active in Reports: 09/29/2020 Number of Days to Update: 75

Source: San Diego Border Field Office Telephone: 760-339-2777 Last EDR Contact: 10/13/2020 Next Scheduled EDR Contact: 02/01/2021 Data Release Frequency: Varies

INYO COUNTY:

CUPA INYO: CUPA Facility List Cupa facility list.

> Date of Government Version: 04/02/2018 Date Data Arrived at EDR: 04/03/2018 Date Made Active in Reports: 06/14/2018 Number of Days to Update: 72

Source: Inyo County Environmental Health Services Telephone: 760-878-0238 Last EDR Contact: 11/11/2020 Next Scheduled EDR Contact: 03/01/2021 Data Release Frequency: Varies

KERN COUNTY:

CUPA KERN: CUPA Facility List

A listing of sites included in the Kern County Hazardous Material Business Plan.

Date of Government Version: 07/28/2020 Date Data Arrived at EDR: 07/30/2020 Date Made Active in Reports: 10/13/2020 Number of Days to Update: 75 Source: Kern County Public Health Telephone: 661-321-3000 Last EDR Contact: 10/28/2020 Next Scheduled EDR Contact: 02/15/2021 Data Release Frequency: Varies

UST KERN: Underground Storage Tank Sites & Tank Listing Kern County Sites and Tanks Listing.

Date of Government Version: 07/28/2020 Date Data Arrived at EDR: 07/30/2020 Date Made Active in Reports: 10/14/2020 Number of Days to Update: 76 Source: Kern County Environment Health Services Department Telephone: 661-862-8700 Last EDR Contact: 10/28/2020 Next Scheduled EDR Contact: 02/15/2021 Data Release Frequency: Quarterly

KINGS COUNTY:

CUPA KINGS: CUPA Facility List

A listing of sites included in the county's Certified Unified Program Agency database. California's Secretary for Environmental Protection established the unified hazardous materials and hazardous waste regulatory program as required by chapter 6.11 of the California Health and Safety Code. The Unified Program consolidates the administration, permits, inspections, and enforcement activities.

Date of Government Version: 05/11/2020 Date Data Arrived at EDR: 05/12/2020 Date Made Active in Reports: 07/27/2020 Number of Days to Update: 76 Source: Kings County Department of Public Health Telephone: 559-584-1411 Last EDR Contact: 12/03/2020 Next Scheduled EDR Contact: 03/01/2021 Data Release Frequency: Varies

LAKE COUNTY:

CUPA LAKE: CUPA Facility List Cupa facility list

Date of Government Version: 08/13/2020 Date Data Arrived at EDR: 08/13/2020 Date Made Active in Reports: 10/23/2020 Number of Days to Update: 71 Source: Lake County Environmental Health Telephone: 707-263-1164 Last EDR Contact: 10/07/2020 Next Scheduled EDR Contact: 01/25/2021 Data Release Frequency: Varies

LASSEN COUNTY:

CUPA LASSEN: CUPA Facility List Cupa facility list

> Date of Government Version: 07/31/2020 Date Data Arrived at EDR: 08/21/2020 Date Made Active in Reports: 11/09/2020 Number of Days to Update: 80

Source: Lassen County Environmental Health Telephone: 530-251-8528 Last EDR Contact: 10/13/2020 Next Scheduled EDR Contact: 02/01/2021 Data Release Frequency: Varies

LOS ANGELES COUNTY:

AOCONCERN: Key Areas of Concerns in Los Angeles County

San Gabriel Valley areas where VOC contamination is at or above the MCL as designated by region 9 EPA office. Date of Government Version: 3/30/2009 Exide Site area is a cleanup plan of lead-impacted soil surrounding the former Exide Facility as designated by the DTSC. Date of Government Version: 7/17/2017

Date of Government Version: 03/30/2009 Date Data Arrived at EDR: 03/31/2009 Date Made Active in Reports: 10/23/2009 Number of Days to Update: 206 Source: N/A Telephone: N/A Last EDR Contact: 12/09/2020 Next Scheduled EDR Contact: 03/29/2021 Data Release Frequency: No Update Planned

HMS LOS ANGELES: HMS: Street Number List Industrial Waste and Underground Storage Tank Sites.

Date of Government Version: 07/06/2020	5
Date Data Arrived at EDR: 07/10/2020	٦
Date Made Active in Reports: 09/28/2020	L
Number of Days to Update: 80	١

Source: Department of Public Works Telephone: 626-458-3517 Last EDR Contact: 10/01/2020 Next Scheduled EDR Contact: 01/18/2021 Data Release Frequency: Semi-Annually

LF LOS ANGELES: List of Solid Waste Facilities Solid Waste Facilities in Los Angeles County.

> Date of Government Version: 07/13/2020 Date Data Arrived at EDR: 07/13/2020 Date Made Active in Reports: 09/29/2020 Number of Days to Update: 78

Source: La County Department of Public Works Telephone: 818-458-5185 Last EDR Contact: 10/09/2020 Next Scheduled EDR Contact: 01/25/2021 Data Release Frequency: Varies

LF LOS ANGELES CITY: City of Los Angeles Landfills Landfills owned and maintained by the City of Los Angeles.

Date of Government Version: 12/31/2019	Source: Engineering & Construction Division
Date Data Arrived at EDR: 08/17/2020	Telephone: 213-473-7869
Date Made Active in Reports: 11/05/2020	Last EDR Contact: 10/07/2020
Number of Days to Update: 80	Next Scheduled EDR Contact: 01/25/2021
	Data Release Frequency: Varies

LOS ANGELES AST: Active & Inactive AST Inventory

A listing of active & inactive above ground petroleum storage tank site locations, located in the City of Los Angeles.

Date of Government Version: 06/01/2019 Date Data Arrived at EDR: 06/25/2019 Date Made Active in Reports: 08/22/2019 Number of Days to Update: 58 Source: Los Angeles Fire Department Telephone: 213-978-3800 Last EDR Contact: 09/25/2020 Next Scheduled EDR Contact: 01/04/2021 Data Release Frequency: Varies

LOS ANGELES CO LF METHANE: Methane Producing Landfills

This data was created on April 30, 2012 to represent known disposal sites in Los Angeles County that may produce and emanate methane gas. The shapefile contains disposal sites within Los Angeles County that once accepted degradable refuse material. Information used to create this data was extracted from a landfill survey performed by County Engineers (Major Waste System Map, 1973) as well as historical records from CalRecycle, Regional Water Quality Control Board, and Los Angeles County Department of Public Health

Source: Los Angeles County Department of Public Works
Telephone: 626-458-6973
Last EDR Contact: 10/12/2020
Next Scheduled EDR Contact: 01/25/2021
Data Release Frequency: No Update Planned

LOS ANGELES HM: Active & Inactive Hazardous Materials Inventory

A listing of active & inactive hazardous materials facility locations, located in the City of Los Angeles.

Date of Government Version: 06/01/2019	Source: Los Angeles Fire Department
Date Data Arrived at EDR: 06/25/2019	Telephone: 213-978-3800
Date Made Active in Reports: 08/22/2019	Last EDR Contact: 09/25/2020
Number of Days to Update: 58	Next Scheduled EDR Contact: 01/04/2021
	Data Release Frequency: Varies

LOS ANGELES UST: Active & Inactive UST Inventory

A listing of active & inactive underground storage tank site locations and underground storage tank historical sites, located in the City of Los Angeles.

Date of Government Version: 06/01/2019 Date Data Arrived at EDR: 06/25/2019 Date Made Active in Reports: 08/22/2019 Number of Days to Update: 58 Source: Los Angeles Fire Department Telephone: 213-978-3800 Last EDR Contact: 09/25/2020 Next Scheduled EDR Contact: 01/04/2021 Data Release Frequency: Varies

SITE MIT LOS ANGELES: Site Mitigation List

Industrial sites that have had some sort of spill or complaint.

Date of Government Version: 03/25/2020	Source: Community Health Services
Date Data Arrived at EDR: 04/14/2020	Telephone: 323-890-7806
Date Made Active in Reports: 07/01/2020	Last EDR Contact: 10/09/2020
Number of Days to Update: 78	Next Scheduled EDR Contact: 01/25/2021
	Data Release Frequency: Annually

UST EL SEGUNDO: City of El Segundo Underground Storage Tank Underground storage tank sites located in El Segundo city.

Date of Government Version: 01/21/2017	Source: City of El Segundo Fire Department
Date Data Arrived at EDR: 04/19/2017	Telephone: 310-524-2236
Date Made Active in Reports: 05/10/2017	Last EDR Contact: 10/07/2020
Number of Days to Update: 21	Next Scheduled EDR Contact: 01/25/2021
	Data Release Frequency: No Update Planned

UST LONG BEACH: City of Long Beach Underground Storage Tank Underground storage tank sites located in the city of Long Beach.

Date of Government Version: 04/22/2019 Date Data Arrived at EDR: 04/23/2019 Date Made Active in Reports: 06/27/2019 Number of Days to Update: 65 Source: City of Long Beach Fire Department Telephone: 562-570-2563 Last EDR Contact: 10/13/2020 Next Scheduled EDR Contact: 02/01/2021 Data Release Frequency: Varies

UST TORRANCE: City of Torrance Underground Storage Tank Underground storage tank sites located in the city of Torrance.

Date of Government Version: 06/27/2019	Source: City of Torrance Fire Department
Date Data Arrived at EDR: 07/30/2019	Telephone: 310-618-2973
Date Made Active in Reports: 10/02/2019	Last EDR Contact: 10/05/2020
Number of Days to Update: 64	Next Scheduled EDR Contact: 02/01/2021
	Data Release Frequency: Semi-Annually

MADERA COUNTY:

CUPA MADERA: CUPA Facility List

A listing of sites included in the county's Certified Unified Program Agency database. California's Secretary for Environmental Protection established the unified hazardous materials and hazardous waste regulatory program as required by chapter 6.11 of the California Health and Safety Code. The Unified Program consolidates the administration, permits, inspections, and enforcement activities.

Date of Government Version: 08/10/2020 Date Data Arrived at EDR: 08/12/2020 Date Made Active in Reports: 10/23/2020 Number of Days to Update: 72 Source: Madera County Environmental Health Telephone: 559-675-7823 Last EDR Contact: 11/11/2020 Next Scheduled EDR Contact: 03/01/2021 Data Release Frequency: Varies

MARIN COUNTY:

UST MARIN: Underground Storage Tank Sites Currently permitted USTs in Marin County.

> Date of Government Version: 09/26/2018 Date Data Arrived at EDR: 10/04/2018 Date Made Active in Reports: 11/02/2018 Number of Days to Update: 29

Source: Public Works Department Waste Management Telephone: 415-473-6647 Last EDR Contact: 09/23/2020 Next Scheduled EDR Contact: 01/11/2021 Data Release Frequency: Semi-Annually

MERCED COUNTY:

CUPA MERCED: CUPA Facility List CUPA facility list.

> Date of Government Version: 07/28/2020 Date Data Arrived at EDR: 07/30/2020 Date Made Active in Reports: 07/31/2020 Number of Days to Update: 1

Source: Merced County Environmental Health Telephone: 209-381-1094 Last EDR Contact: 11/11/2020 Next Scheduled EDR Contact: 03/01/2021 Data Release Frequency: Varies

MONO COUNTY:

CUPA MONO: CUPA Facility List CUPA Facility List

Date of Government Version: 08/20/2020 Date Data Arrived at EDR: 08/24/2020 Date Made Active in Reports: 11/09/2020 Number of Days to Update: 77 Source: Mono County Health Department Telephone: 760-932-5580 Last EDR Contact: 11/15/2020 Next Scheduled EDR Contact: 03/08/3021 Data Release Frequency: Varies

MONTEREY COUNTY:

CUPA MONTEREY: CUPA Facility Listing

CUPA Program listing from the Environmental Health Division.

Date of Government Version: 07/13/2020 Date Data Arrived at EDR: 07/15/2020 Date Made Active in Reports: 07/31/2020 Number of Days to Update: 16 Source: Monterey County Health Department Telephone: 831-796-1297 Last EDR Contact: 09/23/2020 Next Scheduled EDR Contact: 01/11/2021 Data Release Frequency: Varies

NAPA COUNTY:

LUST NAPA: Sites With Reported Contamination

A listing of leaking underground storage tank sites located in Napa county.

Date of Government Version: 01/09/2017 Date Data Arrived at EDR: 01/11/2017 Date Made Active in Reports: 03/02/2017 Number of Days to Update: 50 Source: Napa County Department of Environmental Management Telephone: 707-253-4269 Last EDR Contact: 11/16/2020 Next Scheduled EDR Contact: 03/08/2021 Data Release Frequency: No Update Planned

UST NAPA: Closed and Operating Underground Storage Tank Sites Underground storage tank sites located in Napa county.

Date of Government Version: 09/05/2019	Source: Napa County Department of Environmental Management
Date Data Arrived at EDR: 09/09/2019	Telephone: 707-253-4269
Date Made Active in Reports: 10/31/2019	Last EDR Contact: 11/16/2020
Number of Days to Update: 52	Next Scheduled EDR Contact: 03/08/2021
	Data Release Frequency: No Update Planned

NEVADA COUNTY:

CUPA NEVADA: CUPA Facility List CUPA facility list.

> Date of Government Version: 07/29/2020 Date Data Arrived at EDR: 07/30/2020 Date Made Active in Reports: 10/13/2020 Number of Days to Update: 75

Source: Community Development Agency Telephone: 530-265-1467 Last EDR Contact: 10/20/2020 Next Scheduled EDR Contact: 02/08/2021 Data Release Frequency: Varies

ORANGE COUNTY:

IND_SITE ORANGE: List of Industrial Site Cleanups Petroleum and non-petroleum spills.

Date of Government Version: 06/10/2020 Date Data Arrived at EDR: 08/03/2020 Date Made Active in Reports: 10/19/2020 Number of Days to Update: 77 Source: Health Care Agency Telephone: 714-834-3446 Last EDR Contact: 11/02/2020 Next Scheduled EDR Contact: 02/15/2021 Data Release Frequency: Annually

LUST ORANGE: List of Underground Storage Tank Cleanups Orange County Underground Storage Tank Cleanups (LUST).

	Date of Government Version: 07/02/2020 Date Data Arrived at EDR: 08/05/2020 Date Made Active in Reports: 10/23/2020	Source: Health Care Agency Telephone: 714-834-3446 Last EDR Contact: 11/02/2020
	Number of Days to Update: 79	Next Scheduled EDR Contact: 02/15/2021 Data Release Frequency: Quarterly
T ORANGE: List of Underground Storage Tank Facilities		

UST ORANGE: List of Underground Storage Tank Facilities Orange County Underground Storage Tank Facilities (UST).

Date of Government Version: 07/01/2020 Date Data Arrived at EDR: 08/03/2020 Date Made Active in Reports: 10/19/2020 Number of Days to Update: 77 Source: Health Care Agency Telephone: 714-834-3446 Last EDR Contact: 11/03/2020 Next Scheduled EDR Contact: 02/15/2021 Data Release Frequency: Quarterly

PLACER COUNTY:

MS PLACER: Master List of Facilities

List includes aboveground tanks, underground tanks and cleanup sites.

Date of Government Version: 11/24/2020 Date Data Arrived at EDR: 11/24/2020 Date Made Active in Reports: 11/25/2020 Number of Days to Update: 1 Source: Placer County Health and Human Services Telephone: 530-745-2363 Last EDR Contact: 11/23/2020 Next Scheduled EDR Contact: 03/15/2021 Data Release Frequency: Semi-Annually

PLUMAS COUNTY:

CUPA PLUMAS: CUPA Facility List Plumas County CUPA Program facilities.

> Date of Government Version: 03/31/2019 Date Data Arrived at EDR: 04/23/2019 Date Made Active in Reports: 06/26/2019 Number of Days to Update: 64

Source: Plumas County Environmental Health Telephone: 530-283-6355 Last EDR Contact: 10/13/2020 Next Scheduled EDR Contact: 02/01/2021 Data Release Frequency: Varies

RIVERSIDE COUNTY:

LUST RIVERSIDE: Listing of Underground Tank Cleanup Sites Riverside County Underground Storage Tank Cleanup Sites (LUST).

Date of Government Version: 10/06/2020 Date Data Arrived at EDR: 10/07/2020 Date Made Active in Reports: 11/03/2020 Number of Days to Update: 27 Source: Department of Environmental Health Telephone: 951-358-5055 Last EDR Contact: 12/09/2020 Next Scheduled EDR Contact: 03/29/2021 Data Release Frequency: Quarterly

UST RIVERSIDE: Underground Storage Tank Tank List Underground storage tank sites located in Riverside county.

Date of Government Version: 10/06/2020	Source: Department of Environmental Health
Date Data Arrived at EDR: 10/07/2020	Telephone: 951-358-5055
Date Made Active in Reports: 11/03/2020	Last EDR Contact: 12/09/2020
Number of Days to Update: 27	Next Scheduled EDR Contact: 03/29/2021
	Data Release Frequency: Quarterly

SACRAMENTO COUNTY:

CS SACRAMENTO: Toxic Site Clean-Up List

List of sites where unauthorized releases of potentially hazardous materials have occurred.

Date of Government Version: 02/18/2020 Date Data Arrived at EDR: 03/31/2020 Date Made Active in Reports: 06/15/2020 Number of Days to Update: 76 Source: Sacramento County Environmental Management Telephone: 916-875-8406 Last EDR Contact: 10/02/2020 Next Scheduled EDR Contact: 01/11/2021 Data Release Frequency: Quarterly

ML SACRAMENTO: Master Hazardous Materials Facility List

Any business that has hazardous materials on site - hazardous material storage sites, underground storage tanks, waste generators.

Source: Sacramento County Environmental Management Telephone: 916-875-8406 Last EDR Contact: 10/02/2020 Next Scheduled EDR Contact: 01/11/2021 Data Release Frequency: Quarterly

SAN BENITO COUNTY:

```
CUPA SAN BENITO: CUPA Facility List
Cupa facility list
```

Date of Government Version: 08/04/2020 Date Data Arrived at EDR: 08/05/2020 Date Made Active in Reports: 10/22/2020 Number of Days to Update: 78 Source: San Benito County Environmental Health Telephone: N/A Last EDR Contact: 10/28/2020 Next Scheduled EDR Contact: 02/15/2021 Data Release Frequency: Varies

SAN BERNARDINO COUNTY:

PERMITS SAN BERNARDINO: Hazardous Material Permits

This listing includes underground storage tanks, medical waste handlers/generators, hazardous materials handlers, hazardous waste generators, and waste oil generators/handlers.

Date of Government Version: 08/04/2020	Source: San Bernardino County Fire Department Hazardous Materials Division
Date Data Arrived at EDR: 08/05/2020	Telephone: 909-387-3041
Date Made Active in Reports: 10/26/2020	Last EDR Contact: 10/28/2020
Number of Days to Update: 82	Next Scheduled EDR Contact: 02/15/2021
	Data Release Frequency: Quarterly

SAN DIEGO COUNTY:

HMMD SAN DIEGO: Hazardous Materials Management Division Database

The database includes: HE58 - This report contains the business name, site address, business phone number, establishment 'H' permit number, type of permit, and the business status. HE17 - In addition to providing the same information provided in the HE58 listing, HE17 provides inspection dates, violations received by the establishment, hazardous waste generated, the quantity, method of storage, treatment/disposal of waste and the hauler, and information on underground storage tanks. Unauthorized Release List - Includes a summary of environmental contamination cases in San Diego County (underground tank cases, non-tank cases, groundwater contamination, and soil contamination are included.)

Date of Government Version: 08/31/2020 Date Data Arrived at EDR: 08/31/2020 Date Made Active in Reports: 11/23/2020 Number of Days to Update: 84	Source: Hazardous Materials Management Division Telephone: 619-338-2268 Last EDR Contact: 12/01/2020 Next Scheduled EDR Contact: 03/15/2021 Data Release Frequency: Quarterly
LF SAN DIEGO: Solid Waste Facilities San Diego County Solid Waste Facilities.	
Date of Government Version: 04/18/2018 Date Data Arrived at EDR: 04/24/2018 Date Made Active in Reports: 06/19/2018 Number of Days to Update: 56	Source: Department of Health Services Telephone: 619-338-2209 Last EDR Contact: 11/16/2020 Next Scheduled EDR Contact: 02/01/2021

SAN DIEGO CO LOP: Local Oversight Program Listing

A listing of all LOP release sites that are or were under the County of San Diego's jurisdiction. Included are closed or transferred cases, open cases, and cases that did not have a case type indicated. The cases without a case type are mostly complaints; however, some of them could be LOP cases.

Date of Government Version: 07/14/2020 Date Data Arrived at EDR: 07/16/2020 Date Made Active in Reports: 09/29/2020 Number of Days to Update: 75 Source: Department of Environmental Health Telephone: 858-505-6874 Last EDR Contact: 10/13/2020 Next Scheduled EDR Contact: 02/01/2021 Data Release Frequency: Varies

Data Release Frequency: Varies

SAN DIEGO CO SAM: Environmental Case Listing

The listing contains all underground tank release cases and projects pertaining to properties contaminated with hazardous substances that are actively under review by the Site Assessment and Mitigation Program.

Date of Government Version: 03/23/2010 Date Data Arrived at EDR: 06/15/2010 Date Made Active in Reports: 07/09/2010 Number of Days to Update: 24 Source: San Diego County Department of Environmental Health Telephone: 619-338-2371 Last EDR Contact: 11/23/2020 Next Scheduled EDR Contact: 03/15/2021 Data Release Frequency: No Update Planned

SAN FRANCISCO COUNTY:

CUPA SAN FRANCISCO CO: CUPA Facility Listing Cupa facilities

> Date of Government Version: 08/03/2020 Date Data Arrived at EDR: 08/05/2020 Date Made Active in Reports: 10/22/2020 Number of Days to Update: 78

Source: San Francisco County Department of Environmental Health Telephone: 415-252-3896 Last EDR Contact: 10/28/2020 Next Scheduled EDR Contact: 02/15/2021 Data Release Frequency: Varies

LUST SAN FRANCISCO: Local Oversite Facilities

A listing of leaking underground storage tank sites located in San Francisco county.

Date of Government Version: 09/19	2008 Source
Date Data Arrived at EDR: 09/19/20	008 Teleph
Date Made Active in Reports: 09/29	/2008 Last E
Number of Days to Update: 10	Next S
	Data F

Source: Department Of Public Health San Francisco County Telephone: 415-252-3920 Last EDR Contact: 10/28/2020 Next Scheduled EDR Contact: 02/15/2021 Data Release Frequency: No Update Planned

UST SAN FRANCISCO: Underground Storage Tank Information Underground storage tank sites located in San Francisco county.

Date of Government Version: 08/03/2020	Source: Department of Public Health
Date Data Arrived at EDR: 08/05/2020	Telephone: 415-252-3920
Date Made Active in Reports: 10/26/2020	Last EDR Contact: 10/28/2020
Number of Days to Update: 82	Next Scheduled EDR Contact: 02/15/2021
	Data Release Frequency: Quarterly

SAN JOAQUIN COUNTY:

UST SAN JOAQUIN: San Joaquin Co. UST A listing of underground storage tank locations in San Joaquin county.

Date of Government Version: 06/22/2018	Source: Environmental Health Department
Date Data Arrived at EDR: 06/26/2018	Telephone: N/A
Date Made Active in Reports: 07/11/2018	Last EDR Contact: 12/09/2020
Number of Days to Update: 15	Next Scheduled EDR Contact: 03/29/2021
	Data Release Frequency: Semi-Annually

SAN LUIS OBISPO COUNTY:

CUPA SAN LUIS OBISPO: CUPA Facility List Cupa Facility List.

> Date of Government Version: 07/27/2020 Date Data Arrived at EDR: 08/12/2020 Date Made Active in Reports: 10/26/2020 Number of Days to Update: 75

Source: San Luis Obispo County Public Health Department Telephone: 805-781-5596 Last EDR Contact: 11/11/2020 Next Scheduled EDR Contact: 03/01/2021 Data Release Frequency: Varies

SAN MATEO COUNTY:

BI SAN MATEO: Business Inventory

List includes Hazardous Materials Business Plan, hazardous waste generators, and underground storage tanks.

Date of Government Version: 02/20/2020	Source: San Mateo County Environmental Health Services Division
Date Data Arrived at EDR: 02/20/2020	Telephone: 650-363-1921
Date Made Active in Reports: 04/24/2020	Last EDR Contact: 09/11/2020
Number of Days to Update: 64	Next Scheduled EDR Contact: 12/21/2020
	Data Release Frequency: Annually

LUST SAN MATEO: Fuel Leak List

A listing of leaking underground storage tank sites located in San Mateo county.

Date of Government Version: 03/29/2019	Source: San Mateo County Environmental Health Services Division
Date Data Arrived at EDR: 03/29/2019	Telephone: 650-363-1921
Date Made Active in Reports: 05/29/2019	Last EDR Contact: 12/01/2020
Number of Days to Update: 61	Next Scheduled EDR Contact: 03/22/2021
	Data Release Frequency: Semi-Annually

SANTA BARBARA COUNTY:

CUPA SANTA BARBARA: CUPA Facility Listing

	CUPA Program Listing from the Environmental Health Services division.		
	Date of Government Version: 09/08/2011 Date Data Arrived at EDR: 09/09/2011 Date Made Active in Reports: 10/07/2011 Number of Days to Update: 28	Source: Santa Barbara County Public Health Department Telephone: 805-686-8167 Last EDR Contact: 11/11/2020 Next Scheduled EDR Contact: 03/01/2021 Data Release Frequency: No Update Planned	
SAN	TA CLARA COUNTY:		
CUP	A SANTA CLARA: Cupa Facility List Cupa facility list		
	Date of Government Version: 08/20/2020 Date Data Arrived at EDR: 08/20/2020 Date Made Active in Reports: 11/09/2020 Number of Days to Update: 81	Source: Department of Environmental Health Telephone: 408-918-1973 Last EDR Contact: 11/11/2020 Next Scheduled EDR Contact: 03/01/2021 Data Release Frequency: Varies	
HIST		k Site Activity Report nd storage tanks. This listing is no longer updated by the county. andled by the Department of Environmental Health.	
	Date of Government Version: 03/29/2005 Date Data Arrived at EDR: 03/30/2005 Date Made Active in Reports: 04/21/2005 Number of Days to Update: 22	Source: Santa Clara Valley Water District Telephone: 408-265-2600 Last EDR Contact: 03/23/2009 Next Scheduled EDR Contact: 06/22/2009 Data Release Frequency: No Update Planned	
LUS	T SANTA CLARA: LOP Listing A listing of leaking underground storage tanks I	ocated in Santa Clara county.	
	Date of Government Version: 03/03/2014 Date Data Arrived at EDR: 03/05/2014 Date Made Active in Reports: 03/18/2014 Number of Days to Update: 13	Source: Department of Environmental Health Telephone: 408-918-3417 Last EDR Contact: 11/16/2020 Next Scheduled EDR Contact: 03/08/2021 Data Release Frequency: No Update Planned	
SAN	JOSE HAZMAT: Hazardous Material Facilities Hazardous material facilities, including undergr	ound storage tank sites.	
	Date of Government Version: 07/30/2020 Date Data Arrived at EDR: 07/31/2020 Date Made Active in Reports: 10/16/2020 Number of Days to Update: 77	Source: City of San Jose Fire Department Telephone: 408-535-7694 Last EDR Contact: 10/28/2020 Next Scheduled EDR Contact: 02/15/2021 Data Release Frequency: Annually	
SAN	TA CRUZ COUNTY:		
CUP	A SANTA CRUZ: CUPA Facility List CUPA facility listing.		
	Date of Government Version: 01/21/2017 Date Data Arrived at EDR: 02/22/2017 Date Made Active in Reports: 05/23/2017 Number of Days to Update: 90	Source: Santa Cruz County Environmental Health Telephone: 831-464-2761 Last EDR Contact: 11/11/2020 Next Scheduled EDR Contact: 03/01/2021 Data Release Frequency: Varies	

SHASTA COUNTY:

CUPA SHASTA: CUPA Facility List Cupa Facility List.		
Date of Government Version: 06/15/2017 Date Data Arrived at EDR: 06/19/2017 Date Made Active in Reports: 08/09/2017 Number of Days to Update: 51	Source: Shasta County Department of Resource Management Telephone: 530-225-5789 Last EDR Contact: 11/11/2020 Next Scheduled EDR Contact: 03/01/2021 Data Release Frequency: Varies	
SOLANO COUNTY:		
LUST SOLANO: Leaking Underground Storage Tai A listing of leaking underground storage tank s		
Date of Government Version: 06/04/2019 Date Data Arrived at EDR: 06/06/2019 Date Made Active in Reports: 08/13/2019 Number of Days to Update: 68	Source: Solano County Department of Environmental Management Telephone: 707-784-6770 Last EDR Contact: 06/03/2019 Next Scheduled EDR Contact: 03/15/2021 Data Release Frequency: Quarterly	
UST SOLANO: Underground Storage Tanks Underground storage tank sites located in Sola	ano county.	
Date of Government Version: 08/25/2020 Date Data Arrived at EDR: 08/26/2020 Date Made Active in Reports: 09/16/2020 Number of Days to Update: 21	Source: Solano County Department of Environmental Management Telephone: 707-784-6770 Last EDR Contact: 12/03/2020 Next Scheduled EDR Contact: 03/15/2021 Data Release Frequency: Quarterly	
SONOMA COUNTY:		
CUPA SONOMA: Cupa Facility List Cupa Facility list		
Date of Government Version: 07/07/2020 Date Data Arrived at EDR: 07/08/2020 Date Made Active in Reports: 09/25/2020 Number of Days to Update: 79	Source: County of Sonoma Fire & Emergency Services Department Telephone: 707-565-1174 Last EDR Contact: 09/16/2020 Next Scheduled EDR Contact: 01/04/2021 Data Release Frequency: Varies	
LUST SONOMA: Leaking Underground Storage Tank Sites A listing of leaking underground storage tank sites located in Sonoma county.		
Date of Government Version: 07/01/2020 Date Data Arrived at EDR: 07/02/2020 Date Made Active in Reports: 09/17/2020 Number of Days to Update: 77	Source: Department of Health Services Telephone: 707-565-6565 Last EDR Contact: 09/16/2020 Next Scheduled EDR Contact: 01/04/2021 Data Release Frequency: Quarterly	
STANISLAUS COUNTY:		
CUPA STANISLAUS: CUPA Facility List Cupa facility list		
Date of Government Version: 02/04/2020 Date Data Arrived at EDR: 02/05/2020 Date Made Active in Reports: 04/15/2020 Number of Days to Update: 70	Source: Stanislaus County Department of Ennvironmental Protection Telephone: 209-525-6751 Last EDR Contact: 10/02/2020 Next Scheduled EDR Contact: 01/25/2021 Data Release Frequency: Varies	
SUTTER COUNTY:		

UST SUTTER: Underground Storage Tanks Underground storage tank sites located in Sutter county.

Date of Government Version: 08/25/2020 Date Data Arrived at EDR: 08/26/2020 Date Made Active in Reports: 11/17/2020 Number of Days to Update: 83

Source: Sutter County Environmental Health Services Telephone: 530-822-7500 Last EDR Contact: 11/23/2020 Next Scheduled EDR Contact: 03/15/2021 Data Release Frequency: Semi-Annually

TEHAMA COUNTY:

CUPA TEHAMA: CUPA Facility List Cupa facilities

> Date of Government Version: 08/11/2020 Date Data Arrived at EDR: 08/12/2020 Date Made Active in Reports: 10/26/2020 Number of Days to Update: 75

Source: Tehama County Department of Environmental Health Telephone: 530-527-8020 Last EDR Contact: 11/11/2020 Next Scheduled EDR Contact: 02/15/2021 Data Release Frequency: Varies

Source: Department of Toxic Substances Control

Next Scheduled EDR Contact: 02/01/2021

Telephone: 760-352-0381

Last EDR Contact: 10/13/2020

Data Release Frequency: Varies

TRINITY COUNTY:

CUPA TRINITY: CUPA Facility List Cupa facility list

> Date of Government Version: 07/14/2020 Date Data Arrived at EDR: 07/16/2020 Date Made Active in Reports: 09/29/2020 Number of Days to Update: 75

TULARE COUNTY:

CUPA TULARE: CUPA Facility List Cupa program facilities

> Date of Government Version: 08/06/2020 Date Data Arrived at EDR: 08/06/2020 Date Made Active in Reports: 10/26/2020 Number of Days to Update: 81

Source: Tulare County Environmental Health Services Division Telephone: 559-624-7400 Last EDR Contact: 10/28/2020 Next Scheduled EDR Contact: 02/15/2021 Data Release Frequency: Varies

TUOLUMNE COUNTY:

CUPA TUOLUMNE: CUPA Facility List Cupa facility list

> Date of Government Version: 04/23/2018 Date Data Arrived at EDR: 04/25/2018 Date Made Active in Reports: 06/25/2018 Number of Days to Update: 61

Source: Divison of Environmental Health Telephone: 209-533-5633 Last EDR Contact: 10/13/2020 Next Scheduled EDR Contact: 02/01/2021 Data Release Frequency: Varies

VENTURA COUNTY:

BWT VENTURA: Business Plan, Hazardous Waste Producers, and Operating Underground Tanks The BWT list indicates by site address whether the Environmental Health Division has Business Plan (B), Waste Producer (W), and/or Underground Tank (T) information.		
Date of Government Version: 07/10/2020 Date Data Arrived at EDR: 07/22/2020 Date Made Active in Reports: 10/08/2020 Number of Days to Update: 78	Source: Ventura County Environmental Health Division Telephone: 805-654-2813 Last EDR Contact: 10/19/2020 Next Scheduled EDR Contact: 02/01/2021 Data Release Frequency: Quarterly	
LF VENTURA: Inventory of Illegal Abandoned and Inactive Sites Ventura County Inventory of Closed, Illegal Abandoned, and Inactive Sites.		
Date of Government Version: 12/01/2011 Date Data Arrived at EDR: 12/01/2011 Date Made Active in Reports: 01/19/2012 Number of Days to Update: 49	Source: Environmental Health Division Telephone: 805-654-2813 Last EDR Contact: 09/23/2020 Next Scheduled EDR Contact: 01/11/2021 Data Release Frequency: No Update Planned	
LUST VENTURA: Listing of Underground Tank Cle Ventura County Underground Storage Tank C	•	
Date of Government Version: 05/29/2008 Date Data Arrived at EDR: 06/24/2008 Date Made Active in Reports: 07/31/2008 Number of Days to Update: 37	Source: Environmental Health Division Telephone: 805-654-2813 Last EDR Contact: 11/05/2020 Next Scheduled EDR Contact: 02/22/2021 Data Release Frequency: No Update Planned	
MED WASTE VENTURA: Medical Waste Program List To protect public health and safety and the environment from potential exposure to disease causing agents, the Environmental Health Division Medical Waste Program regulates the generation, handling, storage, treatment and disposal of medical waste throughout the County.		
Date of Government Version: 07/10/2020 Date Data Arrived at EDR: 07/22/2020 Date Made Active in Reports: 10/07/2020 Number of Days to Update: 77	Source: Ventura County Resource Management Agency Telephone: 805-654-2813 Last EDR Contact: 10/19/2020 Next Scheduled EDR Contact: 02/01/2021 Data Release Frequency: Quarterly	
UST VENTURA: Underground Tank Closed Sites L Ventura County Operating Underground Stora	List age Tank Sites (UST)/Underground Tank Closed Sites List.	
Date of Government Version: 08/26/2020 Date Data Arrived at EDR: 09/08/2020 Date Made Active in Reports: 12/01/2020 Number of Days to Update: 84	Source: Environmental Health Division Telephone: 805-654-2813 Last EDR Contact: 12/08/2020 Next Scheduled EDR Contact: 03/22/2021 Data Release Frequency: Quarterly	
YOLO COUNTY:		
UST YOLO: Underground Storage Tank Comprehe Underground storage tank sites located in Yol		
Date of Government Version: 06/23/2020 Date Data Arrived at EDR: 06/29/2020 Date Made Active in Reports: 09/15/2020 Number of Days to Update: 78	Source: Yolo County Department of Health Telephone: 530-666-8646 Last EDR Contact: 10/07/2020 Next Scheduled EDR Contact: 01/11/2021 Data Release Frequency: Annually	

YUBA COUNTY:

CUPA YUBA: CUPA Facility List CUPA facility listing for Yuba County.

> Date of Government Version: 08/06/2020 Date Data Arrived at EDR: 08/07/2020 Date Made Active in Reports: 10/26/2020 Number of Days to Update: 80

Source: Yuba County Environmental Health Department Telephone: 530-749-7523 Last EDR Contact: 11/03/2020 Next Scheduled EDR Contact: 02/08/2021 Data Release Frequency: Varies

OTHER DATABASE(S)

Depending on the geographic area covered by this report, the data provided in these specialty databases may or may not be complete. For example, the existence of wetlands information data in a specific report does not mean that all wetlands in the area covered by the report are included. Moreover, the absence of any reported wetlands information does not necessarily mean that wetlands do not exist in the area covered by the report.

CT MANIFEST: Hazardous Waste Manifest Data

Facility and manifest data. Manifest is a document that lists and tracks hazardous waste from the generator through transporters to a tsd facility.

Date of Government Version: 08/10/2020 Date Data Arrived at EDR: 10/20/2020 Date Made Active in Reports: 11/02/2020 Number of Days to Update: 13	Source: Department of Energy & Environmental Protection Telephone: 860-424-3375 Last EDR Contact: 11/09/2020 Next Scheduled EDR Contact: 02/22/2021 Data Release Frequency: No Update Planned
NJ MANIFEST: Manifest Information Hazardous waste manifest information.	
Date of Government Version: 12/31/2018 Date Data Arrived at EDR: 04/10/2019 Date Made Active in Reports: 05/16/2019 Number of Days to Update: 36	Source: Department of Environmental Protection Telephone: N/A Last EDR Contact: 10/09/2020 Next Scheduled EDR Contact: 01/18/2021 Data Release Frequency: Annually
NY MANIFEST: Facility and Manifest Data Manifest is a document that lists and tracks ha facility.	azardous waste from the generator through transporters to a TSD
Date of Government Version: 01/01/2019 Date Data Arrived at EDR: 04/29/2020 Date Made Active in Reports: 07/10/2020 Number of Days to Update: 72	Source: Department of Environmental Conservation Telephone: 518-402-8651 Last EDR Contact: 10/30/2020 Next Scheduled EDR Contact: 02/08/2021 Data Release Frequency: Quarterly
PA MANIFEST: Manifest Information Hazardous waste manifest information.	
Date of Government Version: 06/30/2018 Date Data Arrived at EDR: 07/19/2019 Date Made Active in Reports: 09/10/2019 Number of Days to Update: 53	Source: Department of Environmental Protection Telephone: 717-783-8990 Last EDR Contact: 10/07/2020 Next Scheduled EDR Contact: 01/25/2021 Data Release Frequency: Annually
RI MANIFEST: Manifest information Hazardous waste manifest information	
Date of Government Version: 12/31/2018 Date Data Arrived at EDR: 10/02/2019 Date Made Active in Reports: 12/10/2019 Number of Days to Update: 69	Source: Department of Environmental Management Telephone: 401-222-2797 Last EDR Contact: 11/11/2020 Next Scheduled EDR Contact: 03/01/2021 Data Release Frequency: Annually

WI MANIFEST: Manifest Information Hazardous waste manifest information.

Date of Government Version: 05/31/2018 Date Data Arrived at EDR: 06/19/2019 Date Made Active in Reports: 09/03/2019 Number of Days to Update: 76 Source: Department of Natural Resources Telephone: N/A Last EDR Contact: 12/03/2020 Next Scheduled EDR Contact: 03/22/2021 Data Release Frequency: Annually

Oil/Gas Pipelines

Source: Endeavor Business Media

Petroleum Bundle (Crude Oil, Refined Products, Petrochemicals, Gas Liquids (LPG/NGL), and Specialty Gases (Miscellaneous)) N = Natural Gas Bundle (Natural Gas, Gas Liquids (LPG/NGL), and Specialty Gases (Miscellaneous)). This map includes information copyrighted by Endeavor Business Media. This information is provided on a best effort basis and Endeavor Business Media does not guarantee its accuracy nor warrant its fitness for any particular purpose. Such information has been reprinted with the permission of Endeavor Business Media.

Electric Power Transmission Line Data

Source: Endeavor Business Media

This map includes information copyrighted by Endeavor Business Media. This information is provided on a best effort basis and Endeavor Business Media does not guarantee its accuracy nor warrant its fitness for any particular purpose. Such information has been reprinted with the permission of Endeavor Business Media.

Sensitive Receptors: There are individuals deemed sensitive receptors due to their fragile immune systems and special sensitivity to environmental discharges. These sensitive receptors typically include the elderly, the sick, and children. While the location of all sensitive receptors cannot be determined, EDR indicates those buildings and facilities - schools, daycares, hospitals, medical centers, and nursing homes - where individuals who are sensitive receptors are likely to be located.

AHA Hospitals:

Source: American Hospital Association, Inc.

Telephone: 312-280-5991

The database includes a listing of hospitals based on the American Hospital Association's annual survey of hospitals.

Medical Centers: Provider of Services Listing

Source: Centers for Medicare & Medicaid Services

Telephone: 410-786-3000

A listing of hospitals with Medicare provider number, produced by Centers of Medicare & Medicaid Services,

a federal agency within the U.S. Department of Health and Human Services.

Nursing Homes

Source: National Institutes of Health

Telephone: 301-594-6248

Information on Medicare and Medicaid certified nursing homes in the United States.

Public Schools

Source: National Center for Education Statistics

Telephone: 202-502-7300

The National Center for Education Statistics' primary database on elementary

and secondary public education in the United States. It is a comprehensive, annual, national statistical

database of all public elementary and secondary schools and school districts, which contains data that are comparable across all states.

Private Schools

Source: National Center for Education Statistics

Telephone: 202-502-7300

The National Center for Education Statistics' primary database on private school locations in the United States.

Daycare Centers: Licensed Facilities

Source: Department of Social Services

Telephone: 916-657-4041

Flood Zone Data: This data was obtained from the Federal Emergency Management Agency (FEMA). It depicts 100-year and 500-year flood zones as defined by FEMA. It includes the National Flood Hazard Layer (NFHL) which incorporates Flood Insurance Rate Map (FIRM) data and Q3 data from FEMA in areas not covered by NFHL.

Source: FEMA

Telephone: 877-336-2627

Date of Government Version: 2003, 2015

NWI: National Wetlands Inventory. This data, available in select counties across the country, was obtained by EDR in 2002, 2005 and 2010 from the U.S. Fish and Wildlife Service.

State Wetlands Data: Wetland Inventory Source: Department of Fish and Wildlife Telephone: 916-445-0411

Current USGS 7.5 Minute Topographic Map Source: U.S. Geological Survey

STREET AND ADDRESS INFORMATION

© 2015 TomTom North America, Inc. All rights reserved. This material is proprietary and the subject of copyright protection and other intellectual property rights owned by or licensed to Tele Atlas North America, Inc. The use of this material is subject to the terms of a license agreement. You will be held liable for any unauthorized copying or disclosure of this material.

GEOCHECK ®- PHYSICAL SETTING SOURCE ADDENDUM

TARGET PROPERTY ADDRESS

EL CAMINO SENIOR HOUSING 13860 EL CAMINO REAL SAN DIEGO, CA 92130

TARGET PROPERTY COORDINATES

Latitude (North):	32.970532 - 32° 58' 13.92''
Longitude (West):	117.237739 - 117° 14' 15.86''
Universal Tranverse Mercator:	Zone 11
UTM X (Meters):	477783.5
UTM Y (Meters):	3647854.2
Elevation:	43 ft. above sea level

USGS TOPOGRAPHIC MAP

Target Property Map:	5622814 DEL MAR, CA
Version Date:	2012
Southwest Map:	5622846 DEL MAR OE W, CA
Version Date:	2012

EDR's GeoCheck Physical Setting Source Addendum is provided to assist the environmental professional in forming an opinion about the impact of potential contaminant migration.

Assessment of the impact of contaminant migration generally has two principle investigative components:

- Groundwater flow direction, and
 Groundwater flow velocity.

Groundwater flow direction may be impacted by surface topography, hydrology, hydrogeology, characteristics of the soil, and nearby wells. Groundwater flow velocity is generally impacted by the nature of the geologic strata.

GROUNDWATER FLOW DIRECTION INFORMATION

Groundwater flow direction for a particular site is best determined by a qualified environmental professional using site-specific well data. If such data is not reasonably ascertainable, it may be necessary to rely on other sources of information, such as surface topographic information, hydrologic information, hydrogeologic data collected on nearby properties, and regional groundwater flow information (from deep aquifers).

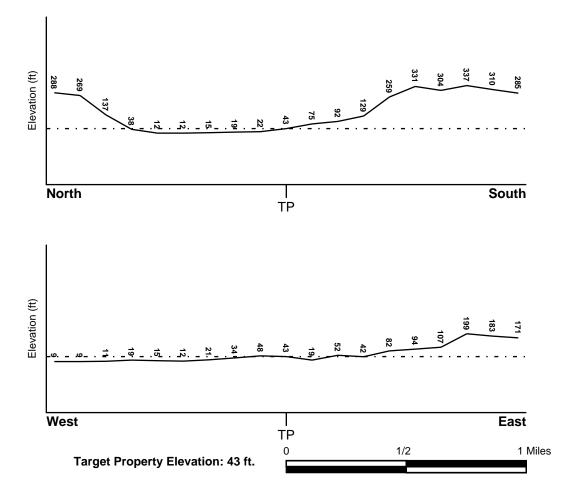
TOPOGRAPHIC INFORMATION

Surface topography may be indicative of the direction of surficial groundwater flow. This information can be used to assist the environmental professional in forming an opinion about the impact of nearby contaminated properties or, should contamination exist on the target property, what downgradient sites might be impacted.

TARGET PROPERTY TOPOGRAPHY

General Topographic Gradient: General NNW

SURROUNDING TOPOGRAPHY: ELEVATION PROFILES



Source: Topography has been determined from the USGS 7.5' Digital Elevation Model and should be evaluated on a relative (not an absolute) basis. Relative elevation information between sites of close proximity should be field verified.

HYDROLOGIC INFORMATION

Surface water can act as a hydrologic barrier to groundwater flow. Such hydrologic information can be used to assist the environmental professional in forming an opinion about the impact of nearby contaminated properties or, should contamination exist on the target property, what downgradient sites might be impacted.

Refer to the Physical Setting Source Map following this summary for hydrologic information (major waterways and bodies of water).

FEMA FLOOD ZONE

Flood Plain Panel at Target Property	FEMA Source Type
06073C1326G	FEMA FIRM Flood data
Additional Panels in search area:	FEMA Source Type
06073C1307G 06073C1309G 06073C1328G	FEMA FIRM Flood data FEMA FIRM Flood data FEMA FIRM Flood data
NATIONAL WETLAND INVENTORY	
NWI Quad at Target Property DEL MAR	NWI Electronic <u>Data Coverage</u> YES - refer to the Overview Map and Detail Map

HYDROGEOLOGIC INFORMATION

Hydrogeologic information obtained by installation of wells on a specific site can often be an indicator of groundwater flow direction in the immediate area. Such hydrogeologic information can be used to assist the environmental professional in forming an opinion about the impact of nearby contaminated properties or, should contamination exist on the target property, what downgradient sites might be impacted.

Site-Specific Hydrogeological Data*:		
Search Radius:	1.25 miles	
Status:	Not found	

AQUIFLOW®

Search Radius: 1.000 Mile.

EDR has developed the AQUIFLOW Information System to provide data on the general direction of groundwater flow at specific points. EDR has reviewed reports submitted by environmental professionals to regulatory authorities at select sites and has extracted the date of the report, groundwater flow direction as determined hydrogeologically, and the depth to water table.

	LOCATION	GENERAL DIRECTION
MAP ID	FROM TP	GROUNDWATER FLOW
N48	1/2 - 1 Mile NW	WSW
1G	1/2 - 1 Mile NW	WSW

For additional site information, refer to Physical Setting Source Map Findings.

GROUNDWATER FLOW VELOCITY INFORMATION

Groundwater flow velocity information for a particular site is best determined by a qualified environmental professional using site specific geologic and soil strata data. If such data are not reasonably ascertainable, it may be necessary to rely on other sources of information, including geologic age identification, rock stratigraphic unit and soil characteristics data collected on nearby properties and regional soil information. In general, contaminant plumes move more quickly through sandy-gravelly types of soils than silty-clayey types of soils.

GEOLOGIC INFORMATION IN GENERAL AREA OF TARGET PROPERTY

Geologic information can be used by the environmental professional in forming an opinion about the relative speed at which contaminant migration may be occurring.

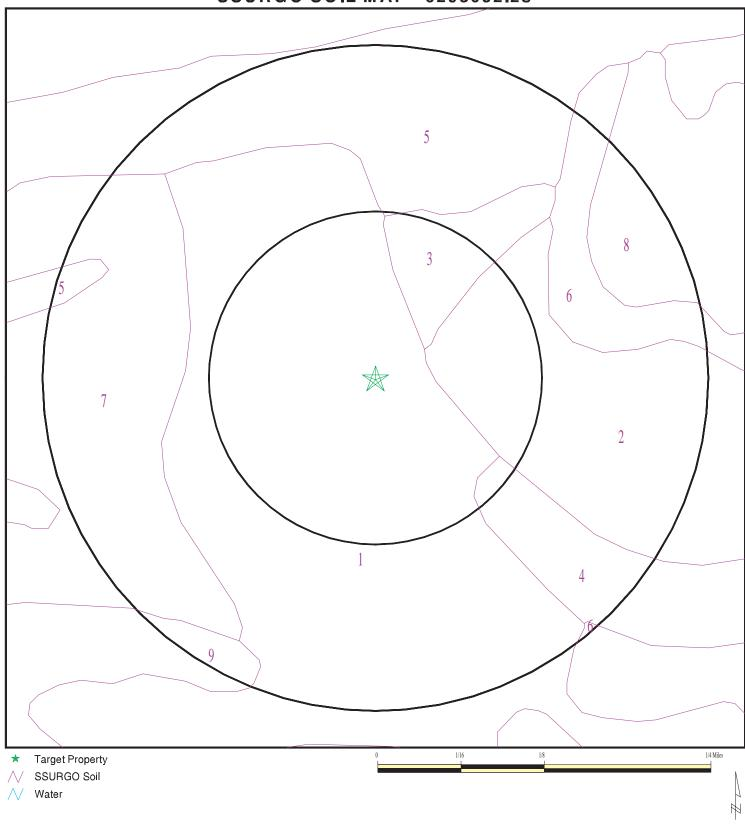
ROCK STRATIGRAPHIC UNIT

GEOLOGIC AGE IDENTIFICATION

Era: Svstem:	Cenozoic Category: Stratifed Sequenc	e
Series:	Eocene	
Code:	Te (decoded above as Era, System & Series)	

Geologic Age and Rock Stratigraphic Unit Source: P.G. Schruben, R.E. Arndt and W.J. Bawiec, Geology of the Conterminous U.S. at 1:2,500,000 Scale - a digital representation of the 1974 P.B. King and H.M. Beikman Map, USGS Digital Data Series DDS - 11 (1994).

SSURGO SOIL MAP - 6298052.2s



SITE NAME: ADDRESS:	El Camino Senior Housing 13860 El Camino Real
	San Diego CA 92130
LAT/LONG:	32.970532 / 117.237739

CONTACT: INQUIRY #: DATE:	Dudek & Associates Xiomara Rosenblatt 6298052.2s December 10, 2020 7:57 pm	
DATE:	December 10, 2020 7:57 pm	

Copyright © 2020 EDR, Inc. © 2015 TomTom Rel. 2015.

DOMINANT SOIL COMPOSITION IN GENERAL AREA OF TARGET PROPERTY

The U.S. Department of Agriculture's (USDA) Soil Conservation Service (SCS) leads the National Cooperative Soil Survey (NCSS) and is responsible for collecting, storing, maintaining and distributing soil survey information for privately owned lands in the United States. A soil map in a soil survey is a representation of soil patterns in a landscape. The following information is based on Soil Conservation Service SSURGO data.

Soil Map ID: 1	
Soil Component Name:	LAS FLORES
Soil Surface Texture:	loamy fine sand
Hydrologic Group:	Class D - Very slow infiltration rates. Soils are clayey, have a high water table, or are shallow to an impervious layer.
Soil Drainage Class:	Moderately well drained
Hydric Status: Partially hydric	
Corrosion Potential - Uncoated Steel:	High
Depth to Bedrock Min:	> 0 inches
Depth to Watertable Min:	> 0 inches

	Boundary		Boundary	Classification		Saturated hydraulic	
Layer	Upper	Lower	Soil Texture Class	AASHTO Group	Unified Soil	conductivity micro m/sec	Soil Reaction (pH)
1	0 inches	14 inches	loamy fine sand	Granular materials (35 pct. or less passing No. 200), Silty, or Clayey Gravel and Sand.	Not reported	Max: Min:	Max: Min:
2	14 inches	22 inches	sandy clay	Granular materials (35 pct. or less passing No. 200), Silty, or Clayey Gravel and Sand.	Not reported	Max: Min:	Max: Min:
3	22 inches	38 inches	sandy clay	Granular materials (35 pct. or less passing No. 200), Silty, or Clayey Gravel and Sand.	Not reported	Max: Min:	Max: Min:

	Soil Layer Information							
Layer	Boundary			Classi	Classification			
	Layer	Upper	Lower	Soil Texture Class	AASHTO Group	Unified Soil	hydraulic conductivity micro m/sec	Soil Reaction (pH)
4	38 inches	48 inches	loamy coarse sand	Granular materials (35 pct. or less passing No. 200), Silty, or Clayey Gravel and Sand.	Not reported	Max: Min:	Max: Min:	
5	48 inches	51 inches	weathered bedrock	Granular materials (35 pct. or less passing No. 200), Silty, or Clayey Gravel and Sand.	Not reported	Max: Min:	Max: Min:	

Soil Component Name:	CORRALITOS
Soil Surface Texture:	loamy sand
Hydrologic Group:	Class A - High infiltration rates. Soils are deep, well drained to excessively drained sands and gravels.
Soil Drainage Class:	Somewhat excessively drained
Hydric Status: Partially hydric	
Corrosion Potential - Uncoated Steel:	Moderate
Depth to Bedrock Min:	> 0 inches
Depth to Watertable Min:	> 0 inches

	Soil Layer Information							
	Boundary			Classification		Saturated hydraulic		
Layer	Upper	Lower	Soil Texture Class	AASHTO Group	Unified Soil	conductivity micro m/sec		
1	0 inches	11 inches	loamy sand	Granular materials (35 pct. or less passing No. 200), Silty, or Clayey Gravel and Sand.	COARSE-GRAINED SOILS, Sands, Clean Sands, Poorly graded sand. COARSE-GRAINED SOILS, Sands, Sands with fines, Silty Sand.	Max: 141 Min: 42	Max: 7.3 Min: 6.6	

Layer	Boundary			Classification		Saturated hydraulic	
	Upper	Lower	Soil Texture Class	AASHTO Group	Unified Soil	conductivity micro m/sec	Soil Reactior (pH)
2	11 inches	42 inches	loamy fine sand	Granular materials (35 pct. or less passing No. 200), Silty, or Clayey Gravel and Sand.	COARSE-GRAINED SOILS, Sands, Clean Sands, Poorly graded sand. COARSE-GRAINED SOILS, Sands, Sands with fines, Silty Sand.	Max: 141 Min: 42	Max: 7.3 Min: 6.6
3	42 inches	72 inches	sand	Granular materials (35 pct. or less passing No. 200), Silty, or Clayey Gravel and Sand.	COARSE-GRAINED SOILS, Sands, Clean Sands, Poorly graded sand. COARSE-GRAINED SOILS, Sands, Sands with fines, Silty Sand.	Max: 141 Min: 42	Max: 7.3 Min: 6.6

Soil Map ID: 3	
Soil Component Name:	SALINAS
Soil Surface Texture:	clay loam
Hydrologic Group:	Class B - Moderate infiltration rates. Deep and moderately deep, moderately well and well drained soils with moderately coarse textures.
Soil Drainage Class:	Well drained
Hydric Status: Not hydric	
Corrosion Potential - Uncoated Steel:	High
Depth to Bedrock Min:	> 0 inches
Depth to Watertable Min:	> 0 inches

Soil Layer Information								
	Boundary			Classification		Saturated hydraulic		
Layer	Upper	Lower	Soil Texture Class	AASHTO Group	Unified Soil	conductivity micro m/sec	Soil Reaction (pH)	
1	0 inches	22 inches	clay loam	Silt-Clay Materials (more than 35 pct. passing No. 200), Clayey Soils.	FINE-GRAINED SOILS, Silts and Clays (liquid limit less than 50%), Lean Clay	Max: 4 Min: 1.4	Max: 8.4 Min: 7.9	
2	22 inches	46 inches	clay loam	Silt-Clay Materials (more than 35 pct. passing No. 200), Clayey Soils.	FINE-GRAINED SOILS, Silts and Clays (liquid limit less than 50%), Lean Clay	Max: 4 Min: 1.4	Max: 8.4 Min: 7.9	
3	46 inches	64 inches	loam	Silt-Clay Materials (more than 35 pct. passing No. 200), Clayey Soils.	FINE-GRAINED SOILS, Silts and Clays (liquid limit less than 50%), Lean Clay	Max: 4 Min: 1.4	Max: 8.4 Min: 7.9	

Soil Map ID: 4	
Soil Component Name:	TERRACE ESCARPMENTS
Soil Surface Texture:	variable
Hydrologic Group:	Class B - Moderate infiltration rates. Deep and moderately deep, moderately well and well drained soils with moderately coarse textures.
Soil Drainage Class: Hydric Status: Not hydric	
Corrosion Potential - Uncoated Steel:	Not Reported
Depth to Bedrock Min:	> 0 inches
Depth to Watertable Min:	> 0 inches

Soil Layer Information									
	Boundary			Classification		Saturated hydraulic			
Layer	Upper	Lower	Soil Texture Class	AASHTO Group	Unified Soil		Soil Reaction (pH)		
1	0 inches	59 inches	variable	Not reported	Not reported	Max: Min:	Max: Min:		

GRANGEVILLE
fine sandy loam
Class B - Moderate infiltration rates. Deep and moderately deep, moderately well and well drained soils with moderately coarse textures.
High
> 0 inches
> 92 inches

	Soil Layer Information									
Layer	Boundary			Classification		Saturated hydraulic				
	Upper	Lower	Soil Texture Class	AASHTO Group	Unified Soil	conductivity micro m/sec	Soil Reaction (pH)			
1	0 inches	11 inches	fine sandy loam	Silt-Clay Materials (more than 35 pct. passing No. 200), Silty Soils.	FINE-GRAINED SOILS, Silts and Clays (liquid limit less than 50%), silt.	Max: 42 Min: 14	Max: 8.4 Min: 7.9			
2	11 inches	59 inches	sandy loam	Silt-Clay Materials (more than 35 pct. passing No. 200), Silty Soils.	FINE-GRAINED SOILS, Silts and Clays (liquid limit less than 50%), silt.	Max: 42 Min: 14	Max: 8.4 Min: 7.9			

Soil Component Name:	HUERHUERO
Soil Surface Texture:	loam
Hydrologic Group:	Class D - Very slow infiltration rates. Soils are clayey, have a high water table, or are shallow to an impervious layer.
Soil Drainage Class:	Moderately well drained
Hydric Status: Not hydric	
Corrosion Potential - Uncoated Steel:	High
Depth to Bedrock Min:	> 0 inches
Depth to Watertable Min:	> 0 inches

	Βοι	undary		Classification		Saturated hydraulic	
Layer	Upper	Lower	Soil Texture Class	AASHTO Group	Unified Soil	conductivity micro m/sec	Soil Reactior (pH)
1	0 inches	9 inches	loam	Silt-Clay Materials (more than 35 pct. passing No. 200), Silty Soils.	COARSE-GRAINED SOILS, Sands, Sands with fines, Clayey sand. COARSE-GRAINED SOILS, Sands, Sands with fines, Silty Sand.	Max: 4 Min: 1.4	Max: 8.4 Min: 7.4
2	9 inches	50 inches	clay loam	Silt-Clay Materials (more than 35 pct. passing No. 200), Silty Soils.	COARSE-GRAINED SOILS, Sands, Sands with fines, Clayey sand. COARSE-GRAINED SOILS, Sands, Sands with fines, Silty Sand.	Max: 4 Min: 1.4	Max: 8.4 Min: 7.4
3	50 inches	59 inches	stratified sand to sandy loam	Silt-Clay Materials (more than 35 pct. passing No. 200), Silty Soils.	COARSE-GRAINED SOILS, Sands, Sands with fines, Clayey sand. COARSE-GRAINED SOILS, Sands, Sands with fines, Silty Sand.	Max: 4 Min: 1.4	Max: 8.4 Min: 7.4

Soil Component Name:	HUERHUERO
Soil Surface Texture:	loam
Hydrologic Group:	Class D - Very slow infiltration rates. Soils are clayey, have a high water table, or are shallow to an impervious layer.
Soil Drainage Class:	Moderately well drained
Hydric Status: Not hydric	
Corrosion Potential - Uncoated Steel:	High
Depth to Bedrock Min:	> 0 inches
Depth to Watertable Min:	> 0 inches

	Βοι	Indary		Classif	Classification		
Layer	Upper	Lower	Soil Texture Class	AASHTO Group	Unified Soil	hydraulic conductivity micro m/sec	Soil Reaction (pH)
1	0 inches	11 inches	loam	Silt-Clay Materials (more than 35 pct. passing No. 200), Silty Soils.	COARSE-GRAINED SOILS, Sands, Sands with fines, Clayey sand. COARSE-GRAINED SOILS, Sands, Sands with fines, Silty Sand.	Max: 4 Min: 1.4	Max: 8.4 Min: 7.4
2	11 inches	55 inches	clay loam	Silt-Clay Materials (more than 35 pct. passing No. 200), Silty Soils.	COARSE-GRAINED SOILS, Sands, Sands with fines, Clayey sand. COARSE-GRAINED SOILS, Sands, Sands with fines, Silty Sand.	Max: 4 Min: 1.4	Max: 8.4 Min: 7.4
3	55 inches	72 inches	stratified sand to sandy loam	Silt-Clay Materials (more than 35 pct. passing No. 200), Silty Soils.	COARSE-GRAINED SOILS, Sands, Sands with fines, Clayey sand. COARSE-GRAINED SOILS, Sands, Sands with fines, Silty Sand.	Max: 4 Min: 1.4	Max: 8.4 Min: 7.4

Soil Component Name:	HUERHUERO
Soil Surface Texture:	loam
Hydrologic Group:	Class D - Very slow infiltration rates. Soils are clayey, have a high water table, or are shallow to an impervious layer.
Soil Drainage Class:	Moderately well drained
Hydric Status: Not hydric	
Corrosion Potential - Uncoated Steel:	High
Depth to Bedrock Min:	> 0 inches
Depth to Watertable Min:	> 0 inches

	Bou	indary		Classification		Saturated hydraulic	
Layer	Upper	Lower	Soil Texture Class	AASHTO Group	Unified Soil	conductivity micro m/sec	Soil Reaction (pH)
1	0 inches	11 inches	loam	Silt-Clay Materials (more than 35 pct. passing No. 200), Silty Soils.	COARSE-GRAINED SOILS, Sands, Sands with fines, Clayey sand. COARSE-GRAINED SOILS, Sands, Sands with fines, Silty Sand.	Max: 4 Min: 1.4	Max: 8.4 Min: 7.4
2	11 inches	55 inches	clay loam	Silt-Clay Materials (more than 35 pct. passing No. 200), Silty Soils.	COARSE-GRAINED SOILS, Sands, Sands with fines, Clayey sand. COARSE-GRAINED SOILS, Sands, Sands with fines, Silty Sand.	Max: 4 Min: 1.4	Max: 8.4 Min: 7.4
3	55 inches	72 inches	stratified sand to sandy loam	Silt-Clay Materials (more than 35 pct. passing No. 200), Silty Soils.	COARSE-GRAINED SOILS, Sands, Sands with fines, Clayey sand. COARSE-GRAINED SOILS, Sands, Sands with fines, Silty Sand.	Max: 4 Min: 1.4	Max: 8.4 Min: 7.4

Soil Component Name:	CHINO
Soil Surface Texture:	silt loam
Hydrologic Group:	Class B - Moderate infiltration rates. Deep and moderately deep, moderately well and well drained soils with moderately coarse textures.
Soil Drainage Class:	Moderately well drained
Hydric Status: Partially hydric	
Corrosion Potential - Uncoated Steel:	High
Depth to Bedrock Min:	> 0 inches
Depth to Watertable Min:	> 0 inches

	Soil Layer Information						
	Boundary		Classification		Saturated hydraulic		
Layer	Upper	Lower	Soil Texture Class	AASHTO Group	Unified Soil	conductivity micro m/sec	Soil Reaction (pH)
1	0 inches	20 inches	silt loam	Silt-Clay Materials (more than 35 pct. passing No. 200), Silty Soils.	FINE-GRAINED SOILS, Silts and Clays (liquid limit less than 50%), Lean Clay. FINE-GRAINED SOILS, Silts and Clays (liquid limit less than 50%), silt.	Max: 4 Min: 1.4	Max: 8.4 Min: 7.9
2	20 inches	33 inches	silt loam	Silt-Clay Materials (more than 35 pct. passing No. 200), Silty Soils.	FINE-GRAINED SOILS, Silts and Clays (liquid limit less than 50%), Lean Clay. FINE-GRAINED SOILS, Silts and Clays (liquid limit less than 50%), silt.	Max: 4 Min: 1.4	Max: 8.4 Min: 7.9
3	33 inches	59 inches	silt loam	Silt-Clay Materials (more than 35 pct. passing No. 200), Silty Soils.	FINE-GRAINED SOILS, Silts and Clays (liquid limit less than 50%), Lean Clay. FINE-GRAINED SOILS, Silts and Clays (liquid limit less than 50%), silt.	Max: 4 Min: 1.4	Max: 8.4 Min: 7.9

LOCAL / REGIONAL WATER AGENCY RECORDS

EDR Local/Regional Water Agency records provide water well information to assist the environmental professional in assessing sources that may impact ground water flow direction, and in forming an opinion about the impact of contaminant migration on nearby drinking water wells.

WELL SEARCH DISTANCE INFORMATION

DATABASE	SEARCH DISTANCE (miles)
Federal USGS	1.000
Federal FRDS PWS	Nearest PWS within 1 mile
State Database	1.000

FEDERAL USGS WELL INFORMATION

MAP ID	WELL ID	LOCATION FROM TP
C9	USGS40000130149	1/8 - 1/4 Mile NNW
G19	USGS40000130119	1/2 - 1 Mile ESE
J28	USGS40000130115	1/2 - 1 Mile ESE
K33	USGS40000130162	1/2 - 1 Mile ENE
L36	USGS40000130178	1/2 - 1 Mile NNE

FEDERAL FRDS PUBLIC WATER SUPPLY SYSTEM INFORMATION

MAP ID	WELL ID	LOCATION FROM TP
No PWS System Found		

Note: PWS System location is not always the same as well location.

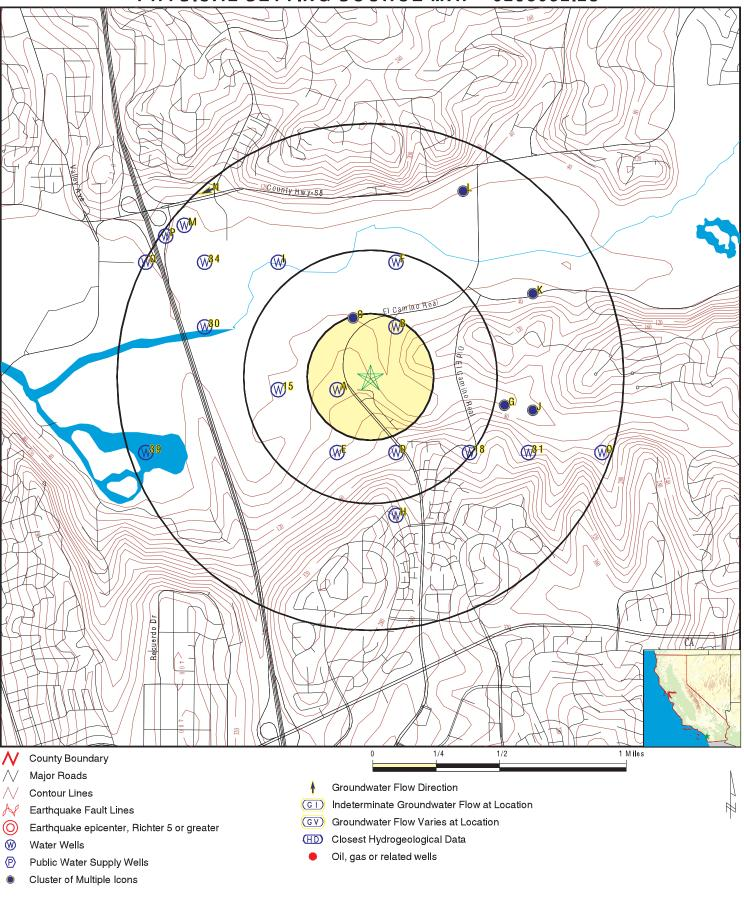
STATE DATABASE WELL INFORMATION

MAP ID	WELL ID	LOCATION FROM TP
A1	CADWR0000001682	1/8 - 1/4 Mile WSW
A2	CADWR0000031060	1/8 - 1/4 Mile WSW
B3	CADWR0000023430	1/8 - 1/4 Mile NNE
B4	CADWR000006238	1/8 - 1/4 Mile NNE
B5	CADWR0000017342	1/8 - 1/4 Mile NNE
B6	CADWR0000018370	1/8 - 1/4 Mile NNE
B7	CADWR0000032743	1/8 - 1/4 Mile NNE
C8	CAUSGSN00003328	1/8 - 1/4 Mile NNW
D10	CADWR0000031780	1/4 - 1/2 Mile SSE
D11	CADWR0000019638	1/4 - 1/2 Mile SSE
D12	CADWR0000013515	1/4 - 1/2 Mile SSE
E13	CADWR0000016365	1/4 - 1/2 Mile SSW
E14	CADWR0000029573	1/4 - 1/2 Mile SSW
15	CADWR0000036572	1/4 - 1/2 Mile West
F16	CADWR0000036349	1/4 - 1/2 Mile NNE
F17	CADWR0000017369	1/4 - 1/2 Mile NNE

STATE DATABASE WELL INFORMATION

MAP ID	WELL ID	LOCATION FROM TP
MAP ID 18 G20 H21 H22 H23 I24 I25 I26 I27 J29 30 31 K32 34 L35 M37 M38 39 M40 M41 M42 M43 N44 O45 O46	WELL ID CADWR0000014104 CAUSGSN00009677 CADWR0000007525 CADWR0000024294 CADWR0000027400 CADWR0000029453 CADWR0000012859 CAUSGSN00001451 CADWR0000021370 CAUSGSN00006546 CADWR00000787 CAEDF0000098038 CAEDF0000033130 CAEDF0000076233 CAEDF0000137660 CAEDF000017505 CADWR0000017505	
P47 P49 M50 Q51 Q52	CAEDF0000070785 CAEDF0000041415 CAEDF0000011179 CADWR0000021895 CADWR0000004098	1/2 - 1 Mile NW 1/2 - 1 Mile NW 1/2 - 1 Mile NW 1/2 - 1 Mile WNW 1/2 - 1 Mile WNW

PHYSICAL SETTING SOURCE MAP - 6298052.2s



ADDRESS: 13860 El Camino Real San Diego CA 92130	CLIENT: Dudek & Associates CONTACT: Xiomara Rosenblatt INQUIRY#: 6298052.2s DATE: December 10, 2020 7:57 pm
	Copyright © 2020 EDR, Inc. © 2015 TomTom Rel. 2015.

Map ID Direction Distance			
Elevation		Database	EDR ID Number
A1 WSW 1/8 - 1/4 Mile Higher		CA WELLS	CADWR0000001682
Well ID: Source: Other Name: Groundwater Quality Data: GeoTracker Data:	14S03W07E002S Department of Water Resources 14S03W07E002S https://gamagroundwater.waterboard date=&global_id=&assigned_name= Not Reported	/public/GamaDat	eported aDisplay.asp?dataset=DWR&samp_
A2 WSW 1/8 - 1/4 Mile Higher		CA WELLS	CADWR0000031060
Well ID: Source: Other Name: Groundwater Quality Data: GeoTracker Data:	14S03W07E001S Department of Water Resources 14S03W07E001S https://gamagroundwater.waterboard date=&global_id=&assigned_name= Not Reported	/public/GamaDat	eported aDisplay.asp?dataset=DWR&samp_
B3 NNE 1/8 - 1/4 Mile Lower		CA WELLS	CADWR0000023430
Well ID: Source: Other Name: Groundwater Quality Data: GeoTracker Data:	14S03W07C004S Department of Water Resources 14S03W07C004S https://gamagroundwater.waterboard date=&global_id=&assigned_name= Not Reported	/public/GamaDat	eported aDisplay.asp?dataset=DWR&samp_
B4 NNE 1/8 - 1/4 Mile Lower		CA WELLS	CADWR000006238
Well ID: Source: Other Name: Groundwater Quality Data: GeoTracker Data:	14S03W07C002S Department of Water Resources 14S03W07C002S https://gamagroundwater.waterboard date=&global_id=&assigned_name= Not Reported	/public/GamaDat	eported aDisplay.asp?dataset=DWR&samp_

UNK Not Rep GamaDataE ELLS UNK Not Rep	Display.asp?dataset=DWR&sam
ELLS UNK Not Rep amaDataE ELLS UNK Not Rep	CADWR0000017342 ported Display.asp?dataset=DWR&sam CADWR0000018370
UNK Not Rep GamaDataE ELLS UNK Not Rep	ported Display.asp?dataset=DWR&sam CADWR0000018370
Not Rep GamaDataE ELLS UNK Not Rep	Display.asp?dataset=DWR&sam CADWR0000018370
ELLS UNK Not Rep	CADWR0000018370
UNK Not Rep	ported
Not Rep	
iamaData	
ELLS	CADWR0000032743
UNK	
Not Rep amaDataD	ported Display.asp?dataset=DWR&sam
ELLS	CAUSGSN00003328
UNK	oorted
UNK Not Rep	Display.asp?dataset=USGSNEW

Map ID				
Direction Distance Elevation			Database	EDR ID Number
C9 NNW 1/8 - 1/4 Mile Lower			FED USGS	USGS40000130149
Organization ID: Organization Name: Monitor Location: Description: Drainage Area: Contrib Drainage Area: Aquifer: Formation Type: Construction Date: Well Depth Units: Well Hole Depth Units:	USGS-CA USGS California Water Science Cente 014S004W12H001S Not Reported Not Reported California Coastal Basin aquifers Not Reported Not Reported Not Reported Not Reported Not Reported	er Type: HUC: Drainage Area Units: Contrib Drainage Area Aquifer Type: Well Depth: Well Hole Depth:	Unts: Not R Not R Not R	0304 eported eported eported eported
D10 SSE 1/4 - 1/2 Mile Higher			CA WELLS	CADWR0000031780
Well ID: Source: Other Name: Groundwater Quality Data: GeoTracker Data:	14S03W07L005S Department of Water Resources 14S03W07L005S https://gamagroundwater.waterboards date=&global_id=&assigned_name=1 Not Reported		/public/GamaDat	eported aDisplay.asp?dataset=DWR&samp_
D11 SSE 1/4 - 1/2 Mile			CA WELLS	CADWR0000019638
Higher Well ID: Source: Other Name: Groundwater Quality Data: GeoTracker Data:	14S03W07L004S Department of Water Resources 14S03W07L004S https://gamagroundwater.waterboards date=&global_id=&assigned_name=1 Not Reported		/public/GamaDat	eported aDisplay.asp?dataset=DWR&samp_
D12 SSE 1/4 - 1/2 Mile Higher			CA WELLS	CADWR0000013515
Well ID: Source: Other Name: Groundwater Quality Data: GeoTracker Data:	14S03W07L001S Department of Water Resources 14S03W07L001S https://gamagroundwater.waterboards date=&global_id=&assigned_name=1 Not Reported		/public/GamaDat	eported aDisplay.asp?dataset=DWR&samp_

Map ID			
Direction Distance Elevation		Database	EDR ID Number
E13 SSW 1/4 - 1/2 Mile Higher		CA WELLS	CADWR0000016365
Well ID: Source: Other Name: Groundwater Quality Data: GeoTracker Data:	14S03W07M001S Department of Water Resources 14S03W07M001S https://gamagroundwater.waterboard date=&global_id=&assigned_name= Not Reported	/public/GamaDat	eported aDisplay.asp?dataset=DWR&samp_
E14 SSW 1/4 - 1/2 Mile Higher		CA WELLS	CADWR0000029573
Well ID: Source: Other Name: Groundwater Quality Data: GeoTracker Data:	14S03W07M003S Department of Water Resources 14S03W07M003S https://gamagroundwater.waterboard date=&global_id=&assigned_name= Not Reported	/public/GamaDat	eported aDisplay.asp?dataset=DWR&samp_
15 West 1/4 - 1/2 Mile Lower		 CA WELLS	CADWR0000036572
Well ID: Source: Other Name: Groundwater Quality Data: GeoTracker Data:	14S04W12H001S Department of Water Resources 14S04W12H001S https://gamagroundwater.waterboarc date=&global_id=&assigned_name= Not Reported	/public/GamaDat	eported aDisplay.asp?dataset=DWR&samp_
F16 NNE 1/4 - 1/2 Mile Lower		CA WELLS	CADWR0000036349
Well ID: Source: Other Name: Groundwater Quality Data: GeoTracker Data:	14S03W06P001S Department of Water Resources 14S03W06P001S https://gamagroundwater.waterboard date=&global_id=&assigned_name= Not Reported	/public/GamaDat	eported aDisplay.asp?dataset=DWR&samp_

vistance levation			Database	EDR ID Number
17 NE			CA WELLS	CADWR0000017369
/4 - 1/2 Mile ower				
Well ID:	14S03W06P002S	Well Type:	UNK	
Source:	Department of Water Resources		Net	New endered
Other Name: Groundwater Quality Data:	14S03W06P002S https://gamagroundwater.waterboar	GAMA PFAS Testing: ds.ca.gov/gama/gamamap/r	אסט א oublic/GamaDa	Reported taDisplav.asp?dataset=D∖
	date=&global_id=&assigned_name	=14S03W06P002S&store_n	um=	
GeoTracker Data:	Not Reported			
8 E /4 - 1/2 Mile igher			CA WELLS	CADWR0000014104
Well ID:	14S03W07K001S	Well Type:	UNK	
Source:	Department of Water Resources	CAMA DEAS Testing	Not F	Departed
Other Name: Groundwater Quality Data:	14S03W07K001S https://gamagroundwater.waterboar	GAMA PFAS Testing: ds.ca.gov/gama/gamamap/r		Reported taDisplay.asp?dataset=D\
	date=&global_id=&assigned_name			
GeoTracker Data:	Nat Damanta d			
19 SE	Not Reported		FED USGS	USGS40000130119
19	USGS-CA USGS California Water Science Ce 014S003W07K003S Not Reported Not Reported Not Reported California Coastal Basin aquifers Not Reported Not Reported Not Reported Not Reported Not Reported	nter Type: HUC: Drainage Area Units: Contrib Drainage Area U Aquifer Type: Well Depth: Well Hole Depth:	Well 1807/ Not F Ints: Not F Not F Not F	

Map ID Direction			
Distance Elevation		Database	EDR ID Number
H21 South 1/2 - 1 Mile Higher		CA WELLS	CADWR0000007525
Well ID: Source: Other Name: Groundwater Quality Data: GeoTracker Data:	14S03W07P001S Department of Water Resources 14S03W07P001S https://gamagroundwater.waterboard date=&global_id=&assigned_name= Not Reported	/public/GamaDat	eported aDisplay.asp?dataset=DWR&samp_
H22 South 1/2 - 1 Mile Higher		CA WELLS	CADWR0000030809
Well ID: Source: Other Name: Groundwater Quality Data: GeoTracker Data:	14S03W07P006S Department of Water Resources 14S03W07P006S https://gamagroundwater.waterboard date=&global_id=&assigned_name= Not Reported	/public/GamaDat	eported aDisplay.asp?dataset=DWR&samp_
H23 South 1/2 - 1 Mile Higher		 CA WELLS	CADWR0000024294
Well ID: Source: Other Name: Groundwater Quality Data: GeoTracker Data:	14S03W07P004S Department of Water Resources 14S03W07P004S https://gamagroundwater.waterboard date=&global_id=&assigned_name= Not Reported	/public/GamaDat	eported aDisplay.asp?dataset=DWR&samp_
l24 NW 1/2 - 1 Mile Lower		CA WELLS	CADWR0000027400
Well ID: Source: Other Name: Groundwater Quality Data: GeoTracker Data:	14S04W01R003S Department of Water Resources 14S04W01R003S https://gamagroundwater.waterboard date=&global_id=&assigned_name= Not Reported	/public/GamaDat	eported aDisplay.asp?dataset=DWR&samp_

Map ID				
Direction				
Distance Elevation			Database	EDR ID Number
125 NW			CA WELLS	CADWR0000029453
1/2 - 1 Mile Lower				
Well ID:	14S04W01R004S	Well Type:	UNK	
Source:	Department of Water Resources	wen type.	OTTA	
Other Name: Groundwater Quality Data:	14S04W01R004S	GAMA PFAS Testing:		eported aDisplay.asp?dataset=DWR&samp_
Groundwater Quality Data.	date=&global_id=&assigned_name=			aDisplay.asp?dataset=DWR&samp_
GeoTracker Data:	Not Reported			
I26 NW 1/2 - 1 Mile Lower			CA WELLS	CADWR0000007858
Well ID:	14S04W01R001S	Well Type:	UNK	
Source:	Department of Water Resources		Not D	anattad
Other Name: Groundwater Quality Data:	14S04W01R001S https://gamagroundwater.waterboar	GAMA PFAS Testing: ds.ca.gov/gama/gamamap/p		eported aDisplay.asp?dataset=DWR&samp_
	date=&global_id=&assigned_name=			
GeoTracker Data:	Not Reported			
l27 NW 1/2 - 1 Mile Lower			CA WELLS	CADWR0000012859
Well ID:	14S04W01R002S	Well Type:	UNK	
Source: Other Name:	Department of Water Resources 14S04W01R002S	GAMA PFAS Testing:	Not P	eported
Groundwater Quality Data: GeoTracker Data:		ds.ca.gov/gama/gamamap/p	oublic/GamaDat	aDisplay.asp?dataset=DWR&samp_
J28 ESE 1/2 - 1 Mile Higher			FED USGS	USGS40000130115
Organization ID:	USGS-CA			
Organization Name:	USGS California Water Science Ce		10/01	
Monitor Location: Description:	014S003W07K001S Not Reported	Type: HUC:	Well 18070)304
Drainage Area:	Not Reported	Drainage Area Units:	Not R	eported
Contrib Drainage Area:	Not Reported	Contrib Drainage Area U	nts: Not R	eported
Aquifer: Formation Type:	California Coastal Basin aquifers Not Reported	Aquifer Type:	Not R	eported
Construction Date:	Not Reported	Well Depth:		eported
Well Depth Units:	Not Reported	Well Hole Depth:	Not R	eported
Well Hole Depth Units:	Not Reported			

Map ID Direction			
Distance Elevation		Database	EDR ID Number
J29 ESE 1/2 - 1 Mile Higher		CA WELLS	CAUSGSN00001451
Well ID: Source: Other Name: Groundwater Quality Data: GeoTracker Data:	USGS-325807117133301 United States Geological Survey USGS-325807117133301 https://gamagroundwater.waterboard amp_date=&global_id=&assigned_m Not Reported	p/public/GamaDat	
30 WNW 1/2 - 1 Mile Lower		CA WELLS	CADWR0000036651
Well ID: Source: Other Name: Groundwater Quality Data: GeoTracker Data:	14S04W12B001S Department of Water Resources 14S04W12B001S https://gamagroundwater.waterboard date=&global_id=&assigned_name= Not Reported	p/public/GamaDat	Reported taDisplay.asp?dataset=DWR&samp_
31 ESE 1/2 - 1 Mile Higher		 CA WELLS	CADWR0000021370
Well ID: Source: Other Name: Groundwater Quality Data: GeoTracker Data:	14S03W07J001S Department of Water Resources 14S03W07J001S https://gamagroundwater.waterboard date=&global_id=&assigned_name= Not Reported	p/public/GamaDat	eported taDisplay.asp?dataset=DWR&samp_
K32 ENE 1/2 - 1 Mile Lower		CA WELLS	CAUSGSN00006546
Well ID: Source: Other Name: Groundwater Quality Data: GeoTracker Data:	USGS-325831117133301 United States Geological Survey USGS-325831117133301 https://gamagroundwater.waterboard amp_date=&global_id=&assigned_m Not Reported	p/public/GamaDat	eported taDisplay.asp?dataset=USGSNEW& ຠ=

Map ID Direction				
Distance Elevation			Database	EDR ID Number
K33 ENE 1/2 - 1 Mile Lower			FED USGS	USGS40000130162
Organization ID: Organization Name: Monitor Location: Description: Drainage Area: Contrib Drainage Area: Aquifer: Formation Type: Construction Date: Well Depth Units: Well Hole Depth Units:	USGS-CA USGS California Water Science Cer 014S003W07B001S Not Reported Not Reported California Coastal Basin aquifers Not Reported Not Reported Not Reported Not Reported Not Reported	nter Type: HUC: Drainage Area Units: Contrib Drainage Area Ur Aquifer Type: Well Depth: Well Hole Depth:	nts: Not R Not R Not R	0304 Reported Reported Reported Reported
34 NW 1/2 - 1 Mile Lower			CA WELLS	CADWR000000848
Well ID: Source: Other Name: Groundwater Quality Data: GeoTracker Data:	14S04W01Q001S Department of Water Resources 14S04W01Q001S https://gamagroundwater.waterboard date=&global_id=&assigned_name= Not Reported		ublic/GamaDat	Reported taDisplay.asp?dataset=DWR&samp_
L35 NNE 1/2 - 1 Mile Lower			CA WELLS	CADWR800000787
State Well #: Well Name: Well Type: Basin Name:	14S03W06P004S Not Reported Unknown Not Reported	Station ID: Well Use: Well Depth: Well Completion Rpt #:	1558(Unkn 0 Not R	
L36 NNE 1/2 - 1 Mile Lower			FED USGS	USGS40000130178
Organization ID: Organization Name: Monitor Location: Description: Drainage Area: Contrib Drainage Area: Aquifer: Formation Type: Construction Date: Well Depth Units:	USGS-CA USGS California Water Science Cer 014S003W06P004S Not Reported Not Reported California Coastal Basin aquifers Not Reported Not Reported Not Reported ft	nter Type: HUC: Drainage Area Units: Contrib Drainage Area Ur Aquifer Type: Well Depth: Well Hole Depth:	nts: Not R Not R 36.6	0304 Reported Reported Reported

Not Reported

Ground water levels,Numbe Feet below surface: Note:	Not Reported	8 oved (no wate	Level reading date: Feet to sea level: r level is recorded).	1983-12-02 Not Reported
Level reading date:	1983-03-11	,,,,,,,,,,,,,,,,,,,,,,,,,,,,,,,,,,,,,,,	Feet below surface:	0.80
Feet to sea level:	Not Reported		Note:	Not Reported
Level reading date:	1982-05-12		Feet below surface:	1.89
Feet to sea level:	Not Reported		Note:	Not Reported
Level reading date:	1981-08-25		Feet below surface:	3.94
Feet to sea level:	Not Reported		Note:	Not Reported
Level reading date:	1981-01-29		Feet below surface:	1.01
Feet to sea level:	Not Reported		Note:	Not Reported
Level reading date:	1980-07-14		Feet below surface:	1.51
Feet to sea level:	Not Reported		Note:	Not Reported
Level reading date:	1979-12-19		Feet below surface:	4.40
Feet to sea level:	Not Reported		Note:	Not Reported
Level reading date:	1978-12-06		Feet below surface:	5.08
Feet to sea level:	Not Reported		Note:	Not Reported

M37 NW 1/2 - 1 Mile Lower

Well ID: Source: GAMA PFAS Testing: Groundwater Quality Data:

Well Hole Depth Units:

GeoTracker Data:

CAEDF0000098038

CA WELLS

 T0607301651-MW-6
 Well Type:
 MONITORING

 EDF
 Other Name:
 MW-6

 Not Reported
 https://gamagroundwater.waterboards.ca.gov/gama/gamamap/public/GamaDataDisplay.asp?dataset=EDF&samp_

 date=&global_id=T0607301651&assigned_name=MW-6&store_num=
 https://geotracker.waterboards.ca.gov/profile_report.asp?cmd=MWEDFResults&global_id=T0607301651&assigned_name=MW-6

M38 NW 1/2 - 1 Mile Lower			CA WELLS	CAEDF0000010507
Well ID:	T0607301651-MW-4	Well Type:	MONI	TORING
Source:	EDF	Other Name:	MW-4	
GAMA PFAS Testing:	Not Reported			
Groundwater Quality Data:	https://gamagroundwater.water	boards.ca.gov/gama/gaman	nap/public/GamaData	aDisplay.asp?dataset=EDF&samp_
	date=&global_id=T0607301651	&assigned_name=MW-4&s	tore_num=	
GeoTracker Data:	https://geotracker.waterboards. gned_name=MW-4	ca.gov/profile_report.asp?cr	nd=MWEDFResults&	&global_id=T0607301651&assi

TC6298052.2s Page A-27

Elevation			Database	EDR ID Number
9 VSW /2 - 1 Mile .ower			CA WELLS	CADWR0000033130
Well ID: Source: Other Name: Groundwater Quality Data: GeoTracker Data:	14S04W12L001S Department of Water Resources 14S04W12L001S https://gamagroundwater.waterboar date=&global_id=&assigned_name: Not Reported		nap/public/GamaDat	eported aDisplay.asp?dataset=DWR&sa
/40 IW /2 - 1 Mile .ower			CA WELLS	CAEDF0000088390
Well ID: Source: GAMA PFAS Testing: Groundwater Quality Data: GeoTracker Data:	T0607301651-MW-5 EDF Not Reported https://gamagroundwater.waterboau date=&global_id=T0607301651&as https://geotracker.waterboards.ca.g gned_name=MW-5	signed_name=MW-5&st	MW-5 nap/public/GamaDat tore_num=	aDisplay.asp?dataset=EDF&san
141 IW /2 - 1 Mile ower			CA WELLS	CAEDF0000076233
Well ID: Source: GAMA PFAS Testing: Groundwater Quality Data: GeoTracker Data:	T0607301651-MW-2 EDF Not Reported https://gamagroundwater.waterboar date=&global_id=T0607301651&as https://geotracker.waterboards.ca.g gned_name=MW-2	signed_name=MW-2&st	MW-2 nap/public/GamaDat tore_num=	aDisplay.asp?dataset=EDF&san
N42 NW I/2 - 1 Mile Lower			CA WELLS	CAEDF0000137660

Map ID Direction				
Distance Elevation			Database	EDR ID Number
M43 NW 1/2 - 1 Mile Lower			CA WELLS	CAEDF0000074514
Well ID: Source: GAMA PFAS Testing: Groundwater Quality Data: GeoTracker Data:	T0607301651-MW-8 EDF Not Reported https://gamagroundwater.waterboard date=&global_id=T0607301651&ass https://geotracker.waterboards.ca.go gned_name=MW-8	signed_name=MW-8&store	MW-8 /public/GamaDat e_num=	taDisplay.asp?dataset=EDF&samp
N44 NW 1/2 - 1 Mile Lower			CA WELLS	CADWR0000017505
Well ID: Source: Other Name: Groundwater Quality Data: GeoTracker Data:	14S04W01K001S Department of Water Resources 14S04W01K001S https://gamagroundwater.waterboard date=&global_id=&assigned_name= Not Reported		/public/GamaDat	Reported taDisplay.asp?dataset=DWR&sam
O45 ESE 1/2 - 1 Mile Higher			CA WELLS	CADWR0000026006
Well ID: Source: Other Name: Groundwater Quality Data: GeoTracker Data:	14S03W08M001S Department of Water Resources 14S03W08M001S https://gamagroundwater.waterboard date=&global_id=&assigned_name= Not Reported	Well Type: GAMA PFAS Testing: ds.ca.gov/gama/gamamap 14S03W08M001S&store_	/public/GamaDat	Reported taDisplay.asp?dataset=DWR&sam
O46 ESE 1/2 - 1 Mile Higher			CA WELLS	CADWR0000016188
Well ID: Source: Other Name: Groundwater Quality Data: GeoTracker Data:	14S03W08M002S Department of Water Resources 14S03W08M002S https://gamagroundwater.waterboard date=&global_id=&assigned_name= Not Reported		/public/GamaDat	eported taDisplay.asp?dataset=DWR&sam

Map ID Direction Distance Elevation					Database	EDR ID Number
P47 NW 1/2 - 1 Mile Lower					CA WELLS	CAEDF0000070785
Well ID: Source: GAMA PFA Groundwate GeoTracker	er Quality Data:	EDF Not Repor https://gar date=&glo	nagroundwater.waterbo bal_id=T0607301651&a tracker.waterboards.ca	assigned_name=MW-11&	MW- nap/public/GamaDa store_num=	IITORING 11 taDisplay.asp?dataset=EDF&samp_ s&global_id=T0607301651&assi
N48 NW 1/2 - 1 Mile Higher	Site ID: Groundwater Flow: Shallow Water Dep Deep Water Depth: Average Water Dep Date:	oth:	Not Reported WSW Not Reported Not Reported 20 10/24/1994		AQUIFLOW	38300
P49 NW 1/2 - 1 Mile Lower					CA WELLS	CAEDF0000041415
Well ID: Source: GAMA PFA Groundwate GeoTracket	er Quality Data:	EDF Not Repor https://gar date=&glo	nagroundwater.waterbo bal_id=T0607301651&a tracker.waterboards.ca	assigned_name=MW-10&	MW- nap/public/GamaDa store_num=	IITORING 10 taDisplay.asp?dataset=EDF&samp_ s&global_id=T0607301651&assi
M50 NW 1/2 - 1 Mile Lower					CA WELLS	CAEDF0000011179
Well ID: Source: GAMA PFA Groundwate GeoTracker	er Quality Data:	EDF Not Repor https://gar date=&glo	nagroundwater.waterbo bal_id=T0607301651&a tracker.waterboards.ca	assigned_name=MW-9&st	MW- nap/public/GamaDa tore_num=	IITORING 9 taDisplay.asp?dataset=EDF&samp_ s&global_id=T0607301651&assi
Q51 WNW 1/2 - 1 Mile Lower					CA WELLS	CADWR0000021895
Well ID: Source:		14S04W0 Departme	1P001S nt of Water Resources	Well Type:	UNK	

Other Name Groundwate GeoTracker	r Quality Data:		oundwater.waterboards	GAMA PFAS Testing: s.ca.gov/gama/gamamap/ 4S04W01P001S&store_r	/public/GamaData	eported Display.asp?dataset=DWR&samp_
Q52 WNW 1/2 - 1 Mile Lower					CA WELLS	CADWR0000004098
Well ID:		14S04W01P0		Well Type:	UNK	
Source: Other Name Groundwate	: r Quality Data:	14S04W01P0 https://gamagr	oundwater.waterboards	GAMA PFAS Testing: s.ca.gov/gama/gamamap/ 4S04W01P002S&store_r	/public/GamaData	eported Display.asp?dataset=DWR&samp_
GeoTracker	Data:	Not Reported				
1G NW 1/2 - 1 Mile Lower	Site ID: Groundwater Flow: Shallow Water Dep Deep Water Depth: Average Water Dep Date:	W th: No No th: 20	ot Reported SW ot Reported ot Reported //24/1994		AQUIFLOW	38300

AREA RADON INFORMATION

State Database: CA Radon

Radon Test Results

Zipcode	Num Tests	> 4 pCi/L
92130	32	0

Federal EPA Radon Zone for SAN DIEGO County: 3

```
Note: Zone 1 indoor average level > 4 pCi/L.
: Zone 2 indoor average level >= 2 pCi/L and <= 4 pCi/L.
: Zone 3 indoor average level < 2 pCi/L.
```

Federal Area Radon Information for Zip Code: 92130

Number of sites tested: 1

Area	Average Activity	% <4 pCi/L	% 4-20 pCi/L	% >20 pCi/L
Living Area - 1st Floor	0.600 pCi/L	100%	0%	0%
Living Area - 2nd Floor	Not Reported	Not Reported	Not Reported	Not Reported
Basement	Not Reported	Not Reported	Not Reported	Not Reported

TOPOGRAPHIC INFORMATION

USGS 7.5' Digital Elevation Model (DEM)

Source: United States Geologic Survey

EDR acquired the USGS 7.5' Digital Elevation Model in 2002 and updated it in 2006. The 7.5 minute DEM corresponds to the USGS 1:24,000- and 1:25,000-scale topographic quadrangle maps. The DEM provides elevation data with consistent elevation units and projection.

Current USGS 7.5 Minute Topographic Map Source: U.S. Geological Survey

HYDROLOGIC INFORMATION

Flood Zone Data: This data was obtained from the Federal Emergency Management Agency (FEMA). It depicts 100-year and 500-year flood zones as defined by FEMA. It includes the National Flood Hazard Layer (NFHL) which incorporates Flood Insurance Rate Map (FIRM) data and Q3 data from FEMA in areas not covered by NFHL.

Source: FEMA Telephone: 877-336-2627 Date of Government Version: 2003, 2015

NWI: National Wetlands Inventory. This data, available in select counties across the country, was obtained by EDR in 2002, 2005 and 2010 from the U.S. Fish and Wildlife Service.

State Wetlands Data: Wetland Inventory

Source: Department of Fish and Wildlife Telephone: 916-445-0411

HYDROGEOLOGIC INFORMATION

AQUIFLOW^R Information System

Source: EDR proprietary database of groundwater flow information

EDR has developed the AQUIFLOW Information System (AIS) to provide data on the general direction of groundwater flow at specific points. EDR has reviewed reports submitted to regulatory authorities at select sites and has extracted the date of the report, hydrogeologically determined groundwater flow direction and depth to water table information.

GEOLOGIC INFORMATION

Geologic Age and Rock Stratigraphic Unit

Source: P.G. Schruben, R.E. Arndt and W.J. Bawiec, Geology of the Conterminous U.S. at 1:2,500,000 Scale - A digital representation of the 1974 P.B. King and H.M. Beikman Map, USGS Digital Data Series DDS - 11 (1994).

STATSGO: State Soil Geographic Database

Source: Department of Agriculture, Natural Resources Conservation Service (NRCS) The U.S. Department of Agriculture's (USDA) Natural Resources Conservation Service (NRCS) leads the national Conservation Soil Survey (NCSS) and is responsible for collecting, storing, maintaining and distributing soil survey information for privately owned lands in the United States. A soil map in a soil survey is a representation of soil patterns in a landscape. Soil maps for STATSGO are compiled by generalizing more detailed (SSURGO) soil survey maps.

SSURGO: Soil Survey Geographic Database

Source: Department of Agriculture, Natural Resources Conservation Service (NRCS) Telephone: 800-672-5559

SSURGO is the most detailed level of mapping done by the Natural Resources Conservation Service, mapping scales generally range from 1:12,000 to 1:63,360. Field mapping methods using national standards are used to construct the soil maps in the Soil Survey Geographic (SSURGO) database. SSURGO digitizing duplicates the original soil survey maps. This level of mapping is designed for use by landowners, townships and county natural resource planning and management.

LOCAL / REGIONAL WATER AGENCY RECORDS

FEDERAL WATER WELLS

PWS: Public Water Systems

Source: EPA/Office of Drinking Water

Telephone: 202-564-3750

Public Water System data from the Federal Reporting Data System. A PWS is any water system which provides water to at least 25 people for at least 60 days annually. PWSs provide water from wells, rivers and other sources.

PWS ENF: Public Water Systems Violation and Enforcement Data

Source: EPA/Office of Drinking Water

Telephone: 202-564-3750

Violation and Enforcement data for Public Water Systems from the Safe Drinking Water Information System (SDWIS) after August 1995. Prior to August 1995, the data came from the Federal Reporting Data System (FRDS).

USGS Water Wells: USGS National Water Inventory System (NWIS)

This database contains descriptive information on sites where the USGS collects or has collected data on surface water and/or groundwater. The groundwater data includes information on wells, springs, and other sources of groundwater.

OTHER STATE DATABASE INFORMATION

Groundwater Ambient Monitoring & Assessment Program

State Water Resources Control Board

Telephone: 916-341-5577

The GAMA Program is Californias comprehensive groundwater quality monitoring program. GAMA collects data by testing the untreated, raw water in different types of wells for naturally-occurring and man-made chemicals. The GAMA data includes Domestic, Monitoring and Municipal well types from the following sources, Department of Water Resources, Department of Heath Services, EDF, Agricultural Lands, Lawrence Livermore National Laboratory, Department of Pesticide Regulation, United States Geological Survey, Groundwater Ambient Monitoring and Assessment Program and Local Groundwater Projects.

Water Well Database Source: Department of Water Resources Telephone: 916-651-9648

California Drinking Water Quality Database

Source: Department of Public Health

Telephone: 916-324-2319

The database includes all drinking water compliance and special studies monitoring for the state of California since 1984. It consists of over 3,200,000 individual analyses along with well and water system information.

California Oil and Gas Well Locations

Source: Dept of Conservation, Geologic Energy Management Division Telephone: 916-323-1779 Oil and Gas well locations in the state.

California Earthquake Fault Lines

Source: California Division of Mines and Geology

The fault lines displayed on EDR's Topographic map are digitized quaternary fault lines prepared in 1975 by the United State Geological Survey. Additional information (also from 1975) regarding activity at specific fault lines comes from California's Preliminary Fault Activity Map prepared by the California Division of Mines and Geology.

RADON

State Database: CA Radon Source: Department of Public Health Telephone: 916-210-8558 Radon Database for California

PHYSICAL SETTING SOURCE RECORDS SEARCHED

Area Radon Information Source: USGS Telephone: 703-356-4020 The National Radon Database has been developed by the U.S. Environmental Protection Agency (USEPA) and is a compilation of the EPA/State Residential Radon Survey and the National Residential Radon Survey. The study covers the years 1986 - 1992. Where necessary data has been supplemented by information collected at private sources such as universities and research institutions.

EPA Radon Zones Source: EPA Telephone: 703-356-4020 Sections 307 & 309 of IRAA directed EPA to list and identify areas of U.S. with the potential for elevated indoor radon levels.

OTHER

Airport Landing Facilities: Private and public use landing facilities Source: Federal Aviation Administration, 800-457-6656

Epicenters: World earthquake epicenters, Richter 5 or greater Source: Department of Commerce, National Oceanic and Atmospheric Administration

California Earthquake Fault Lines: The fault lines displayed on EDR's Topographic map are digitized quaternary fault lines, prepared in 1975 by the United State Geological Survey. Additional information (also from 1975) regarding activity at specific fault lines comes from California's Preliminary Fault Activity Map prepared by the California Division of Mines and Geology.

STREET AND ADDRESS INFORMATION

© 2015 TomTom North America, Inc. All rights reserved. This material is proprietary and the subject of copyright protection and other intellectual property rights owned by or licensed to Tele Atlas North America, Inc. The use of this material is subject to the terms of a license agreement. You will be held liable for any unauthorized copying or disclosure of this material.

Appendix C

Site Representative Interview

The ASTM Standard (E 1527-13, Section 10) for Phase I Environmental Site Assessments requires interviews with past and present owners and occupants of the property in order to obtain information on the history and uses of the property. Please answer the questions below to the best of your knowledge. Please provide additional information for all YES answers.

1. Current Property Uses and Buildings:

How long have you owned or occupied the property?

Describe the current uses of the property.

How long has the property been used for these purposes?

Describe any buildings on the property and indicate the years they were constructed.

2. Past Uses: Describe the past use(s) of the property and indicate the time period for each use, if known.

3. Previous Owners/Operators: Please identify previous owners and operators and provide their contact information (if available).

4. Industrial Uses: Please indicate whether the property or adjoining properties have been used for the following industrial uses. **Adjoining properties** include properties that are across the street from yours.

Industrial Use	Yes (Property)	Yes (Adjoining Property)	No
Gasoline Station			
Printing Facility			
Metal Plating Manufacturing			
Landfill			
Auto Repair/Service Facility			
Dry Cleaners			
Junkyard/Auto Dismantling			
Waste Treatment			
Other Industrial Use (please describe below):			

5. Dump/Burn Areas: Have any hazardous substances, petroleum products, unidentified waste materials, tires, automotive or industrial batteries, or other waste materials been dumped above ground, buried, or burned on the property?

Yes No Unknown

If yes, please describe:

6. Hazardous Substances Storage: Have any of the following items been stored on the property in containers *greater than* 5 *gallons*? If yes, please describe.

Substance	Yes	No	Substance and Container Size (e.g., waste oil in 55-gallon drum)
Paint			
Chemicals			
Solvents			
Pesticides			
Fuel			
Oil			
Other (please identify):			

7. Hazardous Substances Spills: Have there been spills of the substances in Question 6?

Yes No Unknown

If yes, please describe:

8. **Pipelines:** Have hazardous substances or petroleum products been transferred across the property in pipelines, either above or below ground?

Yes No Unknown

If yes, please provide the type of hazardous substance:

Have any spills occurred?

9. Fill Dirt: Has fill dirt been brought onto the property from an off-site source?

🗌 Yes 🗌 No 🗌 Unknown

If yes, what was the source of fill dirt?

If yes, was/is there evidence that the fill dirt in may be contaminated?

Yes [No	Unknown
-------	----	---------

If yes, please provide soil sampling data, if available, or describe other evidence:

10. Pits, Ponds, and Lagoons: Are there currently any pits, ponds, or lagoons on the property?

🗌 Yes 🗌 No 🗌 Unknown

If yes, please describe:

Have any pits, ponds, or lagoons previously existed on the property?

🗌 Yes 🗌 No 🗌 Unknown

If yes, please describe:

11. Stained Soil: Are there currently any areas on the property with stained soil?

Yes No Unknown

If yes, please describe where, the size of stain, if there were odors, etc.:

Has stained soil previously existed on the property?

🗌 Yes 🗌 No 🗌 Unknown

If yes, please describe where, size of stain, if there were odors, etc.:

- **12. Storage Tanks:** Do underground or aboveground storage tanks exist or have they existed previously on the property?
 - 🗌 Yes 🗌 No 🗌 Unknown

If yes, please provide details below. If tanks previously existed on the property, please describe how they were closed (e.g., removed, abandoned in place).

Tank Size	Year Installed	Contents	Closure Method (if applicable)	Year Closed (if applicable)

- **13. Fill Pipes/Vent Pipes/Access Ways:** Do fill pipes, vent pipes, or access ways indicating the presence of underground storage tanks currently exist on the property?
 - Yes No Unknown

Have fill pipes or vent pipes, which may indicate the presence of an underground storage tank, been removed from the property?

🗌 Yes 🗌 No 🗌 Unknown

- **14. Floor Drains:** Are floor drains stained with anything other than water or do they emit foul odors on the property?
 - 🗌 Yes 🗌 No 🗌 Unknown
- **15. Private Well/Non-Public Water Source:** Is the property served by a private well or other non-public water source?

water source?

Yes No Unknown

If yes, please describe source

Are contaminants known to exist in any private well or non-public water system serving the property?

Yes No Unknown

If yes, please describe

16. Wastewater: Does the property discharge wastewater, other than domestic wastewater or stormwater, into the sewer?

🗌 Yes 🗌 No 🗌 Unknown

If yes, please describe

Does a neighboring property discharge wastewater, other than stormwater, onto the property?

If yes, please describe

Other than permission for domestic hookup, has any type of permit(s) for wastewater discharge been issued to the property?

Yes No Unknown

If yes, please describe

17. Septic Tank: Does a septic tank exist, or has one existed previously at the property?

☐ Yes (currently exists) ☐ Yes (previously existed, was removed) ☐ No ☐ Unknown

18. Cesspools/Cisterns: Do cesspools or cisterns currently exist on the property?

Yes	(cesspool)	Yes	(cistern)	🗌 No	🗌 Unknown
-----	------------	-----	-----------	------	-----------

Have cesspools or cisterns previously existed on the property?

19. Transformer/Capacitor: Is there a transformer or capacitor on the property?

If yes, is it known to contain PCBs?

	Yes	🗌 No	bП	Unknown
--	-----	------	----	---------

20. Hydraulic Equipment: Is there any hydraulic equipment such as automobile lifts or elevators on

the property?

Yes No Unknown

If yes, please describe type and number of equipment:

If yes, is the hydraulic oil known to contain PCBs?

🗌 Yes 🗌 No 🗌 Unknown

21. Surveys: Has an asbestos and/or lead based paint survey been conducted at the property?

🗌 Yes 🗌 No 🗌 Unknown

If yes, when was the survey(s) conducted? Please provide copies of the reports if available.

22. Pesticides: Have pesticides, herbicides, or insecticides been applied on the property?

🗌 Yes 🗌 No 🗌 Unknown

If yes, describe type and when they were used:

23. Environmental Cleanups: Are you aware of any environmental cleanups/remediation that have occurred on the property?

Yes No Unknown

24. Notice of Violation: Have notices from any governmental entity regarding any possible violation of environmental laws or possible liability relating to hazardous substances or petroleum products associated with activities conducted on the property been issued?

Yes No Unknown

25. Documents: Has the property been included in any of the following documents? (Please provide any of the available documents.)

Document	Yes	No	Unknown
Phase I or II Environmental Assessment Reports			
Environmental Compliance Audits			
Environmental Permits			
Underground or Aboveground Tank Registrations			
Underground Injection System Registrations			
Health & Safety Plan / Safety Data Sheets			
Community Right-to-Know Plan			
Spill Prevention, Control, and Countermeasure Plan			
Hazardous Materials Business Plan			
Sampling, Remediation, or Risk Assessment Reports			
Hazardous Waste Generator Manifests			
Geotechnical Reports			

PROPERTY BACKGROUND INFORMATION QUESTIONNAIRE FOR PROPERTY OWNER/OCCUPANT/REPRESENTATIVE

26. Environmental Assessments: Are there any other environmental assessments that identified hazardous substances or petroleum products on the property?

Yes No Unknown

If yes, please describe:

27. Litigation/Administrative Proceedings: Is there any pending, threatened, or past litigation or administrative proceedings relevant to hazardous substances or petroleum products associated with the property?

Yes No Unknown

If yes, please describe:

28. Additional Knowledge: Are you aware of any other information (not provided above) about the property related to a releases or potential release of hazardous substances or petroleum products?
 Yes No Unknown

If yes, please describe:

Signature HARRY KRIKORIAN

JANUARY 6,2021

Owner Occupant 🗹 Owner Representative

AD. 13925 EL CAMINO REAL-DELMAR, CA.

Name (Printed)

Property Address:

DUDEK

Page 10 of 10

2020

Appendix D

Regulatory Agency Records

Xiomara Rosenblatt

From:	DEH, Public Records <publicrecords.deh@sdcounty.ca.gov></publicrecords.deh@sdcounty.ca.gov>	
Sent:	Friday, December 11, 2020 9:54 AM	
То:	Xiomara Rosenblatt	
Subject:	Records Request - APN 304-650-37-00	
Attachments:	DEH2008-LMWP-105772-DEH-LWQD-Monitoring Well Inspections.pdf; DEH2008-	
	LMWP-105772-DEH-LWQD-Monitoring Well Permit Application.pdf; DEH2008-	
	LMWP-105772-DEH-LWQD-Monitoring Well Technical Reports.pdf	

Good Morning,

Records found for the provided APN have been attached.

No records were found for the provided address.

New Search Function: Scanned files for closed Site Assessment and Mitigation Program cases and Monitoring Well Program permits can be downloaded directly through the new DEH Document Library at:

http://www.sandiegocounty.gov/content/sdc/deh/doclibrary/

You can search by Record ID, APN, address, document category, or keyword.

Thank you,

Edwin C. Audrus Edwin C. Andrus Office Support Specialist DEH – ADMIN

Help us make sure our customers have a positive experience. Please take 60 seconds to provide us with your feedback.



For local information and daily updates on COVID-19, please visit <u>www.coronavirus-sd.com</u>. To receive updates via text, send COSD COVID19 to 468-311.



From: Xiomara Rosenblatt <xrosenblatt@dudek.com>
Sent: Friday, December 11, 2020 9:22 AM
To: DEH, Public Records <PublicRecords.DEH@sdcounty.ca.gov>
Subject: DEH Records Request

Dear Records Coordinator,

I am assisting with a Phase I ESA and would like to request any files on hazardous materials/waste, site remediation, or storage tanks for the address:

13860 El Camino Real, San Diego CA 92130 APN: 304-650-37-00

Attached is the request form. Thanks for the assistance!

Xiomara Rosenblatt (GIT)

Associate Geologist

DUDEK

750 2nd Street Encinitas, CA 92024 T: 760.479.4837 C: 619.208.9369

Dudek.com - Facebook - Twitter

Xiomara Rosenblatt

From:	Bilog, Gemma <gemma.bilog@sdcounty.ca.gov></gemma.bilog@sdcounty.ca.gov>	
Sent:	Wednesday, December 16, 2020 7:26 AM	
То:	Xiomara Rosenblatt	
Subject:	Request for Public Records #20-RP131	
Attachments:	20-RP131 Xiomara Rosenblatt Request.pdf	

Dear Xiomara,

In response to request for public records #20-RP131 the County of San Diego, Department of Agriculture, Weights and Measures has no records pertaining to 13860 El Camino Real, San Diego CA 92130 APN: 304-650-37-00.

Thank you,

Gemma Bilog

Gemma Bilog | County of San Diego | Department of Agriculture, Weights and Measures | Senior Office Assistant 9325 Hazard Way, Suite 100 | San Diego 92123-1217 | Comparison and Compari

Help us make sure our customers have a positive experience. Please take 60 seconds to provide us with <u>your</u> <u>feedback</u>.

From: Xiomara Rosenblatt <<u>xrosenblatt@dudek.com</u>>
Sent: Friday, December 11, 2020 9:15 AM
To: AWM Web Email <<u>WEB6.AWM@sdcounty.ca.gov</u>>
Subject: Records Request Department of Agriculture weights and measures

Dear Records Coordinator,

I am assisting with a Phase I ESA and would like to request any files on hazardous materials/waste, site remediation, or storage tanks for the address:

13860 El Camino Real, San Diego CA 92130 APN: 304-650-37-00

Attached is the request form. Thanks for the assistance!

Xiomara Rosenblatt (GIT)

Associate Geologist

DUDEK

750 2nd Street Encinitas, CA 92024 T: 760.479.4837 C: 619.208.9369

Dudek.com - Facebook - Twitter

Xiomara Rosenblatt

From:	Lorch, Leah@Waterboards <leah.lorch@waterboards.ca.gov></leah.lorch@waterboards.ca.gov>
Sent:	Thursday, December 17, 2020 4:13 PM
То:	Xiomara Rosenblatt
Subject:	RE: Records Request

Good Afternoon Xiomara,

No records were found for the address requested.

Leah Lorch Office Technician (T) Public Records Coordinator San Diego Regional Water Quality Control Board 2375 Northside Drive, Suite 100 San Diego, CA 92108 (619) 516-1993

The San Diego Water Board Agency staff are teleworking due to a directive from the CalEPA Agency Secretary on COVID-19. However, we are available via email and voicemail.



From: Xiomara Rosenblatt <xrosenblatt@dudek.com>
Sent: Friday, December 11, 2020 9:27 AM
To: RB9_Records, WB@Waterboards <rb9_records@waterboards.ca.gov>
Subject: Records Request

EXTERNAL:

Dear Records Coordinator,

I am assisting with a Phase I ESA and would like to request any files on hazardous materials/waste, site remediation, or storage tanks for the address:

13860 El Camino Real, San Diego CA 92130 APN: 304-650-37-00

Thanks for the assistance!

Xiomara Rosenblatt (GIT) Associate Geologist

DUDEK 750 2nd Street Encinitas, CA 92024 T: 760.479.4837 C: 619.208.9369

Dudek.com - Facebook - Twitter

Jared Blumenfeld Secretary for Environmental Protection Meredith Williams, Ph.D., Director 2375 Northside Drive, #100 San Diego, California 92108

Department of Toxic Substances Control

December 11, 2020

Xiomara Rosenblatt Dudek xrosenblatt@dudek.com

Public Records Request Number: PR6-121120-01 Location(s): 13860 El Camino Real, San Diego, California 92130 and APN: 304-650-37-00

Dear Requestor:

On December 11, 2020 the Department of Toxic Substances Control (DTSC) received your email of December 11, 2020 requesting records under the Public Records Act. After a thorough review of our files, no site records were found pertaining to the address 13860 El Camino Real, San Diego, California 92130.

In order to perform a search of our records, we need a street address. We are not able to search for records using an APN as our databases do not contain that information. However, we will search the county database that issued the APN to determine the street address which will allow us to search our records.

Please provide the county name for the APNs listed in your request. Since counties use different formats, usable results will depend on the accuracy and format of the APN provided.

A large number of our records are available on EnviroStor, an online database that provides non-confidential, public access to DTSCs data management system. It tracks our cleanup, permitting, enforcement, and investigation efforts at hazardous waste facilities and sites with known or suspected contamination issues. EnviroStor is available 24/7, 365 days a year. The data reflects the latest updates as they are entered in the system. Access it from your computer or smartphone, the local library – anywhere Internet access is available. Just go to <u>www.envirostor.dtsc.ca.gov</u>. You'll find a step-by-step tour of EnviroStor under the "How to Use EnviroStor" menu on the website.





Gavin Newsom

Governor



If you have any questions or would like further information regarding your request, please contact me at (619) 516-1982 or via email at sandiegofileroom@dtsc.ca.gov.

Sincerely,

Meatry Carla

Beatriz Davila Regional Records Coordinator


Appendix E Site Photographs




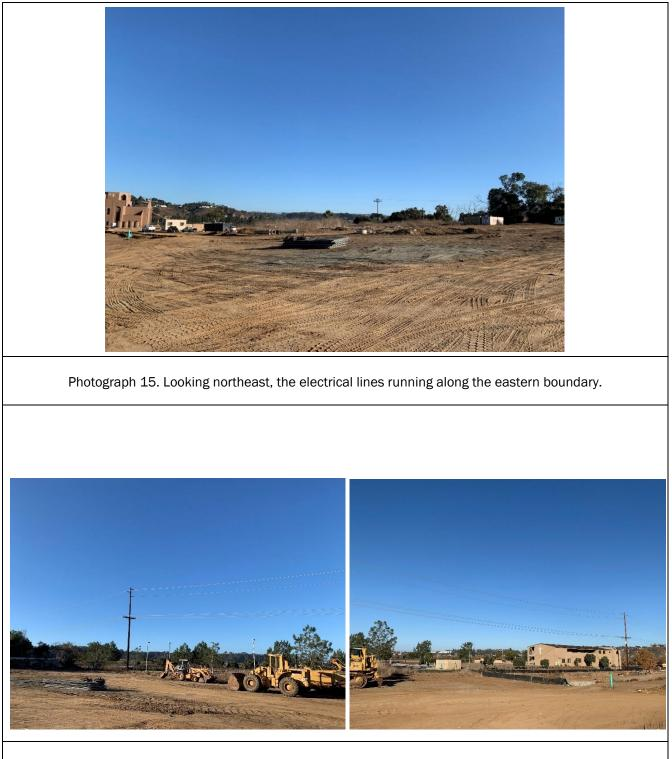




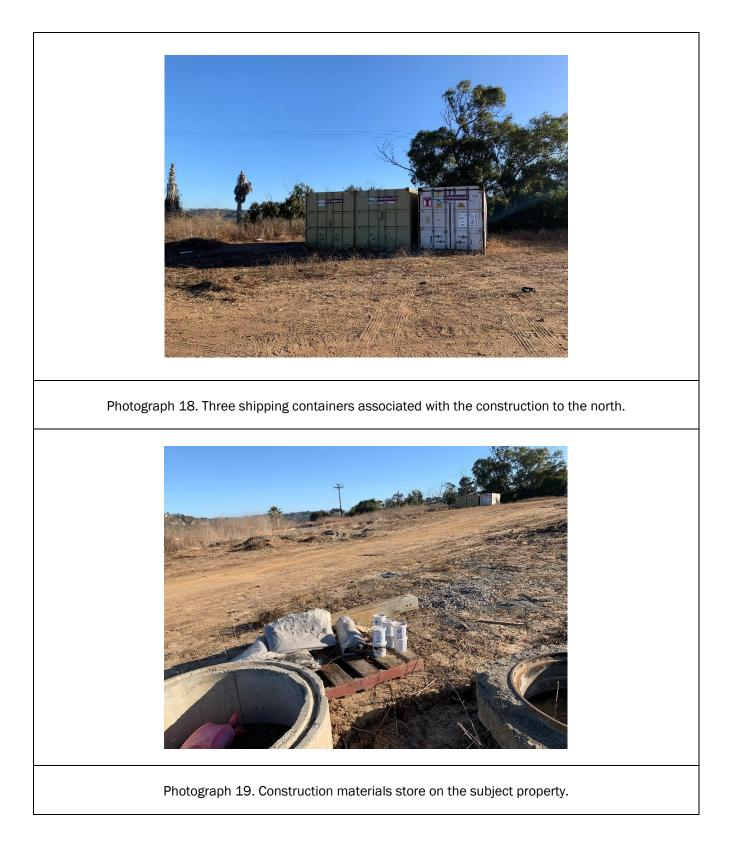




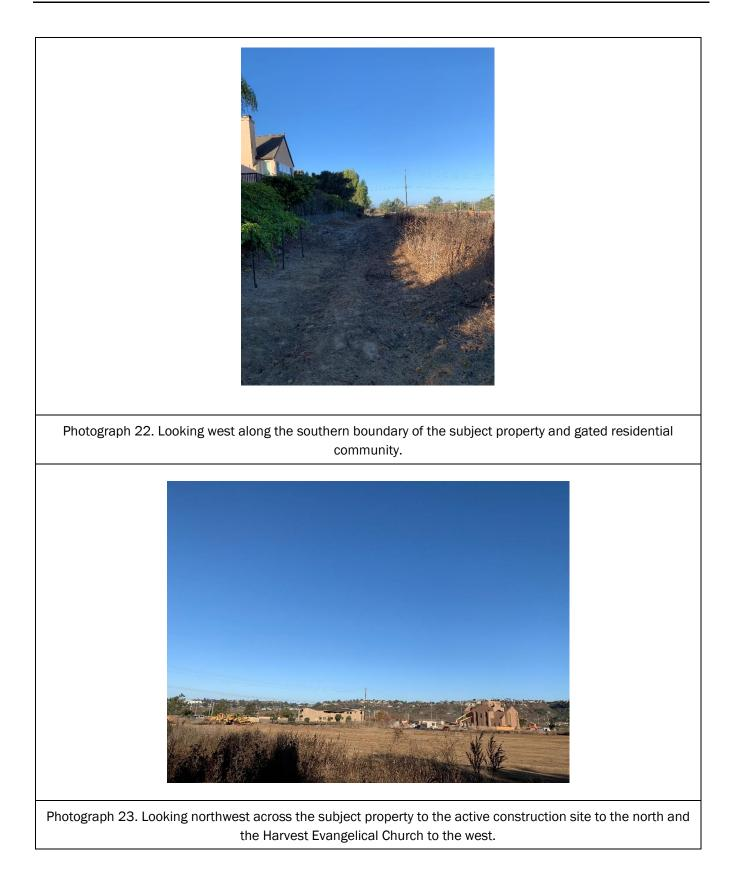


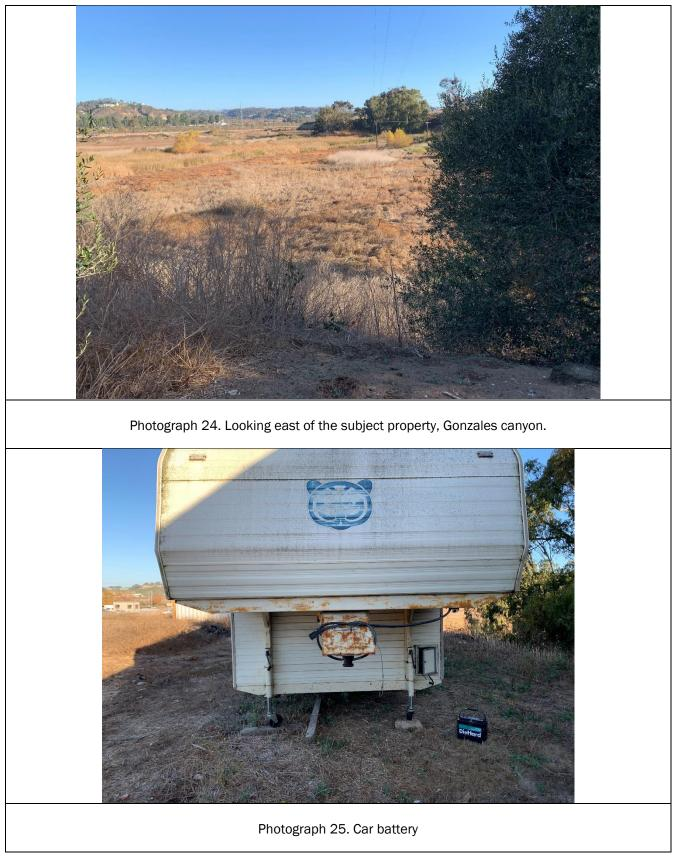


Photograph 16 and 17. Looking west, electrical lines running along the western boundary.









INTENTIONALLY LEFT BLANK

Appendix F

Historical Aerial Photographs

El Camino Senior Housing

13860 El Camino Real San Diego, CA 92130

Inquiry Number: 6298052.8 December 14, 2020

The EDR Aerial Photo Decade Package



6 Armstrong Road, 4th floor Shelton, CT 06484 Toll Free: 800.352.0050 www.edrnet.com

EDR Aerial Photo Decade Package

Site Name:

El Camino Senior Housing 13860 El Camino Real San Diego, CA 92130 EDR Inquiry # 6298052.8

Client Name:

Dudek & Associates 605 Third Street Encinitas, CA 92024 Contact: Xiomara Rosenblatt



Environmental Data Resources, Inc. (EDR) Aerial Photo Decade Package is a screening tool designed to assist environmental professionals in evaluating potential liability on a target property resulting from past activities. EDR's professional researchers provide digitally reproduced historical aerial photographs, and when available, provide one photo per decade.

Search Results:			
<u>Year</u>	Scale	Details	Source
2016	1"=500'	Flight Year: 2016	USDA/NAIP
2012	1"=500'	Flight Year: 2012	USDA/NAIP
2009	1"=500'	Flight Year: 2009	USDA/NAIP
2005	1"=500'	Flight Year: 2005	USDA/NAIP
2002	1"=500'	Acquisition Date: January 01, 2002	USGS/DOQQ
1996	1"=500'	Acquisition Date: January 01, 1996	USGS/DOQQ
1994	1"=500'	Acquisition Date: January 01, 1994	USGS/DOQQ
1990	1"=500'	Flight Date: September 06, 1990	USDA
1989	1"=500'	Flight Date: August 15, 1989	USDA
1985	1"=500'	Flight Date: September 13, 1985	USDA
1979	1"=500'	Flight Date: January 27, 1979	EDR Proprietary Landiscor
1970	1"=500'	Flight Date: March 06, 1970	EDR Proprietary Landiscor
1966	1"=500'	Flight Date: November 02, 1966	USGS
1964	1"=500'	Flight Date: April 08, 1964	USDA
1953	1"=500'	Flight Date: April 14, 1953	USDA
1949	1"=500'	Flight Date: February 16, 1949	USDA
1939	1"=500'	Flight Date: April 16, 1939	USDA
1928	1"=500'	Flight Date: November 01, 1928	EDR Proprietary Landiscor

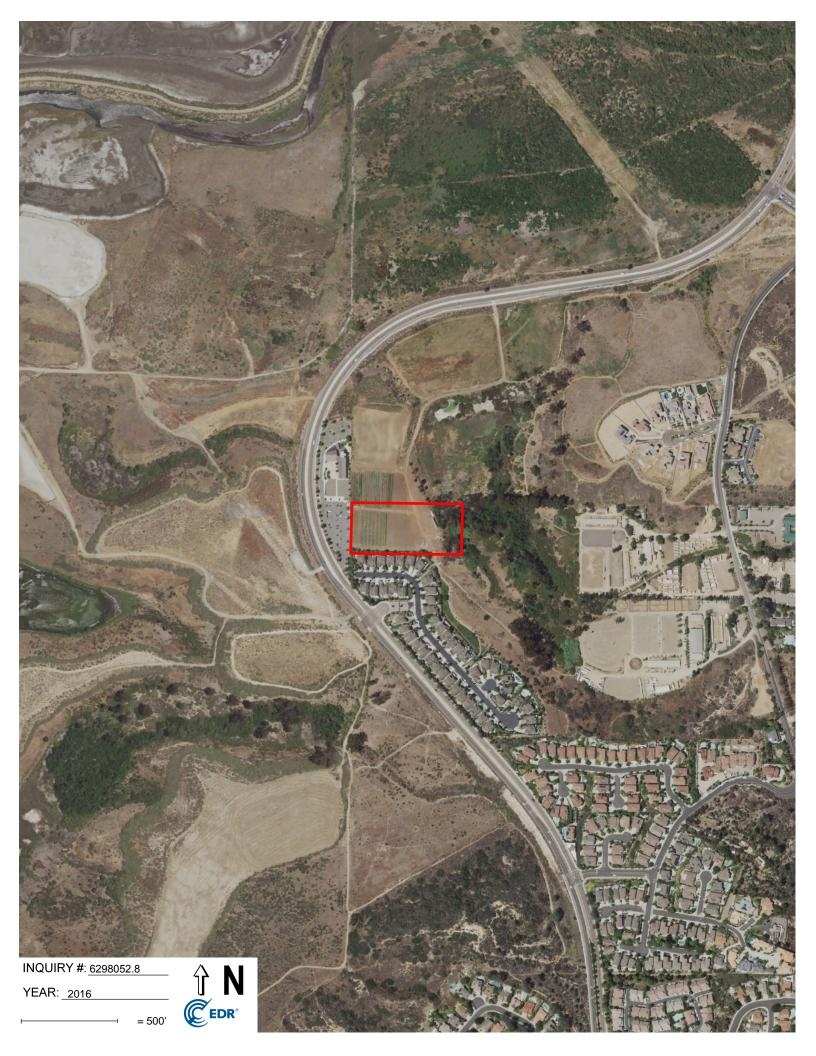
When delivered electronically by EDR, the aerial photo images included with this report are for ONE TIME USE ONLY. Further reproduction of these aerial photo images is prohibited without permission from EDR. For more information contact your EDR Account Executive.

Disclaimer - Copyright and Trademark Notice


This Report contains certain information obtained from a variety of public and other sources reasonably available to Environmental Data Resources, Inc. It cannot be concluded from this Report that coverage information for the target and surrounding properties does not exist from other sources. NO WARRANTY EXPRESSED OR IMPLIED, IS MADE WHATSOEVER IN CONNECTION WITH THIS REPORT. ENVIRONMENTAL DATA RESOURCES, INC. SPECIFICALLY DISCLAIMS THE MAKING OF ANY SUCH WARRANTIES, INCLUDING WITHOUT LIMITATION, MERCHANTABILITY OR FITNESS FOR A PARTICULAR USE OR PURPOSE. ALL RISK IS ASSUMED BY THE USER. IN NO EVENT SHALL ENVIRONMENTAL DATA RESOURCES, INC. BE LIABLE TO ANYONE, WHETHER ARISING OUT OF ERRORS OR OMISSIONS, NEGLIGENCE, ACCIDENT OR ANY OTHER CAUSE, FOR ANY LOSS OF DAMAGE, INCLUDING, WITHOUT LIMITATION, SPECIAL, INCIDENTAL, CONSEQUENTIAL, OR EXEMPLARY DAMAGES. ANY LIABILITY ON THE PART OF ENVIRONMENTAL DATA RESOURCES, INC. IS STRICTLY LIMITED TO A REFUND OF THE AMOUNT PAID FOR THIS REPORT. Purchaser accepts this Report "AS IS". Any analyses, estimates, ratings, environmental risk levels or risk codes provided in this Report are provided for illustrative purposes only, and are not intended to provide, nor should they be interpreted as providing any facts regarding, or prediction or forecast of, any environmental risk for any property. Only a Phase I Environmental Site Assessment performed by an environmental professional can provide information regarding the environmental risk for any property. Additionally, the information provided in this Report is not to be construed as legal advice.


Copyright 2020 by Environmental Data Resources, Inc. All rights reserved. Reproduction in any media or format, in whole or in part, of any report or map of Environmental Data Resources, Inc., or its affiliates, is prohibited without prior written permission.


EDR and its logos (including Sanborn and Sanborn Map) are trademarks of Environmental Data Resources, Inc. or its affiliates. All other trademarks used herein are the property of their respective owners.















>


























Appendix G

Historical Topographic Map Report

El Camino Senior Housing 13860 El Camino Real San Diego, CA 92130

Inquiry Number: 6298052.4 December 10, 2020

EDR Historical Topo Map Report with QuadMatch™



6 Armstrong Road, 4th floor Shelton, CT 06484 Toll Free: 800.352.0050 www.edrnet.com

EDR Historical Topo Map Report

Site Name:

El Camino Senior Housing 13860 El Camino Real San Diego, CA 92130 EDR Inquiry # 6298052.4

Client Name:

Dudek & Associates 605 Third Street Encinitas, CA 92024 Contact: Xiomara Rosenblatt



12/10/20

EDR Topographic Map Library has been searched by EDR and maps covering the target property location as provided by Dudek & Associates were identified for the years listed below. EDR's Historical Topo Map Report is designed to assist professionals in evaluating potential liability on a target property resulting from past activities. EDRs Historical Topo Map Report includes a search of a collection of public and private color historical topographic maps, dating back to the late 1800s.

Search Results:		Coordinates:			
P.O.#	12916	Latitude:	32.970532 32° 58' 14" North		
Project:	El Camino Senior Housing	Longitude:	-117.237739 -117° 14' 16" West		
-	C C	UTM Zone:	Zone 11 North		
		UTM X Meters:	477784.01		
		UTM Y Meters:	3648045.21		
		Elevation:	50.25' above sea level		
Maps Provide	ed:				
2012					
1994					
1975					
1967					
1953					
1943					
1930					
1903					

Disclaimer - Copyright and Trademark Notice

This Report contains certain information obtained from a variety of public and other sources reasonably available to Environmental Data Resources, Inc. It cannot be concluded from this Report that coverage information for the target and surrounding properties does not exist from other sources. NO WARRANTY EXPRESSED OR IMPLIED, IS MADE WHATSOEVER IN CONNECTION WITH THIS REPORT. ENVIRONMENTAL DATA RESOURCES, INC. SPECIFICALLY DISCLAIMS THE MAKING OF ANY SUCH WARRANTIES, INCLUDING WITHOUT LIMITATION, MERCHANTABILITY OR FITNESS FOR A PARTICULAR USE OR PURPOSE. ALL RISK IS ASSUMED BY THE USER. IN NO EVENT SHALL ENVIRONMENTAL DATA RESOURCES, INC. BE LIABLE TO ANYONE, WHETHER ARISING OUT OF ERRORS OR OMISSIONS, NEGLIGENCE, ACCIDENT OR ANY OTHER CAUSE, FOR ANY LOSS OF DAMAGE, INCLUDING, WITHOUT LIMITATION, SPECIAL, INCIDENTAL, CONSEQUENTIAL, OR EXEMPLARY DAMAGES. ANY LIABILITY ON THE PART OF ENVIRONMENTAL DATA RESOURCES, INC. IS STRICTLY LIMITED TO A REFUND OF THE AMOUNT PAID FOR THIS REPORT. Purchaser accepts this Report "AS IS". Any analyses, estimates, ratings, environmental risk levels or risk codes provided in this Report are provided for illustrative purposes only, and are not intended to provide, nor should they be interpreted as providing any facts regarding, or prediction or forecast of, any environmental risk for any property. Only a Phase I Environmental Site Assessment performed by an environmental professional can provide information regarding the environmental risk for any property. Additionally, the information provide in this Report is not to be construed as legal advice.

Copyright 2020 by Environmental Data Resources, Inc. All rights reserved. Reproduction in any media or format, in whole or in part, of any report or map of Environmental Data Resources, Inc., or its affiliates, is prohibited without prior written permission.

EDR and its logos (including Sanborn and Sanborn Map) are trademarks of Environmental Data Resources, Inc. or its affiliates. All other trademarks used herein are the property of their respective owners.

Topo Sheet Key

This EDR Topo Map Report is based upon the following USGS topographic map sheets.

2012 Source Sheets



Del Mar OE W 2012 7.5-minute, 24000



Del Mar 2012 7.5-minute, 24000

1994 Source Sheets



Del Mar 1994 7.5-minute, 24000 Aerial Photo Revised 1994

1975 Source Sheets



Del Mar 1975 7.5-minute, 24000 Aerial Photo Revised 1966

1967 Source Sheets



Del Mar 1967 7.5-minute, 24000 Aerial Photo Revised 1966

Topo Sheet Key

This EDR Topo Map Report is based upon the following USGS topographic map sheets.

1953 Source Sheets



Del Mar 1953 7.5-minute, 24000 Aerial Photo Revised 1950

1943 Source Sheets



Del Mar 1943 7.5-minute, 31680

1930 Source Sheets



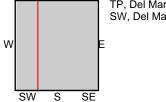
La Jolla 1930 15-minute, 62500

1903 Source Sheets



La Jolla 1903 15-minute, 62500



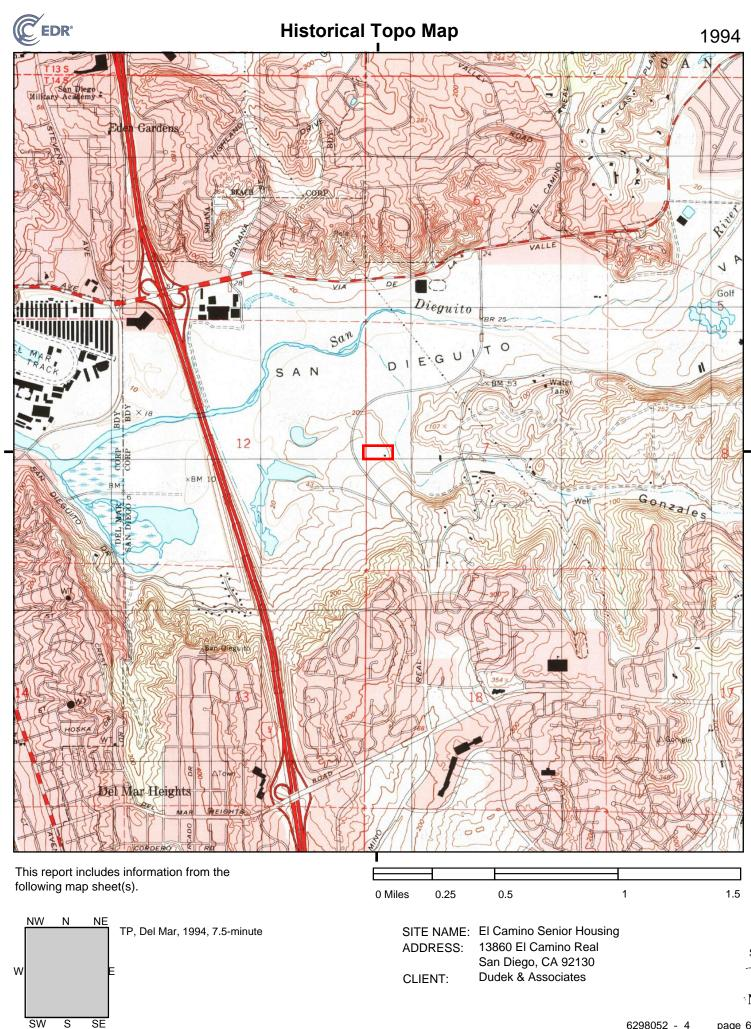


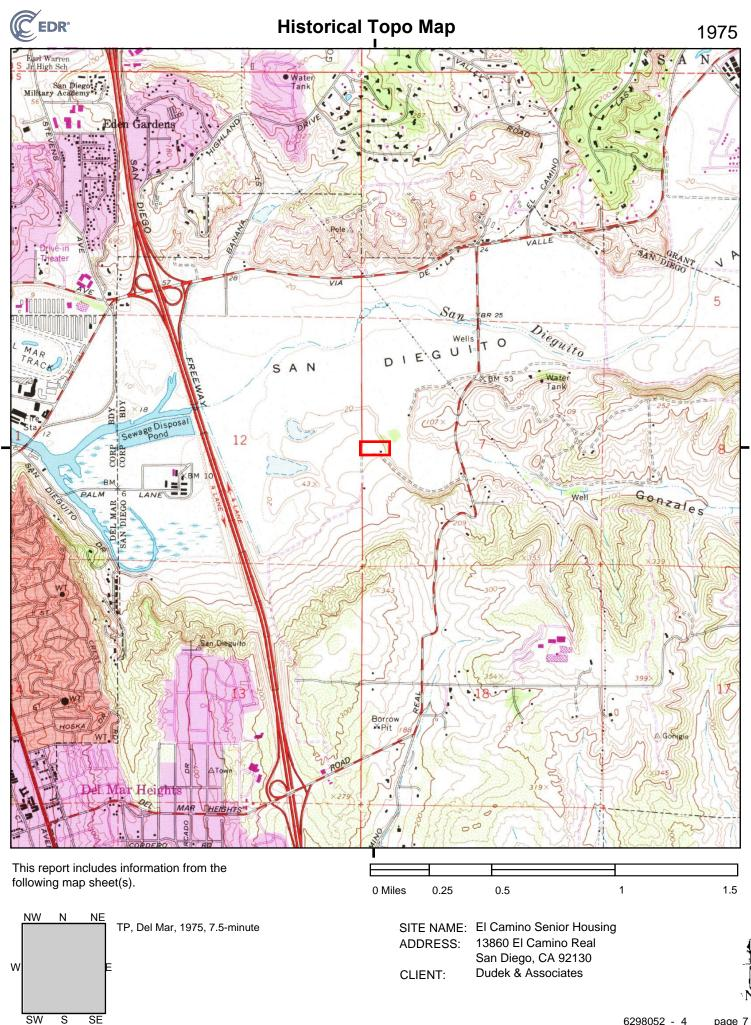


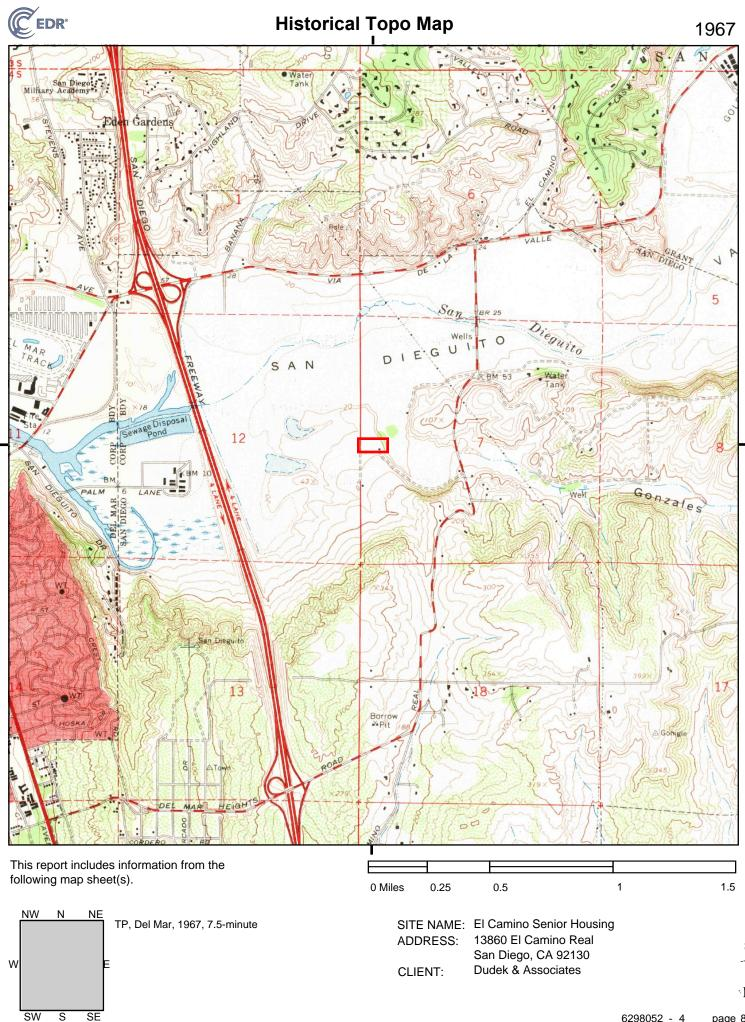
San Diego, CA 92130

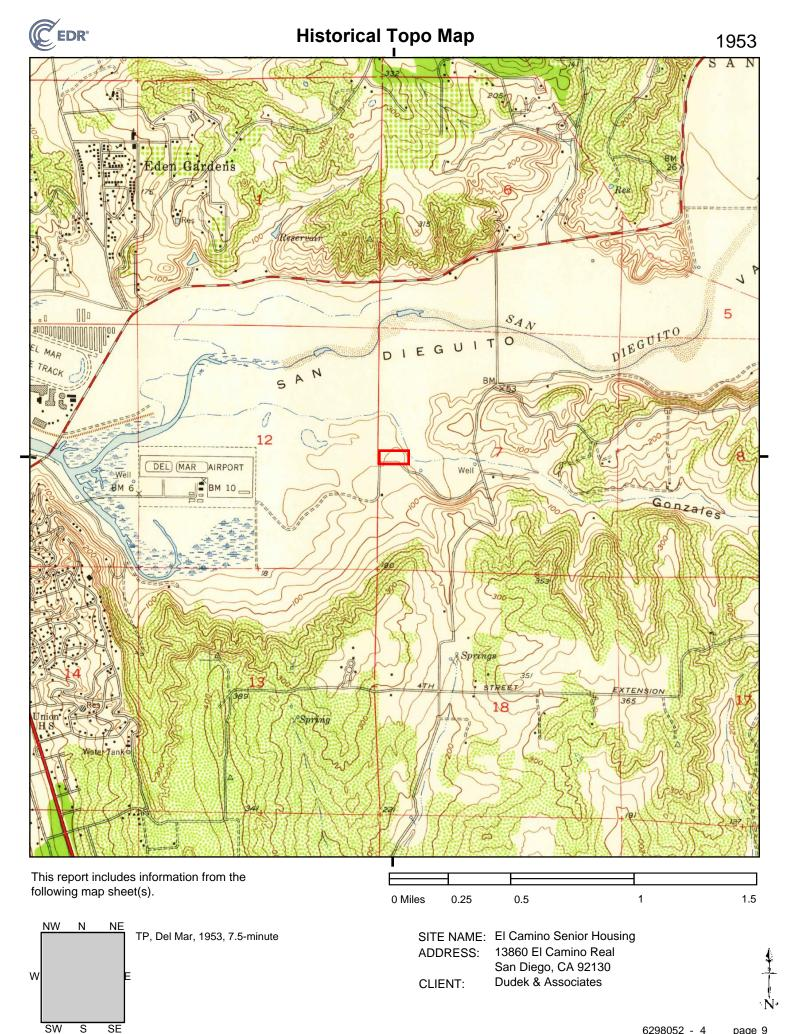
Dudek & Associates

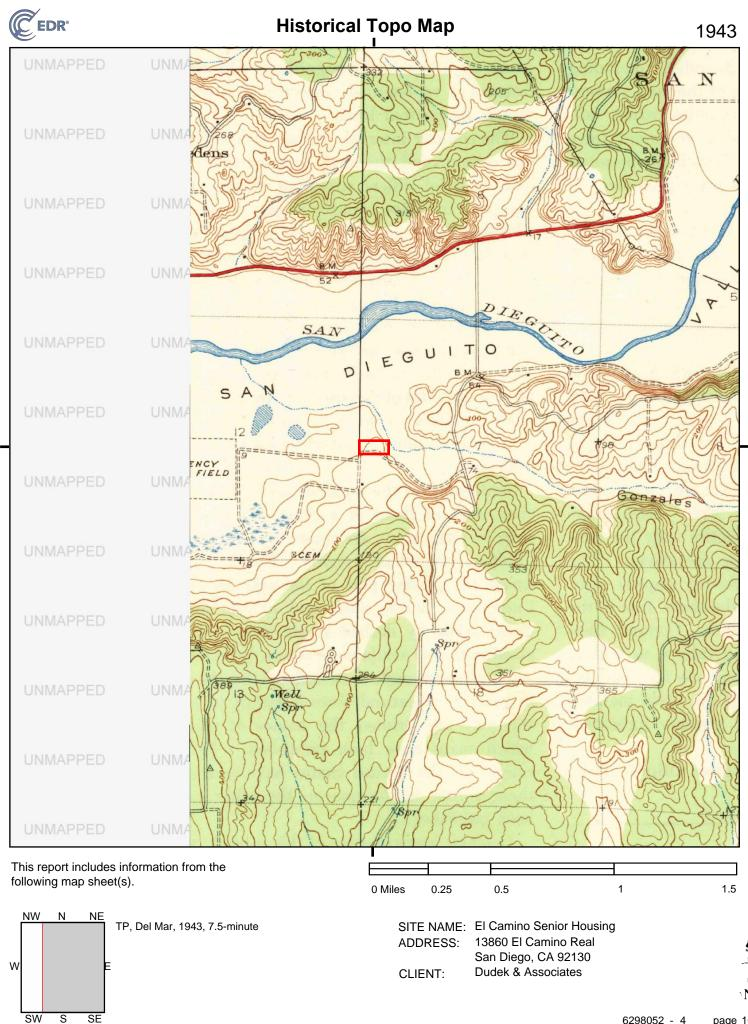
CLIENT:

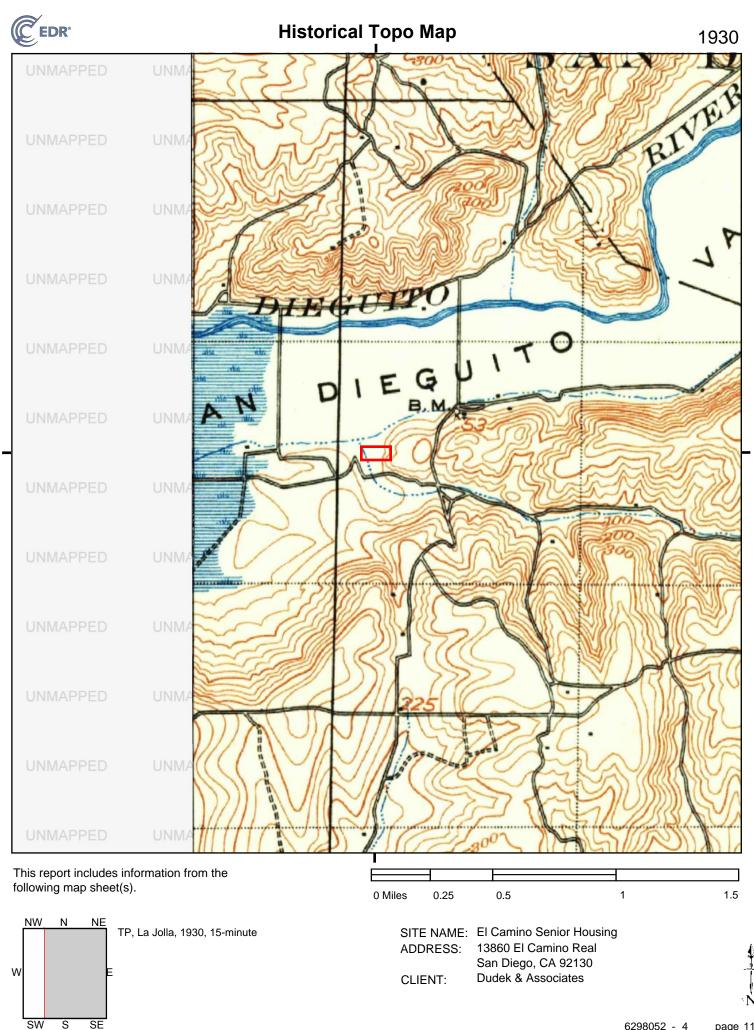


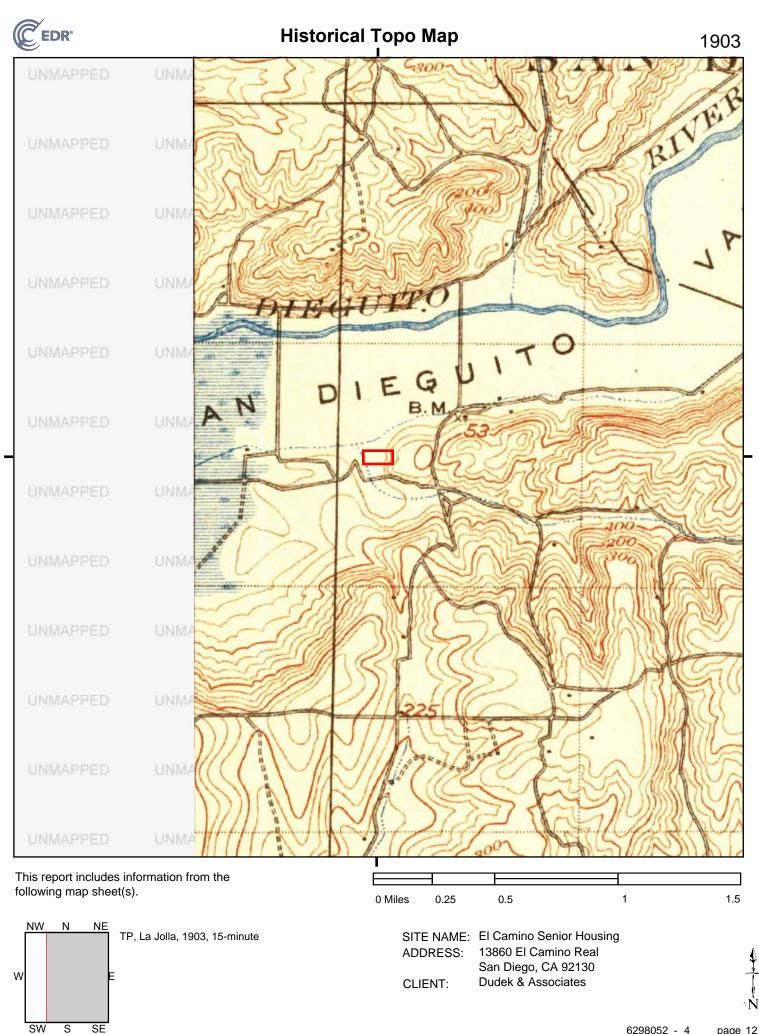












Appendix H

Certified Sanborn Map Report

El Camino Senior Housing 13860 El Camino Real San Diego, CA 92130

Inquiry Number: 6298052.3 December 10, 2020

Certified Sanborn® Map Report



6 Armstrong Road, 4th floor Shelton, CT 06484 Toll Free: 800.352.0050 www.edrnet.com

Certified Sanborn® Map Report

Site Name:

El Camino Senior Housing 13860 El Camino Real San Diego, CA 92130 EDR Inquiry # 6298052.3 Client Name: Dudek & Associates 605 Third Street

Encinitas, CA 92024



12/10/20

The Sanborn Library has been searched by EDR and maps covering the target property location as provided by Dudek & Associates were identified for the years listed below. The Sanborn Library is the largest, most complete collection of fire insurance maps. The collection includes maps from Sanborn, Bromley, Perris & Browne, Hopkins, Barlow, and others. Only Environmental Data Resources Inc. (EDR) is authorized to grant rights for commercial reproduction of maps by the Sanborn Library LLC, the copyright holder for the collection. Results can be authenticated by visiting www.edrnet.com/sanborn.

Contact: Xiomara Rosenblatt

The Sanborn Library is continually enhanced with newly identified map archives. This report accesses all maps in the collection as of the day this report was generated.

Certified Sanborn Results:

Certification # 2E74-4ACF-A967

PO # 12916

Project El Camino Senior Housing

UNMAPPED PROPERTY

This report certifies that the complete holdings of the Sanborn Library, LLC collection have been searched based on client supplied target property information, and fire insurance maps covering the target property were not found.



Sanborn® Library search results Certification #: 2E74-4ACF-A967

The Sanborn Library includes more than 1.2 million fire insurance maps from Sanborn, Bromley, Perris & Browne, Hopkins, Barlow and others which track historical property usage in approximately 12,000 American cities and towns. Collections searched:

	Library of	Congress
--	------------	----------

University Publications of America

EDR Private Collection

The Sanborn Library LLC Since 1866™

Limited Permission To Make Copies

Dudek & Associates (the client) is permitted to make up to FIVE photocopies of this Sanborn Map transmittal and each fire insurance map accompanying this report solely for the limited use of its customer. No one other than the client is authorized to make copies. Upon request made directly to an EDR Account Executive, the client may be permitted to make a limited number of additional photocopies. This permission is conditioned upon compliance by the client, its customer and their agents with EDR's copyright policy; a copy of which is available upon request.

Disclaimer - Copyright and Trademark Notice

This Report contains certain information obtained from a variety of public and other sources reasonably available to Environmental Data Resources, Inc. It cannot be concluded from this Report that coverage information for the target and surrounding properties does not exist from other sources. NO WARRANTY EXPRESSED OR IMPLIED, IS MADE WHATSOEVER IN CONNECTION WITH THIS REPORT. ENVIRONMENTAL DATA RESOURCES, INC. SPECIFICALLY DISCLAIMS THE MAKING OF ANY SUCH WARRANTIES, INCLUDING WITHOUT LIMITATION, MERCHANTABILITY OR FITNESS FOR A PARTICULAR USE OR PURPOSE. ALL RISK IS ASSUMED BY THE USER. IN NO EVENT SHALL ENVIRONMENTAL DATA RESOURCES, INC. BE LIABLE TO ANYONE, WHETHER ARISING OUT OF ERRORS OR OMISSIONS, NEGLIGENCE, ACCIDENT OR ANY OTHER CAUSE, FOR ANY LOSS OF DAMAGE, INCLUDING, WITHOUT LIMITATION, SPECIAL, INCIDENTAL, CONSEQUENTIAL, OR EXEMPLARY DAMAGES. ANY LIABILITY ON THE PART OF ENVIRONMENTAL DATA RESOURCES, INC. IS STRICTLY LIMITED TO A REFUND OF THE AMOUNT PAID FOR THIS REPORT. Purchaser accepts this Report "AS IS". Any analyses, estimates, ratings, environmental risk levels or risk codes provided in this Report are provided for illustrative purposes only, and are not intended to provide, nor should they be interpreted as providing any facts regarding, or prediction or forecast of, any environmental risk for any property. Only a Phase I Environmental Site Assessment performed by an environmental professional can provide information regarding the environmental risk for any property. Additionally, the information provide in this Report is not to be construed as legal advice.

Copyright 2020 by Environmental Data Resources, Inc. All rights reserved. Reproduction in any media or format, in whole or in part, of any report or map of Environmental Data Resources, Inc., or its affiliates, is prohibited without prior written permission.

EDR and its logos (including Sanborn and Sanborn Map) are trademarks of Environmental Data Resources, Inc. or its affiliates. All other trademarks used herein are the property of their respective owners.

Appendix I City Directory

El Camino Senior Housing

13860 El Camino Real San Diego, CA 92130

Inquiry Number: 6298052.5 December 10, 2020

The EDR-City Directory Abstract



6 Armstrong Road Shelton, CT 06484 800.352.0050 www.edrnet.com

TABLE OF CONTENTS

SECTION

Executive Summary

Findings

City Directory Images

Thank you for your business. Please contact EDR at 1-800-352-0050 with any questions or comments.

Disclaimer - Copyright and Trademark Notice

This Report contains certain information obtained from a variety of public and other sources reasonably available to Environmental Data Resources, Inc. It cannot be concluded from this Report that coverage information for the target and surrounding properties does not exist from other sources. NO WARRANTY EXPRESSED OR IMPLIED, IS MADE WHATSOEVER IN CONNECTION WITH THIS REPORT. ENVIRONMENTAL DATA RESOURCES, INC. SPECIFICALLY DISCLAIMS THE MAKING OF ANY SUCH WARRANTIES, INCLUDING WITHOUT LIMITATION, MERCHANTABILITY OR FITNESS FOR A PARTICULAR USE OR PURPOSE. ALL RISK IS ASSUMED BY THE USER. IN NO EVENT SHALL ENVIRONMENTAL DATA RESOURCES, INC. BE LIABLE TO ANYONE, WHETHER ARISING OUT OF ERRORS OR OMISSIONS, NEGLIGENCE, ACCIDENT OR ANY OTHER CAUSE, FOR ANY LOSS OR DAMAGE, INCLUDING. WITHOUT LIMITATION, SPECIAL, INCIDENTAL, CONSEQUENTIAL, OR EXEMPLARY DAMAGES. ANY LIABILITY ON THE PART OF ENVIRONMENTAL DATA RESOURCES, INC. IS STRICTLY LIMITED TO A REFUND OF THE AMOUNT PAID FOR THIS REPORT. Purchaser accepts this Report "AS IS". Any analyses, estimates, ratings, environmental risk levels or risk codes provided in this Report are provided for illustrative purposes only, and are not intended to provide, nor should they be interpreted as providing any facts regarding, or prediction orforecast of, any environmental risk for any property. Only a Phase I Environmental Site Assessment performed by an environmental professional can provide information regarding the environmental risk for any property. Additionally, the information provided in this Report is not to be construed as legal advice.

Copyright 2020 by Environmental Data Resources, Inc. All rights reserved. Reproduction in any media or format, in whole or in part, of any report or map of Environmental Data Resources, Inc. or its affiliates is prohibited without prior written permission.

EDR and its logos (including Sanborn and Sanborn Map) are trademarks of Environmental Data Resources, Inc. or its affiliates. All other trademarks used herein are the property of their respective owners.

EXECUTIVE SUMMARY

DESCRIPTION

Environmental Data Resources, Inc.'s (EDR) City Directory Abstract is a screening tool designed to assist environmental professionals in evaluating potential liability on a target property resulting from past activities. EDR's City Directory Abstract includes a search and abstract of available city directory data. For each address, the directory lists the name of the corresponding occupant at five year intervals.

Business directories including city, cross reference and telephone directories were reviewed, if available, at approximately five year intervals for the years spanning 1903 through 2017. This report compiles information gathered in this review by geocoding the latitude and longitude of properties identified and gathering information about properties within 660 feet of the target property.

A summary of the information obtained is provided in the text of this report.

RECORD SOURCES

EDR's Digital Archive combines historical directory listings from sources such as Cole Information and Dun & Bradstreet. These standard sources of property information complement and enhance each other to provide a more comprehensive report.

EDR is licensed to reproduce certain City Directory works by the copyright holders of those works. The purchaser of this EDR City Directory Report may include it in report(s) delivered to a customer. Reproduction of City Directories without permission of the publisher or licensed vendor may be a violation of copyright.



RESEARCH SUMMARY

The following research sources were consulted in the preparation of this report. An "X" indicates where information was identified in the source and provided in this report.

<u>Year</u>	<u>Source</u>	<u>TP</u>	<u>Adjoining</u>	<u>Text Abstract</u>	<u>Source Image</u>
2017	Cole Information Services	-	Х	Х	-
2014	Cole Information Services	-	х	Х	-
2009	Cole Information Services	Х	х	Х	-
2006	Haines Company, Inc.	-	х	Х	Х
2004	Cole Information Services	-	х	Х	-
2000	Haines Company, Inc.	-	х	Х	-
1999	Cole Information Services	Х	х	Х	-
1995	PACIFIC BELL WHITE PAGES	-	х	Х	-
1994	Cole Information Services	-	-	-	-
1992	PACIFIC BELL WHITE PAGES	-	х	Х	-
1991	PACIFIC BELL WHITE PAGES	-	х	Х	-
1989	Pacific Bell	-	х	Х	-

EXECUTIVE SUMMARY

<u>Year</u>	<u>Source</u>	<u>TP</u>	<u>Adjoining</u>	<u>Text Abstract</u>	<u>Source Image</u>
1985	PACIFIC BELL WHITE PAGES	-	Х	х	-
1984	R. L. Polk & Co.	-	-	-	-
1980	Pacific Telephone	-	х	х	-
1976	Luskey Brothers & Co., Inc.	-	-	-	-
1975	R. L. Polk Co.	-	-	-	-
1971	Community Directory Co.	-	-	-	-
1970	John M. Ducy	-	-	-	-
1966	R. L. Polk Co.	-	-	-	-
1965	Luskey Brothers Co., Inc.	-	-	-	-
1962	Community Directory Co.	-	-	-	-
1961	R. L. Polk & Co.	-	-	-	-
1960	The Pacific Telephone Telegraph Co.	-	-	-	-
1956	R. L. Polk & Co.	-	-	-	-
1955	R. L. Polk & Co.	-	-	-	-
1952	R. L. Polk & Co. of California	-	-	-	-
1950	The Pacific Telephone & Telegraph Co.	-	-	-	-
1948	San Diego Directory Co.	-	-	-	-
1945	San Diego Directory Co.	-	-	-	-
1943	San Diego Directory Co.	-	-	-	-
1940	San Diego Directory Co.	-	-	-	-
1938	San Diego Directory Co.	-	-	-	-
1933	San Diego Directory Co.	-	-	-	-
1927	San Diego Directory Co.	-	-	-	-
1921	San Diego Directory Co. Inc.	-	-	-	-
1907	San Diego Directory Co.	-	-	-	-
1903	San Diego Directory Co.	-	-	-	-

RECORD SOURCES

EDR's Digital Archive combines historical directory listings from sources such as Cole Information and Dun & Bradstreet. These standard sources of property information complement and enhance each other to provide a more comprehensive report.

EDR is licensed to reproduce certain City Directory works by the copyright holders of those works. The purchaser of this EDR City Directory Report may include it in report(s) delivered to a customer. Reproduction of City Directories without permission of the publisher or licensed vendor may be a violation of copyright.

Data by Copyright©2008 All Rights Reserved

SELECTED ADDRESSES

The following addresses were selected by the client, for EDR to research. An "X" indicates where information was identified.

<u>Address</u>

<u>Type</u>

<u>Findings</u>

Rosecroft Way

Client Entered

TARGET PROPERTY INFORMATION

ADDRESS

13860 El Camino Real San Diego, CA 92130

FINDINGS DETAIL

Target Property research detail.

EL CAMINO REAL

13860 EL CAMINO REAL

<u>Year</u>	<u>Uses</u>	<u>Source</u>
2009	WESLEY ROYAL	Cole Information Services
1999	WESLEY ROYAL	Cole Information Services

ADJOINING PROPERTY DETAIL

The following Adjoining Property addresses were researched for this report. Detailed findings are provided for each address.

EL CAMINO REAL

13875 EL CAMINO REAL

<u>Year</u>	<u>Uses</u>	<u>Source</u>
1995	Integrated Maintenance Technology	PACIFIC BELL WHITE PAGES
1992	Integrated Marketing & Insurance Services	PACIFIC BELL WHITE PAGES
	Integrated Maintenance Technology	PACIFIC BELL WHITE PAGES
1991	Peterson Edith	PACIFIC BELL WHITE PAGES
	Integrated Maintenance Technology	PACIFIC BELL WHITE PAGES
1989	Peterson Edith	Pacific Bell
1985	BRAEMAR FARMS	PACIFIC BELL WHITE PAGES
1980	CONTINENTAL FARMS INC	Pacific Telephone
	BRAEMAR FARMS	Pacific Telephone
	THOMSON BRYAN C	Pacific Telephone

EL CAMINO REAL ST

13872 EL CAMINO REAL ST

<u>Year</u>	<u>Uses</u>	Source	
2006	RIDGEMAR EQUESTRIAN CENTER	Haines Company, Inc.	Image pg. A1
	ZEPEDA Ramiro	Haines Company, Inc.	Image pg. A1
2000	CARRILLO Francisco R	Haines Company, Inc.	
	WINDSTONE STABLES	Haines Company, Inc.	
	FLYING COLORS FARM	Haines Company, Inc.	
13875 EI	CAMINO REAL ST		

13875 EL CAMINO REAL ST

<u>Year</u>	<u>Uses</u>	<u>Source</u>	
2006	LOPEZ Juan A	Haines Company, Inc.	Image pg. A1
	BLOUM Stephen L	Haines Company, Inc.	Image pg. A1
	CASTILLO Angel	Haines Company, Inc.	Image pg. A1
2000	BLOUM Stephen L	Haines Company, Inc.	
	INTGRTD MNTNC TECH	Haines Company, Inc.	

ROSECROFT WAY

13756 F	ROSECRO	FT WAY
---------	---------	--------

<u>Year</u>	<u>Uses</u>	Source	
2006	HEIVAND Mohammad	Haines Company, Inc.	Image pg. A2
13760 R	DSECROFT WAY		
<u>Year</u>	<u>Uses</u>	<u>Source</u>	
2017	JUAN SUROS	Cole Information Services	
	GUTIERREZ AMERICA	Cole Information Services	
2014	JUAN SUROS	Cole Information Services	
2009	JUAN SUROS	Cole Information Services	
2006	SUROS Juan	Haines Company, Inc.	Image pg. A2
1999	JUAN SUROS	Cole Information Services	
13761 R	DSECROFT WAY		
<u>Year</u>	<u>Uses</u>	Source	
2017	ANTONINA RACCOSTA	Cole Information Services	
2009	JAMISON VANNIEL	Cole Information Services	
2006	KOTSAY Mark	Haines Company, Inc.	Image pg. A2
2004	MARK KOTSAY	Cole Information Services	
1999	JAMISON VANNIEL	Cole Information Services	
13762 R	DSECROFT WAY		
<u>Year</u>	<u>Uses</u>	Source	
2017	STALLIONS CROSSING	Cole Information Services	
2014	STALLIONS CROSSING	Cole Information Services	
2006	STALLIONS CROSSING	Haines Company, Inc.	Image pg. A2
13763 R	DSECROFT WAY		
<u>Year</u>	<u>Uses</u>	Source	
2017	DAPHNE FONTENOT	Cole Information Services	
2014	JAMES MAHOOTI	Cole Information Services	
2009	OCCUPANT UNKNOWN	Cole Information Services	
2006	MAHOOTI James	Haines Company, Inc.	Image pg. A2
2004	JAMES MAHOOTI	Cole Information Services	
13765 ROSECROFT WAY			
<u>Year</u>	<u>Uses</u>	Source	
2017	GEORGE CHEN	Cole Information Services	
2014	JOHN WILSON	Cole Information Services	

<u>Year</u>	<u>Uses</u>	<u>Source</u>	
2009	BRUCE SPIVACK	Cole Information Services	
2006	SPIVACK Souad	Haines Company, Inc.	Image pg. A2
2004	BRUCE SPIVACK	Cole Information Services	
1999	BRUCE SPIVACK	Cole Information Services	
13769 RC	DSECROFT WAY		
<u>Year</u>	<u>Uses</u>	Source	
2017	JASON ADAMS	Cole Information Services	
2014	JASON ADAMS	Cole Information Services	
2009	OCCUPANT UNKNOWN	Cole Information Services	
2004	JASON ADAMS	Cole Information Services	
13770 RC	DSECROFT WAY		
<u>Year</u>	<u>Uses</u>	Source	
2017	ROBERT BOEHNLEIN	Cole Information Services	
2014	ROBERT BOEHNLEIN	Cole Information Services	
2009	ROBERT BOEHNLEIN	Cole Information Services	
2006	BOEHNLEIN Robert	Haines Company, Inc.	Image pg. A2
2004	ROBERT BOEHNLEIN	Cole Information Services	
1999	ROBERT BOEHNLEIN	Cole Information Services	
13773 RC	DSECROFT WAY		
<u>Year</u>	<u>Uses</u>	Source	
2017	HERBERT SPARK	Cole Information Services	
2014	ROCKY CHOI	Cole Information Services	
2009	ROCKY CHOI	Cole Information Services	
2006	CHOI Rocky	Haines Company, Inc.	Image pg. A2
2004	ROCKY CHOI	Cole Information Services	
1999	ROCKY CHOI	Cole Information Services	
13777 RC	DSECROFT WAY		
<u>Year</u>	<u>Uses</u>	Source	
2014	OCCUPANT UNKNOWN	Cole Information Services	
2009	OCCUPANT UNKNOWN	Cole Information Services	
2006	PHUONG NGUYEN Vicki	Haines Company, Inc.	Image pg. A2
13781 RC	DSECROFT WAY		
<u>Year</u>	<u>Uses</u>	Source	
2017	BARRY ROSENBAUM	Cole Information Services	
2014	BARRY ROSENBAUM	Cole Information Services	

<u>Year</u>	<u>Uses</u>
2009	DAVID CLARK
2006	LEVIN Marc A
	HUNT Julie
2004	JULIE HUNT
1999	DAVID CLARK

13782 ROSECROFT WAY

<u>Year</u>	<u>Uses</u>
2017	HUA LEE
2014	MARIA MONTANA
2009	REINY GIESECKE
2006	MONTANA John
2004	JOHN MONTANA
1999	REINY GIESECKE

13785 ROSECROFT WAY

<u>Year</u>	<u>Uses</u>
2017	GAIL ADAMSON
2014	ROBERT ADAMSON
2009	ROBERT ADAMSON
2006	ADAMSON Robert
2004	ROBERT ADAMSON
1999	ROBERT ADAMSON

13786 ROSECROFT WAY

<u>Year</u>	<u>Uses</u>
2017	JEFFREY DITORO
2014	JEFFREY DITORO
2009	JEFFREY DITORO
2006	DITORO Jeffery
2004	JEFFREY DITORO
1999	JEFFREY DITORO

13789 ROSECROFT WAY

<u>Year</u>	<u>Uses</u>
2017	HONG HAN
2014	HONG HAN
2009	OCCUPANT UNKNOWN
2006	XXXX
2004	STALLIONS CROSSING

<u>Source</u>

Cole Information Services	
Haines Company, Inc.	Image pg. A2
Haines Company, Inc.	Image pg. A2
Cole Information Services	
Cole Information Services	

<u>Source</u>

Cole Information Services	
Cole Information Services	
Cole Information Services	
Haines Company, Inc.	Image pg. A2
Cole Information Services	
Cole Information Services	

<u>Source</u>

Cole Information Services	
Cole Information Services	
Cole Information Services	
Haines Company, Inc.	Image pg. A2
Cole Information Services	
Cole Information Services	

<u>Source</u>

Cole Information Services	
Cole Information Services	
Cole Information Services	
Haines Company, Inc.	
Cole Information Services	
Cole Information Services	

Image pg. A2

<u>Source</u>

Cole Information Services	
Cole Information Services	
Cole Information Services	
Haines Company, Inc.	
Cole Information Services	

Image pg. A2

13790 ROSECROFT WAY

<u>Year</u>	<u>Uses</u>	<u>Source</u>	
2017	SAMIR SAFAR	Cole Information Services	
2014	OCCUPANT UNKNOWN	Cole Information Services	
2009	SAMIR SAFAR	Cole Information Services	
2006	SAFAR Samir	Haines Company, Inc.	
2004	LORI ANN SAFAR DDS	Cole Information Services	
	SAMIR SAFAR	Cole Information Services	
1999	SAMIR SAFAR	Cole Information Services	
13793 ROSECROFT WAY			
<u>Year</u>	<u>Uses</u>	<u>Source</u>	
2017	BRYAN BARTLETT	Cole Information Services	
2014	BRYAN BARTLETT	Cole Information Services	
2009	OCCUPANT UNKNOWN	Cole Information Services	
2006	DROSE Clara	Haines Company, Inc.	
2004	CLARA DROSE	Cole Information Services	
13794 ROSECROFT WAY			
<u>Year</u>	<u>Uses</u>	<u>Source</u>	

Cole Information Services	
Cole Information Services	
Cole Information Services	
Haines Company, Inc.	Image pg. A2
Cole Information Services	
Cole Information Services	

13797 ROSECROFT WAY

2017

2014

2009

2006

2004

1999

<u>Year</u>	<u>Uses</u>
2014	OCCUPANT UNKNOWN
2009	OCCUPANT UNKNOWN
2006	SIEFERT Robert
2004	ROBERT SIEFERT

BOB EDELBROCK

BOB EDELBROCK

EDELBROCK Robert

BOB EDELBROCK

MARIAN EDELBROCK

LINDA FILANDRINOS

<u>Source</u>

Cole Information Services	
Cole Information Services	
Haines Company, Inc.	
Cole Information Services	

Image pg. A2

Cole Information Services	
Haines Company, Inc.	Image pg. A2
Cole Information Services	
Cole Information Services	
Cole Information Services	
<u>Source</u>	
Cole Information Services	
Cole Information Services	
Cole Information Services	
Haines Company, Inc.	Image pg. A2

ADJOINING PROPERTY: ADDRESSES NOT IDENTIFIED IN RESEARCH SOURCE

The following Adjoining Property addresses were researched for this report, and the addresses were not identified in research source.

Address Researched	Address Not Identified in Research Source
Rosecroft Way	2017, 2014, 2009, 2006, 2004, 2000, 1999, 1995, 1994, 1992, 1991, 1989, 1985, 1984, 1980, 1976, 1975, 1971, 1970, 1966, 1965, 1962, 1961, 1960, 1956, 1955, 1952, 1950, 1948, 1945, 1943, 1940, 1938, 1933, 1927, 1921, 1907, 1903
13756 ROSECROFT WAY	2017, 2014, 2009, 2004, 2000, 1999, 1995, 1994, 1992, 1991, 1989, 1985, 1984, 1980, 1976, 1975, 1971, 1970, 1966, 1965, 1962, 1961, 1960, 1956, 1955, 1952, 1950, 1948, 1945, 1943, 1940, 1938, 1933, 1927, 1921, 1907, 1903
13760 ROSECROFT WAY	2017, 2014, 2009, 2004, 2000, 1999, 1995, 1994, 1992, 1991, 1989, 1985, 1984, 1980, 1976, 1975, 1971, 1970, 1966, 1965, 1962, 1961, 1960, 1956, 1955, 1952, 1950, 1948, 1945, 1943, 1940, 1938, 1933, 1927, 1921, 1907, 1903
13760 ROSECROFT WAY	2006, 2004, 2000, 1995, 1994, 1992, 1991, 1989, 1985, 1984, 1980, 1976, 1975, 1971, 1970, 1966, 1965, 1962, 1961, 1960, 1956, 1955, 1952, 1950, 1948, 1945, 1943, 1940, 1938, 1933, 1927, 1921, 1907, 1903
13761 ROSECROFT WAY	2014, 2006, 2000, 1995, 1994, 1992, 1991, 1989, 1985, 1984, 1980, 1976, 1975, 1971, 1970, 1966, 1965, 1962, 1961, 1960, 1956, 1955, 1952, 1950, 1948, 1945, 1943, 1940, 1938, 1933, 1927, 1921, 1907, 1903
13761 ROSECROFT WAY	2017, 2014, 2009, 2004, 2000, 1999, 1995, 1994, 1992, 1991, 1989, 1985, 1984, 1980, 1976, 1975, 1971, 1970, 1966, 1965, 1962, 1961, 1960, 1956, 1955, 1952, 1950, 1948, 1945, 1943, 1940, 1938, 1933, 1927, 1921, 1907, 1903
13762 ROSECROFT WAY	2017, 2014, 2009, 2004, 2000, 1999, 1995, 1994, 1992, 1991, 1989, 1985, 1984, 1980, 1976, 1975, 1971, 1970, 1966, 1965, 1962, 1961, 1960, 1956, 1955, 1952, 1950, 1948, 1945, 1943, 1940, 1938, 1933, 1927, 1921, 1907, 1903
13762 ROSECROFT WAY	2009, 2006, 2004, 2000, 1999, 1995, 1994, 1992, 1991, 1989, 1985, 1984, 1980, 1976, 1975, 1971, 1970, 1966, 1965, 1962, 1961, 1960, 1956, 1955, 1952, 1950, 1948, 1945, 1943, 1940, 1938, 1933, 1927, 1921, 1907, 1903
13763 ROSECROFT WAY	2017, 2014, 2009, 2004, 2000, 1999, 1995, 1994, 1992, 1991, 1989, 1985, 1984, 1980, 1976, 1975, 1971, 1970, 1966, 1965, 1962, 1961, 1960, 1956, 1955, 1952, 1950, 1948, 1945, 1943, 1940, 1938, 1933, 1927, 1921, 1907, 1903
13763 ROSECROFT WAY	2006, 2000, 1999, 1995, 1994, 1992, 1991, 1989, 1985, 1984, 1980, 1976, 1975, 1971, 1970, 1966, 1965, 1962, 1961, 1960, 1956, 1955, 1952, 1950, 1948, 1945, 1943, 1940, 1938, 1933, 1927, 1921, 1907, 1903
13765 ROSECROFT WAY	2006, 2000, 1995, 1994, 1992, 1991, 1989, 1985, 1984, 1980, 1976, 1975, 1971, 1970, 1966, 1965, 1962, 1961, 1960, 1956, 1955, 1952, 1950, 1948, 1945, 1943, 1940, 1938, 1933, 1927, 1921, 1907, 1903
13765 ROSECROFT WAY	2017, 2014, 2009, 2004, 2000, 1999, 1995, 1994, 1992, 1991, 1989, 1985, 1984, 1980, 1976, 1975, 1971, 1970, 1966, 1965, 1962, 1961, 1960, 1956, 1955, 1952, 1950, 1948, 1945, 1943, 1940, 1938, 1933, 1927, 1921, 1907, 1903
13769 ROSECROFT WAY	2006, 2000, 1999, 1995, 1994, 1992, 1991, 1989, 1985, 1984, 1980, 1976, 1975, 1971, 1970, 1966, 1965, 1962, 1961, 1960, 1956, 1955, 1952, 1950, 1948, 1945, 1943, 1940, 1938, 1933, 1927, 1921, 1907, 1903
13770 ROSECROFT WAY	2006, 2000, 1995, 1994, 1992, 1991, 1989, 1985, 1984, 1980, 1976, 1975, 1971, 1970, 1966, 1965, 1962, 1961, 1960, 1956, 1955, 1952, 1950, 1948, 1945, 1943, 1940, 1938, 1933, 1927, 1921, 1907, 1903
13770 ROSECROFT WAY	2017, 2014, 2009, 2004, 2000, 1999, 1995, 1994, 1992, 1991, 1989, 1985, 1984, 1980, 1976, 1975, 1971, 1970, 1966, 1965, 1962, 1961, 1960, 1956, 1955, 1952, 1950, 1948, 1945, 1943, 1940, 1938, 1933, 1927, 1921, 1907, 1903

Address Researched	Address Not Identified in Research Source
13773 ROSECROFT WAY	2017, 2014, 2009, 2004, 2000, 1999, 1995, 1994, 1992, 1991, 1989, 1985, 1984, 1980, 1976, 1975, 1971, 1970, 1966, 1965, 1962, 1961, 1960, 1956, 1955, 1952, 1950, 1948, 1945, 1943, 1940, 1938, 1933, 1927, 1921, 1907, 1903
13773 ROSECROFT WAY	2006, 2000, 1995, 1994, 1992, 1991, 1989, 1985, 1984, 1980, 1976, 1975, 1971, 1970, 1966, 1965, 1962, 1961, 1960, 1956, 1955, 1952, 1950, 1948, 1945, 1943, 1940, 1938, 1933, 1927, 1921, 1907, 1903
13777 ROSECROFT WAY	2017, 2006, 2004, 2000, 1999, 1995, 1994, 1992, 1991, 1989, 1985, 1984, 1980, 1976, 1975, 1971, 1970, 1966, 1965, 1962, 1961, 1960, 1956, 1955, 1952, 1950, 1948, 1945, 1943, 1940, 1938, 1933, 1927, 1921, 1907, 1903
13777 ROSECROFT WAY	2017, 2014, 2009, 2004, 2000, 1999, 1995, 1994, 1992, 1991, 1989, 1985, 1984, 1980, 1976, 1975, 1971, 1970, 1966, 1965, 1962, 1961, 1960, 1956, 1955, 1952, 1950, 1948, 1945, 1943, 1940, 1938, 1933, 1927, 1921, 1907, 1903
13781 ROSECROFT WAY	2017, 2014, 2009, 2004, 2000, 1999, 1995, 1994, 1992, 1991, 1989, 1985, 1984, 1980, 1976, 1975, 1971, 1970, 1966, 1965, 1962, 1961, 1960, 1956, 1955, 1952, 1950, 1948, 1945, 1943, 1940, 1938, 1933, 1927, 1921, 1907, 1903
13781 ROSECROFT WAY	2006, 2000, 1995, 1994, 1992, 1991, 1989, 1985, 1984, 1980, 1976, 1975, 1971, 1970, 1966, 1965, 1962, 1961, 1960, 1956, 1955, 1952, 1950, 1948, 1945, 1943, 1940, 1938, 1933, 1927, 1921, 1907, 1903
13782 ROSECROFT WAY	2006, 2000, 1995, 1994, 1992, 1991, 1989, 1985, 1984, 1980, 1976, 1975, 1971, 1970, 1966, 1965, 1962, 1961, 1960, 1956, 1955, 1952, 1950, 1948, 1945, 1943, 1940, 1938, 1933, 1927, 1921, 1907, 1903
13782 ROSECROFT WAY	2017, 2014, 2009, 2004, 2000, 1999, 1995, 1994, 1992, 1991, 1989, 1985, 1984, 1980, 1976, 1975, 1971, 1970, 1966, 1965, 1962, 1961, 1960, 1956, 1955, 1952, 1950, 1948, 1945, 1943, 1940, 1938, 1933, 1927, 1921, 1907, 1903
13785 ROSECROFT WAY	2017, 2014, 2009, 2004, 2000, 1999, 1995, 1994, 1992, 1991, 1989, 1985, 1984, 1980, 1976, 1975, 1971, 1970, 1966, 1965, 1962, 1961, 1960, 1956, 1955, 1952, 1950, 1948, 1945, 1943, 1940, 1938, 1933, 1927, 1921, 1907, 1903
13785 ROSECROFT WAY	2006, 2000, 1995, 1994, 1992, 1991, 1989, 1985, 1984, 1980, 1976, 1975, 1971, 1970, 1966, 1965, 1962, 1961, 1960, 1956, 1955, 1952, 1950, 1948, 1945, 1943, 1940, 1938, 1933, 1927, 1921, 1907, 1903
13786 ROSECROFT WAY	2006, 2000, 1995, 1994, 1992, 1991, 1989, 1985, 1984, 1980, 1976, 1975, 1971, 1970, 1966, 1965, 1962, 1961, 1960, 1956, 1955, 1952, 1950, 1948, 1945, 1943, 1940, 1938, 1933, 1927, 1921, 1907, 1903
13786 ROSECROFT WAY	2017, 2014, 2009, 2004, 2000, 1999, 1995, 1994, 1992, 1991, 1989, 1985, 1984, 1980, 1976, 1975, 1971, 1970, 1966, 1965, 1962, 1961, 1960, 1956, 1955, 1952, 1950, 1948, 1945, 1943, 1940, 1938, 1933, 1927, 1921, 1907, 1903
13789 ROSECROFT WAY	2017, 2014, 2009, 2004, 2000, 1999, 1995, 1994, 1992, 1991, 1989, 1985, 1984, 1980, 1976, 1975, 1971, 1970, 1966, 1965, 1962, 1961, 1960, 1956, 1955, 1952, 1950, 1948, 1945, 1943, 1940, 1938, 1933, 1927, 1921, 1907, 1903
13789 ROSECROFT WAY	2006, 2000, 1999, 1995, 1994, 1992, 1991, 1989, 1985, 1984, 1980, 1976, 1975, 1971, 1970, 1966, 1965, 1962, 1961, 1960, 1956, 1955, 1952, 1950, 1948, 1945, 1943, 1940, 1938, 1933, 1927, 1921, 1907, 1903
13790 ROSECROFT WAY	2006, 2000, 1995, 1994, 1992, 1991, 1989, 1985, 1984, 1980, 1976, 1975, 1971, 1970, 1966, 1965, 1962, 1961, 1960, 1956, 1955, 1952, 1950, 1948, 1945, 1943, 1940, 1938, 1933, 1927, 1921, 1907, 1903
13790 ROSECROFT WAY	2017, 2014, 2009, 2004, 2000, 1999, 1995, 1994, 1992, 1991, 1989, 1985, 1984, 1980, 1976, 1975, 1971, 1970, 1966, 1965, 1962, 1961, 1960, 1956, 1955, 1952, 1950, 1948, 1945, 1943, 1940, 1938, 1933, 1927, 1921, 1907, 1903
13793 ROSECROFT WAY	2017, 2014, 2009, 2004, 2000, 1999, 1995, 1994, 1992, 1991, 1989, 1985, 1984, 1980, 1976, 1975, 1971, 1970, 1966, 1965, 1962, 1961, 1960, 1956, 1955, 1952, 1950, 1948, 1945, 1943, 1940, 1938, 1933, 1927, 1921, 1907, 1903

Address Researched	Address Not Identified in Research Source
13793 ROSECROFT WAY	2006, 2000, 1999, 1995, 1994, 1992, 1991, 1989, 1985, 1984, 1980, 1976, 1975, 1971, 1970, 1966, 1965, 1962, 1961, 1960, 1956, 1955, 1952, 1950, 1948, 1945, 1943, 1940, 1938, 1933, 1927, 1921, 1907, 1903
13794 ROSECROFT WAY	2006, 2000, 1995, 1994, 1992, 1991, 1989, 1985, 1984, 1980, 1976, 1975, 1971, 1970, 1966, 1965, 1962, 1961, 1960, 1956, 1955, 1952, 1950, 1948, 1945, 1943, 1940, 1938, 1933, 1927, 1921, 1907, 1903
13794 ROSECROFT WAY	2017, 2014, 2009, 2004, 2000, 1999, 1995, 1994, 1992, 1991, 1989, 1985, 1984, 1980, 1976, 1975, 1971, 1970, 1966, 1965, 1962, 1961, 1960, 1956, 1955, 1952, 1950, 1948, 1945, 1943, 1940, 1938, 1933, 1927, 1921, 1907, 1903
13797 ROSECROFT WAY	2017, 2014, 2009, 2004, 2000, 1999, 1995, 1994, 1992, 1991, 1989, 1985, 1984, 1980, 1976, 1975, 1971, 1970, 1966, 1965, 1962, 1961, 1960, 1956, 1955, 1952, 1950, 1948, 1945, 1943, 1940, 1938, 1933, 1927, 1921, 1907, 1903
13797 ROSECROFT WAY	2017, 2006, 2000, 1999, 1995, 1994, 1992, 1991, 1989, 1985, 1984, 1980, 1976, 1975, 1971, 1970, 1966, 1965, 1962, 1961, 1960, 1956, 1955, 1952, 1950, 1948, 1945, 1943, 1940, 1938, 1933, 1927, 1921, 1907, 1903
13872 EL CAMINO REAL ST	2017, 2014, 2009, 2004, 1999, 1995, 1994, 1992, 1991, 1989, 1985, 1984, 1980, 1976, 1975, 1971, 1970, 1966, 1965, 1962, 1961, 1960, 1956, 1955, 1952, 1950, 1948, 1945, 1943, 1940, 1938, 1933, 1927, 1921, 1907, 1903
13875 EL CAMINO REAL	2017, 2014, 2009, 2006, 2004, 2000, 1999, 1994, 1984, 1976, 1975, 1971, 1970, 1966, 1965, 1962, 1961, 1960, 1956, 1955, 1952, 1950, 1948, 1945, 1943, 1940, 1938, 1933, 1927, 1921, 1907, 1903
13875 EL CAMINO REAL ST	2017, 2014, 2009, 2004, 1999, 1995, 1994, 1992, 1991, 1989, 1985, 1984, 1980, 1976, 1975, 1971, 1970, 1966, 1965, 1962, 1961, 1960, 1956, 1955, 1952, 1950, 1948, 1945, 1943, 1940, 1938, 1933, 1927, 1921, 1907, 1903

TARGET PROPERTY: ADDRESS NOT IDENTIFIED IN RESEARCH SOURCE

The following Target Property addresses were researched for this report, and the addresses were not identified in the research source.

Address Researched

Address Not Identified in Research Source

13860 El Camino Real 2017, 2014

2017, 2014, 2006, 2004, 2000, 1995, 1994, 1992, 1991, 1989, 1985, 1984, 1980, 1976, 1975, 1971, 1970, 1966, 1965, 1962, 1961, 1960, 1956, 1955, 1952, 1950, 1948, 1945, 1943, 1940, 1938, 1933, 1927, 1921, 1907, 1903

Source Page Images Appendix

<u>TP</u> - Adjoining ✓

Source

Haines Company, Inc.

EL CAMINO REAL ST 2006

12559 A DREWES Melody OO 3 B HERRERA P 858-792-8320 9	WU Mingyang 858-259-1763 4	111 * BETTENCOURT 760-942-5312 +6	* CINCULAR 750-634-5999 1 WIRELESS PCS STORE	252 ★ GO WIRELESS 760-479-0637 +6 ★ PIZZICATO 760-635-2800 2	* FISHMAN ELENA MD 760-438- 4511 4
B • HERRERA P 858-792-8320 9 D • LEE-CHEUNG Sukyee OO 4 E • PHILIPPI Tom 858-792-7673 4	12639	TALFA ★ MR SUSHI 760-944-2800 ★ RAPHAELLE PIANO 760-635-2996 0 GALLERY	CONTRACT CARPET 760-436- 9030	GOURMET PIZZA *PLAZA CLEANERS 760-942-3425	COUDEN A M 760-634-2220 9 ACCOUNTANCY
 STANLEY D 858-481-7106 9 12601 E ODENG Ying 00 3 	12653 IBARRA Patricia 858-792-7304 4 12657 CLAY Christina 858-703-4236 + 6	GALLERY *RAPHAELLE PIANO 760-635-2997 0 GALLERY	★ELITE CARE 760-634-3701 7 CHIROPRACTIC CENTER	*RUBIO'S 760-632-5273 RESTAURANTS INC	★GOLDEN MITCHELL 760-842-4700 9 REALTY ★HARRISON JOHN F 760-635-1781 1
B e LIU Hua OO 4 e MOSTAAN Parvin OO 4	12663 SALAZAR Lourdes 858-793-5631 + 6 12665 ANAYA Mime 858-259-9135 4 ANAYA Mime 858-259-7293 4	*RAPHALLE PIANO 760-635-2996 0	★ ENCINITAS 760-436- 0999 1	RESTAURANTS INC ENCNTS	★INFOCORE INC 760-634- 5064
A	MARES Abraham 858-720-8331 2 SYKES Stephanie 858-523-0512 2	*SD WIRELESS 760-944-3434 1 COMMUNICATIONS	OPTICAL& SUNGLASS ★ERA HAMPTON 760-943-9700 8 REALTY & MORTGAGE	*SUPER DONUT 2 760-944-1019 7 255 *FLOWER SHOP THE 760-436-9077 256 *PEP BOYS 760-944-7007 2	★ JEWISH FAMILY 760-844-7855 SERVICE ★ JFS CARS 760-274-2358 4
 ERFANI Abbas C KRAKOFF Patsi 858-523-9833 + 6 	12675 TURNER Romelia 859-703-4087 + 6 12679 NGUYEN Phuc C 858-755-1369 + 6 12681 MARLOW Anna 858-755-1279 4	* STATE FARM INS 760-942-5312 +6 COMPANIES 113 * CARD SHARK 760-944-1408	*ERA HAMPTON 760-436-1327 8 REALTY & MORTGAGE *EXTRA CASH 760-753-2274 4	AUTOMOTIVE	* JORDAN SCOTT M 760-753-3533 DDS *LAYTON DENTAL 760-753-7700 4 NTRL DNTL SLINS
A LIM C	12081 MARLOW Anna 858-755-1279 4 12683 BARROSO Monica 858-792-0396 4 12687 JOHNSON Jeanette 858-509-9963 2	★ KARD SHARK 760-944-1408 ★ SUBMAN 760-635-2807 0		* PEPBOYS AUTOMTV 760-944-2903 2 SUPERCENTERS 257 * ALPHAGRAPHICS 760-943-0410 0	★LAYTON DENTAL 760-753-7700 4 NTRL DNTL SLTNS ★LAYTON GRANT 760-753-7700 4
F e YU Xing 00 3 12607 e FELDMAN Peler 00 4	JOHNSON Jeanette 858-481-2573 2 QASSIMYAR Aktrar 858-793-4479 7	★ SUBMANS SUB 760-942-7875 0 SHOP ★ VILLAGE CLEANERS 760-753-4444 9	BAGELS ★ JANNELLI LINDA DC 760-634-3701 7 ★ LONG DALE J 760-753-1172	★BAHIA TANNING 760-834-5411 8 CENTERS ★MATSUOKA 760-943-1222 4	DDS ★LEFEBVRE MICHAEL 760-634-3400 0
JALALI Kayvon 858-481-3777 + 6 • JAMALI Amr 00 4	12790 *NEUROCRINE 858-617-7600 4 BIOSCIENCES INC 12805 • PELL Chas H Mrs 858-755-2055	★ WILLE MAGGIE 760-632-7546 3	* MAMA LULU'S PIZZA 760-334-5555 4 & PASTA * MARTY'S 760-438-9039 CONTRACT CARPET	★N C'S NAILS 760-942-0682 7 ★NEW LOOKS BY 760-942-1712 2	*LIPP VICTOR H MD 760-436-4511 4 INC *LOUDIS BRIAN DVM 760-634-2022 4
LOPEZ Anthony 00 3 MONTESHAREI Kia 858-481-4212 4 B MOTESHAREI 00 0	X HIGH BLUFF DR	114 * GOLDEN BAKED 760-436- 9202 9 HAMS 115 * GAME CRAZY 760-967-8145 4	* MARTY'S 760-436-9030 CONTRACT CARPET * PHYLLIS'STORE 760-634-8077 9 VTAMINS & MORE	LIDA ★PASSAGE TO INDIA 760-753-1309 ★STAGE DOOR 760-942-3600 9	*LOUDIS BRIAN DVM 760-634-2022 4 ABVP *MENDENHALL ANNA 760-436-4511 4
Kianoush SHASHLOVA Larisa OO 4	12835 ★BARNES & NOBLE 858-481-4038 BOOKSELLER 12845 ★FITNESS 858-793-1010 3 WAREHOUSE	★ HOLLYWOOD VIDEO 760-966-0773 4 ★ TRADER JOES 760-534-2114	VITAMINS & MORE ★ PUPPY LOVE PET 760-634-1559 ★ RICH ROBERT J DC 760-634-3701 7	★THE ULTRA CUT 760-634-1800 9 ★ULTRA CUT THE 760-634-1800 9	K MD ★METSCH RNDLL B / 760-438-4511 4 CHLDRN'S PRMRY
12611	*THE DAILY PET INC 858-481-2065 1 *VILLAGE BREAD 858-794-4994 7	117 *LAWRANCE 760-942-2244 FURNITURE ENCINITAS	* SIGN A RAMA 760-634-3217 4 * STATE FARM INS 760-753-1172 COMPANIES	258 ★AUTOLAND 760-435-4240 +6 ENCINITAS ★STARBUCKS 760-634-2885⊕ COFFEE ENCINITAS	CHLDRN'S PRMRY ★ NEGLIA THOMAS G 760-436-4511 7 MD ★ NORTH COAST 760-436-1413 4 WOMENS CARE
MCGEHEE Thomas OO 0 NG Wilson OD 3	MILL 12847 #FEPOLICIOCO 858-847-0285 4	119 ★ CHIROSOLUTIONS 760-944-3300 2 ★ CROWE DEAN DVM 760-436-1080 ★ ENCINITAS DENTAL 760-753-5544	*SUPERCUTS 760-942-7122 ENCINITAS	COFFEE ENCINITAS 260 ★ KRISPY KREME 760-534-2225 4 ★ MK HOME 760-753-2830 4	WOMENS CARE ★ NORTH CST PDTRC 760-436-4511 4 MED GRP ENCNTS
C • SHELLENBARGER 00 3 Pamela 12613 • BAUMHOVER Damian 00 3	12853 * JIMBO'S 858-793-7755 NATURALLY 12857 * BEAUTY SUPPLY 858-792-2200 SALON 22	GROUP	★WELLS FARGO 760-635-8605 4 FINANCIAL ★WHITE DRAGON 760-944-7272 7	*NOODLES AND 760-634- 3010 4 COMPANY	★NORTH CST PDTRC 760-436-4511 4 MED GRP ENCMTS ★RUBENSTEIN 760-436-4511 4 STUART LMD ★SCHMOTTLACH 760-436-4511
 D	★DEL MAR EYECARE 858-755-5503 ★MCCAW SALES 858-793-2945 + 6	★ ENCINITAS VILLAGE 760-436-1080 VETRNRY CLNC ★ FAST FRAME 515 760-943-1362 4 ★ FAUCRET 760-944-3300 3	MARTIAL ARTS SC	*PET PEOPLE 760-533-4653 4 262 *VONS GROCERY 760-942-4044 7 *VONS MARKETS 760-942-4195 7	★ SCHMOTTLACH 760-436-4511 DAVID R MD ★ SCHULMAN MARTIN 760-436-7464
G	TEAM ★PRUDENTIAL 858-269-5500 7 CALIFORNIA REALTY	★ FAUCRET 760-344-3300 3 BERTRAND DC ★ MARSHALL DENNIS 760-753-5544 DDS	MEYICAN GRILL	* VONS MARKETS 760-942-4195 7 PHARMACY 264 *COASTAL MED 760-943-9401 0 WGHT_LSS CT ENCNTS	★ SIMMONS PHYSICAL 760-633-1345 9 THERAPY
12615 G •DEVRIES Thomas P 858-350-4488 8 • DEVRIES Thomas P 858-793-1647 8	*SUPERCUIS DEL 858-794-1717 4 MAR	*POSTAL DEPOT 760-436-1250 7 NOTARY	195 * ANIMAL 760-753-9393 9 ACUPUNCTURE * DOEHME KATHY M 760-753-9393 9 DVM	WGHT LSS CT ENCNTS *FAUCET FACTORY 760-436-0088 3	* WALSH-COLE MARY 760-753-1227 A DMD * WEST CST ESCROW 760-944-8989 0
D HOWELL Robert 00 +6 E MANSBACH Robert 00 0 B MOTE Anthony 00 3	12865 * RED ROBIN BURGER 858-793-0445	★ SWIRL 760-753-0870 4 ★ YANG KATHLEEN 760-944-3300 3 DC MPH	★DRAKE CENTER 760-753-9393 9 FOR ANIMAL HEALTH	THE ★GREAT CLIPS 760-753-1900 4 ★HELP U SELL 760-635-0035 4	★ WMO GLOBAL INC 760-632-2226 4
B MOTTE Anthony CO 3 F FRZYWARA Edward CO 4 C SHAH Tarang CO 3	12873 ★CINGULAR 858-793-4888 1 WIRELESS PCS STORE ★QUIZNO'S 858-509-7552 4	120 *OFF TO PARADISE 760-479-1686 3	★ DRAKE MICHELE A 760-753-9393 9 DVM ★ GROVE SUSAN DVM 760-753-9393 2	*HELP U SELL 760-635-0035 4 CAMINO REAL *NORTH CO BLIND 760-944-9056 1	MONTESSORI
A	12875 *BARONS 858-481-2323 MARKETPLACE DEL	121 ★EL CAMINO BIKE 760-436-2340 SHOP ★ENCINITAS CHILD 760-753-4468 DEVLP CTR-ECDC	*HAMLET JENNIFER 760-753-9393 4	*POZEY'S CLEANERS 760-436- 5464 0 268 *KEC 760-343-0827 9	288 ★ JENNY CRAIG 760-632-0751 1 WEIGHT LOSS CNTDE
	12905 #ULTRASTAR DEL 858-646-9420 3 MAR HIGHLAND 8	*LIGHT GALLERY 760-479-1677 3	★LAMOREE AARON 760-753-9393 4 DVM ★SHOTWELL KEALA 760-753-9393 0	267 *A CHILDREN'S 760-753-3665 3 OPTCL- KINDERSPECS	★ C C SZECHWAN 760-943-6888 8 RESTAURANT ★ RADIOSHACK 760-753-2075
B • LYON David CO 4 MICHALKA Tim 858-792-0049 + 6	12911 #DEL MAR 858-793-8388 3 HIGHLANDS CAR WASH	123 *APPLAUSE 760-942-2297 2 DANCEWEAR *ATHLETICUTS 760-635-2887 4	199 * DAVID GERALD FOR 760-944-7447 1 HAIR * FANTASY HAIR 760-944-7447 1	★AMBERG 760-436-0474 4 JOHNATHAN A DMD ★BENSON JOHN K 760-436-0474	290 ★LE HUNG 760-753-0158 4 ★ SALON NUAGE 760-753-3614 4
12625 D ARTEMYEVA Natalya 858-350-0865 4 • OLMOS Vivian OO 3	* DEL MAR 858-792-2966 3 HIGHLANDS LUBE 12925 BUILDING	*PET NUTRITION 760-436-1226 2 CENTER ENCINITAS			292 ★JW TUMBLESA 760-942-7411 8 CHILDREN'S GYM ★PELLA WINDOW 780-633-4817 3
B • SKILLMAN Joe 00 3 12627 • BLUME Sherry 00 3 MACE Dawn 858-523-9702 + 6	ANTHONY'S SHOE 858-350-7506 4	* VOGUE NAILS 760-943-9936 125 * RALPHS GROC CO 760-942-3361 STR 168 127 BUILDING	★ GOLDEN TOUCH 760-479-1617 4 CLEANERS ★ NANCY NGUYEN 760-944-7911 ÷ 6 DENTAL OFC	★JORGE'S 760-942-5809 0 MEXICATESSN ★KINDERSPECS 750-753-3665 CHILDREN'S OPTICAL	STORE 293 ★ENCINITAS CAR 760-438-1522
 PICKETT Nancy C SAYGIN Sinan 858-350-8081 3 	SALON SPA ★BAG OF BEADS 858-509-7668 + 6	1 ★3 DAY BLINDS INC 760-944-4485 4 1	★ TIMEKEEPERS 760-942-4370 9 ★ TIMEKEEPERS 760-944-6333 9 200 SWANSON James 760-634-0879 4	* NEXT STEP SHOE 760-753-6545 0	294 # RED RBN AMRC'S 760-436-4468 GRMT BRGRS&SPR
● WILLIAMS Anthony OO 4 12629 ★ DEL MAR RIDGE 858-755-7969 3 12631 APARTMENTS	★CERAMICAFE 858-259-9958 9 ★CURVES FOR 858-793-1865 4 WOMEN	★CUILTY PATRICIA 760-833-3117 4 HAURDRSR ★EMPIRE BEAUTY 760-783-1100 4 SUPPLY	204 * AMER MUSIC 760-632-1024 EXCHANGE	*REAL BARBER 760-635-1151 0 SHOP	X MOUNTAIN VISTA DR 317 BUILDING
ANDELLINE 959,702 9799 4	★DONAHUE 858-793-5750 3 SCHRIBER PROPERTY MNG	★GAMESTOP 760-753-6326 4	* AMX 760-632-1024 9 * FRAUSTEIN ROBERT 760-943-1910	★ SAN DIEGUITO DNTL 760-436- 0474 ★ SAVORY 760-634- 5556 4 RESTAURANT	★AATRA 760-436-3988 ★ACUPUNCTURE 760-753-6363 2
★D M G ASSOICATES 858-350-9791 4 HUANG Joanna 858-720-6641 +6	*ECOTIQUE AVEDA 858-794- 8991 4 CONCEPT SLN SPA *ELENA'S SKIN CARE 858-755- 6007 8	GOURMET SHOP	★ GEMWAY JEWELRY 760-944-7920 RPR ★ KLEMENT'S 760-944-7920 4	* SIMMONS EARL M 760-436-1513 MD *TOP'S 1 HOUR 760-942-3131	★ ACIUPUNCTURE 760-753-8383 2 CLINIC MARY FONG ★ ACUPUNCTURE 760-479-0913 2 CLNC OF ASHLI FSTR
INATOME Joseph 858-792- 5006 + 6 LEE Ho 858-792- 7328 + 6 LEWIN Mark 858-481- 2637 4	★ ELEMA'S SKIN CARE 858-755-5007 8 ★ GAN YAM G DMD 858-259-2225 ★ IPC INTERNATIONAL 858-794-8296 4 CORP	★ MY FLAVORITE 760-632-1022 7 BAKERY ★ PAC JEWELERS BY 760-943-9090 2 LOGHMAN'S	*KLEMENT'S 760-944-7920 4 GEMWAY JEWELRY *LAGYM 760-634-2900 4 EQUIPMENT	★TOP'S 1 HOUR 760-942-3131 CLEANERS ★WOFFORD CHIRO 760-943-8500 CLNC	*ACUPUNCTURE 760-635-0581 2
2305 LIU Fuyao 858-794-8223 + 6	*IVORY DENTAL 858-259- 2225	★ PAC JWLR APPRSL 760-943-9090 2 BY GIA GMLGST ★ PC PHOTO & 760-632-1790 4 IMAGING	EQUIPMENT ★ LA GYM EQUIPMENT 760-942-3624 4 INC	270 * FRAZEE PAINT & 760-632- 8201 WALLCOVERING	ALLERGY&ASTHMA 760-944-6377 1 MED GRP&RSPCH
*NILLSON JANET RL 858-481-1092 2 EST BUYER SPC 2107 RAIS Kim 858-794-5357 4	★LIN MICHAEL DMD 858-259-2225 ★LIN SHERMAN DDS 858-259-2225	INAGING * PICK UP STIX 760-632-8130 7 * PIZZA HUT 760-944-4222 2	★POSTAL ANNEX 760-9494 ★ROSE'S NAILS 2 760-753-5970 2	★ LESLIE'S SWIMMING 760-436-7093 4 POOL SPLY ★ M A TILE&STONE 760-944-3479 2 DESIGN	* AMER ORTHPDCS 760-342-0565 AND SPRTS MDCN * ARGODD GEORGES 760-634-0064 4 M MD FACP
RAY Shiladitya 858-523- 0583 4 2309 SABINA Paul 858-755- 8591 4	★LISA AND COMPANY 858-509-2959 4 ★NEELEY 858-755-0808 CHIROPRACTIC	127 129 *LONGS DRUG 760-942-2134 STORES	206 ★ EVANS TIRE & 760-942-2162 SERVICE CENTERS ★ PHASE THREE 760-634-0253 4	DESIGN * ORECK 760-532-5533 8 AUTHORIZED SLS & SERV	MID FACP ★AROUND THE 760-436-3988 2 WORLD VACCINATIONS
SMETANIN Victor V 858-847-9625 4 WHITELOCK Liz 858-792-7437 + 6 12631	★NUTRIMART 858-792-2250 4 ★ROBERE JEWELRY 858-509-1111 1	★LONGS DRUG 760-942-0071 STORES PHOTO DEPT	207 ★ENCINITAS BUGGY 760-942-3991 BTH 208 ★CHRONICLES BOOK 760-942-3358 1	★POSTNET 760-944-0070 +6	★BEUTLER EVE 760-942-6346 2 ★BLACK RICHARD M 760-942-4040
BARRERA Carlos 858-792-0385 + 6	★ SAMMY'S 858-259-6600 WOODFIRED PIZZA ★ STATE FARM INS 858-481-0401 3 COMPANIES	130 * ALL AMERICE CRM 760-635-9169 +6	209 *YOUNG ROBERT G 760-753-6188 3 DDS	★RUSSO'S PASTA 760-753-6867 4 SHOP ★SCRIPPS WELL 760-633-6831 2 BEING CENTERS	DR ★BODEK EDWARD J 760-436-8480 DDS ★CHEN GARY JDR 760-634-1440
BEASON L 858-847-0222 + 6 3208 CAZARES Jeannette 858-523-9545 + 6	* STUDIO TWELVE 858-481-0447 2	AND FR2N IGRI * SYLVAN LEARNING 760-942-5454 3 CENTERS-SD CO 132 * CLASSIC 760-436-8129 0 HARDWOOD RESTORATION	211 *MATTRESS 760-634- 3640 DISCOUNTERS	272 * A-CHECK CASHING 760-942- 0566 4	★CLIFFORD R K MD 760-942- 0565 9
CHOI D 858-481-8090 + 6 3204 CONNER Elaine M 858-350-6525 0	★TAYLOR STREET \$58-481-5026 9 ★VAL MYERS \$58-481-0401 STATEFARM	HARDWOOD RESTORATION LASZUK Alan G 760-433-3917 9	212 *BEVERAGES & 760-943-6631 8 MORE 214 *SUSHI HOUSE 760-633-1088 2	★KITCHEN ELVES 760-943-8207 0 THE ★PIXEL PHOTO 760-436-7781 4	* CUNNINGHAM BRI B 760-944- 5545 3 /CHI DRN'S
★D M G 2 858-755-1963 2 DOUCETTE Ashley J 858-350-3769 4 FALCON Gloria 858-755-1257 +6	12925	LASZUK Alan G 760-433-3917 9 LASZUK Suita 27 760-943-1961 9 ★ P M T&ASSOCIATES 760-942-6083 9	216 *TJ MAXX 760-942-1275 7 218 *JAY'S GOURMET 760-634-5297 0 ENCINITAS	* SUBWAY 760-942-3929 1 SANDWICHES & SALADS	* DEITEL KEVIN M MD 760-942-0565 * DERMATOLOGY 760-944-5890 4 ASSOCIATES SCHDLG
3107 FOSTER Vicky 858-509-7617 1 GOU Ling 858-792-7129 +6	A VALLET CENTRE DR 12955 ★CHAMPAGNE 858-792-2222 FRENCH BAKERY	*SELECT CA ATO 760-436-3888 3	★ SANDWICH STATION 760-632-5320 4	SALADS 274 ★ CRAFT STEVE DDS 760-436-5580 8 ★ ISLAND BROTHERS 760-633-1717 TERIYAKI	SCHDLG ★ DON DEBRA MD 760-944-5545 4 ★ DUSTIN ADAM DR 760-436-5533 2 DPM
Vamsidhar 3408 KWON Heekung 858-523-1030 2	* COLD STONE 858-792-8533 0 CREAMERY	★TECHNICAL 760-632-7490 ADVANTAGE ★UPS STORE THE 760-942-7147 ENCINITAS	219 ★LA SALSA 760-436-9256 7 RESTAURANT 220 ★AMC WIEGAND 760-942-5544 3 PLAZA 8	★OLIVER DANL G DDS 760-753 - 6284 + 6	DUSTINADAM Dpm 858-523-9111 + 6
LEE Sang Yong 858-259-5099 +6 NOH Jai 858-847-9156 4	★DAPHNE'S GREEK \$58-792-8599 CAFE ★LOS CABOS \$58-792-2226 RSTRNT	133 * VISTA PAINT& 760-634-2088	ZZ1 # JIFFY LUBE /60-632-1100 8	MEYICAN FOOD	★ FALLON- 760-944-5545 4 FRIEDLANDER SHLA MD
SAKURAI Hiroyuki 858-792-4087 1 SHE Pengyu 858-794-1595 4 VAQUIER Prudencio 858-793-7609 + 6	★ PANDA EXPRESS 858-259-2266 12995 ★ KIM'S NAIL DESIGNS 858-793-1642 1	*ALBERTSON'S 750-942-9603 2 FOOD & DRUG *ALBERTSONS-SAV- 760-436-4343 2	225 * SPEEDY TUNE& 760-842-2974 8 BRAKE 227 BUILDING	* UNITD STUDIOS OF 760-943-9884 0 SELF DEFENSE 276 * A BETTER CHOICE 760-632-1134 CHIRO CNTR	★ FERRARA ANTHONY 760-942-0585 1 H MD ★ FINK JOHN A DDS 760-943-1234 2
WAKEFIELD Andrew 858-481-9311 4 WINCH Rense 858-794-9271 0	★ ROCCO'S HAIR 858-792-8131 DESIGNS ★ SUSHIYA 858-792-7789 4	ON *ALBERTSONS-SAV- 760-942-9603 2	★DAVID M BRENNER 760-632-5002 2 1 ★ EDEN LAWRENCE 760-436-2561 ATTY	* CABELLO MICHAEL 760-632-1134 A DC * TUTORING CLUB 760-942-9114 4	★ FINK JOHN A DDS 760-943-1234 2 ★ FISHBACK NIEL M 780-436-8480 DDS ★ FLOYD BESSIS B MD 760-479-0977 1
12633 APARTMENTS 12635 APARTMENTS HUANG Hanhua 858-792-0838 4	★SUSHIYA 858-792-7799 4 ★WHEREHOUSE 858-792-6807 4 MUSIC	ON * SAV-ON DRUGS 760-942-9603 1 137 * SOLANA CTR FOR 760-436-7986 ENVRN INNOVTN	1 * EDEN LAWRENCE 760-436-2561 ATTY * JACQUELINE 760-753-9148 4 VALDEZ MDTTN CNSLR * // CNSLR	★ WELLS FRG0 760-942-9796 9 BRNCH OFFICE	* FLOTD BESSIS B MD 700-475-0577 1 * FONG MARY 760-753-6353 2 ACUPUNCTURE CLINIC * GEORGIADES TONY 760-753-6124 1
4203 JENKINS Turner 858-481-0043 + 6 LEE Sancun 858-847-3252 4	X ELIJAH CT	ENVRN INNOVTN 138 ★THAIPAN EXPRESS 760-632-8800 1 142 ★ASSISTANCELGE 760-634-9844 +6 OF RNCHO SAN DG	DMD	277 ★ SOUTHWST 760-634- 6400 1 COMMUNITY BANK 278 ★ HOSPICE OF THE NO 760-943- 9921 2 CST RSLE SHP	
LIM Mary 858-755-4326 + 6 MORRIS David 858-792-5828 + 6	X TOWNSGATE DR 13823 CARPENTER Wm 858-755-8631 4	OF RNCHO SAN DG *FABULOUS FINDS 760-634-1091 +6 146 *ISOLDIT ON EBAY 760-635-3838 +6	MBA * SKIN AND BODY 760-635-0333 + 6	★ TEACHERS PET 760-944-7797 1 ★ TOYGARDEN THE 760-942-2525 3	* GOTTSCHALK MCHL 760-944-5545 4 MD * HOFFMAN HAROLD 760-944-5545 4
4307 PERNG Andy 858-755- 4958 4 PRIME Robert 858-350- 8884 0	CARPENTER Wm 858-755-7346 4 WILLIAMS Alexandres 858-755-6797 2	★MARVELOUS MIGUN 760-942-0888 4 ★WEST CST 760-944-0701 4	★THIBAULT JOSEE- 760-632-0070 +6 MARIE MD	280 *EXTREME TEAM 760-634-8047 4 CORP	MD * HORNER ANTHONY 760-944-5545 4
4402 RAFATI Meryam 858-509-4122 4 SALIGRAMA Kiran 858-847-7372 4	13872 ★ RIDGEMAR 858-481-7508 1 EQUESTRIAN CENTER 000000 00000000000000000000000000000	FLOORING 148 #ALLSTATE INS CO 760-942-5555 2	★ VANHOUTEN STEVE 760-943-0430 3 CFP ★ WEBASSIST COM 760-633-4013 4 CORP	★K-5 BOARD SHOP 760-436- 6613 4 ★K-5 BOARD SHOP 760-436- 4584 4 282 ★CHAOS 760-635- 1250 4	MU ★ JENSEN REECE C 760-634-0248 RPT ★ JOCKIN YVETTE M 760-944-5545 4
SHIN Jaewco 858-720- 0122 + 6 4303 SONG Byeong Doo 858-523- 9807 + 6 WANG Emerson 858-350- 4682 4	13875 BLOUM Stephen L 858-481- 9497	★ STEPHENS &COTT 760-942-5555 2 150 ★1ST CLASS 760-643-1227 +6 COMPUTER	CORP *WICKER LAW 760-634-1433 4 OFFICES	INTERNATIONAL INC CITY KIDS 760-436- 6815 0	MD
12535 APARTMENTS	LOPEZ Juan A 858-792- 0643 4	* 51271ERS 5U11 / 00-942-5353 2 150 * 15T CLASS 760-643-1227 + 6 COMPUTER SOLUTIONS 152 ** CENTURY SMALL 760-633-4725 4 BUSINESS SLTNS +* CONDUINUN CAN 529 774 4E0 4	227	*KID'S KUTS SALON 760-436-6273 3 ENCINITAS	★JUMA SAAD MD / 76U-753-8373 0 ★KEARNS DALD B MD 760-944-5545 4 ★KIRKPATRICK 760-944-5545 4 STNLYE MDJ CHLDRN
5402 ★ CHANG YOUNG 858-792-5654 4 COX Bryan 858-793-0156 4 ★ D M G ASSOCIATES 858-755-1568 4	X DEL MAR HEIGHTS RD		★KINGSPEED 760-634-1668 4 HOBBIES	★ PINK /60-944-564/ 3 ★ ROSA RONALD M 760-634-1957 +6	CHLDRN ★LCA 760-634-2893 8 ★MAGITANTHONYE 760-944-5545 4
DONG Jing 858-720-0029 +6 GOKOOI Reicoomer 858-259-8429 +6	* 387 BUS 296 RES 93 NEW	156 ★COASTAL EMPIRE 760-943-8938 4 MORTGAGE ★PAC DENTAL 769-438-7222 CENTER	★ KINGSPEED 760-634-1660 4 HOBBIES ★ ROSIE'S DAY SALON 760-634-2342 8	OD ★STRIDE RITE SHOES 760-416- 8758 284 ★HOME GOODS 760-532- 7206 3 205	
GROVER Doug 858-259- 9429 0 * JAKKAMPUDI 858-350- 3724 4 PRAVEEN	N EL CAMINO REAL 92024 ENCINITAS	★ SNOW JAMES A DDS 760-436-7222 160 ★ WOLF CAMERA 760-942-9955 4	★ ROSIE'S DAY SALON /50-534-2342 8 ★ V&L CSTM 760-753-1961 TAILORING & ALTRINS	*A BEALITIE!!! SMILE 760.751-3533	MAQUET MICHAEL 760-944-9331 4 CONSTRUCTION ★MCCORMACK 760-942-2133 DENTAL IMAGING
5202 LENORE Adrienne 858-509-1851 4 Li Jessica 858-523-0396 + 6	WEALTH CODE 6.7	164 *NAIL STUDIO 760-753-3466 2 166 *HAIRCUT STORE 760-942-8888	231 * SHAKARIAN 760-753-1499	*ALL PETS ANIMAL 760-634-2022 3 HOSPITAL *BALCH STEVEN A 760-436-4511	MOZAFFARIAN E 760-634-0248
LI Weizhong 858-523-0396 + 6 RAIMO Angela 858-755-0225 4 5305 SCHLEIFER Peter 858-793-0997 4		★RIKTER 7 760-944-1862 4 PAINTBALL 168 ★JUICE N JAVA 760-943-6862 4	233 *QUICKIE FOOD 760-942-7834 1 STORES	*BORRELLI'S 760-436-1501	HENRY MD ★OLAFSON LINDA M 760-944-2986 +6
5309 TRIENER Alexander 858-350-7435 3 WALLK Higry 858-523-9449 2	X ENCINITAS BLVD 105 *WASH MUTUAL 760-438-9834 1 107 *DISCOUNT TRE CO 760-834-2202 0 F SO CLF	170 * FRONTIER 760-942-5937	235 ★BKS IYENGAR YOGA 760-632-0040 4 CENTER 236 ★ENCINITAS 76 760-942-6451 9 SERVICE STATION	ITALIAN RESTAURANT ★BRION SONJA K MD 760-436-4511 4 INC PDTRCS	D *PAC COAST 760-944-1000 2 WOMENS HEALTH *PIAN MARK DR/ 760-944-5545 4 CHLDRN'S SPCLSTS
YEUNG Irene 858-755-7318 +6 12637 12639	★ SOUTHRN CA DISC 760-634-2202	VIDEO	★ ROSANO'S 76 760-942-6451 ★ UNOCAL 76 760-942-6451	★CALDWELL & 760-944-8388 0 ASSOCIATES	
12639 APARTMENTS BHOUNIK Anindita 858-793- 1008 + 6 6410 CHUNG Wonhee 858-847- 9313 4	109 TESIGNERS CHUICE 760-334-3340 4 REAL EST INC	★ TWEETER OF CA 760-634-1114 3 INSTALLATION 175 ★ DEL MR CTY POL 760-968-3500 BSNS	237 *LIBERTY'S NAILS 760-943-1909 7 241 *STATE FARM INS 760-942-5312 3 COMPANIES	★CARABELLI GROUP 858-481-1077 0	* PIROUZIAN AMR MD/ 760-944-5545 4 CHLDRN'S SPC * PLESKOW WARREN 760-436-3988
*D M G ASSOCIATES 858-509-9634 4 DING Victor 858-755-7673 3	EIDNITIDE	★ENCINITAS CTY POL 760-966- 3500	242 ★BURGER KING 750-942-2103 245 ★LIGHT BULBS 760-632-5463 UNLTD	MD * CHILDREN'S 780-436-4511 + 6 PRIMARY CR MED GRP	* PRANSKY STH M MD 760-944-5545 4
ISIN Aydan 858-720- 8334 + 6 JONES Kendrick 858-793- 7731 + 6 KUPERSMITH 858-755- 5400 0	110 * BLOCKBUSTER 760-436- 0412 VIDEO ENCINITAS	STATION *SOLANA BCH CTY 760-966- 3500	247 * UNION BK OF CA 760-942- 4883 8	ANCY A PDTRCS	★ PRN 760-634-0248 ★ PRN PHYSICAL 760-634-0248 THERAPY- ENCINITAS
Sheldon LEE Bo 858-259- 9425 4		POL 180 ★ KRAGEN AUTO 760-753-4911 1 PARTS ENCINITAS	251 ★ CHAU'S 760-633-0080 1 ALTERATIONS ★ STEAKHOLUSE 66 760-635-1066 4	MD COMPLETE 760-479-0900 +6 LENDING SOLUTION	
LEE Jashong 858-755-0742 4 LITTRELL Ronald 858-481-7002 +6 LIANAS Remon 858-794-1853 +6		*ABC CLEANERS 2 760-635-3559 2	~ 41 LANNOVSE 00 / 00-033- 1966 4	INC * COUNTRYWIDE 760-632-3800 +6 HOME LOANS	★ ROBERT S FAGAN 760-436-3984 4 ★ RUTMAN MICHAEL N 760-942-2524 DO
6306 OPPENHEIM Misty 858-720- 1957 + 6 PERTERSON Lise 858-481-2379 4		★ ALTERATIONS 760-942-7299 CENTER ★ CHICK'S NATURAL 760-944-1215		*EASTMAN SARITA D 760-436-4511 4	* SCANLAN DOROTHY 760-944-0022 9 * SCHER COLIN MD 760-944-5545 4 * SLOBEN ALLISON 760-634-0248 7
REN Dong 858-523-9705 4		*CHOY LI FUTTAI 760-944-7272 7 INTL FORTN		★FINANCL 760-633-4320 3 UNDERWRITERS	* SLOBEN ALLISON 760-634-0248 7 RPT 305 * SPA PACIFICA 760-753-7879 4
		⊕≖DO NO	T MAII	I	•

<u>TP</u> -



Source

Haines Company, Inc.

ROSECROFT WAY 2006

18 ROSE ST	SAN DIEGO NORTH	THE HAINES	DIRECTORY	2006	
Strand Links Terr 78-738-1440 +0028 CF PRAMT 196-754-3738 +0028 CF PRAMT 196-754-3738 +0029 CF PRAMT 196-754-3738 +0029 CF PRAMT 197-754-1540 •0029 CF PRAMT 197-754-1540 •0029 CF PRAMT 197-754-5102 •0029 CF PRAMT 170-754-5102 •000	ETS • MAXMLLD Starmards 702-M6-7433 TO • MCR02Z Expanza TO • MCR02Z Marcs TO • MCR02Z Pado TO • MCR02Z Pado TO	*SEADRIFT APRIN Garbies 1000-100000000	X THISTLE HILL PL ★ 1 BUS 20 RES 1 NEW ROSECROFT CT (04)	2640 TE-FER M 100-347-3464 +6 2825 #-MER Novagi 100-376-3872 0 2825 #-SERS Doval 00 00 2824 #AUCEL Novagi 00 0 2824 #AUCEL Novagi 00 0 2824 #AUCEL Novagi 00 0 2826 #COLLISTER Do No23-5902 3 2836 #CREARAND Interno No23-5902 3 2836 #CREARAND Interno No23-5902 4 2836 #CREARAND Interno No23-5902 3 2836 #CREARAND Interno No23-5902 4 2836 #CREARAND Interno NO23-5902 4 2836 #CREARAND INTER Interno NO23-5902 4 40 BULS 21 FES NEW ROSELAND DR \$2037 LA JOLLA NEW XAUCEL NOUR XAUCEL NOUR	3524 • PRENTICE Andrew 780-938-3413 3524 • MCDRPUCH Pail 000-2772 • MCDRPUCH Pail 000-2772 3529 • WONS See 000 3529 • WONS See 000 3539 • WONS See 000 3539 • TOKONYAM Edit 000 3538 • TOKONYAM Edit 000 3541 • CORPAN Dolonse 000 3543 • TOKONYAM Edit 000 3544 • FFT Gay in 000 3553 × OKONAMATHIL Of Neel See See See See See See See See See
	Control	EAXER Junit 000 6 3 EAXER Junit 000 6 4 EAXER Junit 000 6 4 EAXER Junit 000 7 EAXER JUNIT 0000 7 EAXER JUNIT 0000 7 EAXER JUN	92130 SAN DIEGO 1772 €01MB Steven 00 5782 €01MB Steven 55259-422 4 1756 €040B N 55259-422 4 1758 €040ER 55254-422 4 1758 €0400 H 558423-025 3 1758 €0400 H 8rt ES 00 NEW ★ 0 BUS 7 RES 0 NEW ROSECROFT WAY (04) 92130 SAN DIEGO 11707 €7620 Art 557-5047 4 11707 67620 Art 557	WEALTH CODE 9 X TORREY PINES RD 7902 - 40,0547461 7904 - 607674 7904 - 607674 7905 - 601047 PL 7905 - 601045 PL 7907 - 60046647 PL 7907<	3686 +881L Thummon 600 7 357 6-RAC Hermon 700-27-245 2 356 0-RAC Hermon 700-27-245 2 356 0-RAC Hermon 700-27-245 2 357 6-RAC Hermon 700-27-245 2 358
X ELINCOLN AVE 04/RELIDERATE 00 40 04/RELIDERATE 00 30 04/RELIDERATE 00 30 04/RELIDERATE 00 30 04/RELIDERATE 700/76 700/76 05 76/76 76/76 05 76/76 76/76 06 00 3 06 00 3 06 00 10 06 00 10 07 00 00 10 06 00 10 10 06 00 10 10 06 00 10 10 06 00 10 10 07 10 10 10 07 10 10 10 07 10 10 10 07 10 10 10 07 10 10 10 07 10<	1035 ••••••••••••••••••••••••••••••••••••	11 ■ ALL/EVAN Maters 000 3 2 ≤ KMETOR Anthony 000 3 3 = KERDALL (Atta 000 3 3 = KERDALL (Atta 000 3 3 = KERDALL (Atta 000 3 4 = KLIT Strym 000 3 4 = KLIT Strym 000 3 4 = MASIN Matio 000 3 4 = MARIN Matrix 000 0 4 = MARIN Matrix 000 2 4 = MARIN Matrix 000 0 4 = MARIN Matrix 000 0 4 = MARIN Matrix 000 0 5 = MARIN Matrix 000	13707 #A00X EN Hears 00 3 13717 #FMARD Anton 00 4 13716 #CMARD Anton 858-762-5772 4 13717 #CMARD Anton 858-762-5772 4 13718 #CMARD Anton 858-762-5752 5 13724 #FMLLIPS George 00 3 13724 #FMLLIPS George 00 3 13725 #CMARD Math 858-755-5555 2 13735 GEAMALM John 588-765-5555 2 377 13736 GUARD Karake 8690 377 4 13737 GUARD Endow 00 16 3 13738 GUARD Endow 00 174 3 13740 MCELEY Matalat 00 16 1 13740 MCELEY Matalat 00 16 1 13740 MCELER Baw 00 16 1 13740 MCELER Baw 00 16 1 13745 MCEER Baw	OUCCASE AND Fair & Sessi-Beel Ses	SAN DIEGO WEALTH CODE 3.3 1634 > 10144 E SONAR'S 158-457-469 + 6 HINTRI, DYIMES * CONLY STERDAY 168-457-475 4 CLASSIC ATS INC * CLASSIC ATS INC * CLASSIC CAS INC * CLASSIC STERIARY * OPTICAL ACCESS 168-72-169 4 * OPTICAL ACCESS 168-724-191 4 * SIDDRA TAGAA 198-452-191 # SIDDRA TAGAA 198-452-191
11 ■URT/DD Faile 700-55 €002 5 1 ■URC/DL Pail 700-56 (155 2 7 10 € MCC/DL Pail 700-56 (155 2 7 10 € MCC/DL Pail 700-56 (155 2 7 10 € MCC/DL Pail 700-56 (156 2 7 10 € MCC/	153 • V/02/A Messimum 0.0 4 153 • V/02/A Messimum 0.0 4 154 • V/02/A Messimum 0.0 4 154 • V/02/A Messimum 0.0 4 155 • V/02/A Messimum 0.0 9 155 • V/02/A Messimum 0.0 9 156 • V/02/A Messimum • V/02/A Messimum 0.0 157 • V/02/A Messimum • V/02/A Messimum • V/02/A Messimum 158 • V/02/A Messimum • V/02/A Messimum • V/02/A Messimum 159 • V/02/A Messimum • V/02/A Messimum • V/02/A Messimum 159 • V/02/A Messimum • V/02/A Messimum • V/02/A Messimum 159 • V/02/A Messimum • V/02/A Messimum • V/02/A Messimum 159 • V/02/A Messimum • V/02/A Messimum • V/02/A Messimum <tr< td=""><td>28 ≤ 50,4FFCBL, John 000 3 44 ≤ HELD Mathael 000 4 34 ≤ SHUDE Mathael 000 4 34 ≤ SHUDE Mathael 000 4 34 SHUDER Mathael 000 4 35 SHUDER Mathael 000 3 34 SHUDER Mathael 000 3 34 SHUDES Links 000 3 34 SHUDES Links 000 3 34 SHUDES Links 000 3 34 SHUDES Links 000 3 35 SHUDES SHUDES 000 3 35 SHUDES 000 3 35 SHUDES SHUDES 000 3 35 SHUDES 0000 3 35 SHUDES 000 3 35 SHUDES 000 3 35 SHUDES 0000 3 35 SH</td><td>1376 • HERVAND Mutammad 0.0 1.0 1376 • SLINOS Junt 0.0 +5 1376 • STALLONS 584-221-1381 +6 -6 • CROSSNE 584-221-1381 +6 -6 -6 • CROSSNE 580-2675 -3 -6 -6 1377 • PLOUN-RUINE Name 0.0 4 -6 1377 • CROSSNE 0.0 4 -6 1377 • CHURAND RADURE NO 0.0 4 -6 1377 • CHURAN-SULTEN Road 0.0 4 -6 1377 • CHURAN-SULTEN 0.0 3 -6 1377 • CHURAN-SULTEN 0.0 3 -6 1377 • CHURAN-SULTEN 0.0 4 -5 1376 • MARCA ASART-SCROPE +6 -6 3 -6 1376 • MARCA ASART-SCROPE +6 -6 3 -7 1376 • MARCA ASART-SCROPE +6 -6 3 -7 13760 • MARCA ASART-SCROPE +6 0.0<</td><td>LA JOLLA WEALTH CODE 9 X HIDDEN VALLEY RD 1 MICLENON Kom 854-55-667 2 MICLEON Kom 854-55-667 1 MICLENON Kom 854-567 1 MICLENON Kom 854-567 2 MICLENON Kom 854-567 4 MICLENON Kom 854-567 1 MICLENON Kom 854-567 1 MICLENON Kom 854-6565 1 MICLENON Kom 854-6555 1 MICLENON KOM 855-6555 1 M</td><td>★BLOOM GARY 854-62-792 ★COPENCIC, US8-855-977 ★FORENCIC SESTERS: SCIENCE 184-63-7121 ♥ KOVED.NET K</td></tr<>	28 ≤ 50,4FFCBL, John 000 3 44 ≤ HELD Mathael 000 4 34 ≤ SHUDE Mathael 000 4 34 ≤ SHUDE Mathael 000 4 34 SHUDER Mathael 000 4 35 SHUDER Mathael 000 3 34 SHUDER Mathael 000 3 34 SHUDES Links 000 3 34 SHUDES Links 000 3 34 SHUDES Links 000 3 34 SHUDES Links 000 3 35 SHUDES SHUDES 000 3 35 SHUDES 000 3 35 SHUDES SHUDES 000 3 35 SHUDES 0000 3 35 SHUDES 000 3 35 SHUDES 000 3 35 SHUDES 0000 3 35 SH	1376 • HERVAND Mutammad 0.0 1.0 1376 • SLINOS Junt 0.0 +5 1376 • STALLONS 584-221-1381 +6 -6 • CROSSNE 584-221-1381 +6 -6 -6 • CROSSNE 580-2675 -3 -6 -6 1377 • PLOUN-RUINE Name 0.0 4 -6 1377 • CROSSNE 0.0 4 -6 1377 • CHURAND RADURE NO 0.0 4 -6 1377 • CHURAN-SULTEN Road 0.0 4 -6 1377 • CHURAN-SULTEN 0.0 3 -6 1377 • CHURAN-SULTEN 0.0 3 -6 1377 • CHURAN-SULTEN 0.0 4 -5 1376 • MARCA ASART-SCROPE +6 -6 3 -6 1376 • MARCA ASART-SCROPE +6 -6 3 -7 1376 • MARCA ASART-SCROPE +6 -6 3 -7 13760 • MARCA ASART-SCROPE +6 0.0<	LA JOLLA WEALTH CODE 9 X HIDDEN VALLEY RD 1 MICLENON Kom 854-55-667 2 MICLEON Kom 854-55-667 1 MICLENON Kom 854-567 1 MICLENON Kom 854-567 2 MICLENON Kom 854-567 4 MICLENON Kom 854-567 1 MICLENON Kom 854-567 1 MICLENON Kom 854-6565 1 MICLENON Kom 854-6555 1 MICLENON KOM 855-6555 1 M	★BLOOM GARY 854-62-792 ★COPENCIC, US8-855-977 ★FORENCIC SESTERS: SCIENCE 184-63-7121 ♥ KOVED.NET K
11 CuluNo Cary E 79-07-43-487 50 MO30WELE Intensity 780-278-469 50 AVARCER Intensity 780-78-469 50 AVARCER Intensity 780-78-469 40 AVARCER Intensity 780-78-469 50 AVARCER Intensity 780-78-469 50 AVARCER Intensity 780-746-542 50 AVARCER Intensity 760-746-542 11 DOLANGENCH OC 6 11 DOLANGENCH OC 6 12 DOLANGENCH OC 6 13 BUS 99 <res< td=""> 6 7 FOSE ST 92027 SCONDIDO</res<>	327 = CONSIGNE Feb. 199-747-5221 328 = ALATORE Half 199-235-5911 3 328 = ALATORE Half 199-235-5911 3 321 = REID Honota 000-33 3 X JAMES ST 1 1 D11 EnglosoPALIZ 789-74-521 1 2011 EnglosoPALIZ 789-74-541 5 2011 EnglosoPALIZ 789-74-541 5 2021 = AMER/C Pauline 00 2 2 2021 = AMER/C Pauline 00 2 2 4 2021 = AMER/C Pauline 00 2 2 4 4 5 5 5 5 5 5 5 5 5 5 5 6 5 7 5 2 5 7 5 7 5 7 5 7 5 7 5 7 5 7 5 7 5 7 5 7	MOPFITT Divolpty 760-436-1721 700 00000 1000 1000 1000 1000 1000	★ 1 BUS 41 RES 6 NEW ROSEDOWN PL 92128 SAN DIEGO WEALTH CODE 8 X DEVEREUX RD 17716 + 000 884-051-1586 17716 + 000 884-051-1586 17716 + 000 884-051-1586 17716 + 000 884-051-1586 17716 + 000 884-051-1586 17710 0 COLBAM Robt 1 885-051-1586 17720 COLBAM Robt 1 885-051-1586	14 • • • • • • • • • • • • • • • • • • •	* HOUSE CLASS CUPRE 183-463-3107 4 * RADIFYS GORP 83-463-3107 4 * RADIFYS GORP 83-463-469 2 * SPACE MICRO 883-432-906 4 * TIG VICE FERZON 83-44-46-V07 2 * ZAXIS 83-464-V07
WEALTH CODE 3.1 X E GRAND AVE 6 OLIBED Duriel 790-74-981 9 OLIBERT DURIER 790-74-981 9 OLIBERT DURIER 790-74-981 30 OLIBERT DURIER 790-74-981 401UR No. 790-74-981 790-74-981 50 OLIBERT DURIER 790-74-981 50 OLIBERT DURIER 790-74-981 50 OLIBERT DURIER 790-74-981 60 OLIBERT DURIER 790-74-981 700-74-981 790-74-981 60-74-981 60 OLIBERT DURIER 790-74-981	2849	223 DRURY Juny OO +6 244 MURAY Juny OO 3 244 BURAY Depth OO 3 244 BURAY Depth OO 3 245 BURAY Depth OO 3 246 BURAY Depth OO 4 345 BURAY Depth OO 4 446 BURAY Depth OO 4 410 Antoned Matria TOK-0685 4 10/10-70-685 246 SEXEND Duan OO 1 226 SEXEND Duan OO 1 227 <mrrhels 7<="" sauta="" td=""> Antone Antone OO 0 226 SAUKID Duan OO 0 0 0 226 SAUKID Duan OO 0 <</mrrhels>	1776 EPICOURD Maganet 883-87-705 1776 FEIDERCH-Javet 834-87-1050 1777 CARROLL-Aust 843-87-830-4 1778 EARST Maganet 853-875-830-4 1778 CARROLL-MCM 853-875-830-4 1779 CARROLL-MCM 853-0 1779 CARROLL-MCM 80-0 1779 CARROLL-MCM 90-0 178 MAROLL-MCM 90-00 1164 COX 90-7427 1198 MAROLE-MEM 90-00 1198 CARROLL-MCM 90-00 1198 CARROLL-MCM 90-00	O-MMAGE Loom 1854-487-801 • CAMMAGE 1854-467-1014 • CAMMAGE 1854-467-101 • CAMMAGE 1854-467-101 7865 • HCRE Dama • H	BOT RUMENT ATOM *\$100ELINE 854-546-346 2 X TANSY ST 10451 *ECRESSION 10451 *ECRESSION 854-535-1861 4 10457 *EDICPETIDE 854-657-567 4 *EUCHSTIDE 854-657-567 4 104 *EUCHSTIDE 854-657-567 4 104 *UOUTS FIRE 834-67-567 6 4 *UOUTS FIRE 834-67-567 6 4 *EXERNE COL 834-67-578 6 4 *EXERNE COL 834-67-578 6 4 7
CLERCEMA Domina 780-735-4627 4 LLBA Epidemi 780-727-587 + 6 MATTINEZ Juan H 780-747-487 + 6 MEDIA Flass March 780-747-487 + 6 MEDIA Flass March 780-746 - 6 MEDIA Flass March 780-748 - 6 CHI 21 March 780-748 - 6 CHI 21 March 780-748 - 6 CHI 21 March 790-748 - 6274 - 661 CHI 21 March 790-748 - 6374 - 641 MARCHEZ Juan C 790-748 - 635 - 3 HIGHANO Parbo 790-7745 - 681 - 6 VIADEZ March 790-748 - 605 - 6 VIADEZ March 790-748 - 6 ZENZU (Deppde 790-748 - 614 - 4 ZENZU (Deppde 790-748 - 614 - 4	3334 -0.CPE2.59/wsfm 00 4 3305 -0.CPE2.59/wsfm 769/37/4133 330 3305 -0.CPE3.59/wsfm 700 / 77/4133 330 3305 -0.CPE3.59/wsfm 000 / 1 1 3305 -0.CPE3.59/wsfm 00 / 1 1 3305 -0.CPE3.59/wsfm 0 1 3305 -0.CPE3.59/wsfm 0 1 3305 -0.CPE3.59/wsfm 1 NEW ROSEBAY DR 92024 ENCINITAS VMALTH CODE 4 X TEABERRY ST 117	282 • TOPG.OVAC.Dws/s Ci 3 284 • TOXO Krain B 766-420.714 6 9 285 • TOXO Krain B 766-420.714 6 9 286 • TOXO Krain B 766-420.714 6 9 288 • ROSTRUEZ Pable O - 6 271 • MTMAS Starm O - 6 272 • FELIXT TOX-735-146 2 7 7 274 • FELIXT 760-735-146 2 7 7 8 7 8 7 8 7 8 7 8 7 8 7 8 7 8 7 8 7 8 7 8 7 8 7 8 7 8 7 8 8 7 8 7 8 7 8 7 8 7 8 8 7 8 8 7 8 8 7 8 8 7 8 8 8 7	1114 + HELH William 00 1115 + HELD William 00 + HERD Chail 1167 - TIGAR Ham 00 + HERD Chail 1167 - TIGAR Ham 00 - SAVAWAN Cash 786-233-1033 4 1167 - TIGAR Ham 00 - SAVAWAN Cash 786-233-1034 4 + HERD Chail 1178 - KERSCH Parky 1706-248-248 - HERD Chail 1188 - ALCH Chail 10 - Chail	1711 ■ CESSLEF Debroink 7 180-786-5461 1725 ■ VERT Lenten 000 1726 ■ VERT Lenten 000 1726 ■ VERT Lenten 000 1726 ■ VERT Lenten 000 1737 ■ VORE Renation 000 1738 ■ VORE Renation 000 1736 ■ VORE Renation 000 1737 ■ VORE Renation 000 1738 ■ VORE Renation 000 1740 ■ VORE Renation 1000-100-100-100-100-100-100-100-100-10	10455 \$ 51000 10456 ★ BITTERROOT BS4-481-5885 ★ BITTERROOT BS5-441-1890 2 ★ BITTERROOT BS5-441-1890 4 ★ BITTERROOT BS5-451-0780 BS5-551-0780 ★ PLIA BS5-051-0780 BS5-452-0090 ★ PLIA BS5-052-0090 € ★ PRODUCTS FULS BS5-432-0000 € ★ BITTERROOT BS5-432-0000 €
	COLIN Rene TO 515-073.4 CFL CRUZ Devent 700345.4 640-1 6 COMEZ Rosa 709435.4 640-1 6 COMEZ Rosa 709345.4 709435.4 6 COMEZ Rosa 709345.4 70934.4 70947.4 COMEZ Rosa 70934.4 70947.4 70934.4 70947.4 VARDON Gram 70934.4 709433.4 709433.4 709476.6 70717.4 <td< td=""><td>92130 SAN DIEGO ' WEALTH CODE 5 X CHESTERWOOD PL 451 • 51.2VN R97 00 4 453 • 67.2VN R97 00 4 454 • 67.2VN R97 00 4 455 • 67.2VN R97 00 4 456 • 67.2VN R97 00 4 456 • 67.2VN R97 00 4 457 • 67.2VN R97 00 5 458 • 47.2VN R97 00 5 458 • 47.2VN R97 00 5 477 • 67.2VN R97 00 5 477 • 67.2VN R97 00 5 477 • 67.2VN R97 00 5 477 • 57.2VN R97 00 5 477 00</td><td>WEALTH CODE 8 X ROSEHILL CT X MARY LN 2044 </td><td>X CAMEO DR 5501 +HIGBIS Clyle 5502 +HIGBIS Clyle 5502 +HIGBIS Clyle 5502 +HIGBIS Clyle 5503 +HIGBIS Clyle 5504 +HIGBIS Clyle 5505 +HIGBIS Clyle 5505</td><td>*LLOCILA TIAT' 450 ALAINTEI INC 585-427-4951 6 16477 3 700 ALAINTEI INC 585-427-4951 6 16477 4 700 ALAINTEI INC 585-427-4951 6 16930 4 5171 VICTURAL 585-581-581 0 19575 45171 VICTURAL 585-585-581 0 19575 45171 VICTURAL 585-585-585 0 19633 4 MARCH 585-585-585 0 PRODUCTS INC 585-585-585 0 19633 4 MARCH 585-585 0 19634 4 MARCH 585-585 0 19634 4 MARCH 585-585 0</td></td<>	92130 SAN DIEGO ' WEALTH CODE 5 X CHESTERWOOD PL 451 • 51.2VN R97 00 4 453 • 67.2VN R97 00 4 454 • 67.2VN R97 00 4 455 • 67.2VN R97 00 4 456 • 67.2VN R97 00 4 456 • 67.2VN R97 00 4 457 • 67.2VN R97 00 5 458 • 47.2VN R97 00 5 458 • 47.2VN R97 00 5 477 • 67.2VN R97 00 5 477 • 67.2VN R97 00 5 477 • 67.2VN R97 00 5 477 • 57.2VN R97 00 5 477 00	WEALTH CODE 8 X ROSEHILL CT X MARY LN 2044	X CAMEO DR 5501 +HIGBIS Clyle 5502 +HIGBIS Clyle 5502 +HIGBIS Clyle 5502 +HIGBIS Clyle 5503 +HIGBIS Clyle 5504 +HIGBIS Clyle 5505 +HIGBIS Clyle 5505	*LLOCILA TIAT' 450 ALAINTEI INC 585-427-4951 6 16477 3 700 ALAINTEI INC 585-427-4951 6 16477 4 700 ALAINTEI INC 585-427-4951 6 16930 4 5171 VICTURAL 585-581-581 0 19575 45171 VICTURAL 585-585-581 0 19575 45171 VICTURAL 585-585-585 0 19633 4 MARCH 585-585-585 0 PRODUCTS INC 585-585-585 0 19633 4 MARCH 585-585 0 19634 4 MARCH 585-585 0 19634 4 MARCH 585-585 0

Appendix J

Environmental Lien and Activity Use Limitation Report



The NETR Environmental Lien and AUL Search Report

13860 EL CAMINO REAL SAN DIEGO, CALIFORNIA

Monday, December 14, 2020

Project Number: L20-01277

2055 East Rio Salado Parkway Tempe, Arizona 85281

Telephone: 480-967-6752 Fax: 480-966-9422

ENVIRONMENTAL LIEN AND AUL REPORT

The NETR Environmental LienSearch Report provides results from a search of available current land title records for environmental cleanup liens and other activity and use limitations, such as engineering controls and institutional controls.

A network of professional, trained researchers, following established procedures, uses client supplied property information to:

- search for parcel information and/or legal description;
- search for ownership information;
- research official land title documents recorded at jurisdictional agencies such as recorders' office, registries of deed, county clerks' offices, etc.;
- access a copy of the deed;
- search for environmental encumbering instrument(s) associated with the deed;
- provide a copy of any environmental encumbrance(s) based upon a review of key words in the instrument(s) (title, parties involved and description); and
- provide a copy of the deed or cite documents reviewed;

Thank you for your business

Please contact NETR at 480-967-6752 with any questions or comments

Disclaimer - Copyright and Trademark Notice

This report was prepared for the use of Nationwide Environmental Title Research, and Dudek, exclusively. This report is neither a guarantee of title, a commitment to insure, nor a policy of title insurance. **NO WARRANTY, EXPRESSED OR IMPLIED, IS MADE WHATSOEVER IN CONNECTION WITH THIS REPORT.** Nationwide Environmental Title Research (NETR) specifically disclaims the making of any such warranties, including without limitation, merchantability or fitness for a particular use or purpose. The information contained in this report is retrieved as it is recorded from the various agencies that make it available. The total liability is limited to the fee paid for this report.

Copyright 2006 by Nationwide Environmental Title Research. All rights reserved. Reproduction in any media or format, in whole or in part, of any report or map of Nationwide Environmental Title Research, or its affiliates, is prohibited without prior written permission

NETR and its logos are trademarks of Nationwide Environmental Title Research or its affiliates. All other trademarks used herein are the property of their respective owners.

ENVIRONMENTAL LIEN AND AUL REPORT

The NETR Environmental Lien Search Report is intended to assist in the search for environmental liens filed in land title records.

TARGET PROPERTY INFORMATION

ADDRESS

13860 El Camino Real San Diego, California

RESEARCH SOURCE

Source: San Diego County Assessor San Diego County Recorder

DEED INFORMATION

Type of Instrument: Grant Deed

Grantor: Jack N. Kalaydjian, as Trustee of the Jack N. and Maro J. Kalaydjian Family Trust

Grantee: St. John Garabed Armenian Apostolic Church Trust Fund

Deed Dated: 12/06/2017 Deed Recorded: 12/14/2017 Instrument: 2017-0583372

LEGAL DESCRIPTION

All that certain piece or parcel of land situated and lying in the Northwest Quarter of the Southwest Quarter of Section 7, Township 14 South, Range 3 West of the San Bernardino Principal Meridian, San Diego County, State of California

Assessor's Parcel Number(s): 304-650-37-00

ENVIRONMENTAL LIEN

Environmental Lien: Found \Box Not Found \boxtimes

OTHER ACTIVITY AND USE LIMITATIONS (AULs)

Other AULs: Found ☐ Not Found ⊠

RECORDING REQUESTED BY: Kenneth E. Devore & Associates, APC Attorneys at Law

AND WHEN RECORDED MAIL TO: St. John Garabed Armenian Apostolic Church Trust Fund 4473 30th Street San Diego, CA 92126

DOC# 2017-0583372

Dec 14, 2017 11:12 AM OFFICIAL RECORDS Ernest J. Dronenburg, Jr., SAN DIEGO COUNTY RECORDER FEES: \$21.00 PCOR: YES PAGES: 3

١

SPACE ABOVE FOR RECORDER'S USE

GRANT DEED

Grant Deed (Excluded from Reappraisal under Proposition 13, i.e., Calif. Const. Art. 13A, §1, et. seq.) THE UNDERSIGNED GRANTOR DECLARES UNDER PENALTY OF PERJURY THAT THE FOLLOWING IS TRUE AND CORRECT:

THERE IS NO CONSIDERATION FOR THIS TRANSFER.

There is zero Documentary Transfer Tax due. "This is a gift and the grantor received nothing in return or conveyance by reason of death, R&T 11930."

JACK N. KALAYDJIAN, AS TRUSTEE OF THE JACK N. AND MARO J. KALAYDJIAN FAMILY TRUST, DATED OCTOBER 12, 1983, hereby grants to ST. JOHN GARABED ARMENIAN APOSTOLIC CHURCH TRUST FUND, the following described real property in the City of San Diego, County of San Diego, State of California:

See Exhibit "A" attached hereto and by this reference made a part hereof.

Dated: 12-6-2017

Grantor - Transferor

JACK N. AND MARO J. KALAYDJIAN FAMILY TRUST, DATED OCTOBER 12, 1983

APN: 304-650-37 GRANT DEED

MAIL TAX STATEMENTS TO: St. John Garabed Armenian Apostolic Church Trust Fund, 4473 30th Street, San Diego, CA 92126

Page 1

1

A notary public or other officer completing this certificate verifies only the identity of the individual who signed the document to which this certificate is attached, and not the truthfulness, accuracy, or validity of that document.

State of California County of US Notary Public. On 🚶 2017 before me, personally appeared JACK N. KALAYDJIAN, who proved to me on the basis of satisfactory evidence to be the person(s) whose name(s) is are subscribed to the within instrument and acknowledged to me that (he)she/they executed the same in (his/her/their authorized capacity(ies), and that by his/her/their signature(s) on the instrument the person(s), or the entity upon behalf of which the person(s) acted, executed the instrument.

I certify under PENALTY OF PERJURY under the laws of the State of California that the foregoing paragraph is true and correct.

WITNESS my hand and official seal.

Signature Notary Public

LANA SILVER COMM. #2156060 Notary Public - California Los Angeles County Comm. Expires July 3, 2020

PARCEL B:

THE NORTHERLY 280.00 FEET OF THE WESTERLY 616.00 FEET OF LOT 3 (NORTHWEST QUARTER OF SOUTHWEST QUARTER) OF SECTION 7, TOWNSHIP 14 SOUTH, RANGE 3 WEST, SAN BERNARDINO MERIDIAN, IN THE CITY OF SAN DIEGO, COUNTY OF SAN DIEGO, STATE OF CALIFORNIA, ACCORDING TO OFFICIAL PLAT THEREOF.

PARCEL B1:

AN EASEMENT FOR ROAD OVER PARCEL 2 OF PARCEL MAP NO. 8367, IN THE CITY OF SAN DIEGO, COUNTY OF SAN DIEGO, STATE OF CALIFORNIA, FILED IN THE OFFICE OF THE COUNTY RECORDER OF SAN DIEGO COUNTY, RECORDED FEBRUARY 1, 1979.

EXHIBIT A

Appendix K

Vapor Encroachment Screen Report

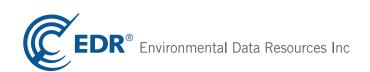
El Camino Senior Housing

13860 El Camino Real San Diego, CA 92130

Inquiry Number: 6298052.2s December 23, 2020

EDR Vapor Encroachment Screen

Prepared using EDR's Vapor Encroachment Worksheet



6 Armstrong Road, 4th floor Shelton, CT 06484 Toll Free: 800.352.0050 www.edrnet.com

TABLE OF CONTENTS

SECTION

PAGE

Executive Summary	ES1
Primary Map	2
Secondary Map	3
Map Findings	4
Record Sources and Currency	GR-1

Thank you for your business. Please contact EDR at 1-800-352-0050 with any questions or comments.

	Disclaimer - Copyright and Trademark Notice
	The EDR Vapor Encroachment Worksheet enables EDR's customers to make certain online modifications that effects maps, text and calculations contained in this Report. As a result, maps, text and calculations contained in this Report may have been so modified. EDR has not taken any action to verify any such modifications, and this report and the findings set forth herein must be read in light of this fact. Environmental Data Resources shall not be responsible for any customer's decision to include or not include in any final report any records determined to be within the relevant minimum search distances.
Т	

This report contains information obtained from a variety of public and other sources reasonably available to Environmental Data Resources, Inc. It cannot be concluded from this Report that coverage information for the target and surrounding properties does not exist from other sources. NO WARRANTY EXPRESSED OR IMPLIED, IS MADE WHATSOEVER IN CONNECTION WITH THIS REPORT. ENVIRONMENTAL DATA RESOURCES, INC. SPECIFICALLY DISCLAIMS THE MAKING OF ANYSUCH WARRANTIES, INCLUDING WITHOUT LIMITATION, MERCHANTABILITY OR FITNESS FOR A PARTICULAR USE OR PURPOSE. ALL RISK IS ASSUMED BY THE USER. IN NO EVENT SHALL ENVIRONMENTAL DATA RESOURCES, INC. BE LIABLE TO ANYONE, WHETHER ARISING OUT OF ERRORS OR OMISSIONS, NEGLIGENCE, ACCIDENT OR ANY OTHER CAUSE, FOR ANY LOSS OR DAMAGE, INCLUDING, WITHOUT LIMITATION, SPECIAL, INCIDENTAL, CONSEQUENTIAL, OR EXEMPLARY DAMAGES.ANY LIABILITY ON THE PART OF ENVIRONMENTAL DATA RESOURCES, INC. IS STRICTLY LIMITED TO A REFUND OF THE AMOUNT PAID FOR THIS REPORT. Purchaser accepts this report "AS IS". Any analyses, estimates, ratings, or risk codes provided in this report are provided for illustrative purposes only, and are not intended to provide, nor should they be interpreted as providing any facts regarding, or prediction or forecast of, any environmental risk for any property. Only a Phase I Environmental Site Assessment performed by an environmental professional can produce information regarding the environmental risk for any property. Additionally, the information provided in this Report is not to be construed as legal advice.

Copyright 2020 by Environmental Data Resources, Inc. All rights reserved. Reproduction in any media or format, in whole or in part, of any report or map of Environmental Data Resources, Inc., or its affiliates, is prohibited without prior written permission.

EDR and its logos (including Sanborn and Sanborn Map) are trademarks of Environmental Data Resources, Inc. or its affiliates. All other trademarks used herein are the property of their respective owners.

A search of available environmental records was conducted by EDR. The report was designed to assist parties seeking to meet the search requirements of the ASTM Standard Practice for Assessment of Vapor Encroachment into Structures on Property Involved in Real Estate Transactions (E 2600).

STANDARD ENVIRONMENTAL RECORDS	Default Area of Concern (Miles)*	property	1/10	> 1/10
Federal NPL site list	1.0	0	0	0
Federal Delisted NPL site list	1.0	0	0	0
Federal CERCLIS list	0.5	0	0	0
Federal CERCLIS NFRAP site list	0.5	0	0	0
Federal RCRA CORRACTS facilities list	1.0	0	0	0
Federal RCRA non-CORRACTS TSD facilities list	0.5	0	0	0
Federal RCRA generators list	0.25	0	0	0
Federal institutional controls / engineering controls registries	0.5	0	0	0
Federal ERNS list	0.001	0	0	-
State- and tribal - equivalent NPL	1.0	0	0	0
State- and tribal - equivalent CERCLIS	1.0	0	0	2
State and tribal landfill and/or solid waste disposal site lists	0.5	0	0	0
State and tribal leaking storage tank lists	0.5	0	0	0
State and tribal registered storage tank lists	0.25	0	0	0
State and tribal institutional control / engineering control registries	not searched	-	-	-
State and tribal voluntary cleanup sites	0.5	0	0	0
State and tribal Brownfields sites	0.5	0	0	0

ADDITIONAL ENVIRONMENTAL RECORDS

Local Brownfield lists	0.5	0	0	0
Local Lists of Landfill / Solid Waste Disposal Sites	0.5	0	0	0
Local Lists of Hazardous waste / Contaminated Sites	1.0	0	0	1
Local Lists of Registered Storage Tanks	0.25	0	0	0
Local Land Records	0.5	0	0	0
Records of Emergency Release Reports	0.5	0	0	0
Other Ascertainable Records	1.0	0	0	2

EDR HIGH RISK HISTORICAL RECORDS

EDR Exclusive Records	1.0	0	0	0	
Exclusive Recovered Govt. Archives	0.001	0	0	-	

EDR RECOVERED GOVERNMENT ARCHIVES

EDR Exclusive Records	1.0	0	0	0	
Exclusive Recovered Govt. Archives	0.001	0	0	-	

*The Default Area of Concern may be adjusted by the environmental professional using experience and professional judgement. Each category may include several databases, and each database may have a different distance. A list of individual databases is provided at the back of this report.

TARGET PROPERTY INFORMATION

ADDRESS

EL CAMINO SENIOR HOUSING 13860 EL CAMINO REAL SAN DIEGO, CA 92130

COORDINATES

Latitude (North):	32.970532 - 32° 58′ 13.913269″
Longitude (West):	117.237739 - 117° 14′ 15.862427″
Elevation:	43 ft. above sea level

SEARCH RESULTS

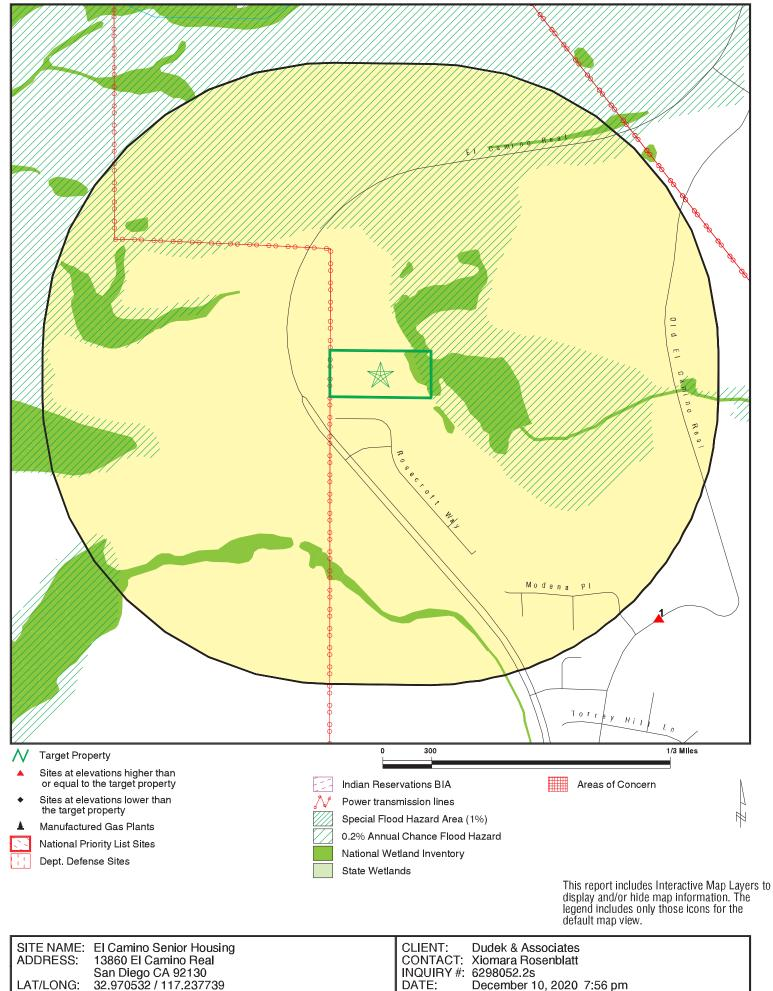
Unmappable (orphan) sites are not considered in the foregoing analysis.

STANDARD ENVIRONMENTAL RECORDS

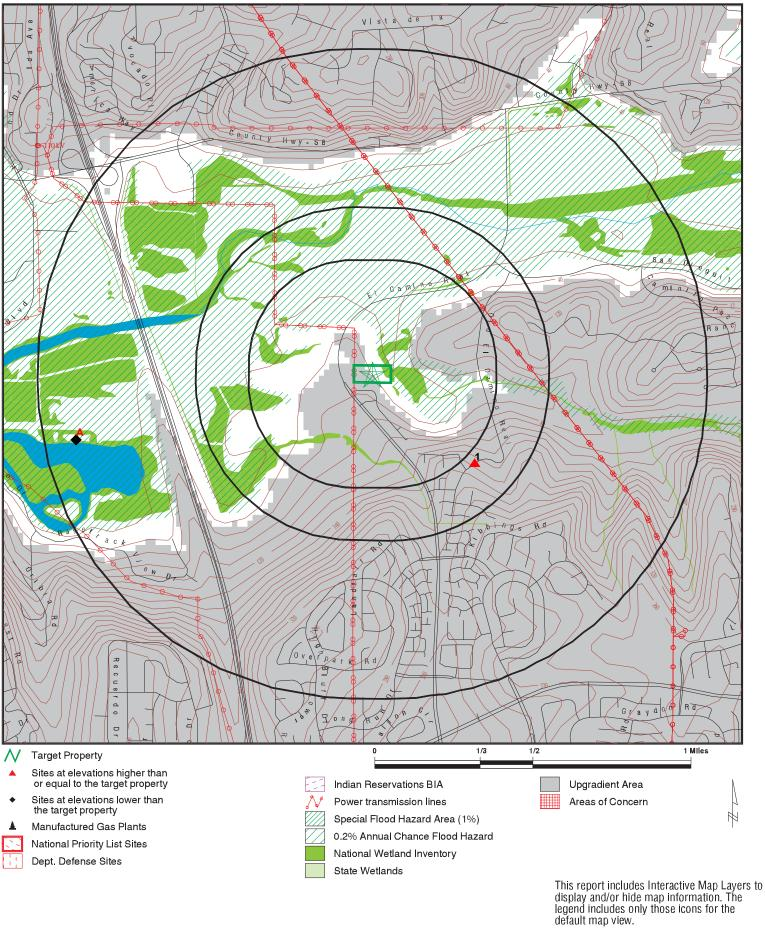
Name SCHOOL SITE NO. 6 ENVIROSTOR: ENVIROSTOR CERS: CERS SCH: SCH	<u>Address</u> OLD EL CAMINO REAL	<u>Dist/Dir</u> 1/3 - 1/2 SE	Map ID ▲ 1	<mark>Page</mark> 8
NAVY DIRIGIBLE ENVIROSTOR: ENVIROSTOR	Not Reported	1/2 - 1 WSW	◆ A2	11
ADDITIONAL ENVIRONMENTAL RECORDS				
Name SCHOOL SITE NO. 6 ENVIROSTOR: ENVIROSTOR CERS: CERS SCH: SCH	<u>Address</u> OLD EL CAMINO REAL	<u>Dist/Dir</u> 1/3 - 1/2 SE	<u>Map ID</u> ▲ 1	<mark>Page</mark> 8
NAVY DIRIGIBLE BASE 5 ORDNANCE MAGAZINES UXO: UXO EDR HIGH RISK HISTORICAL RECORDS	Not Reported	1/2 - 1 WSW	◆ A3	12
Name Not Reported EDR RECOVERED GOVERNMENT ARCHIVES	Address	<u>Dist/Dir</u>	<u>Map ID</u>	Page
Name Not Reported	Address	Dist/Dir	<u>Map ID</u>	Page

TC EXECUTIVE SUMMARY 4

PRIMARY MAP - 6298052.2S



SECONDARY MAP - 6298052.2S



ADDRESS:	13860 El Camino Real San Diego CA 92130	CLIENT: Dudek & Associates CONTACT: Xiomara Rosenblatt INQUIRY #: 6298052.2s DATE: December 10, 2020 7:56 pm
		Copyright © 2020 EDR, Inc. © 2015 TomTom Rel. 2015.

LEGEND

FACILITY NAME FACILITY ADDRI	ESS, CITY, ST, ZIP		EDR SITE ID NUMBER
♦ MAP ID#	Direction Distance Range Relative Elevation	(Distance feet / miles) Feet Above Sea Level	ASTM 2600 Record Sources found in this report. Each database searched has been assigned to one or more categories. For detailed information about categorization, see the section of the report Records Searched and Currency.
Worksheet:			

Comments:

Comments may be added on the online Vapor Encroachment Worksheet.

DATABASE ACRONYM: Applicable categories (A hoverbox with database description).

SCHOOL SITE NO. 6 OLD EL CAMINO REAL, SAN DIEGO, CA, 92130			S107737297
▲ 1	SE 1/3 - 1/2	(1949 ft. / 0.369 mi.)	State- and tribal - equivalent CERCLIS Local Lists of Hazardous waste / Contaminated Sites Other Ascertainable Records
	140 ft. Higher Elevation	183 ft. Above Sea Level	

Worksheet:

Impact on Target Property: VEC does not exist

ENVIROSTOR: State- and tribal - equivalent CERCLIS

Name:	SCHOOL SITE NO. 6
Address:	OLD EL CAMINO REAL
City,State,Zip:	SAN DIEGO, CA 92130
Facility ID:	37010013
Status:	Inactive - Withdrawn
Status Date:	09/22/2000
Site Code:	404136
Site Type:	School Investigation
Site Type Detailed:	School
Acres:	10
NPL:	NO
Regulatory Agencies:	SMBRP
Lead Agency:	SMBRP
Program Manager:	Not Reported
Supervisor:	* Rebecca Chou
Division Branch:	Southern California Schools & Brownfields Outreach
Assembly:	77
Senate:	39
Special Program:	Not Reported
Restricted Use:	NO
Site Mgmt Req:	NONE SPECIFIED
Funding:	School District
Latitude:	32.96639

SCHOOL SITE NO. 6, OLD EL CAMINO REAL, SAN DIEGO, CA 92130 (Continued)

	Longitude:	-117.2321
	APN:	NONE SPECIFIED
	Past Use:	AGRICULTURAL - ROW CROPS
	Potential COC:	NONE SPECIFIED
	Confirmed COC:	NONE SPECIFIED
	Potential Description:	NONE SPECIFIED
	Alias Name:	OLD EL CAMINO REAL
	Alias Type:	Alternate Name
	Alias Name:	SCHOOL SITE NO. 6 (PROPOSED)
	Alias Type:	Alternate Name
	Alias Name:	SOLANA BEACH SD-PROPOSED SCHOOL #6
	Alias Type:	Alternate Name
	Alias Name:	SOLANO BEACH SCHOOL DISTRICT
	Alias Type:	Alternate Name
	Alias Name:	404136
	Alias Type:	Project Code (Site Code)
	Alias Name:	37010013
	Alias Type:	Envirostor ID Number
Com	pleted Info:	
	Completed Area Name:	PROJECT WIDE

PROJECT WIDE Completed Area Name: Completed Sub Area Name: Not Reported Completed Document Type: Cost Recovery Closeout Memo Completed Date: 08/30/2002 Comments: Not Reported PROJECT WIDE Completed Area Name: Completed Sub Area Name: Not Reported Completed Document Type: **Environmental Oversight Agreement** Completed Date: 09/22/2000 Comments: Not Reported Future Area Name: Not Reported Future Sub Area Name: Not Reported Future Document Type: Not Reported Future Due Date: Not Reported Schedule Area Name: Not Reported Schedule Sub Area Name: Not Reported Schedule Document Type: Not Reported Schedule Due Date: Not Reported Schedule Revised Date: Not Reported

SCH: Local Lists of Hazardous waste / Contaminated Sites

Name:	SCHOOL SITE NO. 6
Address:	OLD EL CAMINO REAL
City,State,Zip:	SAN DIEGO, CA 92130
Facility ID:	37010013
Site Type:	School Investigation
Site Type Detail:	School
Site Mgmt. Req.:	NONE SPECIFIED

SCHOOL SITE NO. 6, OLD EL CAMINO REAL, SAN DIEGO, CA 92130 (Continued)

Acres:	10
National Priorities List:	NO
Cleanup Oversight Agencies:	SMBRP
Lead Agency:	SMBRP
Lead Agency Description:	DTSC - Site Cleanup Program
Project Manager:	Not Reported
Supervisor:	* Rebecca Chou
Division Branch:	Southern California Schools & Brownfields Outreach
Site Code:	404136
Assembly:	77
Senate:	39
Special Program Status:	Not Reported
Status:	Inactive - Withdrawn
Status Date:	09/22/2000
Restricted Use:	NO
Funding:	School District
Latitude:	32.96639
Longitude:	-117.2321
APN:	NONE SPECIFIED
Past Use:	AGRICULTURAL - ROW CROPS
Potential COC:	NONE SPECIFIED
Confirmed COC:	NONE SPECIFIED
Potential Description:	NONE SPECIFIED
Alias Name:	OLD EL CAMINO REAL
Alias Type:	Alternate Name
Alias Name:	SCHOOL SITE NO. 6 (PROPOSED)
Alias Type:	Alternate Name
Alias Name:	SOLANA BEACH SD-PROPOSED SCHOOL #6
Alias Type:	Alternate Name
Alias Name:	SOLANO BEACH SCHOOL DISTRICT
Alias Type:	Alternate Name
Alias Name:	404136
Alias Type:	Project Code (Site Code)
Alias Name:	37010013
Alias Type:	Envirostor ID Number
Completed Info:	
Completed Area Name:	PROJECT WIDE

Completed Sub Area Name: Not Reported Completed Document Type: Cost Recovery Closeout Memo Completed Date: 08/30/2002 Comments: Not Reported PROJECT WIDE Completed Area Name: Completed Sub Area Name: Not Reported Completed Document Type: Environmental Oversight Agreement Completed Date: 09/22/2000 Comments: Not Reported Future Area Name: Not Reported Future Sub Area Name: Not Reported

SCHOOL SITE NO. 6, OLD EL CAMINO REAL, SAN DIEGO, CA 92130 (Continued)

Future Document Type:	Not Reported
Future Due Date:	Not Reported
Schedule Area Name:	Not Reported
Schedule Sub Area Name:	Not Reported
Schedule Document Type:	Not Reported
Schedule Due Date:	Not Reported
Schedule Revised Date:	Not Reported

CERS: Other Ascertainable Records

Name:	SCHOOL SITE NO. 6
Address:	OLD EL CAMINO REAL
City,State,Zip:	SAN DIEGO, CA 92130
Site ID:	342765
CERS ID:	37010013
CERS Description:	School Investigation

Affiliation:

Affiliation Type Desc:	Supervisor
Entity Name:	* Rebecca Chou
Entity Title:	Not Reported
Affiliation Address:	Not Reported
Affiliation City:	Not Reported
Affiliation State:	Not Reported
Affiliation Country:	Not Reported
Affiliation Zip:	Not Reported
Affiliation Phone:	Not Reported

NAVY DIRIGIBLE Not Reported, DEL	MAR, CA,		S107736862
	WSW 1/2 - 1	(4713 ft. / 0.893 mi.)	State- and tribal - equivalent CERCLIS
◆ A2	28 ft. Lower Elevation	15 ft. Above Sea Level	

Worksheet:

Impact on Target Property: VEC does not exist

ENVIROSTOR: State- and tribal - equivalent CERCLIS

Name:	NAVY DIRIGIBLE
Address:	Not Reported
City,State,Zip:	DEL MAR, CA
Facility ID:	80000918
Status:	Inactive - Needs Evaluation
Status Date:	07/01/2005
Site Code:	Not Reported
Site Type:	Military Evaluation
Site Type Detailed:	FUDS
Acres:	0
NPL:	NO

NAVY DIRIGIBLE, Not Reported, DEL MAR, CA (Continued)

Regulatory Agencies:	SMBRP		
Lead Agency:	SMBRP		
Program Manager:	Not Reported		
Supervisor:	Douglas Bautista		
Division Branch:	Cleanup Cypress		
Assembly:	78		
Senate:	39		
Special Program:	Not Reported		
Restricted Use:	NO		
Site Mgmt Req:	NONE SPECIFIED		
Funding:	DERA		
Latitude:	32.9675		
Longitude:	-117.2538		
APN:	NONE SPECIFIED		
Past Use:	NONE SPECIFIED		
Potential COC:	NONE SPECIFIED		
Confirmed COC:	NONE SPECIFIED		
Potential Description:	NONE SPECIFIED		
Alias Name:	CA99799FA06000		
Alias Type:	Federal Facility ID		
Alias Name:	J09CA7237		
Alias Type:	INPR		
Alias Name:	80000918		
Alias Type:	Envirostor ID Number		
Completed Info:			
Completed Area Name:	PROJECT WIDE		
Completed Sub Area Name:	Not Reported		

Completed Sub Area Name: Completed Document Type: Completed Date: Comments:	Not Reported Inventory Project Report (INPR) 09/29/1999 Not Reported
Future Area Name:	Not Reported
Future Sub Area Name:	Not Reported
Future Document Type:	Not Reported
Future Due Date:	Not Reported
Schedule Area Name:	Not Reported
Schedule Sub Area Name:	Not Reported
Schedule Document Type:	Not Reported
Schedule Due Date:	Not Reported
Schedule Revised Date:	Not Reported

NAVY DIRIGIBLE BASE 5 ORDNANCE MAGAZINES Not Reported, DEL MAR, CA,		1024714152	
	WSW 1/2 - 1	(4740 ft. / 0.898 mi.)	Other Ascertainable Records
◆ A3	28 ft. Lower Elevation	15 ft. Above Sea Level	

Worksheet:

Impact on Target Property: VEC does not exist

UXO: Other Ascertainable Records

DoD Component:	FUDS
Installation Name:	NAVY DIRIGIBLE BASE
Name:	NAVY DIRIGIBLE BASE 5 ORDNANCE MAGAZINES
Address:	Not Reported
Address 2:	Not Reported
City,State,Zip:	DEL MAR, CA
Site ID:	01OEW
Site Type:	Storage Area
Latitude:	32.967500
Longitude:	-117.253889

St	Acronym	Full Name	Government Agency	Gov Date	Arvl. Date	Active Date	
EN	VIRONMENTAL RECORDS						
	deral NPL site list						
US		National Priority List	EPA	10/28/2020	11/05/2020	11/25/2020	
US	•	Proposed National Priority List Sites	EPA	10/28/2020	11/05/2020	11/25/2020	
US	NPL LIENS	Federal Superfund Liens	EPA	10/15/1991	02/02/1994	03/30/1994	
	deral CERCLIS list						
US	SEMS	Superfund Enterprise Management System	EPA	10/28/2020	11/05/2020	11/25/2020	
	deral RCRA CORRACTS facilities lis						
US	CORRACTS	Corrective Action Report	EPA	06/15/2020	06/22/2020	09/17/2020	
	deral RCRA TSD facilities list						
US	RCRA-TSDF	RCRA - Treatment, Storage and Disposal	Environmental Protection Agency	06/15/2020	06/22/2020	09/18/2020	
	deral RCRA generators list						
US		RCRA - Large Quantity Generators	Environmental Protection Agency	06/15/2020	06/22/2020	09/18/2020	
US		RCRA - Small Quantity Generators	Environmental Protection Agency	06/15/2020	06/22/2020	09/18/2020	
US	RCRA-VSQG	RCRA - Very Small Quantity Generators (Formerly Conditionall	Environmental Protection Agency	06/15/2020	06/22/2020	09/18/2020	
Fea	deral institutional controls / enginee						
US		Land Use Control Information System	Department of the Navy	08/06/2020	08/21/2020	11/11/2020	
	US ENG CONTROLS	Engineering Controls Sites List	Environmental Protection Agency	10/28/2020	11/05/2020	11/18/2020	
US	US INST CONTROLS	Institutional Controls Sites List	Environmental Protection Agency	10/28/2020	11/05/2020	11/18/2020	
	deral ERNS list						
US	ERNS	Emergency Response Notification System	National Response Center, United States Coast	06/15/2020	06/22/2020	09/17/2020	
	te and tribal - equivalent NPL						
CA	RESPONSE	State Response Sites	Department of Toxic Substances Control	07/27/2020	07/27/2020	10/08/2020	
Sta	te and tribal - equivalent CERCLIS						
CA	ENVIROSTOR	EnviroStor Database	Department of Toxic Substances Control	07/27/2020	07/27/2020	10/08/2020	
Sta	te and tribal landfill / solid waste di	isposal					
CA	SWF/LF (SWIS)	Solid Waste Information System	Department of Resources Recycling and Recover	05/11/2020	05/12/2020	07/27/2020	
Sta	State and tribal leaking storage tank lists						
CA	LUST REG 6V	Leaking Underground Storage Tank Case Listing	California Regional Water Quality Control Boa	06/07/2005	06/07/2005	06/29/2005	
CA	LUST REG 5	Leaking Underground Storage Tank Database	California Regional Water Quality Control Boa	07/01/2008	07/22/2008	07/31/2008	
CA	LUST REG 4	Underground Storage Tank Leak List	California Regional Water Quality Control Boa	09/07/2004	09/07/2004	10/12/2004	
CA	LUST REG 3	Leaking Underground Storage Tank Database	California Regional Water Quality Control Boa	05/19/2003	05/19/2003	06/02/2003	
CA	LUST REG 2	Fuel Leak List	California Regional Water Quality Control Boa	09/30/2004	10/20/2004	11/19/2004	
CA	LUST	Leaking Underground Fuel Tank Report (GEOTRACKER)	State Water Resources Control Board	09/08/2020	09/08/2020	11/30/2020	
CA	LUST REG 1	Active Toxic Site Investigation	California Regional Water Quality Control Boa	02/01/2001	02/28/2001	03/29/2001	

St	Acronym	Full Name	Government Agency	Gov Date	Arvl. Date	Active Date
CA	2	Leaking Underground Storage Tanks	California Regional Water Quality Control Boa	02/14/2005	02/15/2005	03/28/2005
CA	LUST REG 9	Leaking Underground Storage Tank Report	California Regional Water Quality Control Boa	03/01/2001	04/23/2001	05/21/2001
CA	LUST REG 6L	Leaking Underground Storage Tank Case Listing	California Regional Water Quality Control Boa	09/09/2003	09/10/2003	10/07/2003
CA	LUST REG 7	Leaking Underground Storage Tank Case Listing	California Regional Water Quality Control Boa	02/26/2004	02/26/2004	03/24/2004
US	INDIAN LUST R10	Leaking Underground Storage Tanks on Indian Land	EPA Region 10	04/14/2020	05/20/2020	08/12/2020
US	INDIAN LUST R1	Leaking Underground Storage Tanks on Indian Land	EPA Region 1	04/29/2020	05/20/2020	08/12/2020
US	INDIAN LUST R4	Leaking Underground Storage Tanks on Indian Land	EPA Region 4	04/14/2020	05/26/2020	08/12/2020
US	INDIAN LUST R5	Leaking Underground Storage Tanks on Indian Land	EPA, Region 5	04/14/2020	05/20/2020	08/12/2020
US	INDIAN LUST R9	Leaking Underground Storage Tanks on Indian Land	Environmental Protection Agency	04/08/2020	05/20/2020	08/12/2020
US	INDIAN LUST R8	Leaking Underground Storage Tanks on Indian Land	EPA Region 8	04/14/2020	05/20/2020	08/12/2020
US	INDIAN LUST R7	Leaking Underground Storage Tanks on Indian Land	EPA Region 7	04/15/2020	05/20/2020	08/12/2020
US	INDIAN LUST R6	Leaking Underground Storage Tanks on Indian Land	EPA Region 6	04/08/2020	05/20/2020	08/12/2020
CA	CPS-SLIC	Statewide SLIC Cases (GEOTRACKER)	State Water Resources Control Board	09/08/2020	09/08/2020	11/30/2020
CA	SLIC REG 1	Active Toxic Site Investigations	California Regional Water Quality Control Boa	04/03/2003	04/07/2003	04/25/2003
CA	SLIC REG 2	Spills, Leaks, Investigation & Cleanup Cost Recovery Listing	Regional Water Quality Control Board San Fran	09/30/2004	10/20/2004	11/19/2004
CA	SLIC REG 3	Spills, Leaks, Investigation & Cleanup Cost Recovery Listing	California Regional Water Quality Control Boa	05/18/2006	05/18/2006	06/15/2006
CA	SLIC REG 4	Spills, Leaks, Investigation & Cleanup Cost Recovery Listing	Region Water Quality Control Board Los Angele	11/17/2004	11/18/2004	01/04/2005
CA	SLIC REG 5	Spills, Leaks, Investigation & Cleanup Cost Recovery Listing	Regional Water Quality Control Board Central	04/01/2005	04/05/2005	04/21/2005
CA	SLIC REG 6V	Spills, Leaks, Investigation & Cleanup Cost Recovery Listing	Regional Water Quality Control Board, Victorv	05/24/2005	05/25/2005	06/16/2005
CA	SLIC REG 6L	SLIC Sites	California Regional Water Quality Control Boa	09/07/2004	09/07/2004	10/12/2004
CA	SLIC REG 7	SLIC List	California Regional Quality Control Board, Co	11/24/2004	11/29/2004	01/04/2005
CA	SLIC REG 8	Spills, Leaks, Investigation & Cleanup Cost Recovery Listing	California Region Water Quality Control Board	04/03/2008	04/03/2008	04/14/2008
CA	SLIC REG 9	Spills, Leaks, Investigation & Cleanup Cost Recovery Listing	California Regional Water Quality Control Boa	09/10/2007	09/11/2007	09/28/2007
Stat	e and tribal registered storage tan	k lists				
	UST	Active UST Facilities	SWRCB	09/08/2020	09/08/2020	11/30/2020
-	UST CLOSURE	Proposed Closure of Underground Storage Tank (UST) Cases	State Water Resources Control Board	09/03/2020	09/08/2020	12/03/2020
CA	MILITARY UST SITES	Military UST Sites (GEOTRACKER)	State Water Resources Control Board	09/08/2020	09/08/2020	11/30/2020
CA	UST MENDOCINO	Mendocino County UST Database	Department of Public Health	05/20/2020	05/20/2020	08/06/2020
CA	AST	Aboveground Petroleum Storage Tank Facilities	California Environmental Protection Agency	07/06/2016	07/12/2016	09/19/2016
US	INDIAN UST R8	Underground Storage Tanks on Indian Land	EPA Region 8	04/14/2020	05/20/2020	08/13/2020
US	INDIAN UST R1	Underground Storage Tanks on Indian Land	EPA, Region 1	04/29/2020	05/20/2020	08/12/2020
US	INDIAN UST R6	Underground Storage Tanks on Indian Land	EPA Region 6	04/08/2020	05/20/2020	08/12/2020
US	INDIAN UST R7	Underground Storage Tanks on Indian Land	EPA Region 7	04/03/2020	05/20/2020	08/12/2020
US	INDIAN UST R9	Underground Storage Tanks on Indian Land	EPA Region 9	04/08/2020	05/20/2020	08/12/2020
US	INDIAN UST R4	Underground Storage Tanks on Indian Land	EPA Region 4	04/14/2020	05/26/2020	08/12/2020
US	INDIAN UST R5	Underground Storage Tanks on Indian Land	EPA Region 5	04/14/2020	05/20/2020	08/12/2020
US	INDIAN UST R10	Underground Storage Tanks on Indian Land	EPA Region 10	04/14/2020	05/20/2020	08/12/2020
	FEMA UST	Underground Storage Tank Listing	FEMA	07/21/2020	09/03/2020	11/25/2020
00				0.72172020	00,00,2020	

St	Acronym	Full Name	Government Agency	Gov Date	Arvl. Date	Active Date	
State and tribal voluntary cleanup sites							
US	INDIAN VCP R1	Voluntary Cleanup Priority Listing	EPA, Region 1	07/27/2015	09/29/2015	02/18/2016	
US	INDIAN VCP R7	Voluntary Cleanup Priority Lisitng	EPA, Region 7	03/20/2008	04/22/2008	05/19/2008	
CA	VCP	Voluntary Cleanup Program Properties	Department of Toxic Substances Control	07/27/2020	07/27/2020	10/08/2020	
Sta	te and tribal Brownfields sites						
CA		Considered Brownfieds Sites Listing	State Water Resources Control Board	06/22/2020	06/22/2020	09/04/2020	
04	or Docordo						
US	er Records CONSENT	Superfund (CERCLA) Consent Decrees	Department of Justice, Consent Decree Library	06/30/2020	07/15/2020	07/21/2020	
	ROD		EPA				
US	-	Records Of Decision		10/28/2020	11/05/2020	11/25/2020	
US	LIENS 2	CERCLA Lien Information	Environmental Protection Agency	10/28/2020	11/05/2020	11/25/2020	
CA	HIST CAL-SITES	Calsites Database	Department of Toxic Substance Control	08/08/2005	08/03/2006	08/24/2006	
US	DEBRIS REGION 9	Torres Martinez Reservation Illegal Dump Site Locations	EPA, Region 9	01/12/2009	05/07/2009	09/21/2009	
CA	SWRCY	Recycler Database	Department of Conservation	09/08/2020		11/30/2020	
CA	CA FID UST	Facility Inventory Database	California Environmental Protection Agency	10/31/1994		09/29/1995	
CA	HIST UST	Hazardous Substance Storage Container Database	State Water Resources Control Board	10/15/1990		02/12/1991	
CA	SAN FRANCISCO AST	Aboveground Storage Tank Site Listing	San Francisco County Department of Public Hea	08/03/2020		10/22/2020	
CA	SWEEPS UST	SWEEPS UST Listing	State Water Resources Control Board	06/01/1994		08/11/2005	
US	COAL ASH DOE	Steam-Electric Plant Operation Data	Department of Energy	12/31/2018		01/15/2020	
US	2020 COR ACTION	2020 Corrective Action Program List	Environmental Protection Agency	09/30/2017		07/20/2018	
US	LEAD SMELTER 2	Lead Smelter Sites	American Journal of Public Health	04/05/2001	10/27/2010	12/02/2010	
US	LEAD SMELTER 1	Lead Smelter Sites	Environmental Protection Agency	10/28/2020	11/05/2020	11/25/2020	
US	PCB TRANSFORMER	PCB Transformer Registration Database	Environmental Protection Agency	09/13/2019	11/06/2019	02/10/2020	
US	COAL ASH EPA	Coal Combustion Residues Surface Impoundments List	Environmental Protection Agency	01/12/2017	03/05/2019	11/11/2019	
US	SCRD DRYCLEANERS	State Coalition for Remediation of Drycleaners Listing	Environmental Protection Agency	01/01/2017	02/03/2017	04/07/2017	
US	US AIRS (AFS)	Aerometric Information Retrieval System Facility Subsystem (EPA	10/12/2016	10/26/2016	02/03/2017	
US	US AIRS MINOR	Air Facility System Data	EPA	10/12/2016	10/26/2016	02/03/2017	
US	US FIN ASSUR	Financial Assurance Information	Environmental Protection Agency	06/15/2020	06/22/2020	09/10/2020	
US	EPA WATCH LIST	EPA WATCH LIST	Environmental Protection Agency	08/30/2013	03/21/2014	06/17/2014	
US	FUSRAP	Formerly Utilized Sites Remedial Action Program	Department of Energy	08/08/2017	09/11/2018	09/14/2018	
US	US HIST CDL	National Clandestine Laboratory Register	Drug Enforcement Administration	03/18/2020	03/19/2020	06/09/2020	
US	Delisted NPL	National Priority List Deletions	EPA	10/28/2020	11/05/2020	11/25/2020	
US	SEMS-ARCHIVE	Superfund Enterprise Management System Archive	EPA	10/28/2020	11/05/2020		
US	RCRA NonGen / NLR	RCRA - Non Generators / No Longer Regulated	Environmental Protection Agency	06/15/2020	06/22/2020	09/18/2020	
US	HMIRS	Hazardous Materials Information Reporting System	U.S. Department of Transportation	06/22/2020	06/23/2020	09/17/2020	
US	DOT OPS	Incident and Accident Data	Department of Transporation, Office of Pipeli	01/02/2020	01/28/2020	04/17/2020	
US	US CDL	Clandestine Drug Labs	Drug Enforcement Administration	03/18/2020		06/09/2020	
US	US BROWNFIELDS	A Listing of Brownfields Sites	Environmental Protection Agency	06/01/2020	06/02/2020	06/09/2020	
US	DOD	Department of Defense Sites	USGS	12/31/2005	11/10/2006	01/11/2007	
US	FEDLAND	Federal and Indian Lands	U.S. Geological Survey			11/06/2019	
US	FEDLAND FUDS			04/02/2018		10/21/2020	
		Formerly Used Defense Sites	U.S. Army Corps of Engineers	08/05/2020			
US	UMTRA	Uranium Mill Tailings Sites	Department of Energy	08/30/2019		01/28/2020	
US		Open Dump Inventory	Environmental Protection Agency	06/30/1985	08/09/2004	09/17/2004	
US	MINES VIOLATIONS	MSHA Violation Assessment Data	DOL, Mine Safety & Health Admi	09/10/2020	09/15/2020	11/20/2020	
US	US MINES	Mines Master Index File	Department of Labor, Mine Safety and Health A	08/04/2020	08/25/2020	11/18/2020	

St	Acronym	Full Name	Government Agency	Gov Date	Arvl. Date	Active Date
US	US MINES 2	Ferrous and Nonferrous Metal Mines Database Listing	USGS	05/06/2020	05/27/2020	08/13/2020
US	US MINES 3	Active Mines & Mineral Plants Database Listing	USGS	04/14/2011	06/08/2011	09/13/2011
US	PRP	Potentially Responsible Parties	EPA	04/27/2020	05/06/2020	06/09/2020
US	TRIS	Toxic Chemical Release Inventory System	EPA	12/31/2018	08/14/2020	11/04/2020
US	TSCA	Toxic Substances Control Act	EPA	12/31/2016	06/17/2020	09/10/2020
US	FTTS	FIFRA/ TSCA Tracking System - FIFRA (Federal Insecticide, Fu	EPA/Office of Prevention, Pesticides and Toxi	04/09/2009	04/16/2009	05/11/2009
US	FTTS INSP	FIFRA/ TSCA Tracking System - FIFRA (Federal Insecticide, Fu	EPA	04/09/2009	04/16/2009	05/11/2009
US	HIST FTTS	FIFRA/TSCA Tracking System Administrative Case Listing	Environmental Protection Agency	10/19/2006	03/01/2007	04/10/2007
US	HIST FTTS INSP	FIFRA/TSCA Tracking System Inspection & Enforcement Case Lis	Environmental Protection Agency	10/19/2006	03/01/2007	04/10/2007
US	SSTS	Section 7 Tracking Systems	EPA	07/20/2020	07/21/2020	10/08/2020
US	ICIS	Integrated Compliance Information System	Environmental Protection Agency	11/18/2016	11/23/2016	02/10/2017
US	PADS	PCB Activity Database System	EPA	10/09/2019	10/11/2019	12/20/2019
US	MLTS	Material Licensing Tracking System	Nuclear Regulatory Commission	08/05/2020	08/10/2020	10/08/2020
US	RADINFO	Radiation Information Database	Environmental Protection Agency	07/01/2019	07/01/2019	09/23/2019
US	FINDS	Facility Index System/Facility Registry System	EPA	09/04/2020	09/15/2020	11/20/2020
US	RAATS	RCRA Administrative Action Tracking System	EPA	04/17/1995	07/03/1995	08/07/1995
US	RMP	Risk Management Plans	Environmental Protection Agency	07/24/2020	08/03/2020	10/21/2020
US	BRS	Biennial Reporting System	EPA/NTIS	12/31/2017	06/22/2020	11/20/2020
US	PWS	Public Water System Data	EPA	12/17/2013	01/09/2014	10/15/2014
US	INDIAN RESERV	Indian Reservations	USGS	12/31/2014	07/14/2015	01/10/2017
US	INDIAN ODI	Report on the Status of Open Dumps on Indian Lands	Environmental Protection Agency	12/31/1998	12/03/2007	01/24/2008
US	IHS OPEN DUMPS	Open Dumps on Indian Land	Department of Health & Human Serivces, Indian	04/01/2014	08/06/2014	01/29/2015
US	ABANDONED MINES	Abandoned Mines	Department of Interior	06/22/2020	06/22/2020	09/10/2020
CA	CA BOND EXP. PLAN	Bond Expenditure Plan	Department of Health Services	01/01/1989	07/27/1994	08/02/1994
ĊA		Clandestine Drug Labs	Department of Toxic Substances Control	06/30/2019	05/28/2020	08/12/2020
ĊA	CHMIRS	California Hazardous Material Incident Report System	Office of Emergency Services	06/30/2020	07/21/2020	10/07/2020
ĊA	CORTESE	"Cortese" Hazardous Waste & Substances Sites List	CAL EPA/Office of Emergency Information	06/22/2020	06/22/2020	09/04/2020
CA	CUPA LIVERMORE-PLEASANTON		Livermore-Pleasanton Fire Department	05/01/2019	05/14/2019	07/17/2019
CA	DEED	Deed Restriction Listing	DTSC and SWRCB	08/31/2020	08/31/2020	11/20/2020
CA	DRYCLEAN SOUTH COAST	South Coast Air Quality Management District Drycleaner Listi	South Coast Air Quality Management District	08/19/2020	08/21/2020	09/04/2020
CA	DRYCLEANERS	Cleaner Facilities	Department of Toxic Substance Control	08/06/2020	08/28/2020	11/17/2020
CA	DRYCLEAN AVAQMD	Antelope Valley Air Quality Management District Drycleaner L	Antelope Valley Air Quality Management Distri	08/25/2020	08/26/2020	11/13/2020
CA	EMI	Emissions Inventory Data	California Air Resources Board	12/31/2018	06/16/2020	08/28/2020
CA	ENF	Enforcement Action Listing	State Water Resoruces Control Board	07/20/2020	07/21/2020	10/07/2020
CA	Financial Assurance 1	Financial Assurance Information Listing	Department of Toxic Substances Control	07/13/2020	07/16/2020	09/29/2020
CA	Financial Assurance 2	Financial Assurance Information Listing	California Integrated Waste Management Board	08/05/2020	08/05/2020	10/23/2020
CA	HAULERS	Registered Waste Tire Haulers Listing	Integrated Waste Management Board	05/28/2020	05/29/2020	08/12/2020
CA	HAZNET	Facility and Manifest Data	California Environmental Protection Agency	12/31/2019	04/15/2020	07/02/2020
CA	HIST CORTESE	Hazardous Waste & Substance Site List	Department of Toxic Substances Control	04/01/2001	01/22/2009	04/08/2009
CA	HWP	EnviroStor Permitted Facilities Listing	Department of Toxic Substances Control	08/17/2020	08/17/2020	11/05/2020
CA	HWT	Registered Hazardous Waste Transporter Database	Department of Toxic Substances Control	07/06/2020	07/07/2020	09/17/2020
CA	ICE	ICĔ	Department of Toxic Subsances Control	08/17/2020	08/17/2020	11/05/2020
CA	LDS	Land Disposal Sites Listing (GEOTRACKER)	State Water Qualilty Control Board	09/08/2020	09/08/2020	11/30/2020
CA	LIENS	Environmental Liens Listing	Department of Toxic Substances Control	08/26/2020	08/28/2020	11/17/2020
CA	MCS	Military Cleanup Sites Listing (GEOTRACKER)	State Water Resources Control Board	09/08/2020	09/08/2020	11/30/2020
CA	MINES	Mines Site Location Listing	Department of Conservation	09/08/2020	09/08/2020	11/30/2020
CA	MWMP	Medical Waste Management Program Listing	Department of Public Health	08/31/2020	08/31/2020	11/20/2020

St	Acronym	Full Name	Government Agency	Gov Date	Arvl. Date	Active Date
CA	NPDES	NPDES Permits Listing	State Water Resources Control Board	08/10/2020	08/10/2020	10/29/2020
CA	PEST LIC	Pesticide Regulation Licenses Listing	Department of Pesticide Regulation	08/31/2020	08/31/2020	11/20/2020
CA	PROC	Certified Processors Database	Department of Conservation	09/08/2020	09/08/2020	12/01/2020
CA	NOTIFY 65	Proposition 65 Records	State Water Resources Control Board	08/21/2020	08/21/2020	08/27/2020
CA	SCH	School Property Evaluation Program	Department of Toxic Substances Control	07/27/2020	07/27/2020	10/08/2020
CA	SPILLS 90	SPILLS90 data from FirstSearch	FirstSearch	06/06/2012	01/03/2013	02/22/2013
CA	TOXIC PITS	Toxic Pits Cleanup Act Sites	State Water Resources Control Board	07/01/1995	08/30/1995	09/26/1995
CA	UIC	UIC Listing	Deaprtment of Conservation	09/08/2020	09/08/2020	12/01/2020
CA	WASTEWATER PITS	Oil Wastewater Pits Listing	RWQCB, Central Valley Region	11/19/2019	01/07/2020	03/09/2020
CA	WDS	Waste Discharge System	State Water Resources Control Board	06/19/2007	06/20/2007	06/29/2007
CA	WIP	Well Investigation Program Case List	Los Angeles Water Quality Control Board	07/03/2009	07/21/2009	08/03/2009
CA	WMUDS/SWAT	Waste Management Unit Database	State Water Resources Control Board	04/01/2000	04/10/2000	05/10/2000
CA	CERS	CalEPA Regulated Site Portal Data	California Environmental Protection Agency	07/20/2020	07/21/2020	10/07/2020
US	DOCKET HWC	Hazardous Waste Compliance Docket Listing	Environmental Protection Agency	05/31/2018	07/26/2018	10/05/2018
CA	HWTS	Hazardous Waste Tracking System	Department of Toxic Substances Control	10/13/2020	10/14/2020	11/03/2020
CA	PROJECT	Project Sites (GEOTRACKER)	State Water Resources Control Board	09/08/2020	09/08/2020	11/30/2020
CA	SAMPLING POINT	Sampling Point ? Public Sites (GEOTRACKER)	State Water Resources Control Board	09/08/2020	09/08/2020	11/30/2020
CA	MILITARY PRIV SITES	Military Privatized Sites (GEOTRACKER)	State Water Resources Control Board	09/08/2020	09/08/2020	11/30/2020
CA	NON-CASE INFO	Non-Case Information Sites (GEOTRACKER)	State Water Resources Control Board	09/08/2020	09/08/2020	11/30/2020
CA	OTHER OIL GAS	Other Oil & Gas Projects Sites (GEOTRACKER)	State Water Resources Control Board	09/08/2020	09/08/2020	11/30/2020
CA	PROD WATER PONDS	Produced Water Ponds Sites (GEOTRACKER)	State Water Resources Control Board	09/08/2020	09/08/2020	11/30/2020
CA	UIC GEO	Underground Injection Control Sites (GEOTRACKER)	State Water Resource Control Board	09/08/2020	09/08/2020	11/30/2020
CA	WELL STIM PROJ	Well Stimulation Project (GEOTRACKER)	State Water Resources Control Board	09/08/2020	09/08/2020	11/30/2020
US	ECHO	Enforcement & Compliance History Information	Environmental Protection Agency	06/27/2020	07/02/2020	09/28/2020
CA	PFAS	PFAS Contamination Site Location Listing	State Water Resources Control Board	09/08/2020	09/08/2020	12/01/2020
US	FUELS PROGRAM	EPA Fuels Program Registered Listing	EPA	08/17/2020	08/17/2020	10/21/2020
CA	CERS HAZ WASTE	CERS HAZ WASTE	CalEPA	07/20/2020	07/21/2020	10/07/2020
CA	CIWQS	California Integrated Water Quality System	State Water Resources Control Board	08/31/2020	08/31/2020	11/20/2020
CA	CERS TANKS	California Environmental Reporting System (CERS) Tanks	California Environmental Protection Agency	07/20/2020	07/21/2020	10/07/2020
CA	WDR	Waste Discharge Requirements Listing	State Water Resources Control Board	09/08/2020	09/08/2020	12/01/2020
US	UXO	Unexploded Ordnance Sites	Department of Defense	12/31/2018	07/02/2020	09/17/2020
US	MINES MRDS	Mineral Resources Data System	USGS	04/06/2018	10/21/2019	10/24/2019
HIS.	FORICAL USE RECORDS					
US	EDR MGP	EDR Proprietary Manufactured Gas Plants	EDR. Inc.			
US	EDR Hist Auto	EDR Exclusive Historical Auto Stations	EDR, Inc.			
US	EDR Hist Cleaner	EDR Exclusive Historical Cleaners	EDR, Inc.			
CA	RGA LF	Recovered Government Archive Solid Waste Facilities List	Department of Resources Recycling and Recover		07/01/2013	01/13/2014
-	RGA LUST	Recovered Government Archive Solid Waste Facilities List Recovered Government Archive Leaking Underground Storage Tan	State Water Resources Control Board		07/01/2013	
CA	NGA LUGI	Recovered Government Archive Leaking Underground Stolage Tan	State Water Resources Control Duaru		07/01/2013	12/30/2013

St	Acronym	Full Name	Government Agency	Gov Date	Arvl. Date	Active Date	
COUNTY RECORDS							
CA		Contaminated Sites	Alameda County Environmental Health Services	01/09/2019	01/11/2019	03/05/2019	
CA	UST ALAMEDA	Underground Tanks	Alameda County Environmental Health Services	06/30/2020	07/01/2020	07/17/2020	
CA	CUPA AMADOR	CUPA Facility List	Amador County Environmental Health	05/18/2020	05/19/2020	06/01/2020	
CA	CUPA BUTTE	CUPA Facility Listing	Public Health Department	04/21/2017	04/25/2017	08/09/2017	
CA	CUPA CALVERAS	CUPA Facility Listing	Calveras County Environmental Health	06/17/2020	06/18/2020	09/02/2020	
CA	CUPA COLUSA	CUPA Facility List	Health & Human Services	04/06/2020	04/23/2020	07/10/2020	
CA	SL CONTRA COSTA	Site List	Contra Costa Health Services Department	07/16/2020	07/22/2020	10/08/2020	
CA	CUPA DEL NORTE	CUPA Facility List	Del Norte County Environmental Health Divisio	06/08/2020	08/13/2020	10/22/2020	
CA	CUPA EL DORADO	CUPA Facility List	El Dorado County Environmental Management Dep	08/13/2020	08/13/2020	10/22/2020	
CA	CUPA FRESNO	CUPA Resources List	Dept. of Community Health	06/30/2020	07/01/2020	09/17/2020	
CA	CUPA GLENN	CUPA Facility List	Glenn County Air Pollution Control District	01/22/2018	01/24/2018	03/14/2018	
CA	CUPA HUMBOLDT	CUPA Facility List	Humboldt County Environmental Health	08/13/2020	08/17/2020	11/05/2020	
CA	CUPA IMPERIAL	CUPA Facility List	San Diego Border Field Office	07/14/2020	07/16/2020	09/29/2020	
CA	CUPA INYO	CUPA Facility List	Inyo County Environmental Health Services	04/02/2018	04/03/2018	06/14/2018	
CA	CUPA KERN	CUPA Facility List	Kern County Public Health	07/28/2020	07/30/2020	10/13/2020	
CA	UST KERN	Underground Storage Tank Sites & Tank Listing	Kern County Environment Health Services Depar	07/28/2020	07/30/2020	10/14/2020	
CA	CUPA KINGS	CUPA Facility List	Kings County Department of Public Health	05/11/2020	05/12/2020	07/27/2020	
CA	CUPA LAKE	CUPA Facility List	Lake County Environmental Health	08/13/2020	08/13/2020	10/23/2020	
CA	CUPA LASSEN	CUPA Facility List	Lassen County Environmental Health	07/31/2020	08/21/2020	11/09/2020	
CA	AOCONCERN	Key Areas of Concerns in Los Angeles County		03/30/2009	03/31/2009	10/23/2009	
CA	HMS LOS ANGELES	HMS: Street Number List	Department of Public Works	07/06/2020	07/10/2020	09/28/2020	
CA	LF LOS ANGELES	List of Solid Waste Facilities	La County Department of Public Works	07/13/2020	07/13/2020	09/29/2020	
CA	LF LOS ANGELES CITY	City of Los Angeles Landfills	Engineering & Construction Division	12/31/2019	08/17/2020	11/05/2020	
CA	LOS ANGELES AST	Active & Inactive AST Inventory	Los Angeles Fire Department	06/01/2019	06/25/2019	08/22/2019	
CA	LOS ANGELES CO LF METHANE	Methane Producing Landfills	Los Angeles County Department of Public Works	04/30/2012	04/17/2019	05/29/2019	
CA	LOS ANGELES HM	Active & Inactive Hazardous Materials Inventory	Los Angeles Fire Department	06/01/2019	06/25/2019	08/22/2019	
CA	LOS ANGELES UST	Active & Inactive UST Inventory	Los Angeles Fire Department	06/01/2019	06/25/2019	08/22/2019	
CA	SITE MIT LOS ANGELES	Site Mitigation List	Community Health Services	03/25/2020	04/14/2020	07/01/2020	
CA	UST EL SEGUNDO	City of El Segundo Underground Storage Tank	City of El Segundo Fire Department	01/21/2017	04/19/2017	05/10/2017	
CA	UST LONG BEACH	City of Long Beach Underground Storage Tank	City of Long Beach Fire Department	04/22/2019	04/23/2019	06/27/2019	
CA	UST TORRANCE	City of Torrance Underground Storage Tank	City of Torrance Fire Department	06/27/2019	07/30/2019	10/02/2019	
CA	CUPA MADERA	CUPA Facility List	Madera County Environmental Health	08/10/2020	08/12/2020	10/23/2020	
CA	UST MARIN	Underground Storage Tank Sites	Public Works Department Waste Management	09/26/2018	10/04/2018	11/02/2018	
CA	CUPA MERCED	CUPA Facility List	Merced County Environmental Health	07/28/2020	07/30/2020	07/31/2020	
CA	CUPA MONO	CUPA Facility List	Mono County Health Department	08/20/2020	08/24/2020	11/09/2020	
CA	CUPA MONTEREY	CUPA Facility Listing	Monterey County Health Department	07/13/2020	07/15/2020	07/31/2020	
CA	LUST NAPA	Sites With Reported Contamination	Napa County Department of Environmental Manag	01/09/2017	01/11/2017	03/02/2017	
CA	UST NAPA	Closed and Operating Underground Storage Tank Sites	Napa County Department of Environmental Manag	09/05/2019	09/09/2019	10/31/2019	
CA	CUPA NEVADA	CUPA Facility List	Community Development Agency	07/29/2020	07/30/2020	10/13/2020	
CA	IND_SITE ORANGE	List of Industrial Site Cleanups	Health Care Agency	06/10/2020	08/03/2020	10/19/2020	
CA	LUST ORANGE	List of Underground Storage Tank Cleanups	Health Care Agency	07/02/2020	08/05/2020	10/23/2020	
CA	UST ORANGE	List of Underground Storage Tank Facilities	Health Care Agency	07/01/2020	08/03/2020	10/19/2020	
CA	MS PLACER	Master List of Facilities	Placer County Health and Human Services	11/24/2020	11/24/2020	11/25/2020	
CA	CUPA PLUMAS	CUPA Facility List	Plumas County Environmental Health	03/31/2019	04/23/2019	06/26/2019	
ĊA	LUST RIVERSIDE	Listing of Underground Tank Cleanup Sites	Department of Environmental Health	10/06/2020	10/07/2020	11/03/2020	

St	Acronym	Full Name	Government Agency	Gov Date	Arvl. Date	Active Date
CA	UST RIVERSIDE	Underground Storage Tank Tank List	Department of Environmental Health	10/06/2020	10/07/2020	11/03/2020
CA	CS SACRAMENTO	Toxic Site Clean-Up List	Sacramento County Environmental Management	02/18/2020	03/31/2020	06/15/2020
CA	ML SACRAMENTO	Master Hazardous Materials Facility List	Sacramento County Environmental Management	02/24/2020	03/31/2020	06/17/2020
CA	CUPA SAN BENITO	CUPA Facility List	San Benito County Environmental Health	08/04/2020	08/05/2020	10/22/2020
CA	PERMITS SAN BERNARDINO	Hazardous Material Permits	San Bernardino County Fire Department Hazardo	08/04/2020	08/05/2020	10/26/2020
CA	HMMD SAN DIEGO	Hazardous Materials Management Division Database	Hazardous Materials Management Division	08/31/2020	08/31/2020	11/23/2020
CA	LF SAN DIEGO	Solid Waste Facilities	Department of Health Services	04/18/2018	04/24/2018	06/19/2018
CA	SAN DIEGO CO LOP	Local Oversight Program Listing	Department of Environmental Health	07/14/2020	07/16/2020	09/29/2020
CA	SAN DIEGO CO SAM	Environmental Case Listing	San Diego County Department of Environmental	03/23/2010	06/15/2010	07/09/2010
CA	CUPA SAN FRANCISCO CO	CUPA Facility Listing	San Francisco County Department of Environmen	08/03/2020	08/05/2020	10/22/2020
CA	LUST SAN FRANCISCO	Local Oversite Facilities	Department Of Public Health San Francisco Cou	09/19/2008	09/19/2008	09/29/2008
CA	UST SAN FRANCISCO	Underground Storage Tank Information	Department of Public Health	08/03/2020	08/05/2020	10/26/2020
CA	UST SAN JOAQUIN	San Joaquin Co. UST	Environmental Health Department	06/22/2018	06/26/2018	07/11/2018
CA	CUPA SAN LUIS OBISPO	CUPA Facility List	San Luis Obispo County Public Health Departme	07/27/2020	08/12/2020	10/26/2020
CA	BI SAN MATEO	Business Inventory	San Mateo County Environmental Health Service	02/20/2020	02/20/2020	04/24/2020
CA	LUST SAN MATEO	Fuel Leak List	San Mateo County Environmental Health Service	03/29/2019	03/29/2019	05/29/2019
CA	CUPA SANTA BARBARA	CUPA Facility Listing	Santa Barbara County Public Health Department	09/08/2011	09/09/2011	10/07/2011
CA	CUPA SANTA CLARA	Cupa Facility List	Department of Environmental Health	08/20/2020	08/20/2020	11/09/2020
CA	HIST LUST SANTA CLARA	HIST LUST - Fuel Leak Site Activity Report	Santa Clara Valley Water District	03/29/2005	03/30/2005	04/21/2005
CA	LUST SANTA CLARA	LOP Listing	Department of Environmental Health	03/03/2014	03/05/2014	03/18/2014
CA	SAN JOSE HAZMAT	Hazardous Material Facilities	City of San Jose Fire Department	07/30/2020	07/31/2020	10/16/2020
CA	CUPA SANTA CRUZ	CUPA Facility List	Santa Cruz County Environmental Health	01/21/2017	02/22/2017	05/23/2017
CA	CUPA SHASTA	CUPA Facility List	Shasta County Department of Resource Manageme	06/15/2017	06/19/2017	08/09/2017
CA	LUST SOLANO	Leaking Underground Storage Tanks	Solano County Department of Environmental Man	06/04/2019	06/06/2019	08/13/2019
CA	UST SOLANO	Underground Storage Tanks	Solano County Department of Environmental Man	08/25/2020	08/26/2020	09/16/2020
CA	CUPA SONOMA	Cupa Facility List	County of Sonoma Fire & Emergency Services De	07/07/2020	07/08/2020	09/25/2020
CA	LUST SONOMA	Leaking Underground Storage Tank Sites	Department of Health Services	07/01/2020	07/02/2020	09/17/2020
CA	CUPA STANISLAUS	CUPA Facility List	Stanislaus County Department of Ennvironmenta	02/04/2020	02/05/2020	04/15/2020
CA	UST SUTTER	Underground Storage Tanks	Sutter County Environmental Health Services	08/25/2020	08/26/2020	11/17/2020
CA	CUPA TEHAMA	CUPA Facility List	Tehama County Department of Environmental Hea	08/11/2020	08/12/2020	10/26/2020
CA	CUPA TRINITY	CUPA Facility List	Department of Toxic Substances Control	07/14/2020	07/16/2020	09/29/2020
CA	CUPA TULARE	CUPA Facility List	Tulare County Environmental Health Services D	08/06/2020	08/06/2020	10/26/2020
CA	CUPA TUOLUMNE	CUPA Facility List	Divison of Environmental Health	04/23/2018	04/25/2018	06/25/2018
CA	BWT VENTURA	Business Plan, Hazardous Waste Producers, and Operating Unde	Ventura County Environmental Health Division	07/10/2020	07/22/2020	10/08/2020
CA	LF VENTURA	Inventory of Illegal Abandoned and Inactive Sites	Environmental Health Division	12/01/2011	12/01/2011	01/19/2012
CA	LUST VENTURA	Listing of Underground Tank Cleanup Sites	Environmental Health Division	05/29/2008	06/24/2008	07/31/2008
CA	MED WASTE VENTURA	Medical Waste Program List	Ventura County Resource Management Agency	07/10/2020	07/22/2020	10/07/2020
CA	UST VENTURA	Underground Tank Closed Sites List	Environmental Health Division	08/26/2020	09/08/2020	12/01/2020
CA	UST YOLO	Underground Storage Tank Comprehensive Facility Report	Yolo County Department of Health	06/23/2020	06/29/2020	09/15/2020
CA	CUPA YUBA	CUPA Facility List	Yuba County Environmental Health Department	08/06/2020	08/07/2020	10/26/2020

St Acronym Full Name

Government Agency

Gov Date Arvl. Date Active Date

STREET AND ADDRESS INFORMATION

© 2015 TomTom North America, Inc. All rights reserved. This material is proprietary and the subject of copyright protection and other intellectual property rights owned by or licensed to Tele Atlas North America, Inc. The use of this material is subject to the terms of a license agreement. You will be held liable for any unauthorized copying or disclosure of this material.