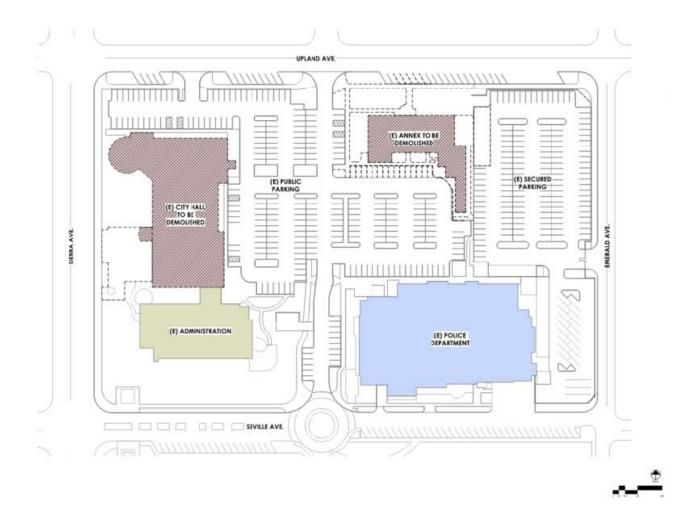
## **APPENDICES**



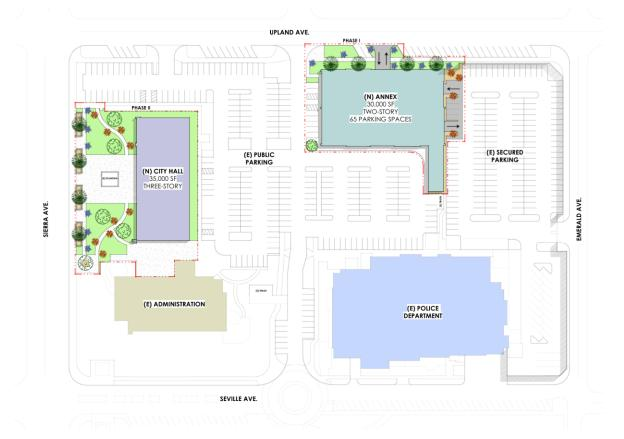
## APPENDIX A PROJECT PLANS





























#### **APPENDIX B**

CalEEMod INPUT AND RESULTS FOR AIR QUALITY ANALYSIS



## 7230-Phase I Detailed Report

#### Table of Contents

- 1. Basic Project Information
  - 1.1. Basic Project Information
  - 1.2. Land Use Types
  - 1.3. User-Selected Emission Reduction Measures by Emissions Sector
- 2. Emissions Summary
  - 2.1. Construction Emissions Compared Against Thresholds
  - 2.2. Construction Emissions by Year, Unmitigated
  - 2.3. Construction Emissions by Year, Mitigated
  - 2.4. Operations Emissions Compared Against Thresholds
  - 2.5. Operations Emissions by Sector, Unmitigated
  - 2.6. Operations Emissions by Sector, Mitigated
- 3. Construction Emissions Details
  - 3.1. Site Demolition (2023) Unmitigated
  - 3.2. Site Demolition (2023) Mitigated

- 3.3. Site Demolition (2024) Unmitigated
- 3.4. Site Demolition (2024) Mitigated
- 3.5. Site Prep (2023) Unmitigated
- 3.6. Site Prep (2023) Mitigated
- 3.7. Site Prep (2024) Unmitigated
- 3.8. Site Prep (2024) Mitigated
- 3.9. Grading (2024) Unmitigated
- 3.10. Grading (2024) Mitigated
- 3.11. Building Shell and Core (2024) Unmitigated
- 3.12. Building Shell and Core (2024) Mitigated
- 3.13. Building Shell and Core (2025) Unmitigated
- 3.14. Building Shell and Core (2025) Mitigated
- 3.15. Foundation (2024) Unmitigated
- 3.16. Foundation (2024) Mitigated
- 3.17. Building Interior (2024) Unmitigated
- 3.18. Building Interior (2024) Mitigated
- 3.19. Building Interior (2025) Unmitigated

- 3.20. Building Interior (2025) Mitigated
- 3.21. Underground Building Utilities (wet and dry) (2024) Unmitigated
- 3.22. Underground Building Utilities (wet and dry) (2024) Mitigated
- 4. Operations Emissions Details
  - 4.1. Mobile Emissions by Land Use
    - 4.1.1. Unmitigated
    - 4.1.2. Mitigated
  - 4.2. Energy
    - 4.2.1. Electricity Emissions By Land Use Unmitigated
    - 4.2.2. Electricity Emissions By Land Use Mitigated
    - 4.2.3. Natural Gas Emissions By Land Use Unmitigated
    - 4.2.4. Natural Gas Emissions By Land Use Mitigated
  - 4.3. Area Emissions by Source
    - 4.3.1. Unmitigated
    - 4.3.2. Mitigated
  - 4.4. Water Emissions by Land Use
    - 4.4.1. Unmitigated

- 4.4.2. Mitigated
- 4.5. Waste Emissions by Land Use
  - 4.5.1. Unmitigated
  - 4.5.2. Mitigated
- 4.6. Refrigerant Emissions by Land Use
  - 4.6.1. Unmitigated
  - 4.6.2. Mitigated
- 4.7. Offroad Emissions By Equipment Type
  - 4.7.1. Unmitigated
  - 4.7.2. Mitigated
- 4.8. Stationary Emissions By Equipment Type
  - 4.8.1. Unmitigated
  - 4.8.2. Mitigated
- 4.9. User Defined Emissions By Equipment Type
  - 4.9.1. Unmitigated
  - 4.9.2. Mitigated
- 4.10. Soil Carbon Accumulation By Vegetation Type

- 4.10.1. Soil Carbon Accumulation By Vegetation Type Unmitigated
- 4.10.2. Above and Belowground Carbon Accumulation by Land Use Type Unmitigated
- 4.10.3. Avoided and Sequestered Emissions by Species Unmitigated
- 4.10.4. Soil Carbon Accumulation By Vegetation Type Mitigated
- 4.10.5. Above and Belowground Carbon Accumulation by Land Use Type Mitigated
- 4.10.6. Avoided and Sequestered Emissions by Species Mitigated
- 5. Activity Data
  - 5.1. Construction Schedule
  - 5.2. Off-Road Equipment
    - 5.2.1. Unmitigated
    - 5.2.2. Mitigated
  - 5.3. Construction Vehicles
    - 5.3.1. Unmitigated
    - 5.3.2. Mitigated
  - 5.4. Vehicles
    - 5.4.1. Construction Vehicle Control Strategies
  - 5.5. Architectural Coatings

- 5.6. Dust Mitigation
  - 5.6.1. Construction Earthmoving Activities
  - 5.6.2. Construction Earthmoving Control Strategies
- 5.7. Construction Paving
- 5.8. Construction Electricity Consumption and Emissions Factors
- 5.9. Operational Mobile Sources
  - 5.9.1. Unmitigated
  - 5.9.2. Mitigated
- 5.10. Operational Area Sources
  - 5.10.1. Hearths
    - 5.10.1.1. Unmitigated
    - 5.10.1.2. Mitigated
  - 5.10.2. Architectural Coatings
  - 5.10.3. Landscape Equipment
  - 5.10.4. Landscape Equipment Mitigated
- 5.11. Operational Energy Consumption
  - 5.11.1. Unmitigated

- 5.11.2. Mitigated
- 5.12. Operational Water and Wastewater Consumption
  - 5.12.1. Unmitigated
  - 5.12.2. Mitigated
- 5.13. Operational Waste Generation
  - 5.13.1. Unmitigated
  - 5.13.2. Mitigated
- 5.14. Operational Refrigeration and Air Conditioning Equipment
  - 5.14.1. Unmitigated
  - 5.14.2. Mitigated
- 5.15. Operational Off-Road Equipment
  - 5.15.1. Unmitigated
  - 5.15.2. Mitigated
- 5.16. Stationary Sources
  - 5.16.1. Emergency Generators and Fire Pumps
  - 5.16.2. Process Boilers
- 5.17. User Defined

- 5.18. Vegetation
  - 5.18.1. Land Use Change
    - 5.18.1.1. Unmitigated
    - 5.18.1.2. Mitigated
  - 5.18.1. Biomass Cover Type
    - 5.18.1.1. Unmitigated
    - 5.18.1.2. Mitigated
  - 5.18.2. Sequestration
    - 5.18.2.1. Unmitigated
    - 5.18.2.2. Mitigated
- 6. Climate Risk Detailed Report
  - 6.1. Climate Risk Summary
  - 6.2. Initial Climate Risk Scores
  - 6.3. Adjusted Climate Risk Scores
  - 6.4. Climate Risk Reduction Measures
- 7. Health and Equity Details
  - 7.1. CalEnviroScreen 4.0 Scores

- 7.2. Healthy Places Index Scores
- 7.3. Overall Health & Equity Scores
- 7.4. Health & Equity Measures
- 7.5. Evaluation Scorecard
- 7.6. Health & Equity Custom Measures
- 8. User Changes to Default Data

## 1. Basic Project Information

### 1.1. Basic Project Information

Data Field	Value
Project Name	7230-Phase I
Construction Start Date	3/1/2024
Operational Year	2025
Lead Agency	_
Land Use Scale	Project/site
Analysis Level for Defaults	County
Windspeed (m/s)	2.80
Precipitation (days)	6.40
Location	8353 Sierra Ave., Fontana, CA 92335, USA
County	San Bernardino-South Coast
City	Fontana
Air District	South Coast AQMD
Air Basin	South Coast
TAZ	5320
EDFZ	10
Electric Utility	Southern California Edison
Gas Utility	Southern California Gas
App Version	2022.1.1.20

## 1.2. Land Use Types

Land Use Subtype	Size	Unit	Lot Acreage	Building Area (sq ft)	Landscape Area (sq	Special Landscape	Population	Description
					ft)	Area (sq ft)		

Government Office	82.8	1000sqft	1.90	31,500	11,625	_	_	_
Government Onice	02.0	10003411	1.50	31,300	11,020			
Building								
Dallaling								

#### 1.3. User-Selected Emission Reduction Measures by Emissions Sector

Sector	#	Measure Title
Construction	C-13	Use Low-VOC Paints for Construction
Transportation	T-31-A*	Locate Project in Area with High Destination Accessibility
Transportation	T-33*	Locate Project near Bike Path/Bike Lane
Transportation	T-34*	Provide Bike Parking
Transportation	T-35*	Provide Tra c Calming Measures
Area Sources	AS-1	Use Low-VOC Cleaning Supplies
Area Sources	AS-2	Use Low-VOC Paints

<sup>\*</sup> Qualitative or supporting measure. Emission reductions not included in the mitigated emissions results.

## 2. Emissions Summary

#### 2.1. Construction Emissions Compared Against Thresholds

Un/Mit.	TOG	ROG	NOx	со	SO2	PM10E	PM10D	PM10T	PM2.5E	PM2.5D	PM2.5T	BCO2	NBCO2	CO2T	CH4	N2O	R	CO2e
Daily, Summer (Max)	_	_	_	_	_	_	_	_	_	_	_	_	_	_	_	_	_	_
Unmit.	2.79	2.33	22.2	30.5	0.05	0.88	0.18	1.05	0.81	0.04	0.85	_	5,238	5,238	0.22	0.07	1.03	5,265
Mit.	2.79	2.33	22.2	30.5	0.05	0.88	0.18	1.05	0.81	0.04	0.85	_	5,238	5,238	0.22	0.07	1.03	5,265
% Reduced	_	_	_	_	_	_	_	_	_	_	_	_	_	_	_	_	_	_
Daily, Winter (Max)	_	_	_	_	_	_	_	_	_	_	_	_	_	_	_	_	_	_

Unmit.	36.1	35.6	31.2	65.8	0.07	1.35	1.05	2.29	1.24	0.19	1.32	_	7,208	7,208	0.30	0.12	0.06	7,242
Mit.	36.1	35.6	31.2	65.8	0.07	1.35	1.05	2.29	1.24	0.19	1.32	_	7,208	7,208	0.30	0.12	0.06	7,242
% Reduced	_	_	_	_	_	_	_	_	_	_	_	_	_	_	_	_	_	_
Average Daily (Max)	_	_	_	_	_	_	_	_	_	_	_	_	_	_	_	_	_	_
Unmit.	2.08	2.05	15.8	21.9	0.03	0.64	0.19	0.83	0.59	0.04	0.63	_	3,723	3,723	0.16	0.05	0.36	3,742
Mit.	2.08	2.05	15.8	21.9	0.03	0.64	0.19	0.83	0.59	0.04	0.63	_	3,723	3,723	0.16	0.05	0.36	3,742
% Reduced	_	_	_	_	_	_	_	_	_	_	_	_	_	_	_	_	_	_
Annual (Max)	_	_	_	_	_	_	_	_	_	_	_	_	_	_	-	_	_	_
Unmit.	0.38	0.37	2.89	3.99	0.01	0.12	0.03	0.15	0.11	0.01	0.12	_	616	616	0.03	0.01	0.06	620
Mit.	0.38	0.37	2.89	3.99	0.01	0.12	0.03	0.15	0.11	0.01	0.12	_	616	616	0.03	0.01	0.06	620
% Reduced	_	_	_	_	_	_	_	_	_	-	_	_	_	_	-	_	_	_

## 2.2. Construction Emissions by Year, Unmitigated

Year	TOG	ROG	NOx	со	SO2	PM10E	PM10D	PM10T	PM2.5E	PM2.5D	PM2.5T	BCO2	NBCO2	CO2T	CH4	N2O	R	CO2e
Daily - Summer (Max)	_	_	_	_	_	_	_	_	_	_	_	_	_	_	_	_	_	_
2024	2.79	2.33	22.2	30.5	0.05	0.88	0.18	1.05	0.81	0.04	0.85	_	5,238	5,238	0.22	0.07	1.03	5,265
Daily - Winter (Max)	_	_	_	_	_	_	_	_	_	_	_	_	_	_	_	_	_	
2023	36.1	35.6	16.1	65.8	0.03	1.24	1.05	2.29	1.04	0.19	1.23	_	3,841	3,841	0.20	0.12	0.06	3,883
2024	36.0	35.5	31.2	65.6	0.07	1.35	1.05	2.23	1.24	0.19	1.32	_	7,208	7,208	0.30	0.12	0.06	7,242
2025	2.60	8.02	20.6	30.3	0.05	0.76	0.20	0.97	0.70	0.05	0.75	_	5,249	5,249	0.22	0.07	0.03	5,275

Average Daily	_	_	_	_	_	_	_	_	_	_	_	_	_	_	_	_	_	_
2023	0.50	0.49	0.28	0.96	< 0.005	0.02	0.03	0.05	0.02	0.01	0.02	_	72.4	72.4	< 0.005	< 0.005	0.03	73.7
2024	2.08	2.05	15.8	21.9	0.03	0.64	0.19	0.83	0.59	0.04	0.63	_	3,723	3,723	0.16	0.05	0.36	3,742
2025	0.03	0.09	0.24	0.36	< 0.005	0.01	< 0.005	0.01	0.01	< 0.005	0.01	_	61.7	61.7	< 0.005	< 0.005	0.01	62.0
Annual	_	_	_	_	_	_	_	_	_	_	_	_	_	_	_	_	_	_
2023	0.09	0.09	0.05	0.18	< 0.005	< 0.005	0.01	0.01	< 0.005	< 0.005	< 0.005	_	12.0	12.0	< 0.005	< 0.005	< 0.005	12.2
2024	0.38	0.37	2.89	3.99	0.01	0.12	0.03	0.15	0.11	0.01	0.12	_	616	616	0.03	0.01	0.06	620
2025	0.01	0.02	0.04	0.06	< 0.005	< 0.005	< 0.005	< 0.005	< 0.005	< 0.005	< 0.005	_	10.2	10.2	< 0.005	< 0.005	< 0.005	10.3

## 2.3. Construction Emissions by Year, Mitigated

Year	TOG	ROG	NOx	СО	SO2	PM10E	PM10D	PM10T	PM2.5E	PM2.5D	PM2.5T	BCO2	NBCO2	CO2T	CH4	N2O	R	CO2e
Daily - Summer (Max)	_	-	-	-	-	-	_	-	_	_	_	-	-	-	_	-	_	_
2024	2.79	2.33	22.2	30.5	0.05	0.88	0.18	1.05	0.81	0.04	0.85	_	5,238	5,238	0.22	0.07	1.03	5,265
Daily - Winter (Max)	_	_	_	_	_	_	_	_	_	_	_	_	_	_	_	_	_	_
2023	36.1	35.6	16.1	65.8	0.03	1.24	1.05	2.29	1.04	0.19	1.23	_	3,841	3,841	0.20	0.12	0.06	3,883
2024	36.0	35.5	31.2	65.6	0.07	1.35	1.05	2.23	1.24	0.19	1.32	_	7,208	7,208	0.30	0.12	0.06	7,242
2025	2.60	8.02	20.6	30.3	0.05	0.76	0.20	0.97	0.70	0.05	0.75	_	5,249	5,249	0.22	0.07	0.03	5,275
Average Daily	_	_	_	_	_	_	_	_	_	_	_	_	_	_	_	_	_	_
2023	0.50	0.49	0.28	0.96	< 0.005	0.02	0.03	0.05	0.02	0.01	0.02	_	72.4	72.4	< 0.005	< 0.005	0.03	73.7
2024	2.08	2.05	15.8	21.9	0.03	0.64	0.19	0.83	0.59	0.04	0.63	_	3,723	3,723	0.16	0.05	0.36	3,742
2025	0.03	0.09	0.24	0.36	< 0.005	0.01	< 0.005	0.01	0.01	< 0.005	0.01	_	61.7	61.7	< 0.005	< 0.005	0.01	62.0
Annual	_	_	_	_	_	_	_	_	_	_	_	_	_	_	_	_	_	_

2023	0.09	0.09	0.05	0.18	< 0.005	< 0.005	0.01	0.01	< 0.005	< 0.005	< 0.005	_	12.0	12.0	< 0.005	< 0.005	< 0.005	12.2
2024	0.38	0.37	2.89	3.99	0.01	0.12	0.03	0.15	0.11	0.01	0.12	_	616	616	0.03	0.01	0.06	620
2025	0.01	0.02	0.04	0.06	< 0.005	< 0.005	< 0.005	< 0.005	< 0.005	< 0.005	< 0.005	_	10.2	10.2	< 0.005	< 0.005	< 0.005	10.3

## 2.4. Operations Emissions Compared Against Thresholds

Un/Mit.	TOG	ROG	NOx	СО	SO2	PM10E	PM10D	PM10T	PM2.5E	PM2.5D	PM2.5T	BCO2	NBCO2	CO2T	CH4	N2O	R	CO2e
Daily, Summer (Max)	_	_	_	_	_	_	_	_	_	_	_	_	_	_	_	_	-	_
Unmit.	8.72	8.61	7.51	70.3	0.17	0.13	14.1	14.2	0.13	3.57	3.70	73.0	18,159	18,231	8.24	0.85	63.0	18,753
Mit.	8.72	8.55	7.51	70.3	0.17	0.13	14.1	14.2	0.13	3.57	3.70	73.0	18,159	18,231	8.24	0.85	63.0	18,753
% Reduced	_	1%	_	-	_	_	_	_	_	_	_	_	_	_	_	_	_	_
Daily, Winter (Max)	_	_	_	_	_	_	_	_	_	_	_	_	_	_	-	_	_	-
Unmit.	7.93	7.82	8.04	57.6	0.16	0.13	14.1	14.2	0.12	3.57	3.70	73.0	17,091	17,164	8.27	0.87	1.71	17,632
Mit.	7.93	7.77	8.04	57.6	0.16	0.13	14.1	14.2	0.12	3.57	3.70	73.0	17,091	17,164	8.27	0.87	1.71	17,632
% Reduced	_	1%	_	_	_	_	_	_	_	_	_	_	_	_	_	_	_	_
Average Daily (Max)	_	_	_	_	_	_	_	_	_	_	_	_	_	_	-	_	_	-
Unmit.	5.80	5.91	5.92	43.7	0.11	0.10	10.0	10.1	0.09	2.54	2.64	73.0	12,685	12,758	8.04	0.65	19.5	13,173
Mit.	5.80	5.86	5.92	43.7	0.11	0.10	10.0	10.1	0.09	2.54	2.64	73.0	12,685	12,758	8.04	0.65	19.5	13,173
% Reduced	_	1%	_	_	_	_	_	_	_	_	_	_	_	_	_	_	_	<u> </u>
Annual (Max)	_	_	_	_	_	_	_	_	_	_	_	_	_	_	_	_	_	<u> </u>
Unmit.	1.06	1.08	1.08	7.97	0.02	0.02	1.83	1.84	0.02	0.46	0.48	12.1	2,100	2,112	1.33	0.11	3.23	2,181

Mit. 1.06 1.07 1.08 7.97 0.02 0.02 1.83 1.84 0.02	0.46         0.48         12.1         2,100         2,112         1.33         0.11         3.23         2
% — 1% — — — — — — — — Reduced	-

### 2.5. Operations Emissions by Sector, Unmitigated

Sector	TOG	ROG	NOx	СО	SO2	PM10E	PM10D	PM10T	PM2.5E	PM2.5D	PM2.5T	BCO2	NBCO2	CO2T	CH4	N2O	R	CO2e
Daily, Summer (Max)	_	_	_	_	_	_	_	_	_	_	_	_	_	_	_	_	_	_
Mobile	8.45	7.65	7.26	68.8	0.16	0.11	14.1	14.2	0.11	3.57	3.68	_	16,910	16,910	0.78	0.76	63.0	17,220
Area	0.24	0.94	0.01	1.37	< 0.005	< 0.005	_	< 0.005	< 0.005	_	< 0.005	_	5.63	5.63	< 0.005	< 0.005	_	5.65
Energy	0.03	0.01	0.23	0.20	< 0.005	0.02	_	0.02	0.02	_	0.02	_	1,078	1,078	0.07	0.01	_	1,082
Water	_	_	_	_	_	_	_	_	_	_	_	31.5	165	196	3.24	0.08	_	300
Waste	_	_	_	_	_	_	_	_	_	_	_	41.5	0.00	41.5	4.15	0.00	_	145
Refrig.	_	_	_	_	_	_	_	_	_	_	_	_	_	_	_	_	0.08	0.08
Total	8.72	8.61	7.51	70.3	0.17	0.13	14.1	14.2	0.13	3.57	3.70	73.0	18,159	18,231	8.24	0.85	63.0	18,753
Daily, Winter (Max)	-	_	_	_	_	_	_	_	_	_	_	_	_	_	_	_	_	_
Mobile	7.90	7.10	7.81	57.4	0.15	0.11	14.1	14.2	0.11	3.57	3.68	_	15,848	15,848	0.81	0.79	1.63	16,105
Area	_	0.71	_	_	_	_	_	_	_	_	_	_	_	_	_	_	_	_
Energy	0.03	0.01	0.23	0.20	< 0.005	0.02	_	0.02	0.02	_	0.02	_	1,078	1,078	0.07	0.01	_	1,082
Water	_	_	_	_	_	_	_	_	_	_	_	31.5	165	196	3.24	0.08	_	300
Waste	_	_	_	_	_	_	_	_	_	_	_	41.5	0.00	41.5	4.15	0.00	_	145
Refrig.	_	_	_	_	_	_	_	_	_	_	_	_	_	_	_	_	0.08	0.08
Total	7.93	7.82	8.04	57.6	0.16	0.13	14.1	14.2	0.12	3.57	3.70	73.0	17,091	17,164	8.27	0.87	1.71	17,632
Average Daily	_	_	_	_	_	_	_	_	_	_	_	_	_	_	_	_	_	_

Mobile	5.60	5.03	5.67	42.6	0.11	0.08	10.0	10.1	0.08	2.54	2.62	_	11,438	11,438	0.58	0.57	19.4	11,641
Area	0.17	0.87	0.01	0.94	< 0.005	< 0.005	_	< 0.005	< 0.005	_	< 0.005	_	3.86	3.86	< 0.005	< 0.005	_	3.87
Energy	0.03	0.01	0.23	0.20	< 0.005	0.02	_	0.02	0.02	_	0.02	_	1,078	1,078	0.07	0.01	_	1,082
Water	_	_	_	_	_	_	_	_	_	_	_	31.5	165	196	3.24	0.08	_	300
Waste	_	_	_	_	_	_	_	_	_	_	_	41.5	0.00	41.5	4.15	0.00	_	145
Refrig.	_	_	_	_	_	_	_	_	_	_	_	_	_	_	_	_	0.08	0.08
Total	5.80	5.91	5.92	43.7	0.11	0.10	10.0	10.1	0.09	2.54	2.64	73.0	12,685	12,758	8.04	0.65	19.5	13,173
Annual	_	_	_	_	_	_	_	_	_	_	_	_	_	_	_	_	_	_
Mobile	1.02	0.92	1.04	7.77	0.02	0.01	1.83	1.84	0.01	0.46	0.48	_	1,894	1,894	0.10	0.09	3.21	1,927
Area	0.03	0.16	< 0.005	0.17	< 0.005	< 0.005	_	< 0.005	< 0.005	_	< 0.005	_	0.64	0.64	< 0.005	< 0.005	_	0.64
Energy	< 0.005	< 0.005	0.04	0.04	< 0.005	< 0.005	_	< 0.005	< 0.005	_	< 0.005	_	179	179	0.01	< 0.005	_	179
Water	_	_	_	_	_	_	_	_	_	_	_	5.22	27.2	32.5	0.54	0.01	_	49.7
Waste	_	_	_	_	_	_	_	_	_	_	_	6.87	0.00	6.87	0.69	0.00	_	24.0
Refrig.	_	_	_	_	_	_	_	_	_	_	_	_	_	_	_	_	0.01	0.01
Total	1.06	1.08	1.08	7.97	0.02	0.02	1.83	1.84	0.02	0.46	0.48	12.1	2,100	2,112	1.33	0.11	3.23	2,181

## 2.6. Operations Emissions by Sector, Mitigated

Sector	TOG	ROG	NOx	со	SO2	PM10E	PM10D	PM10T	PM2.5E	PM2.5D	PM2.5T	BCO2	NBCO2	CO2T	CH4	N2O	R	CO2e
Daily, Summer (Max)	_	_	_	_	_	_	_	_	_	_	_	_	_	_	_	_	_	_
Mobile	8.45	7.65	7.26	68.8	0.16	0.11	14.1	14.2	0.11	3.57	3.68	_	16,910	16,910	0.78	0.76	63.0	17,220
Area	0.24	0.89	0.01	1.37	< 0.005	< 0.005	_	< 0.005	< 0.005	_	< 0.005	_	5.63	5.63	< 0.005	< 0.005	_	5.65
Energy	0.03	0.01	0.23	0.20	< 0.005	0.02	_	0.02	0.02	_	0.02	_	1,078	1,078	0.07	0.01	_	1,082
Water	_	_	_	_	_	_	_	_	_	_	_	31.5	165	196	3.24	0.08	_	300
Waste	_	_	_	_	_	_	_	_	_	_	_	41.5	0.00	41.5	4.15	0.00	_	145
Refrig.	_	_	_	_	_	_	_	_	_	_	_	_	_	_	<u> </u>	_	0.08	0.08

Total	8.72	8.55	7.51	70.3	0.17	0.13	14.1	14.2	0.13	3.57	3.70	73.0	18,159	18,231	8.24	0.85	63.0	18,753
Daily, Winter (Max)	_	_	_	_	_	_	_	_	_	_	_	_	_	_	_	_	_	_
Mobile	7.90	7.10	7.81	57.4	0.15	0.11	14.1	14.2	0.11	3.57	3.68	_	15,848	15,848	0.81	0.79	1.63	16,105
Area	_	0.66	_	_	_	_	_	_	_	_	_	_	_	_	_	_	_	_
Energy	0.03	0.01	0.23	0.20	< 0.005	0.02	_	0.02	0.02	_	0.02	_	1,078	1,078	0.07	0.01	_	1,082
Water	_	_	_	_	_	_	_	_	_	_	_	31.5	165	196	3.24	0.08	_	300
Waste	_	_	_	_	_	_	_	_	_	_	_	41.5	0.00	41.5	4.15	0.00	_	145
Refrig.	_	_	_	_	_	_	_	_	_	_	_	_	_	_	_	_	0.08	0.08
Total	7.93	7.77	8.04	57.6	0.16	0.13	14.1	14.2	0.12	3.57	3.70	73.0	17,091	17,164	8.27	0.87	1.71	17,632
Average Daily	_	_	_	_	-	_	_	_	_	_	_	_	_	_	_	_	_	_
Mobile	5.60	5.03	5.67	42.6	0.11	0.08	10.0	10.1	0.08	2.54	2.62	_	11,438	11,438	0.58	0.57	19.4	11,641
Area	0.17	0.82	0.01	0.94	< 0.005	< 0.005	_	< 0.005	< 0.005	_	< 0.005	_	3.86	3.86	< 0.005	< 0.005	_	3.87
Energy	0.03	0.01	0.23	0.20	< 0.005	0.02	_	0.02	0.02	_	0.02	_	1,078	1,078	0.07	0.01	_	1,082
Water	_	_	_	_	_	_	_	_	_	_	_	31.5	165	196	3.24	0.08	_	300
Waste	_	_	_	_	_	_	_	_	_	_	_	41.5	0.00	41.5	4.15	0.00	_	145
Refrig.	_	_	_	_	_	_	_	_	_	_	_	_	_	_	_	_	0.08	0.08
Total	5.80	5.86	5.92	43.7	0.11	0.10	10.0	10.1	0.09	2.54	2.64	73.0	12,685	12,758	8.04	0.65	19.5	13,173
Annual	_	_	_	_	_	_	_	_	_	_	_	_	_	_	_	_	_	_
Mobile	1.02	0.92	1.04	7.77	0.02	0.01	1.83	1.84	0.01	0.46	0.48	_	1,894	1,894	0.10	0.09	3.21	1,927
Area	0.03	0.15	< 0.005	0.17	< 0.005	< 0.005	_	< 0.005	< 0.005	_	< 0.005	_	0.64	0.64	< 0.005	< 0.005	_	0.64
Energy	< 0.005	< 0.005	0.04	0.04	< 0.005	< 0.005	_	< 0.005	< 0.005	_	< 0.005	_	179	179	0.01	< 0.005	_	179
Water	_	_	_	_	_	_	_	_	_	_	_	5.22	27.2	32.5	0.54	0.01	_	49.7
Waste	_	_	_	_	_	_	_	_	_	_	_	6.87	0.00	6.87	0.69	0.00	_	24.0
Refrig.	_	_	_	_	_	_	_	_	_	_	_	_	_	_	_	_	0.01	0.01
Total	1.06	1.07	1.08	7.97	0.02	0.02	1.83	1.84	0.02	0.46	0.48	12.1	2,100	2,112	1.33	0.11	3.23	2,181

## 3. Construction Emissions Details

## 3.1. Site Demolition (2023) - Unmitigated

Location	TOG	ROG	NOx	со	SO2	PM10E	PM10D	PM10T	PM2.5E	PM2.5D	PM2.5T	BCO2	NBCO2	CO2T	CH4	N2O	R	CO2e
Onsite	_	_	_	_	_	_	_	_	_	_	_	_	_	_	_	_	_	_
Daily, Summer (Max)		_	_	_	_	_	_	_	_	_	_	_	_	_	_	_	_	_
Daily, Winter (Max)		_	_	_	_	_	_	_	_	_	_	_	_	_	_	_	_	_
Off-Road Equipmen		0.22	1.64	1.88	< 0.005	0.06	_	0.06	0.05	_	0.05	_	244	244	0.01	< 0.005	_	245
Demolitio n	_	_	_	_	_	_	0.44	0.44	_	0.07	0.07	_	_	_	_	_	_	_
Onsite truck	0.00	0.00	0.00	0.00	0.00	0.00	0.00	0.00	0.00	0.00	0.00	_	0.00	0.00	0.00	0.00	0.00	0.00
Average Daily	_	_	_	_	_	_	_	_	_	_	_	_	_	_	_	_	_	_
Off-Road Equipmen		0.01	0.06	0.07	< 0.005	< 0.005	_	< 0.005	< 0.005	_	< 0.005	_	9.09	9.09	< 0.005	< 0.005	_	9.12
Demolitio n	_	_	_	_	_	_	0.02	0.02	_	< 0.005	< 0.005	_	_	_	_	_	_	_
Onsite truck	0.00	0.00	0.00	0.00	0.00	0.00	0.00	0.00	0.00	0.00	0.00	_	0.00	0.00	0.00	0.00	0.00	0.00
Annual	_	_	_	_	_	_	_	_	_	_	_	_	_	_	_	_	_	_
Off-Road Equipmen		< 0.005	0.01	0.01	< 0.005	< 0.005	_	< 0.005	< 0.005	_	< 0.005	_	1.50	1.50	< 0.005	< 0.005	_	1.51
Demolitio n	_	_	_	_	_	_	< 0.005	< 0.005	_	< 0.005	< 0.005	_	_	_	_	_	_	_

Onsite truck	0.00	0.00	0.00	0.00	0.00	0.00	0.00	0.00	0.00	0.00	0.00	_	0.00	0.00	0.00	0.00	0.00	0.00
Offsite	_	_	_	_	_	_	_	_	_	_	_	_	_	_	_	_	_	_
Daily, Summer (Max)	_	_	_	_	_	_	_	_	_	_	_	_	_	_	_	_	_	_
Daily, Winter (Max)	_	_	_	_	_	_	_	_	_	_	_	_	_	_	_	_	_	_
Worker	0.01	0.01	0.02	0.17	0.00	0.00	0.03	0.03	0.00	0.01	0.01	_	33.6	33.6	< 0.005	< 0.005	< 0.005	34.1
Vendor	0.00	0.00	0.00	0.00	0.00	0.00	0.00	0.00	0.00	0.00	0.00	_	0.00	0.00	0.00	0.00	0.00	0.00
Hauling	0.08	0.01	0.74	0.40	< 0.005	0.01	0.15	0.15	0.01	0.04	0.05	_	560	560	0.06	0.09	0.03	589
Average Daily	_	_	_	_	_	_	_	_	_	_	_	-	_	_	_	_	_	-
Worker	< 0.005	< 0.005	< 0.005	0.01	0.00	0.00	< 0.005	< 0.005	0.00	< 0.005	< 0.005	_	1.27	1.27	< 0.005	< 0.005	< 0.005	1.29
Vendor	0.00	0.00	0.00	0.00	0.00	0.00	0.00	0.00	0.00	0.00	0.00	_	0.00	0.00	0.00	0.00	0.00	0.00
Hauling	< 0.005	< 0.005	0.03	0.01	< 0.005	< 0.005	0.01	0.01	< 0.005	< 0.005	< 0.005	_	20.8	20.8	< 0.005	< 0.005	0.02	21.9
Annual	_	_	_	_	_	_	_	-	_	_	_	_	_	_	_	_	_	_
Worker	< 0.005	< 0.005	< 0.005	< 0.005	0.00	0.00	< 0.005	< 0.005	0.00	< 0.005	< 0.005	_	0.21	0.21	< 0.005	< 0.005	< 0.005	0.21
Vendor	0.00	0.00	0.00	0.00	0.00	0.00	0.00	0.00	0.00	0.00	0.00	_	0.00	0.00	0.00	0.00	0.00	0.00
Hauling	< 0.005	< 0.005	0.01	< 0.005	< 0.005	< 0.005	< 0.005	< 0.005	< 0.005	< 0.005	< 0.005	_	3.45	3.45	< 0.005	< 0.005	< 0.005	3.63

## 3.2. Site Demolition (2023) - Mitigated

Location	TOG	ROG	NOx	со	SO2	PM10E	PM10D	PM10T	PM2.5E	PM2.5D	PM2.5T	BCO2	NBCO2	CO2T	CH4	N2O	R	CO2e
Onsite	_	_	_	_	_	_	_	_	_	_	_	_	_	_	_	_	_	_
Daily, Summer (Max)	_	_	_	_	_	_	_	_	_	_	_	_		_	_	_	_	_

		_				_												
Daily, Winter (Max)	_	_	_	_	_	_	_	_	_	_	_	_	_	_	_	_	_	_
Off-Road Equipmen		0.22	1.64	1.88	< 0.005	0.06	_	0.06	0.05	_	0.05	_	244	244	0.01	< 0.005	_	245
Demolitio n	_	_	_	-	-	_	0.44	0.44	_	0.07	0.07	-	-	_	_	_	_	-
Onsite truck	0.00	0.00	0.00	0.00	0.00	0.00	0.00	0.00	0.00	0.00	0.00	_	0.00	0.00	0.00	0.00	0.00	0.00
Average Daily	_	_	_	_	_	_	_	_	_	_	_	_	_	_	_	_	_	_
Off-Road Equipmen		0.01	0.06	0.07	< 0.005	< 0.005	_	< 0.005	< 0.005	_	< 0.005	_	9.09	9.09	< 0.005	< 0.005	_	9.12
Demolitio n	_	_	_	-	_	_	0.02	0.02	_	< 0.005	< 0.005	_	_	_	_	_	_	_
Onsite truck	0.00	0.00	0.00	0.00	0.00	0.00	0.00	0.00	0.00	0.00	0.00	-	0.00	0.00	0.00	0.00	0.00	0.00
Annual	_	_	_	_	_	_	_	_	_	_	_	_	_	_	_	_	_	_
Off-Road Equipmen		< 0.005	0.01	0.01	< 0.005	< 0.005	_	< 0.005	< 0.005	_	< 0.005	-	1.50	1.50	< 0.005	< 0.005	_	1.51
Demolitio n	_	_	_	-	_	_	< 0.005	< 0.005	_	< 0.005	< 0.005	-	_	_	_	_	_	_
Onsite truck	0.00	0.00	0.00	0.00	0.00	0.00	0.00	0.00	0.00	0.00	0.00	_	0.00	0.00	0.00	0.00	0.00	0.00
Offsite	_	_	_	_	_	_	_	_	_	_	_	_	_	_	_	_	_	_
Daily, Summer (Max)	_	_	_	_	_	_	_	_	_	_	_	_	-	-	_	_	_	_
Daily, Winter (Max)	_	_	_	_	_	_	_	_	_	_	_	_	_	_	_	_	_	_
Worker	0.01	0.01	0.02	0.17	0.00	0.00	0.03	0.03	0.00	0.01	0.01	_	33.6	33.6	< 0.005	< 0.005	< 0.005	34.1
Vendor	0.00	0.00	0.00	0.00	0.00	0.00	0.00	0.00	0.00	0.00	0.00	_	0.00	0.00	0.00	0.00	0.00	0.00

Hauling	0.08	0.01	0.74	0.40	< 0.005	0.01	0.15	0.15	0.01	0.04	0.05	_	560	560	0.06	0.09	0.03	589
Average Daily	_	_	_	_	_	_	_	_	_	_	_	_	_	_	_	_	_	_
Worker	< 0.005	< 0.005	< 0.005	0.01	0.00	0.00	< 0.005	< 0.005	0.00	< 0.005	< 0.005	_	1.27	1.27	< 0.005	< 0.005	< 0.005	1.29
Vendor	0.00	0.00	0.00	0.00	0.00	0.00	0.00	0.00	0.00	0.00	0.00	_	0.00	0.00	0.00	0.00	0.00	0.00
Hauling	< 0.005	< 0.005	0.03	0.01	< 0.005	< 0.005	0.01	0.01	< 0.005	< 0.005	< 0.005	_	20.8	20.8	< 0.005	< 0.005	0.02	21.9
Annual	_	_	_	_	_	_	_	_	_	_	_	_	_	_	_	_	_	_
Worker	< 0.005	< 0.005	< 0.005	< 0.005	0.00	0.00	< 0.005	< 0.005	0.00	< 0.005	< 0.005	_	0.21	0.21	< 0.005	< 0.005	< 0.005	0.21
Vendor	0.00	0.00	0.00	0.00	0.00	0.00	0.00	0.00	0.00	0.00	0.00	_	0.00	0.00	0.00	0.00	0.00	0.00
Hauling	< 0.005	< 0.005	0.01	< 0.005	< 0.005	< 0.005	< 0.005	< 0.005	< 0.005	< 0.005	< 0.005	_	3.45	3.45	< 0.005	< 0.005	< 0.005	3.63

## 3.3. Site Demolition (2024) - Unmitigated

					וטו מווונ													
Location	TOG	ROG	NOx	СО	SO2	PM10E	PM10D	PM10T	PM2.5E	PM2.5D	PM2.5T	BCO2	NBCO2	CO2T	CH4	N2O	R	CO2e
Onsite	_	_	_	_	_	_	_	_	_	_	_	_	_	_	_	_	_	_
Daily, Summer (Max)	_	_	_	_	_	_	_	_	_	_	_	_	_	_	_	_	_	_
Daily, Winter (Max)	_	_	_	_	_	_	_	_	_	_	_	_	_	_	_	_	_	_
Off-Road Equipmen		0.20	1.59	1.86	< 0.005	0.05	_	0.05	0.05	_	0.05	_	244	244	0.01	< 0.005	_	245
Demolitio n	_	_	_	_	_	_	0.44	0.44	_	0.07	0.07	_	_	_	_	_	_	_
Onsite truck	0.00	0.00	0.00	0.00	0.00	0.00	0.00	0.00	0.00	0.00	0.00	_	0.00	0.00	0.00	0.00	0.00	0.00
Average Daily	_	_	_	_	_	_	_	_	_	_	_	_	_	_	_	_	_	_
Off-Road Equipmen		< 0.005	0.03	0.04	< 0.005	< 0.005	_	< 0.005	< 0.005	_	< 0.005	_	5.26	5.26	< 0.005	< 0.005	_	5.28

Demolitio	_	_	_	_	_	_	0.01	0.01	_	< 0.005	< 0.005	_	_	_	_	_	_	_
Onsite truck	0.00	0.00	0.00	0.00	0.00	0.00	0.00	0.00	0.00	0.00	0.00	_	0.00	0.00	0.00	0.00	0.00	0.00
Annual	_	_	_	_	_	_	_	_	_	_	_	_	_	_	_	_	_	_
Off-Road Equipmer		< 0.005	0.01	0.01	< 0.005	< 0.005	_	< 0.005	< 0.005	_	< 0.005	_	0.87	0.87	< 0.005	< 0.005	_	0.87
Demolitio n	_	_	_	_	_	_	< 0.005	< 0.005	_	< 0.005	< 0.005	_	_	_	_	_	_	_
Onsite truck	0.00	0.00	0.00	0.00	0.00	0.00	0.00	0.00	0.00	0.00	0.00	_	0.00	0.00	0.00	0.00	0.00	0.00
Offsite	_	_	_	_	_	_	_	_	_	_	_	_	_	_	_	_	_	_
Daily, Summer (Max)	_	_	_	_	_	_	_	_	_	_	_	_	_	_	_	_	_	_
Daily, Winter (Max)	_	_	_	_	_	_	_	_	_	_	_	_	_	_	_	_	_	-
Worker	0.01	0.01	0.01	0.16	0.00	0.00	0.03	0.03	0.00	0.01	0.01	_	33.0	33.0	< 0.005	< 0.005	< 0.005	33.4
Vendor	0.00	0.00	0.00	0.00	0.00	0.00	0.00	0.00	0.00	0.00	0.00	_	0.00	0.00	0.00	0.00	0.00	0.00
Hauling	0.07	0.01	0.71	0.38	< 0.005	0.01	0.15	0.16	0.01	0.04	0.05	_	552	552	0.06	0.09	0.03	580
Average Daily	_	_	_	_	_	_	_	_	_	_	_	_	_	_	_	_	_	_
Worker	< 0.005	< 0.005	< 0.005	< 0.005	0.00	0.00	< 0.005	< 0.005	0.00	< 0.005	< 0.005	_	0.72	0.72	< 0.005	< 0.005	< 0.005	0.73
Vendor	0.00	0.00	0.00	0.00	0.00	0.00	0.00	0.00	0.00	0.00	0.00	_	0.00	0.00	0.00	0.00	0.00	0.00
Hauling	< 0.005	< 0.005	0.02	0.01	< 0.005	< 0.005	< 0.005	< 0.005	< 0.005	< 0.005	< 0.005	_	11.9	11.9	< 0.005	< 0.005	0.01	12.5
Annual	_	_	_	_	_	_	_	_	_	_	_	_		_	_	_	_	_
Worker	< 0.005	< 0.005	< 0.005	< 0.005	0.00	0.00	< 0.005	< 0.005	0.00	< 0.005	< 0.005	_	0.12	0.12	< 0.005	< 0.005	< 0.005	0.12
Vendor	0.00	0.00	0.00	0.00	0.00	0.00	0.00	0.00	0.00	0.00	0.00	_	0.00	0.00	0.00	0.00	0.00	0.00
Hauling	< 0.005	< 0.005	< 0.005	< 0.005	< 0.005	< 0.005	< 0.005	< 0.005	< 0.005	< 0.005	< 0.005	_	1.97	1.97	< 0.005	< 0.005	< 0.005	2.07

## 3.4. Site Demolition (2024) - Mitigated

Location	тос	ROG	NOx	со	SO2	PM10E	PM10D	PM10T	PM2.5E	PM2.5D	PM2.5T	BCO2	NBCO2	CO2T	CH4	N2O	R	CO2e
Onsite	_	_	_	_	_	_	_	_	_	_	_	_	_	_	_	_	_	_
Daily, Summer (Max)	_	_	_	_	_	_	_	_	_	_	_	_	_	_	_	_	_	_
Daily, Winter (Max)		_	_	_	_	_	_	_	_	_	_	_	_	_	_	_	_	_
Off-Road Equipmen		0.20	1.59	1.86	< 0.005	0.05	_	0.05	0.05	_	0.05	_	244	244	0.01	< 0.005	_	245
Demolitio n	_	_	_	_	_	_	0.44	0.44	_	0.07	0.07	_	_	_	_	_	_	_
Onsite truck	0.00	0.00	0.00	0.00	0.00	0.00	0.00	0.00	0.00	0.00	0.00	_	0.00	0.00	0.00	0.00	0.00	0.00
Average Daily	_	_	_	_	_	_	_	_	_	_	_	_	_	_	_	_	_	_
Off-Road Equipmen		< 0.005	0.03	0.04	< 0.005	< 0.005	_	< 0.005	< 0.005	_	< 0.005	_	5.26	5.26	< 0.005	< 0.005	_	5.28
Demolitio n	_	_	_	_	_	_	0.01	0.01	_	< 0.005	< 0.005	_	_	_	_	_	_	_
Onsite truck	0.00	0.00	0.00	0.00	0.00	0.00	0.00	0.00	0.00	0.00	0.00	_	0.00	0.00	0.00	0.00	0.00	0.00
Annual	_	_	_	_	_	_	_	_	_	_	_	_	_	_	_	_	_	_
Off-Road Equipmen		< 0.005	0.01	0.01	< 0.005	< 0.005	_	< 0.005	< 0.005	_	< 0.005	_	0.87	0.87	< 0.005	< 0.005	_	0.87
Demolitio n	_	_	_	_	_	_	< 0.005	< 0.005	_	< 0.005	< 0.005	_	_	_	_	_	_	_
Onsite truck	0.00	0.00	0.00	0.00	0.00	0.00	0.00	0.00	0.00	0.00	0.00	_	0.00	0.00	0.00	0.00	0.00	0.00
Offsite	_	_	_	_	_	_	_	_	_	_	_	_	_	_	<u> </u>	_	_	_

Daily, Summer (Max)	_	_	_	_	_	_	_	_	_	_	_	_	_	_	_	_	_	_
Daily, Winter (Max)	_	_	_	_	_	_	_	_	_	_	_	_	_	_	_	_	_	_
Worker	0.01	0.01	0.01	0.16	0.00	0.00	0.03	0.03	0.00	0.01	0.01	_	33.0	33.0	< 0.005	< 0.005	< 0.005	33.4
Vendor	0.00	0.00	0.00	0.00	0.00	0.00	0.00	0.00	0.00	0.00	0.00	_	0.00	0.00	0.00	0.00	0.00	0.00
Hauling	0.07	0.01	0.71	0.38	< 0.005	0.01	0.15	0.16	0.01	0.04	0.05	_	552	552	0.06	0.09	0.03	580
Average Daily	_	_	_	_	_	-	_	_	_	-	_	_	_	-	_	_	-	_
Worker	< 0.005	< 0.005	< 0.005	< 0.005	0.00	0.00	< 0.005	< 0.005	0.00	< 0.005	< 0.005	_	0.72	0.72	< 0.005	< 0.005	< 0.005	0.73
Vendor	0.00	0.00	0.00	0.00	0.00	0.00	0.00	0.00	0.00	0.00	0.00	_	0.00	0.00	0.00	0.00	0.00	0.00
Hauling	< 0.005	< 0.005	0.02	0.01	< 0.005	< 0.005	< 0.005	< 0.005	< 0.005	< 0.005	< 0.005	_	11.9	11.9	< 0.005	< 0.005	0.01	12.5
Annual	_	_	_	_	_	_	_	_	_	_	_	_	_	_	_	_	_	_
Worker	< 0.005	< 0.005	< 0.005	< 0.005	0.00	0.00	< 0.005	< 0.005	0.00	< 0.005	< 0.005	_	0.12	0.12	< 0.005	< 0.005	< 0.005	0.12
Vendor	0.00	0.00	0.00	0.00	0.00	0.00	0.00	0.00	0.00	0.00	0.00	_	0.00	0.00	0.00	0.00	0.00	0.00
Hauling	< 0.005	< 0.005	< 0.005	< 0.005	< 0.005	< 0.005	< 0.005	< 0.005	< 0.005	< 0.005	< 0.005	_	1.97	1.97	< 0.005	< 0.005	< 0.005	2.07

## 3.5. Site Prep (2023) - Unmitigated

Location	TOG	ROG	NOx	со	SO2	PM10E	PM10D	PM10T	PM2.5E	PM2.5D	PM2.5T	BCO2	NBCO2	CO2T	CH4	N2O	R	CO2e
Onsite	_	_	_	<del>_</del>	_	_	_	<del>_</del>	_	<u> </u>	<u> </u>	<del></del>	_	_	_	_	<u> </u>	_
Daily, Summer (Max)	_	_	_	_	_	_	_	_	_	_	_	_	_	_	_	_	_	_
Daily, Winter (Max)	_	_	_	_	_	_	_	_	_	_	_	_	_	_	_	_	_	_
Off-Road Equipmen		35.2	13.6	62.2	0.03	1.17	_	1.17	0.98	_	0.98	_	2,767	2,767	0.11	0.02	_	2,777

Dust From Material Movemen	<u> </u>	_	_	_	_	_	0.21	0.21	_	0.02	0.02	_	_	_	_	_	_	_
Onsite truck	0.00	0.00	0.00	0.00	0.00	0.00	0.00	0.00	0.00	0.00	0.00	_	0.00	0.00	0.00	0.00	0.00	0.00
Average Daily	_	_	_		_	_	_	_	_	_	_	_	_	_	_	_	_	_
Off-Road Equipmen		0.48	0.19	0.85	< 0.005	0.02	_	0.02	0.01	_	0.01	-	37.9	37.9	< 0.005	< 0.005	_	38.0
Dust From Material Movemen <sup>:</sup>		_	_	-	_	_	< 0.005	< 0.005	-	< 0.005	< 0.005	_	_	_	_	_	_	_
Onsite truck	0.00	0.00	0.00	0.00	0.00	0.00	0.00	0.00	0.00	0.00	0.00	-	0.00	0.00	0.00	0.00	0.00	0.00
Annual	_	_	_	_	_	_	_	_	_	_	_	_	_	_	_	_	_	_
Off-Road Equipmen		0.09	0.03	0.16	< 0.005	< 0.005	_	< 0.005	< 0.005	_	< 0.005	_	6.28	6.28	< 0.005	< 0.005	_	6.30
Dust From Material Movemen	_	_	_	-	_	_	< 0.005	< 0.005	_	< 0.005	< 0.005	_	_	_	_	_	_	_
Onsite truck	0.00	0.00	0.00	0.00	0.00	0.00	0.00	0.00	0.00	0.00	0.00	_	0.00	0.00	0.00	0.00	0.00	0.00
Offsite	_	_	_	_	_	_	_	_	_	_	_	_	_	_	_	_	_	_
Daily, Summer (Max)	_	_	_	_	_	_	_	_	_	_	_	_	_	_	_	_	_	_
Daily, Winter (Max)	_	_	_	_	_	_	_	_	_	_	_	_	_	_	_	_	_	_
Worker	0.10	0.09	0.11	1.22	0.00	0.00	0.23	0.23	0.00	0.05	0.05	_	236	236	0.01	0.01	0.03	238
Vendor	0.00	0.00	0.00	0.00	0.00	0.00	0.00	0.00	0.00	0.00	0.00	_	0.00	0.00	0.00	0.00	0.00	0.00
Hauling	0.00	0.00	0.00	0.00	0.00	0.00	0.00	0.00	0.00	0.00	0.00	_	0.00	0.00	0.00	0.00	0.00	0.00

25 / 92

Average Daily	_	_	_	_	_	_	_	_	_	_	_	_	_	_	_	_	_	_
Worker	< 0.005	< 0.005	< 0.005	0.02	0.00	0.00	< 0.005	< 0.005	0.00	< 0.005	< 0.005	_	3.27	3.27	< 0.005	< 0.005	0.01	3.32
Vendor	0.00	0.00	0.00	0.00	0.00	0.00	0.00	0.00	0.00	0.00	0.00	_	0.00	0.00	0.00	0.00	0.00	0.00
Hauling	0.00	0.00	0.00	0.00	0.00	0.00	0.00	0.00	0.00	0.00	0.00	_	0.00	0.00	0.00	0.00	0.00	0.00
Annual	_	_	_	_	_	_	_	_	_	_	_	_	_	_	_	_	_	_
Worker	< 0.005	< 0.005	< 0.005	< 0.005	0.00	0.00	< 0.005	< 0.005	0.00	< 0.005	< 0.005	_	0.54	0.54	< 0.005	< 0.005	< 0.005	0.55
Vendor	0.00	0.00	0.00	0.00	0.00	0.00	0.00	0.00	0.00	0.00	0.00	_	0.00	0.00	0.00	0.00	0.00	0.00
Hauling	0.00	0.00	0.00	0.00	0.00	0.00	0.00	0.00	0.00	0.00	0.00	_	0.00	0.00	0.00	0.00	0.00	0.00

## 3.6. Site Prep (2023) - Mitigated

_ocation	TOG	ROG	NOx	СО	SO2	PM10E	PM10D	PM10T	PM2.5E	PM2.5D	PM2.5T	BCO2	NBCO2	CO2T	CH4	N2O	R	CO2e
Onsite	_	_	_	_	_	_	_	_	_	_	_	_	_	_	_	_	_	_
Daily, Summer (Max)	_	_	_	_	_	_	_	_	_	_	_	_	_	_	_	_	_	_
Daily, Vinter Max)	_	_	_	_	_	_	_	_	_	_	_	_	_	_	_	_	_	_
Off-Road Equipmen		35.2	13.6	62.2	0.03	1.17	_	1.17	0.98	_	0.98	_	2,767	2,767	0.11	0.02	_	2,777
Dust From Material Movemen	<u> </u>	_	_	_	_	_	0.21	0.21	_	0.02	0.02	_	_	_	_	_	_	_
Onsite ruck	0.00	0.00	0.00	0.00	0.00	0.00	0.00	0.00	0.00	0.00	0.00	_	0.00	0.00	0.00	0.00	0.00	0.00
Average Daily	_	_	_	_	_	_	_	_	_	_	_	_	_	_	_	_	_	_
Off-Road Equipmen		0.48	0.19	0.85	< 0.005	0.02	_	0.02	0.01	_	0.01	_	37.9	37.9	< 0.005	< 0.005	-	38.0

Dust							< 0.005	< 0.005	_	< 0.005	< 0.005	_						
From Material Movemen	T.						0.000	0.000		< 0.000	0.000							
Onsite truck	0.00	0.00	0.00	0.00	0.00	0.00	0.00	0.00	0.00	0.00	0.00	_	0.00	0.00	0.00	0.00	0.00	0.00
Annual	_	_	_	_	_	_	_	_	_	_	_	_	_	_	_	_	_	_
Off-Road Equipmen		0.09	0.03	0.16	< 0.005	< 0.005	_	< 0.005	< 0.005	_	< 0.005	_	6.28	6.28	< 0.005	< 0.005	_	6.30
Dust From Material Movemen	<del></del>				_	_	< 0.005	< 0.005		< 0.005	< 0.005	_	_	_			_	_
Onsite truck	0.00	0.00	0.00	0.00	0.00	0.00	0.00	0.00	0.00	0.00	0.00	_	0.00	0.00	0.00	0.00	0.00	0.00
Offsite	_	_	_	_	_	_	_	_	_	_	_	_	_	_	_	_	_	_
Daily, Summer (Max)	_	_	_	_	_	_	_	_	_	_	_	-	_	-	_	_	_	-
Daily, Winter (Max)	_	_	_	_	_	_	_	_	_	_	_	-	_	-	_	_	_	-
Worker	0.10	0.09	0.11	1.22	0.00	0.00	0.23	0.23	0.00	0.05	0.05	_	236	236	0.01	0.01	0.03	238
Vendor	0.00	0.00	0.00	0.00	0.00	0.00	0.00	0.00	0.00	0.00	0.00	_	0.00	0.00	0.00	0.00	0.00	0.00
Hauling	0.00	0.00	0.00	0.00	0.00	0.00	0.00	0.00	0.00	0.00	0.00	_	0.00	0.00	0.00	0.00	0.00	0.00
Average Daily	_	_	_	_	_	_	_	_	_	_	_	_	_	_	_	_	_	_
Worker	< 0.005	< 0.005	< 0.005	0.02	0.00	0.00	< 0.005	< 0.005	0.00	< 0.005	< 0.005	_	3.27	3.27	< 0.005	< 0.005	0.01	3.32
Vendor	0.00	0.00	0.00	0.00	0.00	0.00	0.00	0.00	0.00	0.00	0.00	_	0.00	0.00	0.00	0.00	0.00	0.00
Hauling	0.00	0.00	0.00	0.00	0.00	0.00	0.00	0.00	0.00	0.00	0.00	_	0.00	0.00	0.00	0.00	0.00	0.00
Annual	_	_	_	_	_	_	_	_	_	_	_	_	_	_	_	_	_	_
Worker	< 0.005	< 0.005	< 0.005	< 0.005	0.00	0.00	< 0.005	< 0.005	0.00	< 0.005	< 0.005	_	0.54	0.54	< 0.005	< 0.005	< 0.005	0.55
Vendor	0.00	0.00	0.00	0.00	0.00	0.00	0.00	0.00	0.00	0.00	0.00	_	0.00	0.00	0.00	0.00	0.00	0.00

Hauling	0.00	0.00	0.00	0.00	0.00	0.00	0.00	0.00	0.00	0.00	0.00	_	0.00	0.00	0.00	0.00	0.00	0.00
	0.00	0.00	0.00	0.00	0.00	0.00	0.00	0.00	0.00	0.00	0.00		0.00	0.00	0.00	0.00	0.00	0.00

### 3.7. Site Prep (2024) - Unmitigated

Location	TOG	ROG	NOx	СО	SO2	PM10E	PM10D	PM10T	PM2.5E	PM2.5D	PM2.5T	BCO2	NBCO2	CO2T	CH4	N2O	R	CO2e
Onsite	_	<u> </u>	_	_	_	_	_	<u> </u>	_	_	_	_	_	_	_	_	_	_
Daily, Summer (Max)	_	_	_	_	_	_	_	_	_	_	_	_	_	_	_	_	_	_
Daily, Vinter Max)	_	_	_	_	_	_	_	_	_	_	_	_	_	_	_	_	_	_
Off-Road Equipmen		35.2	12.7	62.1	0.03	1.12	_	1.12	0.93	_	0.93	_	2,768	2,768	0.11	0.02	_	2,777
Dust From Material Movemen	_	_	_	_	_	_	0.21	0.21	_	0.02	0.02	_	_	_	_	_	_	_
Onsite truck	0.00	0.00	0.00	0.00	0.00	0.00	0.00	0.00	0.00	0.00	0.00	_	0.00	0.00	0.00	0.00	0.00	0.00
Average Daily	_	_	_	_	_	_	_	_	_	_	_	_	_	_	_	_	_	_
Off-Road Equipmen		0.07	0.02	0.12	< 0.005	< 0.005	_	< 0.005	< 0.005	_	< 0.005	_	5.42	5.42	< 0.005	< 0.005	_	5.44
Oust From Material Movemen		_	_	_	_	_	< 0.005	< 0.005	_	< 0.005	< 0.005	_	_	_	_	_	_	_
Onsite truck	0.00	0.00	0.00	0.00	0.00	0.00	0.00	0.00	0.00	0.00	0.00	_	0.00	0.00	0.00	0.00	0.00	0.00
Annual	_	_	_	_	_	_	_	_	_	_	_	_	_	_	_	_	_	_
Off-Road Equipmen		0.01	< 0.005	0.02	< 0.005	< 0.005	_	< 0.005	< 0.005	-	< 0.005	_	0.90	0.90	< 0.005	< 0.005	_	0.90

Dust From Material Movemen	<u> </u>	_	_	_	_	_	< 0.005	< 0.005	_	< 0.005	< 0.005	_	_	_	_	_		_
Onsite truck	0.00	0.00	0.00	0.00	0.00	0.00	0.00	0.00	0.00	0.00	0.00	-	0.00	0.00	0.00	0.00	0.00	0.00
Offsite	_	_	_	_	_	_	_	_	_	_	_	_	_	_	_	_	_	_
Daily, Summer (Max)	_	_	_	_	_	_	_	_	_	_	_	_	_	_	_	_	_	_
Daily, Winter (Max)	_	_	_	_	_	_	_	_	_	_	_	_	_	_	_	_	_	_
Worker	0.10	0.09	0.10	1.12	0.00	0.00	0.23	0.23	0.00	0.05	0.05	_	231	231	0.01	0.01	0.03	234
Vendor	0.00	0.00	0.00	0.00	0.00	0.00	0.00	0.00	0.00	0.00	0.00	_	0.00	0.00	0.00	0.00	0.00	0.00
Hauling	0.00	0.00	0.00	0.00	0.00	0.00	0.00	0.00	0.00	0.00	0.00	_	0.00	0.00	0.00	0.00	0.00	0.00
Average Daily	_	_	_	_	_	_	_	_	_	_	_	_	_	_	_	_	_	_
Worker	< 0.005	< 0.005	< 0.005	< 0.005	0.00	0.00	< 0.005	< 0.005	0.00	< 0.005	< 0.005	_	0.46	0.46	< 0.005	< 0.005	< 0.005	0.46
Vendor	0.00	0.00	0.00	0.00	0.00	0.00	0.00	0.00	0.00	0.00	0.00	_	0.00	0.00	0.00	0.00	0.00	0.00
Hauling	0.00	0.00	0.00	0.00	0.00	0.00	0.00	0.00	0.00	0.00	0.00	_	0.00	0.00	0.00	0.00	0.00	0.00
Annual	_	_	_	-	_	_	_	_	_	_	_	_	_	_	_	_	_	_
Worker	< 0.005	< 0.005	< 0.005	< 0.005	0.00	0.00	< 0.005	< 0.005	0.00	< 0.005	< 0.005	_	0.08	0.08	< 0.005	< 0.005	< 0.005	0.08
Vendor	0.00	0.00	0.00	0.00	0.00	0.00	0.00	0.00	0.00	0.00	0.00	_	0.00	0.00	0.00	0.00	0.00	0.00
Hauling	0.00	0.00	0.00	0.00	0.00	0.00	0.00	0.00	0.00	0.00	0.00	_	0.00	0.00	0.00	0.00	0.00	0.00

# 3.8. Site Prep (2024) - Mitigated

Location	TOG	ROG	NOx	СО	SO2	PM10E	PM10D	PM10T	PM2.5E	PM2.5D	PM2.5T	BCO2	NBCO2	CO2T	CH4	N2O	R	CO2e
Onsite	_	_	_	_	_	_	_	_	_	_	_	_	_	_	_	_	_	_

Daily, Summer (Max)	_	_	_	_	_	_	_	_	_	_	_	_	_	_	_	_	_	_
Daily, Winter (Max)	_	_	_	_	_	_	_	_	_	_	_	_	_	_	_	_	_	_
Off-Road Equipmen		35.2	12.7	62.1	0.03	1.12	_	1.12	0.93	_	0.93	_	2,768	2,768	0.11	0.02	_	2,777
Dust From Material Movement	_	_	_	_	_	_	0.21	0.21	_	0.02	0.02	_	_	_	_	_	_	_
Onsite truck	0.00	0.00	0.00	0.00	0.00	0.00	0.00	0.00	0.00	0.00	0.00	_	0.00	0.00	0.00	0.00	0.00	0.00
Average Daily	_	_	_	-	_	_	_	_	-	-	_	_	_	-	_	_	-	_
Off-Road Equipmen		0.07	0.02	0.12	< 0.005	< 0.005	_	< 0.005	< 0.005	_	< 0.005	_	5.42	5.42	< 0.005	< 0.005	_	5.44
Dust From Material Movement	_	_	_	_	_	_	< 0.005	< 0.005	_	< 0.005	< 0.005	_	_	_	_	_	_	-
Onsite truck	0.00	0.00	0.00	0.00	0.00	0.00	0.00	0.00	0.00	0.00	0.00	_	0.00	0.00	0.00	0.00	0.00	0.00
Annual	_	_	_	_	_	_	_	_	_	_	_	_	_	_	_	_	_	_
Off-Road Equipmen		0.01	< 0.005	0.02	< 0.005	< 0.005	_	< 0.005	< 0.005	-	< 0.005	_	0.90	0.90	< 0.005	< 0.005	_	0.90
Dust From Material Movement		_	_	_	_	_	< 0.005	< 0.005	_	< 0.005	< 0.005	_	_	_	_	_	_	_
Onsite truck	0.00	0.00	0.00	0.00	0.00	0.00	0.00	0.00	0.00	0.00	0.00	_	0.00	0.00	0.00	0.00	0.00	0.00
Offsite	_	_	_	_	_	_	_	_	_	_	_	_	_	_	<u> </u>	_	_	_

Daily, Summer (Max)	_	_	_	_	_	_	_	_	_	_	_	_	_	_	_	_	_	_
Daily, Winter (Max)	_	_	_	_	_	_	_	_	_	_	-	_	_	_	_	-	_	-
Worker	0.10	0.09	0.10	1.12	0.00	0.00	0.23	0.23	0.00	0.05	0.05	_	231	231	0.01	0.01	0.03	234
Vendor	0.00	0.00	0.00	0.00	0.00	0.00	0.00	0.00	0.00	0.00	0.00	_	0.00	0.00	0.00	0.00	0.00	0.00
Hauling	0.00	0.00	0.00	0.00	0.00	0.00	0.00	0.00	0.00	0.00	0.00	_	0.00	0.00	0.00	0.00	0.00	0.00
Average Daily	_	_	_	_	_	_	_	_	_	_	_	_	_	_	_	_	_	_
Worker	< 0.005	< 0.005	< 0.005	< 0.005	0.00	0.00	< 0.005	< 0.005	0.00	< 0.005	< 0.005	_	0.46	0.46	< 0.005	< 0.005	< 0.005	0.46
Vendor	0.00	0.00	0.00	0.00	0.00	0.00	0.00	0.00	0.00	0.00	0.00	_	0.00	0.00	0.00	0.00	0.00	0.00
Hauling	0.00	0.00	0.00	0.00	0.00	0.00	0.00	0.00	0.00	0.00	0.00	_	0.00	0.00	0.00	0.00	0.00	0.00
Annual	_	_	_	_	_	_	_	_	_	_	_	_	_	_	_	_	_	_
Worker	< 0.005	< 0.005	< 0.005	< 0.005	0.00	0.00	< 0.005	< 0.005	0.00	< 0.005	< 0.005	_	0.08	0.08	< 0.005	< 0.005	< 0.005	0.08
Vendor	0.00	0.00	0.00	0.00	0.00	0.00	0.00	0.00	0.00	0.00	0.00	_	0.00	0.00	0.00	0.00	0.00	0.00
Hauling	0.00	0.00	0.00	0.00	0.00	0.00	0.00	0.00	0.00	0.00	0.00	_	0.00	0.00	0.00	0.00	0.00	0.00

# 3.9. Grading (2024) - Unmitigated

Location	TOG	ROG		СО		PM10E				PM2.5D		BCO2	NBCO2	CO2T	CH4	N2O	R	CO2e
Onsite	_	_	_	_	_	_	_	_			<u> </u>	_		_	_	_	_	_
Daily, Summer (Max)	_	_	_	_	_	_	_	_	_	_	_	_	_	_	_	_	_	_
Daily, Winter (Max)	_	_	_	_	_	_	_	_	_	_	_	_	_	_	_	_	_	_
Off-Road Equipmen		1.88	16.7	23.1	0.03	0.80	_	0.80	0.74	_	0.74	_	3,577	3,577	0.15	0.03	_	3,589

Dust From Material Movemen	<u> </u>	_	_	_	_	_	0.41	0.41	_	0.04	0.04	_	_	_	_	_		_
Onsite truck	0.00	0.00	0.00	0.00	0.00	0.00	0.00	0.00	0.00	0.00	0.00	_	0.00	0.00	0.00	0.00	0.00	0.00
Average Daily	_	_	_		_	_	_	_	_	_	_	_	_	_	_	_	_	_
Off-Road Equipmen		0.13	1.14	1.58	< 0.005	0.06	_	0.06	0.05	_	0.05	-	245	245	0.01	< 0.005	_	246
Dust From Material Movemen <sup>:</sup>		_	_	-	_	_	0.03	0.03	_	< 0.005	< 0.005	_	_	_	_	_	_	_
Onsite truck	0.00	0.00	0.00	0.00	0.00	0.00	0.00	0.00	0.00	0.00	0.00	-	0.00	0.00	0.00	0.00	0.00	0.00
Annual	_	_	_	_	_	_	_	_	_	_	_	_	_	_	_	_	_	_
Off-Road Equipmen		0.02	0.21	0.29	< 0.005	0.01	_	0.01	0.01	_	0.01	_	40.6	40.6	< 0.005	< 0.005	_	40.7
Dust From Material Movemen	_	_	_	-	_	_	0.01	0.01	_	< 0.005	< 0.005	_	_	_	_	_	_	_
Onsite truck	0.00	0.00	0.00	0.00	0.00	0.00	0.00	0.00	0.00	0.00	0.00	-	0.00	0.00	0.00	0.00	0.00	0.00
Offsite	_	_	_	_	_	_	_	_	_	_	_	_	_	_	_	_	_	_
Daily, Summer (Max)	_	_	_	_	_	_		_	_	_	_	_	_	_	_	_	_	_
Daily, Winter (Max)	_	_	_	_	_	_	_	_	_	_	_	_	_	_	_	_	_	_
Worker	0.14	0.12	0.14	1.60	0.00	0.00	0.33	0.33	0.00	0.08	0.08	_	330	330	0.02	0.01	0.04	334
Vendor	0.00	0.00	0.00	0.00	0.00	0.00	0.00	0.00	0.00	0.00	0.00	_	0.00	0.00	0.00	0.00	0.00	0.00
Hauling	0.00	0.00	0.00	0.00	0.00	0.00	0.00	0.00	0.00	0.00	0.00	_	0.00	0.00	0.00	0.00	0.00	0.00

32 / 92

Average Daily	_	_	_	_	_	_	_	_	_	_	_	_	_	_	_	_	_	_
Worker	0.01	0.01	0.01	0.12	0.00	0.00	0.02	0.02	0.00	0.01	0.01	_	22.9	22.9	< 0.005	< 0.005	0.04	23.2
Vendor	0.00	0.00	0.00	0.00	0.00	0.00	0.00	0.00	0.00	0.00	0.00	_	0.00	0.00	0.00	0.00	0.00	0.00
Hauling	0.00	0.00	0.00	0.00	0.00	0.00	0.00	0.00	0.00	0.00	0.00	_	0.00	0.00	0.00	0.00	0.00	0.00
Annual	_	_	_	_	_	_	_	_	_	_	_	_	_	_	_	_	_	_
Worker	< 0.005	< 0.005	< 0.005	0.02	0.00	0.00	< 0.005	< 0.005	0.00	< 0.005	< 0.005	_	3.79	3.79	< 0.005	< 0.005	0.01	3.85
Vendor	0.00	0.00	0.00	0.00	0.00	0.00	0.00	0.00	0.00	0.00	0.00	_	0.00	0.00	0.00	0.00	0.00	0.00
Hauling	0.00	0.00	0.00	0.00	0.00	0.00	0.00	0.00	0.00	0.00	0.00	_	0.00	0.00	0.00	0.00	0.00	0.00

## 3.10. Grading (2024) - Mitigated

Location	TOG	ROG	NOx	СО	SO2	PM10E	PM10D	PM10T	PM2.5E	PM2.5D	PM2.5T	BCO2	NBCO2	CO2T	CH4	N2O	R	CO2e
Onsite	_	_	_	_	_	_	_	_	_	_	_	_	_	_	_	_	_	_
Daily, Summer (Max)	_	_	_	_	_	_	_	_	_	_	_	_	_	_	_	_	_	_
Daily, Winter (Max)	_	_	_	_	_	_	_	_	_	_	_	_	_	_	_	_	_	_
Off-Road Equipmen		1.88	16.7	23.1	0.03	0.80	_	0.80	0.74	_	0.74	_	3,577	3,577	0.15	0.03	_	3,589
Dust From Material Movemen	_	_	_	_	_	_	0.41	0.41	_	0.04	0.04	-	_	_	_	_	_	_
Onsite truck	0.00	0.00	0.00	0.00	0.00	0.00	0.00	0.00	0.00	0.00	0.00	_	0.00	0.00	0.00	0.00	0.00	0.00
Average Daily	_	_	_	_	_	_	_	_	_	_	_	_	_	_	_	_	_	_
Off-Road Equipmen		0.13	1.14	1.58	< 0.005	0.06	_	0.06	0.05	-	0.05	_	245	245	0.01	< 0.005	_	246

Dust	_	_	_	_	_	_	0.03	0.03	_	< 0.005	< 0.005	_	_	_	_	_	_	_
From Material Movemen	it																	
Onsite truck	0.00	0.00	0.00	0.00	0.00	0.00	0.00	0.00	0.00	0.00	0.00	_	0.00	0.00	0.00	0.00	0.00	0.00
Annual	_	_	_	_	_	_	_	_	_	_	_	_	_	_	_	_	_	_
Off-Road Equipmer		0.02	0.21	0.29	< 0.005	0.01	_	0.01	0.01	_	0.01	_	40.6	40.6	< 0.005	< 0.005	_	40.7
Dust From Material Movemen	<del></del>	_	_	_	_	_	0.01	0.01	_	< 0.005	< 0.005	_	_		_	_	_	_
Onsite truck	0.00	0.00	0.00	0.00	0.00	0.00	0.00	0.00	0.00	0.00	0.00	_	0.00	0.00	0.00	0.00	0.00	0.00
Offsite	_	_	_	_	_	_	_	_	_	_	_	_	_	_	_	_	_	_
Daily, Summer (Max)	_	_	_	_	_	_	_	_	_	_	_	_	_	_	_	_	_	_
Daily, Winter (Max)	_	_	_	_	_	_	_	_	_	_	_	-	_	_	_	_	-	-
Worker	0.14	0.12	0.14	1.60	0.00	0.00	0.33	0.33	0.00	0.08	0.08	_	330	330	0.02	0.01	0.04	334
Vendor	0.00	0.00	0.00	0.00	0.00	0.00	0.00	0.00	0.00	0.00	0.00	_	0.00	0.00	0.00	0.00	0.00	0.00
Hauling	0.00	0.00	0.00	0.00	0.00	0.00	0.00	0.00	0.00	0.00	0.00	_	0.00	0.00	0.00	0.00	0.00	0.00
Average Daily	_	_	_	_	_	_	_	_	_	_	_	_	_	_	_	_	_	_
Worker	0.01	0.01	0.01	0.12	0.00	0.00	0.02	0.02	0.00	0.01	0.01	_	22.9	22.9	< 0.005	< 0.005	0.04	23.2
Vendor	0.00	0.00	0.00	0.00	0.00	0.00	0.00	0.00	0.00	0.00	0.00	_	0.00	0.00	0.00	0.00	0.00	0.00
Hauling	0.00	0.00	0.00	0.00	0.00	0.00	0.00	0.00	0.00	0.00	0.00	_	0.00	0.00	0.00	0.00	0.00	0.00
Annual	_	_	_	_	_	_	_	_	_	_	_	_	_	_	_	_	_	_
Worker	< 0.005	< 0.005	< 0.005	0.02	0.00	0.00	< 0.005	< 0.005	0.00	< 0.005	< 0.005	_	3.79	3.79	< 0.005	< 0.005	0.01	3.85
Vendor	0.00	0.00	0.00	0.00	0.00	0.00	0.00	0.00	0.00	0.00	0.00	_	0.00	0.00	0.00	0.00	0.00	0.00

Hauling	0.00	0.00	0.00	0.00	0.00	0.00	0.00	0.00	0.00	0.00	0.00	_	0.00	0.00	0.00	0.00	0.00	0.00
	0.00	0.00	0.00	0.00	0.00	0.00	0.00	0.00	0.00	0.00	0.00		0.00	0.00	0.00	0.00	0.00	0.00

### 3.11. Building Shell and Core (2024) - Unmitigated

Location	TOG	ROG	NOx	СО	SO2	PM10E	PM10D	PM10T	PM2.5E	PM2.5D	PM2.5T	BCO2	NBCO2	CO2T	CH4	N2O	R	CO2e
Onsite	_	_	_	_	_	_	_	_	_	_	_	_	_	_	_	_	_	_
Daily, Summer (Max)		_	_	_	_	_	_	_	_	_	_	_	_	_	_	_	_	_
Off-Road Equipmen		2.27	21.9	29.6	0.05	0.88	_	0.88	0.81	_	0.81	_	4,931	4,931	0.20	0.04	_	4,948
Onsite truck	0.00	0.00	0.00	0.00	0.00	0.00	0.00	0.00	0.00	0.00	0.00	_	0.00	0.00	0.00	0.00	0.00	0.00
Daily, Winter (Max)	_	_	_	_	_	_	_	_	_	_	_	_	_	-	-	_	_	_
Off-Road Equipmen		2.27	21.9	29.6	0.05	0.88	_	0.88	0.81	_	0.81	_	4,931	4,931	0.20	0.04	_	4,948
Onsite truck	0.00	0.00	0.00	0.00	0.00	0.00	0.00	0.00	0.00	0.00	0.00	_	0.00	0.00	0.00	0.00	0.00	0.00
Average Daily	_	_	_	_	_	_	_	_	_	_	_	_	_	_	_	_	_	_
Off-Road Equipmen		1.43	13.8	18.6	0.03	0.55	_	0.55	0.51	_	0.51	_	3,107	3,107	0.13	0.03	_	3,118
Onsite truck	0.00	0.00	0.00	0.00	0.00	0.00	0.00	0.00	0.00	0.00	0.00	_	0.00	0.00	0.00	0.00	0.00	0.00
Annual	_	_	_	-	_	_	_	_	_	_	_	_	_	_	_	_	_	_
Off-Road Equipmen		0.26	2.52	3.40	0.01	0.10	_	0.10	0.09	_	0.09	_	514	514	0.02	< 0.005	_	516
Onsite truck	0.00	0.00	0.00	0.00	0.00	0.00	0.00	0.00	0.00	0.00	0.00	_	0.00	0.00	0.00	0.00	0.00	0.00
Offsite	_	_	<u> </u>	_	<u> </u>	_	_	_	_	_	_	_	_	_	_	_	_	<u> </u>

Daily, Summer (Max)	_	_	_	_	_	_	_	_	_	_	_	_	_	_	_	_	_	_
Worker	0.06	0.05	0.05	0.85	0.00	0.00	0.13	0.13	0.00	0.03	0.03	_	145	145	0.01	0.01	0.58	147
Vendor	0.02	< 0.005	0.19	0.10	< 0.005	< 0.005	0.04	0.05	< 0.005	0.01	0.01	_	162	162	0.01	0.02	0.45	170
Hauling	0.00	0.00	0.00	0.00	0.00	0.00	0.00	0.00	0.00	0.00	0.00	_	0.00	0.00	0.00	0.00	0.00	0.00
Daily, Winter (Max)	_	_	_	_	_	_	_	_	_	_	_	_	_	_	_	_	_	_
Worker	0.05	0.05	0.06	0.64	0.00	0.00	0.13	0.13	0.00	0.03	0.03	_	133	133	0.01	0.01	0.02	135
Vendor	0.02	< 0.005	0.19	0.10	< 0.005	< 0.005	0.04	0.05	< 0.005	0.01	0.01	_	162	162	0.01	0.02	0.01	169
Hauling	0.00	0.00	0.00	0.00	0.00	0.00	0.00	0.00	0.00	0.00	0.00	_	0.00	0.00	0.00	0.00	0.00	0.00
Average Daily	_	_	_	_	_	_	_	_	_	_	_	_		_	_	_	_	_
Worker	0.03	0.03	0.04	0.43	0.00	0.00	0.08	0.08	0.00	0.02	0.02	_	85.0	85.0	< 0.005	< 0.005	0.16	86.2
Vendor	0.01	< 0.005	0.12	0.06	< 0.005	< 0.005	0.03	0.03	< 0.005	0.01	0.01	_	102	102	0.01	0.02	0.12	107
Hauling	0.00	0.00	0.00	0.00	0.00	0.00	0.00	0.00	0.00	0.00	0.00	_	0.00	0.00	0.00	0.00	0.00	0.00
Annual	_	_	_	_	_	_	_	_	_	_	_	_	_	_	_	_	_	_
Worker	0.01	0.01	0.01	0.08	0.00	0.00	0.02	0.02	0.00	< 0.005	< 0.005	_	14.1	14.1	< 0.005	< 0.005	0.03	14.3
Vendor	< 0.005	< 0.005	0.02	0.01	< 0.005	< 0.005	0.01	0.01	< 0.005	< 0.005	< 0.005	_	16.9	16.9	< 0.005	< 0.005	0.02	17.7
Hauling	0.00	0.00	0.00	0.00	0.00	0.00	0.00	0.00	0.00	0.00	0.00	_	0.00	0.00	0.00	0.00	0.00	0.00

# 3.12. Building Shell and Core (2024) - Mitigated

Location	TOG	ROG	NOx	со	SO2	PM10E	PM10D	PM10T	PM2.5E	PM2.5D	PM2.5T	BCO2	NBCO2	CO2T	CH4	N2O	R	CO2e
Onsite	_	_	_	_	_	_	<u> </u>	_	_	_	_	_	_	_	_	_	_	_
Daily, Summer (Max)	_	_	_	_	_	_	_	_	_	_	_	_	_	_	_	_	_	_

Off-Road Equipmen		2.27	21.9	29.6	0.05	0.88	_	0.88	0.81	_	0.81		4,931	4,931	0.20	0.04	_	4,948
Onsite truck	0.00	0.00	0.00	0.00	0.00	0.00	0.00	0.00	0.00	0.00	0.00	-	0.00	0.00	0.00	0.00	0.00	0.00
Daily, Winter (Max)	_	_	-	_	_	_	_	_	_	_	_	_	_	_	_	_	_	_
Off-Road Equipmen		2.27	21.9	29.6	0.05	0.88	_	0.88	0.81	-	0.81	-	4,931	4,931	0.20	0.04	_	4,948
Onsite truck	0.00	0.00	0.00	0.00	0.00	0.00	0.00	0.00	0.00	0.00	0.00	-	0.00	0.00	0.00	0.00	0.00	0.00
Average Daily	_	_	_	_	_	_	-	_	_	_	-	-	_	_	_	_	_	-
Off-Road Equipmen		1.43	13.8	18.6	0.03	0.55	-	0.55	0.51	_	0.51	-	3,107	3,107	0.13	0.03	_	3,118
Onsite truck	0.00	0.00	0.00	0.00	0.00	0.00	0.00	0.00	0.00	0.00	0.00	-	0.00	0.00	0.00	0.00	0.00	0.00
Annual	_	_	_	_	_	_	_	Ī-	_	_	_	_	_	_	_		_	_
Off-Road Equipmen		0.26	2.52	3.40	0.01	0.10	-	0.10	0.09	-	0.09	-	514	514	0.02	< 0.005	-	516
Onsite truck	0.00	0.00	0.00	0.00	0.00	0.00	0.00	0.00	0.00	0.00	0.00	-	0.00	0.00	0.00	0.00	0.00	0.00
Offsite	_	_	_	_	_	_	_	_	_	_	_	_	_	_	_	_	_	_
Daily, Summer (Max)	_	_	-	_	_	_	-	_	_	_	_	_	_	-	_	_	_	_
Worker	0.06	0.05	0.05	0.85	0.00	0.00	0.13	0.13	0.00	0.03	0.03	_	145	145	0.01	0.01	0.58	147
Vendor	0.02	< 0.005	0.19	0.10	< 0.005	< 0.005	0.04	0.05	< 0.005	0.01	0.01	_	162	162	0.01	0.02	0.45	170
Hauling	0.00	0.00	0.00	0.00	0.00	0.00	0.00	0.00	0.00	0.00	0.00	_	0.00	0.00	0.00	0.00	0.00	0.00
Daily, Winter (Max)	_	_	-	_	_	_	-	_	_	_	-	_	_		-	_	_	-
Worker	0.05	0.05	0.06	0.64	0.00	0.00	0.13	0.13	0.00	0.03	0.03	_	133	133	0.01	0.01	0.02	135

Vendor	0.02	< 0.005	0.19	0.10	< 0.005	< 0.005	0.04	0.05	< 0.005	0.01	0.01	_	162	162	0.01	0.02	0.01	169
Hauling	0.00	0.00	0.00	0.00	0.00	0.00	0.00	0.00	0.00	0.00	0.00	_	0.00	0.00	0.00	0.00	0.00	0.00
Average Daily	_	_	_	_	_	_	_	_	_	_	_	_	_	_	_	_	-	_
Worker	0.03	0.03	0.04	0.43	0.00	0.00	0.08	0.08	0.00	0.02	0.02	_	85.0	85.0	< 0.005	< 0.005	0.16	86.2
Vendor	0.01	< 0.005	0.12	0.06	< 0.005	< 0.005	0.03	0.03	< 0.005	0.01	0.01	_	102	102	0.01	0.02	0.12	107
Hauling	0.00	0.00	0.00	0.00	0.00	0.00	0.00	0.00	0.00	0.00	0.00	_	0.00	0.00	0.00	0.00	0.00	0.00
Annual	_	_	_	_	_	_	_	_	_	_	_	_	_	_	_	_	_	_
Worker	0.01	0.01	0.01	0.08	0.00	0.00	0.02	0.02	0.00	< 0.005	< 0.005	_	14.1	14.1	< 0.005	< 0.005	0.03	14.3
Vendor	< 0.005	< 0.005	0.02	0.01	< 0.005	< 0.005	0.01	0.01	< 0.005	< 0.005	< 0.005	_	16.9	16.9	< 0.005	< 0.005	0.02	17.7
Hauling	0.00	0.00	0.00	0.00	0.00	0.00	0.00	0.00	0.00	0.00	0.00	_	0.00	0.00	0.00	0.00	0.00	0.00

# 3.13. Building Shell and Core (2025) - Unmitigated

	TOG	ROG	NOx	со				PM10T				BCO2	NBCO2	CO2T	CH4	N2O	R	CO2e
Onsite	_	_	_	_	_	_	_	_	_	_	_	_	_	_	_	_	_	_
Daily, Summer (Max)	_	_	_	_	_	_	_	_	_	_	_	_	_	_	_	_	_	_
Daily, Winter (Max)		_	_	_	_	_	_	_	_	_	_	_	_	_	_	_	_	_
Off-Road Equipmen		2.12	20.4	29.4	0.05	0.76	_	0.76	0.70	_	0.70	_	4,933	4,933	0.20	0.04	_	4,950
Onsite truck	0.00	0.00	0.00	0.00	0.00	0.00	0.00	0.00	0.00	0.00	0.00	_	0.00	0.00	0.00	0.00	0.00	0.00
Average Daily	_	_	_	_	_	_	_	_	_	_	_	_	_	_	_	_	_	_
Off-Road Equipmen		0.02	0.24	0.35	< 0.005	0.01	_	0.01	0.01	_	0.01	_	57.9	57.9	< 0.005	< 0.005	_	58.1

Onsite truck	0.00	0.00	0.00	0.00	0.00	0.00	0.00	0.00	0.00	0.00	0.00	_	0.00	0.00	0.00	0.00	0.00	0.00
Annual	_	_	_	_	_	_	_	_	_	_	_	_	_	_	_	_	_	_
Off-Road Equipmer		< 0.005	0.04	0.06	< 0.005	< 0.005	_	< 0.005	< 0.005	_	< 0.005	_	9.59	9.59	< 0.005	< 0.005	_	9.62
Onsite truck	0.00	0.00	0.00	0.00	0.00	0.00	0.00	0.00	0.00	0.00	0.00	_	0.00	0.00	0.00	0.00	0.00	0.00
Offsite	_	_	_	_	_	_	_	_	_	_	_	_	_	_	_	_	_	_
Daily, Summer (Max)	_	_	_	_	_	_	_	-	_	_	_	_	-	_	_	_	_	_
Daily, Winter (Max)	_	_	_	_	_	_	_	_	_	_	_	_	_	_	_	_	_	_
Worker	0.05	0.04	0.05	0.59	0.00	0.00	0.13	0.13	0.00	0.03	0.03	_	130	130	0.01	0.01	0.01	132
Vendor	0.02	< 0.005	0.18	0.10	< 0.005	< 0.005	0.04	0.05	< 0.005	0.01	0.01	_	159	159	0.01	0.02	0.01	167
Hauling	0.00	0.00	0.00	0.00	0.00	0.00	0.00	0.00	0.00	0.00	0.00	_	0.00	0.00	0.00	0.00	0.00	0.00
Average Daily	_	_	_	_	_	_	_	_	_	_	_	_	_	_	_	_	_	_
Worker	< 0.005	< 0.005	< 0.005	0.01	0.00	0.00	< 0.005	< 0.005	0.00	< 0.005	< 0.005	_	1.55	1.55	< 0.005	< 0.005	< 0.005	1.57
Vendor	< 0.005	< 0.005	< 0.005	< 0.005	< 0.005	< 0.005	< 0.005	< 0.005	< 0.005	< 0.005	< 0.005	_	1.87	1.87	< 0.005	< 0.005	< 0.005	1.96
Hauling	0.00	0.00	0.00	0.00	0.00	0.00	0.00	0.00	0.00	0.00	0.00	_	0.00	0.00	0.00	0.00	0.00	0.00
Annual	_	_	_	_	_	_	_	_	_	_	_	_	_	_	_	_	_	_
Worker	< 0.005	< 0.005	< 0.005	< 0.005	0.00	0.00	< 0.005	< 0.005	0.00	< 0.005	< 0.005	_	0.26	0.26	< 0.005	< 0.005	< 0.005	0.26
Vendor	< 0.005	< 0.005	< 0.005	< 0.005	< 0.005	< 0.005	< 0.005	< 0.005	< 0.005	< 0.005	< 0.005	_	0.31	0.31	< 0.005	< 0.005	< 0.005	0.32
Hauling	0.00	0.00	0.00	0.00	0.00	0.00	0.00	0.00	0.00	0.00	0.00	_	0.00	0.00	0.00	0.00	0.00	0.00

## 3.14. Building Shell and Core (2025) - Mitigated

Location	TOG	ROG	NOx	со	SO2	PM10E	PM10D	PM10T	PM2.5E	PM2.5D	PM2.5T	BCO2	NBCO2	CO2T	CH4	N2O	R	CO2e

Onsite	_	_	_	_	_	_	_	_	_	_	_	_	_	_	_	_	_	
Daily, Summer (Max)	_	_	_	_	_	_	_	_	_	_	_	_	_	_	_	_	_	_
Daily, Winter (Max)	_	_	_	_	_	_	_	_	_	_	_	_	_	_	_	_	_	_
Off-Road Equipmen		2.12	20.4	29.4	0.05	0.76	_	0.76	0.70	_	0.70	_	4,933	4,933	0.20	0.04	_	4,950
Onsite truck	0.00	0.00	0.00	0.00	0.00	0.00	0.00	0.00	0.00	0.00	0.00	_	0.00	0.00	0.00	0.00	0.00	0.00
Average Daily	_	_	-	_	_	_	_	_	-	-	_	-	_	_	_	-	-	-
Off-Road Equipmen		0.02	0.24	0.35	< 0.005	0.01	_	0.01	0.01	-	0.01	_	57.9	57.9	< 0.005	< 0.005	-	58.1
Onsite truck	0.00	0.00	0.00	0.00	0.00	0.00	0.00	0.00	0.00	0.00	0.00	_	0.00	0.00	0.00	0.00	0.00	0.00
Annual	_	_	_	_	_	_	_	_	_	_	_	_	_	_	_	_	_	_
Off-Road Equipmen		< 0.005	0.04	0.06	< 0.005	< 0.005	_	< 0.005	< 0.005	_	< 0.005	_	9.59	9.59	< 0.005	< 0.005	_	9.62
Onsite truck	0.00	0.00	0.00	0.00	0.00	0.00	0.00	0.00	0.00	0.00	0.00	_	0.00	0.00	0.00	0.00	0.00	0.00
Offsite	_	_	_	_	_	_	_	_	_	_	_	_	_	_	_	_	_	_
Daily, Summer (Max)	_	_	_	_	_	_	_	_	_	_	_	_	_	_	_	_	_	_
Daily, Winter (Max)	_	_	_	_	_		_	_	_	_	_	_	_	_	_	_	_	_
Worker	0.05	0.04	0.05	0.59	0.00	0.00	0.13	0.13	0.00	0.03	0.03	_	130	130	0.01	0.01	0.01	132
Vendor	0.02	< 0.005	0.18	0.10	< 0.005	< 0.005	0.04	0.05	< 0.005	0.01	0.01	_	159	159	0.01	0.02	0.01	167
Hauling	0.00	0.00	0.00	0.00	0.00	0.00	0.00	0.00	0.00	0.00	0.00	_	0.00	0.00	0.00	0.00	0.00	0.00

Average Daily	_	_	_	_	_	_	_	_	_	_	_	_	_	_	_	_	_	_
Worker	< 0.005	< 0.005	< 0.005	0.01	0.00	0.00	< 0.005	< 0.005	0.00	< 0.005	< 0.005	_	1.55	1.55	< 0.005	< 0.005	< 0.005	1.57
Vendor	< 0.005	< 0.005	< 0.005	< 0.005	< 0.005	< 0.005	< 0.005	< 0.005	< 0.005	< 0.005	< 0.005	_	1.87	1.87	< 0.005	< 0.005	< 0.005	1.96
Hauling	0.00	0.00	0.00	0.00	0.00	0.00	0.00	0.00	0.00	0.00	0.00	_	0.00	0.00	0.00	0.00	0.00	0.00
Annual	_	_	_	_	_	_	_	_	_	_	_	_	_	_	_	_	_	_
Worker	< 0.005	< 0.005	< 0.005	< 0.005	0.00	0.00	< 0.005	< 0.005	0.00	< 0.005	< 0.005	_	0.26	0.26	< 0.005	< 0.005	< 0.005	0.26
Vendor	< 0.005	< 0.005	< 0.005	< 0.005	< 0.005	< 0.005	< 0.005	< 0.005	< 0.005	< 0.005	< 0.005	_	0.31	0.31	< 0.005	< 0.005	< 0.005	0.32
Hauling	0.00	0.00	0.00	0.00	0.00	0.00	0.00	0.00	0.00	0.00	0.00	_	0.00	0.00	0.00	0.00	0.00	0.00

# 3.15. Foundation (2024) - Unmitigated

Location	TOG	ROG	NOx	СО	SO2		PM10D	PM10T		PM2.5D	PM2.5T	BCO2	NBCO2	CO2T	CH4	N2O	R	CO2e
Onsite	_	_		_	_	_	_	_			_	_	_	_	_	_	_	_
Daily, Summer (Max)	_	_	_	_	_	_	_	_	_	_	_	_	_	_	_	_	_	_
Daily, Winter (Max)	_	_	_	_	_	_	_	_	_	_	_	_	_	_	_	_	_	_
Off-Road Equipmen		1.04	8.96	11.8	0.02	0.47	_	0.47	0.43	_	0.43	_	1,817	1,817	0.07	0.01	_	1,823
Paving	_	0.00	_	_	_	_	_	_	_	_	_	_	_	_	_	_	_	_
Onsite truck	0.00	0.00	0.00	0.00	0.00	0.00	0.00	0.00	0.00	0.00	0.00	_	0.00	0.00	0.00	0.00	0.00	0.00
Average Daily	_	_	_	_	_	_	_	_	_	_	_	_	_	_	_	_	_	_
Off-Road Equipmen		0.07	0.61	0.81	< 0.005	0.03	_	0.03	0.03	_	0.03	_	124	124	0.01	< 0.005	_	125
Paving	_	0.00	_	_	_	_	_	_	_	_	_	_	_	_	_	_	_	_

Onsite truck	0.00	0.00	0.00	0.00	0.00	0.00	0.00	0.00	0.00	0.00	0.00	_	0.00	0.00	0.00	0.00	0.00	0.00
Annual	_	_	_	_	_	_	_	_	_	_	_	_	_	_	_	_	_	_
Off-Road Equipmer		0.01	0.11	0.15	< 0.005	0.01	-	0.01	0.01	_	0.01	_	20.6	20.6	< 0.005	< 0.005	_	20.7
Paving	_	0.00	_	_	_	_	_	_	_	_	_	_	_	_	_	_	_	_
Onsite truck	0.00	0.00	0.00	0.00	0.00	0.00	0.00	0.00	0.00	0.00	0.00	_	0.00	0.00	0.00	0.00	0.00	0.00
Offsite	_	_	_	_	_	_	_	_	_	_	_	_	_	_	_	_	_	_
Daily, Summer (Max)	_	_	_	_	_	_	_	_	_	_	_	_	_	_	_	_	_	_
Daily, Winter (Max)	_	_	_	_	_	_	_	_	_	_	_	_	_	_	_	_	_	_
Worker	0.07	0.06	0.07	0.80	0.00	0.00	0.16	0.16	0.00	0.04	0.04	_	165	165	0.01	0.01	0.02	167
Vendor	0.00	0.00	0.00	0.00	0.00	0.00	0.00	0.00	0.00	0.00	0.00	_	0.00	0.00	0.00	0.00	0.00	0.00
Hauling	0.00	0.00	0.00	0.00	0.00	0.00	0.00	0.00	0.00	0.00	0.00	_	0.00	0.00	0.00	0.00	0.00	0.00
Average Daily	_	_	_	_	_	_	_	_	_	_	_	_	_	_	_	_	_	_
Worker	< 0.005	< 0.005	< 0.005	0.06	0.00	0.00	0.01	0.01	0.00	< 0.005	< 0.005	_	11.5	11.5	< 0.005	< 0.005	0.02	11.6
Vendor	0.00	0.00	0.00	0.00	0.00	0.00	0.00	0.00	0.00	0.00	0.00	_	0.00	0.00	0.00	0.00	0.00	0.00
Hauling	0.00	0.00	0.00	0.00	0.00	0.00	0.00	0.00	0.00	0.00	0.00	_	0.00	0.00	0.00	0.00	0.00	0.00
Annual	_	_	_	_	_	_	_	_	_	_	_	_	_	_	_	_	_	_
Worker	< 0.005	< 0.005	< 0.005	0.01	0.00	0.00	< 0.005	< 0.005	0.00	< 0.005	< 0.005	_	1.90	1.90	< 0.005	< 0.005	< 0.005	1.92
Vendor	0.00	0.00	0.00	0.00	0.00	0.00	0.00	0.00	0.00	0.00	0.00	_	0.00	0.00	0.00	0.00	0.00	0.00
Hauling	0.00	0.00	0.00	0.00	0.00	0.00	0.00	0.00	0.00	0.00	0.00	_	0.00	0.00	0.00	0.00	0.00	0.00

## 3.16. Foundation (2024) - Mitigated

Location	TOG	ROG	NOx	СО	SO2	PM10E	PM10D	PM10T	PM2.5E	PM2.5D	PM2.5T	BCO2	NBCO2	CO2T	CH4	N2O	R	CO2e
Onsite	_	_	_	_	_	_	_	_	_	_	_	_	_	_	_	_	_	_
Daily, Summer (Max)	_	_	_	_	_	_	_	_	_	_	_	_	_	_	_	_	_	_
Daily, Winter (Max)	_	_	_	_	_	_	_	_	_	_	_	_	_	_	_	_	_	
Off-Road Equipmen		1.04	8.96	11.8	0.02	0.47	_	0.47	0.43	_	0.43	_	1,817	1,817	0.07	0.01	_	1,823
Paving	_	0.00	_	_	_		_	_	_	_	_	_	_	_	_	_	_	_
Onsite truck	0.00	0.00	0.00	0.00	0.00	0.00	0.00	0.00	0.00	0.00	0.00	_	0.00	0.00	0.00	0.00	0.00	0.00
Average Daily	_	_	_	_	_	_	_	_	_	_	_	_	_	_	_	_	_	-
Off-Road Equipmen		0.07	0.61	0.81	< 0.005	0.03	_	0.03	0.03	_	0.03	_	124	124	0.01	< 0.005	_	125
Paving	_	0.00	_	_	_	_	_	_	_	_	_	_	_	_	_	_	_	_
Onsite truck	0.00	0.00	0.00	0.00	0.00	0.00	0.00	0.00	0.00	0.00	0.00	_	0.00	0.00	0.00	0.00	0.00	0.00
Annual	_	_		_	_	_	_	_	_	_	_	_	_	_	_	_	_	_
Off-Road Equipmen		0.01	0.11	0.15	< 0.005	0.01	_	0.01	0.01	_	0.01	_	20.6	20.6	< 0.005	< 0.005	_	20.7
Paving	_	0.00	_	_	_	_	_	_	_	_	_	_	_	_	_	_	_	_
Onsite truck	0.00	0.00	0.00	0.00	0.00	0.00	0.00	0.00	0.00	0.00	0.00	_	0.00	0.00	0.00	0.00	0.00	0.00
Offsite	_	_	_	_	_	_	_	_	_	_	_	_	_	_	_	_	_	_
Daily, Summer (Max)	_	_	_	_	_	_	_	_	_	_	_	_	_	_	_	_	_	
Daily, Winter (Max)	_	_	_	_	_	_	_	_	_	_	_	_	_	_	_	_	_	_

Worker	0.07	0.06	0.07	0.80	0.00	0.00	0.16	0.16	0.00	0.04	0.04	_	165	165	0.01	0.01	0.02	167
Vendor	0.00	0.00	0.00	0.00	0.00	0.00	0.00	0.00	0.00	0.00	0.00	_	0.00	0.00	0.00	0.00	0.00	0.00
Hauling	0.00	0.00	0.00	0.00	0.00	0.00	0.00	0.00	0.00	0.00	0.00	_	0.00	0.00	0.00	0.00	0.00	0.00
Average Daily	_	_	_	_	_	_	_	_	_	_	_	_	_	_	_	_	_	_
Worker	< 0.005	< 0.005	< 0.005	0.06	0.00	0.00	0.01	0.01	0.00	< 0.005	< 0.005	_	11.5	11.5	< 0.005	< 0.005	0.02	11.6
Vendor	0.00	0.00	0.00	0.00	0.00	0.00	0.00	0.00	0.00	0.00	0.00	_	0.00	0.00	0.00	0.00	0.00	0.00
Hauling	0.00	0.00	0.00	0.00	0.00	0.00	0.00	0.00	0.00	0.00	0.00	_	0.00	0.00	0.00	0.00	0.00	0.00
Annual	_	_	_	_	_	_	_	_	_	_	_	_	_	_	_	_	_	_
Worker	< 0.005	< 0.005	< 0.005	0.01	0.00	0.00	< 0.005	< 0.005	0.00	< 0.005	< 0.005	_	1.90	1.90	< 0.005	< 0.005	< 0.005	1.92
Vendor	0.00	0.00	0.00	0.00	0.00	0.00	0.00	0.00	0.00	0.00	0.00	_	0.00	0.00	0.00	0.00	0.00	0.00
Hauling	0.00	0.00	0.00	0.00	0.00	0.00	0.00	0.00	0.00	0.00	0.00	_	0.00	0.00	0.00	0.00	0.00	0.00

# 3.17. Building Interior (2024) - Unmitigated

Location	TOG	ROG		СО	SO2	PM10E	PM10D	PM10T	PM2.5E	PM2.5D	PM2.5T	BCO2	NBCO2	CO2T	CH4	N2O	R	CO2e
	100	INOC	IVOX	00	002	TIVITOL	TWITOD	T WITOT	1 1012.02	T WE.OD	1 1012.01	DOOZ	NBOOZ	0021	OTT	1420	TX	0020
Onsite	_	_	_	_	_	_	_	_	_	_	_	_	_	_	_	_	_	_
Daily, Summer (Max)	_	_	_	_	_	_	_	_	_	_	_	_	_	_	_	_	_	_
Daily, Winter (Max)	_	_	_	_	_	_	_	_	_	_	_	_	_	_	_	_	_	_
Architect ural Coatings	_	5.84	_	_	_	_	_	_	_	_	_	_	_	_	_	_	_	_
Onsite truck	0.00	0.00	0.00	0.00	0.00	0.00	0.00	0.00	0.00	0.00	0.00	_	0.00	0.00	0.00	0.00	0.00	0.00
Average Daily	_	_	_	_	_	_	_	_	_	_	_	_	_	_	_	_	_	_

Architect Coatings	_	0.30	_	_	_	_	_	_	_	_	_	_	_	_	_	_	_	_
Onsite truck	0.00	0.00	0.00	0.00	0.00	0.00	0.00	0.00	0.00	0.00	0.00	_	0.00	0.00	0.00	0.00	0.00	0.00
Annual	_	_	_	_	_	_	_	_	_	_	_	_	_	_	_	_	_	_
Architect ural Coatings	_	0.05	_	_	_	_	_	_	_	_	_	_	_	_	_	_	_	_
Onsite truck	0.00	0.00	0.00	0.00	0.00	0.00	0.00	0.00	0.00	0.00	0.00	_	0.00	0.00	0.00	0.00	0.00	0.00
Offsite	_	_	_	_	_	_	_	_	_	_	_	_	_	_	_	_	_	_
Daily, Summer (Max)	_	_	_	_	_	_	_	_	_	_	_	_	_	_	_	_	_	_
Daily, Winter (Max)	_	_	_	_	-	_	_	_	_	_	_	_	_	_	_	_	_	-
Worker	0.01	0.01	0.01	0.13	0.00	0.00	0.03	0.03	0.00	0.01	0.01	_	26.6	26.6	< 0.005	< 0.005	< 0.005	26.9
Vendor	0.00	0.00	0.00	0.00	0.00	0.00	0.00	0.00	0.00	0.00	0.00	_	0.00	0.00	0.00	0.00	0.00	0.00
Hauling	0.00	0.00	0.00	0.00	0.00	0.00	0.00	0.00	0.00	0.00	0.00	_	0.00	0.00	0.00	0.00	0.00	0.00
Average Daily	_	_	_	_	_	_	_	_	_	_	_	_	_	_	_	_	_	_
Worker	< 0.005	< 0.005	< 0.005	0.01	0.00	0.00	< 0.005	< 0.005	0.00	< 0.005	< 0.005	_	1.37	1.37	< 0.005	< 0.005	< 0.005	1.39
Vendor	0.00	0.00	0.00	0.00	0.00	0.00	0.00	0.00	0.00	0.00	0.00	_	0.00	0.00	0.00	0.00	0.00	0.00
Hauling	0.00	0.00	0.00	0.00	0.00	0.00	0.00	0.00	0.00	0.00	0.00	_	0.00	0.00	0.00	0.00	0.00	0.00
Annual	_	_	_	_	_	_	_	_	_	_	_	_	_	_	_	_	_	_
Worker	< 0.005	< 0.005	< 0.005	< 0.005	0.00	0.00	< 0.005	< 0.005	0.00	< 0.005	< 0.005	_	0.23	0.23	< 0.005	< 0.005	< 0.005	0.23
Vendor	0.00	0.00	0.00	0.00	0.00	0.00	0.00	0.00	0.00	0.00	0.00	_	0.00	0.00	0.00	0.00	0.00	0.00
Hauling	0.00	0.00	0.00	0.00	0.00	0.00	0.00	0.00	0.00	0.00	0.00	_	0.00	0.00	0.00	0.00	0.00	0.00

# 3.18. Building Interior (2024) - Mitigated

Location	TOG	ROG	NOx	СО	SO2	PM10E	PM10D	PM10T	PM2.5E	PM2.5D	PM2.5T	BCO2	NBCO2	CO2T	CH4	N2O	R	CO2e
Onsite	_	_	_	_	_	_	_	_	_	_	_	_	_	_	_	_	_	_
Daily, Summer (Max)	_	_	_	_	_	_	_	_	_	_	_	_	_	_	_	_	_	_
Daily, Winter (Max)	_	_	_	_	_	_	_	_	_	_	_	_	_	_	_	_	_	_
Architect ural Coatings	_	5.84	_	_	_	_	_	_	_	_		_	_	_	_	_	_	_
Onsite truck	0.00	0.00	0.00	0.00	0.00	0.00	0.00	0.00	0.00	0.00	0.00	_	0.00	0.00	0.00	0.00	0.00	0.00
Average Daily	_	_	_	_	_	_	_	_	_	_	_	_	_	_	_	_	_	_
Architect ural Coatings	_	0.30	_	_	_	_	_	_	_	_	_	_	_	_	_	_	_	_
Onsite truck	0.00	0.00	0.00	0.00	0.00	0.00	0.00	0.00	0.00	0.00	0.00	_	0.00	0.00	0.00	0.00	0.00	0.00
Annual	_	_	_	_	_	_	_	_	_	_	_	_	_	_	_	_	_	_
Architect ural Coatings	_	0.05	_	_	_	_	_	_	_	_	_	_	_	_	_	_	_	_
Onsite truck	0.00	0.00	0.00	0.00	0.00	0.00	0.00	0.00	0.00	0.00	0.00	_	0.00	0.00	0.00	0.00	0.00	0.00
Offsite	_	_	_	_	_	_	_	_	_	_	_	_	_	_	_	_	_	_
Daily, Summer (Max)	_	_	_	_	_	_	_	_	_	_	_	_	_	_	_	_	_	_
Daily, Winter (Max)	_	_	_	_	_	_	_	_	_	_	_	_	_	_	_	_	_	_

Worker	0.01	0.01	0.01	0.13	0.00	0.00	0.03	0.03	0.00	0.01	0.01	_	26.6	26.6	< 0.005	< 0.005	< 0.005	26.9
Vendor	0.00	0.00	0.00	0.00	0.00	0.00	0.00	0.00	0.00	0.00	0.00	_	0.00	0.00	0.00	0.00	0.00	0.00
Hauling	0.00	0.00	0.00	0.00	0.00	0.00	0.00	0.00	0.00	0.00	0.00	_	0.00	0.00	0.00	0.00	0.00	0.00
Average Daily	_	_	_	_	_	_	_	_	_	_	_	_	_	_	_	_	_	-
Worker	< 0.005	< 0.005	< 0.005	0.01	0.00	0.00	< 0.005	< 0.005	0.00	< 0.005	< 0.005	_	1.37	1.37	< 0.005	< 0.005	< 0.005	1.39
Vendor	0.00	0.00	0.00	0.00	0.00	0.00	0.00	0.00	0.00	0.00	0.00	_	0.00	0.00	0.00	0.00	0.00	0.00
Hauling	0.00	0.00	0.00	0.00	0.00	0.00	0.00	0.00	0.00	0.00	0.00	_	0.00	0.00	0.00	0.00	0.00	0.00
Annual	_	_	_	_	_	_	_	_	_	_	_	_	_	_	_	_	_	_
Worker	< 0.005	< 0.005	< 0.005	< 0.005	0.00	0.00	< 0.005	< 0.005	0.00	< 0.005	< 0.005	_	0.23	0.23	< 0.005	< 0.005	< 0.005	0.23
Vendor	0.00	0.00	0.00	0.00	0.00	0.00	0.00	0.00	0.00	0.00	0.00	_	0.00	0.00	0.00	0.00	0.00	0.00
Hauling	0.00	0.00	0.00	0.00	0.00	0.00	0.00	0.00	0.00	0.00	0.00	_	0.00	0.00	0.00	0.00	0.00	0.00

# 3.19. Building Interior (2025) - Unmitigated

Location	TOG	ROG		СО	SO2	PM10E	PM10D	PM10T	PM2.5E	PM2.5D	PM2.5T	BCO2	NBCO2	CO2T	CH4	N2O	R	CO2e
Onsite	_	_	_	_	_	_	_	_	_	_	_	_	_	_	_	_	_	_
Daily, Summer (Max)	_	_	_	_	_	_	_	_	_	_	_	_	_	_	_	_	_	_
Daily, Winter (Max)	_	_	_	_	_	_	_	_	_	_	_	_	_	_	_		_	_
Architect ural Coatings	_	5.84	_	_	_	_	_	_	_	_	_	_	_	_	_	_	_	_
Onsite truck	0.00	0.00	0.00	0.00	0.00	0.00	0.00	0.00	0.00	0.00	0.00	_	0.00	0.00	0.00	0.00	0.00	0.00
Average Daily	_	_	_	_	_	_	_	_	_	_	_	_	_	_	_	_	_	_

Architect Coatings	_	0.07	_	_	_	_	_	_	_	_	_	_	_	_	_	_	_	_
Onsite truck	0.00	0.00	0.00	0.00	0.00	0.00	0.00	0.00	0.00	0.00	0.00	_	0.00	0.00	0.00	0.00	0.00	0.00
Annual	_	_	_	_	_	_	_	_	_	_	_	_	_	_	_	_	_	_
Architect ural Coatings	_	0.01	_	_	-	_	_	_	_	_	_	_	_	_	_	_	_	-
Onsite truck	0.00	0.00	0.00	0.00	0.00	0.00	0.00	0.00	0.00	0.00	0.00	_	0.00	0.00	0.00	0.00	0.00	0.00
Offsite	_	_	_	_	_	_	_	_	_	_	_	_	_	_	_	_	_	_
Daily, Summer (Max)	_	_	_	_	_	_	_	_	_	_	_	_	_	_	_	_	_	_
Daily, Winter (Max)	_	_	_	_	_	_	_	_	_	_	_	_	_	_	_	_	_	_
Worker	0.01	0.01	0.01	0.12	0.00	0.00	0.03	0.03	0.00	0.01	0.01	_	26.0	26.0	< 0.005	< 0.005	< 0.005	26.4
Vendor	0.00	0.00	0.00	0.00	0.00	0.00	0.00	0.00	0.00	0.00	0.00	_	0.00	0.00	0.00	0.00	0.00	0.00
Hauling	0.00	0.00	0.00	0.00	0.00	0.00	0.00	0.00	0.00	0.00	0.00	_	0.00	0.00	0.00	0.00	0.00	0.00
Average Daily	_	_	_	_	_	_	_	_	_	_	_	_	_	_	_	_	_	_
Worker	< 0.005	< 0.005	< 0.005	< 0.005	0.00	0.00	< 0.005	< 0.005	0.00	< 0.005	< 0.005	_	0.31	0.31	< 0.005	< 0.005	< 0.005	0.31
Vendor	0.00	0.00	0.00	0.00	0.00	0.00	0.00	0.00	0.00	0.00	0.00	_	0.00	0.00	0.00	0.00	0.00	0.00
Hauling	0.00	0.00	0.00	0.00	0.00	0.00	0.00	0.00	0.00	0.00	0.00	_	0.00	0.00	0.00	0.00	0.00	0.00
Annual	_	_	_	_	_	_	_	_	_	_	_	_	_	_	_	_	_	_
Worker	< 0.005	< 0.005	< 0.005	< 0.005	0.00	0.00	< 0.005	< 0.005	0.00	< 0.005	< 0.005	_	0.05	0.05	< 0.005	< 0.005	< 0.005	0.05
Vendor	0.00	0.00	0.00	0.00	0.00	0.00	0.00	0.00	0.00	0.00	0.00	_	0.00	0.00	0.00	0.00	0.00	0.00
Hauling	0.00	0.00	0.00	0.00	0.00	0.00	0.00	0.00	0.00	0.00	0.00	_	0.00	0.00	0.00	0.00	0.00	0.00

# 3.20. Building Interior (2025) - Mitigated

Location	TOG	ROG	NOx	со	SO2	PM10E	PM10D	PM10T	PM2.5E	PM2.5D	PM2.5T	BCO2	NBCO2	CO2T	CH4	N2O	R	CO2e
Onsite	_	_	_	_	_	_	_	_	_	_	_	_	_	_	_	-	_	_
Daily, Summer (Max)	_	_	_	_	_	_	_	_	_	_	_	_	_	_	_	_	_	_
Daily, Winter (Max)	_	_	_	_	_	_	_	_	_	_	_	_	_	_	_	_	_	_
Architect ural Coatings		5.84	_	_	_		_	_	_	_	_	_	_	_	_	_	_	_
Onsite truck	0.00	0.00	0.00	0.00	0.00	0.00	0.00	0.00	0.00	0.00	0.00	_	0.00	0.00	0.00	0.00	0.00	0.00
Average Daily	-	_	_	_	_	_	_	_	_	_	_	_	_	_	_	-	_	_
Architect ural Coatings	_	0.07	_	_	_	_	_	_	_	_	_	_	_	_	-	_	_	-
Onsite truck	0.00	0.00	0.00	0.00	0.00	0.00	0.00	0.00	0.00	0.00	0.00	_	0.00	0.00	0.00	0.00	0.00	0.00
Annual	_	_	_	_	_	_	_	_	_	_	_	_	_	_	_	_	_	_
Architect ural Coatings	_	0.01	_	_	_	_	_	_	_	_	_	_	_	_	_	_	_	_
Onsite truck	0.00	0.00	0.00	0.00	0.00	0.00	0.00	0.00	0.00	0.00	0.00	_	0.00	0.00	0.00	0.00	0.00	0.00
Offsite	_	_	_	_	_	_	_	_	_	_	_	_	_	_	_	_	_	_
Daily, Summer (Max)	_	_	_	_	-	_	_	_	_	_	_	_	_	_	-	_	_	_
Daily, Winter (Max)	_	_	-	_	_	_	_	_	_	_	_	_	_	_	_	-	_	_

Worker	0.01	0.01	0.01	0.12	0.00	0.00	0.03	0.03	0.00	0.01	0.01	_	26.0	26.0	< 0.005	< 0.005	< 0.005	26.4
Vendor	0.00	0.00	0.00	0.00	0.00	0.00	0.00	0.00	0.00	0.00	0.00	_	0.00	0.00	0.00	0.00	0.00	0.00
Hauling	0.00	0.00	0.00	0.00	0.00	0.00	0.00	0.00	0.00	0.00	0.00	_	0.00	0.00	0.00	0.00	0.00	0.00
Average Daily	_	_	_	_	_	_	_	_	_	_	_	_	_	_	_	_	_	_
Worker	< 0.005	< 0.005	< 0.005	< 0.005	0.00	0.00	< 0.005	< 0.005	0.00	< 0.005	< 0.005	_	0.31	0.31	< 0.005	< 0.005	< 0.005	0.31
Vendor	0.00	0.00	0.00	0.00	0.00	0.00	0.00	0.00	0.00	0.00	0.00	_	0.00	0.00	0.00	0.00	0.00	0.00
Hauling	0.00	0.00	0.00	0.00	0.00	0.00	0.00	0.00	0.00	0.00	0.00	_	0.00	0.00	0.00	0.00	0.00	0.00
Annual	_	_	_	_	_	_	_	_	_	_	_	_	_	_	_	_	_	-
Worker	< 0.005	< 0.005	< 0.005	< 0.005	0.00	0.00	< 0.005	< 0.005	0.00	< 0.005	< 0.005	_	0.05	0.05	< 0.005	< 0.005	< 0.005	0.05
Vendor	0.00	0.00	0.00	0.00	0.00	0.00	0.00	0.00	0.00	0.00	0.00	_	0.00	0.00	0.00	0.00	0.00	0.00
Hauling	0.00	0.00	0.00	0.00	0.00	0.00	0.00	0.00	0.00	0.00	0.00	_	0.00	0.00	0.00	0.00	0.00	0.00

# 3.21. Underground Building Utilities (wet and dry) (2024) - Unmitigated

Location	TOG	ROG	NOx	СО	SO2	PM10E	PM10D	PM10T	PM2.5E	PM2.5D	PM2.5T	BCO2	NBCO2	CO2T	CH4	N2O	R	CO2e
Onsite	_	_	<u> </u>	_	_	_	_	_	_	_	_	_	_	_	_	_	_	_
Daily, Summer (Max)	_	_	_	_	_	_	_	_	_	_	_	_	_	_	_	_	_	_
Daily, Winter (Max)	_	_	_	_	_	_	_	_	_	_	_	_	_	_	_	_	_	_
Onsite truck	0.00	0.00	0.00	0.00	0.00	0.00	0.00	0.00	0.00	0.00	0.00	_	0.00	0.00	0.00	0.00	0.00	0.00
Average Daily	_	_	_	_	_	_	_	_	_	_	_	_	_	_	_	_	_	_
Onsite truck	0.00	0.00	0.00	0.00	0.00	0.00	0.00	0.00	0.00	0.00	0.00	_	0.00	0.00	0.00	0.00	0.00	0.00
Annual	_	_	_	_	_	_	_	_	_	_	_	_	_	_	_	_	_	_

Onsite truck	0.00	0.00	0.00	0.00	0.00	0.00	0.00	0.00	0.00	0.00	0.00	_	0.00	0.00	0.00	0.00	0.00	0.00
Offsite	_	_	_	_	_	_	_	_	_	_	_	_	_	_	_	_	_	_
Daily, Summer (Max)	_	_	_	_	_	_	_	_	_	_	_	_	_	_	_	_	_	_
Daily, Winter (Max)	_	_	_	_	_	_	_	_	_	_	_	_	_	_	_	_	_	_
Worker	0.00	0.00	0.00	0.00	0.00	0.00	0.00	0.00	0.00	0.00	0.00	_	0.00	0.00	0.00	0.00	0.00	0.00
Vendor	0.00	0.00	0.00	0.00	0.00	0.00	0.00	0.00	0.00	0.00	0.00	-	0.00	0.00	0.00	0.00	0.00	0.00
Hauling	0.00	0.00	0.00	0.00	0.00	0.00	0.00	0.00	0.00	0.00	0.00	-	0.00	0.00	0.00	0.00	0.00	0.00
Average Daily	_	_	_	_	_	_	_	_	_	_	_	_	_	_	_	_	_	_
Worker	0.00	0.00	0.00	0.00	0.00	0.00	0.00	0.00	0.00	0.00	0.00	_	0.00	0.00	0.00	0.00	0.00	0.00
Vendor	0.00	0.00	0.00	0.00	0.00	0.00	0.00	0.00	0.00	0.00	0.00	_	0.00	0.00	0.00	0.00	0.00	0.00
Hauling	0.00	0.00	0.00	0.00	0.00	0.00	0.00	0.00	0.00	0.00	0.00	_	0.00	0.00	0.00	0.00	0.00	0.00
Annual	_	_	_	_	_	_	_	_	_	_	_	_	_	_	_	_	_	_
Worker	0.00	0.00	0.00	0.00	0.00	0.00	0.00	0.00	0.00	0.00	0.00	_	0.00	0.00	0.00	0.00	0.00	0.00
Vendor	0.00	0.00	0.00	0.00	0.00	0.00	0.00	0.00	0.00	0.00	0.00	_	0.00	0.00	0.00	0.00	0.00	0.00
Hauling	0.00	0.00	0.00	0.00	0.00	0.00	0.00	0.00	0.00	0.00	0.00	_	0.00	0.00	0.00	0.00	0.00	0.00

## 3.22. Underground Building Utilities (wet and dry) (2024) - Mitigated

Location	TOG	ROG	NOx	со	SO2	PM10E	PM10D	PM10T	PM2.5E	PM2.5D	PM2.5T	BCO2	NBCO2	CO2T	CH4	N2O	R	CO2e
Onsite	_	_	_	_	_	_	_	_	_	_	_	_	_	_	_	_	_	_
Daily, Summer (Max)	_	_	_	_	_	_	_	_	_	_	_	_		_	_	_	_	_

Daily, Winter	_	_	_	_	_	_	_	_	_	_	_	_	_	_	_	_	_	
(Max)																		
Onsite truck	0.00	0.00	0.00	0.00	0.00	0.00	0.00	0.00	0.00	0.00	0.00	_	0.00	0.00	0.00	0.00	0.00	0.00
Average Daily	_	_	_	_	_	_	_	_	_	_	_	_	_	_	_	_	_	_
Onsite truck	0.00	0.00	0.00	0.00	0.00	0.00	0.00	0.00	0.00	0.00	0.00	_	0.00	0.00	0.00	0.00	0.00	0.00
Annual	_	_	_	_	_	_	_	_	_	_	_	_	_	_	_	_	_	_
Onsite truck	0.00	0.00	0.00	0.00	0.00	0.00	0.00	0.00	0.00	0.00	0.00	_	0.00	0.00	0.00	0.00	0.00	0.00
Offsite	_	_	_	_	_	_	_	_	_	_	_	_	_	_	_	_	_	_
Daily, Summer (Max)	_	_	_	_	_	_	_	_	_	_	_	_	-	-	_	_	-	_
Daily, Winter (Max)	_	_	_	_	_	_	_	_	_	_	_	_	_	_	_	-	_	-
Worker	0.00	0.00	0.00	0.00	0.00	0.00	0.00	0.00	0.00	0.00	0.00	_	0.00	0.00	0.00	0.00	0.00	0.00
Vendor	0.00	0.00	0.00	0.00	0.00	0.00	0.00	0.00	0.00	0.00	0.00	_	0.00	0.00	0.00	0.00	0.00	0.00
Hauling	0.00	0.00	0.00	0.00	0.00	0.00	0.00	0.00	0.00	0.00	0.00	_	0.00	0.00	0.00	0.00	0.00	0.00
Average Daily	_	_	_	_	_	_	_	_	_	_	_	_	_	_	_	_	_	-
Worker	0.00	0.00	0.00	0.00	0.00	0.00	0.00	0.00	0.00	0.00	0.00	_	0.00	0.00	0.00	0.00	0.00	0.00
Vendor	0.00	0.00	0.00	0.00	0.00	0.00	0.00	0.00	0.00	0.00	0.00	_	0.00	0.00	0.00	0.00	0.00	0.00
Hauling	0.00	0.00	0.00	0.00	0.00	0.00	0.00	0.00	0.00	0.00	0.00	_	0.00	0.00	0.00	0.00	0.00	0.00
Annual	_	_	_	_	_	_	_	_	_	_	_	_	_	_	_	_	_	_
Worker	0.00	0.00	0.00	0.00	0.00	0.00	0.00	0.00	0.00	0.00	0.00	_	0.00	0.00	0.00	0.00	0.00	0.00
Vendor	0.00	0.00	0.00	0.00	0.00	0.00	0.00	0.00	0.00	0.00	0.00	_	0.00	0.00	0.00	0.00	0.00	0.00
Hauling	0.00	0.00	0.00	0.00	0.00	0.00	0.00	0.00	0.00	0.00	0.00	_	0.00	0.00	0.00	0.00	0.00	0.00

# 4. Operations Emissions Details

### 4.1. Mobile Emissions by Land Use

### 4.1.1. Unmitigated

Criteria Pollutants (lb/day for daily, ton/yr for annual) and GHGs (lb/day for daily, MT/yr for annual)

Land Use	TOG	ROG	NOx	СО	SO2	PM10E	PM10D	PM10T	PM2.5E	PM2.5D	PM2.5T	BCO2	NBCO2	СО2Т	CH4	N2O	R	CO2e
Daily, Summer (Max)	_	_	_	_	_	_	_	_	_	_	_	_	_	_	_	_	_	_
Governm ent Office Building	8.45	7.65	7.26	68.8	0.16	0.11	14.1	14.2	0.11	3.57	3.68	_	16,910	16,910	0.78	0.76	63.0	17,220
Total	8.45	7.65	7.26	68.8	0.16	0.11	14.1	14.2	0.11	3.57	3.68	_	16,910	16,910	0.78	0.76	63.0	17,220
Daily, Winter (Max)	_	_	_	_	_	_	_	_	_	_	_	_	_	_	_	_	_	_
Governm ent Office Building	7.90	7.10	7.81	57.4	0.15	0.11	14.1	14.2	0.11	3.57	3.68	_	15,848	15,848	0.81	0.79	1.63	16,105
Total	7.90	7.10	7.81	57.4	0.15	0.11	14.1	14.2	0.11	3.57	3.68	_	15,848	15,848	0.81	0.79	1.63	16,105
Annual	_	_	_	_	_	_	_	_	_	_	_	_	_	_	_	_	_	_
Governm ent Office Building	1.02	0.92	1.04	7.77	0.02	0.01	1.83	1.84	0.01	0.46	0.48	_	1,894	1,894	0.10	0.09	3.21	1,927
Total	1.02	0.92	1.04	7.77	0.02	0.01	1.83	1.84	0.01	0.46	0.48	_	1,894	1,894	0.10	0.09	3.21	1,927

#### 4.1.2. Mitigated

Criteria Pollutants (lb/day for daily, ton/yr for annual) and GHGs (lb/day for daily, MT/yr for annual)

Land Use	TOG	ROG	NOx	СО	SO2	PM10E	PM10D	PM10T	PM2.5E	PM2.5D	PM2.5T	BCO2	NBCO2	CO2T	CH4	N2O	R	CO2e
Daily, Summer (Max)	-	_	_	-	-	-	_	-	-	-	-	-	_	-	_	-	_	_
Governm ent Office Building	8.45	7.65	7.26	68.8	0.16	0.11	14.1	14.2	0.11	3.57	3.68	_	16,910	16,910	0.78	0.76	63.0	17,220
Total	8.45	7.65	7.26	68.8	0.16	0.11	14.1	14.2	0.11	3.57	3.68	_	16,910	16,910	0.78	0.76	63.0	17,220
Daily, Winter (Max)	_	_	_	_	_	_	_	_	_	_	_	_	_	_	_	_	_	_
Governm ent Office Building	7.90	7.10	7.81	57.4	0.15	0.11	14.1	14.2	0.11	3.57	3.68	_	15,848	15,848	0.81	0.79	1.63	16,105
Total	7.90	7.10	7.81	57.4	0.15	0.11	14.1	14.2	0.11	3.57	3.68	_	15,848	15,848	0.81	0.79	1.63	16,105
Annual	_	_	_	<u> </u>	_	_	_	_	_	_	_	_	_	_	_	_	_	_
Governm ent Office Building	1.02	0.92	1.04	7.77	0.02	0.01	1.83	1.84	0.01	0.46	0.48	_	1,894	1,894	0.10	0.09	3.21	1,927
Total	1.02	0.92	1.04	7.77	0.02	0.01	1.83	1.84	0.01	0.46	0.48	_	1,894	1,894	0.10	0.09	3.21	1,927

### 4.2. Energy

#### 4.2.1. Electricity Emissions By Land Use - Unmitigated

Land	TOG	ROG	NOx	со	SO2	PM10E	PM10D	PM10T	PM2.5E	PM2.5D	PM2.5T	BCO2	NBCO2	CO2T	CH4	N2O	R	CO2e
Use																		

Daily, Summer (Max)	_	_	_	_	_	_	_	_	_	_	_	_	_	_	_	_	_	_
Governm ent Office Building	_	_	_	_	_	_	_	_	_	_	_	_	801	801	0.05	0.01	_	804
Total	_	_	_	_	_	_	_	_	_	_	_	_	801	801	0.05	0.01	_	804
Daily, Winter (Max)	_	_	_	_	_	_	_	_	_	_	_	_	_	_	_	_	_	_
Governm ent Office Building		_	_	_	_	_	_	_	_	_	_	_	801	801	0.05	0.01	_	804
Total	_	_	_	_	_	_	_	_	_	_	_	_	801	801	0.05	0.01	_	804
Annual	_	_	_	_	_	_	_	_	_	_	_	_	_	_	_	_	_	_
Governm ent Office Building		_	_	_	_	_	_	_	_	_	_	_	133	133	0.01	< 0.005	_	133
Total	_	_	_	_	_	_	_	_	_	_	_	_	133	133	0.01	< 0.005	_	133

### 4.2.2. Electricity Emissions By Land Use - Mitigated

Land Use	TOG	ROG		со	SO2	PM10E	PM10D	PM10T	PM2.5E	PM2.5D	PM2.5T	BCO2	NBCO2	CO2T	CH4	N2O	R	CO2e
Daily, Summer (Max)	_	_	_	_	_	_	_	_	_	_	_	_	_	_	_	_	_	_
Governm ent Office Building	_	_	_	_	_	_	_	_	_	_	_	_	801	801	0.05	0.01	_	804

Total	_	_	_	_	_	_	_	_	_	_	_	_	801	801	0.05	0.01	_	804
Daily, Winter (Max)	_	_	_	_	_	_	_	_	_	_	_	_	_	_	_	_	_	_
Governm ent Office Building	_	_	_	_	_	_	_	_	_	_	_	_	801	801	0.05	0.01	_	804
Total	_	_	_	_	_	_	_	_	_	_	_	_	801	801	0.05	0.01	_	804
Annual	_	_	_	_	_	_	_	_	_	_	_	_	_	_	_	_	_	_
Governm ent Office Building	_	_	_	_	_	_	_	_	_	_	_	_	133	133	0.01	< 0.005	_	133
Total	_	_	_	_	_	_	_	_	_	_	_	_	133	133	0.01	< 0.005	_	133

## 4.2.3. Natural Gas Emissions By Land Use - Unmitigated

Land Use	TOG	ROG	NOx	со	SO2	PM10E	PM10D	PM10T	PM2.5E	PM2.5D	PM2.5T	BCO2	NBCO2	CO2T	CH4	N2O	R	CO2e
Daily, Summer (Max)	_	_	_	_	_	_	_	_	_	_	_	_	_	_	_	_	_	_
Governm ent Office Building	0.03	0.01	0.23	0.20	< 0.005	0.02	_	0.02	0.02	_	0.02	_	277	277	0.02	< 0.005	_	278
Total	0.03	0.01	0.23	0.20	< 0.005	0.02	_	0.02	0.02	_	0.02	_	277	277	0.02	< 0.005	_	278
Daily, Winter (Max)	_	_	_	_	_	_	_	_	_	_	_	_	_	_	_	_	_	_

Governm ent Office Building	0.03	0.01	0.23	0.20	< 0.005	0.02	_	0.02	0.02	_	0.02	_	277	277	0.02	< 0.005	_	278
Total	0.03	0.01	0.23	0.20	< 0.005	0.02	_	0.02	0.02	_	0.02	_	277	277	0.02	< 0.005	_	278
Annual	_	_	_	_	_	_	_	_	_	_	_	_	_	_	_	_	_	_
Governm ent Office Building	< 0.005	< 0.005	0.04	0.04	< 0.005	< 0.005	_	< 0.005	< 0.005	_	< 0.005	_	45.9	45.9	< 0.005	< 0.005	_	46.0
Total	< 0.005	< 0.005	0.04	0.04	< 0.005	< 0.005	_	< 0.005	< 0.005	_	< 0.005	_	45.9	45.9	< 0.005	< 0.005	_	46.0

# 4.2.4. Natural Gas Emissions By Land Use - Mitigated

					ioi aiiiic		i de la companya de											
Land Use	TOG	ROG	NOx	со	SO2	PM10E	PM10D	PM10T	PM2.5E	PM2.5D	PM2.5T	BCO2	NBCO2	CO2T	CH4	N2O	R	CO2e
Daily, Summer (Max)	_	_	_	_	_	_	_	_	_	_	_	_	_	_	_	_	_	_
Governm ent Office Building	0.03	0.01	0.23	0.20	< 0.005	0.02		0.02	0.02	_	0.02	_	277	277	0.02	< 0.005		278
Total	0.03	0.01	0.23	0.20	< 0.005	0.02	_	0.02	0.02	_	0.02	_	277	277	0.02	< 0.005	_	278
Daily, Winter (Max)	_	_	_	_	_	_	_	_	_	_	_	_	_	_	_	_	_	_
Governm ent Office Building	0.03	0.01	0.23	0.20	< 0.005	0.02	_	0.02	0.02	_	0.02	_	277	277	0.02	< 0.005	_	278
Total	0.03	0.01	0.23	0.20	< 0.005	0.02	_	0.02	0.02	_	0.02	_	277	277	0.02	< 0.005	_	278
Annual	_	_	_	_	_	_	_	_	_	_	_	_	_	_	_	_	_	_

Governm ent	< 0.005	< 0.005	0.04	0.04	< 0.005	< 0.005	_	< 0.005	< 0.005	_	< 0.005	_	45.9	45.9	< 0.005	< 0.005	_	46.0
Total	< 0.005	< 0.005	0.04	0.04	< 0.005	< 0.005	_	< 0.005	< 0.005	_	< 0.005	_	45.9	45.9	< 0.005	< 0.005	_	46.0

### 4.3. Area Emissions by Source

### 4.3.1. Unmitigated

		(1.57 6.5	,	.,,		,	<b>U U.</b> (.	, c.c.,		,	J							
Source	TOG	ROG	NOx	со	SO2	PM10E	PM10D	PM10T	PM2.5E	PM2.5D	PM2.5T	BCO2	NBCO2	СО2Т	CH4	N2O	R	CO2e
Daily, Summer (Max)	_	_	_	_	_	_	_	_	_	_	_	_	_	_	_	_	_	_
Consum er Products	_	0.67	_	_	_	_	_	_	_	_	_	_	_	_	_	_	_	_
Architect ural Coatings		0.04	_	_	_	_	_	_	_	_	_	_	_	_	_	_	_	_
Landsca pe Equipme nt	0.24	0.22	0.01	1.37	< 0.005	< 0.005	_	< 0.005	< 0.005	_	< 0.005	_	5.63	5.63	< 0.005	< 0.005	_	5.65
Total	0.24	0.94	0.01	1.37	< 0.005	< 0.005	_	< 0.005	< 0.005	_	< 0.005	_	5.63	5.63	< 0.005	< 0.005	_	5.65
Daily, Winter (Max)	_	_	_	_	_	_	_	_	_	_	_	_	_	_	_	_	_	_
Consum er Products	_	0.67	_	_	_	_	_	_	_	_	_	_	_	_	_	_	_	_
Architect ural Coatings		0.04	_	_	_	_			_	_	_	_	_			_	_	_
Total	_	0.71	_	_	_	_	_	_	_		_	_	_	_	_	_	_	_

Annual	_	_	_	_	_	_	_	_	_	_	_	_	_	_	_	_	_	_
Consum er Products	_	0.12	_	_	_	_	_	_	_	_	_	_	_	_	_	_	_	_
Architect ural Coatings		0.01	_	_	_	_	_	_	_	_	_	_	_	_	_	_	_	_
Landsca pe Equipme nt	0.03	0.03	< 0.005	0.17	< 0.005	< 0.005	_	< 0.005	< 0.005	_	< 0.005	_	0.64	0.64	< 0.005	< 0.005	_	0.64
Total	0.03	0.16	< 0.005	0.17	< 0.005	< 0.005	_	< 0.005	< 0.005	_	< 0.005	_	0.64	0.64	< 0.005	< 0.005	_	0.64

### 4.3.2. Mitigated

Source	TOG	ROG	NOx	со	SO2	PM10E	PM10D	PM10T	PM2.5E	PM2.5D	PM2.5T	BCO2	NBCO2	СО2Т	CH4	N2O	R	CO2e
Daily, Summer (Max)	_	_	_	_	_	_	_	_	_	_	_	_	_	_	_	_	_	_
Consum er Products	_	0.62	_	_	_	_	_	_	_	_	_	_	_	_	_	_	_	_
Architect ural Coatings	_	0.04	_	_	_	_	_	_	_	_	_	_	_	_	_	_	_	_
Landsca pe Equipme nt	0.24	0.22	0.01	1.37	< 0.005	< 0.005	_	< 0.005	< 0.005	_	< 0.005	_	5.63	5.63	< 0.005	< 0.005	_	5.65
Total	0.24	0.89	0.01	1.37	< 0.005	< 0.005	_	< 0.005	< 0.005	_	< 0.005	_	5.63	5.63	< 0.005	< 0.005	_	5.65
Daily, Winter (Max)	_	_	_	_	_	_	_	_	_	_	_	_	_	_	_	_	_	_

Consum er	_	0.62	_	_	_	_	_	_	_	_	_	_	_	_	_	_	_	_
Architect ural Coatings	_	0.04	_	_	_	_	_	_	_		_		_	_	_	_	_	_
Total	_	0.66	_	_	_	_	_	_	_	_	_	_	_	_	_	_	_	_
Annual	_	_	_	_	_	_	_	_	_	_	_	_	_	_	_	_	_	_
Consum er Products	_	0.11	_	_	_	_	_	_	_	_	_	_	_	_	_	_	_	_
Architect ural Coatings	_	0.01	_	_	_	_	_	_	_	_	_	_	_	_	_	_	_	_
Landsca pe Equipme nt	0.03	0.03	< 0.005	0.17	< 0.005	< 0.005	_	< 0.005	< 0.005	_	< 0.005	_	0.64	0.64	< 0.005	< 0.005	_	0.64
Total	0.03	0.15	< 0.005	0.17	< 0.005	< 0.005	_	< 0.005	< 0.005	_	< 0.005	_	0.64	0.64	< 0.005	< 0.005	_	0.64

## 4.4. Water Emissions by Land Use

### 4.4.1. Unmitigated

Land Use	TOG	ROG	NOx	со	SO2	PM10E	PM10D	PM10T	PM2.5E	PM2.5D	PM2.5T	BCO2	NBCO2	CO2T	CH4	N2O	R	CO2e
Daily, Summer (Max)	_	_	_	_	_	_	_	_	_	_	_	_	_	_	_	_	_	_
Governm ent Office Building	_	_	_	_	_	_	_	_	_	_	_	31.5	165	196	3.24	0.08	_	300
Total	_	_	_	_	_	_	_	_	_	_	_	31.5	165	196	3.24	0.08	_	300

Daily, Winter (Max)	_	_	_	_	_	_	_	_	_	_	_	_	_	_	_	_	_	_
Governm ent Office Building	_	_	_	_	_	_	_	_	_	_	_	31.5	165	196	3.24	0.08	_	300
Total	_	_	_	_	_	_	_	_		_	_	31.5	165	196	3.24	0.08	_	300
Annual	_	_	_	_	_	_	_	_	_	_	_	_	_	_	_	_	_	_
Governm ent Office Building	_	_	_	_	_	_	_	_	_	_	_	5.22	27.2	32.5	0.54	0.01	_	49.7
Total	_	_	_	_	_	_	_	_	_	_	_	5.22	27.2	32.5	0.54	0.01	_	49.7

### 4.4.2. Mitigated

Land Use	TOG	ROG		СО						PM2.5D		BCO2	NBCO2	CO2T	CH4	N2O	R	CO2e
Daily, Summer (Max)	_	_	_	_	_	_	_	_	_	_	_	_	_	_	_	_	_	_
Governm ent Office Building	_	_	_	_	_	_	_	_	_	_	_	31.5	165	196	3.24	0.08	_	300
Total	_	_	_	_		_	_	_		_	_	31.5	165	196	3.24	0.08	_	300
Daily, Winter (Max)	_	_	_	_	_	_	_	_	_	_	_	_	_	_	_	_	_	_
Governm ent Office Building	_	_	_	_	_	_	_	_	_	_	_	31.5	165	196	3.24	0.08	_	300

Total	_	_	_	_	_	_	_	_	_	_	_	31.5	165	196	3.24	0.08	_	300
Annual	_	_	_	_	_	_	_	_	_	_	_	_	_	_	_	_	_	_
Governm ent Office Building	_	_	_	_	_	_	_	_	_	_	_	5.22	27.2	32.5	0.54	0.01	_	49.7
Total	_	_	_	_	_	_	_	_	_	_	_	5.22	27.2	32.5	0.54	0.01	_	49.7

## 4.5. Waste Emissions by Land Use

## 4.5.1. Unmitigated

	TOG	ROG	NOx	CO	SO2		i i			PM2.5D		BCO2	NBCO2	CO2T	CH4	N2O	R	CO2e
Use	100	ROG	INOX		302	FINITOL	FINITUD	FINITOT	FIVIZ.JE	FIVIZ.JD	FIVIZ.51	BC02	INBCOZ	0021	0114	INZU	l'	0026
Daily, Summer (Max)	_	_	_	_	_	_	_	_	_	_	_	_	_	_	_	_	_	_
Governm ent Office Building		_	_	_	_	_	_	_	_	_	_	41.5	0.00	41.5	4.15	0.00	_	145
Total	_	_	_	_	_	_	_	_	_	_	_	41.5	0.00	41.5	4.15	0.00	_	145
Daily, Winter (Max)	_	_	_	_	_	_	_	_	_	_	_	_	_	_	_	_	_	_
Governm ent Office Building	_	_	_	_	_	_	_	_	_	_	_	41.5	0.00	41.5	4.15	0.00	_	145
Total	_	_	_	_	_	_	_	_	_	_	_	41.5	0.00	41.5	4.15	0.00	_	145
Annual	_	_	_	_	_	_	_	_	_	_	_	_	_	_	_	_	_	_

Governm	_	_	_	_	_	_	_	_	_	_	_	6.87	0.00	6.87	0.69	0.00	_	24.0
ent Office Building																		
Total	_	_	_	_	_	_	_	_	_	_	_	6.87	0.00	6.87	0.69	0.00	_	24.0

## 4.5.2. Mitigated

Ontona	Ollutari	is (ib/da	y ioi dali	y, tOil/yi	ioi ailiic	iai) and i	01103 (1	orday loi	daily, iv	117 91 101	ariridarj							
Land Use	TOG	ROG	NOx	со	SO2	PM10E	PM10D	PM10T	PM2.5E	PM2.5D	PM2.5T	BCO2	NBCO2	СО2Т	CH4	N2O	R	CO2e
Daily, Summer (Max)	_	_	_	_	_	_	_	_	_	_	_	_	_	_	_	_	_	_
Governm ent Office Building	_	_	_	_	_	_		_	_	_	_	41.5	0.00	41.5	4.15	0.00	_	145
Total	_	_	_	_	_	_	_	_	_	_	_	41.5	0.00	41.5	4.15	0.00	_	145
Daily, Winter (Max)	_	_	_	_	_	_	_	_	_	_	_	_	_	_	_	_	_	_
Governm ent Office Building	_	_	_	_	_	_	_	_	_	_	_	41.5	0.00	41.5	4.15	0.00	_	145
Total	_	_	_	_	_	_	_	_	_	_	_	41.5	0.00	41.5	4.15	0.00	_	145
Annual	_	_	_	_	_	_	_	_	_	_	_	_	_	_	_	_	_	_
Governm ent Office Building	_	_	_	_	_	_	_	_	_	_	_	6.87	0.00	6.87	0.69	0.00	_	24.0
Total	_	_	_	_	_	_	_	_	_	_	_	6.87	0.00	6.87	0.69	0.00	_	24.0

## 4.6. Refrigerant Emissions by Land Use

#### 4.6.1. Unmitigated

Criteria Pollutants (lb/day for daily, ton/yr for annual) and GHGs (lb/day for daily, MT/yr for annual)

Land Use	TOG	ROG	NOx	со	SO2	PM10E	PM10D	PM10T	PM2.5E	PM2.5D	PM2.5T	BCO2	NBCO2	CO2T	CH4	N2O	R	CO2e
Daily, Summer (Max)	_	_	_	_	_	_	_	_	_	_	_	_	_	_	_	_	_	_
Governm ent Office Building	_	_	_	_	_	_	_	_	_	_	_	_	_	_	_	_	0.08	0.08
Total	_	_	_	_	_	_	_	_	_	_	_	_	_	_	_	_	0.08	0.08
Daily, Winter (Max)	_		_	_	_	_	_	_	_	_	_	_	_	_	_	_	_	_
Governm ent Office Building	_	_	_	_	_	_	_	_	_	_	_	_	_	_	_	_	0.08	0.08
Total	_	_	_	_	_	_	_	_	_	_	_	_	_	_	_	_	0.08	0.08
Annual	_	_	_	_	_	_	_	_	_	_	_	_	_	_	_	_	_	_
Governm ent Office Building	_	_	_	_	_	_	_	_	_	_	_	_	_	_	_	_	0.01	0.01
Total	_	_	_	_	_	_	_	_	_	_	_	_	_	_	_	_	0.01	0.01

#### 4.6.2. Mitigated

		•	•	, ,		,												
Land	TOG	ROG	NOx	СО	SO2	PM10E	PM10D	PM10T	PM2.5E	PM2.5D	PM2.5T	BCO2	NBCO2	CO2T	CH4	N2O	R	CO2e
Use																		

Daily, Summer (Max)	_	_	_			_	_	_	_		_	_	_	_	_	_		_
Governm ent Office Building	_	_	_	_	_	_	_	_	_	_	_	_	_	_	_	_	0.08	0.08
Total	_	_	_	_	_	_	_	_	_	_	_	_	_	_	_	_	0.08	0.08
Daily, Winter (Max)	_	_	_	_	_	_	_	_	_	_	_	_	_	_	_	_	_	_
Governm ent Office Building		_	_	_	_	_	_	_	_	_	_	_	_	_	_	_	0.08	0.08
Total	_	_	_	_	_	_	_	_	_	_	_	_	_	_	_	_	0.08	0.08
Annual	_	_	_	_	_	_	_	_	_	_	_	_	_	_	_	_	_	_
Governm ent Office Building	_	_	_	_	_	_	_	_	_	_	_	_	_	_	_	_	0.01	0.01
Total	_	_	_	_	_	_	_	_	_	_	_	_	_	_	_	_	0.01	0.01

## 4.7. Offroad Emissions By Equipment Type

### 4.7.1. Unmitigated

Equipme nt Type	TOG	ROG	NOx	со	SO2	PM10E	PM10D	PM10T	PM2.5E	PM2.5D	PM2.5T	BCO2	NBCO2	CO2T	CH4	N2O	R	CO2e
Daily, Summer (Max)	_	_	_	_	_	_	_	_	_	_	_	_	_	_	_	_	_	_
Total	_	_	_	_	_	_	_	_	_	_	_	_	_	_	_	_	_	_

Daily, Winter (Max)	_	_	_	_	_	_	_	_	_	_	_	_	_	_	_	_	_	_
Total	_	_	_	_	_	_	_	_	_	_	_	_	_	_	_	_	_	_
Annual	_	_	_	_	_	_	_	_	_	_	_	_	_	_	_	_	_	_
Total	_	_	_	_	_	_	_	_	_	_	_	_	_	_	_	_	_	_

### 4.7.2. Mitigated

Criteria Pollutants (lb/day for daily, ton/yr for annual) and GHGs (lb/day for daily, MT/yr for annual)

Equipme nt		ROG		со	SO2		,		PM2.5E	PM2.5D		BCO2	NBCO2	CO2T	CH4	N2O	R	CO2e
Type Daily, Summer (Max)	_	_	_	_	_	_	_	_	_	_	_	_	_	_	_	_	_	_
Total	_	_	_	_	_	_	_	_	_	_	_	_	_	_	_	_	_	_
Daily, Winter (Max)	_	_	_	_	_	_	_	_	_	_	_	_	_	_	_	_	_	_
Total	_	_	_	_	_	_	_	_	_	_	_	_	_	_	_	_	_	_
Annual	_	_	_	_	_	_	_	_	_	_	_	_	_	_	_	_	_	_
Total	_	_	_	_	_	_	_	_	_	_	_	_	_	_	_	_	_	_

## 4.8. Stationary Emissions By Equipment Type

#### 4.8.1. Unmitigated

				<i>y</i> ,														
Equipme	TOG	ROG	NOx	со	SO2	PM10E	PM10D	PM10T	PM2.5E	PM2.5D	PM2.5T	BCO2	NBCO2	CO2T	CH4	N2O	R	CO2e
nt																		
Туре																		

Daily, Summer (Max)	_	_	_	_	_	_	_	_	_	_	_	_	_	_	_	_	_	_
Total	_	_	_	_	_	_	_	_	_	_	_	_	_	_	_	_	_	_
Daily, Winter (Max)	_	_	_	_	_	_	_	_	_	_	_	_	_	_	_	_	_	_
Total	_	_	_	_	_	_	<u> </u>	_		_	_	_		_	_	_	_	_
Annual	_	_	_	_	_	_	_	_	_	_	_	_	_	_	_	_	_	_
Total	_	_	_	_	_	_	_	_	_	_	_	_	_	_	_	_	_	_

#### 4.8.2. Mitigated

Criteria Pollutants (lb/day for daily, ton/yr for annual) and GHGs (lb/day for daily, MT/yr for annual)

		( ( ) ( ) ( )	,	<i>J</i> , <i>J</i> -		,		or day io.	<b>J</b> ,									
Equipme nt Type	TOG	ROG	NOx	со	SO2	PM10E	PM10D	PM10T	PM2.5E	PM2.5D	PM2.5T	BCO2	NBCO2	CO2T	CH4	N2O	R	CO2e
Daily, Summer (Max)	_	_	_	_	_	_	_	_	_	_	_	_	_	_	_	_	_	_
Total	_	_	_	_	_	_	_	_	_	_	_	_	_	_	_	_	_	_
Daily, Winter (Max)	_	_	_	_	_	_	_	_	_	_	_	_	_	_	_	_	_	_
Total	_	_	_	_	_	_	_	_	_	_	_	_	_	_	_	_	_	_
Annual	_	_	_	_	_	_	_	_	_	_	_	_	_	_	_	_	_	_
Total	_	_	_	_	_	_	_	_	_	_	_	_	_	_	_	_	_	_

## 4.9. User Defined Emissions By Equipment Type

### 4.9.1. Unmitigated

Equipme Type	TOG	ROG	NOx	СО	SO2	PM10E	PM10D	PM10T	PM2.5E	PM2.5D	PM2.5T	BCO2	NBCO2	СО2Т	CH4	N2O	R	CO2e
Daily, Summer (Max)	_	_	_	_	_	_	_	_	_	_	_	_	_	_	_	_	_	_
Total	_	_	_	_	_	_	_	_	_	_	_	_	_	_	_	_	_	_
Daily, Winter (Max)	_	_	_	_	_	_	_	_	_	_	_	_	_	_	_	_	_	_
Total	_	_	_	_	_	_	_	_	_	_	_	_	_	_	_	_	_	_
Annual	_	_	_	_	_	_	_	_	_	_	_	_	_	_	_	_	_	_
Total	_	_	_	_	_	_	_	_	_	_	_	_	_	_	_	_	_	_

### 4.9.2. Mitigated

Criteria Pollutants (lb/day for daily, ton/yr for annual) and GHGs (lb/day for daily, MT/yr for annual)

Equipme nt Type	TOG	ROG	NOx	СО	SO2	PM10E			PM2.5E	PM2.5D	PM2.5T	BCO2	NBCO2	CO2T	CH4	N2O	R	CO2e
Daily, Summer (Max)	_	_	_	_	_	_	_	_	_	_	_	_	_	_	_	_	_	_
Total	_	_	_	_	_	_	_	_	_	_	_	_	_	_	_	_	_	_
Daily, Winter (Max)	_	_	_	_	_	_	_	_	_	_	_	_	_	_	_	_	_	_
Total	_	_	_	_	_	_	_	_	_	_	_	_	_	_	_	_	_	_
Annual	_	_	_	_	_	_	_	_	_	_	_	_	_	_	_	_	_	_
Total	_	_	_	_	_	_	_	_	_	_	_	_	_	_	_	_	_	_

## 4.10. Soil Carbon Accumulation By Vegetation Type

#### 4.10.1. Soil Carbon Accumulation By Vegetation Type - Unmitigated

Criteria Pollutants (lb/day for daily, ton/yr for annual) and GHGs (lb/day for daily, MT/yr for annual)

Vegetatio n						PM10E	PM10D			PM2.5D		BCO2	NBCO2	CO2T	CH4	N2O	R	CO2e
Daily, Summer (Max)	_	_	_	_	_	_	_	_	_	_	_	_	_	_	_	_	_	_
Total	_	_	_	_	_	_	_	_	_	_	_	_	_	_	_	_	_	
Daily, Winter (Max)	_	_	_	_	_	_	_	_	_	_	_	_	_	_	_	_	_	_
Total	_	_	_	_	_	_	_	_	_	_	_	_	_	_	_	_	_	<u> </u>
Annual	_	_	_	_	_	_	_	_	_	_	_	_	_	_	_	_	_	
Total	_	_	_	_	_	_	_	_	_	_	_	_	_	_	_	_	_	_

#### 4.10.2. Above and Belowground Carbon Accumulation by Land Use Type - Unmitigated

Land Use	TOG	ROG		со	SO2	PM10E			PM2.5E	PM2.5D	PM2.5T	BCO2	NBCO2	CO2T	CH4	N2O	R	CO2e
Daily, Summer (Max)	_	_	_	_	_	_	_	_	_	_	_	_	_	_	_	_	_	_
Total	_		_	_	_	_	_	_	_	_	_	_	_	_	_	_		_
Daily, Winter (Max)	_	_	_	_	_	_	_	_	_	_	_	_	_	_	_	_	_	_
Total	_	_	_	_	_	_	_	_	_	_	_	_	_	_	_	_	_	_
Annual	_	_	_	_	_	_	_	_	_	_	_	_	_	_	_	_	_	_
Total	_	_	_	_	_	_	_	_	_	_	_	_	_	_	_	_	_	_

### 4.10.3. Avoided and Sequestered Emissions by Species - Unmitigated

Species	TOG	ROG	NOx	CO CO	SO2			b/day for PM10T				BCO2	NBCO2	CO2T	CH4	N2O	R	CO2e
Daily, Summer (Max)	_	_	_	_	_	_	_	_	_	_	_	_	_	_	_	_	_	_
Avoided	_	_	_	_	_	_	_	_	_	_	_	_	_	_	_	_	_	_
Subtotal	_	_	_	_	_	_	_	_	_	_	_	_	_	_	_	_	_	_
Sequest ered	_	_	_	_	_	_	_	_	_	_	_	_	_	_	_	_	_	_
Subtotal	_	_	_	_	_	_	_	_	_	_	_	_	_	_	_	_	_	_
Remove d	_	_	_	_	_	_	_	_	_	_	_	_	_	_	_	_	_	_
Subtotal	_	_	_	_	_	_	_	_	_	_	_	_	_	_	_	_	_	_
_	_	_	_	_	_	_	_	_	_	_	_	_	_	_	_	_	_	_
Daily, Winter (Max)	_	_	_	_	_	_	_	_	_	_	_	_	_	_	_	_	_	_
Avoided	_	_	_	_	_	_	_	_	_	_	_	_	_	_	_	_	_	_
Subtotal	_	_	_	_	_	_	_	_	_	_	_	_	_	_	_	_	_	_
Sequest ered	_	_	_	_	_	_	_	_	_	_	_	_	_	_	_	_	_	_
Subtotal	_	_	_	_	_	_	_	_	_	_	_	_	_	_	_	_	_	_
Remove d	_	_	_	_	_	_	_	_	_	_	_	_	_	_	_	_	_	_
Subtotal	_	_	_	_	_	_	_	_	_	_	_	_	_	_	_	_	_	_
_	_	_	_	_	_	_	_	_	_	_	_	_	_	_	_	_	_	_
Annual	_	_	_	_	_	_	_	_	_	_	_	_	_	_	_	_	_	_
Avoided	_	_	_	_	_	_	_	_	_	_	_	_	_	_	_	_	_	_
Subtotal	_	_	_	_	_	_	_	_	_	_	_	_	_	_	_	_	_	_

Sequest	_	_	_	_	_	_	_	_	_	_	_	_	_	_	_	_	_	_
Subtotal	_	_	_	_	_	_	_	_	_	_	_	_	_	_	_	_	_	_
Remove d	_	_	_	_	_	_	_	_	_	_	_	_	_	_	_	_	_	_
Subtotal	_	_	_	_	_	_	_	_	_	_	_	_	_	_	_	_	_	_
_	_	_	_	_	_	_	_	_	_	_	_	_	_	_	_	_	_	_

#### 4.10.4. Soil Carbon Accumulation By Vegetation Type - Mitigated

Criteria Pollutants (lb/day for daily, ton/yr for annual) and GHGs (lb/day for daily, MT/yr for annual)

Vegetatio	TOG							PM10T				BCO2	NBCO2	CO2T	CH4	N2O	R	CO2e
Daily, Summer (Max)	_	_	_	_	_	_	_	_	_	_	_	_	_	_	_	_	_	_
Total	_	_	_	_	_	_	_	_	_	_	_	_	_	_	_	_	_	_
Daily, Winter (Max)		_	_	_	_	_	_	_	_	_	_	_	_	_	_	_	_	_
Total	_	_	_	_	_	_	_	_	_	_	_	_	_	_	_	_	_	_
Annual	_	_	_	_	_	_	_	_	_	_	_	_	_	_	_	_	_	_
Total	_	_	_	_	_	_	_	_	_	_	_	_	_	_	_	_	_	_

#### 4.10.5. Above and Belowground Carbon Accumulation by Land Use Type - Mitigated

Land Use	TOG	ROG	NOx	со	SO2	PM10E	PM10D	PM10T	PM2.5E	PM2.5D	PM2.5T	BCO2	NBCO2	CO2T	CH4	N2O	R	CO2e
Daily, Summer (Max)	_	_	_	_	_	_	_	_	_	_	_	_	_	_	_	_	_	_
Total	_	_	_	_	_	_	_	_	_	_	_	_	_	_	_	_	_	_

Daily, Winter (Max)	_	_	_	_	_	_	_	_	_	_	_	_	_	_	_	_	_	_
Total	_	_	_	_	_	_	_	_		_	_	_	_	_	_	_		_
Annual	_	_	_	_	_	_	_	_	_	_	_	_	_	_	_	_	_	_
Total	_	_	_	_	_	_	_	_	_	_	_	_	_	_	_	_	_	_

## 4.10.6. Avoided and Sequestered Emissions by Species - Mitigated

Species	TOG	ROG	NOx	co	SO2	PM10E	PM10D		PM2.5E	PM2 5D	PM2.5T	BCO2	NBCO2	СО2Т	CH4	N2O	R	CO2e
	100	NOG-	INOX		302	PIVITOL	TIVITUD	IVITOT	I-IVIZ.SE	I-IVIZ.5D	1-1012.51	BCOZ	NBCO2	0021	CI 14	1420	1	COZE
Daily, Summer (Max)	_	_	_	_	_	_	_	_	_	_	_	_	_	_	_	_	_	_
Avoided	_	_	_	_	_	_	_	_	_	_	_	_	_	_	_	_	_	_
Subtotal	_	_	_	_	_	_	_	_	_	_	_	_	_	_	_	_	_	_
Sequest ered	_	_	_	_	_	_	_	_	_	_	_	_	_	_	_	_	_	_
Subtotal	_	_	_	_	_	_	_	_	_	_	_	_	_	_	_	_	_	_
Remove d	_	_	_	_	_	_	_	_	_	_	_	_	_	_	_	_	_	_
Subtotal	_	_	_	_	_	_	_	_	_	_	_	_	_	_	_	_	_	_
_	_	_	_	_	_	_	_	_	_	_	_	_	_	_	_	_	_	_
Daily, Winter (Max)	_	_	_	_	_	_	_	_	_	_	_	_	_	_	_	_	_	_
Avoided	_	_	_	_	_	_	_	_	_	_	_	_	_	_	_	_	_	_
Subtotal	_	_	_	_	_	_	_	_	_	_	_	_	_	_	_	_	_	_
Sequest ered	_	_	_	_	_	_	_	_	_	_	_	_	_	_	_	_	_	_
Subtotal	_	_	_	-	_	_	_	_	_	_	_	_	_	_	_	_	_	_

Remove d	_	_	_	_	_	_	_	_	_	_	_	_	_	_	_	_	_	_
Subtotal	_	_	_	_	_	_	_	_	_	_	_	_	_	_	_	_	_	_
_	_	_	_	_	_	_	_	_	_	_	_	_	_	_	_	_	_	_
Annual	_	_	_	_	_	_	_	_	_	_	_	_	_	_	_	_	_	_
Avoided	_	_	_	_	_	_	_	_	_	_	<u> </u>	_	_	_	_	_	_	_
Subtotal	_	_	_	_	_	_	_	_	_	_	_	_	_	_	_	_	_	_
Sequest ered	_	_	_	_	_	_	_	_	_	_	_	_	_	_	_	_	_	_
Subtotal	_	_	_	_	_	_	_	_	_	_	_	_	_	_	_	_	_	_
Remove d	_	_	_	_	_	_	_	_	_	_	_	_	_	_	_	_	_	_
Subtotal	_	_	_	_	_	_	_	_	_	_	_	_	_	_	_	_	_	_
_	_	_	_	_	_	_	_	_	_	_	_	_	_	_	_	_	_	_

# 5. Activity Data

## 5.1. Construction Schedule

Phase Name	Phase Type	Start Date	End Date	Days Per Week	Work Days per Phase	Phase Description
Site Demolition	Demolition	12/13/2023	1/11/2024	5.00	25.0	_
Site Prep	Site Preparation	12/25/2023	1/1/2024	5.00	6.00	_
Grading	Grading	1/12/2024	1/31/2024	5.00	25.0	_
Building Shell and Core	Building Construction	2/14/2024	1/6/2025	5.00	200	_
Foundation	Paving	11/5/2024	12/5/2024	5.00	25.0	_
Building Interior	Architectural Coating	12/6/2024	1/6/2025	5.00	25.0	_
Underground Building Utilities (wet and dry)	Trenching	1/26/2024	2/14/2024	5.00	14.0	_

## 5.2. Off-Road Equipment

## 5.2.1. Unmitigated

Phase Name	Equipment Type	Fuel Type	Engine Tier	Number per Day	Hours Per Day	Horsepower	Load Factor
Site Demolition	Concrete/Industrial Saws	Diesel	Average	1.00	8.00	33.0	0.73
Site Prep	Cranes	Diesel	Average	1.00	8.00	367	0.29
Site Prep	Crushing/Proc. Equipment	Gasoline	Average	1.00	8.00	12.0	0.85
Site Prep	Excavators	Diesel	Average	1.00	8.00	36.0	0.38
Site Prep	Rubber Tired Loaders	Diesel	Average	1.00	8.00	150	0.36
Site Prep	Skid Steer Loaders	Diesel	Average	2.00	8.00	71.0	0.37
Site Prep	Graders	Diesel	Average	1.00	8.00	148	0.41
Grading	Graders	Diesel	Average	2.00	8.00	148	0.41
Grading	Tractors/Loaders/Backh oes	Diesel	Average	1.00	7.00	84.0	0.37
Grading	Bore/Drill Rigs	Diesel	Average	1.00	8.00	83.0	0.50
Grading	Excavators	Diesel	Average	1.00	8.00	36.0	0.38
Grading	Off-Highway Tractors	Diesel	Average	1.00	8.00	38.0	0.44
Grading	Rubber Tired Loaders	Diesel	Average	2.00	8.00	150	0.36
Grading	Skid Steer Loaders	Diesel	Average	2.00	8.00	71.0	0.37
Building Shell and Core	Cranes	Diesel	Average	1.00	6.00	367	0.29
Building Shell and Core	Tractors/Loaders/Backh oes	Diesel	Average	1.00	6.00	84.0	0.37
Building Shell and Core	Bore/Drill Rigs	Diesel	Average	1.00	8.00	83.0	0.50
Building Shell and Core	Concrete/Industrial Saws	Diesel	Average	2.00	8.00	33.0	0.73
Building Shell and Core	Excavators	Diesel	Average	1.00	8.00	36.0	0.38
Building Shell and Core	Graders	Diesel	Average	1.00	8.00	148	0.41

Building Shell and Core	Paving Equipment	Diesel	Average	1.00	8.00	89.0	0.36
Building Shell and Core	Rollers	Diesel	Average	1.00	8.00	36.0	0.38
Building Shell and Core	Rough Terrain Forklifts	Diesel	Average	2.00	8.00	96.0	0.40
Building Shell and Core	Rubber Tired Loaders	Diesel	Average	1.00	8.00	150	0.36
Building Shell and Core	Skid Steer Loaders	Diesel	Average	3.00	8.00	71.0	0.37
Foundation	Graders	Diesel	Average	1.00	8.00	148	0.41
Foundation	Pavers	Diesel	Average	1.00	8.00	81.0	0.42
Foundation	Rollers	Diesel	Average	1.00	8.00	36.0	0.38
Foundation	Rubber Tired Loaders	Diesel	Average	1.00	8.00	150	0.36
Foundation	Tractors/Loaders/Backh oes	Diesel	Average	1.00	8.00	84.0	0.37

## 5.2.2. Mitigated

Phase Name	Equipment Type	Fuel Type	Engine Tier	Number per Day	Hours Per Day	Horsepower	Load Factor
Site Demolition	Concrete/Industrial Saws	Diesel	Average	1.00	8.00	33.0	0.73
Site Prep	Cranes	Diesel	Average	1.00	8.00	367	0.29
Site Prep	Crushing/Proc. Equipment	Gasoline	Average	1.00	8.00	12.0	0.85
Site Prep	Excavators	Diesel	Average	1.00	8.00	36.0	0.38
Site Prep	Rubber Tired Loaders	Diesel	Average	1.00	8.00	150	0.36
Site Prep	Skid Steer Loaders	Diesel	Average	2.00	8.00	71.0	0.37
Site Prep	Graders	Diesel	Average	1.00	8.00	148	0.41
Grading	Graders	Diesel	Average	2.00	8.00	148	0.41
Grading	Tractors/Loaders/Backh oes	Diesel	Average	1.00	7.00	84.0	0.37
Grading	Bore/Drill Rigs	Diesel	Average	1.00	8.00	83.0	0.50
Grading	Excavators	Diesel	Average	1.00	8.00	36.0	0.38
Grading	Off-Highway Tractors	Diesel	Average	1.00	8.00	38.0	0.44

75 / 92

Grading	Rubber Tired Loaders	Diesel	Average	2.00	8.00	150	0.36
Grading	Skid Steer Loaders	Diesel	Average	2.00	8.00	71.0	0.37
Building Shell and Core	Cranes	Diesel	Average	1.00	6.00	367	0.29
Building Shell and Core	Tractors/Loaders/Backh oes	Diesel	Average	1.00	6.00	84.0	0.37
Building Shell and Core	Bore/Drill Rigs	Diesel	Average	1.00	8.00	83.0	0.50
Building Shell and Core	Concrete/Industrial Saws	Diesel	Average	2.00	8.00	33.0	0.73
Building Shell and Core	Excavators	Diesel	Average	1.00	8.00	36.0	0.38
Building Shell and Core	Graders	Diesel	Average	1.00	8.00	148	0.41
Building Shell and Core	Paving Equipment	Diesel	Average	1.00	8.00	89.0	0.36
Building Shell and Core	Rollers	Diesel	Average	1.00	8.00	36.0	0.38
Building Shell and Core	Rough Terrain Forklifts	Diesel	Average	2.00	8.00	96.0	0.40
Building Shell and Core	Rubber Tired Loaders	Diesel	Average	1.00	8.00	150	0.36
Building Shell and Core	Skid Steer Loaders	Diesel	Average	3.00	8.00	71.0	0.37
Foundation	Graders	Diesel	Average	1.00	8.00	148	0.41
Foundation	Pavers	Diesel	Average	1.00	8.00	81.0	0.42
Foundation	Rollers	Diesel	Average	1.00	8.00	36.0	0.38
Foundation	Rubber Tired Loaders	Diesel	Average	1.00	8.00	150	0.36
Foundation	Tractors/Loaders/Backh oes	Diesel	Average	1.00	8.00	84.0	0.37

## 5.3. Construction Vehicles

## 5.3.1. Unmitigated

Phase Name	Trip Type	One-Way Trips per Day	Miles per Trip	Vehicle Mix
Site Demolition	_	_	_	_
Site Demolition	Worker	2.50	18.5	LDA,LDT1,LDT2

Site Demolition	Vendor	_	10.2	HHDT,MHDT
Site Demolition	Hauling	7.84	20.0	HHDT
Site Demolition	Onsite truck	_	_	HHDT
Site Prep	_	_	_	_
Site Prep	Worker	17.5	18.5	LDA,LDT1,LDT2
Site Prep	Vendor	_	10.2	HHDT,MHDT
Site Prep	Hauling	0.00	20.0	HHDT
Site Prep	Onsite truck	_	_	HHDT
Grading	_	_	_	_
Grading	Worker	25.0	18.5	LDA,LDT1,LDT2
Grading	Vendor	_	10.2	HHDT,MHDT
Grading	Hauling	0.00	20.0	HHDT
Grading	Onsite truck	_	_	HHDT
Building Shell and Core	_	_	_	_
Building Shell and Core	Worker	10.1	18.5	LDA,LDT1,LDT2
Building Shell and Core	Vendor	5.16	10.2	HHDT,MHDT
Building Shell and Core	Hauling	0.00	20.0	HHDT
Building Shell and Core	Onsite truck	_	_	HHDT
Foundation	_	_	_	_
Foundation	Worker	12.5	18.5	LDA,LDT1,LDT2
Foundation	Vendor	_	10.2	HHDT,MHDT
Foundation	Hauling	0.00	20.0	HHDT
Foundation	Onsite truck	_	_	HHDT
Building Interior	_	_	_	_
Building Interior	Worker	2.02	18.5	LDA,LDT1,LDT2
Building Interior	Vendor	_	10.2	ннот,мнот
Building Interior	Hauling	0.00	20.0	HHDT

Building Interior	Onsite truck	_	_	HHDT
Underground Building Utilities (wet and dry)	_	_	_	_
Underground Building Utilities (wet and dry)	Worker	0.00	18.5	LDA,LDT1,LDT2
Underground Building Utilities (wet and dry)	Vendor	_	10.2	HHDT,MHDT
Underground Building Utilities (wet and dry)	Hauling	0.00	20.0	ннот
Underground Building Utilities (wet and dry)	Onsite truck	_	_	HHDT

## 5.3.2. Mitigated

Phase Name	Trip Type	One-Way Trips per Day	Miles per Trip	Vehicle Mix
Site Demolition	_	_	_	_
Site Demolition	Worker	2.50	18.5	LDA,LDT1,LDT2
Site Demolition	Vendor	_	10.2	HHDT,MHDT
Site Demolition	Hauling	7.84	20.0	HHDT
Site Demolition	Onsite truck	_	_	HHDT
Site Prep	_	_	_	_
Site Prep	Worker	17.5	18.5	LDA,LDT1,LDT2
Site Prep	Vendor	_	10.2	HHDT,MHDT
Site Prep	Hauling	0.00	20.0	HHDT
Site Prep	Onsite truck	_	_	HHDT
Grading	_	_	_	_
Grading	Worker	25.0	18.5	LDA,LDT1,LDT2
Grading	Vendor	_	10.2	HHDT,MHDT
Grading	Hauling	0.00	20.0	HHDT
Grading	Onsite truck	_	_	HHDT

_	_	_	_
Worker	10.1	18.5	LDA,LDT1,LDT2
Vendor	5.16	10.2	HHDT,MHDT
Hauling	0.00	20.0	HHDT
Onsite truck	_	_	HHDT
_	_	_	_
Worker	12.5	18.5	LDA,LDT1,LDT2
Vendor	_	10.2	HHDT,MHDT
Hauling	0.00	20.0	HHDT
Onsite truck	_	_	HHDT
_	_	_	_
Worker	2.02	18.5	LDA,LDT1,LDT2
Vendor	_	10.2	HHDT,MHDT
Hauling	0.00	20.0	HHDT
Onsite truck	_	_	HHDT
_	_	_	_
Worker	0.00	18.5	LDA,LDT1,LDT2
Vendor	_	10.2	HHDT,MHDT
Hauling	0.00	20.0	HHDT
Onsite truck	_	_	HHDT
	Vendor Hauling Onsite truck — Worker Vendor Hauling Onsite truck — Worker Vendor Hauling Onsite truck — Worker Vendor Hauling Onsite truck — Hauling Hauling Onsite truck — Hauling Hauling	Vendor       5.16         Hauling       0.00         Onsite truck       —         —       —         Worker       12.5         Vendor       —         Hauling       0.00         Onsite truck       —         —       Worker         Vendor       —         Hauling       0.00         Onsite truck       —         —       —         Worker       0.00         Vendor       —         Hauling       0.00	Vendor       5.16       10.2         Hauling       0.00       20.0         Onsite truck       —       —         —       —       —         Worker       12.5       18.5         Vendor       —       10.2         Hauling       0.00       20.0         Onsite truck       —       —         —       —       —         Worker       2.02       18.5         Vendor       —       10.2         Hauling       0.00       20.0         Onsite truck       —       —         —       —       —         Worker       0.00       18.5         Vendor       —       10.2         Hauling       0.00       20.0

## 5.4. Vehicles

## 5.4.1. Construction Vehicle Control Strategies

Control Strategies Applied	PM10 Reduction	PM2.5 Reduction
Apply dust suppressants to unpaved roads	84%	84%
Limit vehicle speeds on unpaved roads to 25 mph	44%	44%
Sweep paved roads once per month	9%	9%

## 5.5. Architectural Coatings

Phase Name	Residential Interior Area Coated (sq ft)	Residential Exterior Area Coated (sq ft)	Non-Residential Interior Area Coated (sq ft)	Non-Residential Exterior Area Coated (sq ft)	Parking Area Coated (sq ft)
Building Interior	0.00	0.00	47,250	15,750	_

## 5.6. Dust Mitigation

## 5.6.1. Construction Earthmoving Activities

Phase Name	Material Imported (cy)	Material Exported (cy)	Acres Graded (acres)	Material Demolished (Building Square Footage)	Acres Paved (acres)
Site Demolition	0.00	0.00	0.00	17,000	_
Site Prep	_	_	3.00	0.00	_
Grading	_	_	13.0	0.00	_
Foundation	0.00	0.00	0.00	0.00	0.00

### 5.6.2. Construction Earthmoving Control Strategies

Control Strategies Applied	Frequency (per day)	PM10 Reduction	PM2.5 Reduction
Water Exposed Area	2	61%	61%
Water Demolished Area	2	36%	36%

## 5.7. Construction Paving

Land Use	Area Paved (acres)	% Asphalt
Edita 600	71104 1 4104 (40100)	70 Nophan

Sovernment Office Building	0.00	0%

## 5.8. Construction Electricity Consumption and Emissions Factors

#### kWh per Year and Emission Factor (lb/MWh)

Year	kWh per Year	CO2	CH4	N2O
2024	0.00	532	0.03	< 0.005
2023	0.00	532	0.03	< 0.005
2025	0.00	532	0.03	< 0.005

## 5.9. Operational Mobile Sources

#### 5.9.1. Unmitigated

Land Use Type	Trips/Weekday	Trips/Saturday	Trips/Sunday	Trips/Year	VMT/Weekday	VMT/Saturday	VMT/Sunday	VMT/Year
Government Office Building	1,869	0.00	0.00	487,359	19,826	0.00	0.00	5,168,928

#### 5.9.2. Mitigated

Land Use Type	Trips/Weekday	Trips/Saturday	Trips/Sunday	Trips/Year	VMT/Weekday	VMT/Saturday	VMT/Sunday	VMT/Year
Government Office Building	1,869	0.00	0.00	487,359	19,826	0.00	0.00	5,168,928

## 5.10. Operational Area Sources

5.10.1. Hearths

5.10.1.1. Unmitigated

5.10.1.2. Mitigated

#### 5.10.2. Architectural Coatings

Residential Interior Area Coated (sq ft)	Residential Exterior Area Coated (sq ft)	Non-Residential Interior Area Coated (sq ft)	Non-Residential Exterior Area Coated (sq ft)	Parking Area Coated (sq ft)
0	0.00	47,250	15,750	_

#### 5.10.3. Landscape Equipment

Season	Unit	Value
Snow Days	day/yr	0.00
Summer Days	day/yr	250

#### 5.10.4. Landscape Equipment - Mitigated

Season	Unit	Value
Snow Days	day/yr	0.00
Summer Days	day/yr	250

## 5.11. Operational Energy Consumption

#### 5.11.1. Unmitigated

Electricity (kWh/yr) and CO2 and CH4 and N2O and Natural Gas (kBTU/yr)

Land Use		Electricity (kWh/yr)	CO2	CH4	N2O	Natural Gas (kBTU/yr)
Governme	ent Office Building	549,734	532	0.0330	0.0040	864,361

#### 5.11.2. Mitigated

Electricity (kWh/yr) and CO2 and CH4 and N2O and Natural Gas (kBTU/yr)

Land Use	Electricity (kWh/yr)	CO2	CH4	N2O	Natural Gas (kBTU/yr)
Government Office Building	549,734	532	0.0330	0.0040	864,361

## 5.12. Operational Water and Wastewater Consumption

#### 5.12.1. Unmitigated

Land Use	Indoor Water (gal/year)	Outdoor Water (gal/year)
Government Office Building	16,439,089	186,687

#### 5.12.2. Mitigated

Land Use	Indoor Water (gal/year)	Outdoor Water (gal/year)
Government Office Building	16,439,089	186,687

## 5.13. Operational Waste Generation

### 5.13.1. Unmitigated

Land Use	Waste (ton/year)	Cogeneration (kWh/year)
Government Office Building	77.0	_

#### 5.13.2. Mitigated

Land Use	Waste (ton/year)	Cogeneration (kWh/year)
Government Office Building	77.0	_

## 5.14. Operational Refrigeration and Air Conditioning Equipment

### 5.14.1. Unmitigated

Land Use Type	Equipment Type	Refrigerant	GWP	Quantity (kg)	Operations Leak Rate	Service Leak Rate	Times Serviced
Government Office Building	Household refrigerators and/or freezers	R-134a	1,430	0.02	0.60	0.00	1.00

Government Office	Other commercial A/C	R-410A	2,088	< 0.005	4.00	4.00	18.0
Building	and heat pumps						

### 5.14.2. Mitigated

Land Use Type	Equipment Type	Refrigerant	GWP	Quantity (kg)	Operations Leak Rate	Service Leak Rate	Times Serviced
Government Office Building	Household refrigerators and/or freezers	R-134a	1,430	0.02	0.60	0.00	1.00
Government Office Building	Other commercial A/C and heat pumps	R-410A	2,088	< 0.005	4.00	4.00	18.0

## 5.15. Operational Off-Road Equipment

### 5.15.1. Unmitigated

Equipment Typ	pe Fuel Type	Engine Tier	Number per Day	Hours Per Day	Horsepower	Load Factor

#### 5.15.2. Mitigated

Equipment Type Fuel Type	Engine Tier	Number per Day	Hours Per Day	Horsepower	Load Factor
--------------------------	-------------	----------------	---------------	------------	-------------

## 5.16. Stationary Sources

### 5.16.1. Emergency Generators and Fire Pumps

Equipment Type	Fuel Type	Number per Day	Hours per Day	Hours per Year	Horsepower	Load Factor
-quipinoni iypo	1 401 1990	rtarrisor por Bay	riodro por Day	riodio por rodi	Horoopowor	Loud I doto!

#### 5.16.2. Process Boilers

Equipment Type	Fuel Type	Number	Boiler Rating (MMBtu/hr)	Doily Hoot Input (MMRtu/doy)	Appuel Heat Input (MMPtu/vr)
Equipment Type	ruei type	Inditibel	Doller Rating (IVIIVIDIU/III)	Daily Heat Input (MMBtu/day)	Annual Heat Input (MiMbtu/yi)

#### 5.17. User Defined

Fuel Type **Equipment Type** 5.18. Vegetation 5.18.1. Land Use Change 5.18.1.1. Unmitigated Final Acres Vegetation Land Use Type Vegetation Soil Type **Initial Acres** 5.18.1.2. Mitigated Vegetation Soil Type Final Acres Vegetation Land Use Type **Initial Acres** 5.18.1. Biomass Cover Type 5.18.1.1. Unmitigated Biomass Cover Type Initial Acres Final Acres 5.18.1.2. Mitigated Final Acres Biomass Cover Type Initial Acres 5.18.2. Sequestration 5.18.2.1. Unmitigated Electricity Saved (kWh/year) Tree Type Number Natural Gas Saved (btu/year)

5.18.2.2. Mitigated

Tree Type	Number	Electricity Saved (kWh/year)	Natural Gas Saved (btu/year)
Tree Type	Number	Electricity Saved (kWh/year)	Natural Gas Saved (btu/year)

## 6. Climate Risk Detailed Report

#### 6.1. Climate Risk Summary

Cal-Adapt midcentury 2040–2059 average projections for four hazards are reported below for your project location. These are under Representation Concentration Pathway (RCP) 8.5 which assumes GHG emissions will continue to rise strongly through 2050 and then plateau around 2100.

Climate Hazard	Result for Project Location	Unit
Temperature and Extreme Heat	26.4	annual days of extreme heat
Extreme Precipitation	4.90	annual days with precipitation above 20 mm
Sea Level Rise	_	meters of inundation depth
Wildfire	0.00	annual hectares burned

Temperature and Extreme Heat data are for grid cell in which your project are located. The projection is based on the 98th historical percentile of daily maximum/minimum temperatures from observed historical data (32 climate model ensemble from Cal-Adapt, 2040–2059 average under RCP 8.5). Each grid cell is 6 kilometers (km) by 6 km, or 3.7 miles (mi) by 3.7 mi.

Extreme Precipitation data are for the grid cell in which your project are located. The threshold of 20 mm is equivalent to about ¾ an inch of rain, which would be light to moderate rainfall if received over a full day or heavy rain if received over a period of 2 to 4 hours. Each grid cell is 6 kilometers (km) by 6 km, or 3.7 miles (mi) by 3.7 mi.

Sea Level Rise data are for the grid cell in which your project are located. The projections are from Radke et al. (2017), as reported in Cal-Adapt (Radke et al., 2017, CEC-500-2017-008), and consider inundation location and depth for the San Francisco Bay, the Sacramento-San Joaquin River Delta and California coast resulting different increments of sea level rise coupled with extreme storm events. Users may select from four scenarios to view the range in potential inundation depth for the grid cell. The four scenarios are: No rise, 0.5 meter, 1.41 meters

Wildfire data are for the grid cell in which your project are located. The projections are from UC Davis, as reported in Cal-Adapt (2040–2059 average under RCP 8.5), and consider historical data of climate, vegetation, population density, and large (> 400 ha) fire history. Users may select from four model simulations to view the range in potential wildfire probabilities for the grid cell. The four simulations make different assumptions about expected rainfall and temperature are: Warmer/drier (HadGEM2-ES), Cooler/wetter (CNRM-CM5), Average conditions (CanESM2), Range of different rainfall and temperature possibilities (MIROC5). Each grid cell is 6 kilometers (km) by 6 km, or 3.7 miles (mi) by 3.7 mi.

#### 6.2. Initial Climate Risk Scores

Climate Hazard	Exposure Score	Sensitivity Score	Adaptive Capacity Score	Vulnerability Score
Temperature and Extreme Heat	3	0	0	N/A
Extreme Precipitation	N/A	N/A	N/A	N/A
Sea Level Rise	1	0	0	N/A
Wildfire	1	0	0	N/A
Flooding	N/A	N/A	N/A	N/A

Drought	N/A	N/A	N/A	N/A
Snowpack Reduction	N/A	N/A	N/A	N/A
Air Quality Degradation	0	0	0	N/A

The sensitivity score reflects the extent to which a project would be adversely affected by exposure to a climate hazard. Exposure is rated on a scale of 1 to 5, with a score of 5 representing the greatest exposure.

The adaptive capacity of a project refers to its ability to manage and reduce vulnerabilities from projected climate hazards. Adaptive capacity is rated on a scale of 1 to 5, with a score of 5 representing the greatest ability to adapt.

The overall vulnerability scores are calculated based on the potential impacts and adaptive capacity assessments for each hazard. Scores do not include implementation of climate risk reduction measures.

#### 6.3. Adjusted Climate Risk Scores

Climate Hazard	Exposure Score	Sensitivity Score	Adaptive Capacity Score	Vulnerability Score
Temperature and Extreme Heat	3	1	1	3
Extreme Precipitation	N/A	N/A	N/A	N/A
Sea Level Rise	1	1	1	2
Wildfire	1	1	1	2
Flooding	N/A	N/A	N/A	N/A
Drought	N/A	N/A	N/A	N/A
Snowpack Reduction	N/A	N/A	N/A	N/A
Air Quality Degradation	1	1	1	2

The sensitivity score reflects the extent to which a project would be adversely affected by exposure to a climate hazard. Exposure is rated on a scale of 1 to 5, with a score of 5 representing the greatest exposure.

The adaptive capacity of a project refers to its ability to manage and reduce vulnerabilities from projected climate hazards. Adaptive capacity is rated on a scale of 1 to 5, with a score of 5 representing the greatest ability to adapt.

The overall vulnerability scores are calculated based on the potential impacts and adaptive capacity assessments for each hazard. Scores include implementation of climate risk reduction measures.

#### 6.4. Climate Risk Reduction Measures

## 7. Health and Equity Details

#### 7.1. CalEnviroScreen 4.0 Scores

The maximum CalEnviroScreen score is 100. A high score (i.e., greater than 50) reflects a higher pollution burden compared to other census tracts in the state.

Indicator	Result for Project Census Tract
Exposure Indicators	_
AQ-Ozone	97.0
AQ-PM	89.3
AQ-DPM	79.0
Drinking Water	66.7
Lead Risk Housing	80.7
Pesticides	0.00
Toxic Releases	75.7
Traffic	41.2
Effect Indicators	_
CleanUp Sites	73.4
Groundwater	0.00
Haz Waste Facilities/Generators	26.7
Impaired Water Bodies	0.00
Solid Waste	0.00
Sensitive Population	_
Asthma	63.2
Cardio-vascular	78.5
Low Birth Weights	69.2
Socioeconomic Factor Indicators	_
Education	90.8
Housing	99.3
Linguistic	70.3
Poverty	92.8
Unemployment	51.3

## 7.2. Healthy Places Index Scores

The maximum Health Places Index score is 100. A high score (i.e., greater than 50) reflects healthier community conditions compared to other census tracts in the state.		
Indicator	Result for Project Census Tract	
Economic	_	
Above Poverty	2.34826126	
Employed	5.607596561	
Median HI	0.936738098	
Education	_	
Bachelor's or higher	9.829334018	
High school enrollment	100	
Preschool enrollment	65.37918645	
Transportation	_	
Auto Access	4.683690491	
Active commuting	57.57731297	
Social	_	
2-parent households	24.39368664	
Voting	19.62017195	
Neighborhood	_	
Alcohol availability	20.26177339	
Park access	81.35506224	
Retail density	75.68330553	
Supermarket access	94.25125112	
Tree canopy	24.49634287	
Housing	_	
Homeownership	9.303220839	
Housing habitability	3.926600796	
Low-inc homeowner severe housing cost burden	4.824842808	

	22 45 42522
Low-inc renter severe housing cost burden	20.45425382
Uncrowded housing	16.43782882
Health Outcomes	_
Insured adults	7.185936096
Arthritis	4.2
Asthma ER Admissions	18.4
High Blood Pressure	7.3
Cancer (excluding skin)	38.7
Asthma	5.9
Coronary Heart Disease	2.9
Chronic Obstructive Pulmonary Disease	1.9
Diagnosed Diabetes	1.6
Life Expectancy at Birth	4.4
Cognitively Disabled	9.6
Physically Disabled	2.2
Heart Attack ER Admissions	7.0
Mental Health Not Good	8.9
Chronic Kidney Disease	2.1
Obesity	8.0
Pedestrian Injuries	93.7
Physical Health Not Good	2.9
Stroke	2.9
Health Risk Behaviors	_
Binge Drinking	91.0
Current Smoker	11.4
No Leisure Time for Physical Activity	5.8
Climate Change Exposures	_

Wildfire Risk	0.0
SLR Inundation Area	0.0
Children	36.4
Elderly	22.8
English Speaking	24.8
Foreign-born	71.7
Outdoor Workers	27.6
Climate Change Adaptive Capacity	_
Impervious Surface Cover	46.1
Traffic Density	34.9
Traffic Access	66.8
Other Indices	_
Hardship	94.0
Other Decision Support	_
2016 Voting	30.0

## 7.3. Overall Health & Equity Scores

Metric	Result for Project Census Tract
CalEnviroScreen 4.0 Score for Project Location (a)	86.0
Healthy Places Index Score for Project Location (b)	3.00
Project Located in a Designated Disadvantaged Community (Senate Bill 535)	Yes
Project Located in a Low-Income Community (Assembly Bill 1550)	Yes
Project Located in a Community Air Protection Program Community (Assembly Bill 617)	No

a: The maximum CalEnviroScreen score is 100. A high score (i.e., greater than 50) reflects a higher pollution burden compared to other census tracts in the state.

### 7.4. Health & Equity Measures

b: The maximum Health Places Index score is 100. A high score (i.e., greater than 50) reflects healthier community conditions compared to other census tracts in the state.

No Health & Equity Measures selected.

### 7.5. Evaluation Scorecard

Health & Equity Evaluation Scorecard not completed.

### 7.6. Health & Equity Custom Measures

No Health & Equity Custom Measures created.

# 8. User Changes to Default Data

Screen	Justification
Land Use	o disturbed area for the Annex Building (Phase I) is approximately 82,750 square feet o Building will 1,500 sqft of office space on the first floor, be 30,000 sqft office space on the second floor o The proposed site plan includes several landscaped areas totaling 23,250sqft (divided 50/50 between the 2 phases; so for each phase 11,625sqft )
Construction: Construction Phases	Construction schedule provided by client
Construction: Off-Road Equipment	Only inputted what was provided from the equipment list, Table 3.5-2 in project description.
Construction: Architectural Coatings	AQMD Rule 1113
Operations: Architectural Coatings	AQMD Rule 1113

# 7230-Phase II Detailed Report

#### **Table of Contents**

- 1. Basic Project Information
  - 1.1. Basic Project Information
  - 1.2. Land Use Types
  - 1.3. User-Selected Emission Reduction Measures by Emissions Sector
- 2. Emissions Summary
  - 2.1. Construction Emissions Compared Against Thresholds
  - 2.2. Construction Emissions by Year, Unmitigated
  - 2.3. Construction Emissions by Year, Mitigated
  - 2.4. Operations Emissions Compared Against Thresholds
  - 2.5. Operations Emissions by Sector, Unmitigated
  - 2.6. Operations Emissions by Sector, Mitigated
- 3. Construction Emissions Details
  - 3.1. Demolition (2025) Unmitigated
  - 3.2. Demolition (2025) Mitigated

- 3.3. Site Preparation (2025) Unmitigated
- 3.4. Site Preparation (2025) Mitigated
- 3.5. Grading (2025) Unmitigated
- 3.6. Grading (2025) Mitigated
- 3.7. Building Construction (2025) Unmitigated
- 3.8. Building Construction (2025) Mitigated
- 3.9. Building Construction (2026) Unmitigated
- 3.10. Building Construction (2026) Mitigated
- 3.11. Paving (2026) Unmitigated
- 3.12. Paving (2026) Mitigated
- 3.13. Architectural Coating (2026) Unmitigated
- 3.14. Architectural Coating (2026) Mitigated
- 4. Operations Emissions Details
  - 4.1. Mobile Emissions by Land Use
    - 4.1.1. Unmitigated
    - 4.1.2. Mitigated
  - 4.2. Energy

- 4.2.1. Electricity Emissions By Land Use Unmitigated
- 4.2.2. Electricity Emissions By Land Use Mitigated
- 4.2.3. Natural Gas Emissions By Land Use Unmitigated
- 4.2.4. Natural Gas Emissions By Land Use Mitigated
- 4.3. Area Emissions by Source
  - 4.3.1. Unmitigated
  - 4.3.2. Mitigated
- 4.4. Water Emissions by Land Use
  - 4.4.1. Unmitigated
  - 4.4.2. Mitigated
- 4.5. Waste Emissions by Land Use
  - 4.5.1. Unmitigated
  - 4.5.2. Mitigated
- 4.6. Refrigerant Emissions by Land Use
  - 4.6.1. Unmitigated
  - 4.6.2. Mitigated
- 4.7. Offroad Emissions By Equipment Type

- 4.7.1. Unmitigated
- 4.7.2. Mitigated
- 4.8. Stationary Emissions By Equipment Type
  - 4.8.1. Unmitigated
  - 4.8.2. Mitigated
- 4.9. User Defined Emissions By Equipment Type
  - 4.9.1. Unmitigated
  - 4.9.2. Mitigated
- 4.10. Soil Carbon Accumulation By Vegetation Type
  - 4.10.1. Soil Carbon Accumulation By Vegetation Type Unmitigated
  - 4.10.2. Above and Belowground Carbon Accumulation by Land Use Type Unmitigated
  - 4.10.3. Avoided and Sequestered Emissions by Species Unmitigated
  - 4.10.4. Soil Carbon Accumulation By Vegetation Type Mitigated
  - 4.10.5. Above and Belowground Carbon Accumulation by Land Use Type Mitigated
  - 4.10.6. Avoided and Sequestered Emissions by Species Mitigated
- 5. Activity Data
  - 5.1. Construction Schedule

- 5.2. Off-Road Equipment
  - 5.2.1. Unmitigated
  - 5.2.2. Mitigated
- 5.3. Construction Vehicles
  - 5.3.1. Unmitigated
  - 5.3.2. Mitigated
- 5.4. Vehicles
  - 5.4.1. Construction Vehicle Control Strategies
- 5.5. Architectural Coatings
- 5.6. Dust Mitigation
  - 5.6.1. Construction Earthmoving Activities
  - 5.6.2. Construction Earthmoving Control Strategies
- 5.7. Construction Paving
- 5.8. Construction Electricity Consumption and Emissions Factors
- 5.9. Operational Mobile Sources
  - 5.9.1. Unmitigated
  - 5.9.2. Mitigated

#### 5.10. Operational Area Sources

5.10.1. Hearths

5.10.1.1. Unmitigated

5.10.1.2. Mitigated

5.10.2. Architectural Coatings

5.10.3. Landscape Equipment

5.10.4. Landscape Equipment - Mitigated

#### 5.11. Operational Energy Consumption

5.11.1. Unmitigated

5.11.2. Mitigated

#### 5.12. Operational Water and Wastewater Consumption

5.12.1. Unmitigated

5.12.2. Mitigated

#### 5.13. Operational Waste Generation

5.13.1. Unmitigated

5.13.2. Mitigated

#### 5.14. Operational Refrigeration and Air Conditioning Equipment

- 5.14.1. Unmitigated
- 5.14.2. Mitigated
- 5.15. Operational Off-Road Equipment
  - 5.15.1. Unmitigated
  - 5.15.2. Mitigated
- 5.16. Stationary Sources
  - 5.16.1. Emergency Generators and Fire Pumps
  - 5.16.2. Process Boilers
- 5.17. User Defined
- 5.18. Vegetation
  - 5.18.1. Land Use Change
    - 5.18.1.1. Unmitigated
    - 5.18.1.2. Mitigated
  - 5.18.1. Biomass Cover Type
    - 5.18.1.1. Unmitigated
    - 5.18.1.2. Mitigated
  - 5.18.2. Sequestration

- 5.18.2.1. Unmitigated
- 5.18.2.2. Mitigated
- 6. Climate Risk Detailed Report
  - 6.1. Climate Risk Summary
  - 6.2. Initial Climate Risk Scores
  - 6.3. Adjusted Climate Risk Scores
  - 6.4. Climate Risk Reduction Measures
- 7. Health and Equity Details
  - 7.1. CalEnviroScreen 4.0 Scores
  - 7.2. Healthy Places Index Scores
  - 7.3. Overall Health & Equity Scores
  - 7.4. Health & Equity Measures
  - 7.5. Evaluation Scorecard
  - 7.6. Health & Equity Custom Measures
- 8. User Changes to Default Data

# 1. Basic Project Information

## 1.1. Basic Project Information

Data Field	Value
Project Name	7230-Phase II
Construction Start Date	1/1/2025
Operational Year	2027
Lead Agency	_
Land Use Scale	Project/site
Analysis Level for Defaults	County
Windspeed (m/s)	2.80
Precipitation (days)	6.40
Location	8353 Sierra Ave., Fontana, CA 92335, USA
County	San Bernardino-South Coast
City	Fontana
Air District	South Coast AQMD
Air Basin	South Coast
TAZ	5320
EDFZ	10
Electric Utility	Southern California Edison
Gas Utility	Southern California Gas
App Version	2022.1.1.20

## 1.2. Land Use Types

La	and Use Subtype	Size	Unit	Lot Acreage	Building Area (sq ft)	Landscape Area (sq	Special Landscape	Population	Description
						ft)	Area (sq ft)		

Government Office 56.0 1000sqft 1.29 35,000 11,625 — — — —								
	Government Office	56.0	1000saft	1 29	35 000		 	l <u> </u>
		00.0	rooodii	1.20	00,000	11,020		
Building	Buildina							

#### 1.3. User-Selected Emission Reduction Measures by Emissions Sector

Sector	#	Measure Title
Construction	C-2*	Limit Heavy-Duty Diesel Vehicle Idling
Construction	C-10-C	Water Unpaved Construction Roads
Construction	C-13	Use Low-VOC Paints for Construction
Area Sources	AS-1	Use Low-VOC Cleaning Supplies
Area Sources	AS-2	Use Low-VOC Paints

<sup>\*</sup> Qualitative or supporting measure. Emission reductions not included in the mitigated emissions results.

## 2. Emissions Summary

#### 2.1. Construction Emissions Compared Against Thresholds

Un/Mit.	TOG	ROG	NOx	СО	SO2	PM10E	PM10D	PM10T	PM2.5E	PM2.5D	PM2.5T	BCO2	NBCO2	CO2T	CH4	N2O	R	CO2e
Daily, Summer (Max)	_	-	_	_	_	_	-	_	_	-	_	_	-	_	_	_	_	_
Unmit.	3.44	2.90	26.2	27.7	0.04	1.20	5.37	6.58	1.11	2.55	3.65	_	4,698	4,698	0.19	0.06	1.21	4,717
Mit.	3.44	2.90	26.2	27.7	0.04	1.20	5.37	6.58	1.11	2.55	3.65	_	4,698	4,698	0.19	0.06	1.21	4,717
% Reduced	_	_	_	_	_	_	_	_	_	_	_	_	_	_	_	_	_	_
Daily, Winter (Max)	_	_	_	_	_	_	_	_	_	_	_	_	_	_	_	_	_	_
Unmit.	1.86	3.82	14.5	15.9	0.03	0.57	0.54	1.11	0.53	0.10	0.63	_	3,003	3,003	0.15	0.09	0.03	3,034
Mit.	1.86	3.82	14.5	15.9	0.03	0.57	0.54	1.11	0.53	0.10	0.63	<u> </u>	3,003	3,003	0.15	0.09	0.03	3,034

% Reduced	_	_	_	_	_	_	_	_	_	_	_	_	_	_	_	_	_	_
Average Daily (Max)	_	_	_	_	_	_	_	_	_	_	_	_	_	_	_	_	_	_
Unmit.	1.34	1.11	9.85	10.9	0.02	0.40	0.97	1.37	0.37	0.42	0.79	_	1,985	1,985	0.09	0.04	0.27	1,998
Mit.	1.34	1.11	9.85	10.9	0.02	0.40	0.97	1.37	0.37	0.42	0.79	_	1,985	1,985	0.09	0.04	0.27	1,998
% Reduced	_	_	_	_	_	_	_	_	_	_	_	_	_	_	_	_	_	_
Annual (Max)	_	_	_	_	_	_	_	_	_	_	_	_	_	_	_	_	_	_
Unmit.	0.24	0.20	1.80	1.98	< 0.005	0.07	0.18	0.25	0.07	0.08	0.14	_	329	329	0.01	0.01	0.05	331
Mit.	0.24	0.20	1.80	1.98	< 0.005	0.07	0.18	0.25	0.07	0.08	0.14	_	329	329	0.01	0.01	0.05	331
% Reduced	_	_	_	_	_	_	_	_	_	_	_	_	_	_	_	_	_	_

## 2.2. Construction Emissions by Year, Unmitigated

Year	TOG	ROG	NOx	со	SO2	PM10E	PM10D	PM10T	PM2.5E	PM2.5D	PM2.5T	BCO2	NBCO2	CO2T	CH4	N2O	R	CO2e
Daily - Summer (Max)	_	_	_	_	_	_	_	_	_	_	_	_	_	_	_	_	_	_
2025	3.44	2.90	26.2	27.7	0.04	1.20	5.37	6.58	1.11	2.55	3.65	_	4,698	4,698	0.19	0.06	1.21	4,717
2026	1.28	1.06	8.77	10.7	0.02	0.29	0.15	0.44	0.27	0.04	0.31	_	2,057	2,057	0.09	0.04	0.76	2,072
Daily - Winter (Max)	_	_	_	_	_	_	_	_	_	_	_	_	_	_	_	_	_	_
2025	1.86	1.53	14.5	15.9	0.03	0.57	0.54	1.11	0.53	0.10	0.63	_	3,003	3,003	0.15	0.09	0.03	3,034
2026	1.28	3.82	8.78	10.5	0.02	0.29	0.15	0.44	0.27	0.04	0.31	_	2,047	2,047	0.09	0.04	0.02	2,062
Average Daily	_	_	_	_	_	_	_	_	_	_	_	_	_	_	_	_	_	_

2025	1.34	1.11	9.85	10.9	0.02	0.40	0.97	1.37	0.37	0.42	0.79	_	1,985	1,985	0.09	0.04	0.27	1,998
2026	0.63	0.96	4.30	5.39	0.01	0.15	0.08	0.23	0.14	0.02	0.15	_	1,006	1,006	0.04	0.02	0.16	1,013
Annual	_	_	_	_	_	_	_	_	_	_	_	_	_	_	_	_	_	_
2025	0.24	0.20	1.80	1.98	< 0.005	0.07	0.18	0.25	0.07	0.08	0.14	_	329	329	0.01	0.01	0.05	331
2026	0.11	0.18	0.79	0.98	< 0.005	0.03	0.01	0.04	0.02	< 0.005	0.03	_	167	167	0.01	< 0.005	0.03	168

#### 2.3. Construction Emissions by Year, Mitigated

Criteria Pollutants (lb/day for daily, ton/yr for annual) and GHGs (lb/day for daily, MT/yr for annual)

Year	TOG	ROG	NOx	СО	SO2	PM10E	PM10D	PM10T	PM2.5E	PM2.5D	PM2.5T	BCO2	NBCO2	CO2T	CH4	N2O	R	CO2e
Daily - Summer (Max)	_	_	_	_	_	_	_	_	_	_	_	_	_	_	_	_	_	-
2025	3.44	2.90	26.2	27.7	0.04	1.20	5.37	6.58	1.11	2.55	3.65	_	4,698	4,698	0.19	0.06	1.21	4,717
2026	1.28	1.06	8.77	10.7	0.02	0.29	0.15	0.44	0.27	0.04	0.31	_	2,057	2,057	0.09	0.04	0.76	2,072
Daily - Winter (Max)	-	_	_	_	_	_	_	_	_	_	_	_	_	_	_	_	_	_
2025	1.86	1.53	14.5	15.9	0.03	0.57	0.54	1.11	0.53	0.10	0.63	_	3,003	3,003	0.15	0.09	0.03	3,034
2026	1.28	3.82	8.78	10.5	0.02	0.29	0.15	0.44	0.27	0.04	0.31	_	2,047	2,047	0.09	0.04	0.02	2,062
Average Daily	_	_	_	_	_	_	_	_	_	_	_	_	_	_	_	_	_	_
2025	1.34	1.11	9.85	10.9	0.02	0.40	0.97	1.37	0.37	0.42	0.79	_	1,985	1,985	0.09	0.04	0.27	1,998
2026	0.63	0.96	4.30	5.39	0.01	0.15	0.08	0.23	0.14	0.02	0.15	_	1,006	1,006	0.04	0.02	0.16	1,013
Annual	_	_	_	_	_	_	_	_	_	_	_	_	_	_	_	_	_	_
2025	0.24	0.20	1.80	1.98	< 0.005	0.07	0.18	0.25	0.07	0.08	0.14	_	329	329	0.01	0.01	0.05	331
2026	0.11	0.18	0.79	0.98	< 0.005	0.03	0.01	0.04	0.02	< 0.005	0.03	_	167	167	0.01	< 0.005	0.03	168

#### 2.4. Operations Emissions Compared Against Thresholds

Un/Mit.	TOG	ROG	NOx	СО	SO2	PM10E	PM10D	PM10T	PM2.5E	PM2.5D	PM2.5T	BCO2	NBCO2	CO2T	CH4	N2O	R	CO2e
Daily, Summer (Max)	_	_	_	_	_	_	_	_	_	_	_	_	_	_	_	_	_	_
Unmit.	5.46	5.73	4.57	43.6	0.11	0.09	9.52	9.61	0.09	2.42	2.50	49.4	12,305	12,355	5.56	0.55	34.1	12,692
Mit.	5.46	5.67	4.57	43.6	0.11	0.09	9.52	9.61	0.09	2.42	2.50	49.4	12,305	12,355	5.56	0.55	34.1	12,692
% Reduced	_	1%	_	_	_	_	_	_	_	_	_	_	_	_	_	_	_	_
Daily, Winter (Max)	_	_	_	_	_	_	_	_	_	_	_	_	_	_	_	_	_	
Unmit.	4.88	5.17	4.88	35.2	0.10	0.09	9.52	9.61	0.09	2.42	2.50	49.4	11,615	11,664	5.58	0.57	0.97	11,974
Mit.	4.88	5.11	4.88	35.2	0.10	0.09	9.52	9.61	0.09	2.42	2.50	49.4	11,615	11,664	5.58	0.57	0.97	11,974
% Reduced	_	1%	_	_	_	_	_	_	_	_	_	_	_	_	_	_		_
Average Daily (Max)	_	_	_	_	_	_	_	_	_	_	_	_	_	_	_	_	_	_
Unmit.	3.66	4.07	3.62	27.2	0.07	0.07	6.77	6.84	0.07	1.72	1.79	49.4	8,751	8,800	5.44	0.43	10.6	9,073
Mit.	3.66	4.01	3.62	27.2	0.07	0.07	6.77	6.84	0.07	1.72	1.79	49.4	8,751	8,800	5.44	0.43	10.6	9,073
% Reduced	_	1%	_	_	_	_	_	_	_	_	_	_	_	_	_	_	_	_
Annual (Max)	_	_	_	_	_	_	_	_	_	_	_	_	_	_	_	_	_	_
Unmit.	0.67	0.74	0.66	4.96	0.01	0.01	1.24	1.25	0.01	0.31	0.33	8.18	1,449	1,457	0.90	0.07	1.75	1,502
Mit.	0.67	0.73	0.66	4.96	0.01	0.01	1.24	1.25	0.01	0.31	0.33	8.18	1,449	1,457	0.90	0.07	1.75	1,502
% Reduced	_	1%	_	_	_	_	_	_	_	_	_	_	_	_	_	_	_	_

#### 2.5. Operations Emissions by Sector, Unmitigated

Sector	TOG	ROG	NOx	со	SO2	PM10E	PM10D	PM10T	PM2.5E	PM2.5D	PM2.5T	BCO2	NBCO2	CO2T	CH4	N2O	R	CO2e
Daily, Summer (Max)	_	_	_	_	_	_	_	_	_	_	_	_	_	-	_	_	_	_
Mobile	5.16	4.67	4.30	41.8	0.11	0.07	9.52	9.59	0.07	2.42	2.48	_	10,989	10,989	0.48	0.49	34.1	11,182
Area	0.27	1.04	0.01	1.52	< 0.005	< 0.005	_	< 0.005	< 0.005	_	< 0.005	_	6.26	6.26	< 0.005	< 0.005	_	6.28
Energy	0.03	0.01	0.26	0.22	< 0.005	0.02	_	0.02	0.02	_	0.02	_	1,198	1,198	0.08	0.01	_	1,202
Water	_	_	_	_	_	_	_	_	_	_	_	21.3	112	133	2.19	0.05	_	204
Waste	_	_	_	_	_	_	_	_	_	_	_	28.1	0.00	28.1	2.81	0.00	_	98.2
Refrig.	_	_	_	_	_	_	_	_	_	_	_	_	_	_	_	_	0.09	0.09
Total	5.46	5.73	4.57	43.6	0.11	0.09	9.52	9.61	0.09	2.42	2.50	49.4	12,305	12,355	5.56	0.55	34.1	12,692
Daily, Winter (Max)	_	_	_	_	_	_	_	_	_	-	_	_	_	-	_	_	_	_
Mobile	4.86	4.36	4.62	35.0	0.10	0.07	9.52	9.59	0.07	2.42	2.48	_	10,305	10,305	0.50	0.51	0.88	10,469
Area	_	0.79	_	-	_	_	_	_	_	_	_	_	_	_	_	_	_	_
Energy	0.03	0.01	0.26	0.22	< 0.005	0.02	_	0.02	0.02	_	0.02	_	1,198	1,198	0.08	0.01	_	1,202
Water	_	_	_	_	_	_	_	_	_	_	_	21.3	112	133	2.19	0.05	_	204
Waste	_	_	_	_	_	_	_	_	_	_	_	28.1	0.00	28.1	2.81	0.00	_	98.2
Refrig.	_	_	_	_	_	_	_	_	_	_	_	_	_	_	_	_	0.09	0.09
Total	4.88	5.17	4.88	35.2	0.10	0.09	9.52	9.61	0.09	2.42	2.50	49.4	11,615	11,664	5.58	0.57	0.97	11,974
Average Daily	_	_	_	_	_	_	_	_	_	_	_	_	_	_	_	_	_	_
Mobile	3.44	3.09	3.35	25.9	0.07	0.05	6.77	6.82	0.05	1.72	1.77	_	7,437	7,437	0.36	0.37	10.5	7,565
Area	0.19	0.96	0.01	1.04	< 0.005	< 0.005	_	< 0.005	< 0.005	_	< 0.005	_	4.29	4.29	< 0.005	< 0.005	_	4.30
Energy	0.03	0.01	0.26	0.22	< 0.005	0.02	_	0.02	0.02	_	0.02	_	1,198	1,198	0.08	0.01	_	1,202
Water	_	_	_	-	_	_	_	_	_	_	_	21.3	112	133	2.19	0.05	_	204
Waste	_	_	_	-	_	_	_	_	_	_	_	28.1	0.00	28.1	2.81	0.00	_	98.2
Refrig.	_	_	_	_	_	_	_	_	_	_	_	_	_	_	_	_	0.09	0.09

Total	3.66	4.07	3.62	27.2	0.07	0.07	6.77	6.84	0.07	1.72	1.79	49.4	8,751	8,800	5.44	0.43	10.6	9,073
Annual	_	_	_	_	_	_	_	_	_	_	_	_	_	_	_	_	_	_
Mobile	0.63	0.56	0.61	4.73	0.01	0.01	1.24	1.24	0.01	0.31	0.32	_	1,231	1,231	0.06	0.06	1.74	1,252
Area	0.03	0.18	< 0.005	0.19	< 0.005	< 0.005	_	< 0.005	< 0.005	_	< 0.005	_	0.71	0.71	< 0.005	< 0.005	_	0.71
Energy	0.01	< 0.005	0.05	0.04	< 0.005	< 0.005	_	< 0.005	< 0.005	_	< 0.005	_	198	198	0.01	< 0.005	_	199
Water	_	_	_	_	_	_	_	_	_	_	_	3.53	18.5	22.0	0.36	0.01	_	33.7
Waste	_	_	_	_	_	_	_	_	_	_	_	4.65	0.00	4.65	0.46	0.00	_	16.3
Refrig.	_	_	_	_	_	_	_	_	_	_	_	_	_	_	_	_	0.01	0.01
Total	0.67	0.74	0.66	4.96	0.01	0.01	1.24	1.25	0.01	0.31	0.33	8.18	1,449	1,457	0.90	0.07	1.75	1,502

## 2.6. Operations Emissions by Sector, Mitigated

Sector	TOG	ROG	NOx	СО	SO2	PM10E	PM10D	PM10T	PM2.5E	PM2.5D	PM2.5T	BCO2	NBCO2	CO2T	CH4	N2O	R	CO2e
Daily, Summer (Max)	_	_	_	_	_	_	_	_	_	_	_	_	_	_	_	_	_	_
Mobile	5.16	4.67	4.30	41.8	0.11	0.07	9.52	9.59	0.07	2.42	2.48	_	10,989	10,989	0.48	0.49	34.1	11,182
Area	0.27	0.99	0.01	1.52	< 0.005	< 0.005	_	< 0.005	< 0.005	_	< 0.005	_	6.26	6.26	< 0.005	< 0.005	_	6.28
Energy	0.03	0.01	0.26	0.22	< 0.005	0.02	_	0.02	0.02	_	0.02	_	1,198	1,198	0.08	0.01	_	1,202
Water	_	_	_	_	_	_	_	_	_	_	_	21.3	112	133	2.19	0.05	_	204
Waste	_	_	_	_	_	_	_	_	_	_	_	28.1	0.00	28.1	2.81	0.00	_	98.2
Refrig.	_	_	_	_	_	_	_	_	_	_	_	_	_	_	_	_	0.09	0.09
Total	5.46	5.67	4.57	43.6	0.11	0.09	9.52	9.61	0.09	2.42	2.50	49.4	12,305	12,355	5.56	0.55	34.1	12,692
Daily, Winter (Max)	_	_	_	_	_	_	_	_	_	_	_	_	_	_	_	_	_	_
Mobile	4.86	4.36	4.62	35.0	0.10	0.07	9.52	9.59	0.07	2.42	2.48	_	10,305	10,305	0.50	0.51	0.88	10,469
Area	_	0.74	_	_	_	_	_	_	_	_	_	_	_	_	_	_	_	_
Energy	0.03	0.01	0.26	0.22	< 0.005	0.02	_	0.02	0.02	_	0.02	_	1,198	1,198	0.08	0.01	_	1,202

Water		_	_	-	_	_	_	_	_	_	_	21.3	112	133	2.19	0.05	_	204
Waste	_	_	_	_	_	_	_	_	_	_	_	28.1	0.00	28.1	2.81	0.00	_	98.2
Refrig.	_	_	_	_	_	_	_	_	_	_	_	_	_	_	_	_	0.09	0.09
Total	4.88	5.11	4.88	35.2	0.10	0.09	9.52	9.61	0.09	2.42	2.50	49.4	11,615	11,664	5.58	0.57	0.97	11,974
Average Daily	_	_	_	_	_	_	_	_	_	_	_	_	_	_	_	_	_	_
Mobile	3.44	3.09	3.35	25.9	0.07	0.05	6.77	6.82	0.05	1.72	1.77	_	7,437	7,437	0.36	0.37	10.5	7,565
Area	0.19	0.91	0.01	1.04	< 0.005	< 0.005	_	< 0.005	< 0.005	_	< 0.005	_	4.29	4.29	< 0.005	< 0.005	_	4.30
Energy	0.03	0.01	0.26	0.22	< 0.005	0.02	_	0.02	0.02	_	0.02	_	1,198	1,198	0.08	0.01	_	1,202
Water	_	_	_	_	_	_	_	_	_	_	_	21.3	112	133	2.19	0.05	_	204
Waste	_	_	_	_	_	_	_	_	_	_	_	28.1	0.00	28.1	2.81	0.00	_	98.2
Refrig.	_	_	_	_	_	_	_	_	_	_	_	_	_	_	_	_	0.09	0.09
Total	3.66	4.01	3.62	27.2	0.07	0.07	6.77	6.84	0.07	1.72	1.79	49.4	8,751	8,800	5.44	0.43	10.6	9,073
Annual	_	_	_	_	_	_	_	_	_	_	_	_	_	_	_	_	_	_
Mobile	0.63	0.56	0.61	4.73	0.01	0.01	1.24	1.24	0.01	0.31	0.32	_	1,231	1,231	0.06	0.06	1.74	1,252
Area	0.03	0.17	< 0.005	0.19	< 0.005	< 0.005	_	< 0.005	< 0.005	_	< 0.005	_	0.71	0.71	< 0.005	< 0.005	_	0.71
Energy	0.01	< 0.005	0.05	0.04	< 0.005	< 0.005	_	< 0.005	< 0.005	_	< 0.005	_	198	198	0.01	< 0.005	_	199
Water	_	_	_	_	_	_	_	_	_	_	_	3.53	18.5	22.0	0.36	0.01	_	33.7
Waste	_	_	_	_	_	_	_	_	_	_	_	4.65	0.00	4.65	0.46	0.00	_	16.3
Refrig.	_	_	_	_	_	_	_	_	_	_	_	_	_	_	_	_	0.01	0.01
Total	0.67	0.73	0.66	4.96	0.01	0.01	1.24	1.25	0.01	0.31	0.33	8.18	1,449	1,457	0.90	0.07	1.75	1,502

## 3. Construction Emissions Details

#### 3.1. Demolition (2025) - Unmitigated

																	4	
																	4	4
Location	$T \cap \cap$	PCC	INION	100	1000							IDCO	INDCO	COST		INIO	I D	CO2e
		KUG	INUX	ICO	130/	IPVIOE	IPIVITUD	IPIVITUT	I PIVIZ DE	I PIVIZ SID	I PIVIZ 3 I	IDUU	INDUU		I U 🗆 4	INZU	4 K	

Onsite	_	_	_	_	_	_	_	_	_	_	_	_	_	_	_	_	_	_
Daily, Summer (Max)	_	_	_	_	_	_	_	_	_	_	_	_	_	-	_	_	_	_
Daily, Winter (Max)	_	_	_	_	_	_	_	_	_	_	_	_	_	_	_	_	_	_
Off-Road Equipmen		1.47	13.9	15.1	0.02	0.57	_	0.57	0.52	_	0.52	_	2,494	2,494	0.10	0.02	_	2,502
Demolitio n	_	_	_	_	_	_	0.32	0.32	_	0.05	0.05	_	_	_	_	_	_	_
Onsite truck	0.00	0.00	0.00	0.00	0.00	0.00	0.00	0.00	0.00	0.00	0.00	_	0.00	0.00	0.00	0.00	0.00	0.00
Average Daily	_	_	_	-	_	_	_	_	_	_	_	_	_	_	-	-	_	_
Off-Road Equipmen		0.26	2.44	2.65	< 0.005	0.10	_	0.10	0.09	_	0.09	_	437	437	0.02	< 0.005	_	439
Demolitio n	_	_	_	_	_	_	0.06	0.06	_	0.01	0.01	_	_	_	-	_	_	_
Onsite truck	0.00	0.00	0.00	0.00	0.00	0.00	0.00	0.00	0.00	0.00	0.00	_	0.00	0.00	0.00	0.00	0.00	0.00
Annual	_	_	_	_	_	_	_	_	_	_	_	_	_	_	_	_	_	_
Off-Road Equipmen		0.05	0.45	0.48	< 0.005	0.02	_	0.02	0.02	_	0.02	_	72.4	72.4	< 0.005	< 0.005	_	72.6
Demolitio n	_	_	_	_	_	_	0.01	0.01	_	< 0.005	< 0.005	_	_	_	_	_	_	_
Onsite truck	0.00	0.00	0.00	0.00	0.00	0.00	0.00	0.00	0.00	0.00	0.00	_	0.00	0.00	0.00	0.00	0.00	0.00
Offsite	_	_	_	_	_	_	_	_	_	_	_	_	_	_	_	_	_	_
Daily, Summer (Max)	_	_	_	_	_	_	_	_	_	_	_	_	_	_	-	_	_	_

Daily, Winter (Max)	_	_	_	_	_	_	_	_	_	_	_	_	_	_	_	_	_	_
Worker	0.06	0.05	0.05	0.56	0.00	0.00	0.12	0.12	0.00	0.03	0.03	_	117	117	0.01	< 0.005	0.01	119
Vendor	0.00	0.00	0.00	0.00	0.00	0.00	0.00	0.00	0.00	0.00	0.00	_	0.00	0.00	0.00	0.00	0.00	0.00
Hauling	0.05	0.01	0.49	0.27	< 0.005	0.01	0.11	0.11	0.01	0.03	0.03	_	392	392	0.04	0.06	0.02	413
Average Daily	_	_	_	_	_	_	_	_	_	_	_	_	_	_	_	_	_	_
Worker	0.01	0.01	0.01	0.10	0.00	0.00	0.02	0.02	0.00	< 0.005	< 0.005	_	20.9	20.9	< 0.005	< 0.005	0.04	21.2
Vendor	0.00	0.00	0.00	0.00	0.00	0.00	0.00	0.00	0.00	0.00	0.00	_	0.00	0.00	0.00	0.00	0.00	0.00
Hauling	0.01	< 0.005	0.09	0.05	< 0.005	< 0.005	0.02	0.02	< 0.005	0.01	0.01	_	68.8	68.8	0.01	0.01	0.06	72.4
Annual	_	_	_	_	_	_	_	_	_	_	_	_	_	_	_	_	_	_
Worker	< 0.005	< 0.005	< 0.005	0.02	0.00	0.00	< 0.005	< 0.005	0.00	< 0.005	< 0.005	_	3.46	3.46	< 0.005	< 0.005	0.01	3.51
Vendor	0.00	0.00	0.00	0.00	0.00	0.00	0.00	0.00	0.00	0.00	0.00	_	0.00	0.00	0.00	0.00	0.00	0.00
Hauling	< 0.005	< 0.005	0.02	0.01	< 0.005	< 0.005	< 0.005	< 0.005	< 0.005	< 0.005	< 0.005	_	11.4	11.4	< 0.005	< 0.005	0.01	12.0

## 3.2. Demolition (2025) - Mitigated

Location	TOG	ROG		со	SO2	PM10E		PM10T	PM2.5E	PM2.5D	PM2.5T	BCO2	NBCO2	CO2T	CH4	N2O	R	CO2e
Onsite	_	_	_	_	_	_	_	_	_	_	_	_	_	_	_	_	_	_
Daily, Summer (Max)	_	_	_	_	_	_	_	_	_	_	_	_	_	_	_	_	_	_
Daily, Winter (Max)	_	_	_	_	_	_	_	_	_	_	_	_	_	_	_	_	_	_
Off-Road Equipmen		1.47	13.9	15.1	0.02	0.57	_	0.57	0.52	_	0.52	_	2,494	2,494	0.10	0.02	_	2,502
Demolitio n	_	_	_	_	_	_	0.32	0.32	_	0.05	0.05	_	_	_	_	_	_	_

Onsite truck	0.00	0.00	0.00	0.00	0.00	0.00	0.00	0.00	0.00	0.00	0.00	_	0.00	0.00	0.00	0.00	0.00	0.00
Average Daily	_	_	-	-	_	-	-	-	_	_	-	-	_	_	_	-	-	-
Off-Road Equipmen		0.26	2.44	2.65	< 0.005	0.10	-	0.10	0.09	-	0.09	-	437	437	0.02	< 0.005	-	439
Demolitio n	_	_	_	_	_	_	0.06	0.06	_	0.01	0.01	-	_	_	_	_	_	-
Onsite truck	0.00	0.00	0.00	0.00	0.00	0.00	0.00	0.00	0.00	0.00	0.00	_	0.00	0.00	0.00	0.00	0.00	0.00
Annual	_	_	_	_	_	_	_	_	_	_	_	_	_	_	_	_	_	_
Off-Road Equipmen		0.05	0.45	0.48	< 0.005	0.02	-	0.02	0.02	_	0.02	-	72.4	72.4	< 0.005	< 0.005	_	72.6
Demolitio n	_	_	-	_	_	_	0.01	0.01	_	< 0.005	< 0.005	-	_	_	_	-	-	-
Onsite truck	0.00	0.00	0.00	0.00	0.00	0.00	0.00	0.00	0.00	0.00	0.00	-	0.00	0.00	0.00	0.00	0.00	0.00
Offsite	_	_	_	_	_	_	_	_	_	_	_	_	_	_	_	_	_	_
Daily, Summer (Max)	_	_	_	_	_	_	_	_	_	_	_	_	_	-	_	_	_	_
Daily, Winter (Max)	_	_	_	_	_	_	_	_	_	_	_	_	_	_	_	_	_	_
Worker	0.06	0.05	0.05	0.56	0.00	0.00	0.12	0.12	0.00	0.03	0.03	_	117	117	0.01	< 0.005	0.01	119
Vendor	0.00	0.00	0.00	0.00	0.00	0.00	0.00	0.00	0.00	0.00	0.00	_	0.00	0.00	0.00	0.00	0.00	0.00
Hauling	0.05	0.01	0.49	0.27	< 0.005	0.01	0.11	0.11	0.01	0.03	0.03	_	392	392	0.04	0.06	0.02	413
Average Daily	_	_	_	-	_	_	-	-	_	_	_	-	_	_	_	-	_	-
Worker	0.01	0.01	0.01	0.10	0.00	0.00	0.02	0.02	0.00	< 0.005	< 0.005	_	20.9	20.9	< 0.005	< 0.005	0.04	21.2
Vendor	0.00	0.00	0.00	0.00	0.00	0.00	0.00	0.00	0.00	0.00	0.00	_	0.00	0.00	0.00	0.00	0.00	0.00
Hauling	0.01	< 0.005	0.09	0.05	< 0.005	< 0.005	0.02	0.02	< 0.005	0.01	0.01	_	68.8	68.8	0.01	0.01	0.06	72.4

Annual	_	_	_	_	_	_	_	_	_	_	_	_	_	_	-	_	_	_
Worker	< 0.005	< 0.005	< 0.005	0.02	0.00	0.00	< 0.005	< 0.005	0.00	< 0.005	< 0.005	_	3.46	3.46	< 0.005	< 0.005	0.01	3.51
Vendor	0.00	0.00	0.00	0.00	0.00	0.00	0.00	0.00	0.00	0.00	0.00	_	0.00	0.00	0.00	0.00	0.00	0.00
Hauling	< 0.005	< 0.005	0.02	0.01	< 0.005	< 0.005	< 0.005	< 0.005	< 0.005	< 0.005	< 0.005	_	11.4	11.4	< 0.005	< 0.005	0.01	12.0

## 3.3. Site Preparation (2025) - Unmitigated

ontona i		110 (110) 010	,	J, J.		,			i daily, it	, ,	J							
Location	TOG	ROG	NOx	со	SO2	PM10E	PM10D	PM10T	PM2.5E	PM2.5D	PM2.5T	BCO2	NBCO2	CO2T	CH4	N2O	R	CO2e
Onsite	_	_	_	_	_	_	_	_	_	_	_	_	_	_	_	_	_	_
Daily, Summer (Max)	_	_	_	_	_	_	_	_	_	_	_	_	_	_	_	_	_	_
Off-Road Equipmen		1.31	12.1	12.1	0.02	0.56	_	0.56	0.52	_	0.52	_	2,065	2,065	0.08	0.02	_	2,072
Dust From Material Movemen	_	_	_	_	_		2.44	2.44		1.17	1.17	_	_	_	_	_	_	
Onsite truck	0.00	0.00	0.00	0.00	0.00	0.00	0.00	0.00	0.00	0.00	0.00	_	0.00	0.00	0.00	0.00	0.00	0.00
Daily, Winter (Max)	_	_	_	_	_	_	_	_	_	_	_	_	_	_	_	_	_	_
Average Daily	_	_	_	_	_	_	_	_	_	_	_	_	_	_	_	_	_	_
Off-Road Equipmen		0.16	1.46	1.46	< 0.005	0.07	_	0.07	0.06	_	0.06	_	249	249	0.01	< 0.005	_	250
Dust From Material Movemen	_	_	_	_	_	_	0.29	0.29	_	0.14	0.14	_	_	_	_	_	_	_
Onsite truck	0.00	0.00	0.00	0.00	0.00	0.00	0.00	0.00	0.00	0.00	0.00	_	0.00	0.00	0.00	0.00	0.00	0.00

Annual	_	_	_	_	_		_	_	_	_	_	_	_	-	_	_	_	-
Off-Road Equipmen		0.03	0.27	0.27	< 0.005	0.01	_	0.01	0.01	_	0.01	_	41.2	41.2	< 0.005	< 0.005	_	41.3
Dust From Material Movemen	_	_	_	_	_	_	0.05	0.05	_	0.03	0.03	_	_	_	_	_	_	_
Onsite truck	0.00	0.00	0.00	0.00	0.00	0.00	0.00	0.00	0.00	0.00	0.00	_	0.00	0.00	0.00	0.00	0.00	0.00
Offsite	_	_	_	_	_	_	_	_	_	_	_	_	_	_	_	_	_	_
Daily, Summer (Max)	_	_	_	_	_	_	_	_	_	_	_	_	_	_	_	_	_	_
Worker	0.04	0.03	0.03	0.44	0.00	0.00	0.07	0.07	0.00	0.02	0.02	_	76.8	76.8	< 0.005	< 0.005	0.28	78.0
Vendor	0.00	0.00	0.00	0.00	0.00	0.00	0.00	0.00	0.00	0.00	0.00	_	0.00	0.00	0.00	0.00	0.00	0.00
Hauling	0.00	0.00	0.00	0.00	0.00	0.00	0.00	0.00	0.00	0.00	0.00	_	0.00	0.00	0.00	0.00	0.00	0.00
Daily, Winter (Max)	_	_	_	_	_	_	_	_	_	_	_	_	_	-	_	_	_	_
Average Daily	_	_	_	_	_	_	_	_	_	_	_	_	_	-	_	_	_	-
Worker	< 0.005	< 0.005	< 0.005	0.04	0.00	0.00	0.01	0.01	0.00	< 0.005	< 0.005	_	8.61	8.61	< 0.005	< 0.005	0.01	8.74
Vendor	0.00	0.00	0.00	0.00	0.00	0.00	0.00	0.00	0.00	0.00	0.00	_	0.00	0.00	0.00	0.00	0.00	0.00
Hauling	0.00	0.00	0.00	0.00	0.00	0.00	0.00	0.00	0.00	0.00	0.00	_	0.00	0.00	0.00	0.00	0.00	0.00
Annual	_	_	_	_	_	_	_	_	_	_	_	_	_	_	_	_	_	_
Worker	< 0.005	< 0.005	< 0.005	0.01	0.00	0.00	< 0.005	< 0.005	0.00	< 0.005	< 0.005	_	1.43	1.43	< 0.005	< 0.005	< 0.005	1.45
Vendor	0.00	0.00	0.00	0.00	0.00	0.00	0.00	0.00	0.00	0.00	0.00	_	0.00	0.00	0.00	0.00	0.00	0.00
Hauling	0.00	0.00	0.00	0.00	0.00	0.00	0.00	0.00	0.00	0.00	0.00		0.00	0.00	0.00	0.00	0.00	0.00

#### 3.4. Site Preparation (2025) - Mitigated

Location	TOG	ROG	NOx	со	SO2	PM10E	PM10D	PM10T	PM2.5E	PM2.5D	PM2.5T	BCO2	NBCO2	CO2T	CH4	N2O	R	CO2e
Onsite	_	_	_	_	_	_	_	_	_	_	_	_	_	_	_	_	_	_
Daily, Summer (Max)	_	_	_	_	_	_	_	_	_	_	_	_	_	_	_	_	_	_
Off-Road Equipmen		1.31	12.1	12.1	0.02	0.56	_	0.56	0.52	_	0.52	_	2,065	2,065	0.08	0.02	_	2,072
Dust From Material Movemen	 :	_	_		_	_	2.44	2.44	_	1.17	1.17	_	_	_	_	_	_	_
Onsite truck	0.00	0.00	0.00	0.00	0.00	0.00	0.00	0.00	0.00	0.00	0.00	_	0.00	0.00	0.00	0.00	0.00	0.00
Daily, Winter (Max)	_	_	_	_	_	_	_	_	_	_	_	_	_	_	_	_	_	_
Average Daily	_	_	-	_	_	_	_	_	_	_	_	_	_	_	_	_	-	-
Off-Road Equipmen		0.16	1.46	1.46	< 0.005	0.07	_	0.07	0.06	_	0.06	_	249	249	0.01	< 0.005	-	250
Dust From Material Movemen	_	_	_	_	_	_	0.29	0.29	_	0.14	0.14	_	_	_	_	_	_	_
Onsite truck	0.00	0.00	0.00	0.00	0.00	0.00	0.00	0.00	0.00	0.00	0.00	_	0.00	0.00	0.00	0.00	0.00	0.00
Annual	_	_	_	_	_	_	_	_	_	_	_	_	_	_	_	_	_	_
Off-Road Equipmen		0.03	0.27	0.27	< 0.005	0.01	_	0.01	0.01	_	0.01	_	41.2	41.2	< 0.005	< 0.005	-	41.3
Dust From Material Movemen	_	_	_	-	_	_	0.05	0.05	_	0.03	0.03	_	_	_	_	_	_	_
Onsite truck	0.00	0.00	0.00	0.00	0.00	0.00	0.00	0.00	0.00	0.00	0.00	_	0.00	0.00	0.00	0.00	0.00	0.00

Offsite	_	_	_	_	_	_	_	_	_	_	_	_	_	_	_	_	_	_
Daily, Summer (Max)	_	_	_	_	-	_	_	_	_	_	_	_	_	_	_	_	_	_
Worker	0.04	0.03	0.03	0.44	0.00	0.00	0.07	0.07	0.00	0.02	0.02	_	76.8	76.8	< 0.005	< 0.005	0.28	78.0
Vendor	0.00	0.00	0.00	0.00	0.00	0.00	0.00	0.00	0.00	0.00	0.00	_	0.00	0.00	0.00	0.00	0.00	0.00
Hauling	0.00	0.00	0.00	0.00	0.00	0.00	0.00	0.00	0.00	0.00	0.00	_	0.00	0.00	0.00	0.00	0.00	0.00
Daily, Winter (Max)	_	_	_	_	_	_	_	_	_	_	_	_	_	_	_	_	_	_
Average Daily	_	_	_	_	_	_	_	_	_	_	_	_	_	_	_	_	_	_
Worker	< 0.005	< 0.005	< 0.005	0.04	0.00	0.00	0.01	0.01	0.00	< 0.005	< 0.005	_	8.61	8.61	< 0.005	< 0.005	0.01	8.74
Vendor	0.00	0.00	0.00	0.00	0.00	0.00	0.00	0.00	0.00	0.00	0.00	_	0.00	0.00	0.00	0.00	0.00	0.00
Hauling	0.00	0.00	0.00	0.00	0.00	0.00	0.00	0.00	0.00	0.00	0.00	_	0.00	0.00	0.00	0.00	0.00	0.00
Annual	_	_	_	_	_	_	_	_	_	_	_	_	_	_	_	_	_	_
Worker	< 0.005	< 0.005	< 0.005	0.01	0.00	0.00	< 0.005	< 0.005	0.00	< 0.005	< 0.005	_	1.43	1.43	< 0.005	< 0.005	< 0.005	1.45
Vendor	0.00	0.00	0.00	0.00	0.00	0.00	0.00	0.00	0.00	0.00	0.00	-	0.00	0.00	0.00	0.00	0.00	0.00
Hauling	0.00	0.00	0.00	0.00	0.00	0.00	0.00	0.00	0.00	0.00	0.00	_	0.00	0.00	0.00	0.00	0.00	0.00

#### 3.5. Grading (2025) - Unmitigated

				J .					<b>J</b> .									
Location	TOG	ROG	NOx	со	SO2	PM10E	PM10D	PM10T	PM2.5E	PM2.5D	PM2.5T	BCO2	NBCO2	CO2T	CH4	N2O	R	CO2e
Onsite	_	_	_	_	_	_	_	_	_	_	_	_	_	_	_	_	_	_
Daily, Summer (Max)	_	_	_	_	_	_	_	_	_	_	_	_	_	_	_	_	_	_
Off-Road Equipmen		1.51	14.1	14.5	0.02	0.64	_	0.64	0.59	_	0.59	_	2,455	2,455	0.10	0.02	_	2,463

Dust From Material Movemen	<u> </u>	_	_	_	_	_	2.76	2.76	_	1.34	1.34	_	_	_	_	_	_	_
Onsite truck	0.00	0.00	0.00	0.00	0.00	0.00	0.00	0.00	0.00	0.00	0.00	_	0.00	0.00	0.00	0.00	0.00	0.00
Daily, Winter (Max)	_	_	_	_	_	_	_	_	_	_	_	_	_	_	_	_	_	_
Average Daily	_	_	_	_	_	_	_	_	_	_	_	-	_	_	_	_	_	_
Off-Road Equipmen		0.27	2.54	2.62	< 0.005	0.12	-	0.12	0.11	_	0.11	_	444	444	0.02	< 0.005	_	445
Dust From Material Movemen	_	_	-	_	_	_	0.50	0.50	_	0.24	0.24	_	_	_	_	_	_	_
Onsite truck	0.00	0.00	0.00	0.00	0.00	0.00	0.00	0.00	0.00	0.00	0.00	_	0.00	0.00	0.00	0.00	0.00	0.00
Annual	_	_	_	_	_	_	_	_	_	_	_	_	_	_	_	_	_	_
Off-Road Equipmen		0.05	0.46	0.48	< 0.005	0.02	-	0.02	0.02	_	0.02	-	73.5	73.5	< 0.005	< 0.005	_	73.7
Dust From Material Movemen		_	-	_	_	_	0.09	0.09	_	0.04	0.04	_	_	_	_	_	_	_
Onsite truck	0.00	0.00	0.00	0.00	0.00	0.00	0.00	0.00	0.00	0.00	0.00	_	0.00	0.00	0.00	0.00	0.00	0.00
Offsite	_	_	_		_	_	_			_	_	_	_	_	_	_	_	_
Daily, Summer (Max)	_	_	_	_	_	_	_	_	_	_	_	_	_	_	_	_	_	_
Worker	0.05	0.04	0.03	0.59	0.00	0.00	0.09	0.09	0.00	0.02	0.02	_	102	102	< 0.005	< 0.005	0.38	104
Vendor	0.00	0.00	0.00	0.00	0.00	0.00	0.00	0.00	0.00	0.00	0.00	_	0.00	0.00	0.00	0.00	0.00	0.00
Hauling	0.00	0.00	0.00	0.00	0.00	0.00	0.00	0.00	0.00	0.00	0.00	_	0.00	0.00	0.00	0.00	0.00	0.00

24 / 79

Daily, Winter (Max)	_	_	_	_	_	_	_	_	_	_	_	_	_	_	_	_	_	_
Average Daily	_	_	_	_	_	_	_	_	_	_	_	_	_	_	_	_	_	_
Worker	0.01	0.01	0.01	0.09	0.00	0.00	0.02	0.02	0.00	< 0.005	< 0.005	_	17.2	17.2	< 0.005	< 0.005	0.03	17.5
Vendor	0.00	0.00	0.00	0.00	0.00	0.00	0.00	0.00	0.00	0.00	0.00	_	0.00	0.00	0.00	0.00	0.00	0.00
Hauling	0.00	0.00	0.00	0.00	0.00	0.00	0.00	0.00	0.00	0.00	0.00	_	0.00	0.00	0.00	0.00	0.00	0.00
Annual	_	_	_	_	_	_	_	_	_	_	_	_	_	_	_	_	_	_
Worker	< 0.005	< 0.005	< 0.005	0.02	0.00	0.00	< 0.005	< 0.005	0.00	< 0.005	< 0.005	_	2.85	2.85	< 0.005	< 0.005	< 0.005	2.89
Vendor	0.00	0.00	0.00	0.00	0.00	0.00	0.00	0.00	0.00	0.00	0.00	_	0.00	0.00	0.00	0.00	0.00	0.00
Hauling	0.00	0.00	0.00	0.00	0.00	0.00	0.00	0.00	0.00	0.00	0.00	_	0.00	0.00	0.00	0.00	0.00	0.00

## 3.6. Grading (2025) - Mitigated

Location		ROG	NOx	СО	SO2	PM10E		PM10T	PM2.5E			BCO2	NBCO2	CO2T	CH4	N2O	R	CO2e
Onsite	_	_	_	_	_	_	_	_	_	_	_	_	_	_	_	_	_	_
Daily, Summer (Max)	_	_	_	_	_	_	_	_	_	_	_	_	_	_	_	_	_	_
Off-Road Equipmen		1.51	14.1	14.5	0.02	0.64	_	0.64	0.59	_	0.59	_	2,455	2,455	0.10	0.02	_	2,463
Dust From Material Movemen	<del></del>	_	_	_	_	_	2.76	2.76	_	1.34	1.34	_	_	_	_	_	_	_
Onsite truck	0.00	0.00	0.00	0.00	0.00	0.00	0.00	0.00	0.00	0.00	0.00	_	0.00	0.00	0.00	0.00	0.00	0.00
Daily, Winter (Max)	_	_		_	_	_	_	_	_	_	_	_	_	_	_	_	_	_

Average Daily			_	_	_	_	_	_	_	_	_	_	_	_	_	_	_	_
Off-Road Equipmen		0.27	2.54	2.62	< 0.005	0.12	_	0.12	0.11	_	0.11	_	444	444	0.02	< 0.005	_	445
Dust From Material Movemen	<u> </u>	_	_	_	_	_	0.50	0.50	_	0.24	0.24	_	_	_	_	_	_	_
Onsite truck	0.00	0.00	0.00	0.00	0.00	0.00	0.00	0.00	0.00	0.00	0.00	_	0.00	0.00	0.00	0.00	0.00	0.00
Annual	_	_	_	_	_	_	_	_	_	_	_	_	_	_	_	_	_	_
Off-Road Equipmen		0.05	0.46	0.48	< 0.005	0.02	_	0.02	0.02	_	0.02	_	73.5	73.5	< 0.005	< 0.005	_	73.7
Dust From Material Movemen	<u>—</u>	_	_	_	_	_	0.09	0.09	_	0.04	0.04	_	_	_	_	_	_	_
Onsite truck	0.00	0.00	0.00	0.00	0.00	0.00	0.00	0.00	0.00	0.00	0.00	_	0.00	0.00	0.00	0.00	0.00	0.00
Offsite	_	_	_	_	_	_	_	_	_	_	_	_	_	_	_	_	_	_
Daily, Summer (Max)	_	_	_	_	_	_	_	_	_	_	_	_	_	_	_	_	_	_
Worker	0.05	0.04	0.03	0.59	0.00	0.00	0.09	0.09	0.00	0.02	0.02	_	102	102	< 0.005	< 0.005	0.38	104
Vendor	0.00	0.00	0.00	0.00	0.00	0.00	0.00	0.00	0.00	0.00	0.00	_	0.00	0.00	0.00	0.00	0.00	0.00
Hauling	0.00	0.00	0.00	0.00	0.00	0.00	0.00	0.00	0.00	0.00	0.00	_	0.00	0.00	0.00	0.00	0.00	0.00
Daily, Winter (Max)	_	_	-	_	_	_	_	_	_	_	_	_	_	_	_	_	_	_
Average Daily	_	_	_	_	_	_	_	_	_	_	_	_	_	_	_	_	_	_
Worker	0.01	0.01	0.01	0.09	0.00	0.00	0.02	0.02	0.00	< 0.005	< 0.005	_	17.2	17.2	< 0.005	< 0.005	0.03	17.5
Vendor	0.00	0.00	0.00	0.00	0.00	0.00	0.00	0.00	0.00	0.00	0.00	_	0.00	0.00	0.00	0.00	0.00	0.00

Hauling	0.00	0.00	0.00	0.00	0.00	0.00	0.00	0.00	0.00	0.00	0.00	_	0.00	0.00	0.00	0.00	0.00	0.00
Annual	_	_	_	_	_	_	_	_	_	_	_	_	_	_	_	_	_	_
Worker	< 0.005	< 0.005	< 0.005	0.02	0.00	0.00	< 0.005	< 0.005	0.00	< 0.005	< 0.005	_	2.85	2.85	< 0.005	< 0.005	< 0.005	2.89
Vendor	0.00	0.00	0.00	0.00	0.00	0.00	0.00	0.00	0.00	0.00	0.00	_	0.00	0.00	0.00	0.00	0.00	0.00
Hauling	0.00	0.00	0.00	0.00	0.00	0.00	0.00	0.00	0.00	0.00	0.00	_	0.00	0.00	0.00	0.00	0.00	0.00

## 3.7. Building Construction (2025) - Unmitigated

	TOG	ROG	NOx	СО	SO2	PM10E	PM10D	PM10T	PM2.5E		PM2.5T	BCO2	NBCO2	CO2T	CH4	N2O	R	CO2e
Onsite	_	_	_	_	_	_	_	_	_	_	_	_	_	_	_	_	_	_
Daily, Summer (Max)	_	_	_	_	_	_	_	_	_	_	_	_	_	_	_	_	_	_
Off-Road Equipmen		1.07	8.95	10.0	0.02	0.33	_	0.33	0.30	_	0.30	_	1,801	1,801	0.07	0.01	_	1,807
Onsite truck	0.00	0.00	0.00	0.00	0.00	0.00	0.00	0.00	0.00	0.00	0.00	_	0.00	0.00	0.00	0.00	0.00	0.00
Daily, Winter (Max)	_	_	_	_	_	_	_	_	_	_	_	_	_	_	_	_	_	_
Off-Road Equipmen		1.07	8.95	10.0	0.02	0.33	_	0.33	0.30	_	0.30	_	1,801	1,801	0.07	0.01	_	1,807
Onsite truck	0.00	0.00	0.00	0.00	0.00	0.00	0.00	0.00	0.00	0.00	0.00	_	0.00	0.00	0.00	0.00	0.00	0.00
Average Daily	_	_	_	_	_	_	_	_	_	_	_	_	_	_	_	_	_	_
Off-Road Equipmen		0.38	3.22	3.61	0.01	0.12	_	0.12	0.11	_	0.11	_	649	649	0.03	0.01	_	651
Onsite truck	0.00	0.00	0.00	0.00	0.00	0.00	0.00	0.00	0.00	0.00	0.00	_	0.00	0.00	0.00	0.00	0.00	0.00
Annual	_	_	_	_	_	_	_	_	_	_	_	_	_	_	_	_	_	_

Off-Road Equipmer		0.07	0.59	0.66	< 0.005	0.02	_	0.02	0.02	_	0.02	_	107	107	< 0.005	< 0.005	_	108
Onsite truck	0.00	0.00	0.00	0.00	0.00	0.00	0.00	0.00	0.00	0.00	0.00	_	0.00	0.00	0.00	0.00	0.00	0.00
Offsite	_	_	_	_	_	_	_	_	_	_	_	_	_	_	_	_	_	_
Daily, Summer (Max)	-	_	_	_	_	_	_	_	_	_	_	-		_	_	_	_	_
Worker	0.05	0.05	0.04	0.66	0.00	0.00	0.11	0.11	0.00	0.02	0.02	_	115	115	0.01	< 0.005	0.42	117
Vendor	0.02	< 0.005	0.17	0.09	< 0.005	< 0.005	0.04	0.04	< 0.005	0.01	0.01	_	146	146	0.01	0.02	0.41	153
Hauling	0.00	0.00	0.00	0.00	0.00	0.00	0.00	0.00	0.00	0.00	0.00	_	0.00	0.00	0.00	0.00	0.00	0.00
Daily, Winter (Max)	-	_	_	_	_	_	_	_	_	_	-	-		_	_	_	_	_
Worker	0.05	0.05	0.04	0.51	0.00	0.00	0.11	0.11	0.00	0.02	0.02	_	105	105	0.01	< 0.005	0.01	107
Vendor	0.02	< 0.005	0.18	0.09	< 0.005	< 0.005	0.04	0.04	< 0.005	0.01	0.01	_	146	146	0.01	0.02	0.01	153
Hauling	0.00	0.00	0.00	0.00	0.00	0.00	0.00	0.00	0.00	0.00	0.00	_	0.00	0.00	0.00	0.00	0.00	0.00
Average Daily	_	_	_	_	_	_	_	_	_	_	_	-	_	_	_	_	_	_
Worker	0.02	0.02	0.02	0.19	0.00	0.00	0.04	0.04	0.00	0.01	0.01	_	38.4	38.4	< 0.005	< 0.005	0.07	39.0
Vendor	0.01	< 0.005	0.06	0.03	< 0.005	< 0.005	0.01	0.02	< 0.005	< 0.005	< 0.005	_	52.5	52.5	< 0.005	0.01	0.06	55.0
Hauling	0.00	0.00	0.00	0.00	0.00	0.00	0.00	0.00	0.00	0.00	0.00	_	0.00	0.00	0.00	0.00	0.00	0.00
Annual	_	_	_	_	_	_	_	_	_	_	_	_	_	_	_	_	_	_
Worker	< 0.005	< 0.005	< 0.005	0.03	0.00	0.00	0.01	0.01	0.00	< 0.005	< 0.005	_	6.36	6.36	< 0.005	< 0.005	0.01	6.46
Vendor	< 0.005	< 0.005	0.01	0.01	< 0.005	< 0.005	< 0.005	< 0.005	< 0.005	< 0.005	< 0.005	_	8.69	8.69	< 0.005	< 0.005	0.01	9.11
Hauling	0.00	0.00	0.00	0.00	0.00	0.00	0.00	0.00	0.00	0.00	0.00	_	0.00	0.00	0.00	0.00	0.00	0.00

## 3.8. Building Construction (2025) - Mitigated

Onsite	_	_	_	_	_	_	_	_	_	_	_	_	_	_	_	_	_	
Daily, Summer (Max)	_	_	_	_	_	_	_	_	_	_	_	_	-	_	_	_	_	_
Off-Road Equipmen		1.07	8.95	10.0	0.02	0.33	_	0.33	0.30	_	0.30	-	1,801	1,801	0.07	0.01	_	1,807
Onsite truck	0.00	0.00	0.00	0.00	0.00	0.00	0.00	0.00	0.00	0.00	0.00	-	0.00	0.00	0.00	0.00	0.00	0.00
Daily, Winter (Max)	_	_	_	_	-	_	_	_	_	_	_	_	_	_	_	_	_	-
Off-Road Equipmen		1.07	8.95	10.0	0.02	0.33	_	0.33	0.30	_	0.30	_	1,801	1,801	0.07	0.01	_	1,807
Onsite truck	0.00	0.00	0.00	0.00	0.00	0.00	0.00	0.00	0.00	0.00	0.00	-	0.00	0.00	0.00	0.00	0.00	0.00
Average Daily	_	_	-	-	_	_	_	-	_	_	_	-	-	_	-	_	_	_
Off-Road Equipmen		0.38	3.22	3.61	0.01	0.12	_	0.12	0.11	_	0.11	-	649	649	0.03	0.01	_	651
Onsite truck	0.00	0.00	0.00	0.00	0.00	0.00	0.00	0.00	0.00	0.00	0.00	-	0.00	0.00	0.00	0.00	0.00	0.00
Annual	_	_	_	_	_	_	_	_	_	_	_	_	_	_	_	_	_	_
Off-Road Equipmen		0.07	0.59	0.66	< 0.005	0.02	_	0.02	0.02	_	0.02	_	107	107	< 0.005	< 0.005	-	108
Onsite truck	0.00	0.00	0.00	0.00	0.00	0.00	0.00	0.00	0.00	0.00	0.00	-	0.00	0.00	0.00	0.00	0.00	0.00
Offsite	_	_	_	<u> </u>	_	_	_	_	_	_	_	_	_	_	_	_	_	_
Daily, Summer (Max)	_	_	_	_	_	_	_	_	_	_	_	_	_	_	_	_	_	_
Worker	0.05	0.05	0.04	0.66	0.00	0.00	0.11	0.11	0.00	0.02	0.02	_	115	115	0.01	< 0.005	0.42	117
Vendor	0.02	< 0.005	0.17	0.09	< 0.005	< 0.005	0.04	0.04	< 0.005	0.01	0.01	_	146	146	0.01	0.02	0.41	153
Hauling	0.00	0.00	0.00	0.00	0.00	0.00	0.00	0.00	0.00	0.00	0.00	_	0.00	0.00	0.00	0.00	0.00	0.00

Daily, Winter (Max)	_	_	_	_	_	_	_	_	_	_	_	_	_	_	_	_	_	_
Worker	0.05	0.05	0.04	0.51	0.00	0.00	0.11	0.11	0.00	0.02	0.02	_	105	105	0.01	< 0.005	0.01	107
Vendor	0.02	< 0.005	0.18	0.09	< 0.005	< 0.005	0.04	0.04	< 0.005	0.01	0.01	_	146	146	0.01	0.02	0.01	153
Hauling	0.00	0.00	0.00	0.00	0.00	0.00	0.00	0.00	0.00	0.00	0.00	_	0.00	0.00	0.00	0.00	0.00	0.00
Average Daily	_	_	_	_	_	_	_	_	_	_	_	_	_	_	_	_	_	_
Worker	0.02	0.02	0.02	0.19	0.00	0.00	0.04	0.04	0.00	0.01	0.01	_	38.4	38.4	< 0.005	< 0.005	0.07	39.0
Vendor	0.01	< 0.005	0.06	0.03	< 0.005	< 0.005	0.01	0.02	< 0.005	< 0.005	< 0.005	_	52.5	52.5	< 0.005	0.01	0.06	55.0
Hauling	0.00	0.00	0.00	0.00	0.00	0.00	0.00	0.00	0.00	0.00	0.00	_	0.00	0.00	0.00	0.00	0.00	0.00
Annual	_	_	_	_	_	_	_	_	_	_	_	_	_	_	_	_	_	_
Worker	< 0.005	< 0.005	< 0.005	0.03	0.00	0.00	0.01	0.01	0.00	< 0.005	< 0.005	_	6.36	6.36	< 0.005	< 0.005	0.01	6.46
Vendor	< 0.005	< 0.005	0.01	0.01	< 0.005	< 0.005	< 0.005	< 0.005	< 0.005	< 0.005	< 0.005	_	8.69	8.69	< 0.005	< 0.005	0.01	9.11
Hauling	0.00	0.00	0.00	0.00	0.00	0.00	0.00	0.00	0.00	0.00	0.00	_	0.00	0.00	0.00	0.00	0.00	0.00

## 3.9. Building Construction (2026) - Unmitigated

o into inc												D000	NDOOS	ОСОТ	0114	Noo		000
Location	TOG	ROG	NOx	СО	SO2	PM10E	PM10D	PM10T	PM2.5E	PM2.5D	PM2.5T	BCO2	NBCO2	CO2T	CH4	N2O	R	CO2e
Onsite	_	_	_	_	_	_	_	_	_	_	_	_	_	_	_	_	_	_
Daily, Summer (Max)	_	_	_	_	_	_	_	_	_	_	_	_	_	_	_	_	_	_
Off-Road Equipmen		1.01	8.57	9.96	0.02	0.29	_	0.29	0.27	_	0.27	_	1,801	1,801	0.07	0.01	_	1,807
Onsite truck	0.00	0.00	0.00	0.00	0.00	0.00	0.00	0.00	0.00	0.00	0.00	_	0.00	0.00	0.00	0.00	0.00	0.00
Daily, Winter (Max)	_	_	_	_	_	_	_	_	_	_	_	_	_	_	_	_	_	_

Off-Road Equipmen		1.01	8.57	9.96	0.02	0.29	_	0.29	0.27	_	0.27	_	1,801	1,801	0.07	0.01	_	1,807
Onsite truck	0.00	0.00	0.00	0.00	0.00	0.00	0.00	0.00	0.00	0.00	0.00	_	0.00	0.00	0.00	0.00	0.00	0.00
Average Daily	_	_	-	-	_	_	_	_	_	_	_	_	_	-	_	-	-	-
Off-Road Equipmen		0.42	3.57	4.15	0.01	0.12	_	0.12	0.11	_	0.11	_	751	751	0.03	0.01	_	753
Onsite truck	0.00	0.00	0.00	0.00	0.00	0.00	0.00	0.00	0.00	0.00	0.00	_	0.00	0.00	0.00	0.00	0.00	0.00
Annual	_	_	_	_	_	_	_	_	_	_	_	_	_	_	_	_	_	_
Off-Road Equipmen		0.08	0.65	0.76	< 0.005	0.02	_	0.02	0.02	_	0.02	_	124	124	0.01	< 0.005	_	125
Onsite truck	0.00	0.00	0.00	0.00	0.00	0.00	0.00	0.00	0.00	0.00	0.00	_	0.00	0.00	0.00	0.00	0.00	0.00
Offsite	_	_	_	_	_	_	_	_	_	_	_	_	_	_	_	_	_	_
Daily, Summer (Max)	_	_	_	_	_	_	-	_	_	_	_	-	_	_	_	_	_	_
Worker	0.05	0.05	0.03	0.61	0.00	0.00	0.11	0.11	0.00	0.02	0.02	_	112	112	0.01	< 0.005	0.38	114
Vendor	0.02	< 0.005	0.16	0.09	< 0.005	< 0.005	0.04	0.04	< 0.005	0.01	0.01	_	143	143	0.01	0.02	0.38	150
Hauling	0.00	0.00	0.00	0.00	0.00	0.00	0.00	0.00	0.00	0.00	0.00	_	0.00	0.00	0.00	0.00	0.00	0.00
Daily, Winter (Max)	_	_	_	_	_	_	-	_	_	_	_	-	_	_	_	_	_	_
Worker	0.05	0.04	0.04	0.47	0.00	0.00	0.11	0.11	0.00	0.02	0.02	_	103	103	< 0.005	< 0.005	0.01	104
Vendor	0.02	< 0.005	0.17	0.09	< 0.005	< 0.005	0.04	0.04	< 0.005	0.01	0.01	-	143	143	0.01	0.02	0.01	150
Hauling	0.00	0.00	0.00	0.00	0.00	0.00	0.00	0.00	0.00	0.00	0.00	_	0.00	0.00	0.00	0.00	0.00	0.00
Average Daily	_	_	_	_	-	_	_	_	_	_	_	_	_	_	-	_	_	_
Worker	0.02	0.02	0.02	0.20	0.00	0.00	0.04	0.04	0.00	0.01	0.01	_	43.6	43.6	< 0.005	< 0.005	0.07	44.2
Vendor	0.01	< 0.005	0.07	0.04	< 0.005	< 0.005	0.02	0.02	< 0.005	< 0.005	0.01	_	59.7	59.7	< 0.005	0.01	0.07	62.6

Hauling	0.00	0.00	0.00	0.00	0.00	0.00	0.00	0.00	0.00	0.00	0.00	_	0.00	0.00	0.00	0.00	0.00	0.00
Annual	_	_	_	_	_	_	_	_	_	_	_	_	_	_	_	_	_	_
Worker	< 0.005	< 0.005	< 0.005	0.04	0.00	0.00	0.01	0.01	0.00	< 0.005	< 0.005	_	7.21	7.21	< 0.005	< 0.005	0.01	7.32
Vendor	< 0.005	< 0.005	0.01	0.01	< 0.005	< 0.005	< 0.005	< 0.005	< 0.005	< 0.005	< 0.005	_	9.89	9.89	< 0.005	< 0.005	0.01	10.4
Hauling	0.00	0.00	0.00	0.00	0.00	0.00	0.00	0.00	0.00	0.00	0.00	_	0.00	0.00	0.00	0.00	0.00	0.00

## 3.10. Building Construction (2026) - Mitigated

	TOG	ROG	NOx	СО	SO2	PM10E	PM10D	PM10T	PM2.5E			BCO2	NBCO2	CO2T	CH4	N2O	R	CO2e
Onsite	_	_	_	_	_	_	_	_	_	_	_	_	_	_	_	_	_	_
Daily, Summer (Max)	_	_	_	_	_	_	_	_	_	_	_	_	_	_	_	_	_	_
Off-Road Equipmen		1.01	8.57	9.96	0.02	0.29	_	0.29	0.27	_	0.27	_	1,801	1,801	0.07	0.01	_	1,807
Onsite truck	0.00	0.00	0.00	0.00	0.00	0.00	0.00	0.00	0.00	0.00	0.00	_	0.00	0.00	0.00	0.00	0.00	0.00
Daily, Winter (Max)	_	_	_	_	_	_	_	_	_	_	_	_	_	_	_	_	_	_
Off-Road Equipmen		1.01	8.57	9.96	0.02	0.29	_	0.29	0.27	_	0.27	_	1,801	1,801	0.07	0.01	_	1,807
Onsite truck	0.00	0.00	0.00	0.00	0.00	0.00	0.00	0.00	0.00	0.00	0.00	_	0.00	0.00	0.00	0.00	0.00	0.00
Average Daily	_	_	_	_	_	_	_	_	_	_	_	_	_	_	_	_	_	_
Off-Road Equipmen		0.42	3.57	4.15	0.01	0.12	_	0.12	0.11	_	0.11	_	751	751	0.03	0.01	_	753
Onsite truck	0.00	0.00	0.00	0.00	0.00	0.00	0.00	0.00	0.00	0.00	0.00	_	0.00	0.00	0.00	0.00	0.00	0.00
Annual	_	_	_	_	_	_	_	_	_	_	_	_	_	_	_	_	_	_

Off-Road Equipmer		0.08	0.65	0.76	< 0.005	0.02	_	0.02	0.02	_	0.02	_	124	124	0.01	< 0.005	_	125
Onsite truck	0.00	0.00	0.00	0.00	0.00	0.00	0.00	0.00	0.00	0.00	0.00	_	0.00	0.00	0.00	0.00	0.00	0.00
Offsite	_	_	_	_	_	_	_	_	_	_	_	_	_	_	_	_	_	_
Daily, Summer (Max)	-	_	_	_	_	_	_	_	_	_	_	-	_	_	_	_	_	_
Worker	0.05	0.05	0.03	0.61	0.00	0.00	0.11	0.11	0.00	0.02	0.02	_	112	112	0.01	< 0.005	0.38	114
Vendor	0.02	< 0.005	0.16	0.09	< 0.005	< 0.005	0.04	0.04	< 0.005	0.01	0.01	_	143	143	0.01	0.02	0.38	150
Hauling	0.00	0.00	0.00	0.00	0.00	0.00	0.00	0.00	0.00	0.00	0.00	_	0.00	0.00	0.00	0.00	0.00	0.00
Daily, Winter (Max)	_	_	_	_	_	_	_	_	_	_	-	-	_	_	_	_	_	_
Worker	0.05	0.04	0.04	0.47	0.00	0.00	0.11	0.11	0.00	0.02	0.02	_	103	103	< 0.005	< 0.005	0.01	104
Vendor	0.02	< 0.005	0.17	0.09	< 0.005	< 0.005	0.04	0.04	< 0.005	0.01	0.01	_	143	143	0.01	0.02	0.01	150
Hauling	0.00	0.00	0.00	0.00	0.00	0.00	0.00	0.00	0.00	0.00	0.00	_	0.00	0.00	0.00	0.00	0.00	0.00
Average Daily	_	_	_	_	_	_	_	_	_	_	_	_	-	_	_	_	_	_
Worker	0.02	0.02	0.02	0.20	0.00	0.00	0.04	0.04	0.00	0.01	0.01	-	43.6	43.6	< 0.005	< 0.005	0.07	44.2
Vendor	0.01	< 0.005	0.07	0.04	< 0.005	< 0.005	0.02	0.02	< 0.005	< 0.005	0.01	_	59.7	59.7	< 0.005	0.01	0.07	62.6
Hauling	0.00	0.00	0.00	0.00	0.00	0.00	0.00	0.00	0.00	0.00	0.00	_	0.00	0.00	0.00	0.00	0.00	0.00
Annual	_	_	_	_	_	_	_	_	_	_	_	_	_	_	_	_	_	_
Worker	< 0.005	< 0.005	< 0.005	0.04	0.00	0.00	0.01	0.01	0.00	< 0.005	< 0.005	_	7.21	7.21	< 0.005	< 0.005	0.01	7.32
Vendor	< 0.005	< 0.005	0.01	0.01	< 0.005	< 0.005	< 0.005	< 0.005	< 0.005	< 0.005	< 0.005	_	9.89	9.89	< 0.005	< 0.005	0.01	10.4
Hauling	0.00	0.00	0.00	0.00	0.00	0.00	0.00	0.00	0.00	0.00	0.00	_	0.00	0.00	0.00	0.00	0.00	0.00

## 3.11. Paving (2026) - Unmitigated

Location	TOG	ROG	NOx	со	SO2	PM10E	PM10D	PM10T	PM2.5E	PM2.5D	PM2.5T	BCO2	NBCO2	CO2T	CH4	N2O	R	CO2e
----------	-----	-----	-----	----	-----	-------	-------	-------	--------	--------	--------	------	-------	------	-----	-----	---	------

Onsite	_	_	_	_	_	_	_	_	_	_	_	_	_	_	_	_	_	_
Daily, Summer (Max)	_	_	_	_	_	_	_	_	_	_	_	_	_	_	_	_	_	_
Off-Road Equipmen		0.47	4.41	6.48	0.01	0.18	_	0.18	0.17	_	0.17	_	991	991	0.04	0.01	_	995
Paving	_	0.00	_	-	_	_	_	-	_	_	_	_	_	_	_	-	_	_
Onsite truck	0.00	0.00	0.00	0.00	0.00	0.00	0.00	0.00	0.00	0.00	0.00	_	0.00	0.00	0.00	0.00	0.00	0.00
Daily, Winter (Max)	_	_	_	_	_	_	_	_	_	-	_	_	_	_	_	_	_	_
Off-Road Equipmen		0.47	4.41	6.48	0.01	0.18	_	0.18	0.17	_	0.17	_	991	991	0.04	0.01	_	995
Paving	_	0.00	_	<u> </u>	_	_	_	_	_	_	_	_	_	_	_	-	_	_
Onsite truck	0.00	0.00	0.00	0.00	0.00	0.00	0.00	0.00	0.00	0.00	0.00	_	0.00	0.00	0.00	0.00	0.00	0.00
Average Daily	_	_	<u> </u>	_	_	_	_	_	_	_	_	-	_	_	_	_	_	_
Off-Road Equipmen		0.06	0.53	0.78	< 0.005	0.02	_	0.02	0.02	_	0.02	-	120	120	< 0.005	< 0.005	_	120
Paving	_	0.00	_	_	_	_	_	_	_	_	_	_	_	_	_	_	_	_
Onsite truck	0.00	0.00	0.00	0.00	0.00	0.00	0.00	0.00	0.00	0.00	0.00	_	0.00	0.00	0.00	0.00	0.00	0.00
Annual	_	_	_	_	_	_	_	_	_	_	_	_	_	_	_	_	_	_
Off-Road Equipmen		0.01	0.10	0.14	< 0.005	< 0.005	_	< 0.005	< 0.005	_	< 0.005	_	19.8	19.8	< 0.005	< 0.005	_	19.9
Paving	_	0.00	_	_	_	_	_	_	_	_	_	_	_	_	_	_	_	_
Onsite truck	0.00	0.00	0.00	0.00	0.00	0.00	0.00	0.00	0.00	0.00	0.00	-	0.00	0.00	0.00	0.00	0.00	0.00
Offsite	_	_	_	_	_	_	_	_	_	_	_	_	_	_	_	_	_	_

Daily, Summer (Max)	_	_	_	_	_	_	_	_	_	_	_	_	_	_	_	_	_	_
Worker	0.06	0.05	0.04	0.68	0.00	0.00	0.12	0.12	0.00	0.03	0.03	_	125	125	0.01	< 0.005	0.43	127
Vendor	0.00	0.00	0.00	0.00	0.00	0.00	0.00	0.00	0.00	0.00	0.00	_	0.00	0.00	0.00	0.00	0.00	0.00
Hauling	0.00	0.00	0.00	0.00	0.00	0.00	0.00	0.00	0.00	0.00	0.00	_	0.00	0.00	0.00	0.00	0.00	0.00
Daily, Winter (Max)	_	_	_	_	_	_	_	_	_	_	_	_	_	_	_	_	_	_
Vorker	0.05	0.05	0.04	0.52	0.00	0.00	0.12	0.12	0.00	0.03	0.03	_	115	115	< 0.005	< 0.005	0.01	117
/endor	0.00	0.00	0.00	0.00	0.00	0.00	0.00	0.00	0.00	0.00	0.00	_	0.00	0.00	0.00	0.00	0.00	0.00
Hauling	0.00	0.00	0.00	0.00	0.00	0.00	0.00	0.00	0.00	0.00	0.00	_	0.00	0.00	0.00	0.00	0.00	0.00
Average Daily	_	_	_	_	_	_	_	_	_	_	_	_	_	_	_	_	_	-
Worker	0.01	0.01	0.01	0.07	0.00	0.00	0.01	0.01	0.00	< 0.005	< 0.005	_	14.1	14.1	< 0.005	< 0.005	0.02	14.3
Vendor	0.00	0.00	0.00	0.00	0.00	0.00	0.00	0.00	0.00	0.00	0.00	_	0.00	0.00	0.00	0.00	0.00	0.00
Hauling	0.00	0.00	0.00	0.00	0.00	0.00	0.00	0.00	0.00	0.00	0.00	_	0.00	0.00	0.00	0.00	0.00	0.00
Annual	_	_	_	_	_	_	_	_	_	_	_	_	_	_	_	_	_	_
Worker	< 0.005	< 0.005	< 0.005	0.01	0.00	0.00	< 0.005	< 0.005	0.00	< 0.005	< 0.005	_	2.33	2.33	< 0.005	< 0.005	< 0.005	2.36
Vendor	0.00	0.00	0.00	0.00	0.00	0.00	0.00	0.00	0.00	0.00	0.00	_	0.00	0.00	0.00	0.00	0.00	0.00
Hauling	0.00	0.00	0.00	0.00	0.00	0.00	0.00	0.00	0.00	0.00	0.00	_	0.00	0.00	0.00	0.00	0.00	0.00

## 3.12. Paving (2026) - Mitigated

Location	TOG	ROG	NOx	со	SO2	PM10E	PM10D	PM10T	PM2.5E	PM2.5D	PM2.5T	BCO2	NBCO2	CO2T	CH4	N2O	R	CO2e
Onsite	_	_	_	_	_	_	<u> </u>	_	_	_	_	_	_	_	_	_	_	_
Daily, Summer (Max)	_	_	_	_	_	_	_	_	_	_	_	_	_	_	_	_	_	_

Off-Road Equipmen		0.47	4.41	6.48	0.01	0.18	_	0.18	0.17	_	0.17	_	991	991	0.04	0.01	_	995
Paving	_	0.00	_	_	_	_	_	_	_	_	_	_	_	_	_	_	_	_
Onsite truck	0.00	0.00	0.00	0.00	0.00	0.00	0.00	0.00	0.00	0.00	0.00	-	0.00	0.00	0.00	0.00	0.00	0.00
Daily, Winter (Max)	_	_	_	_	_	_	_	_	_	_	_	_	_	_	_	_	_	_
Off-Road Equipmen		0.47	4.41	6.48	0.01	0.18	_	0.18	0.17	_	0.17	_	991	991	0.04	0.01	_	995
Paving	_	0.00	_	_	_	_	_	_	_	_	_	_	_	_	_	_	_	_
Onsite truck	0.00	0.00	0.00	0.00	0.00	0.00	0.00	0.00	0.00	0.00	0.00	_	0.00	0.00	0.00	0.00	0.00	0.00
Average Daily	_	_	_	_	_	_	_	_	_	_	_	_	_	_	_	_	_	_
Off-Road Equipmen		0.06	0.53	0.78	< 0.005	0.02	_	0.02	0.02	_	0.02	-	120	120	< 0.005	< 0.005	_	120
Paving	_	0.00	_	_	_	_	_	_	_	_	_	_	_	_	_	_	_	_
Onsite truck	0.00	0.00	0.00	0.00	0.00	0.00	0.00	0.00	0.00	0.00	0.00	-	0.00	0.00	0.00	0.00	0.00	0.00
Annual	_	_	_	_	_	_	_	_	_	_	_	_	_	_	_	_	_	_
Off-Road Equipmen		0.01	0.10	0.14	< 0.005	< 0.005	_	< 0.005	< 0.005	_	< 0.005	_	19.8	19.8	< 0.005	< 0.005	_	19.9
Paving	_	0.00	_	_	_	_	_	_	_	_	_	_	_	_	_	_	_	_
Onsite truck	0.00	0.00	0.00	0.00	0.00	0.00	0.00	0.00	0.00	0.00	0.00	-	0.00	0.00	0.00	0.00	0.00	0.00
Offsite	_	_	_	_	_	_	_	_	_	_	_	_	_	_	_	_	_	_
Daily, Summer (Max)	_	_	_	_	_	_	_	_	_	_	_	_		_	_	_	_	_
Worker	0.06	0.05	0.04	0.68	0.00	0.00	0.12	0.12	0.00	0.03	0.03	_	125	125	0.01	< 0.005	0.43	127
Vendor	0.00	0.00	0.00	0.00	0.00	0.00	0.00	0.00	0.00	0.00	0.00	_	0.00	0.00	0.00	0.00	0.00	0.00

Hauling	0.00	0.00	0.00	0.00	0.00	0.00	0.00	0.00	0.00	0.00	0.00	_	0.00	0.00	0.00	0.00	0.00	0.00
Daily, Winter (Max)	_	_	_	_	_	_	_	_	_	_	_	_	_	_	_	_	_	_
Worker	0.05	0.05	0.04	0.52	0.00	0.00	0.12	0.12	0.00	0.03	0.03	_	115	115	< 0.005	< 0.005	0.01	117
Vendor	0.00	0.00	0.00	0.00	0.00	0.00	0.00	0.00	0.00	0.00	0.00	_	0.00	0.00	0.00	0.00	0.00	0.00
Hauling	0.00	0.00	0.00	0.00	0.00	0.00	0.00	0.00	0.00	0.00	0.00	_	0.00	0.00	0.00	0.00	0.00	0.00
Average Daily	_	_	_	_	_	_	_	_	_	_	_	_	_	_	_	_	_	_
Worker	0.01	0.01	0.01	0.07	0.00	0.00	0.01	0.01	0.00	< 0.005	< 0.005	_	14.1	14.1	< 0.005	< 0.005	0.02	14.3
Vendor	0.00	0.00	0.00	0.00	0.00	0.00	0.00	0.00	0.00	0.00	0.00	_	0.00	0.00	0.00	0.00	0.00	0.00
Hauling	0.00	0.00	0.00	0.00	0.00	0.00	0.00	0.00	0.00	0.00	0.00	_	0.00	0.00	0.00	0.00	0.00	0.00
Annual	_	_	_	_	_	_	_	_	_	_	_	_	_	_	_	_	_	_
Worker	< 0.005	< 0.005	< 0.005	0.01	0.00	0.00	< 0.005	< 0.005	0.00	< 0.005	< 0.005	_	2.33	2.33	< 0.005	< 0.005	< 0.005	2.36
Vendor	0.00	0.00	0.00	0.00	0.00	0.00	0.00	0.00	0.00	0.00	0.00	_	0.00	0.00	0.00	0.00	0.00	0.00
Hauling	0.00	0.00	0.00	0.00	0.00	0.00	0.00	0.00	0.00	0.00	0.00	_	0.00	0.00	0.00	0.00	0.00	0.00

## 3.13. Architectural Coating (2026) - Unmitigated

Location	TOG	ROG	NOx	со	SO2	PM10E	PM10D	PM10T	PM2.5E	PM2.5D	PM2.5T	BCO2	NBCO2	CO2T	CH4	N2O	R	CO2e
Onsite	_	<u> </u>	_	_	_	_	_	_	_	_	_	_	_	_	_	_	_	_
Daily, Summer (Max)	_	_	_	_	_	_	_	_	_	_	_	_	_	_	_	_	_	_
Daily, Winter (Max)	_	_	_	_	_	_	_	_	_	_	_	_	_	_	_	_	_	_
Off-Road Equipmen		0.12	0.86	1.13	< 0.005	0.02	_	0.02	0.02	_	0.02	_	134	134	0.01	< 0.005	_	134

Architect ural	_	3.69	_	_	_	_	_	_	_	_	_	_	_	_	_	_	_	_
Onsite truck	0.00	0.00	0.00	0.00	0.00	0.00	0.00	0.00	0.00	0.00	0.00	_	0.00	0.00	0.00	0.00	0.00	0.00
Average Daily	_	_	_	_	_	_	_	_	_	_	_	_	-	_	_	_	_	_
Off-Road Equipmen		0.01	0.10	0.14	< 0.005	< 0.005	_	< 0.005	< 0.005	_	< 0.005	_	16.1	16.1	< 0.005	< 0.005	_	16.1
Architect ural Coatings	_	0.44	_	_	_	_	_	_	_	_	_	_	_	_	_	_	_	_
Onsite truck	0.00	0.00	0.00	0.00	0.00	0.00	0.00	0.00	0.00	0.00	0.00	_	0.00	0.00	0.00	0.00	0.00	0.00
Annual	_	_	_	_	_	_	_	_	_	_	_	_	_	_	_	_	_	_
Off-Road Equipmen		< 0.005	0.02	0.02	< 0.005	< 0.005	_	< 0.005	< 0.005	_	< 0.005	_	2.66	2.66	< 0.005	< 0.005	_	2.67
Architect ural Coatings	_	0.08	_	_	_	_	_	_	_	_	_	_	_	_	_	_	_	_
Onsite truck	0.00	0.00	0.00	0.00	0.00	0.00	0.00	0.00	0.00	0.00	0.00	_	0.00	0.00	0.00	0.00	0.00	0.00
Offsite	_	_	_	_	_	_	_	_	_	_	_	_	_	_	_	_	_	_
Daily, Summer (Max)	_	_	_	_	_	_	_	_	_	_	_	_	_	_	_	_	_	_
Daily, Winter (Max)	_	_	_	_	_	_	_	_	_	_	_	_	_	_	_	_	_	_
Worker	0.01	0.01	0.01	0.09	0.00	0.00	0.02	0.02	0.00	< 0.005	< 0.005	_	20.6	20.6	< 0.005	< 0.005	< 0.005	20.9
Vendor	0.00	0.00	0.00	0.00	0.00	0.00	0.00	0.00	0.00	0.00	0.00	_	0.00	0.00	0.00	0.00	0.00	0.00
Hauling	0.00	0.00	0.00	0.00	0.00	0.00	0.00	0.00	0.00	0.00	0.00	_	0.00	0.00	0.00	0.00	0.00	0.00
Average Daily	_	_	_	_	-	_	_	_	_	_	_	_	_	_	_	_	_	_

Worker	< 0.005	< 0.005	< 0.005	0.01	0.00	0.00	< 0.005	< 0.005	0.00	< 0.005	< 0.005	_	2.52	2.52	< 0.005	< 0.005	< 0.005	2.56
Vendor	0.00	0.00	0.00	0.00	0.00	0.00	0.00	0.00	0.00	0.00	0.00	_	0.00	0.00	0.00	0.00	0.00	0.00
Hauling	0.00	0.00	0.00	0.00	0.00	0.00	0.00	0.00	0.00	0.00	0.00	_	0.00	0.00	0.00	0.00	0.00	0.00
Annual	_	_	_	_	_	_	_	_	_	_	_	_	_	_	_	_	_	_
Worker	< 0.005	< 0.005	< 0.005	< 0.005	0.00	0.00	< 0.005	< 0.005	0.00	< 0.005	< 0.005	_	0.42	0.42	< 0.005	< 0.005	< 0.005	0.42
Vendor	0.00	0.00	0.00	0.00	0.00	0.00	0.00	0.00	0.00	0.00	0.00	_	0.00	0.00	0.00	0.00	0.00	0.00
Hauling	0.00	0.00	0.00	0.00	0.00	0.00	0.00	0.00	0.00	0.00	0.00	_	0.00	0.00	0.00	0.00	0.00	0.00

## 3.14. Architectural Coating (2026) - Mitigated

	TOG	ROG	NOx	СО	SO2	PM10E	PM10D	PM10T	PM2.5E	PM2.5D	PM2.5T	BCO2	NBCO2	CO2T	CH4	N2O	R	CO2e
Location	100	RUG	INUX	CO	302	PIVITUE	PIVITUD	PIVITUT	PIVIZ.5E	PIVIZ.5D	PIVIZ.51	BCU2	NDCU2	CO21	СП4	INZU	K	COZe
Onsite	_	_	_	-	_	_	_	_	_	_	_	_	_	_	_	_	_	_
Daily, Summer (Max)	_	_	_	_	_	_	_	_	_	_	_	_	_	_	_	_	_	_
Daily, Winter (Max)	_	_	_	_	_	_	_	_	_	_	_	_	_	_	_	_	_	_
Off-Road Equipment		0.12	0.86	1.13	< 0.005	0.02	_	0.02	0.02	_	0.02	_	134	134	0.01	< 0.005	_	134
Architect ural Coatings	_	3.69	_	_	_	_	_	_	_	_	_	_	_	_	_	_	_	_
Onsite truck	0.00	0.00	0.00	0.00	0.00	0.00	0.00	0.00	0.00	0.00	0.00	_	0.00	0.00	0.00	0.00	0.00	0.00
Average Daily	_	_	_	_	_	_	_	_	_	_	_	_	_	_	_	_	_	_
Off-Road Equipment		0.01	0.10	0.14	< 0.005	< 0.005	_	< 0.005	< 0.005	_	< 0.005	_	16.1	16.1	< 0.005	< 0.005	_	16.1
Architect ural Coatings	_	0.44		_	_		_	_	39 / 79	_	_	_	_	_	_	_	_	_

Onsite truck	0.00	0.00	0.00	0.00	0.00	0.00	0.00	0.00	0.00	0.00	0.00	_	0.00	0.00	0.00	0.00	0.00	0.00
Annual	_	_	_	_	_	_	_	_	_	_	_	_	_	_	_	_	_	_
Off-Road Equipmen		< 0.005	0.02	0.02	< 0.005	< 0.005	_	< 0.005	< 0.005	_	< 0.005	_	2.66	2.66	< 0.005	< 0.005	_	2.67
Architect ural Coatings	_	0.08	_	_	_	_	_	_	_	_	_	_	_	_	_	_	_	_
Onsite truck	0.00	0.00	0.00	0.00	0.00	0.00	0.00	0.00	0.00	0.00	0.00	_	0.00	0.00	0.00	0.00	0.00	0.00
Offsite	_	_	_	_	_	_	_	_	_	_	_	_	_	_	_	_	_	_
Daily, Summer (Max)	_	_	_	_	_	_	_	_	-	_	_	_	_	_	_	_	_	_
Daily, Winter (Max)	_	_	_	_	_	_	_	_	_	_	_	_	_	_	_	_	_	_
Worker	0.01	0.01	0.01	0.09	0.00	0.00	0.02	0.02	0.00	< 0.005	< 0.005	_	20.6	20.6	< 0.005	< 0.005	< 0.005	20.9
Vendor	0.00	0.00	0.00	0.00	0.00	0.00	0.00	0.00	0.00	0.00	0.00	_	0.00	0.00	0.00	0.00	0.00	0.00
Hauling	0.00	0.00	0.00	0.00	0.00	0.00	0.00	0.00	0.00	0.00	0.00	_	0.00	0.00	0.00	0.00	0.00	0.00
Average Daily	_	_	_	_	_	_	_	_	_	_	_	_	_	_	_	_	_	_
Worker	< 0.005	< 0.005	< 0.005	0.01	0.00	0.00	< 0.005	< 0.005	0.00	< 0.005	< 0.005	_	2.52	2.52	< 0.005	< 0.005	< 0.005	2.56
Vendor	0.00	0.00	0.00	0.00	0.00	0.00	0.00	0.00	0.00	0.00	0.00	_	0.00	0.00	0.00	0.00	0.00	0.00
Hauling	0.00	0.00	0.00	0.00	0.00	0.00	0.00	0.00	0.00	0.00	0.00	_	0.00	0.00	0.00	0.00	0.00	0.00
Annual	_	_	_	_	_	_	_	_	_	_	_	_	_	_	_	_	_	_
Worker	< 0.005	< 0.005	< 0.005	< 0.005	0.00	0.00	< 0.005	< 0.005	0.00	< 0.005	< 0.005	_	0.42	0.42	< 0.005	< 0.005	< 0.005	0.42
Vendor	0.00	0.00	0.00	0.00	0.00	0.00	0.00	0.00	0.00	0.00	0.00	_	0.00	0.00	0.00	0.00	0.00	0.00
Hauling	0.00	0.00	0.00	0.00	0.00	0.00	0.00	0.00	0.00	0.00	0.00	_	0.00	0.00	0.00	0.00	0.00	0.00

# 4. Operations Emissions Details

#### 4.1. Mobile Emissions by Land Use

#### 4.1.1. Unmitigated

Criteria Pollutants (lb/day for daily, ton/yr for annual) and GHGs (lb/day for daily, MT/yr for annual)

Land Use	TOG	ROG	NOx	СО	SO2	PM10E	PM10D	PM10T	PM2.5E	PM2.5D	PM2.5T	BCO2	NBCO2	СО2Т	CH4	N2O	R	CO2e
Daily, Summer (Max)	_	-	_	-	_	_	_	-	_	_	_	-	_	_	-	_	_	_
Governm ent Office Building	5.16	4.67	4.30	41.8	0.11	0.07	9.52	9.59	0.07	2.42	2.48	_	10,989	10,989	0.48	0.49	34.1	11,182
Total	5.16	4.67	4.30	41.8	0.11	0.07	9.52	9.59	0.07	2.42	2.48	_	10,989	10,989	0.48	0.49	34.1	11,182
Daily, Winter (Max)	_	_	_	_	_	_	_	_	_	_	_	_	_	_	_	_	_	_
Governm ent Office Building	4.86	4.36	4.62	35.0	0.10	0.07	9.52	9.59	0.07	2.42	2.48	_	10,305	10,305	0.50	0.51	0.88	10,469
Total	4.86	4.36	4.62	35.0	0.10	0.07	9.52	9.59	0.07	2.42	2.48	_	10,305	10,305	0.50	0.51	0.88	10,469
Annual	_	_	_	_	_	_	_	_	_	_	_	_	_	_	_	_	_	_
Governm ent Office Building	0.63	0.56	0.61	4.73	0.01	0.01	1.24	1.24	0.01	0.31	0.32	_	1,231	1,231	0.06	0.06	1.74	1,252
Total	0.63	0.56	0.61	4.73	0.01	0.01	1.24	1.24	0.01	0.31	0.32	_	1,231	1,231	0.06	0.06	1.74	1,252

#### 4.1.2. Mitigated

Criteria Pollutants (lb/day for daily, ton/yr for annual) and GHGs (lb/day for daily, MT/yr for annual)

Land Use	TOG	ROG	NOx	СО	SO2	PM10E	PM10D	PM10T	PM2.5E	PM2.5D	PM2.5T	BCO2	NBCO2	СО2Т	CH4	N2O	R	CO2e
Daily, Summer (Max)	_	_	_	_	-	_	_	_	_	_	_	_	_	_	_	_	_	_
Governm ent Office Building	5.16	4.67	4.30	41.8	0.11	0.07	9.52	9.59	0.07	2.42	2.48	-	10,989	10,989	0.48	0.49	34.1	11,182
Total	5.16	4.67	4.30	41.8	0.11	0.07	9.52	9.59	0.07	2.42	2.48	_	10,989	10,989	0.48	0.49	34.1	11,182
Daily, Winter (Max)	_	_	_	_	_	_	_	_	_	_	_		_	_	_	_	_	_
Governm ent Office Building	4.86	4.36	4.62	35.0	0.10	0.07	9.52	9.59	0.07	2.42	2.48	_	10,305	10,305	0.50	0.51	0.88	10,469
Total	4.86	4.36	4.62	35.0	0.10	0.07	9.52	9.59	0.07	2.42	2.48	_	10,305	10,305	0.50	0.51	0.88	10,469
Annual	_	_	_	_	_	_	_	_	_	_	_	_	_	_	_	_	_	_
Governm ent Office Building	0.63	0.56	0.61	4.73	0.01	0.01	1.24	1.24	0.01	0.31	0.32	-	1,231	1,231	0.06	0.06	1.74	1,252
Total	0.63	0.56	0.61	4.73	0.01	0.01	1.24	1.24	0.01	0.31	0.32	_	1,231	1,231	0.06	0.06	1.74	1,252

## 4.2. Energy

#### 4.2.1. Electricity Emissions By Land Use - Unmitigated

Land	TOG	ROG	NOx	со	SO2	PM10E	PM10D	PM10T	PM2.5E	PM2.5D	PM2.5T	BCO2	NBCO2	CO2T	CH4	N2O	R	CO2e
Use																		

Daily, Summer (Max)	_	_	_	_	_	_	_	_	_	_	_	_	_	_	_	_	_	_
Governm ent Office Building	_	_	_	_	_	_	_	_	_	_	_	_	890	890	0.06	0.01	_	894
Total	_	_	_	_	_	_	_	_	_	_	_	_	890	890	0.06	0.01	_	894
Daily, Winter (Max)	_	_	_	_	_	_	_	_	_	_	_	_	_	_	_	_	_	_
Governm ent Office Building	_	_	_	_	_	_	_	_	_	_	_	_	890	890	0.06	0.01	_	894
Total	_	_	_	_	_	_	_	_	_	_	_	_	890	890	0.06	0.01	_	894
Annual	_	_	_	_	_	_	_	_	_	_	_	_	_	_	_	_	_	_
Governm ent Office Building	_	_	_	_	_	_	_	_	_	_	_	_	147	147	0.01	< 0.005	_	148
Total	_	_	_	_	_	_	_	_	_	_	_	_	147	147	0.01	< 0.005	_	148

### 4.2.2. Electricity Emissions By Land Use - Mitigated

Land Use	TOG	ROG	NOx	СО	SO2	PM10E	PM10D	PM10T	PM2.5E	PM2.5D	PM2.5T	BCO2	NBCO2	CO2T	CH4	N2O	R	CO2e
Daily, Summer (Max)	_	_	_	_	_	_	_	_	_	_	_	_	_	_	_	_	_	_
Governm ent Office Building		_	_	_	_	_	_	_	_	_	_	_	890	890	0.06	0.01	_	894

Total	_	_	_	_	_	_	_	_	_	_	_	_	890	890	0.06	0.01	_	894
Daily, Winter (Max)	_	_	_	_	_	_	_	_	_	_	_	_	_	_	_	_	_	_
Governm ent Office Building	_	_	_	_	_	_	_	_	_	_	_	_	890	890	0.06	0.01	_	894
Total	_	_	_	_	_	_	_	_	_	_	_	_	890	890	0.06	0.01	_	894
Annual	_	_	_	_	_	_	_	_	_	_	_	_	_	_	_	_	_	_
Governm ent Office Building	_	_	-	-	_	_	_	_	_	_	_	_	147	147	0.01	< 0.005	_	148
Total	_	_	_	_	_	_	_	_	_	_	_	_	147	147	0.01	< 0.005	_	148

### 4.2.3. Natural Gas Emissions By Land Use - Unmitigated

Land Use	TOG	ROG	NOx	со	SO2	PM10E	PM10D	PM10T	PM2.5E	PM2.5D	PM2.5T	BCO2	NBCO2	CO2T	CH4	N2O	R	CO2e
Daily, Summer (Max)	_	_	_	_	_	_	_	_	_	_	_	_	_	_	_	_	_	_
Governm ent Office Building	0.03	0.01	0.26	0.22	< 0.005	0.02	_	0.02	0.02	_	0.02	_	308	308	0.03	< 0.005	_	309
Total	0.03	0.01	0.26	0.22	< 0.005	0.02	_	0.02	0.02	_	0.02	_	308	308	0.03	< 0.005	_	309
Daily, Winter (Max)	_	_	_	_	_	_	_	_	_	_	_	_	_	_	_	_	_	_

Governm ent Office Building	0.03	0.01	0.26	0.22	< 0.005	0.02	_	0.02	0.02	_	0.02	_	308	308	0.03	< 0.005	_	309
Total	0.03	0.01	0.26	0.22	< 0.005	0.02	_	0.02	0.02	_	0.02	_	308	308	0.03	< 0.005	_	309
Annual	_	_	_	_	_	_	_	_	_	_	_	_	_	<u> </u>	_	_	_	_
Governm ent Office Building	0.01	< 0.005	0.05	0.04	< 0.005	< 0.005	_	< 0.005	< 0.005	_	< 0.005	_	51.0	51.0	< 0.005	< 0.005	_	51.1
Total	0.01	< 0.005	0.05	0.04	< 0.005	< 0.005	_	< 0.005	< 0.005	_	< 0.005	_	51.0	51.0	< 0.005	< 0.005	_	51.1

## 4.2.4. Natural Gas Emissions By Land Use - Mitigated

		ì	y ioi dan								·							
Land Use	TOG	ROG	NOx	со	SO2	PM10E	PM10D	PM10T	PM2.5E	PM2.5D	PM2.5T	BCO2	NBCO2	CO2T	CH4	N2O	R	CO2e
Daily, Summer (Max)	_	_	_	_	_	_	_	_	_	_	_	_	_	_	_	_	_	_
Governm ent Office Building	0.03	0.01	0.26	0.22	< 0.005	0.02	_	0.02	0.02	_	0.02	_	308	308	0.03	< 0.005	_	309
Total	0.03	0.01	0.26	0.22	< 0.005	0.02	_	0.02	0.02	_	0.02	_	308	308	0.03	< 0.005	_	309
Daily, Winter (Max)	_	_	_	_	_	_	_	_	_	_	_	_	_	_	_	_	_	_
Governm ent Office Building	0.03	0.01	0.26	0.22	< 0.005	0.02	_	0.02	0.02	_	0.02	_	308	308	0.03	< 0.005	_	309
Total	0.03	0.01	0.26	0.22	< 0.005	0.02	_	0.02	0.02	_	0.02	_	308	308	0.03	< 0.005	_	309
Annual	_	_	_	_	_	_	_	_	_	_	_	_	_	_	_	_	_	_

Governm ent	0.01	< 0.005	0.05	0.04	< 0.005	< 0.005	_	< 0.005	< 0.005	_	< 0.005	_	51.0	51.0	< 0.005	< 0.005	_	51.1
Total	0.01	< 0.005	0.05	0.04	< 0.005	< 0.005	_	< 0.005	< 0.005	_	< 0.005	_	51.0	51.0	< 0.005	< 0.005	_	51.1

## 4.3. Area Emissions by Source

### 4.3.1. Unmitigated

		(1.57 6.5	,	. j, j .						, ,	J		_					
Source	TOG	ROG	NOx	СО	SO2	PM10E	PM10D	PM10T	PM2.5E	PM2.5D	PM2.5T	BCO2	NBCO2	CO2T	CH4	N2O	R	CO2e
Daily, Summer (Max)	_	_	_	_	_	_	_	_	_	_	_	_	_	_	_	_	_	_
Consum er Products	_	0.75	_	_	_	_	_	_	_	_	_	_	_	_	_	_	_	_
Architect ural Coatings		0.04	_	_	_	_	_	_	_	_	_	_	_	_	_	_	_	_
Landsca pe Equipme nt	0.27	0.25	0.01	1.52	< 0.005	< 0.005	_	< 0.005	< 0.005	_	< 0.005	_	6.26	6.26	< 0.005	< 0.005	_	6.28
Total	0.27	1.04	0.01	1.52	< 0.005	< 0.005	_	< 0.005	< 0.005	_	< 0.005	_	6.26	6.26	< 0.005	< 0.005	_	6.28
Daily, Winter (Max)	_	_	_	_	_	_	_	_	_	_	_	_	_	_	_	_	_	_
Consum er Products	_	0.75	_	_	_	_	_	_	_	_	_	_	_	_	_	_	_	_
Architect ural Coatings		0.04		_			_	_	_		_			_	_	_	_	_
Total	_	0.79	_	_	_	_	_	_	_	_	_	_	_	_	_	_	_	_

Annual	_	_	_	-	_	_	_	_	_	_	_	_	_	_	_	_	_	_
Consum er Products	_	0.14	_	_	_	_	_	_	_	_	_	_	_	_	_	_	_	_
Architect ural Coatings		0.01	_	_	_	_	_	_	_	_	_	_	_	_	_	_	_	_
Landsca pe Equipme nt	0.03	0.03	< 0.005	0.19	< 0.005	< 0.005	_	< 0.005	< 0.005	_	< 0.005	_	0.71	0.71	< 0.005	< 0.005	_	0.71
Total	0.03	0.18	< 0.005	0.19	< 0.005	< 0.005	_	< 0.005	< 0.005	_	< 0.005	_	0.71	0.71	< 0.005	< 0.005	_	0.71

## 4.3.2. Mitigated

Source	TOG	ROG	NOx	со	SO2	PM10E	PM10D	PM10T	PM2.5E	PM2.5D	PM2.5T	BCO2	NBCO2	CO2T	CH4	N2O	R	CO2e
Daily, Summer (Max)	_	_	_	_	_	_	_	_	_	_	_	_	_	_	_	_	_	_
Consum er Products	_	0.69	_	_	_	_	_	_	_	_	_	_	_	_	_	_	_	_
Architect ural Coatings	_	0.04	_	_	_	_	_	_	_	_	_	_	_	_	_	_	_	_
Landsca pe Equipme nt	0.27	0.25	0.01	1.52	< 0.005	< 0.005	_	< 0.005	< 0.005	_	< 0.005	_	6.26	6.26	< 0.005	< 0.005	_	6.28
Total	0.27	0.99	0.01	1.52	< 0.005	< 0.005	_	< 0.005	< 0.005	_	< 0.005	_	6.26	6.26	< 0.005	< 0.005	_	6.28
Daily, Winter (Max)	_	_	_	_	_	_	_	_	_	_	_	_	_	_	_	_	_	_

Consum er	_	0.69	_	_	_	_	_	_	_	_	_	_	_	_	_	_	_	_
Architect ural Coatings	_	0.04	_	_	_	_	_	_	_	_	_	_	_	_	_	_	_	_
Total	_	0.74	_	_	_	_	_	_	_	_	_	_	_	_	_	_	_	_
Annual	_	_	_	_	_	_	_	_	_	_	_	_	_	_	_	_	_	_
Consum er Products	_	0.13	_	_	_	_	_	_	_	_	_	_	_	_	_	_	_	_
Architect ural Coatings	_	0.01	_	_	_	_	_	_	_	_	_	_	_	_	_	_	_	_
Landsca pe Equipme nt	0.03	0.03	< 0.005	0.19	< 0.005	< 0.005	_	< 0.005	< 0.005	_	< 0.005	_	0.71	0.71	< 0.005	< 0.005	_	0.71
Total	0.03	0.17	< 0.005	0.19	< 0.005	< 0.005	_	< 0.005	< 0.005	_	< 0.005	_	0.71	0.71	< 0.005	< 0.005	_	0.71

## 4.4. Water Emissions by Land Use

### 4.4.1. Unmitigated

Land Use	TOG	ROG	NOx	со	SO2	PM10E	PM10D	PM10T	PM2.5E	PM2.5D	PM2.5T	BCO2	NBCO2	CO2T	CH4	N2O	R	CO2e
Daily, Summer (Max)	_	_	_	_	_	_	_	_	_	_	_	_	_	_	_	_	_	_
Governm ent Office Building	_	_	_	_	_	_	_	_	_	_	_	21.3	112	133	2.19	0.05	_	204
Total	_	_	_	_	_	_	_	_	_	_	_	21.3	112	133	2.19	0.05	_	204

Daily, Winter (Max)	_	_	_	_	_	_	_	_	_	_	_	_	_	_	_	_	_	_
Governm ent Office Building	_	_	_	_	_	_	_	_	_	_	_	21.3	112	133	2.19	0.05	_	204
Total	_	_	_	_		_	_	_		_	_	21.3	112	133	2.19	0.05	_	204
Annual	_	_	_	_	_	_	_	_	_	_	_	_	_	_	_	_	_	_
Governm ent Office Building	_	_	_	_	_	_	_	_	_	_	_	3.53	18.5	22.0	0.36	0.01	_	33.7
Total	_	_	_	_	_	_	_	_	_	_	_	3.53	18.5	22.0	0.36	0.01	_	33.7

### 4.4.2. Mitigated

Land Use	TOG	ROG			SO2		PM10D			PM2.5D		BCO2	NBCO2	CO2T	CH4	N2O	R	CO2e
Daily, Summer (Max)	_	_	_	_	_	_	_	_	_	_	_	_	_	_	_	_	_	_
Governm ent Office Building	_	_	_	_	_	_	_	_	_	_	_	21.3	112	133	2.19	0.05	_	204
Total	_	_	_	_	_		_	_	_	_	_	21.3	112	133	2.19	0.05	_	204
Daily, Winter (Max)	_	_	_	_	_	_	_	_	_	_	_	_	_	_	_	_	_	_
Governm ent Office Building	_	_	_	_	_	_	_	_	_	_	_	21.3	112	133	2.19	0.05	_	204

Total	_	_	_	_	_	_	_	_	_	_	-	21.3	112	133	2.19	0.05	_	204
Annual	_	_	_	_	_	_	_	_	_	_	_	_	_	_	_	_	_	_
Governm ent Office Building	_	_	_	_	_	_	_	_	_	_	_	3.53	18.5	22.0	0.36	0.01	_	33.7
Total	_	_	_	_	_	_	_	_	_	_	_	3.53	18.5	22.0	0.36	0.01	_	33.7

# 4.5. Waste Emissions by Land Use

### 4.5.1. Unmitigated

Land	TOG	ROG	NOx	co	SO2					PM2.5D		BCO2	NBCO2	CO2T	CH4	N2O	R	CO2e
Daily, Summer (Max)	_	_	_	_	_	_	_	_	_	_	_	_	_	_	_	_	_	_
Governm ent Office Building		_	_	_	_	_	_	_	_	_	_	28.1	0.00	28.1	2.81	0.00	_	98.2
Total	_	_	_	_	_	_	_	_	_	_	_	28.1	0.00	28.1	2.81	0.00	_	98.2
Daily, Winter (Max)	_	_	_	_	_	_	_	_	_	_	_	_		_	_		_	_
Governm ent Office Building	_	_	_	_	_	_	_	_	_	_	_	28.1	0.00	28.1	2.81	0.00	_	98.2
Total	_	_	_	_	_	_	_	_	_	_	_	28.1	0.00	28.1	2.81	0.00	_	98.2
Annual	_	_	_	_	_	_	_	_	_	_	_	_	_	_	_	_	_	_

Governm	_	_	_	_	_	_	_	_	_	_	_	4.65	0.00	4.65	0.46	0.00	_	16.3
Office Building																		
Total	_	_	_	_	_	_	_	_	_	_	_	4.65	0.00	4.65	0.46	0.00	_	16.3

### 4.5.2. Mitigated

		(1.5) 5.5	.,	.,,, .		/	0 : : 0 0 (.	,		, ,	J J. J. J ,							
Land Use	TOG	ROG	NOx	СО	SO2	PM10E	PM10D	PM10T	PM2.5E	PM2.5D	PM2.5T	BCO2	NBCO2	CO2T	CH4	N2O	R	CO2e
Daily, Summer (Max)	_	_	_	_	_	_	_	_	_	_	_	_	_	_	_	_	_	_
Governm ent Office Building	_	-	_	_	_	_	_	_	_	_	_	28.1	0.00	28.1	2.81	0.00	_	98.2
Total	_	_	_	_	_	_	_	_	_	_	_	28.1	0.00	28.1	2.81	0.00	_	98.2
Daily, Winter (Max)	_	_	_	_	_	_	_	_	_	_	_	_	_	_	_	_	_	_
Governm ent Office Building	_	-	_	_	_	_	_	_	_	_	_	28.1	0.00	28.1	2.81	0.00	_	98.2
Total	_	_	_	_	_	_	_	_	_	_	_	28.1	0.00	28.1	2.81	0.00	_	98.2
Annual	_	_	_	_	_	_	_	_	_	_	_	_	_	_	_	_	_	_
Governm ent Office Building	_	-	_	_	_	_	_	_	_	_	_	4.65	0.00	4.65	0.46	0.00	_	16.3
Total	_	_	_	_	_	_	_	_	_	_	_	4.65	0.00	4.65	0.46	0.00	_	16.3

### 4.6. Refrigerant Emissions by Land Use

#### 4.6.1. Unmitigated

Criteria Pollutants (lb/day for daily, ton/yr for annual) and GHGs (lb/day for daily, MT/yr for annual)

Land Use	TOG	ROG	NOx	СО	SO2	PM10E	<del></del>			PM2.5D		BCO2	NBCO2	CO2T	CH4	N2O	R	CO2e
Daily, Summer (Max)	_	_	_	-	-	-	-	_	_	_	_	_	_	_	_	_	-	_
Governm ent Office Building	_	_	_	_	_	_	_	_	_	_	_	_	_	_	_	_	0.09	0.09
Total	_	_	_	_	_	_	_	_	_	_	_	_	_	_	_	_	0.09	0.09
Daily, Winter (Max)	_	_	_	_	_	_	_	_	_	_	_	_	_	_	_	_	_	_
Governm ent Office Building	_	_	_	-	-	-	-	_	_	_	_	_	_	_	_	_	0.09	0.09
Total	_	_	_	_	_	_	_	_	_	_	_	_	_	_	_	_	0.09	0.09
Annual	_	_	_	_	_	_	_	_	_	_	_	_	_	_	_	_	_	_
Governm ent Office Building	_	_	_	_	_	_	_	_	_	_	_	_	_	_	_	_	0.01	0.01
Total	_	_	_	_	_	_	_	_	_	_	_	_	_	_	_	_	0.01	0.01

#### 4.6.2. Mitigated

			•			,			•	•								
Land	TOG	ROG	NOx	СО	SO2	PM10E	PM10D	PM10T	PM2.5E	PM2.5D	PM2.5T	BCO2	NBCO2	CO2T	CH4	N2O	R	CO2e
Use																		

Daily, Summer (Max)	_	_		_	_	_	_	_	_	_	_	_	_	_	_	_	_	_
Governm ent Office Building	_	_	_	_	_	_	_	_	_	_	_	_	_	_	_	_	0.09	0.09
Total	_	_	_	_	_	_	_	_	_	_	_	_	_	_	_	_	0.09	0.09
Daily, Winter (Max)	_	_	_	_	_	_	_	_	_	_	_	_	_	_	_	_	_	_
Governm ent Office Building	_	_	_	_	_	_	_	_	_	_	_	_	_	_	_	_	0.09	0.09
Total	_	_	_	_	_	_	_	_	_	_	_	_	_	_	_	_	0.09	0.09
Annual	_	_	_	_	_	_	_	_	_	_	_	_	_	_	_	_	_	_
Governm ent Office Building	_	_	_	_	_	_	_	_	_	_	_	_	_	_	_	_	0.01	0.01
Total	_	_	_	_	_	_	_	_	_	_	_	_	_	_	_	_	0.01	0.01

## 4.7. Offroad Emissions By Equipment Type

### 4.7.1. Unmitigated

Equipme nt	TOG	ROG	NOx	со	SO2	PM10E	PM10D	PM10T	PM2.5E	PM2.5D	PM2.5T	BCO2	NBCO2	CO2T	CH4	N2O	R	CO2e
Type Daily,	_	_	_	_	_	_	_	_	_	_	_	_	_	_	_	_	_	_
Summer (Max)																		
Total	_	_	_	_	_	_	_	_	_	_	_	_	_	_	_	_	_	_

Daily, Winter (Max)	_	_	_	_	_	_	_	_	_	_	_	_	_	_	_	_	_	_
Total	_	_	_	_	_	_	_	_	_	_	_	_	_	_	_	_	_	_
Annual	_	_	_	_	_	_	_	_	_	_	_	_	_	_	_	_	_	_
Total	_	_	_	_	_	_	_	_	_	_	_	_	_	_	_	_	_	_

#### 4.7.2. Mitigated

Criteria Pollutants (lb/day for daily, ton/yr for annual) and GHGs (lb/day for daily, MT/yr for annual)

			,	, ,														
Equipme nt Type	TOG	ROG	NOx	СО	SO2	PM10E	PM10D	PM10T	PM2.5E	PM2.5D	PM2.5T	BCO2	NBCO2	CO2T	CH4	N2O	R	CO2e
Daily, Summer (Max)	_	_	_	_	_	_	_	_	_	_	_	_	_	_	_	_	_	_
Total	_	_	_	_	_	_	_	_	_	_	_	_	_	<u> </u>	_	_	_	_
Daily, Winter (Max)	_	_	_	_	_	_	_	_	_	_	_	_	_	_	_	_	_	_
Total	_	_	_	_	_	_	_	_	_	_	_	_	_	_	_	_	_	_
Annual	_	_	_	_	_	_	_	_	_	_	_	_	_	_	_	_	_	_
Total	_	_	_	_	_	_	_	_	_	_	_	_	_	_	_	_	_	_

## 4.8. Stationary Emissions By Equipment Type

#### 4.8.1. Unmitigated

				<i>y</i> ,														
Equipme	TOG	ROG	NOx	со	SO2	PM10E	PM10D	PM10T	PM2.5E	PM2.5D	PM2.5T	BCO2	NBCO2	CO2T	CH4	N2O	R	CO2e
nt																		
Туре																		

Daily, Summer (Max)	_	_	_	_	_	_	_	_	_	_	_	_	_	_	_	_	_	_
Total	_	_	_	_	_	_	_	_	_	_	_	_	_	_	_	_	_	_
Daily, Winter (Max)	_	_	_	_	_	_	_	_	_	_	_	_	_	_	_	_	_	_
Total	_	_	_	_	_	_	_	_	<u> </u>	_	_	_	_	_	_	_	_	_
Annual	_	_	_	_	_	_	_	_	_	_	_	_	_	_	_	_	_	_
Total	_	_	_	_	_	_	_	_	_	_	_	_	_	_	_	_	_	_

#### 4.8.2. Mitigated

Criteria Pollutants (lb/day for daily, ton/yr for annual) and GHGs (lb/day for daily, MT/yr for annual)

		( ( ) ( ) ( )	,	<i>J</i> , <i>J</i> -		,		or day io.	<b>J</b> ,									
Equipme nt Type	TOG	ROG	NOx	со	SO2	PM10E	PM10D	PM10T	PM2.5E	PM2.5D	PM2.5T	BCO2	NBCO2	CO2T	CH4	N2O	R	CO2e
Daily, Summer (Max)	_	_	_	_	_	_	_	_	_	_	_	_	_	_	_	_	_	_
Total	_	_	_	_	_	_	_	_	_	_	_	_	_	_	_	_	_	_
Daily, Winter (Max)	_	_	_	_	_	_	_	_	_	_	_	_	_	_	_	_	_	_
Total	_	_	_	_	_	_	_	_	_	_	_	_	_	_	_	_	_	_
Annual	_	_	_	_	_	_	_	_	_	_	_	_	_	_	_	_	_	_
Total	_	_	_	_	_	_	_	_	_	_	_	_	_	_	_	_	_	_

### 4.9. User Defined Emissions By Equipment Type

### 4.9.1. Unmitigated

Equipme Type	TOG	ROG	NOx	СО	SO2	PM10E	PM10D	PM10T	PM2.5E	PM2.5D	PM2.5T	BCO2	NBCO2	CO2T	CH4	N2O	R	CO2e
Daily, Summer (Max)	_	_	_	_	_	_	_	_	_	_	_	_	_	_	_	_	_	_
Total	_	_	_	_	_	_	_	_	_	_	_	_	_	_	_	_	_	_
Daily, Winter (Max)	_	_	_	_	_	_	_	_	_	_	_	_	_	_	_	_	_	_
Total	_	_	_	_	_	_	_	_	_	_	_	_	_	_	_	_	_	_
Annual	_	_	_	_	_	_	_	_	_	_	_	_	_	_	_	_	_	_
Total	_	_	_	_	_	_	_	_	_	_	_	_	_	_	_	_	_	_

### 4.9.2. Mitigated

Criteria Pollutants (lb/day for daily, ton/yr for annual) and GHGs (lb/day for daily, MT/yr for annual)

Equipme nt Type	TOG	ROG	NOx	со	SO2	PM10E			PM2.5E	PM2.5D	PM2.5T	BCO2	NBCO2	CO2T	CH4	N2O	R	CO2e
Daily, Summer (Max)	_	_	_	_	_	_	_	_	_	_	_	_	_	_	_	_	_	_
Total	_	_	_	_	_	_	_	_	_	_	_	_	_	_	_	_	_	_
Daily, Winter (Max)	_	_	_	_	_	_	_	_	_	_	_	_	_	_	_	_	_	_
Total	_	_	_	_	_	_	_	_	_	_	_	_	_	_	_	_	_	_
Annual	_	_	_	_	_	_	_	_	_	_	_	_	_	_	_	_	_	_
Total	_	_	_	_	_	_	_	_	_	_	_	_	_	_	_	_	_	_

## 4.10. Soil Carbon Accumulation By Vegetation Type

#### 4.10.1. Soil Carbon Accumulation By Vegetation Type - Unmitigated

Criteria Pollutants (lb/day for daily, ton/yr for annual) and GHGs (lb/day for daily, MT/yr for annual)

Vegetatio n	TOG	ROG	NOx	со	SO2	PM10E	PM10D	PM10T	PM2.5E	PM2.5D	PM2.5T	BCO2	NBCO2	CO2T	CH4	N2O	R	CO2e
Daily, Summer (Max)	_	_	_	_	_	_	_	_	_	_	_	_	_	_	_	_	_	_
Total	_	_	_	_	_	_	_	_	_	_	_	_	_	_	_	_	_	_
Daily, Winter (Max)	_	_	_	_	_	_		_	_	_	_	_	_	_	_	_	_	_
Total	_	_	_	_	_	_	_	_	_	_	_	_	_	_	_	_	_	_
Annual	_	_	_	_	_	_	_	_	_	_	_	_	_	_	_	_	_	_
Total	_	_	_	_	_	_	_	_	_	_	_	_	_	_	_	_	_	_

#### 4.10.2. Above and Belowground Carbon Accumulation by Land Use Type - Unmitigated

Land Use	TOG	ROG		со	SO2	PM10E			PM2.5E	PM2.5D	PM2.5T	BCO2	NBCO2	CO2T	CH4	N2O	R	CO2e
Daily, Summer (Max)	_	_	_	_	_	_	_	_	_	_	_	_	_	_	_	_	_	_
Total	_		_	_	_	_	_	_	_	_	_	_	_	_	_	_		_
Daily, Winter (Max)	_	_	_	_	_	_	_	_	_	_	_	_	_	_	_	_	_	_
Total	_	_	_	_	_	_	_	_	_	_	_	_	_	_	_	_	_	_
Annual	_	_	_	_	_	_	_	_	_	_	_	_	_	_	_	_	_	_
Total	_	_	_	_	_	_	_	_	_	_	_	_	_	_	_	_	_	_

### 4.10.3. Avoided and Sequestered Emissions by Species - Unmitigated

Species	TOG	ROG	NOx	СО	SO2	PM10E	PM10D	PM10T			PM2.5T	BCO2	NBCO2	CO2T	CH4	N2O	R	CO2e
Daily, Summer (Max)	_	_	_	_	_	_	_	_	_	_	_	_	_	_	_	_	_	_
Avoided	_	_	_	_	_	_	_	_	_	_	_	_	_	_	_	_	_	_
Subtotal	_	_	_	_	_	_	_	_	_	_	_	_	_	_	_	_	_	_
Sequest ered	_	_	_	_	_	_	_	_	_	_	_	_	_	_	_	_	_	_
Subtotal	_	_	_	_	_	_	_	_	_	_	_	_	_	_	_	_	_	_
Remove d	_	_	_	_	_	_	_	_	_	_	_	_	_	_	_	_	_	_
Subtotal	_	_	_	<u> </u>	_	_	_	_	_	_	_	_	_	_	_	_	_	_
_	_	_	_	_	_	_	_	_	_	_	_	_	_	_	_	_	_	_
Daily, Winter (Max)	_	_	_	_	_	_	_	_	_	_	_	_	_	_	_	_	_	_
Avoided	_	_	_	-	_	_	_	_	_	_	_	_	_	_	_	_	_	_
Subtotal	_	_	_	_	_	_	_	_	_	_	_	_	_	_	_	_	_	_
Sequest ered	_	_	_	_	_	_	_	_	_	_	_	_	_	_	_	_	_	_
Subtotal	_	_	_	_	_	_	_	_	_	_	_	_	_	_	_	_	_	_
Remove d	_	_	_	_	_	_	_	_	_	_	_	_	_	_	_	_	_	_
Subtotal	_	_	_	_	-	_	_	_	_	_	_	_	_	_	_	_	_	_
_	_	_	_	_	_	_	_	_	_	_	_	_	_	_	_	_	_	_
Annual	_	_	_	_	_	_	_	_	_	_	_	_	_	_	_	_	_	_
Avoided	_	_	_	_	_	_	_	_	_	_	_	_	_	_	_	_	_	_
Subtotal	_	_	_	_	_	_	_	_	_	_	_	_	_	_	_	_	_	_

Sequest	_	_	_	_	_	_	_	_	_	_	-	_	_	_	_	_	_	_
Subtotal	_		<u> </u>	_	_		_	_	_	_	_	_		_	_	_	_	_
Remove d	_	_	_	_	_	_	_	_	_	_	_	_	_	_	_	_		_
Subtotal	_	_	_	_	_	_	_	_	_	_	_	_	_	_	_	_	_	_
_	_		<u> </u>	_	_		_	_	_	_	_	_		_	_	_	_	_

#### 4.10.4. Soil Carbon Accumulation By Vegetation Type - Mitigated

Criteria Pollutants (lb/day for daily, ton/yr for annual) and GHGs (lb/day for daily, MT/yr for annual)

Vegetatio	TOG							PM10T				BCO2	NBCO2	CO2T	CH4	N2O	R	CO2e
Daily, Summer (Max)	_	_	_	_	_	_	_	_	_	_	_	_	_	_	_	_	_	_
Total	_	_	_	_	_	_	_	_	_	_	_	_	_	_	_	_	_	_
Daily, Winter (Max)		_	_	_	_	_	_	_	_	_	_	_	_	_	_	_	_	_
Total	_	_	_	_	_	_	_	_	_	_	_	_	_	_	_	_	_	_
Annual	_	_	_	_	_	_	_	_	_	_	_	_	_	_	_	_	_	_
Total	_	_	_	_	_	_	_	_	_	_	_	_	_	_	_	_	_	_

#### 4.10.5. Above and Belowground Carbon Accumulation by Land Use Type - Mitigated

Land Use	TOG	ROG	NOx	со	SO2	PM10E	PM10D	PM10T	PM2.5E	PM2.5D	PM2.5T	BCO2	NBCO2	CO2T	CH4	N2O	R	CO2e
Daily, Summer (Max)	_	_	_	_	_	_	_	_	_	_	_	_	_	_	_	_	_	_
Total	_	_	_	_	_	_	_	_	_	_	_	_	_	_	_	_	_	_

Daily, Winter (Max)	_	_	_	_	_	_	_	_	_	_	_	_	_	_	_	_	_	_
Total	_	_	_	_	_	_	_	_	_	_	_	_	_	_	_	_	_	_
Annual	_	_	_	_	_	_	_	_	_	_	_	_	_	_	_	_	_	_
Total	_	_	_	_	_	_	_	_	_	_	_	_	_	_	_	_	_	_

### 4.10.6. Avoided and Sequestered Emissions by Species - Mitigated

	TOG	ROG						PM10T		PM2.5D		BCO2	NBCO2	CO2T	CH4	N2O	R	CO2e
	TOG	RUG	IVUX	<del></del>	302	PIVITUE	PIVITUD	PIVITUT	PIVIZ.3E	PIVIZ.3D	FIVIZ.51	BCOZ	NBCO2	CO21	СП4	INZU	IV.	COZE
Daily, Summer	_	_	_	_	_	_	_	_	_	_	_	_	_	_	_	_	_	_
(Max)																		
Avoided	_	_	_	_	_	_	_	_	_	_	_	_	_	_	_	_	_	_
Subtotal	_	_	_	_	_	_	_	_	_	_	_	_	_	_	_	_	_	_
Sequest ered	_	_	_	_	_	_	_	_	_	_	_	_	_	_	_	_	_	_
Subtotal	_	_	_	_	_	_	_	_	_	_	_	_	_	_	_	_	_	_
Remove d	_	_	_	_	_	_	_	_	_	_	_	_	_	_	_	_	_	_
Subtotal	_	_	_	_	_	_	_	_	_	_	_	_	_	_	_	_	_	_
_	_	_	_	_	_	_	_	_	_	_	_	_	_	_	_	_	_	_
Daily, Winter (Max)	_	_	_	_	_	_	_	_	_	_	_	_	_	_	_	_	_	_
Avoided	_	_	_	_	_	_	_	_	_		_	_	_	_	_	_	_	_
Subtotal	_	_	_	_	_	_	_	_	_	_	_	_	_	_	_	_	_	_
Sequest ered	_	_	_	_	_	_	_	_	_	_	_	_	_	_	_	_	_	_
Subtotal	_	_	_	_	_	_	_	_	_	_	_	_	_	_	_	_	_	_

Remove d	_	_	_	_	_	_	_	_	_	_	_	_	_	_	_	_	_	_
Subtotal	_	_	_	_		_	_	_	_	_	_	_	_	_	_	_	_	_
_	_	_	_	_	_	_	_	_	_	_	_	_	_	_	_	_	_	_
Annual	_	_	_	_	_	_	_	_	_	_	_	_	_	_	_	_	_	_
Avoided	_	_	_	_	_	_	<u> </u>	_	<u> </u>	_	_	_	<u> </u>	_	_	_	<u> </u>	_
Subtotal	_	_	_	_	_	_	_	_	_	_	_	_	_	_	_	_	_	_
Sequest ered	_	_	_	_	_	_	_	_	_	_	_	_	_	_	_	_	_	_
Subtotal	_	_	_	_	_	_	_	_	_	_	_	_	_	_	_	_	_	_
Remove d	_	_	_	_	_	_	_	_	_	_	_	_	_	_	_	_	_	_
Subtotal	_	_	_	_	_	_	_	_	_	_	_	_	_	_	_	_	_	_
_	_	_	_	_	_	_	_	_	_	_	_	_	_	_	_	_	_	_

# 5. Activity Data

### 5.1. Construction Schedule

Phase Name	Phase Type	Start Date	End Date	Days Per Week	Work Days per Phase	Phase Description
Demolition	Demolition	1/1/2025	3/31/2025	5.00	64.0	_
Site Preparation	Site Preparation	4/1/2025	5/31/2025	5.00	44.0	_
Grading	Grading	5/1/2025	7/31/2025	5.00	66.0	_
Building Construction	Building Construction	7/1/2025	8/1/2026	5.00	284	_
Paving	Paving	9/1/2026	10/31/2026	5.00	44.0	_
Architectural Coating	Architectural Coating	11/1/2026	12/31/2026	5.00	44.0	_

# 5.2. Off-Road Equipment

## 5.2.1. Unmitigated

Phase Name	Equipment Type	Fuel Type	Engine Tier	Number per Day	Hours Per Day	Horsepower	Load Factor
Demolition	Tractors/Loaders/Backh oes	Diesel	Average	3.00	8.00	84.0	0.37
Demolition	Rubber Tired Dozers	Diesel	Average	1.00	8.00	367	0.40
Demolition	Concrete/Industrial Saws	Diesel	Average	1.00	8.00	33.0	0.73
Site Preparation	Graders	Diesel	Average	1.00	8.00	148	0.41
Site Preparation	Rubber Tired Dozers	Diesel	Average	1.00	7.00	367	0.40
Site Preparation	Tractors/Loaders/Backh oes	Diesel	Average	1.00	8.00	84.0	0.37
Grading	Graders	Diesel	Average	1.00	8.00	148	0.41
Grading	Tractors/Loaders/Backh oes	Diesel	Average	2.00	7.00	84.0	0.37
Grading	Rubber Tired Dozers	Diesel	Average	1.00	8.00	367	0.40
Building Construction	Cranes	Diesel	Average	1.00	6.00	367	0.29
Building Construction	Forklifts	Diesel	Average	1.00	6.00	82.0	0.20
Building Construction	Generator Sets	Diesel	Average	1.00	8.00	14.0	0.74
Building Construction	Tractors/Loaders/Backh oes	Diesel	Average	1.00	6.00	84.0	0.37
Building Construction	Welders	Diesel	Average	3.00	8.00	46.0	0.45
Paving	Tractors/Loaders/Backh oes	Diesel	Average	1.00	8.00	84.0	0.37
Paving	Pavers	Diesel	Average	1.00	6.00	81.0	0.42
Paving	Paving Equipment	Diesel	Average	1.00	8.00	89.0	0.36
Paving	Rollers	Diesel	Average	1.00	7.00	36.0	0.38
Paving	Cement and Mortar Mixers	Diesel	Average	1.00	6.00	10.0	0.56
Architectural Coating	Air Compressors	Diesel	Average	1.00	6.00	37.0	0.48

## 5.2.2. Mitigated

Phase Name	Equipment Type	Fuel Type	Engine Tier	Number per Day	Hours Per Day	Horsepower	Load Factor
Demolition	Tractors/Loaders/Backh oes	Diesel	Average	3.00	8.00	84.0	0.37
Demolition	Rubber Tired Dozers	Diesel	Average	1.00	8.00	367	0.40
Demolition	Concrete/Industrial Saws	Diesel	Average	1.00	8.00	33.0	0.73
Site Preparation	Graders	Diesel	Average	1.00	8.00	148	0.41
Site Preparation	Rubber Tired Dozers	Diesel	Average	1.00	7.00	367	0.40
Site Preparation	Tractors/Loaders/Backh oes	Diesel	Average	1.00	8.00	84.0	0.37
Grading	Graders	Diesel	Average	1.00	8.00	148	0.41
Grading	Tractors/Loaders/Backh oes	Diesel	Average	2.00	7.00	84.0	0.37
Grading	Rubber Tired Dozers	Diesel	Average	1.00	8.00	367	0.40
Building Construction	Cranes	Diesel	Average	1.00	6.00	367	0.29
Building Construction	Forklifts	Diesel	Average	1.00	6.00	82.0	0.20
Building Construction	Generator Sets	Diesel	Average	1.00	8.00	14.0	0.74
Building Construction	Tractors/Loaders/Backh oes	Diesel	Average	1.00	6.00	84.0	0.37
Building Construction	Welders	Diesel	Average	3.00	8.00	46.0	0.45
Paving	Tractors/Loaders/Backh oes	Diesel	Average	1.00	8.00	84.0	0.37
Paving	Pavers	Diesel	Average	1.00	6.00	81.0	0.42
Paving	Paving Equipment	Diesel	Average	1.00	8.00	89.0	0.36
Paving	Rollers	Diesel	Average	1.00	7.00	36.0	0.38
Paving	Cement and Mortar Mixers	Diesel	Average	1.00	6.00	10.0	0.56
Architectural Coating	Air Compressors	Diesel	Average	1.00	6.00	37.0	0.48

## 5.3. Construction Vehicles

## 5.3.1. Unmitigated

Phase Name	Trip Type	One-Way Trips per Day	Miles per Trip	Vehicle Mix
Demolition	_	_	_	_
Demolition	Worker	12.5	13.4	LDA,LDT1,LDT2
Demolition	Vendor	_	8.33	HHDT,MHDT
Demolition	Hauling	5.67	20.0	HHDT
Demolition	Onsite truck	_	_	HHDT
Site Preparation	_	_	_	_
Site Preparation	Worker	7.50	13.4	LDA,LDT1,LDT2
Site Preparation	Vendor	_	8.33	HHDT,MHDT
Site Preparation	Hauling	0.00	20.0	HHDT
Site Preparation	Onsite truck	_	_	HHDT
Grading	_	_	_	_
Grading	Worker	10.0	13.4	LDA,LDT1,LDT2
Grading	Vendor	_	8.33	HHDT,MHDT
Grading	Hauling	0.00	20.0	HHDT
Grading	Onsite truck	_	_	HHDT
Building Construction	_	_	_	_
Building Construction	Worker	11.2	13.4	LDA,LDT1,LDT2
Building Construction	Vendor	5.74	8.33	HHDT,MHDT
Building Construction	Hauling	0.00	20.0	HHDT
Building Construction	Onsite truck	_	_	HHDT
Paving	_	_	_	_
Paving	Worker	12.5	13.4	LDA,LDT1,LDT2
Paving	Vendor	_	8.33	HHDT,MHDT

Paving	Hauling	0.00	20.0	HHDT
Paving	Onsite truck	_	_	HHDT
Architectural Coating	_	_	_	_
Architectural Coating	Worker	2.24	13.4	LDA,LDT1,LDT2
Architectural Coating	Vendor	_	8.33	HHDT,MHDT
Architectural Coating	Hauling	0.00	20.0	HHDT
Architectural Coating	Onsite truck	_	_	HHDT

### 5.3.2. Mitigated

Phase Name	Trip Type	One-Way Trips per Day	Miles per Trip	Vehicle Mix
Demolition	_	_	_	_
Demolition	Worker	12.5	13.4	LDA,LDT1,LDT2
Demolition	Vendor	_	8.33	HHDT,MHDT
Demolition	Hauling	5.67	20.0	HHDT
Demolition	Onsite truck	_	_	HHDT
Site Preparation	_	_	_	_
Site Preparation	Worker	7.50	13.4	LDA,LDT1,LDT2
Site Preparation	Vendor	_	8.33	HHDT,MHDT
Site Preparation	Hauling	0.00	20.0	HHDT
Site Preparation	Onsite truck	_	_	HHDT
Grading	_	_	_	_
Grading	Worker	10.0	13.4	LDA,LDT1,LDT2
Grading	Vendor	_	8.33	HHDT,MHDT
Grading	Hauling	0.00	20.0	HHDT
Grading	Onsite truck	_	_	HHDT
Building Construction	_	_	_	_
Building Construction	Worker	11.2	13.4	LDA,LDT1,LDT2

Building Construction	Vendor	5.74	8.33	HHDT,MHDT
Building Construction	Hauling	0.00	20.0	HHDT
Building Construction	Onsite truck	_	_	HHDT
Paving	_	_	_	_
Paving	Worker	12.5	13.4	LDA,LDT1,LDT2
Paving	Vendor	_	8.33	HHDT,MHDT
Paving	Hauling	0.00	20.0	HHDT
Paving	Onsite truck	_	_	HHDT
Architectural Coating	_	_	_	_
Architectural Coating	Worker	2.24	13.4	LDA,LDT1,LDT2
Architectural Coating	Vendor	_	8.33	HHDT,MHDT
Architectural Coating	Hauling	0.00	20.0	HHDT
Architectural Coating	Onsite truck	_	_	HHDT

### 5.4. Vehicles

### 5.4.1. Construction Vehicle Control Strategies

Control Strategies Applied	PM10 Reduction	PM2.5 Reduction
Apply dust suppressants to unpaved roads	84%	84%
Limit vehicle speeds on unpaved roads to 25 mph	44%	44%
Sweep paved roads once per month	9%	9%

# 5.5. Architectural Coatings

Phase Name	Residential Interior Area Coated (sq ft)	Residential Exterior Area Coated (sq ft)	Non-Residential Interior Area Coated (sq ft)	Non-Residential Exterior Area Coated (sq ft)	Parking Area Coated (sq ft)
Architectural Coating	0.00	0.00	52,500	17,500	_

### 5.6. Dust Mitigation

#### 5.6.1. Construction Earthmoving Activities

Phase Name	Material Imported (cy)	Material Exported (cy)		Material Demolished (Building Square Footage)	Acres Paved (acres)
Demolition	0.00	0.00	0.00	31,500	_
Site Preparation	_	_	41.3	0.00	_
Grading	_	_	66.0	0.00	_
Paving	0.00	0.00	0.00	0.00	0.00

#### 5.6.2. Construction Earthmoving Control Strategies

Control Strategies Applied	Frequency (per day)	PM10 Reduction	PM2.5 Reduction
Water Exposed Area	2	61%	61%
Water Demolished Area	2	36%	36%

### 5.7. Construction Paving

Land Use	Area Paved (acres)	% Asphalt
Government Office Building	0.00	0%

## 5.8. Construction Electricity Consumption and Emissions Factors

kWh per Year and Emission Factor (lb/MWh)

Year	kWh per Year	CO2	CH4	N2O
2025	0.00	532	0.03	< 0.005
2026	0.00	532	0.03	< 0.005

### 5.9. Operational Mobile Sources

### 5.9.1. Unmitigated

Land Use Type	Trips/Weekday	Trips/Saturday	Trips/Sunday	Trips/Year	VMT/Weekday	VMT/Saturday	VMT/Sunday	VMT/Year
Government Office Building	1,265	0.00	0.00	329,814	13,417	0.00	0.00	3,498,005

### 5.9.2. Mitigated

Land Use Type	Trips/Weekday	Trips/Saturday	Trips/Sunday	Trips/Year	VMT/Weekday	VMT/Saturday	VMT/Sunday	VMT/Year
Government Office Building	1,265	0.00	0.00	329,814	13,417	0.00	0.00	3,498,005

## 5.10. Operational Area Sources

5.10.1. Hearths

5.10.1.1. Unmitigated

5.10.1.2. Mitigated

### 5.10.2. Architectural Coatings

Residential Interior Area Coated (sq ft)	Residential Exterior Area Coated (sq ft)	Non-Residential Interior Area Coated (sq ft)	Non-Residential Exterior Area Coated (sq ft)	Parking Area Coated (sq ft)
0	0.00	52,500	17,500	_

### 5.10.3. Landscape Equipment

Season	Unit	Value
Snow Days	day/yr	0.00
Summer Days	day/yr	250

#### 5.10.4. Landscape Equipment - Mitigated

Season	Unit	Value
Snow Days	day/yr	0.00
Summer Days	day/yr	250

### 5.11. Operational Energy Consumption

#### 5.11.1. Unmitigated

Electricity (kWh/yr) and CO2 and CH4 and N2O and Natural Gas (kBTU/yr)

Land Use	Electricity (kWh/yr)	CO2	CH4	N2O	Natural Gas (kBTU/yr)
Government Office Building	610,816	532	0.0330	0.0040	960,401

#### 5.11.2. Mitigated

Electricity (kWh/yr) and CO2 and CH4 and N2O and Natural Gas (kBTU/yr)

Land Use	Electricity (kWh/yr)	CO2	CH4	N2O	Natural Gas (kBTU/yr)
Government Office Building	610,816	532	0.0330	0.0040	960,401

## 5.12. Operational Water and Wastewater Consumption

#### 5.12.1. Unmitigated

Land Use	Indoor Water (gal/year)	Outdoor Water (gal/year)
Government Office Building	11,124,942	186,687

#### 5.12.2. Mitigated

Land Use	Indoor Water (gal/year)	Outdoor Water (gal/year)
Government Office Building	11,124,942	186,687

### 5.13. Operational Waste Generation

### 5.13.1. Unmitigated

Land Use	Waste (ton/year)	Cogeneration (kWh/year)
Government Office Building	52.1	_

#### 5.13.2. Mitigated

and Use	Waste (ton/year)	Cogeneration (kWh/year)
Government Office Building	52.1	_

## 5.14. Operational Refrigeration and Air Conditioning Equipment

### 5.14.1. Unmitigated

Land Use Type	Equipment Type	Refrigerant	GWP	Quantity (kg)	Operations Leak Rate	Service Leak Rate	Times Serviced
Government Office Building	Household refrigerators and/or freezers	R-134a	1,430	0.02	0.60	0.00	1.00
Government Office Building	Other commercial A/C and heat pumps	R-410A	2,088	< 0.005	4.00	4.00	18.0

#### 5.14.2. Mitigated

Land Use Type	Equipment Type	Refrigerant	GWP	Quantity (kg)	Operations Leak Rate	Service Leak Rate	Times Serviced
Government Office Building	Household refrigerators and/or freezers	R-134a	1,430	0.02	0.60	0.00	1.00
Government Office Building	Other commercial A/C and heat pumps	R-410A	2,088	< 0.005	4.00	4.00	18.0

## 5.15. Operational Off-Road Equipment

#### 5.15.1. Unmitigated

Equipment Type Fuel Type Engine Tier Number per Day Hours Per Day Horsepower Load Factor

5.15.2. Mitigated

Equipment Type Fuel Type Engine Tier Number per Day Hours Per Day Horsepower Load Factor

#### 5.16. Stationary Sources

5.16.1. Emergency Generators and Fire Pumps

Equipment Type Fuel Type Number per Day Hours per Day Hours per Year Horsepower Load Factor

#### 5.16.2. Process Boilers

Equipment Type Fuel Type Number Boiler Rating (MMBtu/hr) Daily Heat Input (MMBtu/day) Annual Heat Input (MMBtu/yr)

#### 5.17. User Defined

Equipment Type Fuel Type

#### 5.18. Vegetation

5.18.1. Land Use Change

5.18.1.1. Unmitigated

Vegetation Land Use Type Vegetation Soil Type Initial Acres Final Acres

5.18.1.2. Mitigated

 Vegetation Land Use Type
 Vegetation Soil Type
 Initial Acres
 Final Acres

5.18.1. Biomass Cover Type

5.18.1.1. Unmitigated

Biomass Cover Type Initial Acres Final Acres

5.18.1.2. Mitigated

Biomass Cover Type Initial Acres Final Acres

5.18.2. Sequestration

5.18.2.1. Unmitigated

Tree Type Number Electricity Saved (kWh/year) Natural Gas Saved (btu/year)

5.18.2.2. Mitigated

Tree Type Number Electricity Saved (kWh/year) Natural Gas Saved (btu/year)

## 6. Climate Risk Detailed Report

### 6.1. Climate Risk Summary

Cal-Adapt midcentury 2040–2059 average projections for four hazards are reported below for your project location. These are under Representation Concentration Pathway (RCP) 8.5 which assumes GHG emissions will continue to rise strongly through 2050 and then plateau around 2100.

Climate Hazard	Result for Project Location	Unit
Temperature and Extreme Heat	26.4	annual days of extreme heat
Extreme Precipitation	4.90	annual days with precipitation above 20 mm
Sea Level Rise	_	meters of inundation depth

Wildfire 0.00 annual hectares burned	Wildfire		annual hectares burned
--------------------------------------	----------	--	------------------------

Temperature and Extreme Heat data are for grid cell in which your project are located. The projection is based on the 98th historical percentile of daily maximum/minimum temperatures from observed historical data (32 climate model ensemble from Cal-Adapt, 2040–2059 average under RCP 8.5). Each grid cell is 6 kilometers (km) by 6 km, or 3.7 miles (mi) by 3.7 mi.

Extreme Precipitation data are for the grid cell in which your project are located. The threshold of 20 mm is equivalent to about ¾ an inch of rain, which would be light to moderate rainfall if received over a full day or heavy rain if received over a period of 2 to 4 hours. Each grid cell is 6 kilometers (km) by 6 km, or 3.7 miles (mi) by 3.7 mi.

Sea Level Rise data are for the grid cell in which your project are located. The projections are from Radke et al. (2017), as reported in Cal-Adapt (Radke et al., 2017, CEC-500-2017-008), and consider inundation location and depth for the San Francisco Bay, the Sacramento-San Joaquin River Delta and California coast resulting different increments of sea level rise coupled with extreme storm events. Users may select from four scenarios to view the range in potential inundation depth for the grid cell. The four scenarios are: No rise, 0.5 meter, 1.41 meters

Wildfire data are for the grid cell in which your project are located. The projections are from UC Davis, as reported in Cal-Adapt (2040–2059 average under RCP 8.5), and consider historical data of climate, vegetation, population density, and large (> 400 ha) fire history. Users may select from four model simulations to view the range in potential wildfire probabilities for the grid cell. The four simulations make different assumptions about expected rainfall and temperature are: Warmer/drier (HadGEM2-ES), Cooler/wetter (CNRM-CM5), Average conditions (CanESM2), Range of different rainfall and temperature possibilities (MIROC5). Each grid cell is 6 kilometers (km) by 6 km, or 3.7 miles (mi) by 3.7 mi.

#### 6.2. Initial Climate Risk Scores

Climate Hazard	Exposure Score	Sensitivity Score	Adaptive Capacity Score	Vulnerability Score
Temperature and Extreme Heat	3	0	0	N/A
Extreme Precipitation	N/A	N/A	N/A	N/A
Sea Level Rise	1	0	0	N/A
Wildfire	1	0	0	N/A
Flooding	N/A	N/A	N/A	N/A
Drought	N/A	N/A	N/A	N/A
Snowpack Reduction	N/A	N/A	N/A	N/A
Air Quality Degradation	0	0	0	N/A

The sensitivity score reflects the extent to which a project would be adversely affected by exposure to a climate hazard. Exposure is rated on a scale of 1 to 5, with a score of 5 representing the greatest exposure.

The adaptive capacity of a project refers to its ability to manage and reduce vulnerabilities from projected climate hazards. Adaptive capacity is rated on a scale of 1 to 5, with a score of 5 representing the greatest ability to adapt.

The overall vulnerability scores are calculated based on the potential impacts and adaptive capacity assessments for each hazard. Scores do not include implementation of climate risk reduction measures.

### 6.3. Adjusted Climate Risk Scores

Climate Hazard	Exposure Score	Sensitivity Score	Adaptive Capacity Score	Vulnerability Score
Temperature and Extreme Heat	3	1	1	3

Extreme Precipitation	N/A	N/A	N/A	N/A
Sea Level Rise	1	1	1	2
Wildfire	1	1	1	2
Flooding	N/A	N/A	N/A	N/A
Drought	N/A	N/A	N/A	N/A
Snowpack Reduction	N/A	N/A	N/A	N/A
Air Quality Degradation	1	1	1	2

The sensitivity score reflects the extent to which a project would be adversely affected by exposure to a climate hazard. Exposure is rated on a scale of 1 to 5, with a score of 5 representing the greatest exposure.

The adaptive capacity of a project refers to its ability to manage and reduce vulnerabilities from projected climate hazards. Adaptive capacity is rated on a scale of 1 to 5, with a score of 5 representing the greatest ability to adapt.

The overall vulnerability scores are calculated based on the potential impacts and adaptive capacity assessments for each hazard. Scores include implementation of climate risk reduction measures.

#### 6.4. Climate Risk Reduction Measures

## 7. Health and Equity Details

### 7.1. CalEnviroScreen 4.0 Scores

The maximum CalEnviroScreen score is 100. A high score (i.e., greater than 50) reflects a higher pollution burden compared to other census tracts in the state.

Indicator	Result for Project Census Tract
Exposure Indicators	_
AQ-Ozone	97.0
AQ-PM	89.3
AQ-DPM	79.0
Drinking Water	66.7
Lead Risk Housing	80.7
Pesticides	0.00
Toxic Releases	75.7
Traffic	41.2

Effect Indicators	_
CleanUp Sites	73.4
Groundwater	0.00
Haz Waste Facilities/Generators	26.7
Impaired Water Bodies	0.00
Solid Waste	0.00
Sensitive Population	_
Asthma	63.2
Cardio-vascular	78.5
Low Birth Weights	69.2
Socioeconomic Factor Indicators	_
Education	90.8
Housing	99.3
Linguistic	70.3
Poverty	92.8
Unemployment	51.3

# 7.2. Healthy Places Index Scores

The maximum Health Places Index score is 100. A high score (i.e., greater than 50) reflects healthier community conditions compared to other census tracts in the state.

The maximum Health Places Index score is 100. A high score (i.e., greater than 50) reflects healthier community conditions compared to other census tracts in the state.	
Indicator	Result for Project Census Tract
Economic	_
Above Poverty	2.34826126
Employed	5.607596561
Median HI	0.936738098
Education	_
Bachelor's or higher	9.829334018
High school enrollment	100

Preschool enrollment	65.37918645
Transportation	_
Auto Access	4.683690491
Active commuting	57.57731297
Social	_
2-parent households	24.39368664
Voting	19.62017195
Neighborhood	_
Alcohol availability	20.26177339
Park access	81.35506224
Retail density	75.68330553
Supermarket access	94.25125112
Tree canopy	24.49634287
Housing	_
Homeownership	9.303220839
Housing habitability	3.926600796
Low-inc homeowner severe housing cost burden	4.824842808
Low-inc renter severe housing cost burden	20.45425382
Uncrowded housing	16.43782882
Health Outcomes	_
Insured adults	7.185936096
Arthritis	4.2
Asthma ER Admissions	18.4
High Blood Pressure	7.3
Cancer (excluding skin)	38.7
Asthma	5.9
Coronary Heart Disease	2.9

Chronic Obstructive Pulmonary Disease	1.9
Diagnosed Diabetes	1.6
Life Expectancy at Birth	4.4
Cognitively Disabled	9.6
Physically Disabled	2.2
Heart Attack ER Admissions	7.0
Mental Health Not Good	8.9
Chronic Kidney Disease	2.1
Obesity	8.0
Pedestrian Injuries	93.7
Physical Health Not Good	2.9
Stroke	2.9
Health Risk Behaviors	_
Binge Drinking	91.0
Current Smoker	11.4
No Leisure Time for Physical Activity	5.8
Climate Change Exposures	_
Wildfire Risk	0.0
SLR Inundation Area	0.0
Children	36.4
Elderly	22.8
English Speaking	24.8
Foreign-born	71.7
Outdoor Workers	27.6
Climate Change Adaptive Capacity	_
Impervious Surface Cover	46.1
Traffic Density	34.9

Traffic Access	66.8
Other Indices	_
Hardship	94.0
Other Decision Support	_
2016 Voting	30.0

# 7.3. Overall Health & Equity Scores

Metric	Result for Project Census Tract
CalEnviroScreen 4.0 Score for Project Location (a)	86.0
Healthy Places Index Score for Project Location (b)	3.00
Project Located in a Designated Disadvantaged Community (Senate Bill 535)	Yes
Project Located in a Low-Income Community (Assembly Bill 1550)	Yes
Project Located in a Community Air Protection Program Community (Assembly Bill 617)	No

a: The maximum CalEnviroScreen score is 100. A high score (i.e., greater than 50) reflects a higher pollution burden compared to other census tracts in the state.

# 7.4. Health & Equity Measures

No Health & Equity Measures selected.

#### 7.5. Evaluation Scorecard

Health & Equity Evaluation Scorecard not completed.

# 7.6. Health & Equity Custom Measures

No Health & Equity Custom Measures created.

# 8. User Changes to Default Data

Screen	Justification

b: The maximum Health Places Index score is 100. A high score (i.e., greater than 50) reflects healthier community conditions compared to other census tracts in the state.

Land Use	project description disturbed area 56,000 sqft City Hall building 35,000 sqft Landscaping 11,625 sqft
Construction: Construction Phases	Building construction scheduled for 23 months, January 2025- December 2026
Construction: Architectural Coatings	AQMD Rule 1113
Operations: Architectural Coatings	AQMD Rule 1113

# APPENDIX C BIOLOGICAL RESOURCES EVALUATION



				Plant Elevation	BSA Contains	BSA is Locat Plant Spec	ed Within the ies' Known:	
Scientific Name (=Synonym)	Common Name (=Synonym)	Status	General Habitat Description in California	Plant Elevation Potential Range (feet amsl) Suitable Habitats		Elevation Range	General Distribution	Potential For Occurrence in the BSA
Listed Endange	indangered, Threatened, Candidate and State Rare Plants: Plants with official status under the federal Endangered Species Act (ESA), the California Enda their federal or state listi			SA), and/or the N	ative Plant Pro	tection Act (NP	PA). A species may have other sensitive designations in addition to	
Ambrosia pumila	San Diego ambrosia (=dwarf burr ambrosia)	FE, CRPR: 1B.1	Lifeform: perennial rhizomatous herb Habitats: creek beds, seasonally dry drainages, and floodplains, open habitats such as chaparral and coastal sage scrub in coarse substrates Soils: alkaline soils, sparse grasslands or marginal wetland habitats	66 - 1,361	No	Yes	Yes	<b>Not expected to occur.</b> The BSA does not contain suitable habitat to support this species.
Berberis nevinii (=Mahonia nevinii)	Nevin's barberry	FE, SE, CRPR: 1B.1	Lifeform: perennial evergreen shrub Habitats: two shabitat types alluvial scrub community, chaparral community Soils: alluvial scrub community it grows on sandy and gravelly substrates along the margins of dry washes, chaparral community, it grows on steep, north-facinic globes with coarse soils and rocky slopes	229 - 2,706	No	Yes	Yes	Not expected to occur. The BSA does not contain suitable habitat to support this species.
Nasturtium gambelii (=Rorippa gambelii)	Gambel's water cress	FE, ST, CRPR: 1B.1	Lifeform: perennial rhizomatous berb Habitats: freshwater and brackish marshes or swamps and grows on the margins of lakes and slowly flowing streams. During periods of drought, plants can be found growing on mud Wetlands, Drainages, or Seeps: Yes Bloom Period. April to October	16 - 1,082	No	No	Yes	Not expected to occur. The BSA does not contain suitable habitat to support this species.
Arenaria paludicola	marsh sandwort	FE, SE, CRPR: 1B.1	Lifeform: perennial stoloniferous herb Habitats: saturated, acidic bog soils, freshwater marshes and swamps, bogs and fens, mostly sandy with a high organic content, and seems to prefer unshaded settings with dense undergrowth Bloom Period: May to August	10 - 558	No	No	Yes	Not expected to occur. The BSA does not contain suitable habitat to support this species. Furthermore, this species typically grows within an elevation range that is significantly lower than the range of the BSA.
Chloropyron maritimum ssp. maritimum (=Cordylanthus maritimus ssp. maritimus)	salt marsh bird's- beak	FE, SE, CRPR: 1B.2	Lifeform: annual herb Habitats: portions of salt marshes subject to periodic inundation from high tides, non-tidal areas or in areas of perched water tables Wetlands, Drainages, or Seeps: Yes Bloom Period: May to Novemeber	0 - 98	No	No	Yes	Not expected to occur. The BSA does not contain suitable habitat to support this species. Furthermore, this species typically grows within an elevation range that is significantly lower than the range of the BSA.
Eriastrum densifolium ssp. sanctorum	Santa Ana River woollystar	FE, SE, CRPR: 1B.1	Lifeform: perennial herb Habitats: open washes and early-successional alluvial fan scrub, fluvial deposits where flooding and scouring occur at a frequency that allows the persistence of open shrublands Soils: gravelly soils, sandy soils, rock mounds and boulder fields	298 - 2,001	No	Yes	Yes	<b>Not expected to occur.</b> The BSA does not contain suitable habitat to support this species.
Dodecahema leptoceras	slender-horned spineflower	FE, SE, CRPR: 1B.1	Lifeform: annual herb Habitats: flood plains and in washes Soils: sandy soil of alluvium in flood plains and in washes Wetlands, Drainages, or Seeps: Yes	656 - 2,493	No	Yes	Yes	Not expected to occur. The BSA does not contain suitable habitat to support this species.
Brodiaea filifolia	thread-leaved brodiaea (=threadleaf clusterlily)	FT, SE, CRPR: 1B.1	Lifeform: perennial bublierous herb Habitats: gentle hildset, yalley, and floodplains in semi-alkaline mudflats, vernal pools, mesic southern needlegrass grasslands, mixed native-nonnative grasslands and alkali grasslands plant communities Soils: clat volt fine sand	82 - 3,674	No	Yes	Yes	Not expected to occur. The BSA does not contain suitable habitat to support this species.
	Sensitive	Plants: These plants ha	ve no official status under the ESA, the CESA, and/or the NPPA; however they are designated as sensitive	or locally important b	y federal agencie	es, state agenci	es, and/or local	conservation agencies and organizations.
Ambrosia monogyra	singlewhorl burrobrush	CRPR: 2B.2	Lifeform: perennial shrub Habitats: chaparal and Sonoran desert scrub Soils: sandy soils, desert washes and ravines Bloom Period. August to November	33 - 1,640	No	Yes	Yes	<b>Not expected to occur.</b> The BSA does not contain suitable habitat to support this species.
Centromadia pungens ssp. laevis (=Hemizonia	smooth tarplant	CRPR: 1B.1	Lifeform: annual herb Habitats: chenopod scrub, meadows and seeps, playas, riparian woodlands, and valley and foothill grasslands; occurs in open, poorly drained flats, depressions, waterway banks and beds, grassland, disturbed sites Soils: alkaline soils	0 - 2,099	No	Yes	Yes	<b>Not expected to occur.</b> The BSA does not contain suitable habitat to support this species.
Helianthus nuttallii ssp. parishii	Los Angeles sunflower	CRPR: 1A	Lifeform: perennial rhizomatous herb Habitats: coastla alt and freshwater marshes and swamps Wetlands, Drainages, or Seeps: Yes Bloom Period: August to October	33 - 5,000	No	Yes	Yes	<b>Not expected to occur</b> . The BSA does not contain suitable habitat to support this species.
Pseudognaphaliu m leucocephalum (=Gnaphalium leucocephalum)	white rabbit- tobacco	CRPR: 2B.2	Lifeform: perennial herb Habitats: chaparal, cismontane woodlands, coastal scrub and riparian woodlands; sandy or gravelly benches, dry stream bottoms, canyon bottoms Solies andry and gravelly sites	0 - 6,888	No	Yes	Yes	Not expected to occur. The BSA does not contain suitable habitat to support this species.
Senecio aphanactis	chaparral ragwort (=rayless ragwort)	CRPR: 2B.2	Lifeform: annual herb Habitats: rocky limestone slopes and washes in pinyon and juniper woodlands (carbonate) Bloom Period: January to April (May)	49 - 2,624	No	Yes	Yes	<b>Not expected to occur.</b> The BSA does not contain suitable habitat to support this species.
Symphyotrichum defoliatum (=Aster bernardinus)	San Bernardino aster	CRPR: 1B.2	Lifeform: perennial rhizomatous herb Habilatts: cismotane woodlands, coastal scrub, lower montane coniferous forests, meadows and seeps, marshes and swamps, and vernally mesic valley and foothill grasslands Soils: moist fine allivuid soils	7 - 6,691	No	Yes	Yes	Not expected to occur. The BSA does not contain suitable habitat to support this species.
Phacelia stellaris	Brand's star phacelia	CRPR: 1B.1	Lifeform: annual herb Habitats: open areas in coastal dunes and coastal scrub Soils: sandy openings, sandy benches, dunes, sandy washes, or flood plains of rivers Bloom Period: March to June	3 - 1,312	No	Yes	Yes	Not expected to occur. The BSA does not contain suitable habitat to support this species.
Cuscuta obtusiflora var. glandulosa	Peruvian dodder	CRPR: 2B.2	Lifeform: annual parasitic vine Habitats: freshwater marshes and swamps Bloom Period; July to October	49 - 918	No	No	Yes	Not expected to occur. The BSA does not contain suitable habitat to support this species. Furthermore, this species typically grows within an elevation range that is significantly lower than the range of the BSA.
Astragalus hornii var. hornii	Horn's milk-vetch	CRPR 1B.1	Lifeform: annual herb Habitat: meadows and seeps, playas; also lake margins and alkaline areas. Bloom period: May - Octtober	195 - 2,790	No	Yes	Yes	Not expected to occur. The BSA does not contain suitable habitat to support this species.
Ribes divaricatum var. parishii	Parish's gooseberry	CRPR: 1A	Lifeform: perennial deciduous shrub Habitats: willow swelse in riparian woodlands Bloom Period: February to April Lifeform: annual herb	213 - 984	No	No	Yes	Not expected to occur. The BSA does not contain suitable habitat to support this species. Furthermore, this species typically grows within an elevation range that is lower than the range of the BSA.
Monardella pringlei	Pringle's monardella	CRPR: 1A	Habitats: interior sand dunes, sandy soils in Colton, Riverside, and San Bernardino Counties Bloom Period: April to June	980 - 1,312	No	Yes	Yes	Not expected to occur. The BSA does not contain suitable habitat to support this species.
Malacothamnus parishii	Parish's bush- mallow salt spring	CRPR: 1A	Lifeform: perennial deciduous shrub Habitats: chaparal and coastal scrub habitats Bloom Period: Inne to July Lifeform: perennial herb	1,000 - 1,492	No	Yes	Yes	Not expected to occur. The BSA does not contain suitable habitat to support this species.
Sidalcea neomexicana	checkerbloom (=mountain sidalcea)	CRPR: 2B.2	Habitats alkaline, mesic sites in chaparral, coastal scrub, lower montane coniferous forests, Mojavean desert scrub, alkali plays, and brackish marshes Bloom Period: March to lune Lifeform: annual herb	49 - 5,018	No	Yes	Yes	Not expected to occur. The BSA does not contain suitable habitat to support this species.
Chorizanthe parryi var. parryi	Parry's spineflower	CRPR: 1B.1	Habitats: coastal scrub, chaparral, cismontane woodlands, and valley and foothill grasslands Soiles sandy or rocky soils Bloom Period: April to lune Lifeform: annual herb	902 - 4,002	No	Yes	Yes	Not expected to occur. The BSA does not contain suitable habitat to support this species.
Chorizanthe xanti var. leucotheca Horkelia cuneata	white-bracted spineflower	CRPR: 1B.2	Habitats: coastal scrub (alluvial fans), Mojavean desert scrub, and pinyon and juniper woodlands Soils: sandy or gravelly substrates Bloom Period: April to June Lifeform: perennial herb	984 - 3,936	No	Yes	Yes	Not expected to occur. The BSA does not contain suitable habitat to support this species.
var. puberula (=Horkelia cuneata ssp. puperula)	mesa horkelia	CRPR: 1B.1	Literorm: perennia nero Habitats: martime chaparral, coastal scrub, and cismontane woodlands Solis: sandy or gravelly sites Bloom Period: February to September	230 - 2,657	No	Yes	Yes	<b>Not expected to occur.</b> The BSA does not contain suitable habitat to support this species.
Galium californicum ssp. primum	Alvin Meadow bedstraw (=California bedstraw)	CRPR: 1B.2	Lifeform: perennial herb Habitats: cottone of chaparral and lower montane coniferous forests and in the lower edge of the pine belt Soils: grantit or sandy soils Bloom Period: May to July	4,428 - 5,576	No	No	Yes	Not expected to occur. The BSA does not contain suitable habitat to support this species. Furthermore, this species typically grows within an elevation range that is significantly higher than the range of the BSA.
Lycium parishii	Parish's desert- thorn	CRPR: 2B.3	Lifeform: perennial shrub Habitats: coasia scrub and Sonoran desert scrub Bloom Period: March to April Lifeform: perennial rhizomatous herb (emergent)	443 - 3,280	No	Yes	Yes	<b>Not expected to occur.</b> The BSA does not contain suitable habitat to support this species.
Sagittaria sanfordii	Sanford's arrowhead	CRPR: 1B.2	Lateorum, perennani namaonanous reri upen en en en Habitats: marsea and swamps, ditches, sloughs, ponds or slow-moving streams Soils: silty or muddy substrates Bloom Period: May to November Lifeform: perennial bulbiferous herb	0 - 2,132	No	Yes	Yes	Not expected to occur. The BSA does not contain suitable habitat to support this species.
Calochortus palmeri var. palmeri	Palmer's mariposa lily	CRPR: 1B.2	Literorm: perennian uniterrors nero Habitatis openings and vernally moist, wet places within meadows and seeps, chaparral, and lower montane coniferous forests Wetlands, Drainages, or Seeps: Yes Bloom Period: April to July	2,329 - 7,839	No	No	Yes	Not expected to occur. The BSA does not contain suitable habitat to support this species. Furthermore, this species typically grows within an elevation range that is significantly higher than the range of the BSA.
Calochortus weedii var. intermedius	intermediate mariposa lily (=Weeds mariposa lily)	CRPR: 1B.2	Lifeform: perennial builiferous herb Habitats: dry, rocky open slopes and rock outcrops in coastal scrub and chaparral Bloom Period: May to July	344 - 2,804	No	Yes	Yes	Not expected to occur. The BSA does not contain suitable habitat to support this species.
Carex comosa	bristly sedge	CRPR: 2B.1	Lifeform: perennial herb Habitats: freshvater wetlands, wetland-riparian, lake margins Bloom Period: May to September Lifeform: perennial bulbiferous herb	950 - 2,035	No	Yes	Yes	Not expected to occur. The BSA does not contain suitable habitat to support this species.
Lilium parryi (=Lilium parryi var. kessleri)	lemon lily	CRPR: 1B.2	Habitats: lower montane coniferous forests, meadows and seeps, riparian forests, and upper montane coniferous forests  Wetlands, Drainages, or Seeps: Yes  Bloom Period: luly to August	4,002 - 9,004	No	No	Yes	Not expected to occur. The BSA does not contain suitable habitat to support this species. Furthermore, this species typically grows within an elevation range that is significantly higher than the range of the BSA.
Sphenopholis obtusata	prairie wedge grass	CRPR: 2B.2	Lifeform: perennial herb Habitats: Mojavean desert scrub Soils: gravelly clay ridges and ledges, or talus slopes, limestone, volcanic Wetlands, Drainages, or Seeps: Yes	984 - 6,560	No	Yes		<b>Not expected to occur.</b> The BSA does not contain suitable habitat to support this species.
			Legend and Notes					

BSA is Located Within the

Federal Endangered Species Act (ESA) Listing Codes:

- EE = federally listed as endangered: any species of plant or animal that is in danger of extinction throughout all or a significant portion of their range.

- FT = federally listed as threatened any species of plant or animal that is considered likely to become endangered throughout all or a significant portion of its range within the foreseeable future.

- California Endangered Species Act (CESA) Listing Codes:

  \*SE \*\*state-listed as endangered: \*\*endangered species' means a native species or subspecies of a bird, mammal, fish, amphibian, reptile, or plant which is in serious danger of becoming extinct throughout all, or a significant portion, of its range due to one or more causes, including loss of habitat, change in habitat, overexploitation, or plant control, predation, computer portion, or diseases (Pish and Game Code § 2062).

  \*ST \*\*state-listed as threatened: 'Threatened series' means a native species or subspecies of a bird, mammal, fish, amphibian, reptile, or plant that, although not presently threatened with extinction, is likely to become an endangered species in the foreseeable future in the absence of the special protection and management efforts (Pish and Game Code § 2067).
- California Rare Plant Ranks (Formerly known as CNPS Lists): the CNPS is a statewide, nonprofit organization that maintains, with CDFW, an Inventory of Rare and Endangered Plants of California. In the spring of 2011, CNPS and CDFW officially changed the name "CNPS List" or "CNPS Ranks" to "California Rare Plant Rank" (or CPRP). This was done to reduce confusion over the fact that CNPS and CDFW jointly manage the Rare Plant Status Review Groups and the rank assignments are the product of a collaborative effort and not solely a CNPS assignment.

   CRPR.1.4 = California Rare Plant Rank I.A plants presumed extirpated in California for many years. This rank includes plants that are both presumed extinct as well as those plants which are presumed extirpated in California. All of the plants constituting CRPR 1A meet the definitions of § 2062 and § 2067 (CESA) of the Fish and Game Code, and are eligible for state listing. Should these taxa be rediscovered, it is mandatory that they be fully considered during preparation of environmental documents relating to CEQA.
- -GRPR IB = California Rare Plant Rank IB plants rare, threatened, or endangered in California and elsewhere: plants with a CRPR of IB are rare throughout their range with the majority of them endemic to California. Most of the plants that are ranked IB have declined significantly over the last century. All of the plants
- constituting CRPR 1B meet the definitions of § 2062 and § 2067 (CESA) of the Fish and Game Code, and are eligible for state listing. It is mandatory that they be fully considered during preparation of environmental documents relating to CEQA.

  \*\*CRPR 2.A California kare Plant Rank 2A. plants pressumed extirpated in California for many years. This list includes only those plant taxa that are presumed extirpated in California for many years. This list includes only those plant taxa that are presumed extirpated in California, but more common elsewhere in their range. All of the plants on List 2A meet the definition of § 2062 and § 2067 (CESA) of the Fish and Game Code, and are eligible for state listings, below these taxas between their range. All of the plants on List 2A meet the definition of § 2062 and § 2067 (CESA) of the Fish and Game Code, and are eligible for state listings, below these taxas below the plant taxas of the pla
- -CRIDIO Ind., Out Indoor Executives in unter Language Ind. on the Federal process.

  -CRPR 2B = California Rare Plant Rank 2B plants rare, threatened, or endangered in California, but more common elsewhere: except for being common beyond the boundaries of California, plants with a CRPR of 2B would have been ranked 1B. From the federal perspective, plants common in other states or countries are not eligible for consideration under the provisions of the ESA. All of the plants constituting CRPR 2B meet the definitions of § 2062 and § 2067 (CESA) of the Fish and Game Code, and are eligible for state listing. It is mandatory that they be fully considered during preparation of environmental documents relating to CEQA.

California Native Plant Society (CNFS) Threat Ranks: The CNPS Threat Rank is an extension added onto the California Rare Plant Rank (CRPR) (as a decimal code) and designates the level of threats by a 1 to 3 ranking with 1 being the most threatened and 3 being the least threatened. A Threat Rank is present for all CRPR 18's, 28's, 48', and the majority of CRPR 3's CRPR 4 plants are seldom assigned a Threat Rank of 1, as they generally have legacine company by the company of the comp

- 31 = seriously threatened in California (over 80% of occurrences threatened / high degree and immediacy of threat)
   32 = moderately threatened in California (28-80% occurrences threatened / moderate degree and immediacy of threat)
   33 = not very threatened in California (29% of occurrences threatened) / low degree and immediacy of threat or no current threats known)

## Notes:

The BSA contains approximate elevations of 1,284 to 1,306 feet amsl.

The BSA encompasses urbanized areas.

Yes = the BSA is Conted within the BSA house plant species known distribution, elevation range, and/or the BSA contains suitable habitats and/or soils to support the plant species. The plant species has a potential to occur within the BSA. Further evaluation is needed.

No = the BSA is located within the BSA. Further evaluation is needed.

No = the BSA is located within the BSA is located within the BSA is located within the BSA. Further evaluation is needed.

Present = observed within the BSA during surveys.

A CNPS elevation range is provided for each taxon in feet. The stated range is for the California portion of a plant's range only (if the taxon also occurs outside the state). These CNPS elevation range data are accumulated from literature, herbarium specimens, and field survey information.

- Resources

  The Jepson Desert Manual (Baldwin et al., 2002);
  The Jepson Monuel: Vascular Plants of California, second edition (Baldwin et al., 2012);
  BMS Special Status Plants in address the Jurisdiction on the California State Office as of October 30, 2013 (BLM, 2013);
  BMS Special Status Plants in address the Jurisdiction on the California State Office as of October 30, 2013 (BLM, 2013);
  The Pinal Environmental Impact Statement (Final BIK/S) for the West Majore Plan (BLM, 2005);
  Final Environmental Impact Statement. Proposed Northern and Essent Colorado Desert Coordinated Managament Plan (NECO) (BLM and CDFC, 2002);
  (Californ website );
  The Status of Barr, Threatened, and Endangered Plants and Animals of California, 2000–2004 (CDFC, 2005);
  CADDBS;
  Special Vascular Plants, Bryophytes, and Lichers List (CDFW, 2016);
  Special Vascular Plants, Bryophytes, and Lichers List (CDFW, 2016);
  (CNFS website);
  (CNFS website);
  (Felloras cray website);
  (Felloras cray website);
  (Ratur-Serve Explorer website);
  Ratur Flants of Sun Diego County (Reiser, 2001);
  Ultra Systems in -house records.

Part	Scientific Name («Syntonym)	Common Name (~Synonym)	Status	General Mahitat Descriptions in California		Contains Suitable Foraging, Rossting, and/or Breeding Habitats	Putestial For Occurrence in the ISA
Manufacture   1968		Listed Endangered, Threatened,	and Candidate Wildlife: Wildli	fe with official status under the federal Endangered Species Act (ESA) and/or the California Endangered Species Act (CESA). A species	may have other	sensitive desip	gnations in addition to their federal or state listing.
Manufacture   1968	Bombus crotchii	Crotch's bumble bee	SCE	Listed Invertebrates  Habitatic grasslands and shrublands. Hotter and driver environment than other bumblebre species. Perfors milkoweds, dusty maidens, lagines, medics, placelius, usges, clarkius, puppies, and wild buckobstatic. This species occurs primarily in California, including the	Yes	No	Not expected to occur. The BSA is developed and does not contain suitable vegetation to support
Page	Rhaphiomidas terminatus		80			No.	
			FC: California overwintering	Habitats: wind-protected tree groves (eucalyptus [Eucalyptus sp.], Monterey pine [Free redicte], cypress), with nectar and water sources			
Part			population				tor listing.
Part	(+Euphydryas editha	quino checkerspot butterfly	FE	semi-desert scrub, open or sparsely regetated reunded hilltops, ridgelines, rocky outcrops of chaparral and coastal sages scrub Solic learny soils with moderate to high amounts of day Characteristics adult butterfles will only deposit egge on species they recognize as host plants	Yes	No	Not expected to occur. The ISA is developed and does not contain suitable vegetation to support this species.
Part				Listed Fish Habitats: small, shallow streams, less than 25 feet in width, with currents ranging from swift in the casyons to sloggish in the bottom lands;			
		Santa Ana sucker	PT, SSC		Yes	No	Not expected to occur. The ISA does not contain suitable aquatic habitats to support this species.
Teacher   Company   Comp	Oncorbynchus mykiss árádnas	steelhead – southern California DPS	FE, SCE	Listed Amphibians	Yes	No	Not expected to occur. The RSA does not contain suitable aquatic habitats to support this species.
Marie	Rona muscosa	southern mountain yellow-legged frog	FE, SE, WL		Yes	No	Not expected to occur. The BSA does not contain suitable aquatic habitats to support this species.
Part	Charina umbratica	southern rubber boa	ST	Listed Reptiles  Habitats: moist oals-conifer and missed-conifer coniferous fewars and woodland habitats, large grassy fields or other open areas	Yes	No	Not expected to occur. The BSA is developed and does not contain suitable vegetation to support
Management   Man				Listed Birds			·
March   Marc	Elanus Inscurus	white-tailed kite	fully protected Season of Concern: nesting		Yes	No	Not expected to occur. The BSA is developed and does not contain suitable vegetation or open areas for foraging.
Company   Comp	Buteo swainsoni	Swaimson's hawk		Habitate large, open areas with abundant pery in association with suitable nest trees, native grasslands or lightly grazed pastures and croplands, open deserts, sparse shrub lands Caracteristics, nest in jumper trees of jumper-sage flats not near riparian zones	Yes	No	Not expected to occur. The RSA is developed and does not contain suitable habitat to support this species.
Company	Laterallus jamaicensis coturniculus	California black rail	ST, fully protected, BOC	Habitate: high coastal marshes to freshwater marshes along the lower Colorado River, pickleweed, bulrushes, and matted salt grass (Datichlis pictors) and other marsh vegetation (Datichlis pictors) and fast shoroline	Yes	No	Not expected to occur. The BSA is developed and does not contain suitable aquatic habitat to support this species.
Marie   Mari	Coccyzus americanus occidentalis	western yellow-billed cuckoo	FT, SE		Yes	No	
The color	Empidonas trailir estimus	southwestern willow flycatcher	FE, SE Season of Concern: nesting		Yes	No	Not expected to occur. The ISA is developed and does not contain suitable habitat to support this species.
Marie	Vireo bellii pasillas	least Bell's vireo	FE, SE	Habitats: dry, intermittent streams, on the desert slopes mesquite (Prosopis sp.) and sandbar willow in caryon locations, willow-dominated riverine riparian habitats with well-developed overstories, understories, and low-densities of aquatic and barbacrous cover	Yes	No	Not expected to occur. The ESA is developed and does not contain suitable habitat to support this species.
Column	Polioptile californica californica	coastal Galifornia gnatcatcher	FT, SSC	Habitate: small, non-migratory, permanent resident of coastal sage scrub, small, non-migratory, permanent resident of coastal sage scrub	Yes	No	
Manufacture	Agelaius tricolor	tricolored blackbird		agricultural cropland	Yes	No	Not expected to occur. The BSA is developed and does not contain suitable aquatic habitat to support this species.
Manual				Habitatic desert mountains, and, rocky, sparsely veretated lands, steep walled canyons and ridges bisected by rocky or sandy washes, with			Not expected to occur. The ISA is developed and does not contain suitable bability to support this
March   Marc				available water Characteristics: graze along open slopes, washes and allavial fans where they can see approaching predators			species.
Part				Soil: sandy loam soils, allavial fans			species.
	Dyramys nipoena						species.
Company				Sensitive Invertebrates			
Company	Eugnosta busekana	Busck's gall moth	Special Animals List	Habitate: range is Southern California; larval host is CA brittlebrush (Encelor californics), species form galls in young plant where larvae develop and pupate	Yes	No	Not expected to occur. The RSA is developed and does not contain suitable habitat to support this species.
Manuscripton   Manu	Cicindela tranquebarica viridiosima	greenest tiger beetle	Special Animals List		Yes	No	Not expected to occur. The BSA is developed and does not contain suitable habitat to support this
March 1985	Bombus pensylvanicus	American bumble bee	Special Animals List	Habitatic open farmlands and fields where it nests on the surface of the ground, among long grass, but occasionally underground; males congregate outside nest entrances in search of mates	Yes	No	·
March   Marc	Ceratochrysis Iongimaks	desert cuckoo wasp	Special Animals List	Habitate: favor dry areas and sandy softs; each species is confined to a narrow type of microhabitat where adults may cest or find hosts to parasitize, for example on hare sell or on dead wood where other softing wasps have their next holes	Yes	No	Not expected to occur. The ISA is developed and does not contain suitable habitat to support this species.
Part	Neolarra alba	white cuckeo bee	Special Animals List	Habitate: Southern California west of the mountains Soils: sandy	Yes	No	Not expected to occur. The BSA is developed and does not contain suitable habitat to support this species.
The second of the control of the con	Gila arcuttii	arrevo chub	SSC	Habitate: slow-moving or backwater sections of warm to coal (10-24 C) streams with mud or sand substrates	Yes	No	Not expected to occur. The BSA does not contain suitable ansatic habitats to support this fish.
Marked part	Rhinichthys osculus ssp. 3	Santa Ana speckled dace	SSC	Characteristics: overhanning ringrian elants, mainly siders (Alsus un) and sedees, provide cover for fish  Sensitive Amphibians	Yes	No	Not expected to occur. The BSA does not contain suitable aquastic hubitats to support this fish.
Selection of the control of the cont	Spea hommondii	western spadefoot	SSC	Characteristics: upland habitats adjacent to potential breeding sites in burrows approximating 1 meter in depth	Yes	No	Not expected to occur. The ISSA is developed and does not contain suitable habitat to support this species.
Selection of the control of the cont	Batrachoseps gabrieli	San Gabriel slender salamander	ND	Habitatic contier and montane hardwood species, including sprace (Pices sp.), pine, white fir (Abies concolor ), inconse codar (Calocodrus decurrent), casyon live eak (Quercus chrysolopie), California black oak (Quercus fedSpagii), and California bay (Umbellalario californice) and shaded areas near a stream	Yes	No	Not expected to occur. The ISA is developed and does not contain suitable habitat to support this species.
Section of Company of the Company				Sensitive Reptiles			
Section of the control of the contro							species.  Not expected to occur. The BSA is developed and does not contain suitable habitat to support this
Figure 1. The control of the control	Phrynosoma blainvillii (+Phrynosoma coronatum)	Blainville's horned lizard (+coast horned lizard)					
Section of the control of the contro	(+Phrymozoma coronatum blainvillet)	(«San Diego horned lizard)	334.	limited overstory for basking and low	ies	NO.	species.
Action of an information of the company of the comp	(+Cnemidophorus Invaerothrus beldinoi) Aspidoscelis tiaris	orange-throated whiptail	WL		Yes	No	species.
Section of the Control of the Contro	stejnegeri (+Gremidsphorus tigris multiscatatus)	San Diegan whiptail (+coastal whiptail)	SSC		Yes	No	Not expected to occur. The ESA is developed and does not contain suitable habitat to support this species.
Additional continues   Section of the control of	Arizona elegans occidentalis	California glossy snaloe	SSC	Habitate all ecological zones, from the coast to the mountain foothilk, light shrubby to barren de sert, zagebrunh flats, gransland, chaparral- covered slepes, and woodlands Characteristics: relegia takes the form of nammal barrows, reck outcrops, and to a lesser extent	Yes	No	Not expected to occur. The RSA is developed and does not contain suitable habitat to support this species.
Therefore the control of the forest control	Crotolus ruber	red diamond rattlesnake	SSC	Habitats: arid scrub, coastal chaparral, oak and pine woodlands, rocky grassland, cultivated areas (it avoids the mountains above around 4,000 feet), to warm inland messas and valleys	Yes	No	
Processing in the content of the c	Diadophis punctatus modestus	San Bernardino ring-necked snake	Special Animals List	valleys, all the way to the cool ocean shore	Yes	No	Not expected to occur. The ISA is developed and does not contain suitable habitat to support this species.
Authority Copyrish Mark Science of Comme Section Secti		tun, stringed parters make	597		Yes	No	Not expected to occur. The RSA is developed and does not contain suitable habitat to support this
Advancementation (C. C. C. Comment Com				Sensitive Birds			·
Advancementation (C. C. C. Comment Com	Accipiter cooperii	Cooper's hawk		Habitate: mature forest, mostly confer, also near open woodland and forest edge; usually builds nest on horizontal limb near trunk 6-18m above ground Characteristics: tolerant of human activities near the nest and is seen more often nesting in urban/residential areas	Yes	No	Low patentian to occur: in a cox oces not provide operate woods the factor to support this species. This species is generally tolerand to urbanization and may utilize the BSA for passage (By- over) and occasional hunting and foraging. The BSA does not provide suitable nesting habitat for this species.
Réside marketicus marks  Will, Stemant Courses  Particular Marketicus marks  Particular Marketicus marks  Particular Marketicus marks  Particular Marketicus Marketic	Athene canicularia	burrowing owl	SSC, BCC Season of Concern: burrowing sites and some wintering sites	Habitatic open, dey, flat ground or low rolling hifs with sparse vegetation and available burrows Characteristics: dig their own burrows in the soft basics of irrigation canals and ditches	Yes	No	Not expected to occur. The RSA is developed and does not contain suitable habitat to support this
Particular contracts   Particular contract contracts   Particular	Selasphorus zasin	Allen's hummingbird	BCC		Yes	No	
Particular contracts   Particular contract contracts   Particular	Falco columbarius	merlin	WL, Season of Concern: nesting	Habitats: Alaska and Canada, Merlins winter in California from September to May , annual grasslands to open penderosa pine and montane hardwood-conifer hubitats, and coastlines, savannaba, woodlands, lakes, and weehands Characteristics: Genee tree stands eaply be used for over-ead and refrequently close to budset of water	Yes	No	Not expected to occur. The BSA is developed and does not contain suitable habitat to support this species.
Earlies Indications the Design And shelds    Design And Services are believed by the Control of	Fako mexicanus	prairie falcon	WL, BCC, Season of Concern: nesting	Habitats: annual grasslands to alpine meadows on open, dry, level or hilly terrain, perennial grasslands, savannabs, rangeland, some	Yes	No	Not expected to occur. The ISA is developed and does not contain suitable habitat to support this species.
Exemplify performance or Confidence in Section 1997.  Section 1997	Lantus Indonésianus	loggerhead shrike	SSC, BOC, Season of Concern:	Habitatic agricultural fields, pastures with fence rows, old orchards, savantas, prairies moved roadsides, cemeteries, golf courses, riparian	Yes	No	Not expected to occur. The ISA is developed and does not contain suitable habitat to support this
Section of the product of the prod			nesting	Characteristics: nest in isoured trees or large survius			species.
Sections of the section of the secti				Habitats: deciduous trees of the riparian woodland from coastal desert woodlands to the Sierra Nevada – willows (Salix sp.), cottonwoods			species.
Section of the control of the contro			annung	Characteristics: nests are deep cups, placed in an upright tork in a deciduous supling or shrub, typically Z to 16 leet high			species.
surface (Continue) and the Continue of the Con		yellow-breasted chat			Yes	No	species.
Contractive production in the large product of the large production in the contract in the contract production in the large	consicers			Characteristics: nests are placed in small depressions on the ground			species.
Chantiliper foliar authorisers fina Diago product mouse 55C Milatine speed, years of them the Upper and Leaves for Section 19 and a person of the Company of				Characteristics: found in big sugebrush at higher elevations in southern mountains			species.
Contactions (filter publishe publish fas Deep product mouses  SEC Contactions (publish publishe product mouses  SEC Contactions (publish publishe Sec Section Contaction contaction contaction contaction contaction described mouses  SEC Contaction contaction contaction contaction contaction described mouses  SEC Contaction publish mouses  SEC Contaction contaction contaction contaction contaction contaction described mouses  SEC Contaction contaction contaction contaction contaction contaction described mouses  SEC Contaction contactio	Spinus laterencei	Lawrence's goldlinch	BCC	Characteristics: nests are in evergreen oaks, coniters, or deciduous trees	Yes	No	species.
Contactions (filter publishe publish fas Deep product mouses  SEC Contactions (publish publishe product mouses  SEC Contactions (publish publishe Sec Section Contaction contaction contaction contaction contaction described mouses  SEC Contaction contaction contaction contaction contaction described mouses  SEC Contaction publish mouses  SEC Contaction contaction contaction contaction contaction contaction described mouses  SEC Contaction contaction contaction contaction contaction contaction described mouses  SEC Contaction contactio	Chartodipus foliax fallax	northwestern San Diego pocket mouse	SSC	Habitats: open, sandy areas of beth the Upper and Lower Sonoran life-zones of southwestern California and northern Baja California Characteristics: grassland and open sage scrub regetation with sandy-loam to loam soils	Yes	No	Not expected to occur. The RSA is developed and does not contain suitable habitat to support this species.
Sample printers (approximate)	Chaetodipus fallas poliklus	pallid San Diego pocket mouse	SSC		Yes	No	Not expected to occur. The BSA is developed and does not contain suitable habitat to support this species.
Experimental substance granulary processions and substance and processions and substance and processions and p	Perognathus longimembris brevinasus	Los Angeles pocket mouse	SSC	Habitatic open ground of fine, sandy soils and may utilize these soil types for burrowing, lower elevation grassland and coastal sage scrub Characteristics: profers sparsely vegetated habitats	Yes	No	Not expected to occur. The ESA is developed and does not contain suitable habitat to support this species.
Experimental substance granulary processions and substance and processions and substance and processions and p	Neotoma lepida intermedia	San Diego desert woodrat	SSC		Yes	No	Not expected to occur. The BSA is developed and does not contain suitable habitat to support this species.
Linear configuration described   Secretary Secretary   Secretary	Onychomys torridus ramona			Habitatic: low arid scrub and semi-scrub vegetation desert areas, especially scrub habitats with friable soils for digging Characteristics: often use burrows due by other rodents			Not expected to occur. The RSA is developed and does not contain suitable habitat to support this species.
Self from high phology ones, and frame.  Self from high phology ones.  Self from high phology	Lepus culfornicus bennettii	San Diego black-tailed jackrabbit	Special Animals List	shortgrass Characteristics: not found in high mountain forests	Yes	No	species.
Partitioners primerous public for a trief from table that the graphs primerous public form the trief from the trief from the contract primer documents child desert strand, desert reports, desert words, shall desert strand, shall desert stra	Eumops perotis californicus	western mastiff but	SSC, WBWG:H	Hisbitatic low-fying dissert areas of southern California, desert riparian, desert woah, desert scrub, desert succedent shrub, alialai desert scrub, admossit, consider and decidentous woodlands, coastal scrub, annual and perennial grassslands, chaparral, urban. Rosets in crevices in claff Sicon, high buildings, trees, and tunnels.  Characteristics has other out of conditionals.	Yes	Yes	Low potential to occur. This species can often be found in urban areas , roosting in high buildings, trees, and tunnels. Although western mastiff but has not been recorded within the RSA, this species may use the RSA for foreign.
Characteristics preferred controls in Gills are nowing allows  Latiners anothines  wenters yellow hat  SSC, WWWGHI  SCA, WWWGHI  SCA, WWGHI  SCA, WWGH	Nections of the control of the contr	pocketed from the size of two	600	Habitats: pinyon-juniper woodlands, desert scrub, desert succulent shrub, desert ripurian, desert wash, alkali desert scrub, Joshua tree,	Yes	No	
Lagrai and Notes  Western yellow but MX, WOWLES  Connectratives occurs your equal in Collection in the Connection of the Collection in the				Characteristics: prefer rock crevices in cliffs as receiting sites  Habitats: valley footbill riparies, desert riparies, desert wash, and palm easis habitats. This species almost exclusively rocets in palms.			species.
	Lasterus santhinus	western yellow but	SSC, WBWG:H	Characteristics: occurs year-round in California	Yes	Yes	miles of the RSA; therefore, the BSA may potentially be used by this species for rousing and/or forming

Collision Sparsment of proposed regulations to additive quotien to the life (fig. 4) and Game Go & § 2004.

Collision Sparsment of proposed regulations with the quotien to the state of a state of § 2004.

See Section of special concern a special operation core in a special proposed concern a special special concerns a special special concerns a period operation of an armoligity collision in the correctly autiliary on our raws of the following (an accounting multiply exchange) controls in a straight of must be bounded on a reason of the following (an accounting multiply exchange) controls in a straight of must be asset on a the correctly autiliary on our raws of the following (an accounting multiply exchange) controls in a straight of must be asset on a straight of the str

- 1 Angle and Angle principle and support to the company of the co

# APPENDIX D1 CULTURAL RESOURCES ASSESSMENT



# PHASE I CULTURAL RESOURCES INVENTORY FOR THE FONTANA CIVIC CENTER RENOVATION PROJECT CITY OF FONTANA SAN BERNARDINO COUNTY, CALIFORNIA

#### Prepared for:

Christopher Smethurst, Senior Engineer **Planning Department, City of Fontana** 8353 Sierra Avenue Fontana, California 92335

## Prepared by:



Stephen O'Neil, M.A.,RPA Megan Black Doukakis, M.A. Rodrigo Jacobo, M.A.

#### **UltraSystems Environmental Inc.**

16431 Scientific Way Irvine, CA 92618 (949) 788-4900

#### December 2023

Key Words: City of Fontana; San Bernardino County; *Fontana, Calif.* 7.5' USGS Quadrangle; Tongva/Gabrielino tribe; Negative Results

# PHASE I CULTURAL RESOURCES INVENTORY

**FOR THE** 

# FONTANA CIVIC CENTER RENOVATION PROJECT CITY OF FONTANA SAN BERNARDINO COUNTY, CALIFORNIA

Christopher Smethurst, Senior Engineer **Planning Department, City of Fontana** 8353 Sierra Avenue Fontana, California 92335

**December 14, 2023** 

Reviewed by:

Stephen O'Neil, M.A., RPA

UltraSystems Environmental Inc.

tegh o'del

December 14, 2023

Date:

# **TABLE OF CONTENTS**

1.0	INTR	RODUCTION	1-1
	1.1	Overview	1-1
	Area	of Potential Effect	1-1
	1.2	Methods	1-2
	Dispo	osition of Data	1-2
2.0	SETT	TINGS	2-1
	2.1	Natural Setting	
	2.2	Cultural Setting	2-1
		2.2.1 Prehistoric Context	2-1
		2.2.2 Ethnohistoric Context	2-2
		2.2.3 Historic Context	2-4
3.0	RESE	EARCH METHODS	3-1
	3.1	CHRIS Records Search	
	3.2	Field Survey	3-1
	3.3	Native American Outreach	3-1
	3.4	National Register of Historic Places	3-1
4.0	FIND	DINGS	4-1
	4.1	CHRIS Records Search	
		4.1.1 Recorded Archaeological Sites	4-1
		4.1.2 Previous Cultural Resource Investigations	
	4.2	Native American Outreach	4-6
	4.3	Pedestrian Survey Results	4-8
	4.4	National Register of Historic Places	4-18
5.0	MAN	NAGEMENT CONSIDERATIONS	5-1
	5.1	Site Evaluation Criteria	5-1
	5.2	Potential Effects	5-1
6.0	CON	CLUSIONS AND RECOMMENDATIONS	6-1
7.0	REFE	ERENCES	7-1
		TABLES	
Table	4.1-1	- Known Cultural Resources Within a 0.5 Mile Radius of the Project	APE4-2
Table	4.1-2	- Known Cultural Resource Studies Within a 0.5 Mile Buffer of the Pr	oject APE4-5
Table	4.4-1	- National Register of Historic Places Properties	4-18
		FIGURES	
Figur	e 4.3-1	<b>1 –</b> Raised Landscape Bed along Sierra Avenue; View to the North	4-10

<b>Figure 4.3-2 –</b> Landscaping Bed on South Side of City Council Chambers with Lawn to the South; View to the East
Figure 4.3-3 – Lawn to South of the City Council Chambers; View to the Northeast 4-12
Figure 4.3-4 – Landscape Beds along Upland Avenue; View to the East
<b>Figure 4.3-5</b> – Landscape Beds along Upland Avenue Sidewalk and Parking East of Annex #2; View to the West
Figure 4.3-6 – Lawn in Front of Annex #2 (Fire Authority); View to the East 4-15
Figure 4.3-7 – Landscape Bed Example in Parking Area; View to the East 4-16
Figure 4.3-8 - Native Soil in Parking Area Landscape Bed
Figure - 1 - Project Regional Location Map1
Figure - 2 - Project Study Area
<b>Figure - 3</b> - Topographic Map With APE Shown and Half-Mile Buffer Zone

# **ATTACHMENTS**

Attachment A	Project Maps
Attachment B	Personnel Background
Attachment C	Native American Heritage Commission Records Search
Attachment D	CHRIS Records Search

#### 1.0 INTRODUCTION

#### 1.1 Overview

This Phase I Cultural Resource Inventory report for the Fontana Civic Center Renovation Project (Project) was prepared by UltraSystems Environmental (UEI) at the request of the City of Fontana Planning Department. The project consists of the proposed demolition the current City of Fontana City Hall and Annex at the Civic Center and construction of a new City Hall and Annex. UEI conducted this cultural resources study to evaluate the potential presence of prehistoric and historic resources within the project boundary.

The proposed Civic Center Renovation Project would be located at City Hall: 8353 Sierra Ave. (APNs 0192-031-23 and 0192-031-24) and East Annex/Fire Admin: 17001 Upland Ave. (APN 0192-031-26) in the City of Fontana. The existing Civic Center is comprised of four buildings (City Hall, Administration, Annex, and Police). The proposed Civic Center Renovation Project only involves the City Hall and Annex buildings. No changes to the Administration and Police buildings are proposed. In order to facilitate the Civic Center Renovation as proposed, the existing City Hall building, which comprises 31,500 square feet, and the Annex building, which comprises about 13,500 square feet, will be demolished.

The proposed Project only involves the City Hall and Annex buildings. No changes to the Administration and Police buildings are proposed. The new proposed City Hall building will be two stories with offices and parking for 65 vehicles located on the first floor. It will include approximately 25,000 to 30,000 square feet of office space. The new proposed Annex building will be two stories with parking for 56 vehicles located on the first floor. The second floor will comprise about 30,000 square feet of office area. The existing surface parking area will be reconfigured to accommodate the footprints of the new two buildings. The proposed project will also include minor landscaping improvements and may modify some current driveway approaches to work with the proposed parking garage. Solar panel canopies are to remain in place.

The Project is located in the central portion of the city of Fontana, and is specifically located at 8353 Sierra Avenue, on the east side of Sierra Avenue between Seville Avenue on the south and Upland Avenue on the north (see **Attachment A, Figure 1** and **Figure 2**). This may be seen on the *Fontana, Calif.*, USGS topographical quadrangles, Range 06 West, Township 01 South, in the SW ¼ of the NW ¼ of Section 8 (see **Attachment A, Figure 3**). The subject property is bordered to the south by a library, amphitheater, park and fitness center, east by single family residences, north by single family residences and commercial businesses, and to the west (across Sierra Avenue) by a church, nursery school and office buildings.

#### **Area of Potential Effect**

The Area of Potential Effect (APE) for the project encompasses the maximum extent of ground disturbance required by the project design within the project boundary (see **Attachment A**, **Figure 2** and **Figure 3**). The surface area of the APE is approximately 10.3 acres. All this area is subject to direct ground disturbances during construction.

#### 1.2 Methods

A cultural resources records search was completed at the South Central Coastal Information Center (SCCIC) at California State University, Fullerton, which is the local California Historic Resources Information System (CHRIS) facility. The records search was conducted to identify previously recorded cultural resources (prehistoric and historic archaeological sites/isolates, historic buildings, structures, objects, or districts) within the project area and to also determine previous cultural resource surveys. The project site and a 0.5-mile buffer zone are included in the search radius for archival studies. These records included a review of previously recorded prehistoric and historic archaeological resources and a review of listed cultural resource survey reports within that same geographical area. The CHRIS cultural resources record search was conducted by Megan B. Doukakis, M.A., Assistant Project Archaeologist.

Stephen O'Neil, M.A., RPA, who qualifies as a Principal Prehistoric Archaeologist and Historic Archaeologist per United States Secretary of the Interior Standards (see **Attachment B**), contacted the Native American Heritage Commission (NAHC), requesting a Sacred Lands File (SLF) search and contact information of local Native American tribes. Ms. Doukakis, contributed to this report, including conducting the CHRIS records search and a search of the Built Environmental Resource Directory to determine the presence of properties evaluated under the National Register of Historic Places. Mr. Rodrigo Jacobo, M.A., Historian, also assisted with preparing portions of this report.

#### **Disposition of Data**

This report will be filed with the SCCIC, California State University, Fullerton; the City of Fontana Planning Department; and UltraSystems Environmental, Inc., Irvine, California. All field notes and other documentation related to the study will remain on file at the Irvine office of UltraSystems.

#### 2.0 SETTINGS

#### 2.1 Natural Setting

The City of Fontana is in the western portion of the San Bernardino Valley. This is a broad inland valley defined by the San Gabriel and San Bernardino Mountain Ranges to the north and is ringed by the Jurupa Hills, a series of low rocky hills to the south. The region's environment is characterized by a temperate Mediterranean climate, with the average maximum temperature in July reaching 95 degrees Fahrenheit (°F) and the average minimum temperature in January at around 46°F. Rainfall is typically less than 15 inches annually, most of which occurs between November and March.

The City of Fontana is bordered by unincorporated land of San Bernardino County to the north and of Riverside County to the south. The City of Ontario lies on its west edge and the City of Rialto on its northeast and east edge along with segments of unincorporated San Bernardino County. Fontana encompasses 43.07 square miles. The population of Fontana at the 2020 census was 208,393 (US Census 2023); the city's rapid growth is indicated by the population in 2000 being 128,929 while jumping to an estimated 212,475 in July 2022. The project site lies at an elevation of approximately 1,290 feet above mean sea level (AMSL) with a gentle slope to the south.

The soils within the project site boundary are described as young alluvial fan deposits (Qyfl) of Lytle Creek dating to the Holocene and late Pleistocene (Morton 2003). The late Pleistocene dates to 126,000 to 11,650 years before present (ybp), while the Holocene dates from the termination of the Pleistocene to the present time. These deposits are described as unconsolidated grey, cobbly and bouldery alluvium of Lytle Creek fans, and specifically noted to be relatively fine-grained (pebbly and cobbly) in the fan's southern extent, which includes the project area.

#### 2.2 Cultural Setting

#### 2.2.1 **Prehistoric Context**

The earliest evidence of human occupation in the Inland Empire region (consisting of the southwestern corner of San Bernardino and western Riverside counties) was discovered below the surface of an alluvial fan in the northern portion of the Lakeview Mountains, overlooking the San Jacinto Valley, dating to around 9,500 radiocarbon years (rcy) before present (B.P.) (before present = A.D. 1950) (Horne and McDougall, 2008). Another prehistoric archaeological site found near the shoreline of Lake Elsinore, close to the confluence of Temescal Wash and the San Jacinto River, dates between 8,000 and 9,000 B.P. (Grenda, 1997). Additional sites with isolated Archaic dart points, bifaces, and other associated flaked stone artifacts are from the same age range and have been found in the Cajon Pass area, typically atop knolls with good viewsheds (Basgall and True, 1985; Goodman, 2002; Goodman and McDonald, 2001; Milburn et al., 2008).

The regional prehistory of Southern California has been characterized by various cultural chronologies, including those developed by Chartkoff and Chartkoff (1984), Warren (1984), and others. Specifically, the prehistory of the Inland Empire region has been addressed by O'Connell et al., (1974), Keller et al., (1989), Grenda (1993), and Horne and McDougall (2008). Although the beginning and ending dates of different cultural periods vary, the regional framework can be generally broken into four primary periods:

- Paleoindian and Lake Mojave (Terminal Pleistocene and Early Holocene) (ca. 11,000 to 6,000 calibrated years [cal] B.C.). This time period is characterized by highly mobile foraging strategies and a broad spectrum of subsistence pursuits. These earliest expressions of aboriginal occupation in America were marked using large projectile points (Fluted and Concave Base Points) that are an element of the Western Clovis expression. Following the earliest portions of this time span there was a change in climate coincident with the retreat of glaciers. Large bodies of water existed, and lakeside aboriginal adaptations were common. Large stemmed points (Western Stemmed Lake Mojave and Silver Lake) accompanied by a wide variety of formalized stone tools were employed with the aid of atlatls (dart throwers) and are representative of an adaptation that was in part focused on lacustrine environments.
- Millingstone Horizon (ca. 6000 cal B.C. to cal A.D. 1000), during which time mobile hunter-gatherers became more sedentary and plant foods and small game animals came into more use. This prehistoric cultural expression is often characterized by a large number of millingstones (especially well-made, deep basin metates) and formalized, portable handstones (manos). Additionally, the cultural assemblage is dominated by an abundance of scraping tools (including scraper planes and pounding/pulping implements), and only a slight representation of dart-tipped projectile points (Pinto, Elko and Gypsum types).
- Late Prehistoric Period (ca. cal A.D. 1000 to 1500), during which a more complex social organization, more diversified subsistence base and an extensive use of the bow and arrow is evidenced. Small, light arrow points, expedient millingstones and, later, pottery mark this period along with the full development of regional Native cultures and tribal territories.
- Protohistoric Period (ca. cal A.D. 1500 to 1700s) ushered in long-distance contacts with Europeans, and thereby led to the Historic Period (ca. cal A.D. 1700 to contemporary times). Small arrow points are recognized as a hallmark of this time period.

Geospatial analyses of known prehistoric sites in inland Southern California suggest that longer-term residential settlements of the Native population were more likely to occur in sheltered areas. Such locations were near the base of hills and/or on elevated terraces, hills, and finger ridges. Further, these favored locations were near permanent or reliable sources of water. These were areas that were largely level encampments situated on the unprotected valley floor. The residential sites were used for resource procurement and travel. The use of such geographical settings is supported by the ethnographic literature. These reports identify the foothills as preferred areas for settlement (Bean and Smith, 1978a; 1978b). The project area is situated at the base of the Jurupa Hills, an ideal location for prehistoric seasonal habitation site.

#### 2.2.2 Ethnohistoric Context

The project lies within the territory of the Gabrielino (Tongva) ethnolinguistic group (Bean and Smith, 1978a:538), who speak a language classified as a member of the Northern Uto-Aztecan language family. This language is further defined as an element of the Takic Branch of that linguistic group (Golla, 2011).

The Tongva, with the Chumash, were considered the most populous, wealthiest, and therefore most powerful ethnic nationalities in aboriginal Southern California (Bean and Smith, 1978a:538). Unfortunately, most Tongva cultural practices had declined before systematic ethnographic studies

were instituted. Today, the leading sources on Tongva culture are Bean and Smith (1978a), Johnson (1962), and McCawley (1996).

According to recent research, Takic groups were not the first inhabitants of the region. Archeologists suggest that a Takic in-migration may have occurred as early as 2,000 years ago, replacing or intermarrying with a more ancient indigenous people represented by speakers of a Hokan language (Howard and Raab, 1993; Porcasi, 1998). By the time of European contact, the Tongva territory included the southern Channel Islands and the Los Angeles Basin. Their territory reached east into the present-day San Bernardino-Riverside area, north to Malibu along the Pacific coast, and south to the San Joaquin Hills in central Orange County.

Different groups of Tongva adopted several subsistence strategies, based on gathering, hunting, and fishing. Because of the similarities to other Southern California tribes in economic activities, inland Tongva groups' industrial arts, exemplified by basket weaving, exhibited an affinity with those of their neighbors (Kroeber, 1925). Coastal Tongva material culture, on the other hand, reflected an elaborately developed artisanship most recognized through the medium of steatite, which was rivaled by few other groups in Southern California.

The intricacies of Tongva social organization are not well known. There appeared to have been at least three hierarchically ordered social classes, topped with an elite stratum consisting of the chiefs, their immediate families, and other ceremonial specialists (Bean and Smith, 1978a). Clans owned land, and property boundaries were marked by the clan's personalized symbol. Villages were politically autonomous, composed of non-localized lineages, each with its own leader. The dominant lineage's leader was usually the village chief, whose office was generally hereditary through the male line. Occasionally several villages were allied under the leadership of a single chief. The villages frequently engaged in warfare against one another, resulting in what some consider to be a state of constant enmity between coastal and inland groups.

The Fontana region is within the eastern Tongva culture area. The central Tongva land was the Los Angeles Basin; however, it extended east to include portions of the San Bernardino Valley. In the San Bernardino Valley, the Tongva's neighbors were the Serrano on the north and the Cahuilla farther east. Away from the Santa Ana River this area was not well watered. Therefore, this portion of the territory was not as densely populated as the coastal territory.

The village of *Jurupa*, also spelled *Huruuvnga*, was somewhat west of Riverside (McCawley, 1996:49). Its proximity to Fontana is attested by Native consultants who described a "long range of hills at *Jurupa* – west of Riverside," termed *Shokaava* by José Zalvidea, the Tongva consultant to researcher J.P. Harrington (McCawley, 1996:50). These *Shokaava* hills to the west of Riverside likely correspond to the Jurupa Hills lying 2.25 miles south of the project site. In the late Mission Period or just thereafter, much of the region was populated by the Serrano (Bean and Smith, 1978b), who migrated into the area following the removal of the Tongva to Mission San Gabriel.

The first Franciscan establishment in Tongva territory and the broader region was Mission San Gabriel, founded in A.D. 1772. Priests from the mission proselytized the Tongva throughout the Los Angeles Basin. As early as 1542, however, the Tongva were in peripheral contact with the Spanish even during the historic expedition of Juan Rodríguez Cabrillo. However, it was not until 1769 that the Spaniards took steps to colonize the territory of aboriginal Californians. Within a few decades, most of the Tongva were incorporated into Mission San Gabriel and other missions in Southern California (Engelhardt, 1931). Due to introduced diseases, dietary deficiencies, and forced *reducción* (removal of non-agrarian Native populations to the mission compound), the Tongva population

dwindled rapidly from these impacts. By 1900, the Tongva community had almost ceased to exist as a culturally identifiable group. In the late  $20^{th}$  century, however, a renaissance of Native American activism and cultural revitalization of Tongva descendants took place. Among the results of this movement has been a return to a traditional name for the tribe, the Tongva, which is employed by several of the bands and organizations representing tribal members. Many of the Tongva bands focus on maintaining and teaching traditional knowledge, with special focus on language, place names and natural resources.

#### 2.2.3 Historic Context

#### 2.2.3.1 Spanish/Mexican Era

In 1772, three years after the beginning of Spanish colonization of Alta California, Lt. Pedro Fages, governor of the new province, and a small force of soldiers under his command became the first Europeans to set foot in the San Bernardino Valley (Beck and Haase, 1974:15). The colonizers were followed in the next few years by two other famed Spanish explorers, Lt. Colonel Juan Bautista de Anza and Fr. Francisco Garcés, who traveled through the valley in the mid-1770s. Despite these early visits, for the next 40 years this inland valley received little impact from Spanish colonization activities, which were concentrated along the coast.

For the bulk of the Spanish-Mexican Period, the San Bernardino Valley was considered a part of the land holdings of Mission San Gabriel. The name "San Bernardino" was bestowed on the region by circa 1819, when the mission *asistencia* and an associated rancho were officially established under this name in the eastern area of the valley (Lerch and Haenszel, 1981). After gaining independence from Spain, in 1834 the Mexican government began the process of secularizing the missions in Alta California, which in practice meant the confiscation of the Franciscan missions' vast land holdings that were to have been returned to the Native population, to be distributed among prominent citizens of the province. During the 1830s and the 1840s, several large land grants were created near present-day Fontana, but the project itself does not fall within the boundaries of any private ranchos and remained public land when California became a part of the United States in 1848.

#### 2.2.3.2 The American Period to Founding of Fontana

Used primarily as cattle ranches, the ranchos around Fontana saw little development until the mid-19th century. A colony of Mormon settlers from Salt Lake City founded the town of San Bernardino in 1851. The Southern Pacific Railroad was completed in the mid-1870s, and the Atchison, Topeka and Santa Fe Railway introduced a competing rail line in the 1880s during a phenomenal land boom that swept through much of Southern California (Dumke, 1944). The boom ushered in a number of new settlements in the San Bernardino Valley. In 1887, the Semi-Tropic Land and Water Company purchased a large tract of land near the mouth of Lytle Creek. With that acquisition and accompanied by the necessary water rights to the creek, Semi-Tropic laid out the townsites of Rialto, Bloomington, and Rosena (Schuiling, 1984:90).

While Rialto and Bloomington were soon settled and began to grow, little development took place at Rosena before the collapse of the 1880s land boom and the ensuing financial collapse of the Semi-Tropic Land and Water Company (Schuiling, 1984:90, 102). In 1905, Azariel Blanchard "A.B." Miller (1878-1941), widely considered the founder of present-day Fontana, arrived in Rosena. Miller hailed from the Imperial Valley and, along with his associates, soon established Fontana Farms on a tract of land that eventually reached 20,000 acres (Anicic, 2005:32-40). Within the first ten years of the 20th century, an irrigation system was constructed and much of the land was planted in grain

and citrus (Schuiling, 1984:102). Miller's Fontana Farms became synonymous with the location, which led to Rosena being renamed as Fontana in 1913.

Up to Miller's death in 1941, Fontana remained primarily an agrarian settlement. It was recognized as a town where domesticated animal husbandry of poultry, hog, and rabbit played a particularly important role in the local economy (Schuiling, 1984:102). During World War II, however, the establishment of the Kaiser Steel Mill initiated an alteration of this agrarian setting. With further industrial enterprises moving into the area, Fontana became known as a center of heavy industry, a characterization that lasted until recent years (Schuiling, 1984:106).

The Kaiser Steel Mill ceased operations in 1983. In response to demand for affordable housing, Fontana, like many other cities in the San Bernardino Valley became a "bedroom community" for the more developed cities of Los Angeles and western San Bernardino and Riverside counties.

Fontana's progression from its agricultural roots to an industrial center and a suburban residential community represents a prominent and characteristic trend in the history of the region. Historical maps and aerial photographs reflect similar trends in the growth of the project area as well as nearby neighborhoods. The land along Santa Ana Avenue that was primarily agricultural fields was recast with notable industrial development between 1967 and 1994.

During the post-WWII era, agriculture gave way to suburban development as residential neighborhoods and light industry gradually spread over former farmlands as seen in aerial photos dating to 1948 and 1985 (NETR Online, 2023). Situated at the cross-roads of Interstate 10 and State Route 210 bringing interstate traffic east/west, and Interstate 15 passing diagonally through its northwest edge, in recent years the city of Fontana, with the active outreach by the city government, has become a regional hub of the trucking and warehouse industry.

#### 2.2.3.3 Project Site Land Use History

#### **USGS** Topo Maps:

The available U.S. Geological Survey topographic maps for the project area (Fontana) start with 1896 (USGS, 1896). However, no features appear on the topo maps in the project boundary or the wider project area except a possible diagonal dirt road going across the larger area until the 1943 map (USGS, 1896, 1898, 1901, 1905, 1909, 1913, 1926, 1929, 1938, 1943). The 1943 topo map shows the entire downtown Fontana area having been laid out with all streets and the railroad line present as currently exist, including Sierra Avenue to the west, Upland Avenue to the south, and Arrow Highway to the south of the project site. There are already at least two civic buildings within the current civic center parcel; there is an orchard to the north and small agricultural field to the east; the surrounding main streets are occupied by various structures. The 1955 topo map no longer shows individual buildings – rather downtown Fontana is depicted as uniformly urban. This is how the project area is shown in the 1959, 1963 and 1965 USGS maps. In the 1969 through 1985 topo maps (USGS, 1959, 1963, 1965, 1069, 1975, 1980) this is also the case except that a single City Hall building is indicated within the civic center parcel. The 2012 through 2018 USGS maps only show the presence of roads with no features indicated. This is also the case for the most recent available USGS topo map, 2021, except for the presence of a generic symbol for a civic building within the civic center parcel (USGS, 1985, 2012, 2015, 2018 and 2021).

#### Aerial Photographs:

Historic aerial photographs are available for this area of Fontana, the earliest dating to 1938 (NETROnline 2023). In 1938, the downtown Fontana area was laid out with all the current streets and the rail lines present as they are today. The civic center parcel was present with buildings along Sierra Avenue to the northwest, west, south and southeast. The parcel to the immediate north was still an orchard, while a small parcel bordering on the east was open land likely put to agricultural use. Within the civic center parcel there was a cluster of approximately five small buildings in the northwest corner, one building in the central area, and a civic building with a drive occupying the southern quarter of the square.

The aerial photo taken in 1948 (NETROnline 2023) shows the same surrounding features, but the west half of the civic center itself now contains a long building in the western quarter of the parcel By 1959 (NETROnline 2023) it can be seen that there are more commercial and residential structures surrounding the civic center; the center parcel itself now contains buildings in the central, south and northeast portion along with the earlier long building, while the northwest corner remained open space.

The 1966 aerial photo (NETROnline 2023) shows that the west half of the parcel contains a large civic building occupying the west portion and parking in the east portion, while the northwest corner remains open; the eastern half of the parcel is a mix of open space and parking. The next aerial photo dating to 1985 (NETROnline 2023), shows considerable Renovation of the civic central buildings – the large building in the west has been extended to the northwest, and there are an additional two buildings in the north. Ten years later the 1994 aerial photo (NETROnline 2023) shows that the eastern half of the parcel in now occupied with the two buildings – these are the fire authority annex to the north and the police station annex to the south. This same configuration is seen on the 2002 aerial photo (NETROnline 2023).

Starting with the 2005 aerial (through 2009, 2010, 2012, 2014, 2016, 2018 and 2020 [NETROnline 2023]) the configuration of buildings and parking space in the civic center is the same as was observed during the 2023 field survey.

#### 3.0 RESEARCH METHODS

The cultural resources inventory and related archival research included a background cultural resources records check (archival research) at the SCCIC, California State University, Fullerton. A SLF search was requested from the NAHC. Also, a pedestrian field survey was conducted of the project site.

#### 3.1 CHRIS Records Search

A cultural resource records search was conducted at the SCCIC on October 3, 2023, by Megan Doukakis. That research was completed to identify cultural resources on or near the project site. The local CHRIS facility for San Bernardino County maintained at the SCCIC was reviewed to identify resources that have been previously evaluated for historic significance, as well as to identify any previously completed cultural resources survey reports.

Also searched and reviewed were the official records and maps for cultural resources and surveys in Fontana, National Register of Historic Places (NRHP); Listed Properties and Determined Eligible Properties (2012), and the California Register of Historical Resources (CRHR) (2012).

For the current study, the scope of the records search included a 0.5-mile buffer from the project's boundary (see **Attachment A, Figure 3**). The research effort was completed to assess the sensitivity of the project site for both surface and subsurface cultural resources and to assist in determining the potential to encounter such resources, especially prehistoric—i.e., Native American—cultural remains, during earth-moving activities associated with construction of the proposed project.

#### 3.2 Field Survey

On November 10, 2023, archaeologist Stephen O'Neil and historian Rodrigo Jacobo visited the project site to conduct a pedestrian survey. During the survey, the project site was carefully inspected for any indication of human activities dating to the prehistoric or historic periods (i.e., 50 years or older).

#### 3.3 Native American Outreach

On September 28, 2023, Mr. O'Neil contacted the NAHC via email notifying them of the project activities, requesting a search of their SLF and requesting a list of local tribal organizations and individuals to contact for project outreach. The NAHC replied on November 21, 2023, with a letter dated November 20, 2023 reporting on the SLF search findings and a list of 41 individual contacts representing 21 tribal organizations to contact. The SLF search results were negative. Letters to the local tribal organizations and their representatives were sent on November 22, 2023 (Attachment C).

#### 3.4 National Register of Historic Places

A search of the Built Environmental Resource Directory listing NRHP properties was reviewed to determine if there are any buildings on the project site or in the immediate area had been evaluated for the Register and listed. This was conducted by Megan Doukakis on November 9, 2023.

#### 4.0 FINDINGS

#### 4.1 CHRIS Records Search

#### 4.1.1 Recorded Archaeological Sites

Based on the CHRIS cultural resources records search, it was determined that no cultural resources have been previously recorded within the project site boundary. Within the 0.5-mile buffer zone, there are 13 recorded historic-era cultural resources. **Table 4.1-1** summarizes these resources.

There are two historic-era resources located adjacent to the Civic Center project site. These are the Fontana Woman's Club House at 16880 Seville Avenue, and the Fontana Mercantile Company located at the corner of Sierra Avenue and Spring Street, both across Sierra Avenue to the west of the Civic Center, and both identified as a Point of Historic Interest. The Woman's Club (P-36-15375) building was built in 1924. It was designed by Hugh Kirk, a local Fontana architect, in the Spanish Mission style. It was still in use as the Woman's Club when the form was prepared in 1982 (Anicic 1982a). The Fontana Mercantile Company (P-36-31935) is described as the "oldest business structure in the townsite of Fontana." Constructed in 1921 by the owner, H.C. Spring, it was used as a community meeting place, chamber of commerce office, U.S. post office, and as the WPA headquarters in the 1930s. The building was remodeled in 1937 (Anicic 1982b).

John Charles Anicic, Jr., as Researcher for the Fontana Historical Society, recorded a number of historic buildings throughout downtown Fontana in 1982 which have been listed as Points of Historic Interest by the California Department of Parks and Recreation (CDPR). Within the 0.5-mile buffer of the project site, these included the Sinclair Commercial Building (P-36-15285), the A.B. Miller Community Park and Plunge (P-36-15287) which is located directly south of the Civic Center complex on the south side of Sevilla Avenue but is not visible from the project site, the Fontana Community Church Complex (P-36-15377), the Fontana Company Tract buildings which included the local library and chamber of commerce (P-36-15399), the Fontana Catholic Church (St. Boniface) (P-36-319345), and the American Legion Hall, formerly the Boy Scout Lodge (P-36-31936 (which was not accepted as an Historic Point of Interest by the CDPR). These buildings are located along Sierra Avenue and Arrow Boulevard to the west

Other historic sites within the 0.5-mile zone of the project include historic State Route 66 (CA-SBR-2910) which is now Foothill Boulevard, 0.25 mile to the north of the project site – the stretch that passes through Fontana was recorded as P-36-2910 (Lindgren 2016). The Fontana Junior High School, located a block to the southeast of the project site, was recorded in 1988 as P-36-0203377. There was also an isolated historic artifact consisting of a glass electrical insulator found along Foothill Boulevard / Route 66 (P-37-29865). These historic-era structures are not visible from the project site.

 $\frac{Table\ 4.1\text{-}1}{KNOWN\ CULTURAL\ RESOURCES\ WITHIN\ A\ 0.5\ MILE\ RADIUS\ OF\ THE\ PROJECT\ APE}$ 

Site Number	Author(s)	Date	Туре	Description
P-36-002910; CA-SBR-2910	Lindgren, Kristina	2016	Historic	Foothill Boulevard/State Route 66/Historic U.S. Route 66. That part of Route 66 that passes through the City of Fontana is Foothill Boulevard.
P-36-015285	Anicic, John Charles	1982	Historic	The Sinclair Commercial Block – Point of Historic Interest. Located on the corner of Sierra Avenue and Arrow Boulevard, this group of buildings were constructed in 1926.
P-36-015287	Anicic, John Charles	1982	Historic	The A.B. Miller Community Park and Plunge – Point of Historic Interest. Located at 17004 Arrow Boulevard, the plunge was built in 1929 in the "Spanish Architecture" style and designed by local architect Hugh Kirk.
P-36-015309	N/A	N/A	Historic	Single family residence at 8314 Mango Avenue. Built approximately 1926. Evaluated for the NRHP and identified as 6Y, ineligible.
P-36-015312	N/A	N/A	Historic	Single family residence at 8360 Mango Avenue. Built approximately 1928. Evaluated for the NRHP and identified as 6Y, ineligible.
P-36-015375	Anicic, John Charles	1982	Historic	Fontana Women's Club House – Point of Historic Interest. Located at 16880 Seville Avenue, the structure was built in 1923/24. It was designed by Hugh Kirk, a local architect, in the "Spanish Mission" style. It was still in use as the Woman's Club when the form was prepared in 1982.
P-36-015377	Anicic, John Charles	1982 (1986)	Historic	Fontana Community Church Complex – Point of Historic Interest. Located at 8316 Sierra Avenue, it was the first church building in Fontana. It was designed by local architect Hugh Kirk and constructed in the late 1920s.

Site Number	Author(s)	Date	Туре	Description
P-36-015399	Anicic, John Charles	1982	Historic	Fontana Company Tract / Library / C[hamber] of C[ommerce] Bldg. – Point of Historic Interest. It had been had been relocated to Fontana from Rialto in 1913. It was moved in the 1950s to its current location at 8459 Wheeler Avenue at which time it was renovated.
P-36-020337	AEGIS	1988	Historic	Fontana Junior High School. Located at 8425 Mango Avenue, the school campus consists of a set of buildings with construction started in 1926. The most prominent structure is the Auditorium which was constructed in 1937 in the "Spanish Colonial Revival" style.
P-36-029865	Hicok, Hannah	2016	Historic	Historic artifact – an aqua glass insulator found along Foothill Blvd. (Route 66) east of Citrus Avenue; style date ranges from 1865 to the 1970s.
P-36-031934	Anon.	1982	Historic	Fontana Catholic Church – Point of Historic Interest. This is St. Joseph's Church at 17380 Arrow Bouvard. Built in 1930 of "Spanish Design."
P-36-031935	Anicic, John Charles	1982	Historic	Fontana Mercantile Company – Point of Historic Interest. Located the corner of Sierra Avenue and Spring Street, this is the "oldest business structure in the townsite of Fontana." Constructed in 1921 by the owner, H.C. Spring. It was used as a community meeting place, chamber of commerce office, U.S. post office, and as the W.P.A headquarter in the 1930s. The building was remodeled in 1937.
P-36-031936	Anicic, John Charles	1982	Historic	American Legion Hall / Boy Scout Lodge Formerly. This is located at 16966 Arrow Boulevard. It was built in the "Log Cabin" style in 1926, and remodeled in 1931. Nominated as a California Point of Historic Interest, it was not accepted.

#### 4.1.2 Previous Cultural Resource Investigations

According to the records at the SCCIC, there may have been one previous cultural resource study that took place within the project site boundary. There are an additional 14 prior cultural resources studies within portions of the 0.5-mile buffer of the project but that do not touch upon the project boundary (**Table 4.1-2**) (see **Attachment D**). The potential prior survey, recorded as SB-1065640, while indicated on the SCCIC's *Fontana, Calif.* 7.5' Project Locations map with a point (not a boundary), was not available at the SCCIC and a copy could not be obtained (Michelle Galaz, Lead Staff Researcher, in person communication; October 3, 2023). Therefore, the extent and nature of the study is unknown.

The 14 cultural resource investigations surrounding the project boundary consist of a variety of studies. One of these reports, SB-02621, conducted by Archeological Consulting Services, consisted of a general cultural and paleontological investigation on the North Fontana Infrastructure area of the City resulting in the identification of 24 cultural resources (Alexandrowicz et al., 1992); however, none of these resources were within the current project 0.5-mile buffer.

Five of the studies focused on the background of proposed telecommunications station located in various directions from the project site (SB-03602, -05458, -05459, -06535, and -08241). These range in distance from the project boundary 1,900 to 2,500 feet to the north, southwest and west. No prehistoric or historic resources were recorded.

Studies of linear transportation sites, of Foothill Boulevard / State Route 66 (SB-05498, SB-05498-A) and a rail line track associated with the San Bernardino Line Positive Train Contril project for the Southern California Regional Rail Authority (SB-07084), were conducted approximately 1,900 feet to the north of the project site and to the south, respectively. The Route 66 road is a known and previously recorded historical site (see CA-SBR-2910 in **Section 4.1.1** above). The rail line was not identified as an historic property.

The remaining five studies were of various types of projects surrounding the City Hall parcel. An identification and evaluation of potential historic resources at the A.B. Miller Park, adjacent to the city hall complex to the south was conducted for an amphitheater construction project (SB-8235) in 2016 by CRM TECH (Tang and Hogan 2026). The Miller Community Center, also located the park, had been previously photodocumented by a HABS (Historic American Building Survey) report in 1996 (SB-03177).

CRM TECH (Tang at al. 2008) completed a cultural investigation (SB-06787) for a ground water basin Renovation project extending through Los Angeles, Riverside and San Bernardino counties that included a station in Fontana approximately 1,300 feet to the southwest of the city hall complex. There was also a cultural resources study of potential effects at the Fontana Middle School (SB-4256); this school has been recorded as an historic site – see P-36-020337 above in **Section 4.1.1** above. Also, the Senior Housing project at Sierra and Nuevo streets had an historic building evaluation report prepared (SB-03606).

These cultural resource studies are listed in **Table 4.1-2** below.

Table 4.1-2
KNOWN CULTURAL RESOURCE STUDIES WITHIN A 0.5 MILE BUFFER
OF THE PROJECT APE

OF THE PROJECT APE									
Report Number	Author(s)	Date	Title	Resources					
SB-2621	Alexandrowicz, J. Stephen, Anne Q. Duffield-Stoll, Jeannet A. McKenna, Susan R. Alexandrowicz, Arthur A. Kuhner, and Eric Scott	1992	Cultural and Paleontological Resources Investigations Within the North Fontana Infrastructure Area, City of Fontana, San Bernardino County, California.	36-004296, 36-006110, 36-006111, 36-006251, 36-006583, 36-006584, 36-006585, 36-006586, 36-006587, 36-006589, 36-006807, 36-006808, 36-006810, 36-006811, 36-006812, 36-006814, 36-006815, 36-006815, 36-006815,					
SB-3177	SB-3177 Olmos, Tavo (photographer)		HABS Photodocumentation of the Miller Community Center Located at 17004 Arrow Route, Fontana, CA.	N/A					
SB-03602	SB-03602 Love, Bruce		Identification and Evaluation of Historic Property: AT&T Wireless Site C961 City of Fontana, CA. 13PP	N/A					
SB-03606	SB-03606 Love, Bruce, and Tom		Historic Building Evaluation Report: City of Fontana Senior Housing Project, 8628-8672 Sierra Ave & 3601-8695 Nuevo Ave, City of Fontana, San Bernardino County.	N/A					
SB-04256	McKenna, Jeanette A.	2004	A Review of Proposed Improvements to the Fontana Unified School District's Fontana Middle School, Fontana, San Bernardino County.	36-02037					
SB-05458	Budinger, Fred E.	2006	Proposed Wireless Monopalm and Associated Equipment; Merrill Site, 17061 Orange Way, Fontana, California, 92335.	N/A					
SB-05459	Bonner, Wayne H., and Marnie Aislin-Kay	2006	Cultural Resource Records Search Results and Site Visit for Cingular Telecommunications Facility Candidate LAC961-51 (Merril and Seirra Relo), Northeast Corner of the Intersection of Ceres Avenue and Juniper Avenue, Fontana, San Bernardino County, California.	N/A					

Report Number	Author(s)	Date	Title	Resources
SB-05498	Hammond, Christie	2003	Historical Resources Compliance Report for Relinquishment of State Route 66 (Foothill Boulevard), City of Fontana, San Bernardino County, California.	36-02910
SB-05498-A	Hammond, Christie	2003	Historical Resources Evaluation Report for the Relinquishment of State Route 66 (Foothill Boulevard) Between East Avenue/ Ilex Street and Maple Avenue city of Fontana San Bernardino, CA.	N/A
SB-05640	N/A	N/A	N/A	N/A
SB-06535	Wlodarski, Robert J.	2010	Records Search and Field Reconnaissance Phase for the Proposed AT&T Wireless Telecommunications Site ES0267 (Foothill Plaza) 16910 Foothill Boulevard, Fontana, California, 92336.	N/A
SB-06787	Tang, Bai "Tom", Deirdre Encarnacion, and Danile Ballester	2008	Historical/Archaeological Resources Survey Report: Chino Groundwater Basin Dry-Year Yield Program Renovation, Los Angeles, Riverside and San Bernardino Counties, California.	N/A
SB-07084	Tang, Bai "Tom"	2010	Preliminary Historical/Archaeological Resources Study, San Bernardino Line Positive Train Control Project, Southern California Regional Rail Authority, Counties of Los Angeles and San Bernardino.	N/A
SB-08235	Tang, Bai "Tom", and Michael Hogan	2016	Identification and Evaluation of Historic Properties A.B. Miller Park Amphitheater Project.	N/A
SB-08241	Roland, Jennifer	2015	Phase I Investigation for the Verizon Wireless Cyrrow Tower Installation Project, Fontana, San Bernardino County, California.	N/A

#### 4.2 Native American Outreach

On September 28, 2023, Mr. O'Neil contacted the NAHC via email notifying them of the project, requesting a search of their SLF and asking for a list of local tribal organizations and individuals to contact for project outreach. The results of the search request were received at the office of UEI on November 21, 2023, from Mr. Cameron Vela, Cultural Resources Analyst. The NAHC letter stated that "A record search of the Native American Heritage Commission (NAHC) Sacred Lands File (SLF) was completed for the information you have submitted for the above referenced project. The results were negative [emphasis in the original]." (See **Attachment C.**)

UEI prepared letters to each of the 41 contacts representing 21 tribal organizations, describing the project and including a map showing the project's location, requesting a reply if they have knowledge of cultural resources in the area, and asking if they had any questions or concerns regarding the project (see **Attachment C**). On November 22, 2023, Ms. Doukakis mailed these letters to the 41 tribal contacts, and emailed identical letters and maps to the 40 tribal contacts for which email addresses were known.

Nine email responses were received. Ana Rios, Administrative Assistant and Geramy Martin, Tribal Secretary for the Augustine Band of Cahuilla Indians responded by email and an attached letter on November 22, 2023 and November 30, 2023 indicated that the tribe is unaware of specific cultural resources that may be affected by the proposed project but, in the event that any cultural resources are discovered during development, to contact the tribe. Lorrie Gregory, Cultural Resources Coordinator for the Cahuilla Band of Indians indicated that the tribe is unaware of any existing cultural resources in the project vicinity but that since the project area is within the Cahuilla traditional land use, they request that UEI provide any cultural materials for review. Ms. Doukakis responded on December 4, 2023 indicating that the City of Fontana will engage in AB 52 consultation for this project and the tribe can request a copy of the cultural resources report at that time. Brandy Salas, Admin Specialist for the Gabrielino Band of Mission Indians - Kizh Nation asked for the lead agency's contact information. This information was provided on November 22, 2023. No further response has been received to date. Dorothy Willis with the Los Coyotes Band of Cahuilla and Cupeno Indians indicated that the tribe would defer to local tribes due to the project location. Deneen Pelton, Cultural Resources Department Coordinator for the Ramona Band of Cahuilla Indians indicated that the project location is not within the Band's specific Area of Historic Interest (AHI) and they recommend contacting a Tribe that is closer to the project and may have pertinent information. Eunice Ambriz, Cultural Resources Technician for the San Manuel Band of Mission Indians indicated that the proposed project area is not sensitive for cultural resources but it is located within Serrano Ancestral Territory and the tribe wishes to engage in government-to-government consultation pursuant to AB 52. Cheryl Madrigal Cultural Resources Manager / Tribal Historic Preservation Officer for the Rincon Band of Luiseño Indians indicated that the tribe will review our letter and get back to Gary Resvaloso, Most Likely Descendent for the Torres-Martinez Desert Cahuilla Indians responded asking Mr. Becerra to follow up with us. Mary Belardo, Cultural Committee Vice-Chair of the Torres-Martinez Desert Cahuilla Indians responded indicating that she was forwarding our letter to Mr. Becerra for response. The email to Thomas Tortez, Chairperson for the Torres-Martinez Desert Cahuilla Indians was undeliverable.

Following up on the initial letter and email contacts, telephone calls were conducted by Mrs. Doukakis on December 6, 2023, to complete the outreach process. These calls were to the 28 tribal contacts (representing 16 tribes) who had not already responded to UEI's mailings and emails. Fourteen telephone calls were placed with no answer and messages were left describing the project and requesting a response. These were to Doug Welmas, Chairperson of the Cabazon Band of Mission Indians; Anthony Morales, Chairperson of the Gabrieleno/Tongva San Gabriel Band of Mission Indians; Sandonne Goad, Chairperson of the Gabrielino-Tongva Nation; Christina Conley, Cultural Resources Administrator for the Gabrielino Tongva Indians of California Tribal Council; Sam Dunlap, Cultural Resource Director of the Gabrieleno-Tongva Tribe; Lovina Redner, Tribal Chair of the Santa Rosa Band of Mission Indians; John Gomez, Environmental Coordinator of the Ramona Band of Cahuilla; Jordan Joaquin, President, Quechan Tribal Council for the Quechan Tribe of the Fort Yuma Reservation; Gary Resvaloso, Most Likely Descendent for the Torres-Martinez Desert Cahuilla Indians; Ann Brierty, Tribal Historic Preservation Officer of the Morongo Band of Mission Indians; Shasta Gaughen, THPO of the Pala Band of Mission Indians; Alexis Wallick, Assistant Tribal Historic

Preservation Officer of the Pala Band of Mission Indians; Tuba Ebru Ozdul, Pechanga Cultural Analyst of the Pechanga Band of Indians; and to Wayne Walker, Co-Chairperson of the Serrano Nation of Mission Indians. In a call to Jill McCormick, Historic Preservation Officer for the Quechan Tribe of the Fort Yuma Reservation there was no answer and no ability to leave a message as the mailbox is full. In a call to Steve Bodmer, General Counsel for the Pechanga Band of Indians, the tribal receptionist (lessica) indicated that Mr. Bodmer is unavailable and a message was left with the receptionist. In a call to Charles Alvarez, Chairperson for the Gabrielino-Tongva Tribe the phone line was disconnected so no message was left. In a call to Robert Martin, Chairperson for the Morongo Band of Mission Indians the call would not go through and no message could be left. In a call to Alesia Reed, Cultural Committee Chairwoman for the Torres-Martinez Desert Cahuilla Indians, the tribal receptionist indicated that the Chairwoman does not work in the office and the way to contact her is through email which had been done. In a call to Thomas Tortez, Chairperson for the Torres-Martinez Desert Cahuilla Indians the tribal receptionist indicated that the Chairperson was at a conference. In a call to Abraham Becerra, Cultural Coordinator for the Torres-Martinez Desert Cahuilla Indians the tribal receptionist forwarded our call to Mr. Becerra's phone line. The line continued to ring with no ability to leave a message. In a call back to the tribal receptionist, she indicated that Mr. Becerra may be on the other line. She checked and indicated that Mr. Becerra was not in the office. In a call to Mary Belardo, Cultural Committee Vice-Chair of the Torres-Martinez Desert Cahuilla the tribal receptionist indicated that the Vice Chair was not in the office and would be back the following day.

During the call to Joseph Ontiveros, Cultural Resource Department for the Soboba Band of Luiseño Indians, Mr Ontiveros indicated that the tribe would defer to San Manuel. Patricia Garcia-Plotkin, Director of Historic Preservation of the Agua Caliente Band of Cahuilla Indians indicated that the tribe has no concerns with the project and we should be receiving a letter response from them shortly. Christina Conley, Cultural Resources Administrator for the Gabrielino Tongva Indians of California Tribal Council returned our phone call the same day and indicated that the tribe would defer any comment to the Gabrieleno/Tongva Nation, Sandonne Goad's group. Manfred Scott, Acting Chairman - Kw'ts'an Cultural Committee for the Quechan Tribe of the Fort Yuma Reservation indicated that the tribe has no concern or comment on the project and defer to closer tribes. Mark Cochrane, Co-Chairperson for the Serrano Nation of Mission Indians indicated that the tribe would like to be notified if resources were found during ground disturbance activities. Denise Turner Walsh, Attorney General for the Rincon Band of Luiseño Indians indicated that she would contact the Tribal Historic Preservation Officer and get back to us. Ms. Doukakis was copied on an email from Ms. Walsh on the same day to Ms. Madrigal describing our phone call and asking her to advise. An email response was received the same day from Deneen Pelton, Cultural Resources Department Coordinator indicating that the project location is not within the Band's specific Area of Historic Interest (AHI) and they recommend we contact a Tribe that is closer to the project and may have pertinent information. Gary Resvaloso, Most Likely Descendent for the Torres-Martinez Desert Cahuilla Indians returned our call on the same day indicating that the Cultural Committee meets on Thursday and we should receive a response after that. He also indicated that Fontana is outside of the prehistoric settlement patterns of the tribe and they may defer to San Manuel or Soboba tribes. (See **Attachment C.**) There have been no further responses from these tribes to date.

#### 4.3 Pedestrian Survey Results

A pedestrian survey was conducted on November 10, 2023, by Mr. Stephen O'Neil and Mr. Rodrigo Jacobo. The survey covered the north portion of the Fontana Civic Center parcel at 8353 Sierra Avenue where the two buildings will be replaced. The survey consisted of walking over, visually

inspecting, and photographing the exposed ground surface of the project site using standard archaeological procedures and techniques. The survey started at 9:15 a.m. The sky was clear with temperatures ranging from the high 60s Fahrenheit (°F) to the low 70s °F. by the time of completion at 11:00 a.m. There was minimal wind from the west. Upon arrival Mr. O'Neil attempted to contact city personnel to let them know of our presence but all civic center offices are closed on Fridays, and other personnel were off for the Veterans' Day holiday.

Survey of the grounds surrounding the northwest annex (which includes the city council chambers) observed the several landscape beds on the west (along Sierra Avenue), north (along Upland Avenue) and east (facing the interior parking spaces) sides of the building, as well as the grass lawn on the west side. Several of the planter beds on the west (**Figure 4.3-1**) and northwest side (**Figure 4.3-2**) were raised and so would have contained non-native fill soil. The grass lawn was well maintained and no soil was visible (**Figure 4.3-3**). The beds contained both ornamental annual flowering plants and shrubs; most of the ground surface was covered with heavy mulch and, in some places, with decorative rocks. As a result, there was only approximately 25 percent ground surface visibility.

Survey of grounds along Upland Avenue bordering the parking lot and surrounding the northeast annex (the local fire authority offices) observed the several landscape beds along Upland Avenue (**Figure 4.3-4**) and the driveways into the parking lots, along the front of the annex and the parking area to the east (**Figure 4.3-5**). There was also the large grass lawn on the north side of the annex (**Figure 4.3-6**) and a smaller lawn on the south side. All of the planter beds here were level with the street and native soil was visible within them. The grass lawns were well maintained and no ground surface was visible. The beds contained a variety of ornamental shrubs; much of the ground surface was covered with heavy mulch. As a result, there was only approximately 25 percent surface visibility.


The remaining landscaped grounds to be surveyed consisted of small landscape beds in the parking area along the borders between parking spaces and driveways. There are 16 of these, all containing ornamental shrubs (**Figure 4.3-7**). All of the planter beds here were level with the street and native soil was visible within them, consisting of sandy soil with small and medium size pebbles (**Figure 4.3-8**) consistent with the Qyf1 Lytle Creek alluvium designation for the surface geology throughout much of Fontana (see **Section 2.1** for a description of the local geology). The beds contained a variety of ornamental shrubs; some of the ground surface was covered with heavy mulch. As a result, there was approximately 50 percent surface visibility.

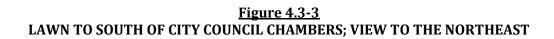
During the survey, the project site was carefully inspected for any indication of human activities dating to the prehistoric or historic periods (i.e., 50 years or older). The result of the pedestrian survey was negative for prehistoric or historic cultural resources, features or isolates in the parcel.



Figure 4.3-1
RAISED LANDSCAPE BED ALONG SIERRA AVENUE; VIEW TO THE NORTH

Figure 4.3-2 LANDSCAPE BED ON SOUTH SIDE OF CITY COUNCIL CHAMBERS WITH LAWN TO THE SOUTH; VIEW TO THE EAST






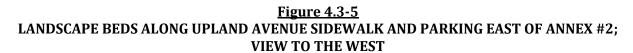





Figure 4.3-4 LANDSCAPE BEDS ALONG UPLAND AVENUE; VIEW TO THE EAST





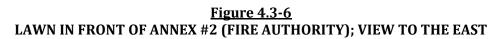
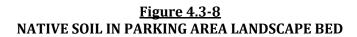






Figure 4.3-7
LANDSCAPE BED EXAMPLE IN PARKING AREA; VIEW TO THE EAST





### 4.4 National Register of Historic Places

A search of the Built Environmental Resource Directory (BERD) provided by the Office of Historic Preservation (2022) was conducted for this project on November 9, 2023 by Ms. Doukakis.

It was determined that the Project boundary does not have any resources present that have been evaluated under the National Register of Historic Places. The 0.5-mile radius has 61 resources noted in the BERD, 58 of which have been determined ineligible for National Register by consensus through Section 106 process but not been evaluated for the California Register or local listing (6Y) and three have been designated as a State Point of Historical Interest but do not meet the California Register criteria and have not been evaluated for the National Register (7P).

Table 4.4-1
NATIONAL REGSITER OF HISTORIC PLACES PROPERTIES

Primary Number	Property Number	Name	Address	Evaluation Info	Construction Year(s)
NA	182107		7974 Bennett Ave	6Y	1950
NA	183823	Foothill Plaza	16910 Foothill Blvd	6Y	1966
NA	154970		8552 Juniper Ave	6Y	1938
NA	NA		8531 Kempster Ave	6Y	1952
36-015307	113835		7945 Mango Ave	6Y	1937
36-015308	113834		7993 Mango Ave	6Y	1924
36-015309	113833		8314 Mango Ave	6Y	1926
36-015310	113832		8336 Mango Ave	6Y	1928
36-015311	113831		8350 Mango Ave	6Y	1929
36-015312	113830		8360 Mango Ave	6Y	1928
36-015313	113829		8374 Mango Ave	6Y	1941
36-015314	113828		8386 Mango Ave	6Y	1928
36-015315	113827		8512 Mango Ave	6Y	1942
36-015316	113826		8522 Mango Ave	6Y	1942
36-015317	113825		8528 Mango Ave	6Y	1942
36-015318	113824		8538 Mango Ave	6Y	1942
36-015319	113823		8543 Mango Ave	6Y	1947
36-015320	113822		8548 Mango Ave	6Y	1942
36-015321	113821		8551 Mango Ave	6Y	1947
36-015322	113820		8554 Mango Ave	6Y	1942
36-015323	113819		8559 Mango Ave	6Y	1946
36-015324	113818		8562 Mango Ave	6Y	1942
36-015325	113817		8572 Mango Ave	6Y	1942
36-015326	113816		8580 Mango Ave	6Y	1942
36-015327	113815		8590 Mango Ave	6Y	1942
36-015328	113814		8606 Mango Ave	6Y	1942
36-015329	113813		8614 Mango Ave	6Y	1942
36-015330	113812		8622 Mango Ave	6Y	1942

•	•			<b>.</b>	,
36-015331	113811		8630 Mango Ave	6Y	1942
36-015332	113810		8631 Mango Ave	6Y	1945
36-015333	113809		8640 Mango Ave	6Y	1942
36-015334	113808		8641 Mango Ave	6Y	1947
36-015335	113807		8646 Mango Ave	6Y	1942
36-015336	113687		8654 Mango Ave	6Y	1942
36-015337	113686		8664 Mango Ave	6Y	1942
36-015338	113685		8672 Mango Ave	6Y	1942
36-015339	113684		8680 Mango Ave	6Y	1942
36-015340	113683		8775 Mango Ave	6Y	1927
36-015374	102631		16871 Reed St	6Y	1928
		Fontana Woman's			
36-015375	91074	Club House	16880 Seville Ave	7P	1924
NA	NA		17148 Seville Ave	6Y	1951
		Fontana			
36-015377	91075	Community Church Complex	8316 Sierra Ave	7P	1927
36-015378	114788	Complex	8510 Sierra Ave	6Y	1945
36-015379	114789		8518 Sierra Ave	6Y	1743
36-015380	114790		8528 Sierra Ave	6Y	
36-015381	114792		8530 Sierra Ave	6Y	1940
36-015382	114808		8541 Sierra Ave	6Y	1930
36-015383	114794		8542 Sierra Ave	6Y	1920
36-015384	114795		8546 Sierra Ave	6Y	1940
36-015385	114796		8550 Sierra Ave	6Y	1944
36-015386	114797		8554 Sierra Ave	6Y	1944
36-015387	114797		8558 Sierra Ave	6Y	1927
36-015388	114799		8562 Sierra Ave	6Y	1935
36-015389	114799		8572 Sierra Ave	6Y	1940
36-015390	114809		8575 Sierra Ave	6Y	1948
36-015390	114809		8585 Sierra Ave	6Y	1948
36-015391	114812		8631 Sierra Ave	6Y	1945
36-015392				+	
36-015393	114804		8641 Sierra Ave	6Y	1946
	114805		8659 Sierra Ave	6Y	1946
36-015395	114806	Fontana Company	8665 Sierra Ave	6Y	1947
36-015399	91073	Tract Office	8459 Wheeler Ave	7P	1912

### 5.0 MANAGEMENT CONSIDERATIONS

### 5.1 Site Evaluation Criteria

Evaluation of significance under CEQA uses criteria found in eligibility descriptions from the CRHR. Generally, a resource is to be considered historically significant if it meets the criteria for listing in the California Register [Public Resources Code § 5024.1; California Code of Regulations § 15064.5(a)(3)]. These criteria provide that a resource may be listed as potentially significant if it:

- Is associated with the events that have made a significant contribution to the broad patterns of California history and cultural heritage.
- Is associated with the lives of persons important in our past.
- Embodies the distinctive characteristics of a type, period, region, or method of construction, or represents the work of an important creative individual, or possesses high artistic value.
- Has yielded, or may be likely to yield, information important in prehistory or history.

### **5.2** Potential Effects

No CRHR- or NRHP-identified prehistoric or historic cultural resources are present on the project site and so will not be adversely affected by the project. However, the presence of buried cultural (prehistoric and/or historic archaeological) resources cannot be ruled out. If prehistoric and/or historic artifacts are observed during subsurface excavation, work should be stopped in that area and a qualified archaeologist and Native American monitor should be on call to assess the finds.

### 6.0 CONCLUSIONS AND RECOMMENDATIONS

No prehistoric or historic archaeological resources were identified in the project site during the CHRIS record literature search. Eleven historic era structures consisting of commercial and community structures, churches and a school have been recorded within the 0.5-mile radius of the project area, but all are not visible from the project site and would have no direct or indirect effect from the project. There is also historic Route 66 / Foothill Boulevard 0.25 mile to the north of the project site, also outside the area of indirect effect. Historical maps and aerial photos indicate that the project site had been part of the City of Fontana urban environmental since at least the 1920s and would have been in agricultural use before then.

Responses from tribal organizations indicated that the project is outside the traditional territory of many of them and when within their ancestral lands they did not have concerns about the project (the Augustine Band of Cahuilla Indians; San Manuel Band of Mission Indians; and the Agua Caliente Band of Cahuilla Indians). Two tribes did state that they would want to have AB 52 consultation with the lead Agency (the Gabrielino – Kizh Nation and the San Manuel Band of Mission Indians), and others requested notification if tribal cultural resources were found during construction (the Serrano Nation of Mission Indians). None of the tribes requested tribal or archaeological monitoring of the construction. (See **Section 4.2** and **Attachment C.**)

This cultural resources study's findings indicate that, due to the disturbed nature of the project site, the lack of any known prehistoric cultural resources in the project area indicated through the CHRIS records search, negative results from the pedestrian survey, and the negative responses from contacted local tribes, it is not recommended that an archaeological or tribal monitor be present during ground-disturbing activities throughout the project site. However, if prehistoric and/or historic items are observed during subsurface activities, work should be stopped in that area and a qualified archaeologist and Native American monitor should be retained to assess the finding(s) and retrieve the material.

If human remains are encountered during excavations associated with this project, work will halt in that area and the San Bernardino County Coroner will be notified (§ 5097.98 of the Public Resources Code). The Coroner will determine whether the remains are of recent human origin or older Native American ancestry. If the coroner, with the aid of the supervising archaeologist, determines that the remains are prehistoric, they will contact the NAHC. The NAHC will be responsible for designating the most likely descendant (MLD), who will make recommendations as to the manner for handling these remains and further provide for the disposition of the remains, as required by § 7050.5 of the California Health and Safety Code. Following notification by the NAHC, the MLD will make these recommendations within 48 hours of having access to the project site following notification by the NAHC. These recommendations may include scientific removal and nondestructive analysis of human remains and items associated with Native American burials (§ 7050.5 of the Health and Safety Code).

### 7.0 REFERENCES

### Alexandrowicz, J. S.

1994 Archaeological Site Record for P-36-007795; CA-SBR-7795. On file at the South Central Coastal Information Center, California State University, Fullerton.

### Alexandrowicz, J. Stephen, and Susan R. Alexandrowicz

1994 Historic Preservation Investigations of Lot 21, Slover Avenue Subdivision Number 1, Northeast Corner of Cherry and Slover Avenues, County of San Bernardino, California. (SB-002919.) On file at the South Central Coastal Information Center, California State University, Fullerton.

### Anicic, John Charles, Jr.

- 1982a Fontana Woman's Club House Point of Historical Interest. (P-37-015375.). On file at the South Central Coastal Information Center, California State University, Fullerton.
- 1982b Fontana Mercantile Company Point of Historical Interest. (P-37-031935.). On file at the South Central Coastal Information Center, California State University, Fullerton.
- 2005 *Images of America: Fontana.* Arcadia Publishing, San Francisco.

### Basgall, Mark E., and D. L. True

1985 Archaeological Investigations in Crowder Canyon, 1973-1984: Excavations at Sites SBR-421B, SBR-421C, SBR-421D, and SBR-713, San Bernardino County, California. On file, South Central Coastal Information Center, California State University, Fullerton.

### Bean, Lowell John, and Charles R. Smith

- 1978a Gabrielino. In Handbook of North American Indians, William C. Sturtevant, general editor, vol. 8, *California*, edited by Robert F. Heizer, pp. 538-549. Smithsonian Institution, Washington, DC.
- 1978b Serrano. In Handbook of North American Indians, William C. Sturtevant, general editor, vol. 8, *California*, edited by Robert F. Heizer, pp. 570-574. Smithsonian Institution, Washington, DC.

### Beck, Warren A., and Ynez D. Haase

1974 Historical Atlas of California. University of Oklahoma Press, Norman, Oklahoma.

### Chartkoff, Joseph L., and Kerry Kona Chartkoff

1984 *The Archaeology of California*. Stanford University Press, Stanford, California.

#### Dumke, Glenn S.

1944 *The Boom of the Eighties.* Huntington Library, San Marino, California.

### Engelhardt, Zephyrin, O.F.M.

1931 San Gabriel Mission and the Beginnings of Los Angeles. Franciscan Herald Press, Chicago.

### Goodman, John D.

2002 Archaeological Survey of the Charter Communications Cable Project, Mountaintop Ranger District, San Bernardino National Forest, California. *San Bernardino National Forest Technical Report* 05-12-BB-102. San Bernardino, California.

### Goodman, John D., II, and M. McDonald

2001 Archaeological Survey of the Southern California Trails Association Event Area, Little Pine Flats, Mountaintop Ranger District, San Bernardino National Forest, California. San Bernardino National Forest Technical Report 05-12-BB-106. San Bernardino, California.

### Grenda, Donn

- 1993 Archaeological Treatment Plan for CA-RIV-2798/H, Lake Elsinore, Riverside County, California. On file at the Eastern Information Center, University of California, Riverside.
- 1997 Continuity and Change: 8,500 Years of Lacustrine Adaptation on the Shores of Lake Elsinore. Statistical Research Technical Series 59. Statistical Research, Inc., Tucson, Arizona.

### Howard, W. J., and L. M. Raab

Olivella Grooved Rectangle Beads as Evidence of an Early Period Southern California Channel Island Interaction Sphere. *Pacific Coast Archaeological Society Quarterly* 29(3):1-11.

### Horne, Melinda C., and Dennis P. McDougall

2008 CA-RIV-6069: Early Archaic Settlement and Subsistence in the San Jacinto Valley, Western Riverside County, California. On file at the Eastern Information Center, University of California, Riverside.

### Keller, Jean S., Jean Salpas, and Daniel F. McCarthy

1989 Data Recovery at the Cole Canyon Site (CA-RIV-1139), Riverside County, California. *Pacific Coast Archeological Society Quarterly* 25(1):1-89.

### Kroeber, Alfred

1925 Handbook of the Indians of California. *Bureau of American Ethnology Bulletin* No. 78, Washington, D.C.

### Lerch, Michael K., and Arda M. Haenszel

1981 Life on Cottonwood Row. *Heritage Tales* 1981:33-71. Fourth Annual Publication of the City of San Bernardino Historical Society, San Bernardino, California.

#### Love, Bruce

2000 Identification and Evaluation of Historic Properties: Ontario to Colton Pipeline, San Bernardino County, California. Prepared by: CRM TECH. (SB-03586.) On file, South Central Coastal Information Center, California State University, Fullerton.

### McCawley, William

1996 *The First Angelinos: The Gabrielino Indians of Los Angeles*. Malki Museum Press, Banning, California/Ballena Press, Novato, California.

### Milburn, Doug, U.K. Doan, and John D. Goodman II

2008 Archaeological Investigation at Baldy Mesa-Cajon Divide for the Baldy Mesa Off-Highway-Vehicle Recreation Trails Project, San Bernardino National Forest, San Bernardino County, California. *San Bernardino National Forest Technical Report* 05-12-53-091. San Bernardino, California.

### Morton, D.M.

2003 Preliminary Geologic Map of the Fontana 7.5' Quadrangle, San Bernardino and Riverside Counties, California. Version 1.0. United States Geological Survey, US Department of the Interior, and California Geological Survey.

### **NETR Online**

2023 Aerial photographs of the project vicinity, taken in 1938, 1948, , 1966, 1985, 1994, 2002, 2005, 2009, 2010, 2012, 2014, 2016, 2018, and 2020. http://www.historicaerials.com. Accessed May 20, 2022.

### O'Connell, James F., Philip J. Wilke, Thomas F. King, and Carol L. Mix (editors.)

1974 Perris Reservoir Archaeology: Late Prehistoric Demographic Change in Southeastern California. *California Department of Parks and Recreation Archaeological Report* 14. Sacramento, California.

### Porcasi, Judith F.

1998 Middle Holocene Ceramic Technology on the Southern California Coast: New Evidence from Little Harbor, Santa Catalina Island. *Journal of California and Great Basin Anthropology* 20:270-284.

### Schuiling, Walter C.

1984 San Bernardino County: Land of Contrasts. Windsor Publications, Woodland Hills, California.

### **US Census**

2023 QuickFacts, Fontana city, California. Accessed August 1, 2023. https://www.census.gov/quickfacts/fact/table/fontanacitycalifornia/POP010210.

### **USGS (United States Geological Survey, U.S. Department of the Interior)**

- 1896 Fontana, Calif. 7.5', USGS Quadrangle map.
- 1898 *Fontana, Calif.* 7.5', USGS Quadrangle map.
- 1901 *Fontana, Calif.* 7.5', USGS Quadrangle map.
- 1905 Fontana, Calif. 7.5', USGS Quadrangle map.
- 1909 Fontana, Calif. 7.5', USGS Quadrangle map.
- 1913 Fontana, Calif. 7.5', USGS Quadrangle map.
- 1926 Fontana, Calif. 7.5', USGS Quadrangle map.
- 1929 Fontana, Calif. 7.5', USGS Quadrangle map.
- 1938 *Fontana, Calif.* 7.5', USGS Quadrangle map.
- 1943 Fontana, Calif. 7.5', USGS Quadrangle map.
- 1955 *Fontana, Calif.* 7.5', USGS Quadrangle map.

1959 Fontana, Calif. 7.5', USGS Quadrangle map. 1963 Fontana, Calif. 7.5', USGS Quadrangle map. 1965 Fontana, Calif. 7.5', USGS Quadrangle map. 1969 Fontana, Calif. 7.5', USGS Quadrangle map. 1975 Fontana, Calif. 7.5', USGS Quadrangle map. 1980 Fontana, Calif. 7.5', USGS Quadrangle map. 1985 Fontana, Calif. 7.5', USGS Quadrangle map. 2012 Fontana, Calif. 7.5', USGS Quadrangle map. 2015 Fontana, Calif. 7.5', USGS Quadrangle map. 2018 Fontana, Calif. 7.5', USGS Quadrangle map. 2021 Fontana, Calif. 7.5', USGS Quadrangle map.

### Warren, Claude N.

1984 The Desert Region. In Michael J. Moratto (ed.), *California Archaeology*, pp. 339-430. Academic Press, Orlando, Florida.

### **ATTACHMENTS**

# ATTACHMENT A PROJECT MAPS

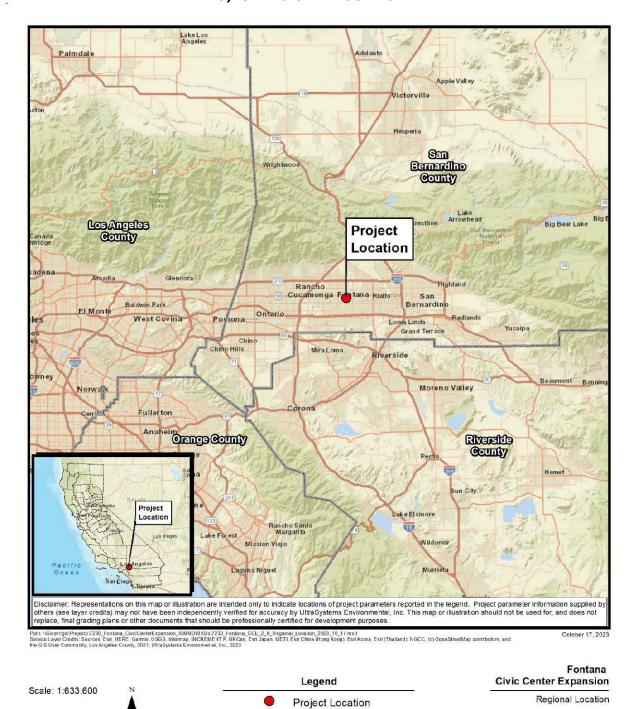


Figure 1
PROJECT REGIONAL LOCATION MAP

11 Kilometers

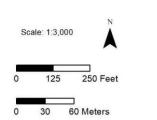
\_ 10 Miles

UltraSystems

### Figure 2 PROJECT STUDY AREA



Polits (Gassviges/Projects/239\_Fontana\_ChricCenterts/parison\_ISMND/MXDs/739\_Fontana\_CCE\_3\_0\_Project\_Locabin\_Cut\_2/23\_09\_2/2 mid Service Layer Credits Sources Exe, HERE, Gammi, USSS, Internas, INCREMENT P, NICRAE, Est Japan, METT, Earl China (Hong Mong), Earl Kona, Est (Thailand), NGCC, (c) OpenStreetMap contributors, and the GIS User Community, Esr, HERE, Garmin, (c) OpenStreetMap contributors, and the GIS user community, Source Esri, Maxar, Earthstar Geographics, and the GIS User Community UltraSystems Environmental inc. 2023. September 28, 2023





Fontana
Civic Center Expansion
Project Location



31 **833** ध Œ T01N R06W T015 R06W T01S R05W City - 115 27 8 18 Discalmer: Representations on this map or illustration are intended only to indicate locations of project parameters reported in the legend. Project parameter information supplied by others (see layer credits) may not have been independently verified for accuracy by UltraSystems Environmental, inc. This map or illustration should not be used for, and does not replace, final grading plans or other documents that should be professionally certified for development purposes.

Figure 3
TOPOGRAPHIC MAP WITH APE SHOWN AND HALF-MILE BUFFER ZONEelevation

Path: \\Glssvr/gis\Projects\Y230\_Fontana\_CvicCenterExpansion\_ISMND\MXDs\Y230\_CCE\_4\_5\_Topo\_2023\_09\_27 mxd
Service Layer Credits: Sources: Esri, HERE, Garmin, USGS, Internap, INCREMENT P, NRCan, Esri Japan, METI, Esri China (Hong Kong), Esri Korea, Esri (Thailand), NGCC
(c) OpenStreetMap contributors, and the GIS User Community, Sources: Esri, HERE, Garmin, Intermap, Increment P Corp., GEBCO, USGS, FAO, NPS, NRCAN, GeoBase,
IGN, Kadaster NL, Ordnance Survey, Esri Japan, METI, Esri China (Hong Kong), (c) OpenStreetMap contributors, and the GIS User Community, Copyright: © 2013 National
Geographic Society, Foubed, CA Dept. of Conservation, May 2019, UltraSystems Environmental, Inc., 2023.

September 27, 2023



#### Fontana Civic Center Expansion

Topographic Map USGS Quadrangle: Fontana Township: 1S Range: 5W Section: 8



## ATTACHMENT B PERSONNEL BACKGROUND

### Stephen O'Neil, M.A., RPA

Cultural Resources Manager, Cultural Anthropology/Archaeology

### **Education**

- M.A., Anthropology (Ethnography emphasis), California State University, Fullerton, CA, 2002
- B.A., Anthropology, California State University, Long Beach, CA, 1979

### **Professional and Institutional Affiliations**

- California Mission Studies Association
- City of Laguna Beach Environmental Sustainability Committee, appointed 2012
- Orange County Natural History Museum; Board Member
- Pacific Coast Archaeological Society; Board Member and Past President
- Society for California Archaeology

### **Professional Registrations and Licenses**

- Register of Professional Archaeologists (No. 16104) (current)
- Riverside County, CA, Cultural Resource Consultant (No. 259) (current)
- Cultural Resource Field Director, BLM Permit (CA-13-19) California, 2013
- NEPA and CEQ Consultation for Environmental Professionals; course by the National Association of Environmental Professionals, 2013

### **Professional Experience**

Mr. O'Neil has 30 years of experience as a cultural anthropologist in California. He has researched and written on archaeology, ethnography, and history. Mr. O'Neil has archaeological experience in excavation, survey, monitoring, and lab work. Most of this has been on Native American prehistoric sites, but also includes Spanish, Mexican, and American period adobe sites. His supervisory experience includes excavation and survey crew chief and project director of an adobe house excavation. He has a wide range of expertise in Phase I & II Environmental Site Assessments, archaeological resource assessment surveys, salvage operations, and cultural background studies for various EIR projects. Mr. O'Neil has worked for cultural resource management firms as well as government agencies and Native American entities. He has prepared technical reports as well as published journal articles.

### Select project experience

Inglewood Avenue Corridor Widening Project, City of Lawndale, Los Angeles County, CA: 2013-2014

Mr. O'Neil directed and conducted archaeological field survey, cultural resource records search, Native American contacts and report writing for this project. The City of Lawndale is widening Inglewood Avenue from Marine Avenue north. The project uses Caltrans funds and the cultural resources report was prepared in Caltrans format. A separate historic properties report was prepared as well. Prepared for Huitt-Zollars Engineering.

### Via Ballena Storm Drain Relocation, City of San Clemente, Orange County, CA: 2013

Mr. O'Neil directed and conducted archaeological field survey, cultural resource records search, Native American contacts and report writing for this project. This residential area has a damaged storm drain under Via Ballena that was causing earth movement and erosion. The requirements for state funding, and cultural resources inventory report was required. Prepared for the City of San Clemente.

### Pine Canyon Road - Three Points Road to Lake Hughes Road, Los Angeles County, CA: 2013

Mr. O'Neil directed and conducted archaeological field survey, cultural resource records search, Native American contacts and report writing for this project. This nine-mile portion of Pine Canyon Road lies partially within the Angeles National Forest. A series of widening and culvert repairs is planned by the Los Angeles County Department of Public Works (LACDPW). An assessment was made of possible cultural resources, historic and prehistoric that may be affected by the construction, and four historic sites were recorded. Prepared for LACDPW.

### Alton Parkway Extension Project, Cities of Irvine and Lake Forest, Orange County, CA: 2012

Mr. O'Neil directed and conducted archaeological and paleontological monitoring, archaeological excavation, cultural resource records search, Native American contacts and report writing for this project. Alton Parkway was extended 2.1 miles between the cities of Irvine and Lake Forest. For the portion within the City of Irvine, UltraSystems conducted monitoring and excavation services. One prehistoric site was excavated and reported on; a series of living features were discovered and also reported. The final monitoring report described the paleontological and archaeological findings. A separate technical report on the archaeological excavations was also prepared. Mr. O'Neil directed research into historic and prehistoric background and prepared the final assessment of potential impacts. Prepared for the Orange County Department of Public Works.

### NEPA and CEQA Documentation, Los Angeles Regional Interoperable Communications System (LA-RICS), Los Angeles County, CA: 2011-2014

Mr. O'Neil is part of the UltraSystems team currently preparing technical studies and NEPA and CEQA documentation toward the construction of LA-RICS, an \$800-million emergency communications system due to be operational in 2016. LA-RICS will provide a highly coordinated emergency communications system to all first responders to natural and man-made disasters throughout Los Angeles County. Mr. O'Neil is the cultural and historical resources studies team leader, directing five researchers. These studies include coordination of field visits to all 260-plus locations for an archaeologist and/or an architectural historian with agency escorts to observe and record any onsite prehistoric and historic features, performing records and literature searches at archaeology information centers and local archives, contacting local agencies for historically listed structures and districts, coordinate public notices of the project throughout Los Angeles County, consultation with the NAHC and all local tribal organizations, and direct consultation with the California State Historic Preservation Officer (SHPO). This information was compiled by Mr. O'Neil and is used to prepare FCC historical resource forms which were submitted to the SHPO for review.

### Megan B. Doukakis, M.A.

Archaeological Technician

### Education

- M.A. Public Archaeology, California State University, Northridge, 2012–2018
- B.A., Anthropology, California State University, Long Beach, 2011
- University of California, Los Angeles Pimu Catalina Archaeological Field School, 2010
- International Scholar Laureate Program: Delegation on Anthropology and Archaeology in China,
   2009
- Earthwatch Institute, "Unearthing Mallorca's Past" archaeological excavation, Mallorca, Spain, 2005

### **Professional and Institutional Affiliations**

- Phi Kappa Phi National Honor Society, 2011
- Sigma Alpha Lambda, National Leadership and Honor Organization, 2010
- Society for California Archaeology Membership 2012–2015

### **Professional Experience**

Mrs. Doukakis has worked in the field of cultural resource management for seven years at environmental firms. Before this Mrs. Doukakis had participated in multiple field schools in Southern California and abroad. She has experience in survey, excavation, laboratory work, and information searches. Mrs. Doukakis holds the title of Archaeological Technician at UltraSystems Environmental. Prior to this, she completed a CRM internship at UltraSystems. These positions have provided her with the opportunity to contribute to proposals, final reports, project scheduling, archaeological record searches and paleontological, archaeological and Native American monitor organizing for projects.

### Select project experience

Results of the Condition Assessment, Site Monitoring, and Effects Treatment Plan (CASMET) Marine Corps Base Camp Pendleton, San Diego County, CA

Client: Marine Corps Base Camp Pendleton, Duration: 5/11 to 9/11

Mrs. Doukakis conducted survey and excavation for the USMC Base Camp Pendleton condition assessment project. Areas were tested around Camp Pendleton for the presence and condition of cultural material previously recorded. She also conducted laboratory work and curation for the material collected within excavations. Mrs. Doukakis contributed to the final report with background records searches and prehistoric and historic background writing for the report.

Archaeological Excavation Results Report for the Alton Parkway Extension Project, Orange County, CA

Client: Orange County Department of Public Works; Contract: \$357,170, 10/10 to 6/12

Mrs. Doukakis participated in the Alton Parkway project, City of Irvine, Orange County, CA. She was responsible for cleaning and cataloging the artifacts recovered from the excavation and surface collections. She also contributed to the final report by compiling the historical background information.

### Identification and Evaluation of Historic Properties ADA Wheelchair Access Ramp Improvement Project, City of Lake Forest, Orange County, CA

Client: City of Lake Forest/Penco, Contract: \$2,981.62, Duration: 6/12 to 7/12

Mrs. Doukakis contributed to the cultural resource records search, field survey, Native American contacts and report writing for this project. This residential area required wheelchair access ramps on every corner in this neighborhood. An assessment of the possible cultural resources that may be affected with this construction was made for the City of Lake Forest. Mrs. Doukakis contributed the historic and prehistoric background, and the assessment of the possible resources in the area.

### Tenaska Solar Projects Imperial Solar Energy Center-South; Imperial Solar Energy Center-West; and Wistaria Ranch, Imperial County, CA

Client: Tenaska/CSOLAR Development, Contract: \$3,441,809, 10/13 to 8/15.

Mrs. Doukakis conducted Native American contacts for field monitoring, coordinated with subcontractors to initiate cultural and paleontological field surveys, for the several solar energy projects being handled by UltraSystems Environmental in the El Centro area, Imperial County, CA. She contributed different parts of the survey report and monitoring program documents, including historic and prehistoric background, editorial review. At ISEC- West, Mrs. Doukakis was responsible for contacting and organizing Tribal monitors for this project. She contacted tribal organizations and inquired about their interest in providing tribal monitors for this project. directly organized with Native American groups to sign agreements and fill out tax paperwork. She was also responsible for organizing and keeping track of and gathering field log from monitors from six tribal groups. She also recovered previously recorded artifacts in the field before the start of the project.

### NEPA and CEQA Documentation, Los Angeles Regional Interoperable Communications System -Long Term Evolution, Los Angeles County, CA

Client: LARICS Joint Powers Authority, Contract: \$3,051,312, 1/12 to 1/15.

UltraSystems' team prepared technical studies and NEPA and CEQA documentation toward the construction of LA-RICS-LTE, an \$800-million emergency communications system that will provide a highly coordinated emergency communications system to all first-responders to natural and man-made disasters throughout Los Angeles County. For this project Mrs. Doukakis conducted record searches at the South Central Coastal Information Center for the Department of Commerce on over 300 project sites throughout the County of Los Angeles. She helped prepare letters to the NAHC and tribal organizations associated with the project area. Mrs. Doukakis contributed to contacting, organizing, and scheduling architectural historians to conduct historical research around the project areas. Letters were written for contact to local agencies and cities. A public notice was constructed and published in three local newspapers. Mrs. Doukakis also constructed hundreds of Federal Communications Commission 620 and 621 forms for submission to California State Historic Preservation Office.

### Newton Canyon Monitoring Project, CA

Client: County of Los Angeles Department of Public Works, Contract: \$2,930.00, Duration: 7/13 to 12/13

Mrs. Doukakis was an archaeological monitor for this project. She monitored all ground disturbing activities as well as lightly surveying the area for cultural material. Mrs. Doukakis also conducted the records center research at the South Central Coastal Information Center at CSUF. Through email, letter, and telephone correspondence, Mrs. Doukakis contacted the NAHC and associated tribal groups.

### **ATTACHMENT C**

## NATIVE AMERICAN HERITAGE COMMISSION RECORDS SEARCH



September 28, 2023

Government Program Analyst Native American Heritage Commission 1550 Harbor Blvd., Suite 100 West Sacramento, California 95691

Subject: Cultural Resources Inventory Study, Initial Study/Mitigated Negative Declaration and Technical Studies for the proposed Fontana Civic Center Expansion Project, Fontana, San Bernardino County, California. UltraSystems Environmental Project No. 7230.

Dear NAHC Staff,

UltraSystems Environmental, Inc. (UEI) has been contracted by the City of Fontana Planning Department to conduct a Cultural Resources Inventory Study in support of the Fontana Civic Center Expansion Project (Project). The Project consists of a proposed expansion of the Civic Center in the city of Fontana, San Bernardino County, California. UltraSystems will conduct a cultural resources study to evaluate the potential presence of prehistoric and historic resources within the project boundary. I am requesting a Native American contact list of interested tribes, organizations and individuals in the general Project area, and a search of the Sacred Lands File for potential traditional cultural sites.

The existing Civic Center is comprised of four buildings (City Hall, Administration, Annex, and Police). The proposed Project project only involves the City Hall and Annex buildings. No changes to the Administration and Police buildings are proposed. In order to facilitate the Civic Center Expansion the existing City Hall building which comprises 31,500 square feet and the Annex building which comprises about 13,500 square feet will be demolished. The new proposed City Hall building will be three stories with parking for 150 vehicles located on the first floor. It will include approximately 30,000 square feet of office space. The new proposed Annex building will be two stories with parking for 65 vehicles located on the first floor. The second floor will comprise about 30,000 square feet of office area. The existing surface parking area will be reconfigured to accommodate the new footprints of the two buildings. The proposed project will also include minor landscaping improvements and may modify some current driveway approaches to work with the proposed parking garage. Solar panel canopies are to remain in place.

The Project is located in the central portion of the city of Fontana, and is specifically located at 8353 Sierra Avenue, on the east side of Sierra Avenue between Seville Avenue on the south and Upland Avenue on the north. This may be seen on the Fontana, Calif, USGS topographical quadrangles, Range 06 West, Township 01 South, in the SW ¼ of the NW ¼ of Section 8. The subject property is bordered to the south by a library, amphitheater, park and fitness center, east by single family residences, north by single family residences and commercial businesses, and to the west by a church, nursery school and office buildings. This is shown on the attached map and the Project area is depicted with a one-half mile buffer zone.

If you require additional information or have any questions, please contact me.

Thank you for your help.

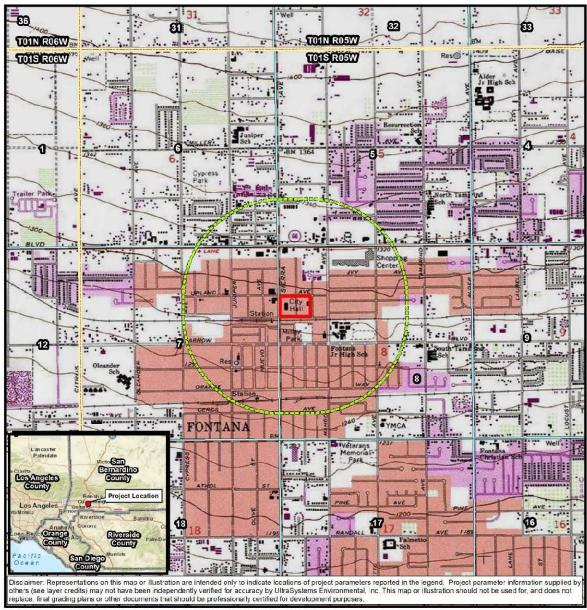
Sincerely,

Stephen O'Neil, M.A., RPA Cultural Resources Manager soneil@ultrasystems.com Corporate Office – Orange County

Steph O'del

16431 Scientific Way Irvine, CA 92618-7443

Telephone: 949.788.4900, ext. 276 Facsimile: 949.788.4901 Website: www.ultrasystems.com



Path: VGissvr/gis/Projects/Y230\_Fontana\_Cvic/CenterExpansion\_ISMND/MXDs/Y230\_CCE\_4\_5\_Topo\_2023\_09\_27 mxd
Service Layer Credits: Sources: Esri, HERE, Garmin, USGS, Internap, INCREMENT F, NRCan, Esri Japan, METI, Esri China (Hong Kong), Esri Korea, Esri (Thailand), NGCC
(c) OpenStreetMap contributions, and the GIS User Community, Sources, Esri, HERE, Garmin, Internae, Increment P Corp., GEBCO, USGS, FAO, NPS, NRCAN, GeoBase,
IGN, Kadaster NI, Ordnance Survey, Esri Japan, METI, Esri China (Hong Kong), (c) OpenStreetMap contributions, and the GIS User Community, Copyright:© 2013 National
Geographic Society, Houbed; CA Dept. of Conservation, May 2019; UltraSystems Environmental, Inc., 2023.

September 27, 2023



#### Fontana Civic Center Expansion

Topographic Map USGS Quadrangle: Fontana Township: 1S Range: 5W Section: 8





November 21, 2023

Charles Alvarez, Chairperson Gabrielino-Tongva Tribe 23454 Vanowen Street West Hills, CA, 91307

Subject: Cultural Resources Inventory Study, Initial Study/Mitigated Negative Declaration and Technical Studies for the proposed Fontana Civic Center Expansion Project, Fontana, San Bernardino County, California. UltraSystems Environmental Project No. 7230.

Chairperson Alvarez,

UltraSystems Environmental, Inc. (UEI) has been contracted by the City of Fontana Planning Department to conduct a Cultural Resources Inventory Study in support of the Fontana Civic Center Expansion Project (Project). The Project consists of a proposed expansion of the Civic Center in the city of Fontana, San Bernardino County, California. UltraSystems is conducting a cultural resources assessment and records search to evaluate the potential presence of prehistoric and historic resources within the project boundary.

The existing Civic Center is comprised of four buildings (City Hall, Administration, Annex, and Police). The proposed Project project only involves the City Hall and Annex buildings. No changes to the Administration and Police buildings are proposed. In order to facilitate the Civic Center Expansion the existing City Hall building which comprises 31,500 square feet and the Annex building which comprises about 13,500 square feet will be demolished. The new proposed City Hall building will be three stories with parking for 150 vehicles located on the first floor. It will include approximately 30,000 square feet of office space. The new proposed Annex building will be two stories with parking for 65 vehicles located on the first floor. The second floor will comprise about 30,000 square feet of office area. The existing surface parking area will be reconfigured to accommodate the new footprints of the two buildings. The proposed project will also include minor landscaping improvements and may modify some current driveway approaches to work with the proposed parking garage. Solar panel canopies are to remain in place.

As part of the cultural resources study for the Project, I am writing to request your input on potential Native American resources in or near the Area of Potential Effect (APE). In a letter dated November 20, 2023, the Native American Heritage Commission stated: "A record search of the Native American Heritage Commission (NAHC) Sacred Lands File (SLF) was completed for the information you have submitted for the above referenced project. The results were negative [emphasis in the original]." The Commission recommended that local Native American individuals and organizations be contacted for further information, including the Gabrielino-Tongva Tribe.

The Project is located in the central portion of the city of Fontana, and is specifically located at 8353 Sierra Avenue, on the east side of Sierra Avenue between Seville Avenue on the south and Upland Avenue on the north. This may be seen on the Fontana, Calif, USGS topographical quadrangles, Range 06 West, Township 01 South, in the SW ¼ of the NW ¼ of Section 8. The subject property is bordered to the south by a library, amphitheater, park and fitness center, east by single family residences, north by single family residences and commercial businesses, and to the west by a church, nursery school and office buildings. This is shown on the attached map and the Project area is depicted with a one-half mile buffer zone.

If you require additional information or have any questions, please contact me.

Thank you for your help.

Respectfully yours,

Stephen O'Neil, M.A., RPA Cultural Resources Manager soneil@ultrasystems.com

Corporate Office – Orange County 16431 Scientific Way Irvine, CA 92618-7443 Telephone: 949-788-4900, ext. 276

Telephone: 949.788.4900, ext. 276 Facsimile: 949.788.4901 Website: www.ultrasystems.com Fontana Civic Center, City of Fontana, San Bernardino County, California. [UEI #7230] Native American Contact Log

	Native American Contact Log						
Name	Tribe/Affiliati on	Letter Contacts	E-mail Contacts	Telepho ne Contacts	Comments		
Cameron Vela, Asst. Government Program Analyst	Native American Heritage Commission	N/A	September 28, 2023; November 8, 2023; November 20, 2023	N/A	Request for Sacred Lands File search and local Native American representatives contact information. Response received November 21, 2023.		
Patricia Garcia- Plotkin, Director of Historic Preservation	Agua Caliente Band of Cahuilla Indians	November 21, 2023	November 21, 2023	December 6, 2023	Letter and email describing project and requesting input on concerns was sent November 21, 2023. A phone call was made on December 6, 2023, and the Director indicated that the tribe has no concerns with the project and UEI should be receiving a letter response from them shortly.		
Amada Vance, Chairperson	Augustine Band of Cahuilla Indians	November 21, 2023	November 21, 2023	N/A	Letter and email describing project and requesting input on concerns was sent November 21, 2023. An email response was received on November 22, 2023 from Ana Rios, Administrative Assistant, with an attached letter signed by Geramy Martin, Tribal Secretary. The letter indicated that the tribe is unaware of specific cultural resources that may be affected by the proposed project but in the event that any cultural resources are discovered during development to contact the tribe. A subsequent email response was received on November 30, 2023 from Ana Rios with a letter attached from Germany Martin; these were copies of the earlier correspondence from November 22, 2023. Mr. O'Neil responded on November 30, 2023 indicating that this response had been received and will		

Name	Tribe/Affiliati on	Letter Contacts	E-mail Contacts	Telepho ne Contacts	Comments
Doug Welmas, Chairperson	Cabazon Band of Mission Indians	November 21, 2023	November 21, 2023	December 6, 2023	be included in the Cultural Resources Report.  Letter and email describing project and requesting input on concerns was sent November 21, 2023. A phone call was made on December 6, 2023, there was no answer and a message was left. No
Anthony Madrigal, Tribal Historic Preservation Officer	Cahuilla Band of Indians	November 21, 2023	November 21, 2023	N/A	response to date.  Letter and email describing project and requesting input on concerns was sent November 21, 2023. See the response from Ms. Gregory below.
Daniel Salgado, Chairperson	Cahuilla Band of Indians	November 21, 2023	November 21, 2023	N/A	Letter and email describing project and requesting input on concerns was sent November 21, 2023. See the response from Ms. Gregory below.
BobbyRay Esparza, Cultural Director	Cahuilla Band of Indians	November 21, 2023	November 21, 2023	N/A	Letter and email describing project and requesting input on concerns was sent November 21, 2023. An email response was received on November 29, 2023 from Lorrie Gregory, Cultural Resources Coordinator, indicating that the tribe is unaware of any existing cultural resources in the project vicinity but that since the project area is within the Cahuilla traditional land use, they request that UEI provide any cultural materials for review. Ms. Doukakis responded on December 4, 2023 indicating that the City of Fontana will engage in AB 52 consultation for this project and the tribe can request a copy of the report at that time.

N	TD:] / A CC:]: - :	T - 44 .	F '1	T-1- 1	C
Name	Tribe/Affiliati on	Letter Contacts	E-mail Contacts	Telepho ne Contacts	Comments
Andrew Salas, Chairperson	Gabrieleno Band of Mission Indians - Kizh Nation	November 21, 2023	November 21, 2023	N/A	Letter and email describing project and requesting input on concerns was sent November 21, 2023. An email response was received on the same day from Brandy Salas, Admin Specialist for the tribe asking for the lead agencies contact information. This information was provided on November 22, 2023. No further response to date.
Christina Swindall Martinez, Secretary	Gabrieleno Band of Mission Indians – Kizh Nation	November 21, 2023	November 21, 2023	N/A	Letter and email describing project and requesting input on concerns was sent November 21, 2023 An email response was received on the same day from Brandy Salas – see above.
Anthony Morales, Chairperson	Gabrieleno / Tongva San Gabriel Band of Mission Indians	November 21, 2023	November 21, 2023	December 6, 2023	Letter and email describing project and requesting input on concerns was sent November 21, 2023. A phone call was made on December 6, 2023, there was no answer and a message was left. No response to date.
Sandonne Goad, Chairperson	Gabrieleno / Tongva Nation	November 21, 2023	November 21, 2023	December 6, 2023	Letter and email Letter and email describing project and requesting input on concerns was sent November 21, 2023. A phone call was made on December 6, 2023, there was no answer and a message was left. No response to date.
Christina Conley, Cultural Resources Administrator	Gabrielino Tongva Indians of California Tribal Council	November 21, 2023	November 21, 2023	December 6, 2023	Letter and email describing project and requesting input on concerns was sent November 21, 2023. A phone call was made on December 6, 2023; there was no answer and a message was left. Ms. Conley returned our call the same day and indicated that the tribe would defer any

Name	Tribe/Affiliati on	Letter Contacts	E-mail Contacts	Telepho ne Contacts	Comments
					comment to the Gabrieleno / Tongva Nation, Sandonne Goad's group.
Robert Dorame, Chairperson	Gabrielino Tongva Indians of California Tribal Council	November 21, 2023	November 21, 2023	N/A	Letter and email describing project and requesting input on concerns was sent November 21, 2023. See the response above from Ms. Conley.
Sam Dunlap, Cultural Resource Director	Gabrieleno- Tongva Tribe	November 21, 2023	November 21, 2023	December 6, 2023	Letter and email describing project and requesting input on concerns was sent November 21, 2023. A phone call was made on December 6, 2023, there was no answer and a message was left. No response to date.
Charles Alvarez, Chairperson	Gabrieleno- Tongva Tribe	November 21, 2023	November 21, 2023	December 6, 2023	Letter and email describing project and requesting input on concerns was sent November 21, 2023. A phone call was made on December 6, 2023, the phone line was disconnected so no message was left. No response to date.
Ray Chapparosa, Chairperson	Los Coyotes Band of Cahuilla and Cupeno Indians	November 21, 2023	November 21, 2023	N/A	Letter and email describing project and requesting input on concerns was sent November 21, 2023. An email response was received on November 28, 2023 from Dorothy Willis indicating that the tribe would defer to local tribes due to the project location.
Ann Brierty, THPO	Morongo Band of Mission Indians	November 21, 2023	November 21, 2023	December 6, 2023	Letter and email describing project and requesting input on concerns was sent November 21, 2023. A phone call was made on December 6, 2023, there was no answer and a message was left. No response to date.

B.T	m 11 /4 cc11 11	Y 4.	F	m l ?	
Name	Tribe/Affiliati on	Letter Contacts	E-mail Contacts	Telepho ne Contacts	Comments
Robert Martin, Chairperson	Morongo Band of Mission Indians	November 21, 2023	November 21, 2023	December 6, 2023	Letter and email describing project and requesting input on concerns was sent November 21, 2023. A phone call was made on December 6, 2023, and because the call would not go through, no message could be left. No response to date.
Shasta Gaughen, Tribal Historic Preservation Officer	Pala Band of Mission Indians	November 21, 2023	November 21, 2023	December 6, 2023	Letter and email describing project and requesting input on concerns was sent November 21, 2023. A phone call was made on December 6, 2023, there was no answer and a message was left. The message indicated that Ms. Gaughen would be out of town until December 8, 2023. No response to date.
Alex Wallick, Assistant THPO	Pala Band of Mission Indians	November 21, 2023	November 21, 2023	December 6, 2023	Letter and email describing project and requesting input on concerns was sent November 21, 2023. A phone call was made on December 6, 2023, there was no answer and a message was left. No response to date.
Steve Bodmer, General Counsel for Pechanga Band of Indians	Pechanga Band of Indians	November 21, 2023	November 21, 2023	December 6, 2023	Letter and email describing project and requesting input on concerns was sent November 21, 2023. A phone call was made on December 6, 2023, and the tribal receptionist (Jessica) indicated that Mr. Bodmer is unavailable and a message was left with the receptionist. No response to date.
Tuba Ebru Ozdul, Pechanga Cultural Analyst	Pechanga Band of Indians	November 21, 2023	November 21, 2023	December 6, 2023	Letter and email describing project and requesting input on concerns was sent November 21, 2023. A phone call was made on December 6, 2023, there was no answer and a

Name	Tribe/Affiliati on	Letter Contacts	E-mail Contacts	Telepho ne Contacts	Comments
					message was left. No response to date.
Jill McCormick, Historic Preservation Officer	Quechan Tribe of the Fort Yuma Reservation	November 21, 2023	November 21, 2023	December 6, 2023	Letter and email describing project and requesting input on concerns was sent November 21, 2023. A phone call was made on December 6, 2023, there was no answer and no ability to leave a message as the mailbox is full. See response from Acting Chairman Scott below.
Manfred Scott, Acting Chairman – Kw'ts'an Cultural Committee	Quechan Tribe of the Fort Yuma Reservation	November 21, 2023	November 21, 2023	December 6, 2023	Letter and email describing project and requesting input on concerns was sent November 21, 2023 A phone call was made on December 6, 2023, and the Acting Chairman indicated that the tribe has no concern or comment on the project and defer to closer tribes.
Jordan Joaquin, President, Quechan Tribal Council	Quechan Tribe of the Fort Yuma Reservation	November 21, 2023	November 21, 2023	December 6, 2023	Letter and email describing project and requesting input on concerns was sent November 21, 2023. A phone call was made on December 6, 2023, and the tribal receptionist forwarded our call to the President's assistant, Sophia Perez. There was no answer and a message was left. See response from Acting Chairman Scott above.
John Gomez, Environmenta I Coordinator	Ramona Band of Cahuilla	November 21, 2023	November 21, 2023	December 6, 2023	Letter and email describing project and requesting input on concerns was sent November 21, 2023. A phone call was made on December 6, 2023, there was no answer and a message was left. An email response was received the same day from Deneen Pelton, Cultural Resources Department Coordinator indicating that the project location is not within the

Name	Tribe/Affiliati on	Letter Contacts	E-mail Contacts	Telepho ne Contacts	Comments
					Band's specific Area of Historic Interest (AHI) and they recommend we contact a Tribe that is closer to the project and may have pertinent information.
Joseph Hamilton, Chairperson	Ramona Band of Cahuilla	November 21, 2023	November 21, 2023	N/A	Letter and email describing project and requesting input on concerns was sent November 21, 2023. An email response was received on December 6, 2023 from Deneen Pelton, Cultural Resources Department Coordinator - see above.
Denise Turner Walsh, Attorney General	Rincon Band of Luiseño Indians	November 21, 2023	November 21, 2023	December 6, 2023	Letter and email describing project and requesting input on concerns was sent November 21, 2023. A phone call was made on December 6, 2023 and Ms. Walsh indicated that she would contact the THPO and get back to us. Ms. Doukakis was copied on an email from Ms. Walsh on the same day to Ms. Madrigal describing UEI's phone call and asking her to advise. An email response was received the same day from Deneen Pelton, Cultural Resources Department Coordinator – see above.
Joseph Linton, Tribal Council / Cultural Committee Member	Rincon Band of Luiseño Indians	November 21, 2023	November 21, 2023	N/A	Letter and email describing project and requesting input on concerns was sent November 21, 2023. An email response was received on December 6, 2023 from Deneen Pelton, Cultural Resources Department Coordinator – see above.
Cheryl Madrigal Cultural Resources Manager / Tribal Historic	Rincon Band of Luiseño Indians	November 21, 2023	November 21, 2023	December 6, 2023	Letter and email describing project and requesting input on concerns was sent November 21, 2023. Email response was received on December 6, 2023 indicating that the tribe will review our

Name	Tribe/Affiliati	Letter	E-mail	Tolopho	Comments
Name	on	Contacts	Contacts	Telepho ne	Comments
	OII	Contacts	Contacts	Contacts	
				Contacts	
Preservation Officer	Di Di di	N. I	N	N/A	request and get back to us. An email response was received the same day from Deneen Pelton, Cultural Resources Department Coordinator – see above.
Laurie Gonzales, Tribal Council / Culture Committee Member	Rincon Band of Luiseño Indians	November 21, 2023	November 21, 2023	N/A	Letter and email describing project and requesting input on concerns was sent November 21, 2023. An email response was received on December 6, 2023 from Deneen Pelton, Cultural Resources Department Coordinator indicating that the project location is not within the Band's specific Area of Historic Interest (AHI) and they recommend we contact a Tribe that is closer to the project and may have pertinent information.
Alexandra McCleary, Cultural Lands Manager	San Manuel Band of Mission Indians	November 21, 2023	November 21, 2023	N/A	Letter and email describing project and requesting input on concerns was sent November 21, 2023. An email response was received on November 30, 2023 from Eunice Ambriz, Cultural Resources Technician for the tribe indicating that the proposed project area is not sensitive for cultural resources but that it is located within Serrano Ancestral Territory and the tribe wishes to engage in government-to-government consultation pursuant to AB 52.
Lovina Redner, Tribal Chair	Santa Rosa Band of Mission Indians	November 21, 2023	November 21, 2023	December 6, 2023	Letter and email describing project and requesting input on concerns was sent November 21, 2023. A phone call was made on December 6, 2023, there was no answer and a message was left on the receptionist's voicemail. No response to date.

B.T.	m :1 /4 ((:1):	7	I	m l l	
Name	Tribe/Affiliati on	Letter Contacts	E-mail Contacts	Telepho ne Contacts	Comments
Mark Cochrane, Co- Chairperson	Serrano Nation of Mission Indians	November 21, 2023	November 21, 2023	December 6, 2023	Letter and email describing project and requesting input on concerns was sent November 21, 2023. A phone call was made on December 6, 2023, there was no answer and message was left. Mr Cochrane returned our call on the same day and indicated that the tribe would like to be notified if resources were found during ground disturbance activities.
Wayne Walker, Co- Chairperson	Serrano Nation of Mission Indians	November 21, 2023	November 21, 2023	December 6, 2023	Letter and email describing project and requesting input on concerns was sent November 21, 2023. A phone call was made on December 6, 2023, there was no answer and message was left. See response from Co-Chairperson Cochrane above.
Joseph Ontiveros, Tribal Historic Preservation Officer	Soboba Band of Luiseño Indians	November 21, 2023	November 21, 2023	December 6, 2023	Letter and email describing project and requesting input on concerns was sent November 21, 2023. A phone call was made on December 6, 2023, Mr. Ontiveros indicated that the tribe would defer to San Manuel.
Jessica Valdez, Cultural Resource Specialist	Soboba Band of Luiseño Indians	November 21, 2023	November 21, 2023	N/A	Letter and email describing project and requesting input on concerns was sent November 21, 2023. See response from Mr. Ontiveros above.
Gary Resvaloso, TM MLD	Torres-Martinez Desert Cahuilla Indians	November 21, 2023	November 21, 2023	December 6, 2023	Letter and email describing project and requesting input on concerns was sent November 21, 2023. An email response was received on the same day from Mr. Resvaloso asking Mr. Becerra to follow up with UEI. A phone call was made on December 6, 2023; there was no answer and a

B.T.	m :1 /ACC:1: .:	<b>.</b>	n :1	m 1 1	
Name	Tribe/Affiliati	Letter	E-mail	Telepho	Comments
	on	Contacts	Contacts	ne	
				Contacts	
					message was left. Mr. Resvaloso returned our call on the same day indicating that the Cultural Committee meets on Thursday and we should receive a response after that. He also indicated that Fontana is outside of the prehistoric settlement patterns of the tribe and they may defer to the San Manuel or Soboba tribes.
Alesia Reed, Cultural Committee Chairwoman	Torres-Martinez Desert Cahuilla Indians	November 21, 2023	November 21, 2023	December 6, 2023	Letter and email describing project and requesting input on concerns was sent November 21, 2023. In a call to Chairwomen Reed, the tribal receptionist indicated that the Chairwoman does not work in the office and the way to contact her is through email. See response from Mr. Resvaloso above.
Thomas Tortez, Chairperson	Torres-Martinez Desert Cahuilla Indians	November 21, 2023	November 21, 2023	December 6, 2023	Letter and email describing project and requesting input on concerns was sent November 21, 2023. The email was undeliverable. In a call to Chairperson Tortez, the tribal receptionist indicated that the Chairperson was at a conference. See response from Mr. Resvaloso above.
Abraham Becerra, Cultural Coordinator	Torres-Martinez Desert Cahuilla Indians	November 21, 2023	November 21, 2023	December 6, 2023	Letter and email describing project and requesting input on concerns was sent November 21, 2023. A phone call was made on December 6, 2023, the tribal receptionist forwarded our call to Mr. Becerra's phone line. The line continued to ring with no ability to leave a message. In a call back to the tribal receptionist, she indicated that Mr. Becerra may be on the other line. She checked and indicated that Mr. Becerra was not in the

Name	Tribe/Affiliati on	Letter Contacts	E-mail Contacts	Telepho ne Contacts	Comments
					office. See response from Mr. Resvaloso above.
Mary Belardo, Cultural Committee Vice-Chair	Torres-Martinez Desert Cahuilla Indians	November 21, 2023	November 21, 2023	December 6, 2023	Letter and email describing project and requesting input on concerns was sent November 21, 2023. An email response was received on the same day from Vice-Chair Belardo indicating that she was forwarding our letter to Mr. Becerra for response. In a call to the Vice-Chair, the tribal receptionist indicated that the Vice -Chair was not in the office and would be back the following day. See response from Mr. Resvaloso above.

From: Anadalia Rios <ARios@augustinetribe.com>
Sent: Wednesday, November 22, 2023 8:30 AM
To: Megan Black <mblack@ultrasystems.com>
Cc: Steve Oneil <soneil@ultrasystems.com>

Subject: RE: Project 7214 - Cultural Resources Inventory, Fontana Civic Center Expansion Project,

San Bernardino County, California

Hello,

Please see the attached cultural resource response letters.

### Thank you,



Ana Rios

**Administrative Assistant** 

Augustine Band of Cahuilla Indians

Office: (760) 398-4722 Ext 7498

Cell: (760) 450-3883

Email: ARios@augustinetribe.com Website: augustinetribe-nsn.gov



AUGUSTINE BAND OF CAHUILLA INDIANS

84-481 Avenue 54, Coachella CA 92236
Telephone: (760) 398-4722
Fax (760) 369-7161
Tribal Chairperson: Amanda Vance
Tribal Vice-Chairperson: Victoria Martin
Tribal Secretary: Geramy Martin

Date: 11/22/2023

Dear: Stephen O'Neil, M.A., RPA Cultural Resources Manager

**SUBJECT**: Cultural Resources Inventory Study, Initial Study/Mitigated Negative Declaration and Technical Studies for the proposed Fontana Civic Center Expansion Project, Fontana, San Bernardino County, California. Ultra-Systems Environmental Project No. 7230.

Thank you for the opportunity to offer input concerning the development of the above-identified project. We appreciate your sensitivity to the cultural resources that may be impacted by your project and the importance of these cultural resources to the Native American peoples that have occupied the land surrounding the area of your project for thousands of years. Unfortunately, increased development and lack of sensitivity to cultural resources have resulted in many significant cultural resources being destroyed or substantially altered and impacted. Your invitation to consult on this project is greatly appreciated.

At this time, we are unaware of specific cultural resources that may be affected by the proposed project, however, in the event, you should discover any cultural resources during the development of this project please contact our office immediately for further evaluation.

Very truly yours,

Geramy Martin

Geramy Martin, Tribal Secretary Augustine Band of Cahuilla Indians 
 From:
 Megan Black

 To:
 Anadalia Rios

 Cc:
 Steve Oneil

Subject: Project 7214 - Cultural Resources Inventory, Fontana Civic Center Expansion Project, San Bernardino County,

California

Date: Wednesday, November 22, 2023 8:33:00 AM Attachments: image@1.ipg

image002.png image003.png image004.png image005.png

Good morning Me. Rios,

Thank you for providing the tribes response. We will include it in our Cultural Resources report.

Best regards,

Mcgan Black Doukakis | Assistant Project Archaeologist | M.A.

UltraSystems Environmental | WBE/DBE/SBE/WOSB

16431 Scientific Way Irvine, CA 92618 Office **949.788.4900 Ext. 228** Fax 949.788.4901

Cell 310.850.8127

Please note that I am working remotely. I can best be reached via email or cell.

From: Anadalia Rios <ARios@augustinetribe.com>
Sent: Wednesday, November 22, 2023 8:30 AM
To: Megan Black <mblack@ultrasystems.com>
Cc: Steve Oneil <soneil@ultrasystems.com>

Subject: RE: Project 7214 - Cultural Resources Inventory, Fontana Civic Center Expansion Project,

San Bernardino County, California

Hello,

Please see the attached cultural resource response letters.

Thank you,



Ana Rios

**Administrative Assistant** 

Augustine Band of Cahuilla Indians

Office: (760) 398-4722 Ext 7498

Cell: (760) 450-3883

Email: ARios@augustinetribe.com Website: augustinetribe-nsn.gov



AUGUSTINE BAND OF CAHUILLA INDIANS

84-481 Avenue 54, Coachella CA 92236
Telephone: (760) 398-4722
Fax (760) 369-7161
Tribal Chairperson: Amanda Vance
Tribal Vice-Chairperson: Victoria Martin
Tribal Secretary: Geramy Martin

Date: 11/29/2023

Dear: Stephen O'Neil, M.A., RPA Cultural Resources Manager

**SUBJECT**: Cultural Resources Inventory Study, Initial Study/Mitigated Negative Declaration and Technocal Studies for the proposed Fontana Civic Center Expansion Project, Fontana, San Bernardino County, California. Ultra-System Environmental Project No. 7230.

Thank you for the opportunity to offer input concerning the development of the above-identified project. We appreciate your sensitivity to the cultural resources that may be impacted by your project and the importance of these cultural resources to the Native American peoples that have occupied the land surrounding the area of your project for thousands of years. Unfortunately, increased development and lack of sensitivity to cultural resources have resulted in many significant cultural resources being destroyed or substantially altered and impacted. Your invitation to consult on this project is greatly appreciated.

At this time, we are unaware of specific cultural resources that may be affected by the proposed project, however, in the event, you should discover any cultural resources during the development of this project please contact our office immediately for further evaluation.

Very truly yours,

Geramy Martin

Geramy Martin, Tribal Secretary Augustine Band of Cahuilla Indians From: Steve Oneil

Anadalia Rios; Megan Black

Subject: RE: Project 7214 - Cultural Resources Inventory, Fontana Civic Center Expansion Project, San Bernardino County,

California

Date: Wednesday, November 22, 2023 8:36:18 AM Attachments:

image001.jpg image002.pnq

image003.png image004.png image005.png image006.png

Good morning Ms. Rios,

Thank you for your email and letter from Geramy Martin on behalf of the Augustine Band of Cahuilla Indians concerning the Fontana Civic Center project. Your letter and request to be contacted if there are cultural resource finds during construction will be included in the cultural resources report being prepared.

Respectfully yours,

# Stephen O'Neil | Cultural Resources Manager | M.A./RPA

# UltraSystems Environmental | WBE/DBE/SBE/WOSB

16431 Scientific Way Irvine, CA 92618

Office 949.788.4900 ext. 276

Fax 949.788.4901 Cell 949.677.2391

From: Lorrie Gregory < LGregory@cahuilla-nsn.gov> Sent: Wednesday, November 29, 2023 11:02 AM To: Megan Black < mblack@ultrasystems.com> Cc: BobbyRay Esparza <besparza@cahuilla-nsn.gov>

Subject: Fontana Civic Center Expansion Project, City of Fontana

Good morning.

Thank you for reaching out to the Cahuilla Band of Indians concerning the Fontana Civic Center Expansion Project. We are unaware of any existing cultural resources in the project vicinity. However, since this area is within Cahuilla traditional land use, we request that you send over any cultural materials for review. Thank you.

Respectfully,

**Lorrie Gregory Cultural Resource Coordinator** Cahuilla Band of Indians Phone: 1 (760) 315-6839

Email: lgregory@cahuilla-nsn.gov

From: Megan Black <mblack@ultrasystems.com>
Sent: Monday, December 4, 2023 12:34 PM
To: Lorrie Gregory <LGregory@cahuilla-nsn.gov>
Cc: BobbyRay Esparza <br/>
<br/>
besparza@cahuilla-nsn.gov>

Subject: 7230- Fontana Civic Center Expansion Project, City of Fontana

Good morning Ms. Gregory,

Thank you for providing the tribes response. They will be included in the Cultural Resources Report. As our research is not completed and our report has not been prepared we have nothing to provide to you today. The City of Fontana will engage in AB 52 consultation for this project and the tribe can request a copy of our report at that time.

Best regards,

Mcgan Black Doukakis | Assistant Project Archaeologist | M.A.

UltraSystems Environmental | WBE/DBE/SBE/WOSB 16431 Scientific Way Irvine, CA 92618 Office 949.788.4900 Ext. 228 Fax 949.788.4901

Office **949.788.4900** Ext. **228** Fax 949.788.4901 Cell 310.850.8127

Please note that I am working remotely. I can best be reached via email or cell.

 From:
 Lorrie Gregory

 To:
 Megan Black

 Cc:
 BobbyRay Esparza

Subject: Re: 7230- Fontana Civic Center Expansion Project, City of Fontana

Date: Monday, December 4, 2023 3:28:32 PM

Attachments: image001.ipg

Sounds good,

Thank you for your speedy response.

Respectfully,

Lorrie Gregory Cultural Resource Coordinator Cahuilla Band of Indians Phone: 1 (760) 315-6839

Email: lgregory@cahuilla-nsn.gov

From: Gabrieleno Administration <admin@gabrielenoindians.org>

**Sent:** Tuesday, November 21, 2023 3:27 PM **To:** Megan Black <mblack@ultrasystems.com>

Subject: Re: Project 7214 - Cultural Resources Inventory, Fontana Civic Center Expansion Project,

San Bernardino County, California

Hello Megan

Can you please provide the lead agencies contact information.

Thank you

Brandy Salas Admin Specialist Gabricleno Band of Mission Indians - Kizh Nation PO Box 393 Covina, CA 91723 Office: 844-390-0787

website: www.gabrielenoindians.org



The region where Gabrieleño culture thrived for more than eight centuries encompassed most of Los Angeles County, more than half of Orange County and portions of Riverside and San Bernardino counties. It was the labor of the Gabrieleño who built the missions, ranchos and the pueblos of Los Angeles. They were trained in the trades, and they did the construction and maintenance, as well as the farming and managing of herds of livestock. "The Gabrieleño are the ones who did all this work, and they really are the foundation of the early economy of the Los Angeles area". "That's a contribution that Los Angeles has not recognized—the fact that in its early decades, without the Gabrieleño, the community simply would not have survived."

From: Megan Black

To: Gabrieleno Administration

Cc: Steve Oneil

Project 7214 - Cultural Resources Inventory, Fontana Civic Center Expansion Project, San Bernardino County, California Subject:

Date: Wednesday, November 22, 2023 11:30:00 AM

Attachments: image001.ipg

Thank you for responding Brandy. The lead agency for this project is the City of Fontana and the direct contact is indicated below. Ms. Leung should be contacting you shortly.

## Rina Leung

Senior Planner • Planning

rleung@fontanaca.gov • Office: (909) 350 6566

Best regards,

Megan Black Doukakis | Assistant Project Archaeologist | M.A.

# UltraSystems Environmental | WBE/DBE/SBE/WOSB

16431 Scientific Way Irvine, CA 92618 Office **949.788.4900 Ext. 228** Fax 949.788.4901 Cell 310.850.8127

Please note that I am working remotely. I can best be reached via email or cell.

From: Dorothy Willis <dwillis@loscoyotesband.org>

Sent: Tuesday, November 28, 2023 2:58 PM To: Megan Black <mblack@ultrasystems.com>

Subject: RE: Project 7214 - Cultural Resources Inventory, Fontana Civic Center Expansion Project,

San Bernardino County, California

## Megan,

I have received, reviewed, and logged. Due to the project location, the tribe will defer to the local tribe.

Thank you, **Dorothy Willis** 

Los Coyotes Band of Indians

 From:
 Megan Black

 To:
 "Dorothy Willis"

Cc: Steve Oneil; Rodrigo Jacobo

Subject: Project 7230 - Cultural Resources Inventory, Fontana Civic Center Expansion Project, San Bernardino County,

California

**Date:** Tuesday, November 28, 2023 3:35:00 PM

Attachments: image001.ipg

Ms. Willis,

Thank you for providing the tribes response. We will include this in our Cultural Resources report.

Best regards,

# Mcgan Black Doukakis | Assistant Project Archaeologist | M.A.

# UltraSystems Environmental | WBE/DBE/SBE/WOSB

16431 Scientific Way Irvine, CA 92618 Office 949.788.4900 Ext. 228 Fax 949.788.4901 Cell 310.850.8127

# Please note that I am working remotely. I can best be reached via email or cell.

From: Denise Turner Walsh < DWalsh@rincon-nsn.gov>

**Sent:** Wednesday, December 6, 2023 2:39 PM **To:** Cheryl Madrigal < CMadrigal@rincon-nsn.gov>

Cc: mblack@ultrasystems.com

Subject: ULTRA SYSTEMS PROJECT IN FONTANA

Hi

Ms. Black copied above called to check on whether Rincon has any resources impacted by Ultra Systems' project in Fontana as further described in a notice letter dated 11/21/23. Please advise all.

Thanks,

Denise

Denise Turner Walsh
Attorney General
Rincon Band of Luiseño Indians
1 Government Center Lane | Valley Center, CA 92082
Office: 760-297-2680 | Mobile: 760-689-5727
Email: dwalsh@rincon-nsn.gov



This message is intended only for the use of the individual or entity to which it is addressed. If the reader of this message is not the intended recipient, or the employee or agent responsible for delivering the message to the intended recipient, you are hereby notified that any dissemination, distribution or copying of this message is strictly prohibited. If you have received this communication in error, please notify us immediately by replying to the sender of this E-Mail by return E-Mail or by telephone. In accordance with Internal Revenue Service Circular 230, we advise you that if this email contains any tax advice, such tax advice was not intended or written to be used, and it cannot be used, by any taxpayer for the purpose of avoiding penalties that may be imposed on the taxpayer.

 From:
 Cheryl Madrigal

 To:
 Denise Turner Walsh

 Cc:
 Megan Black

Subject: RE: ULTRA SYSTEMS PROJECT IN FONTANA

Date: Wednesday, December 6, 2023 3:12:51 PM

Attachments: image002.jpg image003.jpg

Thanks, Denise.

Ms. Black, we will review and get back to you.

Thanks,

# Cheryl

## Cheryl Madrigal

Cultural Resources Manager Tribal Historic Preservation Officer Cultural Resources Department

#### Rincon Band of Luiseño Indians

1 West Tribal Road | Valley Center, CA 92082 Office: (760) 749 1092 ext. 323 | Cell: 760-648-3000

Fax: 760-749-8901

Email: cmadrigal@rincon-nsn.gov

From: Deneen Pelton < DPelton@rincon-nsn.gov>
Sent: Wednesday, December 6, 2023 3:41 PM

**To:** Steve Oneil <soneil@ultrasystems.com>; Megan Black <mblack@ultrasystems.com> **Cc:** Cheryl Madrigal <CMadrigal@rincon-nsn.gov>; Shuuluk Linton <slinton@rincon-nsn.gov>

Subject: Fontana Civic Center Expansion

Greetings,

This email is written on behalf of Rincon Band of Luiseño Indians, ("Rincon Band" or "Band"), a federally recognized Indian Tribe and sovereign government.

The Band has received the notification for the above referenced project. The location identified within project documents is not within the Band's specific Area of Historic Interest (AHI).

At this time, we have no additional information to provide. We recommend that you directly contact a Tribe that is closer to the project and may have pertinent information.

Thank you for submitting this project for Tribal review. If you have additional questions or concerns, please do not hesitate to contact our office at your convenience at (760) 749-1092 or via electronic mail at <a href="mailto:crd@rincon-nsn.gov">crd@rincon-nsn.gov</a>.

Thank you for the opportunity to protect and preserve our cultural assets.

#### **Deneen Pelton**

Cultural Resources Department Coordinator

Cultural Resources Department

## Rincon Band of Luiseño Indians

1 West Tribal Road | Valley Center, CA 92082 Office: (760) 749 1092 ext. 323 | Cell: 760-705-7304

Fax: 760-888-2016

Email: dpelton@rincon-nsn.gov



The contents of this E-mail message and its attachments are intended solely for the addressee(s) hereof. If you are not the named addressee, or if this message has been addressed to you in error, you are directed not to read, disclose, reproduce, distribute, disseminate, or otherwise use this transmission. If you have received this transmission in error, please alert the sender by reply E-mail, and we request that you immediately delete this message and its attachments, if arry. UNAUTHORIZED INTERCEPTION IS PROHIBITED BY APPLICABLE LAW.

From: Megan Black

 To:
 Deneen Pelton; Steve Oneil

 Cc:
 Cheryl Madridal; Shuuluk Linton

 Subject:
 RE: Fontana Civic Center Expansion

 Date:
 Wednesday, December 6, 2023 3:43:00 PM

Attachments: image002.jpg image003.jpg

I appreciate receiving the Bands reply. We will include this in our cultural resources report.

Best regards,

Megan Black Doukakis | Assistant Project Archaeologist | M.A.

UltraSystems Environmental | WBE/DBE/SBE/WOSB

16431 Scientific Way Irvine, CA 92618

Office 949.788.4900 Ext. 228 Fax 949.788.4901

Cell 310.850.8127

Please note that I am working remotely. I can best be reached via email or cell.

From: Eunice Ambriz < Eunice. Ambriz@sanmanuel-nsn.gov>

Sent: Thursday, November 30, 2023 8:25 AM To: Steve Oneil <soneil@ultrasystems.com>

Cc: Cultural Resources Management < Cultural Resources Management@sanmanuel-nsn.gov> Subject: Response to Information Request - Fontana Civic Center Expansion Project, UltraSystems

Environmental Project No. 7230

Dear Stephen,

Thank you for contacting the San Manuel Band of Mission Indians concerning the proposed project area. San Manuel appreciates the opportunity to review the project documentation received by the

Cultural Resources Management Department on November 28, 2023. Based on our current knowledge, the proposed project area is not sensitive for cultural resources. However, the proposed project is located within Serrano Ancestral Territory and is therefore of interest to the Tribe. As such, San Manuel will still wish to engage in government-to-government consultation pursuant to AB 52, should this project be subject to CEQA review.

Thank you again for your correspondence. If you have any additional questions or comments, please reach out to me at your earliest convenience.

Regards, Eunice

### **Eunice Ambriz**

Cultural Resources Technician Eunice.Ambriz@sanmanuel-nsn.gov O:(909) 864-8933 x 50-2033

M:

26569 Community Center Dr Highland, California 92346

From: Steve Oneil

To: Eunice Ambriz; Megan Black

Cc: Cultural Resources Management; Rodrigo Jacobo

RE: Response to Information Request - Fontana Civic Center Expansion Project, UltraSystems Environmental Project No. 7230 Subject:

Thursday, November 30, 2023 8:33:09 AM Date:

~WRD0000.ipa Attachments: image001.ipg

Good morning Eunice,

Thank you for your response on behalf of the San Manuel Band concerning the Fontana Civic Center project. Your email will be included in the cultural resources report being prepared.

The City of Fontana's Planning Department is the Lead Agency for this project and will be conducting the AB 52 consultation. I will let them know of your interest in participating in this consultation.

Respectfully yours,

Steve

# Stephen O'Neil | Cultural Resources Manager | M.A./RPA

# UltraSystems Environmental | WBE/DBE/SBE/WOSB

16431 Scientific Way Irvine, CA 92618

Office 949.788.4900 ext. 276

949.788.4901 Cell 949.677.2391

From: Mary Belardo <belardom@gmail.com> Sent: Tuesday, November 21, 2023 4:20 PM

To: Megan Black <mblack@ultrasystems.com>; Abraham Becerra <Abecerra@tmdci.org>

Subject: Fwd: Project 7230 - Cultural Resources Inventory, Fontana Civic Center Expansion Project,

San Bernardino County, California

Megan

I am forwarding your attached letter concerning, Project 7230, to our Cultural Coordinator. Abraham handles all Cultural correspondences.

Thank you and have a Happy Turkey Day.

Mary

From: Megan Black

To: Mary Belardo; Abraham Becerra

Cc: Steve Oneil

Subject: Project 7230 - Cultural Resources Inventory, Fontana Civic Center Expansion Project, San Bernardino County,

Californi

Date: Wednesday, November 22, 2023 7:57:00 AM
Attachments: image@01.jpg

I appreciate this, thank you Mary. We look forward to hearing from Coordinator Becerra on this project.

Best regards,

# Megan Black Doukakis | Assistant Project Archaeologist | M.A.

UltraSystems Environmental | WBE/DBE/SBE/WOSB

16431 Scientific Way Irvine, CA 92618

Office **949.788.4900** Ext. **228** Fax 949.788.4901 Cell **310.850.8127** 

Please note that I am working remotely. I can best be reached via email or cell.

From: GW Res <grestmtm@gmail.com>
Sent: Tuesday, November 21, 2023 7:41 PM
To: Abraham Becerra <tmdcnabecerra@gmail.com>

**Cc:** Bennae Calac <nativegrounds@aol.com>; Torres-Matinez Cultural Committee <cultural-committee@torresmartinez-nsn.gov>; Richie\_Lopez <renegades55r@gmail.com>; Alesia Reed sareed990@gmail.com>; Mary Belardo <br/>
<br/>
Selardom@gmail.com>; Megan Black

<mblack@ultrasystems.com>

**Subject:** Fwd: Project 7230 - Cultural Resources Inventory, Fontana Civic Center Expansion Project, San Bernardino County, California

Please see below and follow-up

We appreciate your time and effort in helping us protect our Tribes Traditional Cultural Resource

Any questions comments or concerns please feel free to contact us.

Respectfully

Gary Wayne Resvaloso Jr Torres Martinez Desert Cahuilla Indians MLD 70-555 Pierce St Thermal Ca, 92274 (442) 256-2964 grestmtm@gmail.com

Our lives begin to end the day we become silent about things that matter. Martin Luther King Jr.

From: Megan Black

To:

Cc:

GW Res; Abraham Becerra

Bennae Calac; Torres-Matinez Cultural Committee; Richie Lopez; Alesia Reed; Mary Belardo

RE: Project 7230 - Cultural Resources Inventory, Fontana Civic Center Expansion Project, 5an Bernardino County, Subject:

Date: Wednesday, November 22, 2023 7:41:00 AM

Attachments: image001.ipg

Thank you Mr. Resvaloso. We look forward to receiving the tribes response.

Best regards,

Megan Black Doukakis | Assistant Project Archaeologist | M.A.

UltraSystems Environmental | WBE/DBE/SBE/WOSB 16431 Scientific Way Irvine, CA 92618 Office 949.788.4900 Ext. 228 Fax 949.788.4901 Cell 310.850.8127

Please note that I am working remotely. I can best be reached via email or cell.

# ATTACHMENT D CHRIS RECORDS SEARCH BIBLIOGRAPHY

Rportium	Ohelis	Adhers	liner :	Cilktets	CtTde	Cilfullisher	CtRigs	Report year	l'vento y Size	hventor/Disdosarr	hvemon/Cdlestons	i hrestoryfictrs	hous	Fescula:Count	hasn formals	Countes	ligs
B10821	MALE E DISCH WARE SEZOAT	ALEXANDER XZ, LETTVAN A PERO UPPED DEGUL, AMBRETTA ISCHTHAS IS ANN. ALEXANDER CITZ, ARTHURA ENHIRE, AN EXT. SECTT	1902		COUTRAL 440 PARENTALOGIA, ERBORICE INVESTIGATION CONTAS PARENTALOGIA, CONTAS CARROS CONTROL CARROS CO	AE WELGELA (O'E LINGS ENCE						PM236 ) 70723 (HP072-4HP072-3HPM230 HPM25 (HPM255HPM25	X-conclus X-cod (0) Scott (1) X-root (3) X-r	21.	tè	San Germedno	Cuss mongs Paul, Décong Postess, Cuss
to T	NACE E 100-177	OLIKOS, TAVO, PHOTOCRAPHER	106		NAS PROTOXXIMENTATION OF THE MILLERCOMMUNITY CENTER (DCATE) AT BRIMARROY, ROLLE FORTING, CA. 12P2	POSTATE MACE PHOTOCRAPHICS SERVE EE			19CRE			[NIDE Keywork PATITION CHIERTOTON) COMMINITYS SPATESTIES (A I BENARONOVALIDE, NTERNECHTALBY O'TH DAFFY, STRUCTURES HETERS STRUCTURES]			14	Su F-meiro	Fielm
99004 2	NAC6-1 - 10-0002	ENE, BELCE	2000		DEFINE ATTORNOOD BUT THE SOURCE AND MEAN VEHICLE OF SOURCE AND	свитен			19CRE			[NOT Keywork AF: INNEDLOCEAL PRECIDENCE EPIECR') SAUGATPEL VALLEY INTERCONTINEVALLEY VCREDURCES]			М	San Bermedico	Forten
E4960K	M/DE-E-10/5006	lives, throse and their Tem;	200-1		Hatels Saliding Claiks ben Sejort Oly of Porters Serier Hearing Reject + Gil + Gil - Gil 2 Seria Annel 36 (1986 Masso Any, Oly of Forters, San Jernadins County & PP	CENTAN			1 Azu			[NEDE Keyword: Archeological Recommensure: Experj San Georiel Valley Intercenting Valley, No Recouragy Architectural Evaluation Report]			N.	San Bernardno	Fortes
. DARES	NAC6-1 - 114526	исконициоментем	20+4		A REMIEU OF PROTOS ED IMPROVEMENTE TO THE FORMAN, UN FEEDS: HOOL INSTRUMENTS PONTAVAMBELIES (HOOL), PONTAMI, SAN BERMADING COUNTY, CA.	M. NEW CTAL			KACRE			[WDEK.cycore ART NAEDLOCEAL REDORMARSANC ERRECK? HERCRO; SCHOOL; SANGER WARENO WALLEY, INTERNOMIANE WALLEY, AD 199- PRESENT	X-00:21		No.	Can Demotro	Pontens.
B/645:		kuángu, Fred ≣	2006		Brog read 31 release Note to community America and Equipment ( Note 1 To 6 1 Clarge 17 Mg, formum, California 9333)	Tels Telyin:	30	A Jecus ologia) Menagama Mamirg		4-fepulate	N	170001			N.	San Bermedine	Forles
. b-(640)	NAC6-1 - 10-5-459	iomes, Clayre III and Manife Attiniting	2046		Outlan Riscure. Science Scient Resitation I Dit vibit in Oppute Toloromanianisms Hosting Cardinia: ACSS II (Normania Scientisch) Normania vibra intersolven of Generaturus and Linger Realty, Institut, San Germania Curry, Cafforin	Mildhed Sometrees Associates	89	5 Jacobs okojimi, Med staky		ió thrpuska tin	R				16	San bemadao	Fortiero .
B 0640s	Catherr-; NAC6-1:-10-5496	Humani, Ololofic	2003		Harinasi Gassusas Compleme Georito: Manquarine to their hours to (houts) koranet, Cilyoffo thas, San Jenardino Courty, Califona.	Caltura Dati-AS		Acces ok gras, Actinocure/Fetmox, hed stacy		Joseffeld	N		or occus	i	N.	Ren Burnesho	Fortine Court
S (HG4)#		Clastic I communi	2003 A <sub>0</sub>	uj	Hatrical Zueurom Gausster Papertie is a Rain-paintmente Pista Peuts (f. (feetb) Numara) Delmer: Cas, Amaron in Sheston (Mijek Amare vil) of Feeting San Farmatin, CA	Cel lanes (Dalijali)		Selection		Jestichi	N						
D(064					and the same of th										м	San Donastáro	
C BOSES	HALE E MOESE	U IOCAPST) NO: ERTJ.	2010		PROVING SEARCH AND REP IN PROVINGES AND SERVED PROVINGES FOR THE PROVINGES FOR A STORING BOOK (NOTHER PASS) KNOW (NOT HELD COME AND A STORING SERVED FOR THE COME AND A STORING										P&	San Esmerino	
pome.	NACO-E-1047707	Temp, Seil Florri, Deisder Einammeden, und Einstel Gelenter	200		Hashinal Audas of shall Resource Status, Report Throu Ground we for Even Bry Veer Veld Royman Expension, for Angeles, Frenchic and San Romanine Country, California.	о выты,		Accessing field shift						•	N	Can Demodro	
5 (5400)64	NACE-1 - 1047004	Ting, SelfChart	2010		Ridminus Harbins Wessel-gird Rose roa Bluly, Can Europeia- tice Prairies Tran Contril Poject Southern Cettimb Regional Ballik to 4th, Counter of the Angeles and San Jernanian.	C EDUTECH	1	2 Acres okgial, Artifiction/Fetnical, Field when		è-firpoleste				•	16	San Democino	Fortine, Cas.:tj. Ornaris, San Jernarillo-Souti, San Direca
\$2500		Targ, Joined Michae Higan	عد 2016	77.1	Bendikadi-nunx Endonium of Haberis Royerkealsk 3. (Giver Pack Amphisseute Royest	CtorTesh	1	S Josephalm Physica, Sincellar		16 the publication	N				N	San Bernardno	Funitrio
BORN		Rolans, Jerri Er	2015 Oct	kt	Rass I beartgrien is the Veixon Wisdom Opnow Two client labor Roject Forters, San Journalise Count, California	NU8 Environmental Senionen L.C.		9 Jacobsok sjoel, Field study		'othropoliatio	N				16	San Bernedno	Fortes

# APPENDIX D2 PALEONTOLOGICAL RECORDS SEARCH





October 31st, 2023

Megan Black Doukakis UltraSystems Environmental 16431 Scientific Way Irvine, CA 92618

Dear Ms. Doukakis,

This letter presents the results of a record search conducted Fontana Civic Center Expansion Project located in the City of Fontana, San Bernardino County, California. The project site is located at 8353 Sierra Avenue on Range 6 West, Township 1 South, Section 8 on the *Fontana, CA* USGS 7.5" quadrangle.

The geologic units underlying this project are most recently mapped as Holocene alluvial deposits (Morton and Miller 2006), although they have been previously mapped as also including Pleistocene sediments (Morton 2003). Holocene alluvial units are considered to be of high preservation value, but material found is unlikely to be fossil material due to the relatively modern associated dates of the deposits. Pleistocene alluvial units are considered to be of high preservation value and are likely to contain fossils. The Western Science Center does not have localities within the project area or within a 1 mile radius, although this may be due in part to the project area's distance from the museum and may not be indicative of the area's paleontological sensitivity.

Due to previous mapping of the area as including Pleistocene alluvial sediments, caution is advised for this project. Any fossil specimens recovered from the Fontana Civic Center Expansion Project would be scientifically significant. Excavation activity associated with the development of the project area would impact the paleontologically sensitive Pleistocene units, and it is the recommendation of the Western Science Center that a paleontological resource mitigation program be put in place to monitor, salvage, and curate any recovered fossils from the study area.

If you have any questions, or would like further information, please feel free to contact me at <a href="mailto:bstoneburg@westerncentermuseum.org">bstoneburg@westerncentermuseum.org</a>.

Sincerely,

Brittney Elizabeth Stoneburg, MSc Collections Manager

# APPENDIX E GEOTECHNICAL EVALUATION



# Geotechnical Evaluation City Hall Renovation Project City of Fontana Fontana, California

# City of Fontana

8353 Sierra Avenue | Fontana, California 92335

May 25, 2023 | Project No. 212104001



Geotechnical | Environmental | Construction Inspection & Testing | Forensic Engineering & Expert Witness

Geophysics | Engineering Geology | Laboratory Testing | Industrial Hygiene | Occupational Safety | Air Quality | GIS







# Geotechnical Evaluation City Hall Renovation Project City of Fontana Fontana, California

Mr. Sid Lambert

City of Fontana

8353 Sierra Avenue | Fontana, California 92335

May 25, 2023 | Project No. 212104001

**M**ulianne Padgett, PE

Project Engineer

Daniel Chu, PhD, PE, GE Chief Geotechnical Engineer

JKP/MLP/DBC/mlc

No. 2341

A CHIEFOF CALIFORNIA

Michael L. Putt, PG, CEG Principal Geologist

C84043

No. GE2096

# **CONTENTS**

1	INTRO	DDUCTION	1					
2	SCOP	E OF SERVICES	1					
3	SITE DESCRIPTION AND PROPOSED CONSTRUCTION							
4	SUBS	URFACE EXPLORATION AND LABORATORY TEST	ING 2					
5	GEOL	OGY AND SUBSURFACE CONDITIONS	3					
5.1	Region	nal Geology	3					
5.2	Site G	eology	3					
5.3	Groun	dwater	4					
6	FIELD	PERCOLATION TESTING	4					
7	FLOO	D HAZARDS	5					
8	FAUL	TING AND SEISMICITY	5					
8.1	Surfac	e Fault Rupture	6					
8.2	Site-S <sub> </sub>	pecific Ground Motion	6					
8.3	Liquef	action Potential	7					
8.4	Lands	liding	8					
9	CONC	LUSIONS	8					
10	RECO	MMENDATIONS	9					
10.1	Earthw	vork	10					
	10.1.1	Pre-Construction Conference	10					
	10.1.2	Clearing and Site Preparation	10					
	10.1.3	Excavation Characteristics	10					
	10.1.4	Temporary Excavations and Shoring	11					
	10.1.5	Treatment of Near-Surface Soils	12					
	10.1.6	Fill Material	13					
	10.1.7	Fill Placement and Compaction	13					
10.2	Under	ground Utilities	14					
	10.2.1	Pipe Bedding	14					
	10.2.2	Trench Backfill	14					
	10.2.3	Modulus of Soil Reaction	15					
10.3	Site-S <sub> </sub>	pecific Seismic Design Considerations	15					
10.4	Found	ations	15					

	10.4.1 Spread Footings	15					
10.5	<b>Lateral Earth Pressures for Underground Structures</b>	16					
10.6	Pavement Recommendations						
10.7	Hardscape						
10.8	Corrosivity	18					
10.9	Concrete Placement	18					
10.10	Drainage	19					
11	CONSTRUCTION OBSERVATION	19					
12	LIMITATIONS	20					
13	REFERENCES	22					
<b>TABLE</b>	S						
1 – Perce	olation Test Results	5					
2 – 2022 California Building Code Seismic Design Criteria							
3 – New	Structural Pavement Sections	17					
FIGURI	ES CONTRACTOR OF THE PROPERTY						
1 – Site I	Location						
2 – Site I	Plan and Boring Locations						
3 – Regi	onal Geology						
4 – Fault	Locations						
5 – Acce	leration Response Spectra						
6 – Later	ral Earth Pressures for Braced Excavation						
7 – Later	al Earth Pressures for Temporary Cantilevered Shoring						
8 – Later	al Earth Pressures for Underground Structures						

# **APPENDICES**

A – Boring Logs

B – Laboratory Testing

# 1 INTRODUCTION

In accordance with your request and authorization, Ninyo & Moore has performed a geotechnical evaluation for the proposed City Hall Renovation Project located at 17001 Upland Avenue in Fontana, California (Figure 1). The purpose of our study was to evaluate the soil and geologic conditions at the site in order to provide geotechnical recommendations for the design and construction of the proposed structure and associated improvements. This report presents our geotechnical findings, conclusions, and recommendations regarding the project improvements.

# 2 SCOPE OF SERVICES

The scope of our geotechnical services included the following:

- Project coordination, planning, and scheduling for the subsurface exploration.
- Review of readily available background information, including in-house published geotechnical literature and geologic maps, fault and seismic hazard maps, topographic maps, and stereoscopic aerial photographs.
- Acquisition of a San Bernardino County Environmental Health Services well permit for drilling borings deeper than 20 feet.
- Preparation of a site-specific health and safety plan to support our field exploration activities.
- Geotechnical site reconnaissance to observe the general site conditions, mark the boring locations, and coordinate with Underground Service Alert for utility clearance.
- Performance of a geophysical survey to clear the boring locations of underground utilities and obstructions prior to drilling.
- Subsurface exploration consisting of drilling, logging, and sampling of six hollow-stem auger borings with a truck-mounted drill rig to depths ranging from approximately 10½ to 81½ feet below the ground surface. The borings were logged by a representative from our firm, and bulk and relatively undisturbed soil samples were collected at selected depth intervals for laboratory testing. In accordance with the San Bernardino County requirements, the borings deeper than 20 feet were backfilled with cement-bentonite grout and soil cuttings were drummed and disposed of offsite. Borings shallower than 20 feet were backfilled with soil cuttings.
- Field percolation testing in two of the borings in order to evaluate the infiltration rate of the site soils.
- Laboratory testing of selected, representative soil samples to evaluate in-situ moisture content and dry density, percentage of soil particles finer than the No. 200 sieve, direct shear strength, R-value, sand equivalent, and corrosivity.
- Data compilation and engineering analysis of the information obtained from our background review, subsurface evaluation, and laboratory testing.
- Preparation of this geotechnical report presenting our findings, conclusions, and geotechnical recommendations pertaining to this project.

# 3 SITE DESCRIPTION AND PROPOSED CONSTRUCTION

The project site is located at the site of the existing Fire Administration Building at 17001 Upland Avenue in Fontana, California (Figure 1). The site is bounded by Upland Avenue to the north, Wheeler Avenue to the west, a solar canopy covered parking lot to the south, and the police station parking lot to the east. The site is relatively flat with elevations ranging from approximately 1,295 to 1,297 feet above mean sea level (United States Geological Survey [USGS], 2021). The site is currently developed with the existing single-story Fire Administration Building, an asphalt-concrete parking lot with a solar canopy, lighting, and landscaping.

We understand that the project consists of demolishing the existing single-story Fire Administration Building and constructing a new two-story municipal building. The new building will consist of a parking structure on the first floor and office spaces on the second floor. Each floor will have a footprint of approximately 30,000 square feet. We anticipate that additional improvements associated with the project will include new utilities and new pavements and landscaping adjacent to the new structure. Additionally, we understand that the City of Fontana is planning to incorporate stormwater infiltration at the site. We understand the stormwater infiltration features may consist of an underground infiltration tank and a surface bioswale. Site plans were not available at the time of this report.

# 4 SUBSURFACE EXPLORATION AND LABORATORY TESTING

Our subsurface evaluation was performed on December 8 and 9, 2022 and May 3, 2023, and consisted of drilling, logging, and sampling of six small-diameter borings (B-1 through B-4 and P-1 and P-2) to depths ranging from approximately 10½ to 81½ feet. The exploratory borings were drilled using truck-mounted drilling equipment utilizing hollow-stem augers. The borings were drilled to evaluate the subsurface conditions and were logged by a representative from our firm. Bulk and relatively undisturbed soil samples were obtained at selected depths for laboratory testing.

In-situ percolation testing was performed in borings P-1 and P-2 to evaluate the infiltration rates of the on-site soils. Details regarding the percolation testing are provided in the Field Percolation Testing Section of this report. The approximate locations of the borings and percolation tests are presented on Figure 2. The boring logs are presented in Appendix A.

Laboratory testing of representative soil samples included tests to evaluate in-situ moisture content and dry density, percentage of particles finer than the No. 200 sieve, direct shear strength, R-value, sand equivalent, and corrosivity. The results of our in-situ moisture content and dry

density tests are presented on the boring logs in Appendix A. The remaining laboratory tests are presented in Appendix B.

# 5 GEOLOGY AND SUBSURFACE CONDITIONS

# 5.1 Regional Geology

The subject site is located in the northern margin of the Perris Block subunit of the Peninsular Ranges geomorphic province of southern California (Norris and Webb, 1990). The Peninsular Ranges Geomorphic Province encompasses an area that extends approximately 125 miles from the Transverse Ranges and the Los Angeles Basin south to the Mexican border, and beyond another approximately 775 miles to the tip of Baja California. The Peninsular Ranges province varies in width from approximately 30 to 100 miles and is characterized by northwest-trending mountain range blocks separated by similarly trending northwest-trending faults. The Perris Block lies between the Los Angeles Basin and the San Jacinto Mountains to the east. The site lies within the relatively deep alluvial portion of the San Bernardino drainage basin. Geologic mapping by Morton and Miller (2006) indicates that the site is underlain by unconsolidated to slightly consolidated coarse-grained sand to boulder young alluvial fan deposits. A regional geologic map for the site vicinity is shown on Figure 3.

# 5.2 Site Geology

Materials encountered during our subsurface exploration consisted of asphalt concrete (AC) pavement sections, fill, and alluvium. AC was encountered in borings B-1 through B-4 and P-2 and ranged in thickness from approximately 3 to 4 inches. Aggregate base was encountered in boring P-2 and consisted of approximately 2 inches of moist, medium dense, silty gravel with sand.

Fill was encountered below the AC in boring B-3 to a depth of approximately 4 feet. The fill generally consisted of moist, medium dense, silty sand with gravel and cobbles. Alluvium was encountered beneath the fill in boring B-3, from the ground surface in boring P-1, and beneath the AC in the remaining borings to the total depth explored of approximately 81½ feet. The alluvium generally consisted of moist, medium dense to very dense, poorly graded sand with silt and gravel, poorly graded sand, silty sand, silty sand with gravel, poorly graded gravel with silt and sand, and sandy silt. Varying amounts of cobbles were encountered in the alluvium. More detailed descriptions of the subsurface materials encountered during our exploration are presented on the boring logs in Appendix A.

# 5.3 Groundwater

Groundwater was not encountered in our exploratory borings during drilling to the total depth explored of approximately 81½ feet. Groundwater monitoring well data from the State of California Department of Water Resources Water Data Library (2023) website indicates groundwater was measured at a depth of approximately 615 feet below the ground surface in 2022 in a groundwater monitoring well located approximately 0.9 mile north of the site. Additionally, in a groundwater monitoring well located approximately 1.6 miles southeast of the site, groundwater was measured at a depth of approximately 400 feet below the ground surface in 2000. It should be noted that fluctuations in the level of groundwater at the project site may occur due to variations in ground surface topography, subsurface stratification, rainfall, irrigation practices, groundwater pumping, and other factors which may not have been evident at the time of our evaluation.

# **6 FIELD PERCOLATION TESTING**

Percolation testing was performed on May 3, 2023 in borings P-1 and P-2 in general accordance with the San Bernardino County Technical Guidance Document for Water Quality Management Plans (San Bernardino County, 2013). The testing was performed to evaluate the infiltration rate of the on-site soils for use in the design of the proposed infiltration improvements. The percolation tests were performed at the locations and depths provided by the client. The approximate locations of the percolation test borings are shown on Figures 2.

A 2-inch-diameter slotted polyvinyl chloride (PVC) pipe was placed in the borehole and the annulus between the borehole wall and pipe was backfilled with clean gravel to avoid caving in the test zone. The depth of the infiltration zone was from approximately 5 to 10 feet in boring P-1 and 10 to 15 feet in boring P-2. The infiltration zone was pre-soaked with water on the previous day prior to performing percolation testing. Percolation testing was conducted by placing clean water in the PVC pipe to establish a head of water and by measuring the drop in water at 10-minute intervals over a time period of approximately 70 to 80 minutes. Water was added to the PVC pipe after every 10-minute increment to maintain approximately the same amount of head. The percolation rate during the last reading was utilized for the calculation of the field infiltration rate. The field infiltration rate is presented in Table 1.

In accordance with Appendix D of the San Bernardino County guidelines, a Suitability Assessment Safety Factor,  $S_A$ , of 2.0 is recommended based on the geotechnical considerations. This safety factor should be multiplied by the Design Safety Factor,  $S_B$ , to obtain the Combined Safety Factor ( $S_{TOT}$ ). The  $S_B$  safety factor should be determined by the design engineer. The combined safety factor should not be less than 2.0, but may be higher at the discretion of the design engineer. The combined safety factor should be applied to the field infiltration rate to obtain the Design Infiltration

Rate. For the purposes of this evaluation, we have assumed a safety factor of 2; however, this value should be adjusted as needed by the design engineer during the detailed design phase. The design infiltration rates based on a safety factor of 2 are presented in Table 1.

Table 1 – Percolation Test Results								
Test Boring	Test Type	Approximate Depth Tested (feet)	Field Infiltration Rate (inches/hour)	Safety Factor	Design Infiltration Rate (inches/hour)			
P-1	Falling Head	5-10	1.64	2.0	0.82			
P-2	Falling Head	10-15	0.26	2.0	0.13			

# 7 FLOOD HAZARDS

Based on our review of flood insurance rate maps for the project area (Federal Emergency Management Agency [FEMA], 2008), the project site is not located in the 100-year Flood Hazard Zone, A99. Zone A99 includes areas to be protected from a 100-year flood by the Federal Flood Protection System under construction at the time of publication of the FEMA map; no base flood elevations are given. The site is located within Zone X, an area of minimal flood hazard.

# 8 FAULTING AND SEISMICITY

The project site is located in a seismically active area, as is the majority of southern California. The numerous faults in California include active, potentially active, and inactive faults. As defined by the California Geological Survey (CGS), active faults are faults that have ruptured within Holocene time, or within approximately the last 11,000 years. Potentially active faults are those that show evidence of movement during Quaternary time (approximately the last 1.6 million years) but for which evidence of Holocene movement has not been established. Inactive faults have not ruptured in the last approximately 1.6 million years. The approximate locations of major active faults in the region and their geographic relationship to the project sites are shown on Figure 4. The nearest mapped active faults to the site are the Cucamonga and San Jacinto faults, located approximately 5.0 and 5.4 miles northwest and northeast of the site, respectively (USGS, 2008). The active San Andreas fault is located approximately 9.0 miles northwest of the site. The potentially active Fontana fault is located approximately one-mile northwest of the site.

Based on our review of seismic hazard maps, geologic literature, and geologic maps, the site is not located within a State of California Earthquake Fault Zone (formerly known as Alquist-Priolo Special Studies Zone) (CGS 2018), and no active faults are known to cross the subject site. The principal seismic hazards evaluated at the subject site are surface fault rupture, ground motion, and liquefaction, and landsliding. A brief description of these hazards and the potential for their occurrences on site are discussed in the following sections.

# 8.1 Surface Fault Rupture

Based on our review of the referenced literature and our site reconnaissance, no active faults are known to cross the project site. Therefore, the probability of damage from surface ground rupture is considered to be low. However, lurching or cracking of the ground surface as a result of nearby seismic events is possible.

# 8.2 Site-Specific Ground Motion

Considering the proximity of the site to active faults capable of producing a maximum moment magnitude of 6.0 or more, the project area has a high potential for experiencing strong ground motion. The 2022 California Building Code (CBC) specifies that the risk-targeted maximum considered earthquake (MCE<sub>R</sub>) ground motion response accelerations be used to evaluate seismic loads for design of buildings and other structures. Using the measured standard penetration test (SPT) blow counts from boring B-2, we calculated that the average shear wave velocity in the upper 100 feet (30 meters) of the subsurface profile (V<sub>S30</sub>) is approximately 981 feet per second (299 meters per second) based on empirical correlations (Brandenberg et al., 2010). Additionally, CGS's shear wave velocity map estimates the V<sub>S30</sub> to be approximately 965 feet per second (294 meters per second) (CGS, 2015). We used a V<sub>S30</sub> of 968 feet per second (295 meters per second) in our analysis. In accordance with Chapter 20 of the American Society of Civil Engineers (ASCE) Publication 7-16 (2016) for the Minimum Design Loads and Associated Criteria for Building and Other Structures, the site classification is Site Class D.

Per the 2022 CBC, a site-specific ground motion hazard analysis shall be performed in accordance with Section 21.2 of ASCE 7-16 for structures on Site Class D with a mapped MCE<sub>R</sub>, 5 percent damped, spectral response acceleration parameter at a period of 1 second ( $S_1$ ) greater than or equal to 0.2g. We calculated that the  $S_1$  for the site is equal to 0.691g using the 2023 Applied Technology Council (ATC) seismic design tool (web-based); therefore, a site-specific ground motion hazard analysis was performed for the project area.

The site-specific ground motion hazard analysis consisted of the review of available seismologic information for nearby faults and performance of probabilistic seismic hazard analysis (PSHA) and deterministic seismic hazard analysis (DSHA) to develop acceleration response spectrum curves corresponding to the MCE<sub>R</sub> for 5 percent damping. Prior to the site-specific ground motion hazard analysis, we obtained the mapped seismic ground motion values and developed the mapped MCE<sub>R</sub> response spectrum for 5 percent damping in accordance with Section 11.4 of ASCE 7-16 using the 2023 ATC seismic design tool. The depths to  $V_S = 3,281$  ft/s (1,000 m/s) and  $V_S = 8,202$  ft/s (2,500 m/s) are assumed to be 656 feet (200 meters) and 1,312 feet (400 meters), respectively (Southern California Earthquake Center [SCEC], 2014). These values were

evaluated using the Open Seismic Hazard Analysis (OpenSHA) software developed by USGS (2021).

The 2014 new generation attenuation (NGA) West-2 relationships were used to evaluate the site-specific ground motions. The NGA relationships that we used for developing the probabilistic and deterministic response spectra are by Chiou and Youngs (2014), Campbell and Bozorgnia (2014), Boore, Stewart, Seyhan, and Atkinson (2014), and Abrahamson, Silva, and Kamai (2014). The OpenSHA software (USGS, 2021) was used for performing the PSHA. The Calculation of Weighted Average 2014 NGA Models spreadsheet by the Pacific Earthquake Engineering Research Center (PEER) was used for performing the DSHA (Seyhan, 2014).

PSHA was performed for earthquake hazards having a 2 percent chance of being exceeded in 50 years multiplied by the risk coefficients per Section 21.2.1.1 of ASCE 7-16. The maximum rotated components of ground motions were considered in PSHA with 5 percent damping. For the DSHA, we analyzed accelerations from characteristic earthquakes on active faults within the region using the hazard curves and deaggregation plots at the site obtained from the USGS Unified Hazard Tool application (USGS, 2023). A magnitude 8.0 event on the San Jacinto fault with a rupture distance of 5.3 miles (8.6 kilometers) from the site was evaluated to be the controlling earthquake. Hence, the DSHA was performed for the site using this event and corrections were made to the spectral accelerations for the 84th percentile of the maximum rotated component of ground motion with 5 percent damping.

The site-specific MCE<sub>R</sub> response spectrum was taken as the lesser of the spectral response acceleration at any period from the PSHA and DSHA, and the site-specific general response spectrum was determined by taking two-thirds of the MCE<sub>R</sub> response spectrum with some conditions in accordance with Section 21.3 of ASCE 7-16. Figure 5 presents the site-specific MCE<sub>R</sub> response spectrum and the site-specific design response spectrum. The mapped design response spectrum calculated in accordance with Section 11.4 of ASCE 7-16 is also presented on Figure 5 for comparison. The site-specific spectral response acceleration parameters, consistent with the 2022 CBC, are provided in Section 10.3 for the evaluation of seismic loads on buildings and other structures.

# 8.3 Liquefaction Potential

Liquefaction is the phenomenon in which loosely deposited granular soils and cohesionless finegrained soils located below the water table undergo rapid loss of shear strength due to excess pore pressure generation when subjected to strong earthquake-induced ground shaking. Ground shaking of sufficient duration results in the loss of grain-to-grain contact due to a rapid rise in pore water pressure. This causes the soil to behave as a fluid for a short period of time. Liquefaction is known generally to occur in saturated or near-saturated cohesionless soils at depths shallower than 50 feet below the ground surface. Factors known to influence liquefaction potential include composition and thickness of soil layers, grain size, relative density, groundwater level, degree of saturation, and both intensity and duration of ground shaking.

According to the geologic hazard map for San Bernardino County, the site is not located within a mapped area subject to seismically induced liquefaction hazards (San Bernardino County, 2009). Groundwater was not encountered in our exploratory borings during drilling to the total depth explored of approximately 81½ feet. Based on historical groundwater data, depth to groundwater is expected to be 400 feet or more below the ground surface (California Department of Water Resources, 2023). Based on the depth to groundwater, liquefaction and associated dynamic settlement and/or lateral spreading are not design considerations.

# 8.4 Landsliding

The site is located in an area of relatively flat terrain. There are no mapped landslides on site or in the vicinity (San Bernardino County, 2009). Landsliding is not considered to be a potential hazard at the site.

# 9 CONCLUSIONS

Based on the results of our evaluation, it is our opinion that the proposed project is feasible from a geotechnical standpoint, provided that the following recommendations are incorporated into the design and construction of the proposed project. The report may be used by the design-build contractor during the design of the project. When grading and foundation plans have been prepared for the project, the plans should be reviewed by Ninyo & Moore. Additional and/or revised recommendations may be appropriate. In general, the following conclusions were made:

- Based on our exploratory borings, the site is generally underlain by alluvial soils, however, some fill was encountered in boring B-3. The fill generally consisted of moist, medium dense, silty sand with gravel and cobbles. The alluvium generally consisted of moist, medium dense to very dense, poorly graded sand with silt and gravel, poorly graded sand, silty sand, silty sand with gravel, poorly graded gravel with silt and sand, and sandy silt. Varying amounts of cobbles were encountered in the alluvium.
- Fill soils were encountered to a depth of approximately 4 feet in one of the borings performed during our subsurface exploration. Additional fill may be present in areas of the site that were not explored and encountering fill soils should be planned for by the contractor. Documentation regarding the placement and compaction of the existing fill soils is unknown. Accordingly, the fill soils should be removed and recompacted to provide suitable support for settlement-sensitive improvements.
- Excavation of the fill and alluvial soils should be achievable with heavy earthmoving equipment in good operating condition. However, contractors should anticipate difficulty excavating due to very dense gravel and cobbles. Difficult drilling and sheet pile driving

conditions, if used, should be anticipated during construction of shoring, including encountering very dense gravel and cobbles. Boulders may be present in the alluvial sediments and should be anticipated and planned for by the contractor.

- We anticipate that the on-site sandy soils should be suitable for use as compacted fill
  following moisture-conditioning, provided they are free of trash, debris, roots, vegetation,
  deleterious materials, and cobbles or hard lumps of materials in excess of 4 inches in
  diameter.
- Granular soils encountered at the site are anticipated to have little cohesion and may be subject to caving. These soils should be considered Type C soils in accordance with Occupational Safety and Health Administration (OSHA) soil classifications.
- Groundwater was not encountered in our exploratory borings during drilling to the total depth explored of approximately 81½ feet. Based on historical groundwater data from nearby monitoring wells, the depth to groundwater is expected to be 400 feet or more below the ground surface (California Department of Water Resources, 2023). Fluctuations in the groundwater level may occur as a result of variations in seasonal precipitation, irrigation practices, groundwater pumping and other factors.
- Our percolation tests indicate that the on-site soils tested at depth intervals from 5 to 10 feet in boring P-1 and 10 to 15 feet in boring P-2 have design infiltration rates of approximately 0.82 and 0.13 inches per hour, respectively.
- The site is not located within a mapped Seismic Hazards Zone considered susceptible to liquefaction. Based on the depth to groundwater of 400 feet or more below the ground surface in nearby monitoring wells and the relatively dense soils encountered, liquefaction is not a design consideration for the project.
- The site is not located within a State of California Earthquake Fault Zone (Alquist-Priolo Special Studies Zone). Based on our review of published geologic maps and aerial photographs, no known active or potentially active faults transect the site. The potential for surface fault rupture at the site is considered low.
- The site is not located in an area considered susceptible to landsliding.
- The site is not located within a designated flood inundation zone.
- Our limited sand equivalent laboratory testing indicates that some of the soils are suitable for use as bedding material for utility trench backfill.
- Our limited laboratory corrosivity testing indicates that the on-site earth materials can be classified as non-corrosive based on the California Department of Transportation (Caltrans, 2021) corrosion guidelines.

# 10 RECOMMENDATIONS

The recommendations presented in the following sections provide geotechnical criteria regarding the design and construction of the proposed site improvements. The recommendations are based on the results of our subsurface evaluation, geotechnical analysis, and project understanding. When grading and foundation plans are available, they should be reviewed by Ninyo & Moore. Additional and/or revised recommendations may be appropriate. The proposed work should be

performed in conformance with the recommendations presented in this report, project specifications, and requirements of the applicable governing agencies.

# 10.1 Earthwork

Earthwork at the site is anticipated to consist of remedial grading of the near-surface soils, fill placement, foundation excavations, trenching and backfilling for new utilities, pavement construction, and finish grading for establishment of site drainage. Earthwork should be performed in accordance with the requirements of applicable governing agencies and the recommendations presented in the following sections.

# **10.1.1** Pre-Construction Conference

We recommend that a pre-construction conference be held. The owner and/or their representative, the governing agencies' representatives, the civil engineer, Ninyo & Moore, and the contractor should attend to discuss the work plan, project schedule, and earthwork requirements.

# 10.1.2 Clearing and Site Preparation

Prior to excavation and fill placement, the site should be cleared of existing site improvements, pavements, surface obstructions and other deleterious materials, and abandoned utilities. Existing utilities to remain in place (if any) should be located and protected from damage by construction activities. Obstructions such as existing foundations that extend below the finished grade should be removed and the resulting holes filled with compacted soil. The materials generated from the clearing operations should be removed from the site and disposed of at a legal dump site.

# 10.1.3 Excavation Characteristics

Based on the subsurface exploration data, we anticipate that excavations should be feasible with heavy earthmoving equipment in good working order. The on-site fill and alluvial deposits are comprised predominantly of medium dense to very dense, poorly graded sand with silt and gravel, poorly graded sand, silty sand, silty sand with gravel, poorly graded gravel with silt and sand, and sandy silt. Cobbles were encountered in the fill and alluvium. Boulders may be also present in the subsurface soils. Difficult excavating should be anticipated in material containing dense to very dense gravel, cobbles and boulders. Trench excavations may be particularly difficult where large boulders are encountered and may involve over-excavation or chipping with breaker bars or other specialized excavating equipment. Excavations for foundations may result in disturbed bottoms due to removal of large cobbles and boulders. Loose disturbed material should be removed from foundation excavation bottoms. Holes

resulting from removal of boulders may be filled with compacted fill or concrete. Our representative should check foundation excavations prior to placement of reinforcing steel and concrete.

Oversize materials (larger than 4 inches in the longer dimension), including cobbles, are not considered suitable for backfill and should be disposed of off-site. Contractors should make their own independent evaluation of the excavatability of the on-site materials prior to submitting their bids.

# 10.1.4 Temporary Excavations and Shoring

Soils at the project site include sand and gravel with little cohesion that are considered to be prone to caving. In particular, bedding materials for existing pipelines, if encountered, may be prone to caving. Temporary slopes in the site soils should be stable at inclinations of approximately 1:1 (horizontal to vertical) up to a depth of about 4 feet below the existing grade and stable at inclinations of approximately 1½:1 (horizontal to vertical) for excavations deeper than 4 feet but not exceeding the depth of 20 feet below the existing grade. Temporary excavations should be evaluated in the field and constructed in accordance with applicable OSHA guidelines. The site soils should be considered as OSHA Soil Type C. Onsite safety of personnel is the responsibility of the contractor.

Temporary shoring may be needed if there are boundary constraints with existing streets and existing buildings or other improvements that will be kept in-place. Shoring systems, if used, should be designed for the anticipated soil conditions using the lateral earth pressure values shown on Figures 6 and 7 for braced and cantilevered excavations, respectively. The recommended design pressures are based on the assumption that the shoring system is constructed without raising the ground surface elevation behind the shored sidewalls of the excavation, that there are no surcharge loads, such as soil stockpiles and construction materials, and that no loads act above a 1:1 (horizontal to vertical) plane ascending from the base of the shoring system. For a shoring system subjected to the above-mentioned surcharge loads, the contractor should include the effect of these loads on the lateral earth pressures acting on the shored walls. Spoils should not be placed near the edge of the open cut excavation. For open cut excavations, the spoil pile should be placed at a distance more than the depth of excavation from the top of the excavation. OSHA and other applicable agency requirements pertaining to worker safety should be met during the excavation activities.

We anticipate that settlement of the ground surface will occur behind shored excavations. The amount of settlement depends heavily on the type of shoring system, the contractor's workmanship, and soil conditions. To reduce the potential for distress to adjacent improvements, we recommend that the shoring system be designed to limit the ground settlement behind the shoring system to ½ inch or less. Possible causes of settlement that should be addressed include settlement during installation of the shoring elements, excavation for structure construction, construction vibrations, and removal of the support system. We recommend that shoring installation be evaluated carefully by the contractor prior to construction. Ground vibration and settlement monitoring may be appropriate during construction depending on the depths of the shored excavations.

The contractor should retain a qualified and experienced engineer to design the shoring system. The shoring parameters presented in this report are minimum requirements, and the contractor should evaluate the adequacy of these parameters and make the appropriate modifications for their design. We recommend that the contractor take appropriate measures to protect workers. OSHA requirements pertaining to worker safety should be observed.

# 10.1.5 Treatment of Near-Surface Soils

Based on our subsurface evaluation, it is our opinion that suitable foundation support for the proposed at-grade structure and other site improvements may be provided by remedial grading consisting of the overexcavation and recompaction of the near-surface soils. Undocumented fill was encountered in boring B-3 to a depth of approximately 4 feet. Undocumented fill soils may also be present beneath the footprint of the existing building as well as backfill for existing utilities. Undocumented fill soils should be removed and recompacted to provide suitable support for settlement-sensitive improvements. We recommend that over-excavation and recompaction extend to a depth that will provide 2 feet or more of compacted fill below the bottom of the proposed footings, or to the depth of the undocumented fill, whichever is deeper. The horizontal limits of remedial over-excavation should extend approximately 5 feet beyond the structure footprint. The over-excavation should remove existing loose surficial soils and expose relatively dense alluvial deposits. The removal and recompaction work should consist of 1) over-excavating to the depths discussed above, 2) scarifying, moisture-conditioning, and compacting the exposed subgrade soils to a depth of 8 inches or more, and 3) replacing the excavated materials with recompacted fill. The fill soils should be moisture-conditioned to generally above the optimum moisture content and should be compacted to a relative compaction of 90 percent as evaluated by ASTM International (ASTM) test method D 1557.

Structural pavement sections and exterior flatwork may be supported on compacted, lowexpansion potential soil. Subgrades for non-vehicular exterior flatwork areas should be prepared by scarifying the upper approximately 8 inches of exposed subgrade, moisture conditioning to slightly over optimum moisture content and compacting to 90 percent relative compaction as evaluated by ASTM D 1557. Subgrade for vehicular pavements should be prepared by excavating the upper approximately 12 inches of exposed subgrade, moisture conditioning to slightly over optimum moisture content and compacting to 95 percent relative compaction as evaluated by ASTM D 1557.

# 10.1.6 Fill Material

Oversize cobbles and boulders are not considered suitable to use as fill and should be screened out of material for use as fill. After removal of oversize material, we anticipate that the on-site granular soils should be suitable for re-use as fill and trench backfill. Non-granular silt and clay materials, if encountered, may be used as general fill, but should not be used as structure backfill. Fill should generally be free of rocks or lumps of material in excess of 4 inches in diameter. Rocks or hard lumps larger than approximately 4 inches in diameter should be broken into smaller pieces or should be removed from the site. Structure backfill should be comprised of granular, non-expansive soil that conforms to the latest edition of "Greenbook" Standard Specifications for Public Works Construction for structural backfill. "Non-expansive" can be defined as soil having an expansion index (EI) of 20 or less in accordance with ASTM D 4829. The on-site materials will involve moisture-conditioning to bring the materials near optimum content prior to placement and compaction.

Imported materials, if used, should consist of clean, non-expansive, granular material, which conforms to the "Greenbook" for structure backfill. The imported materials should also meet the Caltrans (2021) criteria for non-corrosive soils (i.e., soils having a minimum resistivity greater than 1,500 ohm-cm, a chloride concentration less than 500 parts per million [ppm], a sulfate concentration of less than 0.15 percent (1,500 ppm), and a pH value greater than 5.5). Import materials for use as fill should be evaluated by the geotechnical consultant prior to importing. The contractor should be responsible for the uniformity of import material brought to the site.

# 10.1.7 Fill Placement and Compaction

Fill soils placed should be compacted in horizontal lifts to a relative compaction of 90 percent as evaluated by ASTM D 1557. Materials with less than 15 percent fines (i.e., material finer than the No. 200 sieve) should be compacted to a relative compaction of 95 percent as evaluated by ASTM D 1557. The lift thickness for fill soils will vary depending on the type of compaction equipment used but should generally be placed in horizontal lifts not exceeding 8 inches in loose thickness. Fill soils should be placed at slightly above the optimum moisture

content as evaluated by ASTM D 1557. Special care should be taken to avoid damage to utility lines when compacting fill and subgrade materials.

# 10.2 Underground Utilities

We anticipate that utility lines will be supported on compacted fill or alluvial deposits. The depths of the utility pipelines are not known; however, we anticipate that the pipe invert depths will not exceed 10 feet. Trenches should not be excavated parallel to building footings. If needed, trenches can be excavated adjacent to a continuous footing, provided that the bottom of the trench is located above a 1:1 (horizontal to vertical) plane projected downward from the bottom outer edges of the adjacent footing. Utility lines that cross beneath footings should be encased in concrete below the footing.

# 10.2.1 Pipe Bedding

We recommend that utility pipelines be supported on 6 inches or more of granular bedding material. Bedding material should be placed around pipe zones to 1 foot or more above the top of the pipe. The bedding material should be classified as sand, be free of organic material, and have a sand equivalent of 30 or more. Based on our laboratory testing, some of the existing site soils have a sand equivalent of 30 or more and may be suitable for use as bedding material. We do not recommend that gravel be used for bedding material because of the nature of the subsurface material. It has been our experience that the voids within gravel are sufficiently large to allow fines to migrate into the voids, thereby creating the potential for sinkholes and depressions to develop at the ground surface.

Special care should be taken not to allow voids beneath and around the pipe. Compaction of the bedding material and backfill should proceed uniformly up both sides of the pipe. Trench backfill, including bedding material, should be placed in accordance with the recommendations presented in the Earthwork section of this report.

# 10.2.2 Trench Backfill

Based on our subsurface evaluation, the on-site sandy soils should generally be suitable for re-use as trench backfill provided they are free of organic material, clay lumps, debris, and rocks more than approximately 4 inches in diameter. We recommend that trench backfilling be in general conformance with the Standard Specifications for Public Works Construction ("Greenbook"). Fill should be moisture-conditioned to at or slightly above the laboratory optimum. Wet soils should be allowed to dry to a moisture content near the optimum prior to their placement as trench backfill. Trench backfill should be compacted to a relative compaction of 90 percent as evaluated by ASTM D 1557. Lift thickness for backfill will depend

on the type of compaction equipment utilized, but fill should generally be placed in horizontal lifts not exceeding 8 inches in loose thickness. Special care should be exercised to avoid damaging the pipe during compaction of the backfill.

# 10.2.3 Modulus of Soil Reaction

The modulus of soil reaction is used to characterize the stiffness of soil backfill placed on the sides of buried flexible pipelines for the purpose of evaluating lateral deflection caused by the weight of the backfill above the pipe. We recommend that a modulus of soil reaction of 1,000 pounds per square inch (psi) be used for design provided that the granular bedding material is placed adjacent to the pipe, as recommended in this report.

# 10.3 Site-Specific Seismic Design Considerations

Design of the proposed improvements should be performed in accordance with the requirements of governing jurisdictions and applicable building codes. Table 2 presents the site-specific spectral response acceleration parameters in accordance with the 2022 CBC guidelines.

Table 2 – 2022 California Building Code Seismic Design Criteria						
Site-Specific Spectral Response Acceleration Parameters	Values					
Site Classification	D					
Mapped MCE <sub>R</sub> Spectral Response Acceleration at Short Periods, S <sub>s</sub>	2.075g					
Mapped MCE <sub>R</sub> Spectral Response Acceleration at 1.0-Second Period, S <sub>1</sub>	0.691g					
MCE <sub>R</sub> Spectral Response Acceleration at Short Periods Adjusted for Site Class, S <sub>MS</sub>	1.791g					
MCE <sub>R</sub> Spectral Response Acceleration at 1.0-Second Period Adjusted for Site Class, S <sub>M1</sub>	1.659g					
Design Spectral Response Acceleration at Short Periods, SDS	1.194g					
Design Spectral Response Acceleration at 1.0-Second Period, S <sub>D1</sub>	1.106g					
Maximum Considered Earthquake Geometric Mean (MCE <sub>G</sub> ) Peak Ground Acceleration, PGA <sub>M</sub>	0.750g					

# 10.4 Foundations

The proposed structure and other site improvements may be supported on shallow spread footings bearing on compacted fill material prepared in accordance with the recommendations presented in the Earthwork section of this report. Foundations should be designed in accordance with structural considerations and the following recommendations. In addition, requirements of the appropriate governing jurisdictions and applicable building codes should be considered in the design of the structure.

# 10.4.1 Spread Footings

Spread footings should extend 24 inches or more below the lowest adjacent finished grade. Continuous and isolated pad footings should have a width of 24 inches or more. Spread footings should be reinforced with a minimum of two No. 4 steel reinforcing bars, one placed

near the top and one placed near the bottom of the footings, and further detailed in accordance with the recommendations of the structural engineer.

Footings, as described above and bearing on compacted fill soils with very low to low expansion potential, may be designed using a net allowable bearing capacity of 3,000 pounds per square foot (psf). The net allowable bearing capacity may be increased by 500 and 1,000 psf for every additional foot increase in width and depth, respectively, up to a value of 4,000 psf. Total and differential settlements for footings designed and constructed in accordance with the above recommendations are estimated to be on the order of 1 inch and ½ inch over a horizontal span of 40 feet, respectively.

Footings bearing on compacted fill may be designed using a coefficient of friction of 0.40, where the total frictional resistance equals the coefficient of friction times the dead load. Footings may be designed using a passive resistance of 350 psf per foot of depth for level ground condition up to a value of 3,500 psf. The allowable lateral resistance can be taken as the sum of the frictional resistance and passive resistance provided the passive resistance does not exceed one-half of the total allowable resistance. The net allowable bearing capacity and passive resistance may be increased by one-third when considering loads of short duration such as wind or seismic forces.

# 10.5 Lateral Earth Pressures for Underground Structures

We understand stormwater infiltration features may consist of an underground infiltration tank. Underground structures may be designed for lateral pressures represented by the pressure diagram presented on Figure 8. To reduce the potential for pipe-to-wall differential settlement, which could cause pipe shearing, we recommend that a flexible pipe joint be located close to the exterior of the wall. The type of joint should be such that minor relative movement can be accommodated without distress.

#### 10.6 Pavement Recommendations

Pavement designs were prepared for new pavement construction. The pavement designs were based our evaluation of the subgrade soil conditions and our laboratory testing. The R-value characteristics of the subgrade soils were evaluated from a representative near-surface soil sample obtained from our exploratory borings. Laboratory R-value testing indicates that the R-value of the materials encountered is approximately 75. Due to the variability of the on-site soils, an R-value of 60 was used for the pavement design.

Our AC pavement analysis utilized the methodology outlined by the Highway Design Manual (Caltrans, 2020b) and the computer software program CalME (Caltrans, 2020a). For the design

of Portland cement concrete (PCC) pavements, we used the methodology presented in the Navy Pavement Design Manual (1979) assuming a 28-day compressive strength of concrete equal to 2,500 pounds per square inch (psi). We have evaluated pavement structural sections for Traffic Indices (TI) of 5.0, 6.0. and 7.0. The analysis assumes an approximate 20-year design life for new pavements. Based on the R-value and TIs, recommendations for new pavement construction are provided in Table 3.

Table 3 – New Structural Pavement Sections										
Traffic Index	AC over CAB or AC over CMB (inches)	Full Depth AC (inches)	PCC (inches)							
≤5.0	3 over 4	4	5½							
6.0	3½ over 4	5	6							
7.0	4 over 4	6	8							

Notes:

AC - Asphalt Concrete

CAB – Crushed Aggregate Base

CMB - Crushed Miscellaneous Base

PCC – Portland Cement Concrete with a 28-day compressive strength of 2,500 pounds per square inch.

We recommend approximately 4 inches of crushed aggregate/miscellaneous base be placed under the PCC. Prior to placement of the new structural pavement section presented above, the subgrade soils should be prepared in accordance with the recommendations provided in the Earthwork of this report. If full-depth AC pavement is used, we recommend that the subgrade soils be recompacted to a relative compaction of 95 percent.

Aggregate base material should conform to the latest specifications in Section 200-2.2 for crushed aggregate base (CAB) or Section 200-2.4 for crushed miscellaneous base (CMB) of the Greenbook and should be compacted to a relative compaction of 95 percent in accordance with ASTM D 1557. Grinding and recycling existing AC and existing base material may be considered as a potential source of CMB material provided they meet the requirements in the "Greenbook." AC should conform to Section 203-6 of the Greenbook and should be compacted to a relative compaction of 95 percent in accordance with ASTM D 1560 or California Test Method (CT) 304.

Pavement sections should be selected based on actual anticipated traffic loading conditions and evaluation of the subgrade materials at the time of construction. We recommend that the paving operations be observed and tested by Ninyo & Moore. We further recommend that mix designs for the various pavements be made by an engineering company specialized in this type of work.

# 10.7 Hardscape

We recommend that new exterior concrete sidewalks and flatwork (hardscape) have a minimum thickness of 4 inches. The hardscape should be underlain by 4 inches of granular material such as CAB or CMB and installed with crack-control joints at an appropriate spacing as designed by

the structural engineer to reduce the potential for shrinkage cracking. Positive drainage should be established and maintained adjacent to flatwork. To reduce the potential for differential offset, joints between the new hardscape and adjacent curbs, existing hardscape, building walls, and/or other structures, and between sections of new hardscape, should be doweled.

# 10.8 Corrosivity

Laboratory testing was performed on a representative sample of near-surface soil to evaluate soil pH, electrical resistivity, water-soluble chloride content, and water-soluble sulfate content. The soil pH and electrical resistivity tests were performed in general accordance with CT 643. The chloride content test was performed in general accordance with CT 422. Sulfate testing was performed in general accordance with CT 417. The laboratory test results are presented in Appendix B.

The soil pH was measured at approximately 6.3 and the electrical resistivity was measured to be approximately 15,661 ohm-cm. The chloride content of the sample was measured to be approximately 25 ppm. The sulfate content of the tested sample was approximately 0.001 percent (i.e., 10 ppm). Based on the laboratory test results and Caltrans (2021) corrosion criteria, the project site would be classified as a non-corrosive site, which is defined as having earth materials less than 500 ppm chlorides, less than 0.15 percent sulfates (i.e., 1,500 ppm), a pH of more than 5.5, and an electrical resistivity of more than 1,500 ohm-cm. We recommend that a corrosion engineer be consulted for further evaluation and recommendations during the project's detailed design phase.

#### **10.9 Concrete Placement**

Concrete in contact with soil or water that contains high concentrations of water-soluble sulfates can be subject to premature chemical and/or physical deterioration. Based on the American Concrete Institute criteria (2019), the potential for sulfate attack is negligible for water-soluble sulfate contents in soil ranging from 0.00 to 0.10 percent by weight and moderate for water-soluble sulfate contents ranging from 0.10 to 0.20 percent by weight. The potential for sulfate attack is severe for water-soluble sulfate contents ranging from 0.20 to 2.00 percent by weight and very severe for water-soluble sulfate contents over 2.00 percent by weight. The soil samples tested for this evaluation, using Caltrans Test Method 417, indicate a water-soluble sulfate content of approximately 0.001 percent by weight. Accordingly, the on-site soils are considered to have a negligible potential for sulfate attack. However, due to the potential variability of the on-site soils, consideration should be given to using Type II/V cement for the project.

In order to reduce the potential for shrinkage cracks in the concrete during curing, we recommend that the concrete for the proposed structure be placed with a slump of 4 inches based on ASTM C 143. The slump should be checked periodically at the site prior to concrete placement. We further recommend that concrete cover over reinforcing steel for foundations be provided in accordance with CBC (2022). The structural engineer should be consulted for additional concrete specifications.

# 10.10 Drainage

Positive surface drainage is imperative for satisfactory site performance. Positive drainage should be provided and maintained to transport surface water away from foundations and other site improvements. Positive drainage is defined as a slope of 5 percent or more (2 percent or more if paved) for a distance of 10 feet or more away from the foundations. Surface water should not be allowed to pond adjacent to the footings. Concentrated runoff should not be allowed to flow over asphalt pavement as this can result in early deterioration of the pavement. Area drains for landscaped and paved areas are recommended.

#### 11 CONSTRUCTION OBSERVATION

The recommendations provided in this report are based on our understanding of the proposed project and on our evaluation of the data collected based on subsurface conditions disclosed by widely spaced exploratory borings. It is imperative that the interpolated subsurface conditions be checked by our representative during construction. Observation and testing of compacted fill and backfill should also be performed by our representative during construction. We further recommend that the project plans and specifications be reviewed by this office prior to construction. It should be noted that, upon review of these documents, some recommendations presented in this report might be revised or modified.

During construction, we recommend that the duties of the geotechnical consultant include, but not be limited to:

- Observing site clearing, grubbing, and removals.
- Observing excavation bottoms and the placement and compaction of fill and trench backfill.
- Evaluating on-site soil for suitability of its use as engineered fill/structural backfill prior to placement.
- Evaluating imported materials prior to their use as fill, if any.
- Performing field tests to evaluate fill compaction.
- Observing foundation excavations for bearing materials and cleaning prior to placement of reinforcing steel or concrete.

 Performing material testing services including concrete compressive strength and steel tensile strength tests and inspections.

The recommendations provided in this report are based on the assumption that Ninyo & Moore will provide geotechnical observation and testing services during construction. In the event that the services of Ninyo & Moore are not utilized during construction, we request that the selected consultant provide the owner with a letter (with a copy to Ninyo & Moore) indicating that they fully understand Ninyo & Moore's recommendations, and that they are in full agreement with the design parameters and recommendations contained in this report.

#### 12 LIMITATIONS

The field evaluation, laboratory testing, and geotechnical analyses presented in this geotechnical report have been conducted in general accordance with current practice and the standard of care exercised by geotechnical consultants performing similar tasks in the project area. No warranty, expressed or implied, is made regarding the conclusions, recommendations, and opinions presented in this report. There is no evaluation detailed enough to reveal every subsurface condition. Variations may exist and conditions not observed or described in this report may be encountered during construction. Uncertainties relative to subsurface conditions can be reduced through additional subsurface exploration. Additional subsurface evaluation will be performed upon request. Please also note that our evaluation was limited to assessment of the geotechnical aspects of the project, and did not include evaluation of structural issues, environmental concerns, or the presence of hazardous materials.

This document is intended to be used only in its entirety. No portion of the document, by itself, is designed to completely represent any aspect of the project described herein. Ninyo & Moore should be contacted if the reader requires additional information or has questions regarding the content, interpretations presented, or completeness of this document.

This report is intended for design purposes only. It does not provide sufficient data to prepare an accurate bid by contractors. It is suggested that the bidders and their geotechnical consultant perform an independent evaluation of the subsurface conditions in the project areas. The independent evaluations may include, but not be limited to, review of other geotechnical reports prepared for the adjacent areas, site reconnaissance, and additional exploration and laboratory testing.

Our conclusions, recommendations, and opinions are based on an analysis of the observed site conditions. If geotechnical conditions different from those described in this report are encountered, our office should be notified, and additional recommendations, if warranted, will be provided upon request. It should be understood that the conditions of a site could change with


time as a result of natural processes or the activities of man at the subject site or nearby sites. In addition, changes to the applicable laws, regulations, codes, and standards of practice may occur due to government action or the broadening of knowledge. The findings of this report may, therefore, be invalidated over time, in part or in whole, by changes over which Ninyo & Moore has no control.

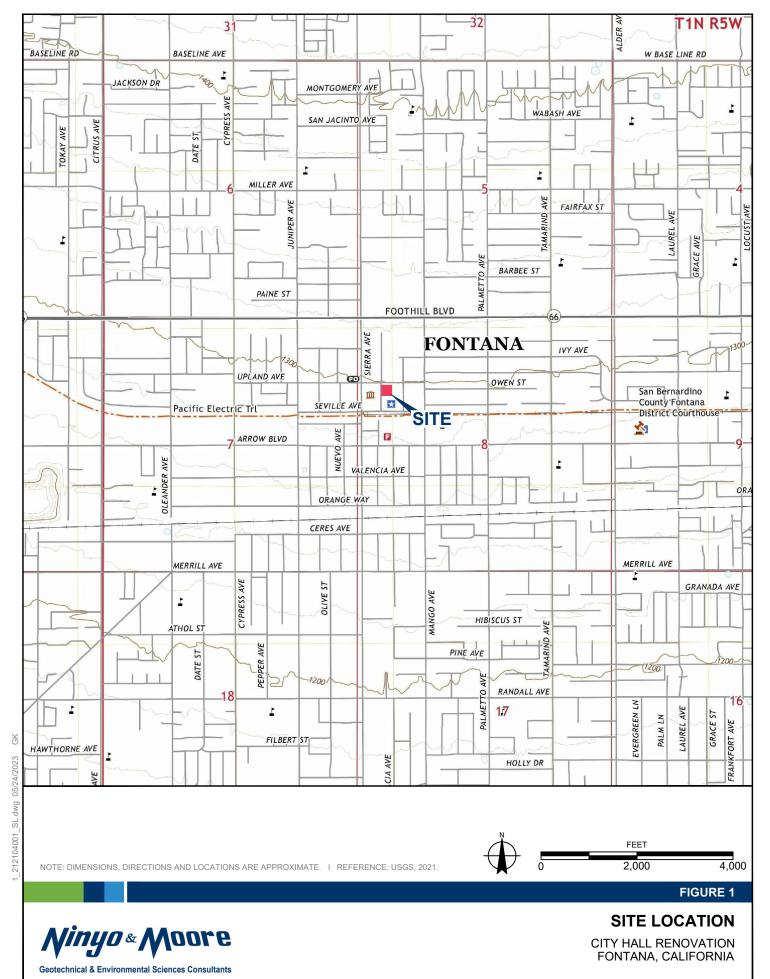
This report is intended exclusively for use by the client. Any use or reuse of the findings, conclusions, and/or recommendations of this report by parties other than the client is undertaken at said parties' sole risk.

### 13 REFERENCES

- Abrahamson, N.A., Silva, W.J. and Kamai, R., 2014, Summary of the ASK14 Ground Motion Relation for Active Crustal Regions, Earthquake Spectra: Vol. 30, No. 3, pp. 1025-1055, dated August.
- American Concrete Institute (ACI), 2022, ACI Collection of Concrete Codes, Specifications, and Practices.
- American Concrete Institute (ACI), 2019, Building Code Requirements for Structural Concrete (ACI 318-19) and Commentary (ACI 318R-19).
- American Society of Civil Engineers (ASCE), 2016, Minimum Design Loads and Associated Criteria for Building and Other Structures, ASCE Standard 7-16.
- Applied Technology Council (ATC), 2023, Hazards by Location, https://hazards.atcouncil.org/.
- ASTM International (ASTM), 2022, Annual Book of ASTM Standards, West Conshohocken, Pennsylvania.
- Boore, D.M., Stewart, J.P., Seyhan, E., and Atkinson, G.M., 2014, NGA-West2 Equations for Predicting PGA, PGV, and 5% Damped PSA for Shallow Crustal Earthquakes, Earthquake Spectra, Vol. 30, No. 3, pp. 1057-1085, dated August.
- Brandenberg, S.J., Bellana, N., and Shantz, T., 2010, Shear Wave Velocity as Function of SPT Penetration Resistance and Vertical Effective Stress at California Bridge Sites, Soil Dynamics and Earthquake Engineering, 30, pp. 1026-1035.
- Building Seismic Safety Council, 2015, National Earthquake Hazards Reduction Program (NEHRP) Recommended Seismic Provisions for New Buildings and Other Structures (FEMA P-1051), dated July.
- California Building Standards Commission, 2022, California Building Code: California Code of Regulations, Title 24, Part 2, Volumes 1 and 2, based on the 2021 International Building Code.
- California Department of Transportation (Caltrans), 2021, Corrosion Guidelines, Version 3.2, Division of Engineering Services, Materials Engineering and Testing Services, Corrosion Technology Branch, dated May.
- California Department of Transportation (Caltrans), 2020a, CalME software program, Version 3.DD001.3, dated August.
- California Department of Transportation (Caltrans), 2020b, Highway Design Manual, Seventh Edition, dated July 1.
- California Department of Water Resources, 2023, Water Data Library, www.water.ca.gov/waterdatalibrary.
- California Geological Survey (CGS), 2018, Earthquake Fault Zones, A Guide for Government Agencies, Property Owners/Developers, and Geoscience Practitioners for Assessing Fault Rupture Hazards in California: Special Publication 42.
- California Geological Survey (CGS), 2015, CGS Map Sheet 48: Shear-wave Velocity in Upper 30m of Surficial Geology (Vs30); https://maps.conservation.ca.gov/cgs/DataViewer/, dated May 24.
- California Geological Survey, 2008, Guidelines for Evaluating and Mitigating Seismic Hazards in California, Special Publication 117A, dated September 11.
- Campbell, K.W., and Bozorgnia, Y., 2014, NGA-West2 Ground Motion Model for the Average Horizontal Components of PGA, PGV, and 5% Damped Linear Acceleration Response Spectra, Earthquake Spectra, Vol. 30, No. 3, pp. 1087-1115, dated August.

- Chiou, B. S.-J., and Youngs, R.R., 2014, Update of the Chiou and Youngs NGA Model for the Average Horizontal Component of Peak Ground Motion and Response Spectra, Earthquake Spectra, August 2014, Vol. 30, No. 3, dated August.
- Federal Emergency Management Agency, 2008, Flood Insurance Rate Map, City of Fontana, California and Incorporated Areas, Map Number 06037C1700F, effective date September 26.
- GoogleEarth, 2023, Website for Viewing Aerial Photographs, http://maps.google.com/.
- Historical Aerials, 2022, www.historicaerials.com, accessed November 17.
- Morton, D.M., and Miller, F.K., 2006, Geologic Map of the San Bernardino and Santa Ana 30 x 60 Minute Quadrangle, California: United States Geologic Survey, Scale 1:100,000.
- Naval Facilities Engineering Command (NAVFAC), 1979, Civil Engineering Pavements Design Manual 5.4, dated October.
- Ninyo & Moore, 2022, Qualifications to Provide Geotechnical Services for City Hall Renovation Project Phase 1, City of Fontana (SQ-06-DE-23), Proposal No. 04-03777, dated September 9.
- Norris, R.M., and Webb, R.W., 1990, Geology of California, Second Edition: John Wiley & Sons.
- Public Works Standard, Inc., 2018, The "Greenbook": Standard Specifications for Public Works Construction, with Errata No. 1, dated 2019: BNI Building News, Vista, California.
- San Bernardino County, 2013, Technical Guidance Document for Water Quality Management Plans, dated June 7.
- San Bernardino County Land Use Services, 2009, San Bernardino County Land Use Plan, General Plan, Geologic Hazard Overlays, Scale 1:115,200.
- Seyhan, E, 2014, Weighted Average 2014 NGA West-2 GMPE, Pacific Earthquake Engineering Research Center.
- Southern California Earthquake Center (SCEC), 2014, Community Velocity Model, Version 4, Iteration 26.
- United States Geological Survey, 2023, Unified Hazard Tool; https://earthquake.usgs.gov/hazards/interactive/.
- United States Geological Survey, 2023, Quaternary Fault and Fold Database of the United States, https://www.usgs.gov/natural-hazards/earthquakehazards/hazards.
- United States Geological Survey, 2021, Fontana, California, Quadrangle, 7.5 Minute Series: Scale 1:24,000; The National Map, US Topo.
- United States Geological Survey and Southern California Earthquake Center, 2021, Open Seismic Hazard Analysis, Version 1.5.2, released June 3, http://www.opensha.org/.
- United States Geological Survey, 2008, National Seismic Hazard Maps, http://geohazards.usgs.gov/cfusion/hazfaults search/hf search main.cfm.





212104001 I 5/23



LEGEND\_



BORING; TD=TOTAL DEPTH IN FEET



PERCOLATION TEST; TD=TOTAL DEPTH IN FEET

NOTE: DIMENSIONS, DIRECTIONS AND LOCATIONS ARE APPROXIMATE. I REFERENCE: GOOGLE EARTH, 2022.



FIGURE 2

# *Ninyo* & Moore

Geotechnical & Environmental Sciences Consultants

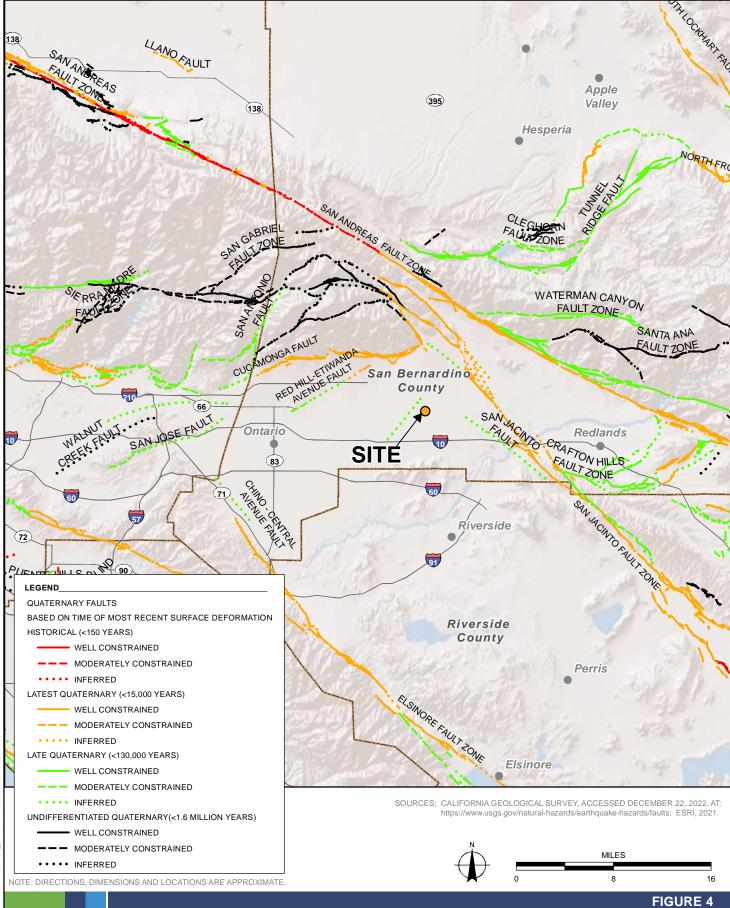
## **BORING LOCATIONS**

욧 3\_212104001\_RG.dwg 12/21/2022

Geotechnical & Environmental Sciences Consultants

CITY HALL RENOVATION FONTANA, CALIFORNIA

212104001 I 5/23



212104001

*Ninyo* & Moore

Geotechnical & Environmental Sciences Consultants

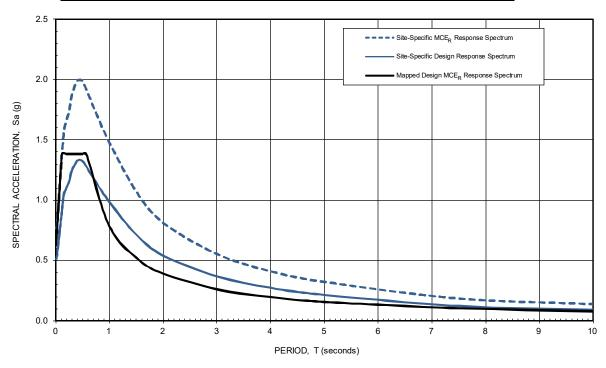


### **FAULT LOCATIONS**

PERIOD (seconds)	SITE-SPECIFIC MCE <sub>R</sub> RESPONSE SPECTRUM Sa (g)	SITE-SPECIFIC DESIGN RESPONSE SPECTRUM Sa (g)
0.010	0.768	0.512
0.020	0.784	0.522
0.030	0.843	0.562
0.050	0.963	0.642
0.075	1.113	0.742
0.100	1.262	0.841
0.150	1.561	1.041
0.200	1.660	1.107
0.250	1.739	1.160
0.300	1.869	1.246
0.400	1.990	1.327

PERIOD (seconds)	SITE-SPECIFIC MCE <sub>R</sub> RESPONSE SPECTRUM Sa (g)	SITE-SPECIFIC DESIGN RESPONSE SPECTRUM Sa (g)
0.500	1.986	1.324
0.750	1.724	1.149
1.000	1.476	0.984
1.500	1.071	0.714
2.000	0.813	0.542
3.000	0.553	0.369
4.000	0.410	0.273
5.000	0.322	0.215
7.500	0.184	0.123
10.000	0.138	0.092

S <sub>MS</sub> =	1.791 q	S <sub>M1</sub> =	1.659 g	S <sub>DS</sub> =	1.194 g	S <sub>D1</sub> =	1.106 g	PGA <sub>M</sub> =	0.750 g
IVIO	0	141.1		- 03		D1			



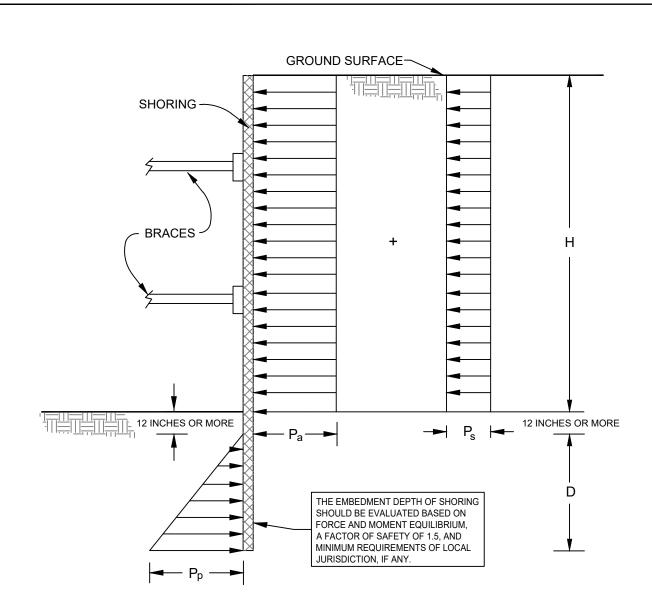
#### NOTES

- 1 The probabilistic ground motion spectral response accelerations are based on the risk-targeted Maximum Considered Earthquake (MCE<sub>R</sub>) having a 2% probability of exceedance in 50 years in the maximum direction using the Chiou & Youngs (2014), Campbell & Bozorgnia (2014), Boore et al. (2014), and Abrahamson et al. (2014) attenuation relationships and the risk coefficients per ASCE 7-16 Section 21.2.1.1.
- 2 The deterministic ground motion spectral response accelerations are the 84th percentile geometric mean values in the maximum direction using the Chiou & Youngs (2014), Campbell & Bozorgnia (2014), Boore et al. (2014), and Abrahamson et al. (2014) attenuation relationships for deep soil sites considering a Mw 8.0 event on the San Jacinto fault zone located 8.6 kilometers from the site. It conforms with the lower bound limit per ASCE 7-16 Section 21.2.2.
- 3 The Site-Specific MCE<sub>R</sub> Response Spectrum is the lesser of the spectral ordinates of the deterministic and probabilistic accelerations at each period per ASCE 7-16 Section 21.2.3. The Site-Specific Design Response Spectrum conforms with the lower bound limit per ASCE 7-16 Section 21.3.
- 4 The Mapped Design MCE<sub>R</sub>Response Spectrum is computed from the mapped spectral ordinates modified for Site Class D (stiff soil profile) per ASCE 7-16 Section 11.4. It is presented for the sake of comparison.

FIGURE 5







#### NOTES:

- 1. APPARENT LATERAL EARTH PRESSURE,  $P_{a}$   $P_{a}$  = 24H psf
- 2. CONSTRUCTION TRAFFIC INDUCED SURCHARGE PRESSURE,  $P_g$   $P_g$  = 120 psf
- 3. PASSIVE LATERAL EARTH PRESSURE,  $P_p = 350D$  psf
- 4. ASSUMES GROUNDWATER IS NOT PRESENT
- 5. SURCHARGES FROM EXCAVATED SOIL OR CONSTRUCTION MATERIALS ARE NOT INCLUDED
- 6. H AND D ARE IN FEET

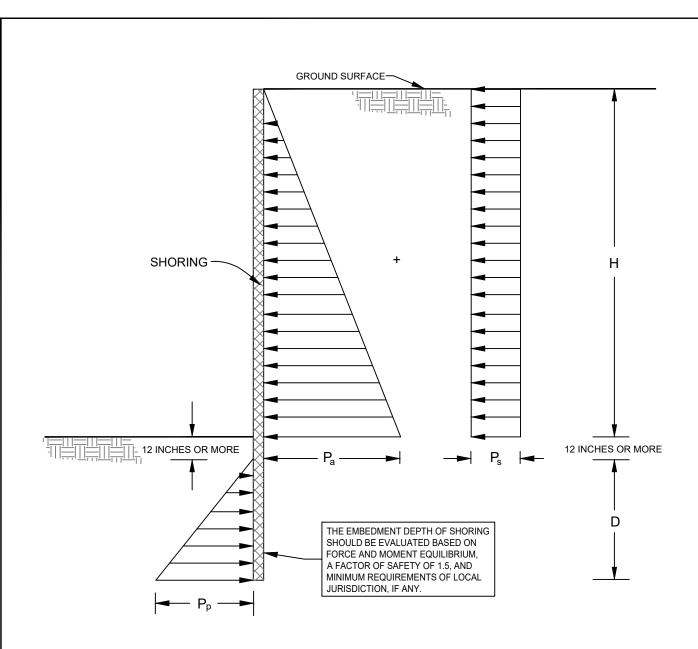
NOT TO SCALE

FIGURE 6

# LATERAL EARTH PRESSURES FOR BRACED EXCAVATION







#### NOTES:

- 1. ACTIVE LATERAL EARTH PRESSURE,  $P_a$  = 37H psf
- 2. CONSTRUCTION TRAFFIC INDUCED SURCHARGE PRESSURE,  $P_S$   $P_S = 72 \text{ psf}$
- 3. PASSIVE LATERAL EARTH PRESSURE,  $P_p$  $P_p = 350D \text{ psf}$
- 4. ASSUMES GROUNDWATER IS NOT PRESENT
- 5. H AND D ARE IN FEET

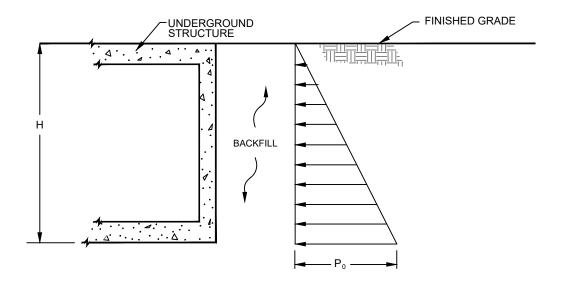
NOT TO SCALE

#### FIGURE 7

# LATERAL EARTH PRESSURES FOR TEMPORARY CANTILEVERED SHORING







STATIC PRESSURE

#### NOTES:

- 1. APPARENT LATERAL EARTH PRESSURES,  $P_0$   $P_0 = 56H \text{ psf}$
- 2. SURCHARGE PRESSURES CAUSED BY VEHICLES OR NEARBY STRUCTURES ARE NOT INCLUDED
- 3. HIS IN FEET

NOT TO SCALE

FIGURE 8

# LATERAL EARTH PRESSURES FOR UNDERGROUND STRUCTURES

CITY HALL RENOVATION FONTANA, CALIFORNIA

212104001 I 5/23

*Ninyo & Moore* 

# **APPENDIX A**

**Boring Logs** 

### **APPENDIX A**

#### **BORING LOGS**

#### Field Procedure for the Collection of Disturbed Samples

Disturbed soil samples were obtained in the field using the following method.

### **Bulk Samples**

Bulk samples of representative earth materials were obtained from the exploratory borings. The samples were bagged and transported to the laboratory for testing.

#### **The Standard Penetration Test (SPT) Sampler**

Disturbed drive samples of earth materials were obtained by means of a Standard Penetration Test sampler. The sampler is composed of a split barrel with an external diameter of 2 inches and an unlined internal diameter of 1-3/8 inches. The sampler was driven into the ground 18 inches with a 140-pound hammer free-falling from a height of 30 inches in general accordance with ASTM D 1586. The blow counts were recorded for every 6 inches of penetration; the blow counts reported on the logs are those for the last 12 inches of penetration. Soil samples were observed and removed from the sampler, bagged, sealed and transported to the laboratory for testing.

#### Field Procedure for the Collection of Relatively Undisturbed Samples

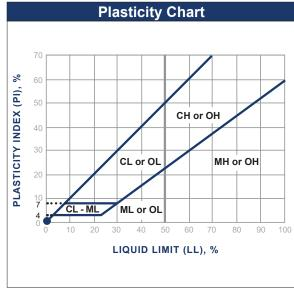
Relatively undisturbed soil samples were obtained in the field using the following method.

#### The Modified Split-Barrel Drive Sampler

The sampler, with an external diameter of 3 inches, was lined with 1-inch-long, thin brass rings with inside diameters of approximately 2.4 inches. The sample barrel was driven into the ground with the weight of a hammer of the drill rig in general accordance with ASTM D 3550. The driving weight was permitted to fall freely. The approximate length of the fall, the weight of the hammer, and the number of blows per foot of driving are presented on the boring logs as an index to the relative resistance of the materials sampled. The samples were removed from the sample barrel in the brass rings, sealed, and transported to the laboratory for testing.

	Soil Clas	sification C	hart	Per AST	M D 2488
_				Seco	ndary Divisions
	rimary Divis	sions	Gro	oup Symbol	Group Name
		CLEAN GRAVEL	×	GW	well-graded GRAVEL
		less than 5% fines		GP	poorly graded GRAVEL
	GRAVEL			GW-GM	well-graded GRAVEL with silt
	more than 50% of	GRAVEL with DUAL		GP-GM	poorly graded GRAVEL with silt
	coarse fraction	CLASSIFICATIONS 5% to 12% fines		GW-GC	well-graded GRAVEL with clay
	retained on			GP-GC	poorly graded GRAVEL with clay
	No. 4 sieve	GRAVEL with		GM	silty GRAVEL
COARSE- GRAINED		FINES more than		GC	clayey GRAVEL
SOILS more than		12% fines		GC-GM	silty, clayey GRAVEL
50% retained		CLEAN SAND		SW	well-graded SAND
on No. 200 sieve		less than 5% fines		SP	poorly graded SAND
		SAND with DUAL CLASSIFICATIONS 5% to 12% fines		SW-SM	well-graded SAND with silt
	SAND 50% or more			SP-SM	poorly graded SAND with silt
	of coarse fraction				SW-SC
	passes No. 4 sieve			SP-SC	poorly graded SAND with clay
		SAND with FINES		SM	silty SAND
		more than 12% fines		sc	clayey SAND
		12 /0 111165		SC-SM	silty, clayey SAND
				CL	lean CLAY
	SILT and	INORGANIC		ML	SILT
	CLAY liquid limit			CL-ML	silty CLAY
FINE-	less than 50%	ORGANIC		OL (PI > 4)	organic CLAY
GRAINED SOILS		ONOANIO		OL (PI < 4)	organic SILT
50% or more passes		INORGANIC		СН	fat CLAY
No. 200 sieve	SILT and CLAY	INONGAINIC		МН	elastic SILT
	liquid limit 50% or more	ORGANIC		OH (plots on or above "A"-line)	organic CLAY
		URGANIC		OH (plots below "A"-line)	organic SILT
	Highly (	Organic Soils		PT	Peat

		Grai	n Size	
Desc	ription	Sieve Size	Grain Size	Approximate Size
Bou	lders	> 12" > 12"		Larger than basketball-sized
Cok	bles	3 - 12"	3 - 12"	Fist-sized to basketball-sized
Gravel			3/4 - 3"	Thumb-sized to fist-sized
Glavei	Fine	#4 - 3/4"	0.19 - 0.75"	Pea-sized to thumb-sized
	Coarse	#10 - #4	0.079 - 0.19"	Rock-salt-sized to pea-sized
Sand	Medium	#40 - #10	0.017 - 0.079"	Sugar-sized to rock-salt-sized
	Fine	#200 - #40	0.0029 - 0.017"	Flour-sized to sugar-sized
Fi	nes	Passing #200	< 0.0029"	Flour-sized and smaller



Ар	Apparent Density - Coarse-Grained Soil											
	Spooling C	able or Cathead	Automatic Trip Hammer									
Apparent Density	SPT (blows/foot)	Modified Split Barrel (blows/foot)	SPT (blows/foot)	Modified Split Barrel (blows/foot)								
Very Loose	≤ 4	≤ 8	≤ 3	≤ 5								
Loose	5 - 10	9 - 21	4 - 7	6 - 14								
Medium Dense	11 - 30	22 - 63	8 - 20	15 - 42								
Dense	31 - 50	31 - 50 64 - 105		43 - 70								
Very Dense	> 50	> 105	> 33	> 70								

	Consistency - Fine-Grained Soil											
	Spooling Ca	able or Cathead	Automatic Trip Hammer									
Consis- tency	SPT (blows/foot)	Modified Split Barrel (blows/foot)	SPT (blows/foot)	Modified Split Barrel (blows/foot)								
Very Soft	< 2	< 3	< 1	< 2								
Soft	2 - 4	3 - 5	1 - 3	2 - 3								
Firm	5 - 8	6 - 10	4 - 5	4 - 6								
Stiff	9 - 15 11 - 20		6 - 10	7 - 13								
Very Stiff	16 - 30	16 - 30 21 - 39		14 - 26								
Hard	> 30	> 39	> 20	> 26								



	Bulk SAMPLES Driven	BLOWS/FOOT	MOISTURE (%)	DRY DENSITY (PCF)	SYMBOL	CLASSIFICATION U.S.C.S.	BORING LOG EXPLANATION SHEET
0							Bulk sample.
							Modified split-barrel drive sampler.
							No recovery with modified split-barrel drive sampler.
							Sample retained by others.
							Standard Penetration Test (SPT).
5—							No recovery with a SPT.
†	X	X/XX					Shelby tube sample. Distance pushed in inches/length of sample recovered in inches.
							No recovery with Shelby tube sampler.
							Continuous Push Sample.
			Ş				Seepage.
10			<u></u>				Groundwater encountered during drilling. Groundwater measured after drilling.
			Ŧ				Gloundwater measured after drilling.
						SM	MAJOR MATERIAL TYPE (SOIL):
	-					CL	Solid line denotes unit change.  Dashed line denotes material change.
							Attitudes Chiles/Dis
+							Attitudes: Strike/Dip b: Bedding
15—							c: Contact j: Joint
							f: Fracture F: Fault
							cs: Clay Seam
							s: Shear bss: Basal Slide Surface
							sf: Shear Fracture sz: Shear Zone
							sbs: Shear Bedding Surface
20					///		The total depth line is a solid line that is drawn at the bottom of the boring.



	SAMPLES			CF)		z	DATE DRILLED12/8/22 BORING NOB-1		
feet)	SAN	100	E (%)	Y	۲	ATIO S.	GROUND ELEVATION 1,296' ± (MSL) SHEET 1 OF 1		
DEPTH (feet)		BLOWS/FOOT	MOISTURE	LISN	YMB(	SYMBOL	SIFIC	S.C.	METHOD OF DRILLING 8" Hollow-Stem Auger (MR Drilling)
DEF	Bulk	BLO	MOIS	DRY DENSITY (PCF)	Ś	CLASSIFICATION U.S.C.S.	DRIVE WEIGHT 140 lbs. (Auto. Trip Hammer) DROP 30"		
				JO.		O	SAMPLED BY VAM LOGGED BY VAM REVIEWED BY MLP  DESCRIPTION/INTERPRETATION		
0						SM	ASPHALT CONCRETE: Approximately 3 inches thick.		
-							ALLUVIUM: Yellowish brown, moist, medium dense, silty SAND with gravel; few cobbles.		
_									
		L			r (3 (30)	 SP-SM	Yellowish brown, moist, medium dense, poorly graded SAND with silt and gravel; trace		
-		41	3.4	124.2	11334 11334 11334 11334		cobbles.		
-						GP-GM	Yellowish brown, moist, dense, poorly graded GRAVEL with silt and sand; trace cobbles.		
10 -						O. O			
10		49	2.5	130.9					
-									
-									
		50/6"					Very dense.		
-									
-									
20 -		50/0"					Constitution of the sale of th		
		50/3"					Sampler refusal on cobble; difficult drilling.		
-									
=		-				SP-SM	Yellowish brown, moist, very dense, poorly graded SAND with silt and gravel.		
_		62			r 130an 1449 P 1144 P 1144 P 1144 P				
					e idahi		Total Depth = 26.5 feet. Groundwater was not encountered during drilling.		
-	+	-					Backfilled with cement-bentonite grout and capped with concrete on 12/8/22.		
30 -							Notes: Groundwater, though not encountered at the time of drilling, may rise to a higher level due		
							to seasonal variations in precipitation and several other factors as discussed in the report.		
							The ground elevation shown above is an estimation only. It is based on our interpretations of published maps and other documents reviewed for the purposes of this evaluation. It is		
-	+	-					not sufficiently accurate for preparing construction bids and design documents.		
-									
-		1							
40 -							FIGURE A. 1		

	SAMPLES		_	CF)		z	DATE DRILLED 12/8/22 BORING NO. B-2	
(feet)	SAN	00T	E (%)	\ \ (P(	۲	ATIO S.	GROUND ELEVATION 1,296' ± (MSL) SHEET 1 OF 3	
ОЕРТН (		BLOWS/FOOT	MOISTURE (%)	LISN	YMB(	SYMBOL	SIFIC I.S.C.	METHOD OF DRILLING 8" Hollow-Stem Auger (MR Drilling)
DE	Bulk Driven	BLO	MOIS	DRY DENSITY (PCF)	S	CLASSIFICATION U.S.C.S.	DRIVE WEIGHT140 lbs. (Auto. Trip Hammer) DROP30"	
	]			IQ			SAMPLED BY VAM LOGGED BY VAM REVIEWED BY MLP DESCRIPTION/INTERPRETATION	
0						SM	ASPHALT CONCRETE: Approximately 4 inches thick.	
-							ALLUVIUM: Yellowish brown, moist, medium dense, silty SAND; few gravel.	
					111114 14114 141416	SP-SM	Yellowish brown, moist, medium dense, poorly graded SAND with silt and gravel; trace cobbles.	
							Cobbies.	
-		31	2.0	124.3				
_					619991 14991 14991 14991			
					064993 014433 14443 177243			
10 –		77					Very dense.	
-								
						GP-GM	Yellowish brown, moist, very dense, poorly graded GRAVEL with silt and sand; trace	
-							cobbles.	
-		82	2.3	130.2				
_								
20 –		53					Dense.	
-						SP-SM	Yellowish brown, moist, dense, poorly graded SAND with silt and gravel.	
					66 44 46 6 64 34 6 14 14 4 6 14 14 4 6			
_					1,4100,6 11,000,0 11,000,0 11,000,0			
-		50/4"			r 130/11 (144/4) (144/4) (144/4)		Very dense.	
					663946 VE1276 CE1276 LE1266			
_					(1990) (1990) (1990)			
30 –		50/5"			143603 66663 14363 14363			
_					7.23 27 13 67.23 43 7.43 27.13 1.23 27.13			
					64394 64394 64394 64394			
-								
-		74			(1) (1) (1) (2) (1) (2) (1) (2)			
-					149811 149811 149811 149811			
40 –							FIGURE A- 2	

	ES						DATE DOUGE
_	SAMPLES		(9	CF)		Z O	DATE DRILLED BORING NO B-2
DEPTH (feet)	S⊳	BLOWS/FOOT	MOISTURE (%)	TY (F	Q O	CATIC S.S.	GROUND ELEVATION 1,296' ± (MSL) SHEET 2 OF 3
PTH	ا	I/S/M	STUF	ENSI	SYMBOL	SIFIC J.S.C	METHOD OF DRILLING 8" Hollow-Stem Auger (MR Drilling)
DE	Bulk Driven	BLC	MO	DRY DENSITY (PCF)	0)	CLASSIFICATION U.S.C.S.	DRIVE WEIGHT140 lbs. (Auto. Trip Hammer) DROP30"
							SAMPLED BY VAM LOGGED BY VAM REVIEWED BY MLP
40		100/9"			1650	SP-SM	ALLUVIUM: (Continued) Yellowish brown, moist, very dense, poorly graded SAND with silt and gravel.
_	$\bot$	100/9					Yellowish brown, moist, very dense, poorly graded SAND with silt and gravel.
					1.00.41	 SP	Yellowish brown, moist, dense, poorly graded SAND.
-						OI .	, , , , , , , , , , , , , , , , , , , ,
-		32					
-						SP-SM	Yellowish brown, moist, very dense, poorly graded SAND with silt and gravel.
50 -		= 0 /= II					
		50/5"			61 aa 31 7.43 40 14 67 73 34 7		
-					1,010'0'1 1,010'0'1 1,010'0'1 1,010'0'1		
-					1 2 2 2 1 1 1 1 1 1 1 1 1 1 1 1 1 1 1 1		
		50/5"					
_					((194); ((293); ((194); ((194);		
-							
60 -					6 6 3 3 3 3 3 3 3 3 3 3 3 3 3 3 3 3 3 3		
00		90/11"					
-					66690 6690 1690 1690 1690 1690 1690 1690		
=					1.639013 0013041 1013013 1.00013		
					61334 14134 14134 14131		
-		57			1.63 9 4 6 1.63 9 6 6 1.63 9 6 6 1.63 9 7 6		
_							
70 –		25					Dense; trace gravel.
-					renovi crease i.e.e.e.e criose criose		
					(1990) (1990) (1990) (1990)		
-					1496 1494 1494 1494		
=		50/3"			6094 1004 1004 1004 1004		Very dense.
-					F 130.41 1.410.11 1.410.11 1.410.11		
80 –							FIGURE A- 3

	SAMPLES			CF)		z	DATE DRILLED12/8/22 BORING NOB-2
feet)	SA		E (%)	\ \ \	၂	ATIO S.	GROUND ELEVATION 1,296' ± (MSL) SHEET3 OF3
DEPTH (feet)		BLOWS/FOOT	MOISTURE (%)	LISN	SYMBOL	SIFIC	METHOD OF DRILLING 8" Hollow-Stem Auger (MR Drilling)
DE	Bulk	BLO	MO	DRY DENSITY (PCF)	S	CLASSIFICATION U.S.C.S.	DRIVE WEIGHT140 lbs. (Auto. Trip Hammer) DROP30"
				۵		)	SAMPLED BY VAM LOGGED BY VAM REVIEWED BY MLP  DESCRIPTION/INTERPRETATION
80		89				SM	ALLUVIUM: (Continued) Yellowish brown, moist, very dense, silty SAND; little gravel. Total Depth = 81.5 feet.
-		-					Groundwater was not encountered during drilling.  Backfilled with cement-bentonite grout and capped with concrete on 12/8/22.
-							Notes: Groundwater, though not encountered at the time of drilling, may rise to a higher level due to seasonal variations in precipitation and several other factors as discussed in the report.  The ground elevation shown above is an estimation only. It is based on our interpretations
-							of published maps and other documents reviewed for the purposes of this evaluation. It is not sufficiently accurate for preparing construction bids and design documents.
90 –							
-							
-							
-		_					
-		-					
100 –		_					
_		-					
-		=					
-							
110 -		_					
-		_					
-		_					
-							
_							
120 –							
120							FIGURE A- 4

	SAMPLES		(	CF)		Z	DATE DRILLED BORING NO B-3
(feet)	SAI	T00:	(%) ∃		<u>ار</u>	CLASSIFICATION U.S.C.S.	GROUND ELEVATION 1,295' ± (MSL) SHEET 1 OF 1
DEPTH (	ے	BLOWS/FOOT	MOISTURE	DRY DENSITY (PCF)	SYMBOL	SIFIC J.S.C	METHOD OF DRILLING 8" Hollow-Stem Auger (MR Drilling)
DE	Bulk Driven	BLO	MOI	DRIVE WEIGHT140 lbs. (Auto. Trip Hammer) DROP30"			
				۵			SAMPLED BY VAM LOGGED BY VAM REVIEWED BY MLP DESCRIPTION/INTERPRETATION
0						SM	ASPHALT CONCRETE: Approximately 4 inches thick.
-							FILL: Brown, moist, medium dense, silty SAND; few gravel; trace cobbles.
-						SP-SM	ALLUVIUM:
-		82					Yellowish brown, moist, very dense, poorly graded SAND with gravel.
-							
10 –		83	2.9	124.5			
_		65	2.9	124.5		GP-GM	Yellowish brown, moist, very dense, poorly graded GRAVEL with silt and sand; trace cobbles.
-							
-	Г	50/5"	3.0	122.7			
-							
20							
20 –		82					
-				L			
-					6 19 10 10 1 45 10 10 1 6 10 10 1 7 10 10 10	SP-SM	Yellowish brown, moist, very dense, poorly graded SAND with silt and gravel; trace cobbles.
_		50/5"			619934) 619934) 619936)		Tatal Darth Of Ofert
							Total Depth = 25.9 feet.  Groundwater was not encountered during drilling.  Backfilled with cement-bentonite grout and capped with concrete on 12/9/22.
-							Notes:
30 -							Groundwater, though not encountered at the time of drilling, may rise to a higher level due to seasonal variations in precipitation and several other factors as discussed in the report.
_							The ground elevation shown above is an estimation only. It is based on our interpretations
							of published maps and other documents reviewed for the purposes of this evaluation. It is not sufficiently accurate for preparing construction bids and design documents.
_							
=							
-							
40							
40 –							FIGURE A- 5

	SAMPLES			(F)		7	DATE DRILLED BORING NO B-4
eet)	SAN	00T	E (%)	Y (PC	٦	ATION S.	GROUND ELEVATION 1,297' ± (MSL) SHEET 1 OF 1
DEPTH (feet)		BLOWS/FOOT	MOISTURE	LISN	SYMBOL	SIFIC,	METHOD OF DRILLING 8" Hollow-Stem Auger (MR Drilling)
DEF	Bulk	BLO	MOIS	DRY DENSITY (PCF)	က်	CLASSIFICATION U.S.C.S.	DRIVE WEIGHT 140 lbs. (Auto. Trip Hammer) DROP 30"
				IO		0	SAMPLED BY VAM LOGGED BY VAM REVIEWED BY MLP  DESCRIPTION/INTERPRETATION
0						SM	ASPHALT CONCRETE: Approximately 4 inches thick.
-		_					ALLUVIUM: Yellowish brown, moist, medium dense, silty SAND with gravel and cobbles.
-					F 133211 14177	SP-SM	Yellowish brown, moist, medium dense, poorly graded SAND with silt and gravel; trace cobbles.
-		34	4.4	127.8	1,63,000 013,333 1,033,3 1,033,3 1,033,3 1,033,3 1,033,3 1,033,3 1,033,3 1,033,3 1,0		CODDIES.
_					1,633013 0013341 0643013 10013741		
					14140 661340 643340 143374		
10 -		32	2.1	119.4			
-	-				6 6 3 3 3 3 3 3 3 3 3 3 3 3 3 3 3 3 3 3		
					6 6 3 3 3 3 3 3 3 3 3 3 3 3 3 3 3 3 3 3		
		82			613333 61333 61333 613361		Very dense.
-		02			(1990) 121773 (1190) (1290)		very derise.
-					66999 1001011 66999 66999		
20 -		50/0"			663343 663333 1263243 663344		
_		50/3"			663300 663300 1063300 6433200		
		L			( ( 4 4 5 1 1 1 1 1 1 1 1 1 1 1 1 1 1 1 1 1		
-						SM	Yellowish brown, moist, very dense, silty SAND with gravel.
-		49					Total Donth 26 F foot
_		-					Total Depth = 26.5 feet.  Groundwater was not encountered during drilling.  Backfilled with cement-bentonite grout and capped with concrete on 12/8/22.
							Notes:
30 -							Groundwater, though not encountered at the time of drilling, may rise to a higher level due to seasonal variations in precipitation and several other factors as discussed in the report.
-	$\vdash$	_					The ground elevation shown above is an estimation only. It is based on our interpretations
-							of published maps and other documents reviewed for the purposes of this evaluation. It is not sufficiently accurate for preparing construction bids and design documents.
-							
-							
40 -							FIGURE A- 6

*Minyo* « Moore Geotechnical & Environmental Sciences Consultants

**CITY HALL RENOVATION FONTANA, CALIFORNIA** 5/23

212104001

	SAMPLES			(F)		7	DATE DRILLED 5/3/23 BORING NO P-1					
eet)	SAN	<b>DOT</b>	(%) =	Y (PC	ب	ATION.	GROUND ELEVATION 1,299' ± (MSL) SHEET 1 OF 1					
DEPTH (feet)		BLOWS/FOOT	MOISTURE	LISN:	SYMBOL	MBO	NSIT	- INBO	SIFICA S.C.S	SIFICA S.C.8	SIFIC/	METHOD OF DRILLING 4.5" Solid-Flight Auger (Native Drilling)
DEF	Bulk Driven	BLO	MOIS	DRY DENSITY (PCF)	Ś	CLASSIFICATION U.S.C.S.	DRIVE WEIGHT140 lbs. (Auto. Trip Hammer) DROP30"					
							SAMPLED BYGM LOGGED BYGM REVIEWED BYMLP DESCRIPTION/INTERPRETATION					
0		24	2.7	123.1		SM	SAMPLED BY GM LOGGED BY GM REVIEWED BY MLP  DESCRIPTION/INTERPRETATION  ALLUVIUM: Yellowish brown, moist, medium dense, silty SAND with gravel.  Yellowish brown, moist, medium dense, poorly graded SAND with gravel.  Yellowish brown, moist, medium dense, silty SAND with gravel.  Total Depth = 10.5 feet. Groundwater was not encountered during drilling. Percolation test well installed on 5/3/23. Backfilled with on-site soil on 5/4/23.  Notes: Groundwater, though not encountered at the time of drilling, may rise to a higher level due to seasonal variations in precipitation and several other factors as discussed in the report.  The ground elevation shown above is an estimation only. It is based on our interpretations of published maps and other documents reviewed for the purposes of this evaluation. It is not sufficiently accurate for preparing construction bids and design documents.					
30 -												
-												
-												
_												
-												
40 -							FIGURE A- 7					

	SAMPLES			CF)		z	DATE DRILLED5/3/23 BORING NOP-2
feet)	SAN	00T	E (%)	Y		ATIOI S.	GROUND ELEVATION 1,295' ± (MSL) SHEET 1 OF 1
DEPTH (feet)		BLOWS/FOOT	MOISTURE	LISN	SYMBOL	SIFIC.	METHOD OF DRILLING 4.5" Solid-Flight Auger (Native Drilling)
DEF	Bulk	BLO	MOIS	DRY DENSITY (PCF)	Ś	CLASSIFICATION U.S.C.S.	DRIVE WEIGHT140 lbs. (Auto. Trip Hammer) DROP30"
				P			SAMPLED BYGM LOGGED BYGM REVIEWED BYMLP DESCRIPTION/INTERPRETATION
0						∖GM	ASPHALT CONCRETE: Approximately 4 inches thick.
						SM	AGGREGATE BASE: Gray, moist, medium dense, silty GRAVEL with sand; approximately 2 inches thick.
	ALLUVIUM: Yellowish brown, moist, medium dense, silty SAND with gravel.						
-		26					
		_					Difficult drilling.
		<u> </u>					Olive brown, moist, dense, sandy SILT; trace gravel.
10 -		43	4.3	113.4			
-						SM	Yellowish brown, moist, very dense, silty SAND with gravel.
		50/6"					Difficult drilling due to gravel.
		00/0					
-		_					Total Depth = 15.5 feet.  Groundwater was not encountered during drilling.
		_					Percolation test well installed on 5/3/23.  Performed in-situ percolation testing on 5/4/23.
							Backfilled with on-site soil and patched with rapid-set concrete on 5/4/23.
20 -							Notes: Groundwater, though not encountered at the time of drilling, may rise to a higher level due
-		_					to seasonal variations in precipitation and several other factors as discussed in the report.
-		=					The ground elevation shown above is an estimation only. It is based on our interpretations of published maps and other documents reviewed for the purposes of this evaluation. It is
							not sufficiently accurate for preparing construction bids and design documents.
-		_					
		-					
20							
30 -							
		-					
-		=					
-							
40							
40 -							FIGURE A- 8

# **APPENDIX B**

**Laboratory Testing** 

### **APPENDIX B**

#### LABORATORY TESTING

#### **Classification**

Soils were visually and texturally classified in accordance with the Unified Soil Classification System (USCS) in general accordance with ASTM D 2488. Soil classifications are indicated on the logs of the exploratory borings in Appendix A.

#### **In-Place Moisture and Density Tests**

The moisture content and dry density of relatively undisturbed samples obtained from the exploratory borings were evaluated in general accordance with ASTM D 2937. The test results are presented on the logs of the exploratory borings in Appendix A.

#### 200 Wash

An evaluation of the percentage of particles finer than the No. 200 sieve on selected soil samples was performed in general accordance with ASTM D 1140. The results of the tests are presented on Figures B-1 and B-2.

#### **Direct Shear Tests**

Direct shear tests were performed on relatively undisturbed samples in general accordance with ASTM D 3080 to evaluate the shear strength characteristics of the selected materials. The samples were inundated during shearing to represent the adverse field conditions. The results are shown on Figures B-3 and B-4.

### R-Value

The resistance value, or R-value, for site soils was evaluated in general accordance with California Test (CT) 301. A sample was prepared and evaluated for exudation pressure and expansion pressure. The equilibrium R-value is reported as the lesser or more conservative of the two calculated results. The test result is shown on Figure B-5.

#### Sand Equivalent

A sand equivalent (SE) test was performed on a selected representative sample in general accordance with California Test (CT) 217/American Association of State Highway and Transportation Officials (AASHTO) T 176. The SE value reported on Figure B-6 is the ratio of the coarse- to fine-grained particles in the selected sample.

#### **Soil Corrosivity Tests**

Soil pH and resistivity tests were performed on a representative sample in general accordance with CT 643. The soluble sulfate and chloride content of the selected sample was evaluated in general accordance with CT 417 and CT 422, respectively. The test results are presented on Figure B-7.

SAMPLE LOCATION	SAMPLE DEPTH (ft)	DESCRIPTION	PERCENT PASSING NO. 4	PERCENT PASSING NO. 200	USCS (TOTAL SAMPLE)
B-1	0.3-5.0	SILTY SAND WITH GRAVEL	75	14	SM
B-1	5.0-6.5	POORLY GRADED SAND WITH SILT AND GRAVEL	53	6	SP-SM
B-1	8.0-13.0	POORLY GRADED GRAVEL WITH SILT AND SAND	41	6	GP-GM
B-2	5.0-6.5	POORLY GRADED SAND WITH SILT AND GRAVEL	55	8	SP-SM
B-2	10.0-11.5	POORLY GRADED SAND WITH SILT AND GRAVEL	55	6	SP-SM
B-2	15.0-19.0	POORLY GRADED GRAVEL WITH SILT AND SAND	47	5	GP-GM
B-3	10.0-11.0	POORLY GRADED SAND WITH SILT AND GRAVEL	53	6	SP-SM
B-3	13.0-17.0	POORLY GRADED GRAVEL WITH SILT AND SAND	39	5	GP-GM
B-4	5.0-6.5	POORLY GRADED SAND WITH SILT AND GRAVEL	54	8	SP-SM
B-4	15.0-16.5	POORLY GRADED SAND WITH SILT AND GRAVEL	53	6	SP-SM

**FIGURE B-1** 



# **NO. 200 SIEVE ANALYSIS TEST RESULTS**

CITY HALL RENOVATION FONTANA, CALIFORNIA

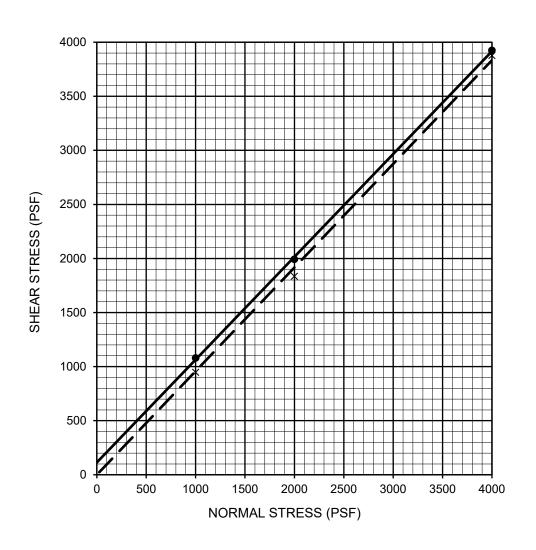
SAMPLE LOCATION	SAMPLE DEPTH (ft)	DESCRIPTION	PERCENT PASSING NO. 4	PERCENT PASSING NO. 200	USCS (TOTAL SAMPLE)
P-1	5.0-6.5	POORLY GRADED SAND WITH GRAVEL	56	4	SP
P-1	8.5-10.0	SILTY SAND WITH GRAVEL	59	15	SM
P-2	5.0-6.5	SILTY SAND WITH GRAVEL	58	14	SM
P-2	10.0-11.5	SANDY SILT	96	50	ML
P-2	13.5-15.0	SILTY SAND	94	47	SM

# **FIGURE B-2**

# **NO. 200 SIEVE ANALYSIS TEST RESULTS**

CITY HALL RENOVATION FONTANA, CALIFORNIA





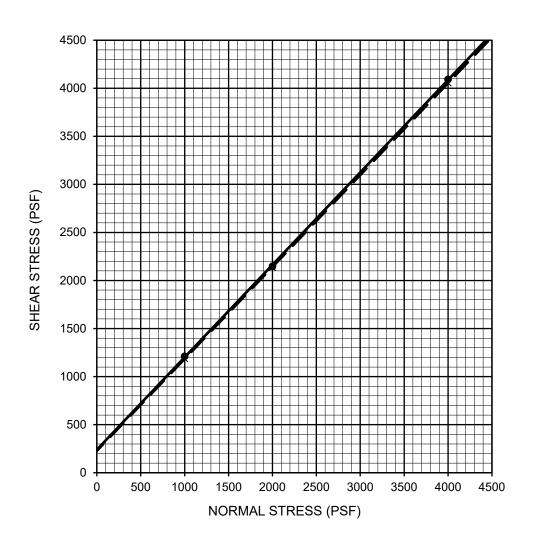
Description	Symbol	Sample Location	Depth (ft)	Shear Strength	Cohesion (psf)	Friction Angle (degrees)	Soil Type
POORLY GRADED SAND WITH SILT AND GRAVEL	•	B-2	5.0-6.5	Peak	114	44	SP-SM
POORLY GRADED SAND WITH SILT AND GRAVEL	x	B-2	5.0-6.5	Ultimate	0	44	SP-SM

#### FIGURE B-3

# **DIRECT SHEAR TEST RESULTS**

CITY HALL RENOVATION FONTANA, CALIFORNIA





Description	Symbol	Sample Location	Depth (ft)	Shear Strength	Cohesion (psf)	Friction Angle (degrees)	Soil Type
POORLY GRADED SAND WITH SILT AND GRAVEL	•	B-4	5.0-6.5	Peak	240	44	SP-SM
POORLY GRADED SAND WITH SILT AND GRAVEL	x	B-4	5.0-6.5	Ultimate	228	44	SP-SM

#### **FIGURE B-4**

# **DIRECT SHEAR TEST RESULTS**

CITY HALL RENOVATION FONTANA, CALIFORNIA



SAMPLE LOCATION	SAMPLE DEPTH (ft)	SOIL TYPE	R-VALUE
B-1	0.3-5.0	SM	75

FIGURE B-5



CITY HALL RENOVATION FONTANA, CALIFORNIA



SAMPLE	SAMPLE	pH <sup>1</sup>	RESISTIVITY 1	SULFATE (	CONTENT <sup>2</sup>	CHLORIDE CONTENT <sup>3</sup>
LOCATION	DEPTH (ft)	рп	(ohm-cm)	(ppm)	(%)	(ppm)
B-2	0.3-5.0	6.3	15,661	10	0.001	25

- <sup>1</sup> PERFORMED IN GENERAL ACCORDANCE WITH CALIFORNIA TEST METHOD 643
- <sup>2</sup> PERFORMED IN GENERAL ACCORDANCE WITH CALIFORNIA TEST METHOD 417
- <sup>3</sup> PERFORMED IN GENERAL ACCORDANCE WITH CALIFORNIA TEST METHOD 422

**FIGURE B-6** 

## **CORROSIVITY TEST RESULTS**

CITY HALL RENOVATION FONTANA, CALIFORNIA

212104001 | 5/23



SAMPLE LOCATION	SAMPLE DEPTH (ft)	SOIL TYPE	SAND EQUIVALENT
B-2	0.3-5.0	SM	48

PERFORMED IN GENERAL ACCORDANCE WITH AASHTO T176/CT 217



## **SAND EQUIVALENT VALUE**

CITY HALL RENOVATION FONTANA, CALIFORNIA

212104001 | 5/23





475 Goddard, Suite 200 | Irvine, California 92618 | p. 949.753.7070

ARIZONA | CALIFORNIA | COLORADO | NEVADA | TEXAS | UTAH

www.ninyoandmoore.com



# APPENDIX F1 PHASE I ESA – FIRE ANNEX




## Phase I Environmental Site Assessment 17001 Upland Avenue

Fontana, California 92335

## City of Fontana

8353 Sierra Avenue | Fontana, California 92335

August 4, 2022 | Project No. 212043001



Geotechnical | Environmental | Construction Inspection & Testing | Forensic Engineering & Expert Witness

Geophysics | Engineering Geology | Laboratory Testing | Industrial Hygiene | Occupational Safety | Air Quality | GIS







## Phase I Environmental Site Assessment 17001 Upland Avenue Fontana, California 92335

Mr. Christopher Smethurst
City of Fontana
8353 Sierra Avenue | Fontana, California 92335

August 3, 2022 | Project No. 212043001

**Aileen Chea** Staff Engineer

Jeff Aguilar, PG

Principal Environmental Operations Manager

AC/PJC/JA/mlc

Patrick Cullip, EIT, ENV SP

Senior Project Engineer

## **CONTENTS**

i

1	INTRO	DDUCTION	1
1.1	Purpo	se	1
1.2	Scope of Services		
1.3	Significant Assumptions		
1.4	Limitations and Exceptions		
1.5	Special Terms and Conditions		
1.6	User F	Reliance	3
1.7	Involv	red Parties	3
2	SITE	DESCRIPTION	3
3	USER	2-PROVIDED INFORMATION	4
4	RECC	ORDS REVIEW	4
4.1		ard Environmental Record Source – Environmental ase Search	4
	4.1.1	Geocoded (Mapped) Listings	5
	4.1.2	Non-Geocoded (Unmapped) Listings	8
4.2	Additi	onal Environmental Record Sources	8
	4.2.1	California Department of Toxic Substances Control (DTSC)	8
	4.2.2	California Regional Water Quality Control Board (RWQCB), Santa Ana Region	8
	4.2.3	San Bernardino County Fire Protection District (SBCFPD)	8
	4.2.4	City of Fontana Fire Department (CFFD)	9
	4.2.5	South Coast Air Quality Management District (SCAQMD)	9
	4.2.6	Online Regulatory Databases	9
4.3	Physic	cal Setting	10
4.4	Site H	istorical Use Information	10
	4.4.1	City Directories	10
	4.4.2	Sanborn® Fire Insurance Maps	11
	4.4.3	Historical Aerial Photographs	11
	4.4.4	Historical Topographic Maps	12
	4.4.5	Building Department Records	13
4.5	Previo	ous Reports	13

5	SITE RECONNAISSANCE	13
5.1	Methodology and Limiting Conditions	13
5.2	General Site Setting	13
5.3	Adjoining Property Observations	14
5.4	Site Observations	14
6	INTERVIEWS	15
7	FINDINGS	16
8	OPINIONS	17
8.1	RECs	17
8.2	CRECs	17
8.3	HRECs	17
8.4	De Minimis Conditions	17
8.5	Data Gaps	17
9	CONCLUSIONS	17
10	REFERENCES	18
11	PROFESSIONAL STATEMENT	19
12	QUALIFICATIONS OF ENVIRONMENTAL PROFESSIONAL	19
TABL	ES CONTRACTOR OF THE PROPERTY	
1 – Ger	neral Site Setting	4
2 – Sun	nmary of User-Provided Information	4
3 – Sun	nmary of Database-Provided Information	5
4 – Sun	nmary of Off-Site Facilities of Potential Concern	6
5 – Onl	ine Regulatory Databases	9
6 – Phy	sical Setting	10
7 – San	born Fire Insurance Maps	11
8 – Aerial Photographs Summary		
9 – Hist	orical Topographic Maps Summary	12
10 – Sit	e Observations Summary	15
11 – Int	erviews	16

## **FIGURES**

- 1 Site Location
- 2 Site Plan

## **APPENDICES**

- A Photographs
- B User and Property Owner Provided Information
- C Environmental Database Report
- D Regulatory Documentation
- E Historical Research Documentation
- F Qualification of the Environmental Professionals

## 1 INTRODUCTION

Ninyo & Moore was retained by the City of Fontana (herein referred to as the client) to perform a Phase I Environmental Site Assessment (ESA) of the property located at 17001 Upland Avenue in Fontana, California (hereinafter referred to as the site; Figure 1), in accordance with our proposal dated July 12, 2022. The following sections discuss the purpose, the involved parties, the scope of services, and the limitations and exceptions associated with the Phase I ESA.

## 1.1 Purpose

The objective of this Phase I ESA is to identify, to the extent feasible pursuant to the process described in ASTM International (ASTM) E1527, recognized environmental conditions (RECs), which are defined by ASTM as "(1) the presence of hazardous substances or petroleum products in, on, or at the subject property due to a release to the environment; (2) the likely presence of hazardous substances or petroleum products in, on, or at the subject property due to a release of likely release to the environment; or (3) the presence of hazardous substances or petroleum products in, on, or at the subject property under conditions that pose a material threat of a future release to the environment." Ninyo & Moore performed this Phase I ESA in conformance with the scope and limitations of ASTM E1527-13. This assessment also satisfies the requirements of ASTM E1527-21.

Identification of RECs fall into the following three categories: existing RECs (as defined above); Historical RECs (HRECs); or Controlled RECs (CRECs). HRECs and CRECs are defined as follows:

- HREC An HREC is defined as "a past release of any hazardous substances or petroleum products that has occurred in connection with the property and has been addressed to the satisfaction of the applicable regulatory authority or meeting unrestricted use criteria established by a regulatory authority, without subjecting the property to any required controls (for example, property use restrictions, activity and use limitations [AULs], institutional controls, or engineering controls)." An HREC is an environmental condition, which in the past, would have been considered a REC, but currently may or may not be considered a REC. An example of an HREC may be a former gas station where a release of gasoline had occurred, but the site was cleaned up to an unrestricted land use standard.
- CREC A CREC is defined as a "recognized environmental condition resulting from a past release of hazardous substances or petroleum products that has been addressed to the satisfaction of the applicable regulatory authority (for example, as evidenced by the issuance of a no further action letter or equivalent, or meeting risk-based criteria established by a regulatory authority), with hazardous substances or petroleum products allowed to remain in place subject to the implementation of required controls (for example, property use restrictions, AULs, institutional controls, or engineering controls)." An example of a CREC could be a former gas station where a release of gasoline has been cleaned up to a commercial use standard, but does not meet unrestricted residential cleanup criteria.

## 1.2 Scope of Services

Ninyo & Moore's scope of services for this Phase I ESA consisted of the activities listed below.

- Reviewed physical setting and background information.
- Performed a site reconnaissance.
- Reviewed federal, state, tribal, and local regulatory agency databases for the site and for properties located within a specified radius of the site.
- Reviewed reasonably ascertainable local regulatory agency files for the site, as applicable.
- Reviewed historical information for the site, such as historical aerial photographs, historical topographic maps, reverse street directories, Sanborn fire insurance maps, and building department records.
- Reviewed user-provided information, as available.
- Reviewed other documents provided from third party sources, as available.
- Interviewed the property owner representative (if available) regarding the environmental status of the site.
- Prepared this Phase I ESA report, summarizing findings and providing opinions and conclusions regarding RECs at the site.

## 1.3 Significant Assumptions

Ninyo & Moore assumes the information sources from the third-party environmental database vendor, regulatory agencies, and interviewees utilized for this report provided adequate and accurate information. Other significant assumptions were not made during the preparation of this report.

## 1.4 Limitations and Exceptions

The environmental services described in this report have been conducted in general accordance with current regulatory guidelines and the standard of care exercised by environmental consultants performing similar work in the project area. No warranty, expressed or implied, is made regarding the professional opinions presented in this report.

This document is intended to be used only in its entirety. No portion of the document, by itself, is designed to completely represent any aspect of the project described herein. Ninyo & Moore should be contacted if the reader requires any additional information or has questions regarding the content, interpretations presented, or completeness of this document.

The findings, opinions, and conclusions are based on an analysis of the observed site conditions and the referenced literature. It should be understood that the conditions of a site could change with time as a result of natural processes or the activities of man at the subject site or nearby

sites. In addition, changes to the applicable laws, regulations, codes, and standards of practice may occur due to government action or the broadening of knowledge. The findings of this report may, therefore, be invalidated over time, in part or in whole, by changes over which Ninyo & Moore has no control. Ninyo & Moore cannot warrant or guarantee that not finding indicators of any particular hazardous material means that this particular hazardous material or any other hazardous materials do not exist on the site. Additional research, including invasive testing, can reduce the uncertainty, but no techniques now commonly employed can eliminate the uncertainty altogether.

## 1.5 Special Terms and Conditions

This study did not include an evaluation of geotechnical conditions or potential geologic hazards. In addition, unless otherwise indicated in this report, this Phase I ESA does not include analysis of the following, which is not intended to be all-inclusive: asbestos-containing materials, methane gas, lead-containing surfaces, underground pipelines, wetlands, regulatory compliance, cultural and historic resources, industrial hygiene, health and safety, ecological resources, endangered species, or high voltage power lines.

### 1.6 User Reliance

This report may be relied upon by, and is intended exclusively for, the client and its assigns. Any use or reuse of the findings, opinions, and/or conclusions of this report by parties other than these is undertaken at said parties' sole risk.

### 1.7 Involved Parties

Ms. Aileen Chea, Staff Engineer, performed regulatory and historical research. Ms. Chea and Ms. Shayna Avila, Senior Staff Geologist, performed the site reconnaissance on July 28, 2022. Mr. Patrick Cullip, Senior Project Engineer, and Mr. Jeff Aguilar, Principal Environmental Operations Manager, performed quality review.

## 2 SITE DESCRIPTION

The following table provides a general description of the subject site. Photographs taken during the site reconnaissance are provided in Appendix A.

Table 1 – General Site S	Setting
General Site Setting	Description
Location	The site is located south of Upland Avenue, between Wheeler Avenue and Emerald Avenue in Fontana, California. The site address is 17001 Upland Avenue.
Assessor Parcel No.	0192-031-26 (County of San Bernardino)
Property Owner	City of Fontana
Size (approximate)	1.9 acres
Site Use / Occupants	The site is used as administration offices and parking lot for the Fontana Fire District.
Structures	A single-story building used as offices was observed on the northern and eastern portions of the site. A basement was observed on the eastern portion of the site.
Roads	The site is accessible from the north via Upland Avenue or from the west via Wheeler Avenue.
Heating and Cooling Systems	Heating, ventilation, and air conditioning (HVAC) units were observed on the roof of the site building.
Electricity Provider	Southern California Edison.
Sewer Disposal Provider	City of Fontana Public Works.
Potable Water Provider	Fontana Water Company.
Natural Gas	The Southern California Gas Company.
Site Vicinity Description	The surrounding properties to the north, south, east and west consist of primarily commercial and residential properties.

## 3 USER-PROVIDED INFORMATION

Mr. Christopher Smethurst of the City of Fontana completed the user questionnaire on July 14, 2022. The following table summarizes information provided by Mr. Smethurst. A copy of the questionnaire is included in Appendix B.

Table 2 – Summary of User-Provided Information			
User's Responsibilities	User's Responses		
Title Records	Title records were not provided by the client.		
Environmental Liens or Activity and Use Limitations (AULs)	Mr. Smethurst did not have knowledge of environmental liens or land use limitations for the site.		
Specialized Knowledge	Mr. Smethurst indicated that the property is a civic campus, and all parcels within the campus are owned by the City.		
Commonly Known or Reasonably Ascertainable Information	Mr. Smethurst indicated he was aware of previous site uses but did not provide additional information.		
Valuation Reduction for Environmental Issues	Mr. Smethurst indicated property rights are not to be transferred, so information concerning the purchase price was not applicable.		
Reason for Performing Phase I ESA	Planned property demolition/reconstruction.		

## 4 RECORDS REVIEW

The following sections summarize records reviewed for the site.

## 4.1 Standard Environmental Record Source - Environmental Database Search

A computerized, environmental information database search was performed by Environmental Data Resources, Inc. (EDR) on July 14, 2022. The search included federal, state, tribal, and local databases. A summary of the environmental databases searched, their corresponding search radii, and number of noted properties of potential environmental concern, is presented in the EDR report (Appendix C). The review was conducted to evaluate whether the site or properties within

the site vicinity have been documented as having experienced significant unauthorized releases of hazardous substances or other events with potentially adverse environmental effects.

## 4.1.1 Geocoded (Mapped) Listings

Properties within up to one-mile radius of the site were listed on various regulatory agency databases. The following table lists databases that were searched and the number of listings (excluding non-geocoded [unmapped] properties).

Database Name	Search Radius	Number o
Database Name	(mile)	Listings
Federal Databases		
NPL (National Priority List)	1	0
Proposed NPL	1	0
NPL LIENS (Federal Superfund Liens)	1	0
Delisted NPL	1	0
FEDERAL FACILITY (Federal Facility Site Information listing)	0.5	0
SEMS (Superfund Enterprise Management System; formerly Comprehensive Environmental Response Compensation and Liability Information System)	0.5	0
SEMS-ARCHIVE (Superfund Enterprise Management System Archive)	0.5	0
CORRACTS (facilities subject to Corrective action under RCRA)	1	0
RCRA-TSDF (hazardous waste treatment, storage, or disposal facilities)	0.5	0
RCRA-LQG (large quantity generator)	0.25	1
RCRA-SQG (small quantity generator)	0.25	2
RCRA-VSQG (very small quantity generator)	0.25	0
JS ENGINEERING CONTROL (EC)	0.5	0
JS INSTITUTIONAL CONTROL (IC)	0.5	Ö
ERNS (Emergency Notification System)	TP	Ŏ
State/Tribal Databases		
rownfields (Considered Brownfieds Sites Listing)	0.5	0
ESPONSE (State Response Sites, State- and Tribal-equivalent NPL)	1	Õ
NVIROSTOR (The DTSC's Site Mitigation and Brownfields Reuse Program; CERCLIS-	1	4
WF/LF (Solid Waste Information System)	0.5	Ö
UST (GeoTracker's Leaking Underground Fuel Tank Report)	0.5	12
SLIC (Spills, Leaks, Investigation and Cleanup database by the California Regional	0.5	0
Vater Quality Control Board)		U
JST (registered underground storage tanks [USTs])	0.25	2
AST (registered aboveground storage tanks [ASTs])	0.25	1
EMA UST (Underground Storage Tank Listing)	0.25	0
/CP (Voluntary Cleanup Program Properties)	0.5	0
dditional Environmental Databases		
ERS Haz Waste (California Environmental Reporting System Hazardous Waste)	0.25	2
list UST (Historical UST Listing)	0.25	3
WEEPS UST (Statewide Environmental Evaluation and Planning System UST Listing)	0.25	1
A FID UST (California Facility Inventory Database UST Listing)	0.25	1
ERS Tanks (California Environmental Report System Tanks)	0.25	2
CRA NonGen/ NLR (Resource Conservation and Recovery Act - Non Generators / No	0.25	13
UDS (Formerly Used Defense Sites)	1	2
Cortese ("Cortese" Hazardous Waste & Substances Sites List)	0.5	7
Prycleaners (Cleaner facilities)	0.25	2
AZNET (Facility and Manifest Data)	TP	1
an Bern. Co. Permit (San Bernardino County Permit)	0.25	13
IWQS (California Integrated Water Quality System)	TP	1
list Cortese (Hazardous Waste and Substance Site List)	0.5	4
IWP (EnviroStor Permitted Facilities Listing)	1	0
lotify 65 (Proposition 65 Records)	1	0
HWTS (Hazardous Waste Tracking System)	TP	1
EDR Hist Auto (EDR Exclusive Historical Auto Stations)	0.125	0

Table 3 – Summary of Database-Provided Information				
Database Name	Search Radius (mile)	Number of Listings		
EDR Hist Cleaner (EDR Exclusive Historical Cleaners)	0.125	0		
Notes:				
DTSC – Department of Toxic Substances Control				
TP – Target Property				
LUST – Leaking Underground Storage Tank				
RCRA – Resource, Conservation, and Recovery Act				

The site was listed as "City of Fontana Facilities Public Srvsy" and Civic Campus Parking on the following searched environmental databases: Hazardous Waste Tracking System (HWTS), Facility and Manifest Data (HAZNET), and California Integrated Water Quality System (CIWQS).

- The site was listed on HAZNET database in 1999 for generating asbestos containing hazardous waste.
- The site was listed on HWTS and CIWQS database; further details were not provided.

Based on the nature of the database listings and the absence of reported leaks or unregulated discharge, the information provided in these environmental databases when taken as a whole is not considered an environmental concern to the site.

Off-site properties/facilities listed in the database report were evaluated as to their potential to impact soil, soil vapor, and/or groundwater at the site. To supplement the information in the EDR report, the State Water Resources Control Board (SWRCB) GeoTracker (SWRCB, 2022) and Department of Toxic Substances Control (DTSC) EnviroStor online databases (DTSC, 2022) were reviewed. Information from the EDR database report and supplemental sources is included in the facilities of potential concern summaries below. The following properties/facilities were interpreted to represent a potential environmental concern to the site, based on their proximity to the site, the nature of the database on which they are listed, and/or the assumed direction of the groundwater flow in the site vicinity (southwest).

Facility Name/ Address	Distance/ Direction from Site (Approximation by EDR)	Database	Summary
Fontana Police Station HQ / City of Fontana Police Department 17005 Upland Avenue	Adjoining to the south	CERS HAZ WASTE CERS TANKS EMI SAN BERN. CO. PERMIT CERS RCRA NONGEN / NLR UST	CERS listed the facility for multiple violations between 2013 and 2019 for improper administration, housekeeping, and recordkeeping, and failure to regularly inspect, monitor, and test systems. The facility returned to compliance within several months. Information concerning the UST on the property was not provided. This listing is further discussed in Section 4.2.5.

Table 4 – Sum	mary of Off-Si	te Facilities o	f Potential Concern
Facility Name/ Address	Distance/ Direction from Site (Approximation by EDR)	Database	Summary
Sierra One Hour Cleaners / Sierra Cleaners, Paul C Lee dba 8260 Sierra Avenue	0.138 mile northwest	HWTS RCRA-SQG FINDS ECHO DRYCLEANERS EMI HAZNET SAN BERN. CO. PERMIT	This facility is listed in the Drycleaners database as a "Power Laundries, Family and Commercial." According to the ECHO database, this facility did not have compliance violations in the last 3 years. Based on the lack of reported leaks/spills, distance, and direction, this listing is not considered an environmental concern to the site.
Fontana Unified School Dist / Maintenance / Fontana Unified Sch Dist Warehouse 8426 Mango Avenue	0.189 mile southeast	RCRA-LQG LUST FINDS ECHO CORTESE CERS HIST UST SAN BERN. CO. PERMIT	This facility was listed under various environmental databases, including CERS, LUST, and RCRA. CERS listed the facility for violations in 2016 and 2019 for improper administration. The facility returned to compliance within several months.  This facility was listed as a large quantity hazardous waste generator. According to HIST UST, this facility was listed as having two USTs (3,000-gallon unleaded fuel and 4,000-gallon unleaded fuel). The 3,000-gallon tank had an underground piping repair in 1982. According to LUST, a gasoline leak into the soil was discovered on January 19, 1987. GeoTracker listed this case completed and closed as of August 1, 1987. Additional information was not provided. Based on the distance, direction, media affected, and regulatory status, this listing is not considered an environmental concern to the site.
Fontana Water Company 8440 Nuevo Avenue	0.227 mile southwest	HIST UST	According to HIST UST, this facility was listed as having two USTs (5,000-gallon unleaded fuel and 500-gallon regular fuel). Based on the distance, lack of reported leaks/spills, distance, and direction, this listing is not considered an environmental concern to the site.
Circle K Store #2705802 / Circle K #5802 / Tosco/Unocal #6319 16900 Foothill Boulevard	0.329 mile north- northwest	LUST CERS HAZ WASTE CERS TANKS SAN BERN. CO. PERMIT CERS CORTESE HIST CORTESE	CERS listed the facility for multiple violations between 2013 and 2021 for improper administration, housekeeping, and systems inspection, operations, and maintenance. The facility returned to compliance within a month, several months, or a year.  According GeoTracker, a case was opened on February 18, 1998 due to discovery of gasoline-contaminated soil. The case was listed as completed and closed as of August 1, 1998. Additional information was not provided.  GeoTracker listed another case that was opened on May 20, 2004 due to a gasoline leak into soil at the facility. A Closure/No Further Action Letter was approved on February 24, 2005 by the San Bernardino County Fire Department. Based on the media affected, distance, and regulatory status, this listing is not considered an environmental concern to the site.
Naval Industrial Reserve Plant Taylor Forge Lab No address	0.698 mile south	FUDS	According to the FUDS database, this facility had a status of "properties without projects" and an NPL status of "not on the NPL." Additional information was not provided. Based on this information, distance, and direction, this listing is not considered an environmental concern to the site.
Hayward Bomb Plant No address	0.738 mile south	FUDS ENVIROSTOR	According to the FUDS database, this facility had a status of "properties without projects" and a NPL status of "not on the NPL." Additional information was not provided. According to the EnviroStor database, potential chemicals of concern were explosives, and potential media impacted was not reported. The status was listed as Inactive – Need Evaluation as of 7/1/2005. Based on this information, distance, and direction, this listing is not considered an environmental concern to the site.

It is our opinion that there is a low likelihood that the listings for the other off-site properties listed in the database report represent a REC to the site at the current time. This opinion is based on one or more of the following factors:

- The nature of the database(s) on which the property is listed, and/or because the property was not listed on a database that reports unauthorized releases of hazardous substances:
- Reported regulatory agency status (i.e., case closed);
- Reported nature of the case (i.e., soil contaminated only);
- Reported distance of the property from the site; and/or
- Location of the property in relation to the site with respect to topography or expected groundwater flow direction (southwest).

## 4.1.2 Non-Geocoded (Unmapped) Listings

Unmapped properties are shown by EDR as Orphan Sites. Two unmapped facilities were included in the EDR Radius Map™ report. Based on our review of the unmapped listings, this information is not considered a REC.

### 4.2 Additional Environmental Record Sources

According to the ASTM Standard, "if the property or any of the adjoining properties is identified on one or more of the standard environmental record sources, pertinent regulatory files and/or records associated with the listing should be reviewed." Records were requested from local regulatory agencies for site address of 17001 Upland Avenue. The review of regulatory agency records for the site is discussed in the following sections. Other off-site facilities of potential concern to the site were reviewed on pertinent online environmental databases (i.e., GeoTracker and EnviroStor), which are discussed in Section 4.1.1. Regulatory records for the site are provided in Appendix D.

### 4.2.1 California Department of Toxic Substances Control (DTSC)

Ninyo & Moore requested records from the DTSC for the site on July 14, 2022. According to a representative from the DTSC, records were not found for the site.

## 4.2.2 California Regional Water Quality Control Board (RWQCB), Santa Ana Region

Ninyo & Moore requested records for the site from the RWQCB on July 14, 2022. According to a representative from the RWQCB, Santa Ana Region, records were not found for the site.

## 4.2.3 San Bernardino County Fire Protection District (SBCFPD)

Ninyo & Moore requested records from the SBCFPD for the site address of 17001 Upland Avenue on July 14, 2022. According to a representative from the SBCFPD, files were not available for site.

## 4.2.4 City of Fontana Fire Department (CFFD)

Ninyo & Moore requested records for the site from the CFFD on July 14, 2022. According to a representative from the CFFD, records were not found for the site.

## 4.2.5 South Coast Air Quality Management District (SCAQMD)

Ninyo & Moore reviewed the SCAQMD Facility Information Detail Search (FIND) website for records regarding the site. According to the FIND website, records were not found for the site.

Ninyo & Moore also reviewed available records for the adjoining property to the south at 17005 Upland Avenue. According to the FIND website, the adjoining property of 17005 Upland Avenue had inactive permits for Service Station Storage and Dispensing Gasoline in 2004 and 2008. Permits from 2004 and 2008 indicated one 10,000-gallon gasoline UST and two dispensers were associated with the property, and a permit from 1990 indicated one 500-gallon diesel fuel UST was associated with the property. Other equipment associated with the property included emergency diesel fuel generators, a boiler, and Rule 1415 Plan Notifications. The facility received two notices to comply in 2009 and 2011 for recordkeeping, each of which achieved compliance. Information pertaining to the location of the USTs or dispensers was not provided. However, based on historical aerials photographs (Section 4.4.3) and the site reconnaissance (Section 5), the dispensers and USTs at 17005 Upland Avenue are located in the southeast portion of the property, approximately 180 feet southeast of the site. Based on the distance, downgradient direction, and lack of reported releases, this information is not considered an environmental concern to the site.

## 4.2.6 Online Regulatory Databases

Online regulatory databases were reviewed by Ninyo & Moore to supplement the environmental database search conducted by EDR. The following is a summary of information.

Table 5 – Online Regulatory Databases				
Online Database/Website	Findings			
California Department of Toxic Substances Control (DTSC) EnviroStor	The site and adjoining properties were not listed on the EnviroStor database.			
State Water Resources Control Board GeoTracker	The site and adjoining properties were not listed on the GeoTracker database. Listings in the site vicinity were summarized in Section 4.1.1.			
California Department of Conservation, Geologic Energy Management Division (CalGEM)	The site does not lie within the administrative boundaries of an oil/gas field and oil wells were not plotted within one mile of the site.			
United States Pipeline and Hazardous Materials Safety Administration, National Pipeline Mapping System Map Viewer	An active natural gas transmission pipeline operated by Southern California Gas Company is located approximately 0.71 mile south of the site. This pipeline is not considered an environmental concern to the site.			

## 4.3 Physical Setting

The following table summarizes topographic, geologic, and hydrogeological conditions in the vicinity of the site, based upon the referenced documents review and/or our visual reconnaissance of the site.

Table 6 – Pl	Table 6 – Physical Setting				
Physical Settings	Reference	Summary			
Topography	A, B	The site elevation is approximately 1,300 feet above mean sea level (MSL). The site vicinity is relatively flat, with regional topography sloping gently to the south.			
Geology	С	The site is underlain by Holocene and late Pleistocene alluvium consisting of unconsolidated gray cobbles and boulders in the Lytle Creek fan.			
Surface Water	D	According to the wetlands mapper, a 0.18-acre freshwater pond is located approximately 0.4 miles southwest of the site.			
Groundwater	E, F	The site is located in the Upper Santa Ana Valley – Chino Groundwater Basin. According to the SWRCB GeoTracker website, a Site Assessment Report dated December 2004 for the LUST case at 7-Eleven #25806 lists groundwater depth at 493 feet below ground surface at a location 0.8 mile south of the site. Groundwater is expected to flow southwest toward the Santa Ana River. Groundwater levels, gradient, and flow direction can fluctuate due to seasonal variations, groundwater withdrawal or injection, changes in land use, and other factors.			

#### References:

### 4.4 Site Historical Use Information

Ninyo & Moore conducted a historical record search for the site. This included a review of city directories, historical fire insurance maps, historical aerial photographs, topographic maps, and building department records. The following sections summarize information obtained from the historical sources utilized for this assessment.

## 4.4.1 City Directories

Available historical reverse street directories from 1922 through 2017 were researched by EDR. The site address of 17001 Upland Avenue was not listed in the historical city directories.

Adjoining properties have consisted of: residential properties, plumbing company, post office, nail salon, and clerical offices to the north; residential properties, clerical offices, and commercial businesses to the east; police station and clerical offices to the south; community church and nursery school to the west. This information is not considered an environmental concern to the site.

The city directories are provided in Appendix E.

A - Google Earth™

B - United State Geological Survey, 2018, Fontana Quadrangle, California 7.5 Minute Series

C - USGS National Geologic Map Database, 2022, MapView, https://ngmdb.usgs.gov/mapview/?center=-117.433,34.103&zoom=15, accessed in July.

D – United States Fish and Wildlife Service National Wetlands Inventory, 2022, Wetlands Mapper website (https://www.fws.gov/wetlands/data/mapper.html) accessed in July.

E – California Water Boards GAMA Groundwater Information System, 2022, https://gamagroundwater.waterboards.ca.gov/gama/gamamap/public, accessed in July.

F - State Water Resources Control Board, 2022, GeoTracker website, accessed in July.

## 4.4.2 Sanborn® Fire Insurance Maps

Sanborn® Fire Insurance maps were provided by EDR for the years 1926, 1929, and 1938. Sanborn® fire insurance maps displayed the site and adjoining areas to the north, south, east and west. The following table provides a summary of the site and adjoining properties.

Table 7 – Sanborn Fire Insurance Maps					
Year	Site	Site Vicinity			
1926	The site was not covered on the Sanborn map.	North Wheeler Avenue was depicted in its current configuration to the west of the site. Fontana Junior High School and Fontana Grammar School were depicted to the west of North Wheeler Avenue. The site vicinity to the north, east, and south were not covered on the Sanborn map			
1929	The site was undeveloped.	The areas to the north and east of the site were undeveloped. Several structures were developed on the site adjacent properties to the south and southeast East Seville Way was developed to the south of the site. Sierra Avenue was developed in its current configuration to the west of the site. Fontana Community Plunge was developed south of East Seville Way.			
1938	The site was undeveloped.	Upland Avenue and Emerald Avenue were developed in their current configurations to the north and east of the site, respectively. A structure was developed in the vicinity to the northwest of the site. A plaster and steel company was developed in the vicinity to the southeast of the site.			

Based on the location cross-gradient of the site and lack of reported release, the plaster and steel company is not considered a REC as it is located approximately 500 feet southeast of site. The plaster and steel company is not included in the EDR database report. EDR-provided Sanborn® fire insurance maps are included in Appendix E.

## 4.4.3 Historical Aerial Photographs

Historical aerial photographs were provided by EDR and reviewed online using Google Earth™ for select years from 1938 through 2020. A listing of the photographs reviewed and summary of notable observations from the photograph review are provided in the table below. EDR-provided aerial photographs are included in Appendix E.

Table 8 – Aerial Photographs Summary			
Date	Source	Site Summary	
1938 1949 1953 1959	Α	In 1938, the site was undeveloped with trees lining the northern and western perimeters of the site. Upland Avenue and Wheeler Avenue were developed as dirt roads adjoining the site to the north and west, respectively. The vicinity to the north and east of the site were vacant land and developed for agriculture. Fontana Junior High School and Fontana Grammar School were depicted to the west of the site. The surrounding area to the west and south of the site was primarily vacant land with some residential structures. Railroad tracks were observed approximately 325 feet south of the site. By 1949, the vicinity to the north, south, and west of the site was primarily developed with residential structures. By 1953, residential structures were developed in the vicinity to the east of the site, and additional residential and commercial structures were developed in the vicinity to the west and north of the site. By 1959, a shopping center approximately 0.2 miles northeast of the site began development.	
1966	Α	By 1966, the current structure and a parking lot was constructed in the northern and southern portions of the site, respectively. The schools adjacent to the west of the site were redeveloped. The remaining agricultural lands in the vicinity to the north of the site were graded to vacant land. The shopping center in the vicinity northeast of the site was completed.	

Table 8 – Aerial Photographs Summary				
Source	Site Summary			
А	By 1985, the current addition to the structure on the eastern portion of the site was developed. A structure was developed in the adjacent property east of the site. By 1990, the shopping center northeast of the site was demolished and a new shopping center was developed by 1994. The police department adjacent to the south of the site was developed by 1990. The current fueling station associated with the police station was observed approximately 180 feet southeast of the site. Additional residential and commercial structures were developed in the surrounding vicinity north of the site.			
Α	By 2012, the lines in the parking lot in the southern portion of the site were repainted. The building adjacent to the east of the site was demolished and a parking lot was developed.			
В	By 2020, solar panels were developed on the roof of the site structure, above the parking lot in the southern portion of the site, and above the parking lots in the facilities adjacent to the east and west of the site. The site and site vicinity were similar to that observed during the site reconnaissance.			
	A A			

A - Environmental Data Resources, Inc.

B – Google Earth™

The site was undeveloped from 1938 to 1966. The current site building and parking lot on the northern and southern portions of the site, respectively, were developed by 1966. The current building addition on the eastern portion of the site was developed by 1985. Structures in the surrounding vicinities were primarily developed by 1953. RECs were not identified in the aerial photographs reviewed.

#### 4.4.4 **Historical Topographic Maps**

Historical topographic maps for select years between 1896 and 2018 were provided by EDR from the San Bernardino (1896, 1898, 1901, 1942, 1954, 1975), Fontana (1943, 1953, 1967, 1973, 1980, 2012, 2015, 2018), and Devore (1980, 2012, 2015, 2018) California Quadrangle Maps. Copies of the historical topographic maps are included in Appendix E.

able 9 – Historical Topographic Maps Summary				
Date	Site Summary	Site Vicinity Summary		
1896 1898 1901	The site was undeveloped.	The site vicinity was generally vacant land with several properties depicted in the vicinity surrounding the site. The Topeka and Santa Fe Railway was depicted approximately 0.6 mile south of the site.		
1942 1943	The site was undeveloped.	The adjoining property to the north and east of the site were depicted as vacant land. Fontana Junior High School and Fontana Grammar School was depicted adjacent to the west of the site. The Pacific Electric Railway was developed approximately 325 feet south of the site by 1942. Several structures were developed in the vicinity south of the site by 1943.		
1953 1954 1967	The site was shaded for urban development by 1953.	Increased residences and structures were developed to the north, south, east, and west of the site. The schools adjacent to the west of the site were not depicted by 1953. One structure adjacent to the west (labeled as City Hall) and one structure adjacent to the east of the site were depicted by 1967. The site vicinity was shaded for urban development by 1953.		
1973 1975 1980	The site was shaded for urban development.	Property to the north, south, east, and west was shaded for urban development.		
2012 2015 2018	The site was depicted similar to its current configuration. Structures and labels were not depicted on the site.	The site vicinity was depicted similar to its current configuration. The police station was depicted adjacent to the south of the site. Other structures were not depicted in the site vicinity.		

## 4.4.5 Building Department Records

Available building department records were provided by the City of Fontana City Clerk's Office on July 26, 2022. The historical research focused on review of permits that documented conditions that constitute evidence of RECs associated with the site (such as USTs, boiler tanks, wells, ASTs, etc.). Available records for 17001 Upland Avenue primarily consisted of permits for reroofing, an electrical permit for replacing lighting, mechanical and electrical permits to work on air conditioning units, a permit to install roof solar panels and mounts, a mechanical permit to replace the HVAC cooler tower, and construction permits for renovations on the gun range (ventilation and soundproofing), offices, breakrooms, restrooms, entryway/doors, and windows. Additional miscellaneous permits include permits for mobile office setup, a permit to erect a chain link fence around the parking lot near the police department, a permit to install radio antennas, and a permit to install signs. This information is not considered an environmental concern to the site. Building permits are provided in Appendix D.

## 4.5 Previous Reports

Previous reports were not provided to Ninyo & Moore for review.

## 5 SITE RECONNAISSANCE

The objective of the site reconnaissance was to obtain information indicating the potential for RECs in connection with the site. Ms. Aileen Chea and Ms. Shayna Avila conducted the reconnaissance on July 28, 2022. Mr. Jeffrey Kim, Engineering Manager of the City of Fontana, was the site contact. A site plan is provided as Figure 2 and photographic documentation is provided in Appendix A.

## 5.1 Methodology and Limiting Conditions

The site reconnaissance consisted of walking on the site and surrounding vicinity (for viewing of adjoining/nearby properties). Limiting conditions were not encountered.

## **5.2** General Site Setting

At the time of the site reconnaissance, the northern and eastern portions of the site were developed with a single-story building which was occupied by the Fontana Fire District Administration. A garage was added to the east side of the building. A basement at the eastern portion of the building was developed with a concrete-lined shooting range. Since the shooting range is concrete-lined, it is unlikely unexploded ordnance is in the site subsurface and is not considered an environmental concern.

Small quantities of janitorial cleaning supplies and chemicals, including bathroom cleaners, detergent, bug spray, and furniture polish were observed inside the breakroom located at the western portion of the building. Other various chemicals observed in the building were hand sanitizers, hand soaps, and bacterial disinfectant sprays. Water stains on the ceiling panels and carpet were observed in the building. A sump pump used to pump water was observed in the basement of the building. Oil or oil sheens were not observed in the sump. An approximately 55-gallon open drum filled with construction materials, including ceiling panels, was observed in the basement.

Five approximately 5-gallon propane tanks were observed at the eastern portion of the site. Observed tanks included one propane tank in the basement, one propane tank at ground-level adjacent to the parking lot, one propane tank at the southeastern side of the building, and two propane tanks in the garage.

Water stains on the pavement near a gutter drain were observed at the southeastern side of the building. Oil-based stains were observed on the parking lot pavement located at the southern portion of the site and on the garage floor. The oil-based stains are potentially due to vehicles that were previously parked in, or traveled through, the parking lot and garage and are considered a *de minimis* condition.

Two transformers were observed at the site and surrounding vicinity. One transformer was observed on the southeastern side of the building and one transformer was observed in the vicinity to the southwest of the site. Evidence of staining or signs of release from the transformers were not observed at the time of the site reconnaissance. This information is not considered a REC to the site.

## 5.3 Adjoining Property Observations

Adjoining properties were observed from the site and from publicly accessible vantage points (e.g., streets, sidewalks) during the site reconnaissance. The properties adjoining the site are as follows and as depicted on Figure 2:

- North Residential properties.
- East City of Fontana Police Department parking lot.
- South City of Fontana Police Department.
- West Fontana Civic Center parking lot.

### 5.4 Site Observations

Ninyo & Moore evaluated the site for evidence of the following potential environmental concerns:

Conditions  Comments  Small quantities of janitorial cleaning supplies and chemicals, including bathroom clear detergent, bug spray, and furniture polish, were observed inside the breakroom locate western portion of the building. Other various chemicals observed throughout the build hand sanitizers, hand soaps, and disinfectant sprays. Five approximately 5-gallon proposerved at the eastern portion of the site. One propane tank in the basement, opropane tank at ground-level adjacent to the parking lot, one propane tank at the south side of the building, and two propane tanks in the garage were observed. This informations considered a REC to the site.	ed on the ding were pane tanks one heastern
detergent, bug spray, and furniture polish, were observed inside the breakroom locate western portion of the building. Other various chemicals observed throughout the build hand sanitizers, hand soaps, and disinfectant sprays. Five approximately 5-gallon proposerved at the eastern portion of the site. One propane tank in the basement, of propane tank at ground-level adjacent to the parking lot, one propane tank at the south side of the building, and two propane tanks in the garage were observed. This information	ed on the ding were pane tanks one heastern
	ilion is not
Waste Generation/Storage/Disposal  Not observed.	
ASTs Not observed.	
Potential Evidence of USTs Not observed.	
Potential PCB-Containing Equipment  Two transformers were observed at the site and surrounding vicinity. One transformer observed on the southeastern side of the building and one transformer was observed in vicinity to the southwest of the site. Evidence of staining or signs of release were not of the time of the site reconnaissance.	in the
Chemical/Petroleum Odors Not observed.	
Concrete Patches/Pads Not observed.	
Pools of Liquid Not observed.	
Sewage Discharge Pipes Not observed.	
Floor Drains/Sumps  A sump pump used to pump water was observed in the basement of the building. Oil of sheens were not observed in the sump. This information is not considered a REC to the	
Elevator Not observed.	
Wells Not observed.	
Drums X An approximately 55-gallon open drum filled with construction materials, including ceiling was observed in the basement.	ing paneis,
Unidentified Substance Containers Not observed.	
Water stains on the pavement near a gutter drain was observed at the southeastern si building. Oil-based stains were observed on the parking lot pavement located at the so portion of the site and on the garage floor. The oil-based stains are potentially due to we that were previously parked in, or traveled through, the parking lot and garage and are considered a de minimis condition.	outhern vehicles
Stressed Vegetation Not observed.	
Pits, Ponds, or Lagoons Not observed.	
Wastewater Discharges Disposal Systems  Not observed.	
Septic Systems/Cesspools Not observed.	
Municipal Solid Waste Disposal Areas Not observed.	

Based on the observations made during the site reconnaissance, RECs were not found for the site.

## 6 INTERVIEWS

Interviews were conducted by Ninyo & Moore staff with the objective of obtaining information regarding potential RECs in connection with the site. Interviews with present owners, operators, and/or occupants of the site, as well as other knowledgeable parties as appropriate, is mandated by ASTM E 1527-13. The following table details information provided by the site owner representative and the key site manager associated with the site. A copy of the questionnaire is provided in Appendix B.

Table 11 – Interviews				
Representative	Summary			
Owner/Key Site Manager	The owner representative of the site, Christopher Smethurst, of the City of Fontana, completed the owner questionnaire on July 14, 2022. Mr. Smethurst did not have knowledge of hazardous materials stored or used on site. Mr. Smethurst indicated that the site has been previously graded, but was unaware whether the fill material was brought to the site. Mr. Smethurst did not have knowledge of USTs or ASTs or of any wells, septic system, or clarifiers on the site. Mr. Smethurst did not have knowledge of any release of hazardous materials or petroleum products onto the ground, groundwater, or surface waters of the site. Mr. Smethurst was not aware of any previous investigations or studies performed on the site or of any past notices of violation issued by any regulatory agencies. Mr. Smethurst was not aware of litigation involving hazardous materials.			
Past Owners	Past ownership entities were not made available to Ninyo & Moore during the preparation of this ESA. Therefore, interviews with past site owners were not conducted.			

## 7 FINDINGS

Based upon the results of this Phase I ESA, the following findings are provided.

- The site is an approximate 1.9-acre property located at 17001 Upland Avenue in Fontana, California. The APN associated with the site is 0192-031-26 (County of San Bernardino).
- The site was undeveloped from 1938 to 1966. The current site building and parking lot on the
  northern and southern portions of the site, respectively, were developed by 1966. The
  building addition on the eastern portion of the site was developed by 1985. Structures in the
  surrounding vicinities were primarily developed by 1953.
- At the time of the site reconnaissance, the site's northern and eastern portion was developed with a single-story building occupied by the Fontana Fire District Administration. A garage was developed at the eastern addition of the building. A basement at the eastern portion of the building was developed with a concrete-lined shooting range. Small quantities of janitorial cleaning supplies and chemicals, including bathroom cleaners, detergent, bug spray, and furniture polish, were observed inside the breakroom located at the western portion of the building. Other various chemicals observed throughout the building were hand sanitizers, hand soaps, and bacterial disinfectant sprays. Water stains on the ceiling panels and carpet were observed in the building. A sump pump used to pump water was observed in the basement of the building. An approximately 55-gallon open drum filled with construction materials, including ceiling panels, was observed in the basement. Five propane tanks which were approximately five gallons in volume were observed at the eastern portion of the site. Two transformers were observed at the site and surrounding vicinity. Evidence of staining or signs of release were not observed at the time of the site reconnaissance. Oil-based stains were observed on the parking lot pavement located at the southern portion of the site and on the garage floor. The oil-based stains are potentially due to vehicles that were previously parked in, or traveled through, the parking lot and garage and are considered a de minimis condition. This information is not considered a REC to the site.
- The site was listed on the HWTS, HAZNET, and CIWQS databases for generating asbestos containing waste in 1999. This information is not considered an environmental concern.
- The adjoining police station to the south of the site (17005 Upland Avenue) was listed for one 10,000-gallon gasoline UST, one 500-gallon diesel UST, and two dispensers. Based on historical aerial photographs and the site reconnaissance, the police station fueling area is approximately 180 feet southeast of the site. Based on the distance, direction, and lack of reported release, this is not considered an environmental concern to the site. Several other off-site properties were listed on various environmental databases. Based on the information provided, these listings were not considered an environmental concern to the site.

## 8 OPINIONS

The rationale for concluding whether or not the conditions listed in Section 7, above, do not represent RECs, HRECs, or CRECs (i.e., the presence or likely presence of hazardous substances or petroleum products on a property under conditions indicative of releases, past releases, or a material threat of a release of hazardous substances, pollutants, contaminants, and/or petroleum/petroleum products at the site) is provided below.

## 8.1 RECs

RECs were not encountered during the preparation of this report.

## 8.2 CRECs

CRECs were not encountered during the preparation of this report.

## 8.3 HRECs

HRECs were not encountered during the preparation of this report.

### 8.4 De Minimis Conditions

Minor surface staining was observed in the parking lot and garage, possibly associated with oil leaking from vehicles. This is considered a *de minimis* condition.

## 8.5 Data Gaps

Data gaps were not encountered during the preparation of this report.

## 9 CONCLUSIONS

We have performed a Phase I ESA, in conformance with the scope and limitations of the ASTM Practice E 1527-13, for the site at 17001 Upland Avenue in Fontana, California. Any exceptions to, or omissions from, this practice are described in Section 1.4 and in the body of this report. This assessment has not revealed evidence of RECs in connection with the site.

## 10 REFERENCES

- ASTM International, 2013, Standard Practice for Environmental Site Assessments: Phase I Environmental Site Assessment Process, Designation E-1527-13.
- California Department of Conservation, 2022, Geologic Energy Management Division (CalGEM), https://maps.conservation.ca.gov/doggr/wellfinder/#openModal/-118.94276/37.12009/6, accessed in July.
- California Department of Toxic Substances Control, 2022, EnviroStor website (https://www.envirostor.dtsc.ca.gov/public/), accessed in July.
- California State Water Resources Control Board, 2022, GeoTracker website (https://geotracker.waterboards.ca.gov/), accessed in July.
- California Water Boards GAMA Groundwater Information System, 2022, https://gamagroundwater.waterboards.ca.gov/gama/gamamap/public, accessed in July.
- DTSC, see California Department of Toxic Substances Control.
- EDR, see Environmental Data Resources, Inc.
- Environmental Data Resources Inc., 2022, Certified Sanborn Map Report, 17001 Upland Ave, Fontana, CA 92335: dated July 14.
- Environmental Data Resources Inc., 2022, EDR Historical Topo Map Report, 17001 Upland Ave, Fontana, CA 92335: dated July 14.
- Environmental Data Resources Inc., 2022, The EDR Aerial Photograph Decade Package, 17001 Upland Ave, Fontana, CA 92335: dated July 15.
- Environmental Data Resources Inc., 2022, The EDR-City Directory Abstract, 17001 Upland Ave, Fontana, CA 92335: dated July 14.
- Environmental Data Resources Inc., 2022, The EDR Summary Radius Map™ Report with GeoCheck®, 17001 Upland Ave, Fontana, CA 92335: dated July 14.
- SCAQMD, see South Coast Air Quality Management District.
- South Coast Air Quality District Facility Information Detail (FIND) Database, 2022, http://www3.aqmd.gov/webappl/fim/prog/search.aspx, accessed in July.
- State of California, Department of Oil, Gas, and Geothermal Resources, 2022, Well Finder website, http://www.conservation.ca.gov/dog/Pages/Wellfinder.aspx, accessed in July.
- United States Fish and Wildlife Service National Wetlands Inventory, 2022, Wetlands Mapper website (https://www.fws.gov/wetlands/data/mapper.html) accessed in July.
- USGS, see United State Geologic Survey.
- United State Geological Survey, 2018, Fontana Quadrangle, California 7.5 Minute Series.
- United States Geological Survey National Geologic Map Database, 2022, MapView, https://ngmdb.usgs.gov/mapview/?center=-117.433,34.103&zoom=15, accessed in July.
- United States Pipeline and Hazardous Materials Safety Administration, 2022, National Pipeline Mapping System Map Viewer, https://www.npms.phmsa.dot.gov, accessed in July.

## 11 PROFESSIONAL STATEMENT

As required by 40 Code of Federal Regulations (CFR) §312.21(d) and Section 12.13 of ASTM 1527-13, the following statement is included:

I declare that, to the best of my professional knowledge and belief, I meet the definition of Environmental Professional as defined by §312.10 of 40 CFR 312. I have the specific qualifications based on education, training, and experience to assess a property of the nature, history, and setting of the subject property. I have developed and performed the all appropriate inquiries in conformance with the standards and practices set forth in 40 CFR Part 312.

Jeff Aguilar, PG

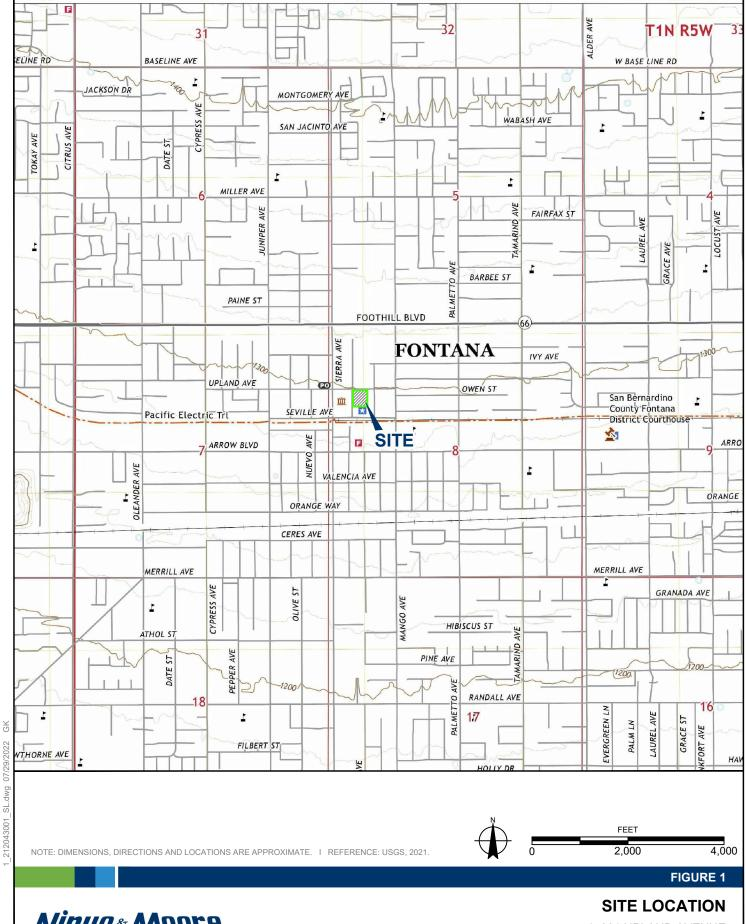
Principal Environmental Operations

Manager

## 12 QUALIFICATIONS OF ENVIRONMENTAL PROFESSIONAL

Resumes, which document the professional qualifications, pursuant to 40 CFR §312.10(b)(2), of the persons that prepared and reviewed this report are provided as Appendix F.

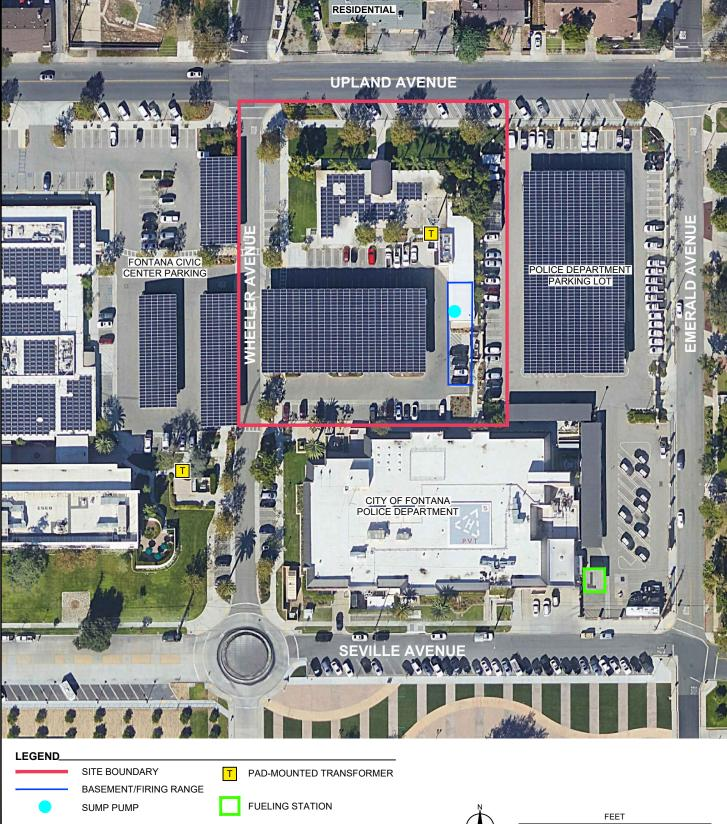
## **FIGURES**



# Winyo & Moore Geotechnical & Environmental Sciences Consultants

17001 UPLAND AVENUE FONTANA, CALIFORNIA

212043001 I 7/22



NOTE: DIMENSIONS, DIRECTIONS AND LOCATIONS ARE APPROXIMATE. I REFERENCE: GOOGLE EARTH, 2022.





FIGURE 2

200

## SITE PLAN

17001 UPLAND AVENUE FONTANA, CALIFORNIA

212043001 I 7/22

2\_212043001\_SP.dwg\_07/29/2022



## **APPENDIX A**

Photographs



Photograph 1: View of cleaning solutions in primary kitchen located at the western portion of the building.



Photograph 2: View of transformer located at the southeastern portion of the building.




Photograph 3: View of water stain on ceiling panels located at the southeastern portion of the building.



Photograph 4: View of water stains on the carpet in the file room at the eastern portion of the building.



Photograph 5: View of chipped paint near basement staircase at the eastern portion of the property.



Photograph 6: View of sump pump located in the basement beneath the eastern portion of the property.



Photograph 7: View of shooting range in the basement beneath the eastern portion of the property.




Photograph 8: View of approximately 5-gallon propane tank in the basement beneath the eastern portion of the property.



Photograph 9: View of approximately 50-gallon drum in the basement beneath the eastern portion of the property. The drum was filled with construction materials, including ceiling panels.



Photograph 10: View of oil stains on garage floor located at the east wing of the building.



Photograph 11: View of gutter drain at the southern side of the building.



Photograph 12: Looking north with view of site and southern portion of the building at 17001 Upland Avenue.

212043001 | 8/22



Photograph 13: View of *de minimis* oil-based staining on the parking lot pavement located at southern portion of the site.



Photograph 14: View of transformer located at the southwestern vicinity of the site.



Photograph 15: Looking south with frontal view of the building at 17001 Upland Avenue.



Photograph 16: Looking east with view of parking lot located east of the site.



Photograph 17: Looking northeast with view of Upland Avenue and residential properties located north of the site.

# **APPENDIX B**

User and Property Owner Provided Information

### PHASE I ESA/AAI REQUIREMENTS According to the All Appropriate Inquiry (AAI, 40 CFR 312) requirements and ASTM (E 1527-13) guidance on conducting Phase I Environmental Site Assessments, the "user" of the assessment must provide the following information, if available, to the environmental professional in order to qualify for Landowner Liability Protections (LLPs) offered by the Small Business Liability Relief and Brownfields Revitalization Act of 2001. Please check yes or no and provide any additional information you may have regarding the site. Failure to provide this information could result in a determination that "all appropriate inquiry" is not complete. (1) Environmental cleanup liens that are filed or recorded against the site (40 CFR 132.25). Are you aware of any environmental cleanup liens against the property that are filed or recorded under federal, tribal, state, or local law? ☐ Yes ☐ No If yes, please explain: (2) Activity and land use limitations that are in place on the site or that have been filed or recorded in a registry (40 CFR Are you aware of any activity use limitations (AULs), such as engineering controls, land use restrictions, or institutional controls that are in place at the site and/or have been filed or recorded in a registry under federal, tribal, state or local law? ☐ No If yes, please explain: (3) Specialized knowledge or experience of the person/department requesting the Phase I ESA and seeking to qualify for the landowner liability protections (40 CFR 312.28). As the user of this ESA, do you have any specialized knowledge or experience related to the property or adjoining properties? For example, are you involved in the same line of business as the current or former occupants of the property or an adjoining property so that you would have specialized knowledge of the chemicals and processes used by this type of business? П No □ Yes If yes, please explain: (4) Relationship of the purchase price to the fair market value of the property, if it were not contaminated (40 CFR 312.29). Does the purchase price offered for this property reasonably reflect the fair market value of the property? If there is a difference between the purchase price and the fair market value, have you considered whether the lower purchase price is because contamination is known or believed to be at the property? Please discuss: (5) Commonly known or reasonably ascertainable information about the property (40 CFR 312.30). Are you aware of commonly known or reasonably ascertainable information about the property that would help the environmental professional to identify conditions indicative of releases or threatened releases? For example, as user, (a) Do you know the past uses of the property? (b) Do you know of specific chemicals that are present or once were present at the property? (c) Do you know of spills or other chemical releases that have taken place at the property? (d) Do you know of any environmental cleanups that have taken place or are ongoing at the property? ☐ Yes ☐ No If yes, please explain: (6) The degree of obviousness of the presence or likely presence of contamination at the property and the ability to detect the contamination by appropriate investigation (40 CFR 312.31). As the user of this ESA, based on your knowledge and experience related to the property, are there any obvious indicators that point to the presence or likely presence of contamination at the property? ☐ Yes ☐ No

Signature

Date

If yes, please explain:

**Print Name** 

# PHASE I ESA QUESTIONNAIRE



**Purpose:** The property described below is referred hereafter as the "Site". The purpose of this questionnaire is to facilitate the Environmental Professional in conducting an Environmental Assessment of the Site on behalf of its Client. Please answer this questionnaire to the best of your ability by providing your personal as well as the institutional knowledge of your organization regarding the Site.

Site description:				
Form Completed By:				
Name:	Christopher Smethurst	You are:		
Organization:	City of Fontana/ Dept. of Engineering	The current owner		
Address:	8353 Sierra Ave., Fontana, CA 92335	The current occupant		
Telephone Number:	(909) 350-6649	Past owner		
Email:	csmethurst@fontana.org	Past occupant		
Signature:		Date Completed: 7/14/22		
Are any chemicals, such as (but not limited to) hazardous materials, pesticides, herbicides, petroleum products, or hazardous waste <b>Currently</b> or <b>Formerly</b> Brought/Used/Stored on Site?				
	material ever brought onto the Site? m unaware if fill material was brought to the site or not.			
Are or were Underground or A	Aboveground Storage Tanks Currently or Formerly	Present On Site?		
waters of the Site?	of hazardous materials or petroleum products onto the	ne ground, groundwater or surface		
Are or were there any wells, s	eptic systems, or clarifier on the Site?:			
No				

Documents of Interest	Avai	lable
Do You Have Any of the Following Documents of Interest With Respect to the Site:	YES	NO
Phase I Environmental Site Assessment Reports		~
Phase II Environmental Site Assessment with Subsurface Investigation Reports		~
Environmental Audit Reports		~
Property Information Sheet (Non-Residential properties)		~
Environmental Permits (NPDES, industrial wastewater, solid waste, hazardous waste, etc.)		~
Underground or Aboveground Tank Registration		~
Hazardous Waste Generator Notices or Reports		~
Material Safety Data Sheets (for chemicals in quantities greater than 5 gallons)		~
Community Right-to-Know Plans		~
Spill Prevention and Control Plans		~
Past or Current Violation Notices at the Site		~
Environmental Liens on the Site		~
Geotechnical Investigations or Studies		~
Other Reports		~

Knowledge With Respect to the Subject Property		Knowledge	
Do You Possess Knowledge Regarding Any of the Following with Respect to the Subject Site:	YES	NO	
Pending, Threatened, Past Litigation Involving Hazardous Materials/Petroleum Products		~	
Pending, Threatened, Past Admin. Proceedings Involving Hazardous Materials/Petroleum Products		~	
Government Notice of Violation of Environmental Laws		~	
Government Notice of Possible Liability Involving Hazardous Materials/Petroleum Products		~	

Please return this completed form via email or mail to Patrick Cullip, pcullip@ninyoandmoore.com

# **APPENDIX C**

**Environmental Database Report** 

**17001 Upland Ave** 17001 Upland Ave Fontana, CA 92335

Inquiry Number: 7053293.2s

July 14, 2022

# The EDR Radius Map™ Report with GeoCheck®



6 Armstrong Road, 4th floor Shelton, CT 06484 Toll Free: 800.352.0050 www.edrnet.com

### **TABLE OF CONTENTS**

SECTION	PAGE
Executive Summary	ES1
Overview Map.	<b>2</b>
Detail Map.	<b> 3</b>
Map Findings Summary.	<b>4</b>
Map Findings.	<b></b> 9
Orphan Summary.	
Government Records Searched/Data Currency Tracking	GR-1
GEOCHECK ADDENDUM	
Physical Setting Source Addendum	A-1
Physical Setting Source Summary	A-2
Physical Setting SSURGO Soil Map.	A-5
Physical Setting Source Map	A-7
Physical Setting Source Map Findings	<b>A-9</b>
Physical Setting Source Records Searched	PSCP-

Thank you for your business.
Please contact EDR at 1-800-352-0050
with any questions or comments.

#### **Disclaimer - Copyright and Trademark Notice**

This Report contains certain information obtained from a variety of public and other sources reasonably available to Environmental Data Resources, Inc. It cannot be concluded from this Report that coverage information for the target and surrounding properties does not exist from other sources. NO WARRANTY EXPRESSED OR IMPLIED, IS MADE WHATSOEVER IN CONNECTION WITH THIS REPORT. ENVIRONMENTAL DATA RESOURCES, INC. SPECIFICALLY DISCLAIMS THE MAKING OF ANY SUCH WARRANTIES, INCLUDING WITHOUT LIMITATION, MERCHANTABILITY OR FITNESS FOR A PARTICULAR USE OR PURPOSE. ALL RISK IS ASSUMED BY THE USER. IN NO EVENT SHALL ENVIRONMENTAL DATA RESOURCES, INC. BE LIABLE TO ANYONE, WHETHER ARISING OUT OF ERRORS OR OMISSIONS, NEGLIGENCE, ACCIDENT OR ANY OTHER CAUSE, FOR ANY LOSS OF DAMAGE, INCLUDING, WITHOUT LIMITATION, SPECIAL, INCIDENTAL, CONSEQUENTIAL, OR EXEMPLARY DAMAGES. ANY LIABILITY ON THE PART OF ENVIRONMENTAL DATA RESOURCES, INC. IS STRICTLY LIMITED TO A REFUND OF THE AMOUNT PAID FOR THIS REPORT. Purchaser accepts this Report "AS IS". Any analyses, estimates, ratings, environmental risk levels or risk codes provided in this Report are provided for illustrative purposes only, and are not intended to provide, nor should they be interpreted as providing any facts regarding, or prediction or forecast of, any environmental risk for any property. Only a Phase I Environmental Site Assessment performed by an environmental professional can provide information regarding the environmental risk for any property. Additionally, the information provided in this Report is not to be construed as legal advice.

Copyright 2020 by Environmental Data Resources, Inc. All rights reserved. Reproduction in any media or format, in whole or in part, of any report or map of Environmental Data Resources, Inc., or its affiliates, is prohibited without prior written permission.

EDR and its logos (including Sanborn and Sanborn Map) are trademarks of Environmental Data Resources, Inc. or its affiliates. All other trademarks used herein are the property of their respective owners.

A search of available environmental records was conducted by Environmental Data Resources, Inc (EDR). The report was designed to assist parties seeking to meet the search requirements of EPA's Standards and Practices for All Appropriate Inquiries (40 CFR Part 312), the ASTM Standard Practice for Environmental Site Assessments (E1527-21), the ASTM Standard Practice for Environmental Site Assessments for Forestland or Rural Property (E 2247-16), the ASTM Standard Practice for Limited Environmental Due Diligence: Transaction Screen Process (E 1528-14) or custom requirements developed for the evaluation of environmental risk associated with a parcel of real estate.

#### TARGET PROPERTY INFORMATION

#### **ADDRESS**

17001 UPLAND AVE FONTANA, CA 92335

#### **COORDINATES**

Latitude (North): 34.1023590 - 34<sup>°</sup> 6' 8.49" Longitude (West): 117.4340040 - 117<sup>°</sup> 26' 2.41"

Universal Tranverse Mercator: Zone 11 UTM X (Meters): 459967.8 UTM Y (Meters): 3773395.8

Elevation: 1296 ft. above sea level

#### USGS TOPOGRAPHIC MAP ASSOCIATED WITH TARGET PROPERTY

Target Property Map: 12015969 FONTANA, CA

Version Date: 2018

### AERIAL PHOTOGRAPHY IN THIS REPORT

Portions of Photo from: 20140603 Source: USDA

### MAPPED SITES SUMMARY

Target Property Address: 17001 UPLAND AVE FONTANA, CA 92335

Click on Map ID to see full detail.

	ir Map ID to see ruii detaii.		_		5107 (6. 6. 1)
MAP ID	SITE NAME	ADDRESS		ELATIVE LEVATION	DIST (ft. & mi.) DIRECTION
A1	CITY OF FONTANA FACI	17001 UPLAND	HAZNET, HWTS		TP
A2	CIVIC CAMPUS PARKING	17001 UPLAND	CIWQS		TP
B3	FONTANA POLICE STATI	17005 UPLAND AVE	CERS HAZ WASTE, CERS TANKS, EMI, San Bern. Co	Higher	229, 0.043, NE
B4	CITY OF FONTANA POLI	17005 UPLAND AVE	RCRA NonGen / NLR	Higher	229, 0.043, NE
B5	CI-FONTANA POLICE ST	17005 UPLAND AVE	UST	Higher	229, 0.043, NE
B6	FONTANA POLICE STATI	17005 UPLAND AVE	UST	Higher	229, 0.043, NE
C7	GINGER L SCOGGINS, D	8275 SIERRA AVE STE	RCRA NonGen / NLR	Higher	549, 0.104, NW
C8	BJB DENTAL GROUP TRI	8275 SIERRA AVE STE	RCRA NonGen / NLR	Higher	549, 0.104, NW
D9	GOODWILL INDUSTRIES	8270 SIERRA AVENUE	RCRA NonGen / NLR	Higher	685, 0.130, NW
D10	GOODWILL INDUSTRIES	8270 SIERRA AVENUE	RCRA NonGen / NLR	Higher	685, 0.130, NW
D11	SIERRA ONE HOUR CLEA	8260 SIERRA AVE	RCRA-SQG, FINDS, ECHO, DRYCLEANERS, EMI, HAZNE	Γ, Higher	729, 0.138, NW
D12	SIERRA CLEANERS, PAU	8260 SIERRA AVE	DRYCLEANERS	Higher	729, 0.138, NW
13	VANESSA SOTO	8193 WHEELER AVE	RCRA NonGen / NLR	Higher	947, 0.179, North
E14	STATER BROS. MARKETS	8228 N SIERRA AVE	CERS HAZ WASTE, HAZNET, San Bern. Co. Permit,	Higher	949, 0.180, NW
E15	STATER BROS MARKETS	8228 SIERRA AVE	RCRA NonGen / NLR	Higher	949, 0.180, NW
16	CENTER STAGE THEATRE	8463 SIERRA AVE	San Bern. Co. Permit	Lower	992, 0.188, SSW
F17	FONTANA UNIFIED SCHO	8426 MANGO AVE	RCRA-LQG, LUST, FINDS, ECHO, Cortese	Lower	996, 0.189, SE
F18	FONTANA UNIFIED SCHO	8426 MANGO AVE	LUST, CERS	Lower	996, 0.189, SE
F19	MAINTENANCE	8426 MANGO	HIST UST	Lower	996, 0.189, SE
F20	FONTANA UNIFIED SCH	8426 MANGO AVE	San Bern. Co. Permit, CERS	Lower	996, 0.189, SE
F21	FONTANA JUNIOR HIGH	8425 MANGO AVE	San Bern. Co. Permit	Lower	1019, 0.193, SE
F22	FUSD-FONTANA MIDDLE	8425 MANGO AVE	RCRA NonGen / NLR	Lower	1019, 0.193, SE
G23	FIRE STATION #71	16980 ARROW BLVD	AST	Lower	1024, 0.194, South
G24	SAN BERNARDINO COUNT	16980 ARROW BLVD	RCRA NonGen / NLR	Lower	1024, 0.194, South
G25	FIRE STATION #71	16980 ARROW BLVD	CERS TANKS, HAZNET, San Bern. Co. Permit, CIWQS,	Lower	1024, 0.194, South
26	MILLER COMMUNITY CEN	17004 ARROW	San Bern. Co. Permit, CERS	Lower	1081, 0.205, South
H27	C&K COMPLETE AUTO RE	8181 SIERRA AVE STE	San Bern. Co. Permit	Higher	1153, 0.218, NNW
H28	ELITE BMW & BENZ MD'	8181 SIERRA AVE UNIT	RCRA NonGen / NLR	Higher	1153, 0.218, NNW
H29	ELITE BMW & BENZ MD'	8181 SIERRA AVE UNIT	San Bern. Co. Permit, HWTS	Higher	1153, 0.218, NNW
H30	BAJA SUR AUTOS	8181 SIERRA AVE STE	San Bern. Co. Permit	Higher	1153, 0.218, NNW
H31	EXPRESS AUTO REPAIR	8185 SIERRA AVE	RCRA-SQG, FINDS, ECHO	Higher	1159, 0.220, NNW
H32	RUPART, GARY	8185 SIERRA AVE	SWEEPS UST, CA FID UST	Higher	1159, 0.220, NNW
H33	MANDOS ALTERNATORS	8183 SIERRA AVE	RCRA NonGen / NLR	Higher	1159, 0.220, NNW
H34	EXPRESS AUTO REPAIR	8185 SIERRA AVE	San Bern. Co. Permit, HWTS	Higher	1159, 0.220, NNW
135	FONTANA WATER COMPAN	8440 NUEVO AVE	HIST UST	Lower	1199, 0.227, SW
l36	FONTANA WATER COMPAN	8440 NUEVO ST	HIST UST	Lower	1199, 0.227, SW
H37	GOTZ DOMESTIC & FORE	8171 SIERRA AVE	RCRA NonGen / NLR	Higher	1253, 0.237, NNW
H38	ALL-STAR TRANSMISSIO	8171 SIERRA AVE	RCRA NonGen / NLR	Higher	1253, 0.237, NNW
H39	SPEEDWAY MUFFLER	8171 SIERRA AVE	HAZNET, San Bern. Co. Permit, HWTS	Higher	1253, 0.237, NNW

### MAPPED SITES SUMMARY

Target Property Address: 17001 UPLAND AVE FONTANA, CA 92335

Click on Map ID to see full detail.

MAP	OITE NIAME	4DDDE00	DATABAGE ACRONIVAGO	RELATIVE	DIST (ft. & mi.)
<u>ID</u> J40	SITE NAME CIRCLE K STORE #2705	ADDRESS 16900 FOOTHILL BLVD	DATABASE ACRONYMS  LUST, CERS HAZ WASTE, CERS TANKS, San Bern. Co	Higher	DIRECTION 1735, 0.329, NNW
J41	CIRCLE K #5802	16900 FOOTHILL BOULE	LUST, Cortese	Higher	1735, 0.329, NNW
J42	TOSCO/ UNOCAL #6319	16900 FOOTHILL BLVD	LUST, Cortese, HIST CORTESE, CERS	Higher	1735, 0.329, NNW
43	TEXACO SERVICE STATI	8689 SIERRA AVE	LUST, Cortese, HIST CORTESE, CERS	Lower	2296, 0.435, South
K44	APARTMENT COMPLEX	7986 MANGO AVENUE	LUST, NPDES	Higher	2415, 0.457, NNE
K45	LARREA PROPERTY	7986 MANGO AVE	LUST, Cortese, CERS	Higher	2415, 0.457, NNE
L46	CIRCLE K	7980 N SIERRA AVE	LUST, Cortese, CERS	Higher	2428, 0.460, NNW
L47	CIRCLE K STORE #349	7980 SIERRA ST	LUST, SWEEPS UST, HIST UST, CA FID UST, RCRA	Higher	2428, 0.460, NNW
K48	LARKEA	7986	HIST CORTESE	Higher	2454, 0.465, NNE
M49	7-ELEVEN STORE 2134/	17305 ARROW BLVD	LUST, HIST UST, San Bern. Co. Permit	Lower	2495, 0.473, ESE
M50	7/11 # 25806	17305 ARROW BOULEVAR	LUST, Cortese, CERS	Lower	2495, 0.473, ESE
N51	ALMOND ELEMENTARY SC	FOOTHILL BOULEVARD/W	ENVIROSTOR, SCH	Lower	3625, 0.687, South
N52	WAYNE RUBLE MIDDLE S	CYPRESS AVE/WALNUT A	ENVIROSTOR, SCH	Lower	3625, 0.687, South
N53	CITRUS CONTINUATION	CITRUS AVENUE/SANTA	ENVIROSTOR, SCH	Lower	3625, 0.687, South
N54	NAVAL INDUSTRIAL RES		FUDS	Lower	3688, 0.698, South
O55	HAYWARD BOMB PLANT		FUDS	Lower	3895, 0.738, South
O56	HAYWARD BOMB PLANT		ENVIROSTOR	Lower	3897, 0.738, South

#### TARGET PROPERTY SEARCH RESULTS

The target property was identified in the following records. For more information on this property see page 9 of the attached EDR Radius Map report:

Site	Database(s)	EPA ID
CITY OF FONTANA FACI 17001 UPLAND FONTANA, CA 92335	HAZNET GEPAID: CAC002201369	N/A
FUNTANA, CA 92333	HWTS	
CIVIC CAMPUS PARKING 17001 UPLAND FONTANA, CA 92336	CIWQS	N/A

### **DATABASES WITH NO MAPPED SITES**

No mapped sites were found in EDR's search of available ("reasonably ascertainable ") government records either on the target property or within the search radius around the target property for the following databases:

### STANDARD ENVIRONMENTAL RECORDS

Lists of Federal NPL (Superi	fund) sites
NPL	Proposed National Priority List Sites
Lists of Federal Delisted NP	L sites
Delisted NPL	National Priority List Deletions
Lists of Federal sites subject	t to CERCLA removals and CERCLA orders
	Federal Facility Site Information listing Superfund Enterprise Management System
Lists of Federal CERCLA sit	es with NFRAP
SEMS-ARCHIVE	Superfund Enterprise Management System Archive
Lists of Federal RCRA facility	ties undergoing Corrective Action
CORRACTS	Corrective Action Report
Lists of Federal RCRA TSD	facilities
RCRA-TSDF	RCRA - Treatment, Storage and Disposal

Lists o	f Federal	RCRA	generators
---------	-----------	------	------------

Federal institutional controls / engineering controls registries

LUCIS....... Land Use Control Information System US ENG CONTROLS...... Engineering Controls Sites List US INST CONTROLS...... Institutional Controls Sites List

Federal ERNS list

ERNS..... Emergency Response Notification System

Lists of state- and tribal (Superfund) equivalent sites

RESPONSE...... State Response Sites

Lists of state and tribal landfills and solid waste disposal facilities

SWF/LF..... Solid Waste Information System

Lists of state and tribal leaking storage tanks

INDIAN LUST Leaking Underground Storage Tanks on Indian Land

CPS-SLIC Statewide SLIC Cases

Lists of state and tribal registered storage tanks

FEMA UST...... Underground Storage Tank Listing INDIAN UST...... Underground Storage Tanks on Indian Land

Lists of state and tribal voluntary cleanup sites

INDIAN VCP......Voluntary Cleanup Priority Listing VCP......Voluntary Cleanup Program Properties

Lists of state and tribal brownfield sites

BROWNFIELDS..... Considered Brownfieds Sites Listing

ADDITIONAL ENVIRONMENTAL RECORDS

Local Brownfield lists

US BROWNFIELDS..... A Listing of Brownfields Sites

Local Lists of Landfill / Solid Waste Disposal Sites

WMUDS/SWAT......Waste Management Unit Database

SWRCY..... Recycler Database

HAULERS...... Registered Waste Tire Haulers Listing

#### Local Lists of Hazardous waste / Contaminated Sites

US HIST CDL..... Delisted National Clandestine Laboratory Register

HIST Cal-Sites \_\_\_\_\_ Historical Calsites Database

SCH...... School Property Evaluation Program

#### Local Land Records

LIENS...... Environmental Liens Listing
LIENS 2...... CERCLA Lien Information
DEED...... Deed Restriction Listing

#### Records of Emergency Release Reports

HMIRS Hazardous Materials Information Reporting System
CHMIRS California Hazardous Material Incident Report System

LDS\_\_\_\_\_\_Land Disposal Sites Listing
MCS\_\_\_\_\_\_Military Cleanup Sites Listing
SPILLS 90\_\_\_\_\_SPILLS 90 data from FirstSearch

#### Other Ascertainable Records

DOD...... Department of Defense Sites

SCRD DRYCLEANERS...... State Coalition for Remediation of Drycleaners Listing

US FIN ASSUR..... Financial Assurance Information

EPA WATCH LIST..... EPA WATCH LIST

2020 COR ACTION............ 2020 Corrective Action Program List

TSCA..... Toxic Substances Control Act

TRIS\_\_\_\_\_ Toxic Chemical Release Inventory System

RAATS...... RCRA Administrative Action Tracking System

ICIS...... Integrated Compliance Information System

Act)/TSCA (Toxic Substances Control Act)

MLTS...... Material Licensing Tracking System COAL ASH DOE...... Steam-Electric Plant Operation Data

COAL ASH EPA..... Coal Combustion Residues Surface Impoundments List

PCB TRANSFORMER...... PCB Transformer Registration Database

RADINFO...... Radiation Information Database

HIST FTTS..... FIFRA/TSCA Tracking System Administrative Case Listing

DOT OPS...... Incident and Accident Data

CONSENT...... Superfund (CERCLA) Consent Decrees

INDIAN RESERV......Indian Reservations

FUSRAP..... Formerly Utilized Sites Remedial Action Program

LEAD SMELTERS..... Lead Smelter Sites

US AIRS..... Aerometric Information Retrieval System Facility Subsystem

US MINES...... Mines Master Index File ABANDONED MINES..... Abandoned Mines

FINDS\_\_\_\_\_\_Facility Index System/Facility Registry System DOCKET HWC\_\_\_\_\_\_Hazardous Waste Compliance Docket Listing

UXO..... Unexploded Ordnance Sites

ECHO ..... Enforcement & Compliance History Information

FUELS PROGRAM..... EPA Fuels Program Registered Listing

Financial Assurance Information Listing

ICE.....ICE

HWP..... EnviroStor Permitted Facilities Listing

HWT...... Registered Hazardous Waste Transporter Database

MINES..... Mines Site Location Listing

MWMP..... Medical Waste Management Program Listing

NPDES\_\_\_\_\_\_NPDES Permits Listing

PEST LIC....... Pesticide Regulation Licenses Listing PROC....... Certified Processors Database

Notify 65......Proposition 65 Records

UIC Listing

UIC GEO GEOTRACKER)
WASTEWATER PITS Oil Wastewater Pits Listing
WDS Waste Discharge System

WIP...... Well Investigation Program Case List MILITARY PRIV SITES...... MILITARY PRIV SITES (GEOTRACKER)

PROJECT.....PROJECT (GEOTRACKER)

WDR...... Waste Discharge Requirements Listing

CERS..... CERS

MINES MRDS..... Mineral Resources Data System

#### **EDR HIGH RISK HISTORICAL RECORDS**

#### **EDR Exclusive Records**

EDR MGP	EDR Proprietary Manufactured Gas Plants
EDR Hist Auto	EDR Exclusive Historical Auto Stations
EDR Hist Cleaner	EDR Exclusive Historical Cleaners

#### **EDR RECOVERED GOVERNMENT ARCHIVES**

#### Exclusive Recovered Govt. Archives

RGA LF...... Recovered Government Archive Solid Waste Facilities List

RGA LUST...... Recovered Government Archive Leaking Underground Storage Tank

#### **SURROUNDING SITES: SEARCH RESULTS**

Surrounding sites were identified in the following databases.

Elevations have been determined from the USGS Digital Elevation Model and should be evaluated on a relative (not an absolute) basis. Relative elevation information between sites of close proximity should be field verified. Sites with an elevation equal to or higher than the target property have been differentiated below from sites with an elevation lower than the target property.

Page numbers and map identification numbers refer to the EDR Radius Map report where detailed data on individual sites can be reviewed.

Sites listed in **bold italics** are in multiple databases.

Unmappable (orphan) sites are not considered in the foregoing analysis.

#### STANDARD ENVIRONMENTAL RECORDS

#### Lists of Federal RCRA generators

RCRA-LQG: RCRAInfo is EPA's comprehensive information system, providing access to data supporting the Resource Conservation and Recovery Act (RCRA) of 1976 and the Hazardous and Solid Waste Amendments (HSWA) of 1984. The database includes selective information on sites which generate, transport, store, treat and/or dispose of hazardous waste as defined by the Resource Conservation and Recovery Act (RCRA). Large quantity generators (LQGs) generate over 1,000 kilograms (kg) of hazardous waste, or over 1 kg of acutely hazardous waste per month.

A review of the RCRA-LQG list, as provided by EDR, and dated 06/20/2022 has revealed that there is 1 RCRA-LQG site within approximately 0.25 miles of the target property.

Lower Elevation	Address	Direction / Distance	Map ID	Page
FONTANA UNIFIED SCHO	8426 MANGO AVE	SE 1/8 - 1/4 (0.189 mi.)	F17	66
FPA ID:: CAD981631278				

RCRA-SQG: RCRAInfo is EPA's comprehensive information system, providing access to data supporting the Resource Conservation and Recovery Act (RCRA) of 1976 and the Hazardous and Solid Waste Amendments (HSWA) of 1984. The database includes selective information on sites which generate, transport, store, treat and/or dispose of hazardous waste as defined by the Resource Conservation and Recovery Act (RCRA). Small quantity generators (SQGs) generate between 100 kg and 1,000 kg of hazardous waste per month.

A review of the RCRA-SQG list, as provided by EDR, and dated 06/20/2022 has revealed that there are 2 RCRA-SQG sites within approximately 0.25 miles of the target property.

Equal/Higher Elevation	Address	Direction / Distance	Map ID	Page
SIERRA ONE HOUR CLEA EPA ID:: CAD982014995	8260 SIERRA AVE	NW 1/8 - 1/4 (0.138 mi.)	D11	40
EXPRESS AUTO REPAIR EPA ID:: CAR000090001	8185 SIERRA AVE	NNW 1/8 - 1/4 (0.220 mi.)	H31	95

#### Lists of state- and tribal hazardous waste facilities

ENVIROSTOR: The Department of Toxic Substances Control's (DTSC's) Site Mitigation and Brownfields Reuse Program's (SMBRP's) EnviroStor database identifies sites that have known contamination or sites for which there may be reasons to investigate further. The database includes the following site types: Federal Superfund sites (National Priorities List (NPL)); State Response, including Military Facilities and State Superfund; Voluntary Cleanup; and School sites. EnviroStor provides similar information to the information that was available in CalSites, and provides additional site information, including, but not limited to, identification of formerly-contaminated properties that have been released for reuse, properties where environmental deed restrictions have been recorded to prevent inappropriate land uses, and risk characterization information that is used to assess potential impacts to public health and the environment at contaminated sites.

A review of the ENVIROSTOR list, as provided by EDR, and dated 01/24/2022 has revealed that there are 4 ENVIROSTOR sites within approximately 1 mile of the target property.

Lower Elevation	Address	Direction / Distance	Map ID	Page
ALMOND ELEMENTARY SC Facility Id: 36010009 Status: No Further Action	FOOTHILL BOULEVARD/W	S 1/2 - 1 (0.687 mi.)	N51	159
WAYNE RUBLE MIDDLE S Facility Id: 36990003 Status: No Action Required	CYPRESS AVE/WALNUT A	S 1/2 - 1 (0.687 mi.)	N52	162
CITRUS CONTINUATION Facility Id: 36010003 Status: No Further Action	CITRUS AVENUE/SANTA	S 1/2 - 1 (0.687 mi.)	N53	165
HAYWARD BOMB PLANT Facility Id: 80000875 Status: Inactive - Needs Evaluation		S 1/2 - 1 (0.738 mi.)	O56	170

#### Lists of state and tribal leaking storage tanks

LUST: Leaking Underground Storage Tank (LUST) Sites included in GeoTracker. GeoTracker is the Water Boards data management system for sites that impact, or have the potential to impact, water quality in California, with emphasis on groundwater.

A review of the LUST list, as provided by EDR, has revealed that there are 12 LUST sites within approximately 0.5 miles of the target property.

Equal/Higher Elevation	Address	Direction / Distance	Map ID	Page
CIRCLE K STORE #2705  Database: LUST, Date of Government Status: Completed - Case Closed Global Id: T0607122160  Global Id: T0607100483	<b>16900 FOOTHILL BLVD</b> nt Version: 05/23/2022	NNW 1/4 - 1/2 (0.329 mi.)	J40	115
CIRCLE K #5802  Database: LUST REG 8, Date of Gov Facility Status: Pollution Characteriza Global ID: T0607122160		NNW 1/4 - 1/2 (0.329 mi.)	J41	133
TOSCO/ UNOCAL #6319 Database: LUST REG 8, Date of Gov	16900 FOOTHILL BLVD vernment Version: 02/14/2005	NNW 1/4 - 1/2 (0.329 mi.)	J42	135

Facility Status: Case Closed Global ID: T0607100483				
APARTMENT COMPLEX Database: LUST, Date of Government Ve Status: Completed - Case Closed Global Id: T0607100498	<b>7986 MANGO AVENUE</b> rsion: 05/23/2022	NNE 1/4 - 1/2 (0.457 mi.)	K44	141
LARREA PROPERTY Database: LUST REG 8, Date of Government Facility Status: Case Closed Global ID: T0607100498	<b>7986 MANGO AVE</b> nent Version: 02/14/2005	NNE 1/4 - 1/2 (0.457 mi.)	K45	144
CIRCLE K Database: LUST, Date of Government Verstatus: Completed - Case Closed Global Id: T0607100167	<b>7980 N SIERRA AVE</b> rsion: 05/23/2022	NNW 1/4 - 1/2 (0.460 mi.)	L46	146
CIRCLE K STORE #349  Database: LUST REG 8, Date of Governmer Facility Status: Case Closed Global ID: T0607100167	<b>7980 SIERRA ST</b> nent Version: 02/14/2005	NNW 1/4 - 1/2 (0.460 mi.)	L47	148
Lower Elevation	Address	Direction / Distance	Map ID	Page
FONTANA UNIFIED SCHO Database: LUST REG 8, Date of Government Facility Status: Case Closed Global ID: T0607100020	<b>8426 MANGO AVE</b> nent Version: 02/14/2005	SE 1/8 - 1/4 (0.189 mi.)	F17	66
FONTANA UNIFIED SCHO  Database: LUST, Date of Government Verstatus: Completed - Case Closed Global Id: T0607100020	<b>8426 MANGO AVE</b> rsion: 05/23/2022	SE 1/8 - 1/4 (0.189 mi.)	F18	70
TEXACO SERVICE STATI  Database: LUST REG 8, Date of Government Versitatus: Completed - Case Closed Facility Status: Case Closed Global Id: T0607100344 Global ID: T0607100344		S 1/4 - 1/2 (0.435 mi.)	43	137
7-ELEVEN STORE 2134/ Database: LUST, Date of Government Ver Status: Completed - Case Closed Global Id: T0607155886	<b>17305 ARROW BLVD</b> rsion: 05/23/2022	ESE 1/4 - 1/2 (0.473 mi.)	M49	154
<b>7/11 # 25806</b> Database: LUST REG 8, Date of Government	17305 ARROW BOULEVAR	ESE 1/4 - 1/2 (0.473 mi.)	M50	157

### Lists of state and tribal registered storage tanks

UST: The Underground Storage Tank database contains registered USTs. USTs are regulated under Subtitle I of the Resource Conservation and Recovery Act (RCRA). The data come from the State Water Resources Control Board's Hazardous Substance Storage Container Database.

A review of the UST list, as provided by EDR, has revealed that there are 2 UST sites within

approximately 0.25 miles of the target property.

Equal/Higher Elevation	Address	<b>Direction / Distance</b>	Map ID	Page
CI-FONTANA POLICE ST Database: UST, Date of Government Facility Id: 89018596	17005 UPLAND AVE nt Version: 03/07/2022	NE 0 - 1/8 (0.043 mi.)	B5	27
FONTANA POLICE STATI Database: UST, Date of Government Facility Id: FA0002025	17005 UPLAND AVE nt Version: 03/07/2022	NE 0 - 1/8 (0.043 mi.)	B6	27

AST: A listing of aboveground storage tank petroleum storage tank locations.

A review of the AST list, as provided by EDR, has revealed that there is 1 AST site within approximately 0.25 miles of the target property.

Lower Elevation	Address	Direction / Distance	Map ID	Page
FIRE STATION #71	16980 ARROW BLVD	S 1/8 - 1/4 (0.194 mi.)	G23	78
Database: AST, Date of Government Ver	rsion: 07/06/2016			

#### ADDITIONAL ENVIRONMENTAL RECORDS

#### Local Lists of Hazardous waste / Contaminated Sites

CERS HAZ WASTE: List of sites in the California Environmental Protection Agency (CalEPA) Regulated Site Portal which fall under the Hazardous Chemical Management, Hazardous Waste Onsite Treatment, Household Hazardous Waste Collection, Hazardous Waste Generator, and RCRA LQ HW Generator programs.

A review of the CERS HAZ WASTE list, as provided by EDR, and dated 04/18/2022 has revealed that there are 2 CERS HAZ WASTE sites within approximately 0.25 miles of the target property.

Equal/Higher Elevation	Address	Direction / Distance	Map ID	Page
FONTANA POLICE STATI	17005 UPLAND AVE	NE 0 - 1/8 (0.043 mi.)	B3	11
STATER BROS. MARKETS	8228 N SIERRA AVE	NW 1/8 - 1/4 (0.180 mi.)	E14	58

#### Local Lists of Registered Storage Tanks

SWEEPS UST: Statewide Environmental Evaluation and Planning System. This underground storage tank listing was updated and maintained by a company contacted by the SWRCB in the early 1990's. The listing is no longer updated or maintained. The local agency is the contact for more information on a site on the SWEEPS list.

A review of the SWEEPS UST list, as provided by EDR, and dated 06/01/1994 has revealed that there is 1 SWEEPS UST site within approximately 0.25 miles of the target property.

Equal/Higher Elevation	Address	Direction / Distance	Map ID	Page
RUPART, GARY	8185 SIERRA AVE	NNW 1/8 - 1/4 (0.220 mi.)	H32	98

Status: A Tank Status: A Comp Number: 15137

HIST UST: Historical UST Registered Database.

A review of the HIST UST list, as provided by EDR, and dated 10/15/1990 has revealed that there are 3 HIST UST sites within approximately 0.25 miles of the target property.

Lower Elevation	Address	Direction / Distance	Map ID	Page
MAINTENANCE Facility Id: 00000033543	8426 MANGO	SE 1/8 - 1/4 (0.189 mi.)	F19	71
FONTANA WATER COMPAN Facility ld: 00000008542	8440 NUEVO AVE	SW 1/8 - 1/4 (0.227 mi.)	I35	103
FONTANA WATER COMPAN	8440 NUEVO ST	SW 1/8 - 1/4 (0.227 mi.)	136	103

CA FID UST: The Facility Inventory Database contains active and inactive underground storage tank locations. The source is the State Water Resource Control Board.

A review of the CA FID UST list, as provided by EDR, and dated 10/31/1994 has revealed that there is 1 CA FID UST site within approximately 0.25 miles of the target property.

Equal/Higher Elevation	Address	Direction / Distance	Map ID	Page
RUPART, GARY	8185 SIERRA AVE	NNW 1/8 - 1/4 (0.220 mi.)	H32	98
Facility Id: 36008703 Status: A				

CERS TANKS: List of sites in the California Environmental Protection Agency (CalEPA) Regulated Site Portal which fall under the Aboveground Petroleum Storage and Underground Storage Tank regulatory programs.

A review of the CERS TANKS list, as provided by EDR, and dated 04/18/2022 has revealed that there are 2 CERS TANKS sites within approximately 0.25 miles of the target property.

Equal/Higher Elevation	Address	Direction / Distance	Map ID	Page
FONTANA POLICE STATI	17005 UPLAND AVE	NE 0 - 1/8 (0.043 mi.)	В3	11
Lower Elevation	Address	<b>Direction / Distance</b>	Map ID	Page
FIRE STATION #71	16980 ARROW BLVD	S 1/8 - 1/4 (0.194 mi.)	G25	82

#### Other Ascertainable Records

RCRA NonGen / NLR: RCRAInfo is EPA's comprehensive information system, providing access to data supporting the Resource Conservation and Recovery Act (RCRA) of 1976 and the Hazardous and Solid Waste Amendments (HSWA) of 1984. The database includes selective information on sites which generate, transport, store, treat and/or dispose of hazardous waste as defined by the Resource Conservation and Recovery Act (RCRA). Non-Generators do not presently generate hazardous waste.

A review of the RCRA NonGen / NLR list, as provided by EDR, and dated 06/20/2022 has revealed that

there are 13 RCRA NonGen / NLR sites within approximately 0.25 miles of the target property.

Equal/Higher Elevation	Address	Direction / Distance	Map ID	Page
CITY OF FONTANA POLI EPA ID:: CAL000440763	17005 UPLAND AVE	NE 0 - 1/8 (0.043 mi.)	B4	24
GINGER L SCOGGINS, D EPA ID:: CAL000322295	8275 SIERRA AVE STE	NW 0 - 1/8 (0.104 mi.)	C7	27
BJB DENTAL GROUP TRI EPA ID:: CAL000448738	8275 SIERRA AVE STE	NW 0 - 1/8 (0.104 mi.)	C8	30
GOODWILL INDUSTRIES EPA ID:: CAC002979394	8270 SIERRA AVENUE	NW 1/8 - 1/4 (0.130 mi.)	D9	32
GOODWILL INDUSTRIES EPA ID:: CAC003137720 EPA ID:: CAC003165968	8270 SIERRA AVENUE	NW 1/8 - 1/4 (0.130 mi.)	D10	35
VANESSA SOTO EPA ID:: CAC003084589	8193 WHEELER AVE	N 1/8 - 1/4 (0.179 mi.)	13	55
STATER BROS MARKETS EPA ID:: CAL000340274	8228 SIERRA AVE	NW 1/8 - 1/4 (0.180 mi.)	E15	63
ELITE BMW & BENZ MD' EPA ID:: CAL000457198	8181 SIERRA AVE UNIT	NNW 1/8 - 1/4 (0.218 mi.)	H28	90
MANDOS ALTERNATORS EPA ID:: CAL000433472	8183 SIERRA AVE	NNW 1/8 - 1/4 (0.220 mi.)	H33	99
GOTZ DOMESTIC & FORE EPA ID:: CAL000461984	8171 SIERRA AVE	NNW 1/8 - 1/4 (0.237 mi.)	H37	104
ALL-STAR TRANSMISSIO EPA ID:: CAL000321963	8171 SIERRA AVE	NNW 1/8 - 1/4 (0.237 mi.)	H38	106
Lower Elevation	Address	Direction / Distance	Map ID	Page
FUSD-FONTANA MIDDLE EPA ID:: CAD982027906	8425 MANGO AVE	SE 1/8 - 1/4 (0.193 mi.)	F22	76
SAN BERNARDINO COUNT EPA ID:: CAL000459414	16980 ARROW BLVD	S 1/8 - 1/4 (0.194 mi.)	G24	79

FUDS: The Listing includes locations of Formerly Used Defense Sites Properties where the US Army Corps Of Engineers is actively working or will take necessary cleanup actions.

A review of the FUDS list, as provided by EDR, and dated 12/01/2021 has revealed that there are 2 FUDS sites within approximately 1 mile of the target property.

Lower Elevation	Address	Direction / Distance	Map ID	Page
NAVAL INDUSTRIAL RES		S 1/2 - 1 (0.698 mi.)	N54	169
HAYWARD BOMB PLANT		S 1/2 - 1 (0.738 mi.)	O55	170

Cortese: The sites for the list are designated by the State Water Resource Control Board (LUST), the Integrated Waste Board (SWF/LS), and the Department of Toxic Substances Control (Cal-Sites).

A review of the Cortese list, as provided by EDR, and dated 03/21/2022 has revealed that there are 7 Cortese sites within approximately 0.5 miles of the target property.

Equal/Higher Elevation	Address	Direction / Distance	Map ID	Page	
CIRCLE K #5802 Cleanup Status: COMPLETED - CA	16900 FOOTHILL BOULE SE CLOSED	NNW 1/4 - 1/2 (0.329 mi.)	J41	133	
TOSCO/ UNOCAL #6319 Cleanup Status: COMPLETED - CA	16900 FOOTHILL BLVD SE CLOSED	NNW 1/4 - 1/2 (0.329 mi.)	J42	135	
LARREA PROPERTY Cleanup Status: COMPLETED - CA	<b>7986 MANGO AVE</b> SE CLOSED	NNE 1/4 - 1/2 (0.457 mi.)	K45	144	
CIRCLE K Cleanup Status: COMPLETED - CA	<b>7980 N SIERRA AVE</b> SE CLOSED	NNW 1/4 - 1/2 (0.460 mi.)	L46	146	
Lower Elevation	Address	Direction / Distance	Map ID	Page	
FONTANA UNIFIED SCHO Cleanup Status: COMPLETED - CA	<b>8426 MANGO AVE</b> SE CLOSED	SE 1/8 - 1/4 (0.189 mi.)	F17	66	
TEXACO SERVICE STATI Cleanup Status: COMPLETED - CA	<b>8689 SIERRA AVE</b> SE CLOSED	S 1/4 - 1/2 (0.435 mi.)	43	137	
7/11 # 25806 Cleanup Status: COMPLETED - CA	17305 ARROW BOULEVAR SE CLOSED	ESE 1/4 - 1/2 (0.473 mi.)	M50	157	

DRYCLEANERS: A list of drycleaner related facilities that have EPA ID numbers. These are facilities with certain SIC codes: power laundries, family and commercial; garment pressing and cleaners' agents; linen supply; coin-operated laundries and cleaning; drycleaning plants except rugs; carpet and upholster cleaning; industrial launderers; laundry and garment services.

A review of the DRYCLEANERS list, as provided by EDR, has revealed that there are 2 DRYCLEANERS sites within approximately 0.25 miles of the target property.

Equal/Higher Elevation	Address	Direction / Distance	Map ID	Page
SIERRA ONE HOUR CLEA	8260 SIERRA AVE	NW 1/8 - 1/4 (0.138 mi.)	D11	40
Database: DRYCLEAN SOUTH CO	DAST, Date of Government Version	n: 02/17/2022		
Database: DRYCLEANERS, Date of EPA Id: CAD982014995	of Government Version: 08/27/202	1		
SIERRA CLEANERS, PAU	8260 SIERRA AVE	NW 1/8 - 1/4 (0.138 mi.)	D12	55
Database: DRYCLEAN SOUTH CO	DAST, Date of Government Version	n: 02/17/2022		

HIST CORTESE: The sites for the list are designated by the State Water Resource Control Board [LUST], the Integrated Waste Board [SWF/LS], and the Department of Toxic Substances Control [CALSITES]. This listing is no longer updated by the state agency.

A review of the HIST CORTESE list, as provided by EDR, and dated 04/01/2001 has revealed that there are 4 HIST CORTESE sites within approximately 0.5 miles of the target property.

Equal/Higher Elevation	Address	Direction / Distance	Map ID	Page
TOSCO/ UNOCAL #6319	16900 FOOTHILL BLVD	NNW 1/4 - 1/2 (0.329 mi.)	J42	135

Reg Id: 083603195T 7980 SIERRA ST CIRCLE K STORE #349 NNW 1/4 - 1/2 (0.460 mi.) L47 148 Reg Id: 083601396T LARKEA 7986 NNE 1/4 - 1/2 (0.465 mi.) 154 Reg Id: 083603243T **Direction / Distance Lower Elevation Address** Map ID Page TEXACO SERVICE STATI 8689 SIERRA AVE S 1/4 - 1/2 (0.435 mi.) 43 137 Reg Id: 083602531T

San Bern. Co. Permit: San Bernardino County Fire Department Hazardous Materials Division.

A review of the San Bern. Co. Permit list, as provided by EDR, and dated 05/12/2022 has revealed that there are 13 San Bern. Co. Permit sites within approximately 0.25 miles of the target property.

Equal/Higher Elevation	Address	Direction / Distance	Map ID	Page
FONTANA POLICE STATI Facility Status: ACTIVE Facility Status: INACTIVE Facility Id: FA0002025	17005 UPLAND AVE	NE 0 - 1/8 (0.043 mi.)	В3	11
SIERRA ONE HOUR CLEA Facility Status: INACTIVE Facility Id: FA0006179	8260 SIERRA AVE	NW 1/8 - 1/4 (0.138 mi.)	D11	40
STATER BROS. MARKETS Facility Status: ACTIVE Facility Id: FA0011478	8228 N SIERRA AVE	NW 1/8 - 1/4 (0.180 mi.)	E14	58
C&K COMPLETE AUTO RE Facility Status: INACTIVE Facility Id: FA0010917 Facility Id: FA0009461	8181 SIERRA AVE STE	NNW 1/8 - 1/4 (0.218 mi.)	H27	89
ELITE BMW & BENZ MD' Facility Status: ACTIVE Facility Id: FA0018821	8181 SIERRA AVE UNIT	NNW 1/8 - 1/4 (0.218 mi.)	H29	93
BAJA SUR AUTOS Facility Status: INACTIVE Facility Id: FA0010783	8181 SIERRA AVE STE	NNW 1/8 - 1/4 (0.218 mi.)	H30	94
EXPRESS AUTO REPAIR Facility Status: INACTIVE Facility Id: FA0010416	8185 SIERRA AVE	NNW 1/8 - 1/4 (0.220 mi.)	H34	101
SPEEDWAY MUFFLER Facility Status: INACTIVE Facility Id: FA0006337	8171 SIERRA AVE	NNW 1/8 - 1/4 (0.237 mi.)	Н39	109
Lower Elevation	Address	Direction / Distance	Map ID	Page
CENTER STAGE THEATRE Facility Status: INACTIVE Facility Id: FA0012486	8463 SIERRA AVE	SSW 1/8 - 1/4 (0.188 mi.)	16	66
FONTANA UNIFIED SCH	8426 MANGO AVE	SE 1/8 - 1/4 (0.189 mi.)	F20	72

Facility Status: ACTIVE Facility Id: FA0003273				
FONTANA JUNIOR HIGH Facility Status: INACTIVE Facility Id: FA0005977	8425 MANGO AVE	SE 1/8 - 1/4 (0.193 mi.)	F21	76
FIRE STATION #71 Facility Status: ACTIVE Facility Id: FA0002272	16980 ARROW BLVD	S 1/8 - 1/4 (0.194 mi.)	G25	82
MILLER COMMUNITY CEN Facility Status: ACTIVE Facility Id: FA0002032	17004 ARROW	S 1/8 - 1/4 (0.205 mi.)	26	87

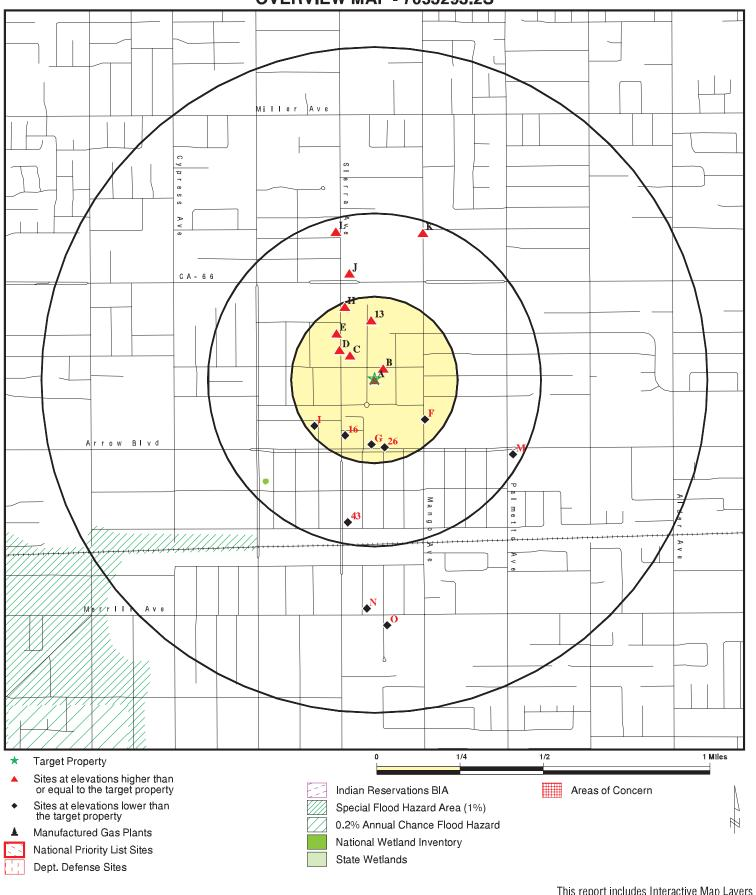
Due to poor or inadequate address information, the following sites were not mapped. Count: 2 records.

Site Name Database(s)

SIERRA LAKE CLEANERS SCE - FLANCO ----

DRYCLEANERS ENVIROSTOR, VCP

# **OVERVIEW MAP - 7053293.2S**

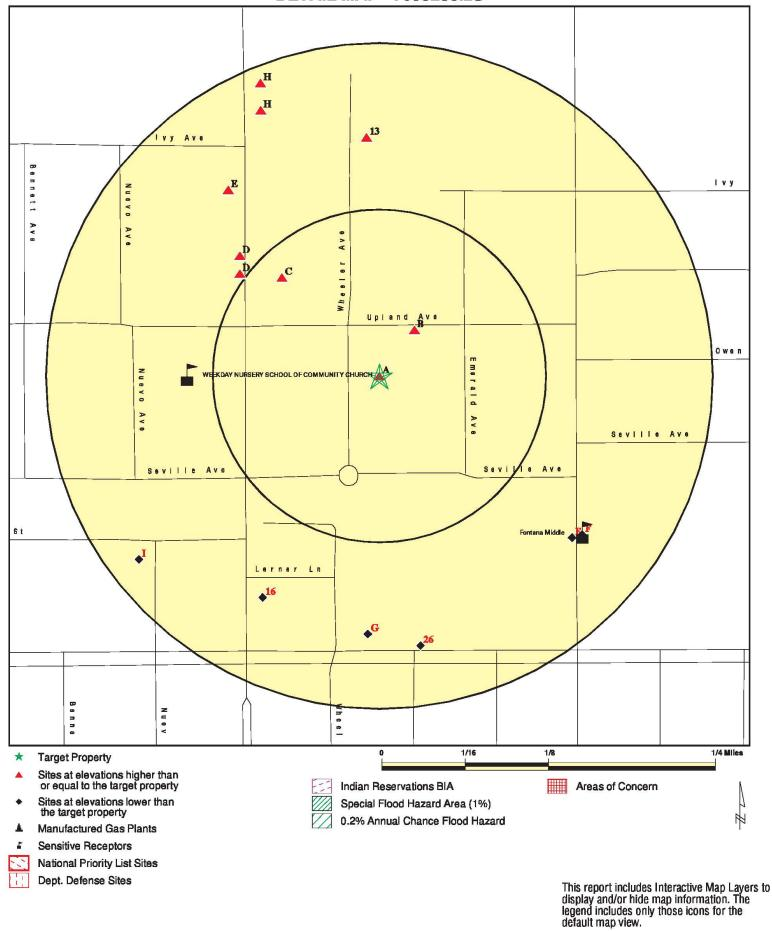


This report includes Interactive Map Layers to display and/or hide map information. The legend includes only those icons for the default map view.

SITE NAME: 17001 Upland Ave ADDRESS: 17001 Upland Ave Fontana CA 92335 LAT/LONG: 34.102359 / 117.434004 CLIENT: Ninyo & Moore CONTACT: Aileen Chea INQUIRY#: 7053293.2s

DATE: July 14, 2022 2:32 pm

# **DETAIL MAP - 7053293.2S**



SITE NAME: 17001 Upland Ave
ADDRESS: 17001 Upland Ave
Fontana CA 92335
LAT/LONG: 34.102359 / 117.434004

CLIENT: Ninyo & Moore
CONTACT: Aileen Chea
INQUIRY #: 7053293.2s
DATE: July 14, 2022 2:33 pm

Database	Search Distance (Miles)	Target Property	< 1/8	1/8 - 1/4	1/4 - 1/2	1/2 - 1	> 1	Total Plotted
STANDARD ENVIRONMENT	TAL RECORDS							
Lists of Federal NPL (Su	perfund) sites	s						
NPL Proposed NPL NPL LIENS	1.000 1.000 1.000		0 0 0	0 0 0	0 0 0	0 0 0	NR NR NR	0 0 0
Lists of Federal Delisted	I NPL sites							
Delisted NPL	1.000		0	0	0	0	NR	0
Lists of Federal sites su CERCLA removals and (		rs						
FEDERAL FACILITY SEMS	0.500 0.500		0 0	0 0	0 0	NR NR	NR NR	0 0
Lists of Federal CERCLA	A sites with N	FRAP						
SEMS-ARCHIVE	0.500		0	0	0	NR	NR	0
Lists of Federal RCRA fa undergoing Corrective A								
CORRACTS	1.000		0	0	0	0	NR	0
Lists of Federal RCRA T	SD facilities							
RCRA-TSDF	0.500		0	0	0	NR	NR	0
Lists of Federal RCRA g	enerators							
RCRA-LQG RCRA-SQG RCRA-VSQG	0.250 0.250 0.250		0 0 0	1 2 0	NR NR NR	NR NR NR	NR NR NR	1 2 0
Federal institutional con engineering controls reg								
LUCIS US ENG CONTROLS US INST CONTROLS	0.500 0.500 0.500		0 0 0	0 0 0	0 0 0	NR NR NR	NR NR NR	0 0 0
Federal ERNS list								
ERNS	TP		NR	NR	NR	NR	NR	0
Lists of state- and tribal (Superfund) equivalent s								
RESPONSE	1.000		0	0	0	0	NR	0
Lists of state- and tribal hazardous waste facilitie								
ENVIROSTOR	1.000		0	0	0	4	NR	4
Lists of state and tribal l and solid waste disposa								
SWF/LF	0.500		0	0	0	NR	NR	0

Database	Search Distance (Miles)	Target Property	< 1/8	1/8 - 1/4	1/4 - 1/2	1/2 - 1	> 1	Total Plotted
Lists of state and tribal l	eaking storag	ge tanks						
LUST INDIAN LUST CPS-SLIC	0.500 0.500 0.500		0 0 0	2 0 0	10 0 0	NR NR NR	NR NR NR	12 0 0
Lists of state and tribal I	registered sto	rage tanks						
FEMA UST UST AST INDIAN UST	0.250 0.250 0.250 0.250		0 2 0 0	0 0 1 0	NR NR NR NR	NR NR NR NR	NR NR NR NR	0 2 1 0
Lists of state and tribal	_	anup sites						
INDIAN VCP VCP	0.500 0.500		0 0	0 0	0 0	NR NR	NR NR	0 0
Lists of state and tribal l	brownfield sit	es						
BROWNFIELDS	0.500		0	0	0	NR	NR	0
ADDITIONAL ENVIRONMEN	ITAL RECORD	<u>s</u>						
Local Brownfield lists								
US BROWNFIELDS	0.500		0	0	0	NR	NR	0
Local Lists of Landfill / S Waste Disposal Sites	Solid							
WMUDS/SWAT SWRCY HAULERS INDIAN ODI DEBRIS REGION 9 ODI IHS OPEN DUMPS	0.500 0.500 TP 0.500 0.500 0.500 0.500		0 0 NR 0 0 0	0 0 NR 0 0 0	0 0 NR 0 0 0	NR NR NR NR NR NR	NR NR NR NR NR NR	0 0 0 0 0 0
Local Lists of Hazardous Contaminated Sites	s waste /							
US HIST CDL HIST Cal-Sites SCH CDL CERS HAZ WASTE Toxic Pits US CDL AQUEOUS FOAM PFAS	TP 1.000 0.250 TP 0.250 1.000 TP TP 0.500		NR 0 0 NR 1 0 NR NR	NR 0 0 NR 1 0 NR NR	NR 0 NR NR NR 0 NR NR	NR 0 NR NR NR 0 NR NR	NR NR NR NR NR NR NR	0 0 0 0 2 0 0 0
Local Lists of Registered	_	iks						
SWEEPS UST HIST UST CA FID UST	0.250 0.250 0.250		0 0 0	1 3 1	NR NR NR	NR NR NR	NR NR NR	1 3 1

Database	Search Distance (Miles)	Target Property	< 1/8	1/8 - 1/4	1/4 - 1/2	1/2 - 1	> 1	Total Plotted
CERS TANKS	0.250		1	1	NR	NR	NR	2
Local Land Records								
LIENS LIENS 2 DEED	TP TP 0.500		NR NR 0	NR NR 0	NR NR 0	NR NR NR	NR NR NR	0 0 0
Records of Emergency F	Release Repo	rts						
HMIRS CHMIRS LDS MCS SPILLS 90	TP TP TP TP TP		NR NR NR NR NR	NR NR NR NR NR	NR NR NR NR NR	NR NR NR NR NR	NR NR NR NR NR	0 0 0 0
Other Ascertainable Rec	ords							
RCRA NonGen / NLR FUDS DOD SCRD DRYCLEANERS US FIN ASSUR EPA WATCH LIST 2020 COR ACTION TSCA TRIS SSTS ROD RMP RAATS PRP PADS ICIS FTTS MLTS COAL ASH DOE COAL ASH DOE COAL ASH EPA PCB TRANSFORMER RADINFO HIST FTTS DOT OPS CONSENT INDIAN RESERV	0.250 1.000 1.000 0.500 TP TP 0.250 TP TP TP 1.000 TP		3 0 0 0 RR 0 RR NR 0 RR NR	10 0 0 0 0 0 0 0 0 0 0 0 0 0 0 0 0 0 0	NO	NR 2 0 RR R RR R RR O RR RR RR RR RR RR RR RR	NR	13 2 0 0 0 0 0 0 0 0 0 0 0 0 0 0 0 0 0 0
FUSRAP UMTRA LEAD SMELTERS US AIRS US MINES ABANDONED MINES FINDS DOCKET HWC UXO ECHO	1.000 0.500 TP TP 0.250 0.250 TP TP 1.000		0 0 NR NR 0 0 NR NR NR	0 0 NR NR 0 0 NR NR NR	0 0 NR NR NR NR NR NR	0 NR NR NR NR NR NR NR	NR NR NR NR NR NR NR NR	0 0 0 0 0 0 0

Database	Search Distance (Miles)	Target Property	< 1/8	1/8 - 1/4	1/4 - 1/2	1/2 - 1	> 1	Total Plotted
FUELS PROGRAM CA BOND EXP. PLAN Cortese CUPA Listings DRYCLEANERS EMI ENF Financial Assurance HAZNET ICE HIST CORTESE HWP HWT MINES MWMP NPDES San Bern. Co. Permit PEST LIC PROC Notify 65 UIC UIC GEO WASTEWATER PITS WDS WIP MILITARY PRIV SITES PROJECT WDR CIWQS CERS NON-CASE INFO OTHER OIL GAS PROD WATER PONDS SAMPLING POINT WELL STIM PROJ HWTS MINES MRDS	0.250 1.000 0.500 0.250 0.250 TP TP TP TP TP 0.500 1.000 0.250 0.250 TP 0.500 1.000 TP 0.500 1.000 TP TP 0.500 TP	1	0 0 0 0 0 RR R R R 0 0 0 0 0 R 1 R 0 0 R R 0 R 0	0 0 1 0 2 R R R R R 0 0 0 0 0 R 1 R 0 R 0 R 0 R 0	NO 6 RR R R R R 4 0 R R R R R R O 0 R R 0 R R R R R R R R	$N \circ R R R R R R R R \circ R R R R R R R R R $	NN	0 0 7 0 2 0 0 0 1 0 0 0 0 0 0 0 0 0 0 0 0 0 0
EDR HIGH RISK HISTORICA	L RECORDS							
EDR Exclusive Records								
EDR MGP EDR Hist Auto EDR Hist Cleaner	1.000 0.125 0.125		0 0 0	0 NR NR	0 NR NR	0 NR NR	NR NR NR	0 0 0
EDR RECOVERED GOVERN	MENT ARCHIV	<u>ES</u>						
Exclusive Recovered Go			ND	ND	ND	ND	ND	0
RGA LF	TP		NR	NR	NR	NR	NR	0

Database	Search Distance (Miles)	Target Property	< 1/8	1/8 - 1/4	1/4 - 1/2	1/2 - 1	> 1	Total Plotted
RGA LUST	TP		NR	NR	NR	NR	NR	0
- Totals		3	8	38	20	6	0	75

### NOTES:

TP = Target Property

NR = Not Requested at this Search Distance

Sites may be listed in more than one database

Map ID MAP FINDINGS

Direction Distance

Elevation Site Database(s) EPA ID Number

A1 CITY OF FONTANA FACILITIES PUBLIC SRVSY HAZNET S112903271
Target 17001 UPLAND HWTS N/A

Property FONTANA, CA 92335

Site 1 of 2 in cluster A

Actual: HAZNET: 1296 ft. Name:

Name: CITY OF FONTANA FACILITIES PUBLIC SRVSY

Address: 17001 UPLAND Address 2: Not reported

City, State, Zip: FONTANA, CA 923350000

Contact: SHAWN BURGO
Telephone: 9093506740
Mailing Name: Not reported

Mailing Address: 16489 ORANGE WAY

Year: 1999

 Gepaid:
 CAC002201369

 TSD EPA ID:
 CAD009007626

CA Waste Code: 151 - Asbestos containing waste Disposal Method: D80 - Disposal, Land Fill

Tons: 0.8428

Additional Info:

Year: 1999

Gen EPA ID: CAC002201369

Shipment Date: 19990811

Creation Date: 10/12/1999 0:00:00

Receipt Date: 19990825 Manifest ID: 99283675 Trans EPA ID: CAR000053173 Trans Name: Not reported CAR000049064 Trans 2 EPA ID: Trans 2 Name: Not reported TSDF EPA ID: CAD009007626 Not reported Trans Name: CAD009007626 TSDF Alt EPA ID: TSDF Alt Name: Not reported

Waste Code Description: 151 - Asbestos-containing waste

RCRA Code: Not reported

Meth Code: D80 - Disposal, Land Fill

Quantity Tons:0.8428Waste Quantity:1Quantity Unit:Y

Additional Code 1:

Additional Code 2:

Additional Code 3:

Additional Code 4:

Additional Code 4:

Additional Code 5:

Not reported

Not reported

Not reported

HWTS:

Name: CITY OF FONTANA FACILITIES PUBLIC SRVSY

Address: 17001 UPLAND
Address 2: Not reported

 City, State, Zip:
 FONTANA, CA 92335

 EPA ID:
 CAC002201369

**EDR ID Number** 

Direction Distance

**EDR ID Number** Elevation Site Database(s) **EPA ID Number** 

### CITY OF FONTANA FACILITIES PUBLIC SRVSY (Continued)

S112903271

S121629595

N/A

CIWQS

Inactive Date: 10/25/2000 08/09/1999 Create Date: Not reported Last Act Date: Mailing Name: Not reported

16489 ORANGE WAY Mailing Address:

Mailing Address 2: Not reported

Mailing City, State, Zip: FONTANA, CA 923350000 Owner Name: CITY OF FONTANA Owner Address: 16489 ORANGE WAY

Owner Address 2: Not reported

Owner City, State, Zip: FONTANA, CA 923350000

Contact Name: **SHAWN BURGO** 16489 ORANGE WAY Contact Address:

Contact Address 2: Not reported

City, State, Zip: FONTANA, CA 923350000

Facility Status: Inactive Facility Type: **TEMPORARY** Category: STATE Latitude: 34.102935 Longitude: -117.433746

**A2 CIVIC CAMPUS PARKING** 

**17001 UPLAND Target Property** FONTANA, CA 92336

Site 2 of 2 in cluster A

CIWQS: Actual:

1296 ft.

CIVIC CAMPUS PARKING Name: Address: 17001 UPLAND City,State,Zip: FONTANA, CA 92336 Agency: City of Fontana

Agency Address: 8353 Sierra, Fotnana, CA 92336

Place/Project Type: Facility Not reported SIC/NAICS: Region: Program: MNSTW1 Terminated Regulatory Measure Status:

Regulatory Measure Type: Region 8 MS4 CIPs Order Number: R8-2010-0036 WDID: Not reported NPDES Number: CAS618036 Not reported Adoption Date: Effective Date: 02/01/2011 04/04/2012 Termination Date: Expiration/Review Date: Not reported Design Flow: Not reported Major/Minor: Not reported Complexity: Not reported TTWQ: Not reported

Enforcement Actions within 5 years: Violations within 5 years: 0

34.10217 Latitude: Longitude: -117.43397

Direction Distance

Distance Elevation Site EDR ID Number

EDR ID Number

EPA ID Number

B3 FONTANA POLICE STATION HQ CERS HAZ WASTE U003785139

NE 17005 UPLAND AVE CERS TANKS N/A

< 1/8 FONTANA, CA 92335 EMI

0.043 mi.
229 ft. Site 1 of 4 in cluster B San Bern. Co. Permit
CERS

Relative: CERS HAZ WASTE:

Higher Name: FONTANA POLICE STATION HQ

 Actual:
 Address:
 17005 UPLAND AVE

 1299 ft.
 City,State,Zip:
 FONTANA, CA 92335

 Site ID:
 30832

 CERS ID:
 10037344

CERS Description: Hazardous Waste Generator

**CERS TANKS:** 

Name: FONTANA POLICE STATION HQ

Address: 17005 UPLAND AVE City,State,Zip: FONTANA, CA 92335

Site ID: 30832 CERS ID: 10037344

CERS Description: Underground Storage Tank

EMI:

Name: FONTANA CITY, POLICE DEPT

Address: 17005 UPLAND AVE City, State, Zip: FONTANA, CA 92335

 Year:
 1990

 County Code:
 36

 Air Basin:
 SC

 Facility ID:
 57268

 Air District Name:
 SC

 SIC Code:
 9221

Air District Name: SOUTH COAST AQMD

Community Health Air Pollution Info System: Not reported Consolidated Emission Reporting Rule: Not reported

Total Organic Hydrocarbon Gases Tons/Yr: 1
Reactive Organic Gases Tons/Yr: 1
Carbon Monoxide Emissions Tons/Yr: 0
NOX - Oxides of Nitrogen Tons/Yr: 0
SOX - Oxides of Sulphur Tons/Yr: 0
Particulate Matter Tons/Yr: 0
Part. Matter 10 Micrometers and Smllr Tons/Yr:0

San Bern. Co. Permit:

Name: FONTANA POLICE STATION HQ

Address: 17005 UPLAND AVE
City,State,Zip: FONTANA, CA 92335
Region: SAN BERNARDINO

Facility ID: FA0002025 Owner: CITY OF FONTANA

Permit Number: PT0004350

Permit Category: HAZMAT HANDLER, UST ONLY - PER YEAR

Facility Status: ACTIVE Expiration Date: 10/31/2022

Name: FONTANA POLICE STATION HQ

Address: 17005 UPLAND AVE City,State,Zip: FONTANA, CA 92335

Direction Distance

Elevation Site Database(s) EPA ID Number

# FONTANA POLICE STATION HQ (Continued)

U003785139

**EDR ID Number** 

Region: SAN BERNARDINO Facility ID: FA0002025

Owner: CITY OF FONTANA
Permit Number: PT0029446

Permit Category: WASTE INCIDENTAL UST OPERATION ONLY -PER YEAR

Facility Status: ACTIVE Expiration Date: 10/31/2022

Name: FONTANA POLICE STATION HQ

Address: 17005 UPLAND AVE
City,State,Zip: FONTANA, CA 92335
Region: SAN BERNARDINO

Facility ID: FA0002025

Owner: CITY OF FONTANA

Permit Number: PT0010912

Permit Category: REGULAR UST ANNUAL INSPECTION (PER TANK)

Facility Status: ACTIVE Expiration Date: 10/31/2022

Name: FONTANA POLICE STATION HQ

Address: 17005 UPLAND AVE
City,State,Zip: FONTANA, CA 92335
Region: SAN BERNARDINO
Facility ID: FA0002025
Owner: CITY OF FONTANA
Permit Number: PT0024852
Permit Category: EPCRA FACILITY
Facility Status: INACTIVE
Expiration Date: 10/31/2013

Name: FONTANA POLICE STATION HQ

Address: 17005 UPLAND AVE
City,State,Zip: FONTANA, CA 92335
Region: SAN BERNARDINO

Facility ID: FA0002025

Owner: CITY OF FONTANA

Permit Number: PT0010913

Permit Category: REGULAR UST ANNUAL INSPECTION (PER TANK)

Facility Status: INACTIVE Expiration Date: 10/31/2012

CERS:

Name: FONTANA POLICE STATION HQ

Address: 17005 UPLAND AVE City,State,Zip: FONTANA, CA 92335

 Site ID:
 30832

 CERS ID:
 10037344

CERS Description: Chemical Storage Facilities

Violations:

Site ID: 30832

Site Name: FONTANA POLICE STATION HQ

Violation Date: 11-20-2017

Citation: HSC 6.7 Multiple - California Health and Safety Code, Chapter 6.7,

Section(s) Multiple

Violation Description: UST Program -General - Must include violation description, proper

statute and regulation citation in the "comment" section.

Direction Distance

Elevation Site Database(s) EPA ID Number

# FONTANA POLICE STATION HQ (Continued)

U003785139

**EDR ID Number** 

Violation Notes: Returned to compliance on 02/27/2018. Failure to have a written

monitoring program with monitoring procedures and response plan (CHSC 25286(a)) OBSERVATION: SUBMITTED MONITORING SITE PLAN WAS NOT ACCURATE, COMPLETE, OR CURRENT. INCLUDE THE FOLLOWING: 1) GENERAL PIPING LAYOUT. 2) EXTERNAL ANNUNCIATOR AND ITS LOCATION. 3) LINE LEAK DETECTORS AND ITS CORRESPONDING TANKS. 4) SENSORS MONITORING UNDER DISPENSER CONTAINMENT (UDC) COMPLIANCE REQUIREMENT: RESUBMIT UPDATED

MONITORING SITE PLAN IN CERS.

Violation Division: San Bernardino County Fire Department

Violation Program: UST Violation Source: CERS,

Site ID: 30832

Site Name: FONTANA POLICE STATION HQ

Violation Date: 10-23-2013

Citation: HSC 6.7 25299 - California Health and Safety Code, Chapter 6.7,

Section(s) 25299

Violation Description: Failure to comply with one or more of the operating permit conditions.

Violation Notes: Returned to compliance on 11/07/2013. THERE WAS APPARENTLY A COLD

START ON THE VEEDER ROOT MONITOR BETWEEN 10/30/12 AND TODAY. A COLD START PERMIT WAS NOT ACQUIRED. PLEASE ACQUIRE A COLD START PERMIT AND

SUBMIT PLANS WITHIN 7 DAYS.

Violation Division: San Bernardino County Fire Department

Violation Program: UST Violation Source: CERS,

Site ID: 30832

Site Name: FONTANA POLICE STATION HQ

Violation Date: 10-27-2015

Citation: HSC 6.75 25299.30-25299.34 - California Health and Safety Code,

Chapter 6.75, Section(s) 25299.30-25299.34

Violation Description: Failure to submit and maintain complete and current Certification of

Financial Responsibility or other mechanism of financial assurance.

Violation Notes: Returned to compliance on 11/09/2015. THE CFO LETTER SUBMITTED ON LINE

IN CERS DATED DECEMBER 17, 2013 IS NO LONGER CURRENT AND NEEDS TO BE UPDATED. THE CFO LETTER, IF USED AS THE MECHANISM TO DEMONSTRATE FINANCIAL RESPONSIBILITY FOR UST SYSTEM MUST BE REVIEWED AND UPDATED ANNUALLY BY THE CFO. UPDATE AND SUBMIT CFO LETTER ON LINE IN CERS

WITHIN 30 DAYS.

Violation Division: San Bernardino County Fire Department

Violation Program: UST Violation Source: CERS,

Site ID: 30832

Site Name: FONTANA POLICE STATION HQ

Violation Date: 10-27-2014

Citation: 23 CCR 16 2638 - California Code of Regulations, Title 23, Chapter 16,

Section(s) 2638

Violation Description: Failure to test leak detection equipment as required every 12 months

(VPH, sensor, LLD, ATG, etc.) and/or submit monitoring system certification to the CUPA within 30 days of completion of the test

Violation Notes: Returned to compliance on 11/24/2014. PREVIOUS UST ANNUAL MONITORING

SYSTEM CERTIFICATION WAS COMPLETED 10/23/13 AND IS 4 DAYS PAST DUE. UST LINE LEAK DETECTOR CANNOT BE TESTED DUE TO A DAMAGED/LEAKING TESTING APPARATUS. SCHEDULE A WITNESS TEST OF THE LINE LEAK DETECTOR, WHICH WILL COMPLETE THE UST MONITORING SYSTEM CERTIFICATION. WITH THIS

DEPARTMENT WITHIN 30 DAYS.

Map ID MAP FINDINGS
Direction

Distance

Elevation Site Database(s) EPA ID Number

FONTANA POLICE STATION HQ (Continued)

U003785139

**EDR ID Number** 

Violation Division: San Bernardino County Fire Department

Violation Program: UST Violation Source: UST CERS,

Site ID: 30832

Site Name: FONTANA POLICE STATION HQ

Violation Date: 10-17-2019

Citation: HSC 6.75 25299.30-25299.34 - California Health and Safety Code,

Chapter 6.75, Section(s) 25299.30-25299.34

Violation Description: Failure to submit and maintain complete and current Certification of

Financial Responsibility or other mechanism of financial assurance. Returned to compliance on 03/16/2020. Chief Financial Officer letter

Violation Notes: Returned to compliance on 03/16/2020. Chief Financial Officer letter dated 10/04/2018, as part of the financial responsibility for UST

system, is no longer current and is required to be updated.

Immediately update mechanism of financial responsibility online in

CERS and submit documentation of compliance to this department within 30 days or by 11/17/2019.

Violation Division: San Bernardino County Fire Department

Violation Program: UST Violation Source: CERS,

Site ID: 30832

Site Name: FONTANA POLICE STATION HQ

Violation Date: 10-23-2013

Citation: HSC 6.7 25286(a) - California Health and Safety Code, Chapter 6.7,

Section(s) 25286(a)

Violation Description: Failure to prepare, maintain, and submit accurate CUPA UST Operating

Permit Application for Facility information and/or Tank information.

Violation Notes: Returned to compliance on 12/11/2013. THE OPERATING PERMIT APPLICATION

SUBMITTED AND ON SITE IS ON THE OUTDATED FORMS. PLEASE SUBMIT THIS

DOCUMENT TO CERS ON THE UPDATED FORMS BY 12/31/13.

Violation Division: San Bernardino County Fire Department

Violation Program: UST Violation Source: CERS,

Site ID: 30832

Site Name: FONTANA POLICE STATION HQ

Violation Date: 10-17-2019

Citation: 23 CCR 16 2716(e) - California Code of Regulations, Title 23, Chapter

16, Section(s) 2716(e)

Violation Description: For designated operator (DO) monthly inspections conducted before

October 1, 2018, failure to comply with one or more of the following requirements: Be performed by an ICC certified DO. Inspect monthly alarm history report, check that alarms are documented and responded to appropriately, and attach a copy. Inspect for the presence of

liquid/debris in spill containers. Inspect for the presence of

liquid/debris in under dispenser containment (UDC) and ensure that the monitoring equipment is positioned correctly. Inspect for liquid or debris in containment sumps where an alarm occurred with no service visit. Check that all testing and maintenance has been completed and documented. Verify that all facility employees have been trained in accordance with 23 CCR 2715(c). For designated operator (DO) 30 day inspections conducted on and after October 1, 2018, failure to conduct the designated UST operator visual inspection at least once every 30

days.

Violation Notes: Returned to compliance on 03/16/2020. UST designated operator (D.O)

monthly reports are not completed using the current approved monthly

Map ID MAP FINDINGS Direction

Distance

Elevation **EPA ID Number** Site Database(s)

# **FONTANA POLICE STATION HQ (Continued)**

Violation Division:

U003785139

**EDR ID Number** 

report forms. Discontinue using outdated monthly inspection forms and only use approved forms. Submit proof of compliance to this department

within 30 days of issuance of this report. San Bernardino County Fire Department

Violation Program: UST Violation Source: CERS.

Site ID: 30832

FONTANA POLICE STATION HQ Site Name:

Violation Date: 10-17-2019

23 CCR 16 2712(b)(1)(G) - California Code of Regulations, Title 23, Citation:

Chapter 16, Section(s) 2712(b)(1)(G)

Violation Description: Failure to comply with one or more of the following overfill

> prevention equipment requirements: Alert the transfer operator when the tank is 90 percent full by restricting the flow into the tank or triggering an audible and visual alarm; or Restrict delivery of flow to the tank at least 30 minutes before the tank overfills, provided the restriction occurs when the tank is filled to no more than 95 percent of capacity; and activate an audible alarm at least five minutes before the tank overfills; or Provide positive shut-off of flow to the tank when the tank is filled to no more than 95 percent of capacity; or Provide positive shut-off of flow to the tank so that none of the fittings located on the top of the tank are exposed to product due to overfilling. Install/retrofit overfill prevention equipment that does not use flow restrictors on vent piping to meet overfill prevention equipment requirements when the overfill prevention equipment is installed, repaired, or replaced on and after October 1, 2018. For USTs installed before October 1, 2018, perform an inspection by October 13, 2018 and every 36 months thereafter. For USTs installed on and after October 1, 2018, perform an inspection at installation and every 36 months thereafter. Inspected within 30 days after a repair to the overfill prevention equipment. Inspected using an applicable manufacturer guidelines, industry codes, engineering standards, or a method approved by a professional engineer. Inspected by a certified UST service technician. Maintain records of overfill

prevention equipment inspection for 36 months.

Returned to compliance on 03/02/2020. Fill tube shut-off valve failed Violation Notes:

due to flapper is set at above 95%. Submit plans to replace fill tube

shut-off valve within 30 days of today's date.

Violation Division: San Bernardino County Fire Department Violation Program: UST

Violation Source: CERS.

Site ID: 30832

FONTANA POLICE STATION HQ Site Name:

Violation Date: 10-23-2013

Citation: HSC 6.7 25292.1(a) - California Health and Safety Code, Chapter 6.7,

Section(s) 25292.1(a)

Violation Description: Failure to operate the UST system to prevent spills and/or overfills.

Violation Notes: Returned to compliance on 11/07/2013. THERE WAS APPARENTLY A COLD

START ON THE VEEDER ROOT MONITOR BETWEEN 10/30/12 AND TODAY. A COLD START PERMIT WAS NOT ACQUIRED. PLEASE ACQUIRE A COLD START PERMIT AND

SUBMIT PLANS WITHIN 7 DAYS.

Violation Division: San Bernardino County Fire Department

Violation Program: UST CERS. Violation Source:

Direction Distance

Elevation Site Database(s) EPA ID Number

# FONTANA POLICE STATION HQ (Continued)

U003785139

**EDR ID Number** 

Site ID: 30832

Site Name: FONTANA POLICE STATION HQ

Violation Date: 10-23-2013

Citation: HSC 6.7 29291(b) - California Health and Safety Code, Chapter 6.7,

Section(s) 29291(b)

Violation Description: Failure of the UST system to be designed and constructed with a

monitoring system capable of detecting the entry of the hazardous substance stored in the primary containment into the secondary

containment.

Violation Notes: Returned to compliance on 11/07/2013. THERE WAS APPARENTLY A COLD

START ON THE VEEDER ROOT MONITOR BETWEEN 10/30/12 AND TODAY. A COLD START PERMIT WAS NOT ACQUIRED. PLEASE ACQUIRE A COLD START PERMIT AND

SUBMIT PLANS WITHIN 7 DAYS.

Violation Division: San Bernardino County Fire Department

Violation Program: UST Violation Source: CERS,

Site ID: 30832

Site Name: FONTANA POLICE STATION HQ

Violation Date: 11-20-2017

Citation: HSC 6.7 25284, 25286 - California Health and Safety Code, Chapter 6.7,

Section(s) 25284, 25286

Violation Description: Failure to submit a complete and accurate application for a permit to

operate a UST, or for renewal of the permit.

Violation Notes: Returned to compliance on 03/12/2018. OBSERVATION: SUBMITTED

UNDERGROUND STORAGE TANK (UST) INFORMATION IN CERS WAS NOT ACCURATE, COMPLETE, OR CURRENT. CORRECT THE FOLLOWING: 1) SUBMITTED CERTIFICATE OF FINANCIAL RESPONSIBILITY WAS NOT CURRENT. 2) SUBMITTED MONITORING SITE PLAN WAS NOT ACCURATE, COMPLETE, OR CURRENT. 3) UPDATE TANK INSTALLED DATES TO 3/11/2017. COMPLIANCE REQUIREMENT: RESUBMIT UPDATED

UST INFORMATION IN CERS.

Violation Division: San Bernardino County Fire Department

Violation Program: UST Violation Source: CERS,

Site ID: 30832

Site Name: FONTANA POLICE STATION HQ

Violation Date: 10-29-2018

Citation: HSC 6.7 25284.2 - California Health and Safety Code, Chapter 6.7,

Section(s) 25284.2

Violation Description: "Failure to meet one or more of the following requirements: Install or

maintain a liquid-tight spill container. Have a minimum capacity of five gallons. Have a functional drain valve or other method for the removal of liquid from the spill container. Be resistant to galvanic corrosion. Perform a tightness test at installation, every 12 months thereafter, or within 30 days after a repair to the spill container. Tested using applicable manufacturer guidelines, industry codes, engineering standards, or a method approved by a professional engineer. Tested by a certified UST service technician. Maintain

records of spill containment testing for 36 months. '

Violation Notes: Returned to compliance on 10/29/2018. OBSERVATION: Spill bucket did

not pass the 1 hour hydrostatic test. CORRECTIVE ACTION: Technician replaced the fuel cap and re-tested the spill bucket hydrostatically

for 1 hour - passed.

Violation Division: San Bernardino County Fire Department

Violation Program: UST Violation Source: CERS,

Direction Distance

Elevation Site Database(s) EPA ID Number

# FONTANA POLICE STATION HQ (Continued)

U003785139

**EDR ID Number** 

Site ID: 30832

Site Name: FONTANA POLICE STATION HQ

Violation Date: 11-20-2017

Citation: HSC 6.75 25299.30-25299.34 - California Health and Safety Code,

Chapter 6.75, Section(s) 25299.30-25299.34

Violation Description: Failure to submit and maintain complete and current Certification of

Financial Responsibility or other mechanism of financial assurance.

Violation Notes: Returned to compliance on 02/27/2018. OBSERVATION: SUBMITTED

CERTIFICATE OF FINANCIAL RESPONSIBILITY WAS NOT CURRENT. COMPLIANCE REQUIREMENT: RESUBMIT UPDATED FINANCIAL RESPONSIBILITY IN CERS.

Violation Division: San Bernardino County Fire Department

Violation Program: UST Violation Source: CERS,

Site ID: 30832

Site Name: FONTANA POLICE STATION HQ

Violation Date: 10-29-2018

Citation: HSC 6.7 25284, 25286 - California Health and Safety Code, Chapter 6.7,

Section(s) 25284, 25286

Violation Description: Failure to submit a complete and accurate application for a permit to

operate a UST, or for renewal of the permit.

Violation Notes: Returned to compliance on 03/16/2020. OBSERVATION: After review of

CERS, in the UST Tank Information section under Corrosion Protection, say yes under Isolation. CORRECTIVE ACTION: Under the UST Tank Information section in CERS, under Corrosion Protection, say "yes"

under Isolation.

Violation Division: San Bernardino County Fire Department

Violation Program: UST Violation Source: CERS,

Site ID: 30832

Site Name: FONTANA POLICE STATION HQ

Violation Date: 10-17-2019

Citation: HSC 6.95 25508(a)(1) - California Health and Safety Code, Chapter

6.95, Section(s) 25508(a)(1)

Violation Description: Failure to complete and electronically submit the Business Activities

Page and/or Business Owner Operator Identification Page.

Violation Notes: Returned to compliance on 03/16/2020. Business Activities submittal is

deficient, at a minimum "Does your facility generate Hazardous Waste?" section must be checked "yes". Correct deficiency and submit online in

CERS.

Violation Division: San Bernardino County Fire Department

Violation Program: HMRRP Violation Source: CERS,

Site ID: 30832

Site Name: FONTANA POLICE STATION HQ

Violation Date: 10-17-2019

Citation: 23 CCR 16 2711(a)(8) - California Code of Regulations, Title 23,

Chapter 16, Section(s) 2711(a)(8)

Violation Description: Failure to submit or maintain a current facility plot plan.

Violation Notes: Returned to compliance on 03/16/2020. UST monitoring site plan is

missing site map. Submit site map online in CERS.

Violation Division: San Bernardino County Fire Department

Violation Program: UST
Violation Source: CERS.

Direction Distance

Elevation Site Database(s) EPA ID Number

# FONTANA POLICE STATION HQ (Continued)

U003785139

**EDR ID Number** 

Evaluation:

Eval General Type: Compliance Evaluation Inspection

Eval Date: 10-06-2020

Violations Found: No

Eval Type: Routine done by local agency

Eval Notes: ANNUAL UST, HW AND HMBEP INSPECTION Eval Division: San Bernardino County Fire Department

Eval Program: HW Eval Source: CERS,

Eval General Type: Compliance Evaluation Inspection

Eval Date: 10-27-2015

Violations Found: No

Eval Type: Routine done by local agency

Eval Notes: HAZARDOUS MATERIALS HANDLER INSPECTION - UST ONLY

Eval Division: San Bernardino County Fire Department

Eval Program: HMRRP Eval Source: CERS,

Eval General Type: Other/Unknown Eval Date: 06-07-2016

Violations Found: No

Eval Type: Other, not routine, done by local agency

Eval Notes: UST SECONDARY CONTAINMENT TEST INSPECTION.

Eval Division: San Bernardino County Fire Department

Eval Program: UST Eval Source: CERS,

Eval General Type: Compliance Evaluation Inspection

Eval Date: 10-06-2020

Violations Found: No

Eval Type: Routine done by local agency

Eval Notes: ANNUAL UST, HW AND HMBEP INSPECTION Eval Division: San Bernardino County Fire Department

Eval Program: UST Eval Source: CERS,

Eval General Type: Compliance Evaluation Inspection

Eval Date: 10-17-2019 Violations Found: Yes

Eval Type: Routine done by local agency

Eval Notes: UST annual inspection with monitoring system certification.

Eval Division: San Bernardino County Fire Department

Eval Program: UST Eval Source: CERS,

Eval General Type: Compliance Evaluation Inspection

Eval Date: 10-25-2016

Violations Found: No

Eval Type: Routine done by local agency

Eval Notes: HAZARDOUS MATERIALS HANDLER INSPECTION - UST ONLY

Eval Division: San Bernardino County Fire Department

Eval Program: HMRRP Eval Source: CERS,

Eval General Type: Compliance Evaluation Inspection

Eval Date: 10-27-2014

Direction Distance

Elevation Site Database(s) EPA ID Number

# FONTANA POLICE STATION HQ (Continued)

U003785139

**EDR ID Number** 

Violations Found: No

Eval Type: Routine done by local agency

Eval Notes: UST ONLY HAZARDOUS MATERIALS INSPECTION

Eval Division: San Bernardino County Fire Department

Eval Program: HMRRP Eval Source: CERS,

Eval General Type: Compliance Evaluation Inspection

Eval Date: 10-27-2015 Violations Found: Yes

Eval Type: Routine done by local agency

Eval Notes: UST ANNUAL INSPECTION WITH MONITORING SYSTEM CERTIFICATION.

Eval Division: San Bernardino County Fire Department

Eval Program: UST Eval Source: CERS,

Eval General Type: Compliance Evaluation Inspection

Eval Date: 10-28-2021

Violations Found: No

Eval Type: Routine done by local agency

Eval Notes: On-site to conduct an Annual Underground Storage Tank (UST)

inspection.

Eval Division: San Bernardino County Fire Department

Eval Program: UST Eval Source: CERS,

Eval General Type: Compliance Evaluation Inspection

Eval Date: 10-29-2018 Violations Found: Yes

Eval Type: Routine done by local agency

Eval Notes: On-site to conduct an Annual Underground Storage Tank (UST) annual

monitoring certification inspection.

Eval Division: San Bernardino County Fire Department

Eval Program: UST Eval Source: CERS,

Eval General Type: Other/Unknown Eval Date: 10-17-2019

Violations Found: No

Eval Type: Other, not routine, done by local agency

Eval Notes: OVERFILL PREVENTION INSPECTION, SEE CO1 FOR INSPECTION INFORMATION AND

NARRATIVE.

Eval Division: San Bernardino County Fire Department

Eval Program: UST Eval Source: CERS,

Eval General Type: Compliance Evaluation Inspection

Eval Date: 10-23-2013

Violations Found: No

Eval Type: Routine done by local agency

Eval Notes: FONTANA POLICE STATION HQ 17005 UPLAND AVE FONTANA

Eval Division: San Bernardino County Fire Department

Eval Program: HMRRP Eval Source: CERS,

Eval General Type: Compliance Evaluation Inspection

Eval Date: 10-27-2014

Direction Distance

Elevation Site Database(s) EPA ID Number

# FONTANA POLICE STATION HQ (Continued)

U003785139

**EDR ID Number** 

Violations Found: Yes

Eval Type: Routine done by local agency

Eval Notes: UST ANNUAL INSPECTION WITH MONITORING SYSTEM CERTIFICATION

Eval Division: San Bernardino County Fire Department

Eval Program: UST Eval Source: CERS,

Eval General Type: Other/Unknown Eval Date: 10-28-2021

Violations Found: No

Eval Type: Other, not routine, done by local agency
Eval Notes: OPE INSPECTION WAS CONDUCTED.
Eval Division: San Bernardino County Fire Department

Eval Program: UST Eval Source: CERS,

Eval General Type: Compliance Evaluation Inspection

Eval Date: 11-24-2014

Violations Found: No

Eval Type: Routine done by local agency Eval Notes: FOLLOW UP INSPECTION

Eval Division: San Bernardino County Fire Department

Eval Program: UST Eval Source: CERS,

Eval General Type: Compliance Evaluation Inspection

Eval Date: 10-06-2020

Violations Found: No

Eval Type: Routine done by local agency

Eval Notes: ANNUAL UST, HW AND HMBEP INSPECTION Eval Division: San Bernardino County Fire Department

Eval Program: HMRRP Eval Source: CERS,

Eval General Type: Compliance Evaluation Inspection

Eval Date: 10-17-2019 Violations Found: Yes

Eval Type: Routine done by local agency
Eval Notes: HazMat handler inspection UST only.
Eval Division: San Bernardino County Fire Department

Eval Program: HMRRP Eval Source: CERS,

Eval General Type: Compliance Evaluation Inspection

Eval Date: 10-23-2013

Violations Found: Yes

Eval Type: Routine done by local agency

Eval Notes: FONTANA POLICE STATION HQ 17005 UPLAND AVE FONTANA

Eval Division: San Bernardino County Fire Department

Eval Program: UST Eval Source: CERS,

Eval General Type: Compliance Evaluation Inspection

Eval Date: 10-25-2016

Violations Found: No

Eval Type: Routine done by local agency

Eval Notes: UST ANNUAL INSPECTION WITH MONITORING SYSTEM CERTIFICATION.

Direction Distance

Elevation Site Database(s) EPA ID Number

# FONTANA POLICE STATION HQ (Continued)

U003785139

**EDR ID Number** 

Eval Division: San Bernardino County Fire Department

Eval Program: UST Eval Source: CERS,

Eval General Type: Compliance Evaluation Inspection

Eval Date: 11-20-2017 Violations Found: Yes

Eval Type: Routine done by local agency

Eval Notes: ANNUAL UST INSPECTION WITH MONITORING CERTIFICATION

Eval Division: San Bernardino County Fire Department

Eval Program: UST Eval Source: CERS,

**Enforcement Action:** 

Site ID: 30832

Site Name: FONTANA POLICE STATION HQ

Site Address: 17005 UPLAND AVE

Site City: FONTANA
Site Zip: 92335
Enf Action Date: 10-23-2013

Enf Action Type: Notice of Violation (Unified Program)

Enf Action Description: Notice of Violation Issued by the Inspector at the Time of Inspection

Enf Action Notes: Not reported

Enf Action Division: San Bernardino County Fire Department

Enf Action Program: UST Enf Action Source: CERS,

Site ID: 30832

Site Name: FONTANA POLICE STATION HQ

Site Address: 17005 UPLAND AVE

 Site City:
 FONTANA

 Site Zip:
 92335

 Enf Action Date:
 10-27-2014

Enf Action Type: Notice of Violation (Unified Program)

Enf Action Description: Notice of Violation Issued by the Inspector at the Time of Inspection

Enf Action Notes: Not reported

Enf Action Division: San Bernardino County Fire Department

Enf Action Program: UST Enf Action Source: CERS,

Site ID: 30832

Site Name: FONTANA POLICE STATION HQ

Site Address: 17005 UPLAND AVE

 Site City:
 FONTANA

 Site Zip:
 92335

 Enf Action Date:
 10-27-2015

Enf Action Type: Notice of Violation (Unified Program)

Enf Action Description: Notice of Violation Issued by the Inspector at the Time of Inspection

Enf Action Notes: Not reported

Enf Action Division: San Bernardino County Fire Department

Enf Action Program: UST Enf Action Source: CERS,

Coordinates:

Site ID: 30832

Facility Name: FONTANA POLICE STATION HQ

Direction Distance Elevation

evation Site Database(s) EPA ID Number

34.102838 -117.432668

# FONTANA POLICE STATION HQ (Continued)

Env Int Type Code:

Ref Point Type Desc:

Program ID:

Latitude:

Longitude:

Coord Name:

HMBP 10037344 Not reported Unknown,

Affiliation:

Affiliation Type Desc: **Document Preparer** Entity Name: SAL ROMERO Entity Title: Not reported Affiliation Address: Not reported Affiliation City: Not reported Affiliation State: Not reported Not reported Affiliation Country: Affiliation Zip: Not reported

Affiliation Phone: ,

Affiliation Type Desc: Environmental Contact Entity Name: ARMANDO MARTINEZ

Entity Title: Not reported

Affiliation Address: 16489 ORANGE WAY

Affiliation City: Fontana
Affiliation State: CA
Affiliation Country: Not reported

Affiliation Zip: 92335-9233
Affiliation Phone: .

Affiliation Type Desc: UST Tank Operator Entity Name: CITY OF FONTANA

Entity Title: Not reported
Affiliation Address: 16489 Orange Way

Affiliation City: Fontana
Affiliation State: Ca
Affiliation Country: United States
Affiliation Zip: 92335

Affiliation Phone: (909) 350-6763,

Affiliation Type Desc: CUPA District

Entity Name: San Bernardino County Fire

Entity Title: Not reported
Affiliation Address: 620 South E Street
Affiliation City: San Bernardino

Affiliation State: CA

Affiliation Country: Not reported
Affiliation Zip: 92415-0153
Affiliation Phone: (909) 386-8401,

Affiliation Type Desc: Facility Mailing Address
Entity Name: Mailing Address

Entity Name: Mailing Address
Entity Title: Not reported

Affiliation Address: 16489 ORANGE WAY

Affiliation City: FONTANA
Affiliation State: CA

Affiliation Country: Not reported Affiliation Zip: 92335
Affiliation Phone: ,

**EDR ID Number** 

U003785139

Direction Distance

Elevation Site Database(s) EPA ID Number

# FONTANA POLICE STATION HQ (Continued)

U003785139

**EDR ID Number** 

Affiliation Type Desc: Identification Signer Entity Name: PHILLIP BURUM

Entity Title: DEPUTY CITY MANAGER

Affiliation Address: Not reported
Affiliation City: Not reported
Affiliation State: Not reported
Affiliation Country: Not reported
Affiliation Zip: Not reported

Affiliation Phone:

Affiliation Type Desc:

Entity Name:

CITY OF FONTANA
Entity Title:

Not reported
Affiliation Address:

Affiliation City:

Entity Title:

Not reported
FONTANA

Affiliation State: CA

Affiliation Country: United States
Affiliation Zip: 92335-9233
Affiliation Phone: (909) 350-6760,

Affiliation Type Desc: Parent Corporation
Entity Name: CITY OF FONTANA

Entity Title: Not reported
Affiliation Address: Not reported
Affiliation City: Not reported
Affiliation State: Not reported
Affiliation Country: Not reported
Affiliation Zip: Not reported

Affiliation Phone: ,

Affiliation Type Desc: Property Owner
Entity Name: CITY OF FONTANA
Entity Title: Not reported
Affiliation Address: 8353 SIERRA AVE

Affiliation City: FONTANA

Affiliation State: CA

Affiliation Country: United States
Affiliation Zip: 92335-9233
Affiliation Phone: (909) 350-6760,

Affiliation Type Desc: Operator

Entity Name: KEVIN GOLTARA **Entity Title:** Not reported Affiliation Address: Not reported Affiliation City: Not reported Affiliation State: Not reported Affiliation Country: Not reported Affiliation Zip: Not reported Affiliation Phone: (909) 356-3366,

Affiliation Type Desc: UST Permit Applicant

Entity Name:

Entity Title:

Fleet Supervisor

Affiliation Address:

Affiliation City:

Affiliation State:

Affiliation Country:

Not reported

Not reported

Not reported

Direction Distance

**EDR ID Number** Elevation Site Database(s) **EPA ID Number** 

# **FONTANA POLICE STATION HQ (Continued)**

U003785139

CAL000440763

Affiliation Zip: Not reported Affiliation Phone: (909) 428-8808,

Affiliation Type Desc: **UST Property Owner Name** CITY OF FONTANA **Entity Name: Entity Title:** Not reported 8353 Sierra Ave Affiliation Address:

Affiliation City: Fontana Affiliation State: Ca

Affiliation Country: **United States** Affiliation Zip: 92335

Affiliation Phone: (909) 350-6760,

Affiliation Type Desc: **UST Tank Owner** Entity Name: CITY OF FONTANA **Entity Title:** Not reported Affiliation Address: 16489 Orange Way

Affiliation City: Fontana Affiliation State: Ca

**United States** Affiliation Country: Affiliation Zip: 92335

Affiliation Phone: (909) 350-6760,

CITY OF FONTANA POLICE DEPARTMENT RCRA NonGen / NLR 1024872116

ΝE 17005 UPLAND AVE < 1/8 FONTANA, CA 92335

0.043 mi.

Relative:

**B4** 

229 ft. Site 2 of 4 in cluster B

RCRA NonGen / NLR:

Higher Date Form Received by Agency: 20181115 Handler Name: CITY OF FONTANA POLICE DEPARTMENT Actual:

17005 UPLAND AVE Handler Address: 1299 ft.

Handler City, State, Zip: FONTANA, CA 92335 EPA ID: CAL000440763 Contact Name: **CANDACE THOMAS** Contact Address: 17005 UPLAND AVE Contact City, State, Zip: FONTANA, CA 92335 Contact Telephone: 909-356-7144 Contact Fax: 909-356-7111

Contact Email: CTHOMAS@FONTANA.ORG

Contact Title: Not reported

EPA Region: 09

Land Type: Not reported

Federal Waste Generator Description: Not a generator, verified

Non-Notifier: Not reported Biennial Report Cycle: Not reported Accessibility: Not reported Active Site Indicator: Handler Activities State District Owner: Not reported State District: Not reported Mailing Address: 17005 UPLAND AVE Mailing City, State, Zip: FONTANA, CA 92335

Owner Name: CITY OF FONTANA POLICE DEPT

Owner Type: Other

Operator Name: **CANDACE THOMAS** 

Operator Type: Other Map ID MAP FINDINGS Direction

**EDR ID Number** Distance Elevation Site **EPA ID Number** Database(s)

# CITY OF FONTANA POLICE DEPARTMENT (Continued)

1024872116

Short-Term Generator Activity: No Importer Activity: No Mixed Waste Generator: Nο Transporter Activity: No Transfer Facility Activity: No Recycler Activity with Storage: No Small Quantity On-Site Burner Exemption: No Smelting Melting and Refining Furnace Exemption: Nο **Underground Injection Control:** No Off-Site Waste Receipt: No Universal Waste Indicator: Yes Universal Waste Destination Facility: Yes Federal Universal Waste: No

Active Site Fed-Reg Treatment Storage and Disposal Facility: Not reported Active Site Converter Treatment storage and Disposal Facility: Not reported Active Site State-Reg Treatment Storage and Disposal Facility: Not reported

Active Site State-Reg Handler:

Federal Facility Indicator: Not reported

Hazardous Secondary Material Indicator:

Sub-Part K Indicator: Not reported

Commercial TSD Indicator: No

Treatment Storage and Disposal Type: Not reported

2018 GPRA Permit Baseline: Not on the Baseline 2018 GPRA Renewals Baseline: Not on the Baseline Permit Renewals Workload Universe: Not reported Permit Workload Universe: Not reported Permit Progress Universe: Not reported

No

Post-Closure Workload Universe: Not reported Closure Workload Universe: Not reported 202 GPRA Corrective Action Baseline:

Corrective Action Workload Universe: No Subject to Corrective Action Universe: No Non-TSDFs Where RCRA CA has Been Imposed Universe: No TSDFs Potentially Subject to CA Under 3004 (u)/(v) Universe: No TSDFs Only Subject to CA under Discretionary Auth Universe: No

Corrective Action Priority Ranking: No NCAPS ranking

Environmental Control Indicator: No Institutional Control Indicator: No Human Exposure Controls Indicator: N/A Groundwater Controls Indicator: N/A

Operating TSDF Universe: Not reported Full Enforcement Universe: Not reported

Significant Non-Complier Universe: No Unaddressed Significant Non-Complier Universe: No Addressed Significant Non-Complier Universe: No Significant Non-Complier With a Compliance Schedule Universe: No

Financial Assurance Required: Not reported Handler Date of Last Change: 20181120 Recognized Trader-Importer: No Recognized Trader-Exporter: Nο Importer of Spent Lead Acid Batteries: No

Exporter of Spent Lead Acid Batteries: No Recycler Activity Without Storage: No Manifest Broker: No Sub-Part P Indicator: No

Distance

Elevation Site Database(s) EPA ID Number

# CITY OF FONTANA POLICE DEPARTMENT (Continued)

1024872116

**EDR ID Number** 

Handler - Owner Operator:

Owner/Operator Indicator: Operator

Owner/Operator Name: CANDACE THOMAS

 Legal Status:
 Other

 Date Became Current:
 Not reported

 Date Ended Current:
 Not reported

Owner/Operator Address: 17005 UPLAND AVE
Owner/Operator City, State, Zip: FONTANA, CA 92335
Owner/Operator Telephone: 909-356-7144
Owner/Operator Telephone Ext: Not reported
Owner/Operator Fax: Not reported
Owner/Operator Email: Not reported

Owner/Operator Indicator: Owner

Owner/Operator Name: CITY OF FONTANA POLICE DEPT

Legal Status:OtherDate Became Current:Not reportedDate Ended Current:Not reportedOwner/Operator Address:8353 SIERRA AVEOwner/Operator City, State, Zip:FONTANA, CA 92335Owner/Operator Telephone:909-350-6743

Owner/Operator Telephone Ext:

Owner/Operator Fax:

Owner/Operator Email:

Not reported

Not reported

Not reported

Historic Generators:

Receive Date: 20181115
Handler Name: CITY OF FONTANA POLICE DEPARTMENT

Federal Waste Generator Description: Not a generator, verified

State District Owner: Not reported

Large Quantity Handler of Universal Waste: No Recognized Trader Importer: No Recognized Trader Exporter: No Spent Lead Acid Battery Importer: No Spent Lead Acid Battery Exporter: No Current Record: Yes Non Storage Recycler Activity: Not reported Electronic Manifest Broker: Not reported

List of NAICS Codes and Descriptions:

NAICS Code: 922120

NAICS Description: POLICE PROTECTION

Facility Has Received Notices of Violations:

Violations: No Violations Found

**Evaluation Action Summary:** 

Evaluations: No Evaluations Found

Direction Distance

**EDR ID Number** Elevation Site Database(s) **EPA ID Number** 

**B5 CI-FONTANA POLICE STN HQ** UST U004350545 NE N/A

17005 UPLAND AVE FONTANA, CA 92335

< 1/8 0.043 mi.

229 ft. Site 3 of 4 in cluster B

UST: Relative:

Higher CI-FONTANA POLICE STN HQ Name:

Address: 17005 UPLAND AVE Actual: City,State,Zip: FONTANA, CA 92335 1299 ft.

Facility ID: 89018596

Permitting Agency: SAN BERNARDINO COUNTY

CERSID: Not reported 34.10292 Latitude: Longitude: -117.43366

**B6 FONTANA POLICE STATION HQ** UST U004352141

17005 UPLAND AVE ΝE < 1/8 FONTANA, CA 92335

0.043 mi.

229 ft. Site 4 of 4 in cluster B

Relative: UST:

Higher Name: FONTANA POLICE STATION HQ

Address: 17005 UPLAND AVE Actual: City,State,Zip: FONTANA, CA 92335 1299 ft.

Facility ID: FA0002025

Permitting Agency: San Bernardino County Fire Department

CERSID: 10037344 Latitude: 34.1015 -117.4336 Longitude:

**C7 GINGER L SCOGGINS, DDS** RCRA NonGen / NLR 1024817697 NW 8275 SIERRA AVE STE 102 CAL000322295

FONTANA, CA 92335 < 1/8

0.104 mi.

549 ft. Site 1 of 2 in cluster C

Relative: RCRA NonGen / NLR: Higher Date Form Received by Agency:

20070716

Handler Name: GINGER L SCOGGINS, DDS Actual:

1301 ft. Handler Address: 8275 SIERRA AVE STE 102 Handler City, State, Zip: FONTANA, CA 92335-3557

> EPA ID: CAL000322295 Contact Name: **GINGER SCOGGINS** Contact Address: 8275 SIERRA AVE STE 102 Contact City, State, Zip: FONTANA, CA 92335 Contact Telephone: 909-823-7567 Contact Fax: 909-823-8341

Contact Email: DECAYDOC@HOTMAIL.COM

Contact Title: Not reported

EPA Region: 09

Land Type: Not reported Federal Waste Generator Description: Not a generator, verified

Non-Notifier: Not reported Biennial Report Cycle: Not reported Accessibility: Not reported

Active Site Indicator: Handler Activities N/A

Map ID MAP FINDINGS Direction

Distance Elevation

Site **EPA ID Number** Database(s)

### GINGER L SCOGGINS, DDS (Continued)

1024817697

**EDR ID Number** 

State District Owner: Not reported State District: Not reported

8275 SIERRA AVE STE 102 Mailing Address: Mailing City, State, Zip: FONTANA, CA 92335-3557 Owner Name: GINGER SCOGGINS DDS, INC

Owner Type: Other

Operator Name: **GINGER SCOGGINS** 

Operator Type: Other Short-Term Generator Activity: No Importer Activity: No Mixed Waste Generator: No Transporter Activity: No Transfer Facility Activity: No Recycler Activity with Storage: No Small Quantity On-Site Burner Exemption: No Smelting Melting and Refining Furnace Exemption: No **Underground Injection Control:** Nο Off-Site Waste Receipt: No Universal Waste Indicator: Yes Universal Waste Destination Facility: Yes Federal Universal Waste: No

Active Site Fed-Reg Treatment Storage and Disposal Facility: Not reported Active Site Converter Treatment storage and Disposal Facility: Not reported Active Site State-Reg Treatment Storage and Disposal Facility: Not reported Active Site State-Reg Handler:

Federal Facility Indicator: Not reported

Hazardous Secondary Material Indicator: N

Sub-Part K Indicator: Not reported

Commercial TSD Indicator: No

Treatment Storage and Disposal Type: Not reported 2018 GPRA Permit Baseline: Not on the Baseline 2018 GPRA Renewals Baseline: Not on the Baseline Permit Renewals Workload Universe: Not reported Permit Workload Universe: Not reported Permit Progress Universe: Not reported Post-Closure Workload Universe: Not reported Closure Workload Universe: Not reported

202 GPRA Corrective Action Baseline: No Corrective Action Workload Universe: No Subject to Corrective Action Universe: No Non-TSDFs Where RCRA CA has Been Imposed Universe: No TSDFs Potentially Subject to CA Under 3004 (u)/(v) Universe: No TSDFs Only Subject to CA under Discretionary Auth Universe:

Corrective Action Priority Ranking: No NCAPS ranking

**Environmental Control Indicator:** No Institutional Control Indicator: No Human Exposure Controls Indicator: N/A Groundwater Controls Indicator: N/A

Operating TSDF Universe: Not reported Full Enforcement Universe: Not reported

Significant Non-Complier Universe: No Unaddressed Significant Non-Complier Universe: No Addressed Significant Non-Complier Universe: No Significant Non-Complier With a Compliance Schedule Universe: No

Financial Assurance Required: Not reported 20180905 Handler Date of Last Change: Recognized Trader-Importer: No

Distance Elevation Site EDR ID Number

Database(s) EPA ID Number

### GINGER L SCOGGINS, DDS (Continued)

1024817697

Recognized Trader-Exporter:

No
Importer of Spent Lead Acid Batteries:

No
Exporter of Spent Lead Acid Batteries:

No
Recycler Activity Without Storage:

No
Manifest Broker:

No
Sub-Part P Indicator:

No

Handler - Owner Operator:

Owner/Operator Indicator: Owner

Owner/Operator Name: GINGER SCOGGINS DDS, INC

Legal Status: Other
Date Became Current: Not reported
Date Ended Current: Not reported

Owner/Operator Address: 8275 SIERRA AVE STE 102 Owner/Operator City, State, Zip: FONTANA, CA 92335-3557

Owner/Operator Telephone: 909-823-7567
Owner/Operator Telephone Ext: Not reported
Owner/Operator Fax: Not reported
Owner/Operator Email: Not reported

Owner/Operator Indicator: Operator

Owner/Operator Name: GINGER SCOGGINS

Legal Status: Other
Date Became Current: Not reported
Date Ended Current: Not reported

Owner/Operator Address: 8275 SIERRA AVE STE 102
Owner/Operator City, State, Zip: FONTANA, CA 92335

Owner/Operator Telephone: 909-823-7567
Owner/Operator Telephone Ext: Not reported
Owner/Operator Fax: Not reported
Owner/Operator Email: Not reported

Historic Generators:

Receive Date: 20070716

Handler Name: GINGER L SCOGGINS, DDS

Federal Waste Generator Description: Not a generator, verified

State District Owner: Not reported

Large Quantity Handler of Universal Waste:

Recognized Trader Importer:

No
Recognized Trader Exporter:

No
Spent Lead Acid Battery Importer:

No
Spent Lead Acid Battery Exporter:

No
Current Record:

Yes

Non Storage Recycler Activity: Not reported Electronic Manifest Broker: Not reported

List of NAICS Codes and Descriptions:

NAICS Code: 56299

NAICS Description: ALL OTHER WASTE MANAGEMENT SERVICES

NAICS Code: 62121

NAICS Description: OFFICES OF DENTISTS

Facility Has Received Notices of Violations:

Direction Distance

**EDR ID Number** Elevation Site Database(s) **EPA ID Number** 

GINGER L SCOGGINS, DDS (Continued) 1024817697

Violations: No Violations Found

**Evaluation Action Summary:** 

Evaluations: No Evaluations Found

C8 **BJB DENTAL GROUP TRIO DENTAL CARE RCRA NonGen / NLR** 1025875603 CAL000448738

NW 8275 SIERRA AVE STE 102 < 1/8 FONTANA, CA 92335

State District:

0.104 mi.

Site 2 of 2 in cluster C 549 ft.

Relative: RCRA NonGen / NLR: Higher Date Form Received by Agency: 20190910

BJB DENTAL GROUP TRIO DENTAL CARE Handler Name: Actual:

Handler Address: 8275 SIERRA AVE STE 102 1301 ft. Handler City, State, Zip: FONTANA, CA 92335

EPA ID: CAL000448738 Contact Name: **BASSAM FARGO** Contact Address: 11559 SPRINGWOOD CT Contact City, State, Zip: RIVERSIDE, CA 92505

Contact Telephone: 951-327-7904 Contact Fax: Not reported

Contact Email: TRIODENTALCARE@GMAIL.COM

Not reported Contact Title: EPA Region: 09

Land Type: Not reported

Federal Waste Generator Description: Not a generator, verified

Non-Notifier: Not reported Biennial Report Cycle: Not reported Accessibility: Not reported Active Site Indicator: Not reported State District Owner: Not reported

Mailing Address: 8275 SIERRA AVE STE 102 Mailing City, State, Zip: FONTANA, CA 92335

Owner Name: BASSAM FARGO BASHAR FARGO JOHN HEGAZIN

Not reported

Owner Type: Other

Operator Name: **BASSAM FARGO** 

Operator Type: Other Short-Term Generator Activity: No Importer Activity: No Mixed Waste Generator: No Transporter Activity: No Transfer Facility Activity: No Recycler Activity with Storage: No Small Quantity On-Site Burner Exemption: No Smelting Melting and Refining Furnace Exemption: Nο **Underground Injection Control:** No Off-Site Waste Receipt: No Universal Waste Indicator: No Universal Waste Destination Facility: No Federal Universal Waste: No

Active Site Fed-Reg Treatment Storage and Disposal Facility: Not reported Active Site Converter Treatment storage and Disposal Facility: Not reported Active Site State-Reg Treatment Storage and Disposal Facility: Not reported

Active Site State-Reg Handler:

Distance Elevation Site

Site Database(s) EPA ID Number

### **BJB DENTAL GROUP TRIO DENTAL CARE (Continued)**

1025875603

**EDR ID Number** 

Federal Facility Indicator:

Not reported

Hazardous Secondary Material Indicator: N
Sub-Part K Indicator: Not reported

Commercial TSD Indicator: No

Treatment Storage and Disposal Type: Not reported 2018 GPRA Permit Baseline: Not on the Baseline Not on the Baseline 2018 GPRA Renewals Baseline: Permit Renewals Workload Universe: Not reported Permit Workload Universe: Not reported Permit Progress Universe: Not reported Post-Closure Workload Universe: Not reported Closure Workload Universe: Not reported

202 GPRA Corrective Action Baseline:

Corrective Action Workload Universe:

No Subject to Corrective Action Universe:

No Non-TSDFs Where RCRA CA has Been Imposed Universe:

TSDFs Potentially Subject to CA Under 3004 (u)/(v) Universe:

No TSDFs Only Subject to CA under Discretionary Auth Universe:

No

Corrective Action Priority Ranking: No NCAPS ranking

Environmental Control Indicator:

Institutional Control Indicator:

No
Human Exposure Controls Indicator:

N/A
Groundwater Controls Indicator:

N/A

Operating TSDF Universe:

Full Enforcement Universe:

Not reported

Not reported

Significant Non-Complier Universe:

Unaddressed Significant Non-Complier Universe:

No Addressed Significant Non-Complier Universe:

No Significant Non-Complier With a Compliance Schedule Universe:

No

Financial Assurance Required:
Handler Date of Last Change:

Recognized Trader-Importer:

No

Recognized Trader-Exporter:

No
Importer of Spent Lead Acid Batteries:

No
Exporter of Spent Lead Acid Batteries:

No
Recycler Activity Without Storage:

No
Manifest Broker:

No
Sub-Part P Indicator:

No

Handler - Owner Operator:

Owner/Operator Indicator: Owner

Owner/Operator Name: BASSAM FARGO BASHAR FARGO JOHN HEGAZIN

Legal Status:OtherDate Became Current:Not reportedDate Ended Current:Not reported

Owner/Operator Address: 11559 SPRINGWOOD CT Owner/Operator City,State,Zip: RIVERSIDE, CA 92505

Owner/Operator Telephone: 951-329-7904
Owner/Operator Telephone Ext: Not reported
Owner/Operator Fax: Not reported
Owner/Operator Email: Not reported

Owner/Operator Indicator: Operator

Owner/Operator Name: BASSAM FARGO

Legal Status: Other
Date Became Current: Not reported

Direction Distance

**EDR ID Number** Elevation Site Database(s) **EPA ID Number** 

### **BJB DENTAL GROUP TRIO DENTAL CARE (Continued)**

1025875603

Date Ended Current: Not reported

11559 SPRINGWOOD CT Owner/Operator Address: Owner/Operator City, State, Zip: RIVERSIDE, CA 92505

Owner/Operator Telephone: 951-327-7904 Owner/Operator Telephone Ext: Not reported Owner/Operator Fax: Not reported Owner/Operator Email: Not reported

Historic Generators:

Receive Date: 20190910 BJB DENTAL GROUP TRIO DENTAL CARE Handler Name:

Federal Waste Generator Description: Not a generator, verified

State District Owner: Not reported

Large Quantity Handler of Universal Waste: No Recognized Trader Importer: No Recognized Trader Exporter: No Spent Lead Acid Battery Importer: No Spent Lead Acid Battery Exporter: No Current Record: Yes

Non Storage Recycler Activity: Not reported Electronic Manifest Broker: Not reported

List of NAICS Codes and Descriptions:

NAICS Code: 621210

NAICS Description: OFFICES OF DENTISTS

Facility Has Received Notices of Violations:

Violations: No Violations Found

**Evaluation Action Summary:** 

Evaluations: No Evaluations Found

**GOODWILL INDUSTRIES OF SOUTHERN CALIFORNIA, FONTAN** RCRA NonGen / NLR 1024759546 **8270 SIERRA AVENUE** 

1/8-1/4 FONTANA, CA 92335

0.130 mi.

D9

NW

685 ft. Site 1 of 4 in cluster D Relative: RCRA NonGen / NLR:

Date Form Received by Agency: Higher 20180907

Handler Name: GOODWILL INDUSTRIES OF SOUTHERN CALIFORNIA, FONTANA STORE #58 Actual:

Handler Address: 8270 SIERRA AVENUE 1301 ft. Handler City, State, Zip: FONTANA, CA 92335 CAC002979394 EPA ID:

Contact Name: **BRIAN WONG** Contact Address: 8270 SIERRA AVENUE Contact City, State, Zip: FONTANA, CA 92335

Contact Telephone: 909-822-1688 Contact Fax: Not reported

Contact Email: EROBLES@IDRENVIRONMENTAL.COM

Contact Title: Not reported

EPA Region: 09

Land Type: Not reported

Federal Waste Generator Description: Not a generator, verified

Non-Notifier: Not reported CAC002979394

Distance Elevation Site

Site Database(s) EPA ID Number

### GOODWILL INDUSTRIES OF SOUTHERN CALIFORNIA, FONTANA STORE #5 (Continued)

1024759546

**EDR ID Number** 

Biennial Report Cycle:

Accessibility:

Active Site Indicator:

State District Owner:

State District:

Not reported

Not reported

Not reported

Not reported

Not reported

Mailing Address: 8270 SIERRA AVENUE
Mailing City, State, Zip: FONTANA, CA 92335

Owner Name: GOODWILL INDUSTRIES OF SOUTHERN CAL

Owner Type: Other

Operator Name: BRIAN WONG

Operator Type: Other Short-Term Generator Activity: No Importer Activity: No Mixed Waste Generator: No Transporter Activity: No Transfer Facility Activity: No Recycler Activity with Storage: Nο Small Quantity On-Site Burner Exemption: No Smelting Melting and Refining Furnace Exemption: No **Underground Injection Control:** No Off-Site Waste Receipt: No Universal Waste Indicator: Yes Universal Waste Destination Facility: Yes Federal Universal Waste: No

Active Site Fed-Reg Treatment Storage and Disposal Facility:
Active Site Converter Treatment storage and Disposal Facility:
Active Site State-Reg Treatment Storage and Disposal Facility:
Active Site State-Reg Handler:

Not reported
Not reported
---

Federal Facility Indicator: Not reported

Hazardous Secondary Material Indicator: N

Sub-Part K Indicator: Not reported

Commercial TSD Indicator: No

Treatment Storage and Disposal Type: Not reported 2018 GPRA Permit Baseline: Not on the Baseline 2018 GPRA Renewals Baseline: Not on the Baseline Permit Renewals Workload Universe: Not reported Permit Workload Universe: Not reported Permit Progress Universe: Not reported Post-Closure Workload Universe: Not reported Closure Workload Universe: Not reported

202 GPRA Corrective Action Baseline:

Corrective Action Workload Universe:

Subject to Corrective Action Universe:

No
Non-TSDFs Where RCRA CA has Been Imposed Universe:

TSDFs Potentially Subject to CA Under 3004 (u)/(v) Universe:

TSDFs Only Subject to CA under Discretionary Auth Universe:

No

Corrective Action Priority Ranking: No NCAPS ranking

Environmental Control Indicator:

Institutional Control Indicator:

Human Exposure Controls Indicator:

Groundwater Controls Indicator:

N/A

Operating TSDE Universe:

Not re

Operating TSDF Universe:

Full Enforcement Universe:

Not reported
Not reported

Significant Non-Complier Universe: No Unaddressed Significant Non-Complier Universe: No Addressed Significant Non-Complier Universe: No Significant Non-Complier With a Compliance Schedule Universe: No

Distance Elevation Site EDR ID Number

Database(s) EPA ID Number

### GOODWILL INDUSTRIES OF SOUTHERN CALIFORNIA, FONTANA STORE #5 (Continued)

1024759546

Financial Assurance Required: Not reported 20181001 Handler Date of Last Change: Recognized Trader-Importer: No Recognized Trader-Exporter: No Importer of Spent Lead Acid Batteries: No Exporter of Spent Lead Acid Batteries: No Recycler Activity Without Storage: No Manifest Broker: No Sub-Part P Indicator: No

Handler - Owner Operator:

Owner/Operator Indicator: Owner

Owner/Operator Name: GOODWILL INDUSTRIES OF SOUTHERN CAL

Legal Status:OtherDate Became Current:Not reportedDate Ended Current:Not reported

Owner/Operator Address:

Owner/Operator City, State, Zip:

Owner/Operator Telephone:

Owner/Operator Telephone Ext:

Owner/Operator Fax:

8270 SIERRA AVENUE
FONTANA, CA 92335
909-822-1688
Not reported
Not reported

Owner/Operator Email: Not reported

Owner/Operator Indicator:
Owner/Operator Name:
BRIAN WONG
Legal Status:
Other

Date Became Current:

Date Ended Current:

Not reported
Not reported

Owner/Operator Address:

Owner/Operator City, State, Zip:

Owner/Operator Telephone:

Owner/Operator Telephone Ext:

Owner/Operator Fax:

8270 SIERRA AVENUE
FONTANA, CA 92335
909-822-1688
Not reported
Not reported

Owner/Operator Email:

Historic Generators:

Receive Date: 20180907

Handler Name: GOODWILL INDUSTRIES OF SOUTHERN CALIFORNIA, FONTANA STORE #58

Not reported

Federal Waste Generator Description: Not a generator, verified

State District Owner: Not reported

Large Quantity Handler of Universal Waste: No Recognized Trader Importer: No Recognized Trader Exporter: No Spent Lead Acid Battery Importer: No Spent Lead Acid Battery Exporter: No Current Record: Yes

Non Storage Recycler Activity: Not reported Electronic Manifest Broker: Not reported

List of NAICS Codes and Descriptions:

NAICS Code: 56299

NAICS Description: ALL OTHER WASTE MANAGEMENT SERVICES

Facility Has Received Notices of Violations:

Map ID MAP FINDINGS Direction

Distance

**EDR ID Number** Elevation Site **EPA ID Number** Database(s)

### GOODWILL INDUSTRIES OF SOUTHERN CALIFORNIA, FONTANA STORE #5 (Continued)

1024759546

Violations: No Violations Found

**Evaluation Action Summary:** 

Evaluations: No Evaluations Found

D10 **GOODWILL INDUSTRIES OF SOUTHERN CALIFORNIA, FONTAN RCRA NonGen / NLR** 1026824680 CAC003165968

NW **8270 SIERRA AVENUE** 1/8-1/4 FONTANA, CA 92335

0.130 mi.

Site 2 of 4 in cluster D 685 ft.

Relative: RCRA NonGen / NLR:

Higher Date Form Received by Agency: 20210907

GOODWILL INDUSTRIES OF SOUTHERN CALIFORNIA, FONTANA STORE #82 Handler Name: Actual:

Handler Address: 8270 SIERRA AVENUE 1301 ft.

Handler City, State, Zip: FONTANA, CA 92335 EPA ID: CAC003137720 Contact Name: JILLIAN SOTO Contact Address: 8270 SIERRA AVENUE Contact City, State, Zip: FONTANA. CA 92335 Contact Telephone: 909-822-1688

Contact Fax: Not reported

Contact Email: EROBLES@IDRENVIRONMENTAL.COM

Contact Title: Not reported

EPA Region: 09

Land Type: Not reported Federal Waste Generator Description: Not a generator, verified

Non-Notifier: Not reported Biennial Report Cycle: Not reported Accessibility: Not reported Active Site Indicator: Not reported State District Owner: Not reported State District: Not reported

8270 SIERRA AVENUE Mailing Address: Mailing City, State, Zip: FONTANA, CA 92335

GOODWILL INDUSTRIES OF SO CAL Owner Name:

Owner Type: Other

Operator Name: JILLIAN SOTO

Operator Type: Other Short-Term Generator Activity: No Importer Activity: No Mixed Waste Generator: No Transporter Activity: No Transfer Facility Activity: No Recycler Activity with Storage: No Small Quantity On-Site Burner Exemption: No Smelting Melting and Refining Furnace Exemption: Nο **Underground Injection Control:** No Off-Site Waste Receipt: No Universal Waste Indicator: No Universal Waste Destination Facility: No Federal Universal Waste: No

Active Site Fed-Reg Treatment Storage and Disposal Facility: Not reported Active Site Converter Treatment storage and Disposal Facility: Not reported Active Site State-Reg Treatment Storage and Disposal Facility: Not reported

Active Site State-Reg Handler:

Distance Elevation Site EDR ID Number

Database(s) EPA ID Number

### GOODWILL INDUSTRIES OF SOUTHERN CALIFORNIA, FONTANA STORE #8 (Continued)

1026824680

Federal Facility Indicator:

Hazardous Secondary Material Indicator:

Not reported
N

Sub-Part K Indicator: Not reported

Commercial TSD Indicator: No

Treatment Storage and Disposal Type: Not reported 2018 GPRA Permit Baseline: Not on the Baseline 2018 GPRA Renewals Baseline: Not on the Baseline Permit Renewals Workload Universe: Not reported Permit Workload Universe: Not reported Permit Progress Universe: Not reported Post-Closure Workload Universe: Not reported Closure Workload Universe: Not reported

202 GPRA Corrective Action Baseline:

Corrective Action Workload Universe:

No Subject to Corrective Action Universe:

No Non-TSDFs Where RCRA CA has Been Imposed Universe:

TSDFs Potentially Subject to CA Under 3004 (u)/(v) Universe:

No TSDFs Only Subject to CA under Discretionary Auth Universe:

No

Corrective Action Priority Ranking: No NCAPS ranking

Environmental Control Indicator:

Institutional Control Indicator:

No
Human Exposure Controls Indicator:

N/A
Groundwater Controls Indicator:

N/A

Operating TSDF Universe:

Full Enforcement Universe:

Not reported

Not reported

Significant Non-Complier Universe:

Unaddressed Significant Non-Complier Universe:

No Addressed Significant Non-Complier Universe:

No Significant Non-Complier With a Compliance Schedule Universe:

No

Financial Assurance Required:
Handler Date of Last Change:

Not reported
20210913

Recognized Trader-Importer:NoRecognized Trader-Exporter:NoImporter of Spent Lead Acid Batteries:NoExporter of Spent Lead Acid Batteries:NoRecycler Activity Without Storage:NoManifest Broker:NoSub-Part P Indicator:No

Handler - Owner Operator:

Owner/Operator Indicator:
Owner/Operator Name:
Uegal Status:
Other
Date Became Current:
Owner/Operator Name:
Under Sotto
Not reported
Not reported

Owner/Operator Address: 8270 SIERRA AVENUE Owner/Operator City, State, Zip: FONTANA, CA 92335

Owner/Operator Telephone: 909-822-1688
Owner/Operator Telephone Ext: Not reported
Owner/Operator Fax: Not reported
Owner/Operator Email: Not reported

Owner/Operator Indicator: Owner

Owner/Operator Name: GOODWILL INDUSTRIES OF SO CAL

Legal Status: Other
Date Became Current: Not reported

Direction Distance

**EDR ID Number** Elevation Site Database(s) **EPA ID Number** 

### GOODWILL INDUSTRIES OF SOUTHERN CALIFORNIA, FONTANA STORE #8 (Continued)

Date Ended Current: Not reported

Owner/Operator Address: 8270 SIERRA AVENUE Owner/Operator City, State, Zip: FONTANA, CA 92335 Owner/Operator Telephone: 909-822-1688 Owner/Operator Telephone Ext: Not reported Owner/Operator Fax: Not reported Owner/Operator Email: Not reported

Historic Generators:

20210907 Receive Date:

GOODWILL INDUSTRIES OF SOUTHERN CALIFORNIA, FONTANA STORE #82 Handler Name:

Federal Waste Generator Description: Not a generator, verified

Not reported State District Owner:

Large Quantity Handler of Universal Waste: No Recognized Trader Importer: No Recognized Trader Exporter: No Spent Lead Acid Battery Importer: No Spent Lead Acid Battery Exporter: No Current Record: Yes Non Storage Recycler Activity: No Electronic Manifest Broker: Nο

List of NAICS Codes and Descriptions:

NAICS Code: 44814

NAICS Description: **FAMILY CLOTHING STORES** 

Facility Has Received Notices of Violations:

Violations: No Violations Found

**Evaluation Action Summary:** 

Evaluations: No Evaluations Found

Date Form Received by Agency: 20220311 GOODWILL INDUSTRIES OF SOUTHERN CALIFORNIA, FONTANA STORE #82 Handler Name:

Handler Address: 8270 SIERRA AVENUE

Handler City, State, Zip: FONTANA, CA 92335 EPA ID: CAC003165968 Contact Name: JILLIAN SOTO Contact Address: 8270 SIERRA AVENUE

Contact City, State, Zip: FONTANA, CA 92335 909-822-1688 Contact Telephone: Contact Fax: Not reported

Contact Email: EROBLES@IDRENVIRONMENTAL.COM

Contact Title: Not reported EPA Region: 09

Land Type: Not reported

Federal Waste Generator Description: Not a generator, verified

Not reported Non-Notifier: Biennial Report Cycle: Not reported Accessibility: Not reported Active Site Indicator: Not reported State District Owner: Not reported State District: Not reported

Mailing Address: 8270 SIERRA AVENUE 1026824680

MAP FINDINGS Map ID Direction

Distance

**EDR ID Number** Elevation Site **EPA ID Number** Database(s)

### GOODWILL INDUSTRIES OF SOUTHERN CALIFORNIA, FONTANA STORE #8 (Continued)

1026824680

Mailing City, State, Zip: FONTANA, CA 92335

GOODWILL INDUSTRIES OF SO CAL Owner Name:

No

Owner Type: Other

Operator Name: JILLIAN SOTO

Operator Type: Other Short-Term Generator Activity: No Importer Activity: No Mixed Waste Generator: Nο Transporter Activity: No Transfer Facility Activity: No Recycler Activity with Storage: Nο Small Quantity On-Site Burner Exemption: No Smelting Melting and Refining Furnace Exemption: No **Underground Injection Control:** No Off-Site Waste Receipt: No Universal Waste Indicator: No Universal Waste Destination Facility: Nο

Active Site Fed-Reg Treatment Storage and Disposal Facility: Not reported Active Site Converter Treatment storage and Disposal Facility: Not reported Active Site State-Reg Treatment Storage and Disposal Facility: Not reported

Active Site State-Reg Handler:

Federal Universal Waste:

Federal Facility Indicator: Not reported Hazardous Secondary Material Indicator: Ν

Sub-Part K Indicator: Not reported

Commercial TSD Indicator: No

Treatment Storage and Disposal Type: Not reported 2018 GPRA Permit Baseline: Not on the Baseline 2018 GPRA Renewals Baseline: Not on the Baseline Permit Renewals Workload Universe: Not reported Permit Workload Universe: Not reported Permit Progress Universe: Not reported Post-Closure Workload Universe: Not reported Closure Workload Universe: Not reported

202 GPRA Corrective Action Baseline: No Corrective Action Workload Universe: No Subject to Corrective Action Universe: No Non-TSDFs Where RCRA CA has Been Imposed Universe: No TSDFs Potentially Subject to CA Under 3004 (u)/(v) Universe: No TSDFs Only Subject to CA under Discretionary Auth Universe: No

Corrective Action Priority Ranking: No NCAPS ranking

**Environmental Control Indicator:** No Institutional Control Indicator: No Human Exposure Controls Indicator: N/A Groundwater Controls Indicator: N/A

Operating TSDF Universe: Not reported Full Enforcement Universe: Not reported

Significant Non-Complier Universe: No Unaddressed Significant Non-Complier Universe: No Addressed Significant Non-Complier Universe: No Significant Non-Complier With a Compliance Schedule Universe: No

Financial Assurance Required: Not reported Handler Date of Last Change: 20220314 Recognized Trader-Importer: No Recognized Trader-Exporter: No Importer of Spent Lead Acid Batteries: No Exporter of Spent Lead Acid Batteries: No

MAP FINDINGS Map ID Direction

Distance

**EDR ID Number** Elevation Site Database(s) **EPA ID Number** 

### GOODWILL INDUSTRIES OF SOUTHERN CALIFORNIA, FONTANA STORE #8 (Continued)

1026824680

Recycler Activity Without Storage: No Manifest Broker: No Sub-Part P Indicator: No

Handler - Owner Operator:

Owner/Operator Indicator: Owner

Owner/Operator Name: GOODWILL INDUSTRIES OF SO CAL

Legal Status: Other

Date Became Current: Not reported Date Ended Current: Not reported

Owner/Operator Address: 8270 SIERRA AVENUE Owner/Operator City, State, Zip: FONTANA, CA 92335 Owner/Operator Telephone: 909-822-1688

Owner/Operator Telephone Ext: Not reported Owner/Operator Fax: Not reported Owner/Operator Email: Not reported

Owner/Operator Indicator: Operator Owner/Operator Name: JILLIAN SOTO Legal Status: Other Date Became Current: Not reported Date Ended Current: Not reported

8270 SIERRA AVENUE Owner/Operator Address: Owner/Operator City, State, Zip: FONTANA, CA 92335

Owner/Operator Telephone: 909-822-1688 Owner/Operator Telephone Ext: Not reported Owner/Operator Fax: Not reported Owner/Operator Email: Not reported

Historic Generators:

Receive Date: 20220311

GOODWILL INDUSTRIES OF SOUTHERN CALIFORNIA, FONTANA STORE #82 Handler Name:

Federal Waste Generator Description: Not a generator, verified

Not reported State District Owner:

Large Quantity Handler of Universal Waste: No Recognized Trader Importer: No Recognized Trader Exporter: No Spent Lead Acid Battery Importer: No Spent Lead Acid Battery Exporter: Nο Current Record: Yes Non Storage Recycler Activity: No Electronic Manifest Broker: No

List of NAICS Codes and Descriptions:

NAICS Code: 44814

NAICS Description: **FAMILY CLOTHING STORES** 

Facility Has Received Notices of Violations:

Violations: No Violations Found

**Evaluation Action Summary:** 

Evaluations: No Evaluations Found

Direction Distance

Elevation Site Database(s) **EPA ID Number** 

D11 SIERRA ONE HOUR CLEANERS RCRA-SQG 1000368640

NW **8260 SIERRA AVE** FINDS CAD982014995 1/8-1/4 FONTANA, CA 92335 **ECHO** 

0.138 mi. **DRYCLEANERS** 

729 ft. Site 3 of 4 in cluster D **EMI** 

**HAZNET** Relative: San Bern. Co. Permit

Higher

Actual: RCRA-SQG: 1302 ft.

19870715 Date Form Received by Agency: Handler Name: SIERRA ONE HOUR CLEANERS

> 8260 SIERRA AVE Handler Address: Handler City, State, Zip: FONTANA, CA 92335 EPA ID: CAD982014995

Contact Name: **ENVIRONMENTAL MANAGER** 

Contact Address: 8260 SIERRA AVE Contact City, State, Zip: FONTANA, CA 92335 Contact Telephone: 714-682-6749 Contact Fax: Not reported Contact Email: Not reported Contact Title: Not reported

EPA Region: 09 Land Type: Other

Federal Waste Generator Description: Small Quantity Generator

Non-Notifier: Not reported Biennial Report Cycle: Not reported Accessibility: Not reported Active Site Indicator: Handler Activities

State District Owner: CA State District:

Mailing Address: 8260 SIERRA AVE Mailing City, State, Zip: FONTANA, CA 92335

Owner Name: DAE JAE JO Owner Type: Private

Operator Name: **NOT REQUIRED** 

Operator Type: Private Short-Term Generator Activity: No Importer Activity: No Mixed Waste Generator: No Transporter Activity: No Transfer Facility Activity: No Recycler Activity with Storage: No Small Quantity On-Site Burner Exemption: No Smelting Melting and Refining Furnace Exemption: No **Underground Injection Control:** No Off-Site Waste Receipt: No Universal Waste Indicator: No Universal Waste Destination Facility: No Federal Universal Waste: No

Active Site Fed-Reg Treatment Storage and Disposal Facility: Not reported Active Site Converter Treatment storage and Disposal Facility: Not reported Active Site State-Reg Treatment Storage and Disposal Facility: Not reported

Active Site State-Reg Handler:

Federal Facility Indicator: Not reported Hazardous Secondary Material Indicator:

Not reported Sub-Part K Indicator:

Commercial TSD Indicator: No

Treatment Storage and Disposal Type: Not reported **EDR ID Number** 

**HWTS** 

Distance Elevation Site EDR ID Number

Database(s) EPA ID Number

# SIERRA ONE HOUR CLEANERS (Continued)

1000368640

2018 GPRA Permit Baseline:

2018 GPRA Renewals Baseline:

Permit Renewals Workload Universe:

Permit Workload Universe:

Permit Progress Universe:

Post-Closure Workload Universe:

Closure Workload Universe:

Not reported

202 GPRA Corrective Action Baseline:

Corrective Action Workload Universe:

No Subject to Corrective Action Universe:

No Non-TSDFs Where RCRA CA has Been Imposed Universe:

TSDFs Potentially Subject to CA Under 3004 (u)/(v) Universe:

No TSDFs Only Subject to CA under Discretionary Auth Universe:

No

Corrective Action Priority Ranking: No NCAPS ranking

Environmental Control Indicator:

Institutional Control Indicator:

Human Exposure Controls Indicator:

Groundwater Controls Indicator:

N/A

Operating TSDF Universe:

Full Enforcement Universe:

Not reported

Not reported

Significant Non-Complier Universe: No Unaddressed Significant Non-Complier Universe: No Addressed Significant Non-Complier Universe: No Significant Non-Complier With a Compliance Schedule Universe: No

Financial Assurance Required: Not reported 20020627 Handler Date of Last Change: Recognized Trader-Importer: No Recognized Trader-Exporter: No Importer of Spent Lead Acid Batteries: No Exporter of Spent Lead Acid Batteries: No Recycler Activity Without Storage: No Manifest Broker: No Sub-Part P Indicator: No

Handler - Owner Operator:

Owner/Operator Indicator: Operator
Owner/Operator Name: NOT REQUIRED

Legal Status: Private

Date Became Current: Not reported

Date Ended Current: Not reported

Owner/Operator Address: NOT REQUIRED

Owner/Operator City, State, Zip: NOT REQUIRED, ME 99999

Owner/Operator Telephone: 415-555-1212
Owner/Operator Telephone Ext: Not reported
Owner/Operator Fax: Not reported
Owner/Operator Email: Not reported

Owner/Operator Indicator:
Owner/Operator Name:
DAE JAE JO
Legal Status:
Private
Date Became Current:
Not reported
Date Ended Current:
Owner/Operator Address:
NOT REQUIRED

Owner/Operator City, State, Zip: NOT REQUIRED, ME 99999

Owner/Operator Telephone: 415-555-1212
Owner/Operator Telephone Ext: Not reported

Direction Distance

**EDR ID Number** Elevation Site Database(s) **EPA ID Number** 

# SIERRA ONE HOUR CLEANERS (Continued)

1000368640

Owner/Operator Fax: Not reported Owner/Operator Email: Not reported

Historic Generators:

Receive Date: 19870715

SIERRA ONE HOUR CLEANERS Handler Name:

Federal Waste Generator Description: **Small Quantity Generator** 

State District Owner: CA Large Quantity Handler of Universal Waste: No Recognized Trader Importer: No Recognized Trader Exporter: No Spent Lead Acid Battery Importer: Nο Spent Lead Acid Battery Exporter: No Current Record: Yes

Non Storage Recycler Activity: Not reported Electronic Manifest Broker: Not reported

List of NAICS Codes and Descriptions:

NAICS Code: 81232

NAICS Description: DRYCLEANING AND LAUNDRY SERVICES (EXCEPT COIN-OPERATED)

Facility Has Received Notices of Violations:

Violations: No Violations Found

**Evaluation Action Summary:** 

Evaluations: No Evaluations Found

FINDS:

Registry ID: 110002776844

Click Here:

Environmental Interest/Information System:

California Hazardous Waste Tracking System - Datamart (HWTS-DATAMART) provides California with information on hazardous waste shipments for generators, transporters, and treatment, storage, and disposal facilities.

RCRAInfo is a national information system that supports the Resource Conservation and Recovery Act (RCRA) program through the tracking of events and activities related to facilities that generate, transport, and treat, store, or dispose of hazardous waste. RCRAInfo allows RCRA program staff to track the notification, permit, compliance, and

corrective action activities required under RCRA.

STATE MASTER

Click this hyperlink while viewing on your computer to access additional FINDS: detail in the EDR Site Report.

ECHO:

Envid: 1000368640 Registry ID: 110002776844

DFR URL: http://echo.epa.gov/detailed-facility-report?fid=110002776844

SIERRA ONE HOUR CLEANERS Name:

Address: 8260 SIERRA AVE City, State, Zip: FONTANA, CA 92335

Direction Distance

**EDR ID Number** Elevation Site Database(s) **EPA ID Number** 

### SIERRA ONE HOUR CLEANERS (Continued)

1000368640

DRYCLEANERS:

SIERRA ONE HOUR CLEANERS Name:

Address: 8260 SIERRA AVE City,State,Zip: FONTANA, CA 923350000

EPA Id: CAD982014995

NAICS Code: 81232

NAICS Description: Drycleaning and Laundry Services (except Coin-Operated)

SIC Code:

SIC Description: Power Laundries, Family and Commercial

Create Date: 06/17/1988 Facility Active: Yes Inactive Date: Not reported Facility Addr2: Not reported JANICE J LEE Owner Name: Owner Address: 8260 SIERRA AVE Owner Address 2: Not reported 9098233064 Owner Telephone: Contact Name: JANICE J LEE Contact Address: 8260 SIERRA AVE Contact Address 2: Not reported Contact Telephone: 9098233064

Contact Fax:

Mailing Name: Not reported 8260 SIERRA AVE Mailing Address 1: Mailing Address 2: Not reported Mailing City: **FONTANA** Mailing State: CA

Mailing Zip: 923353527

Owner Fax: 0 Region Code: 4

Latitude: 34.103696 Longitude: -117.43581

DRYCLEAN SOUTH COAST:

SIERRA ONE HOUR CLEANERS Name:

Address: 8260 SIERRA AVE City, State, Zip: FONTANA, CA 92335

Facility ID: 58628 Application Number: 161590 Permit Number: D01900 Status:

Representative Name: DAE JAE JO Representative Telephone: 714 8233064 Permit Status: **INACTIVE BCAT Number:** 000234

**BCAT Description:** DRY CLEANING EQUIP PERCHLOROETHYLENE

**CCAT Number:** 

ADSORBER (DRY CLEANING) REGENERATIVE **CCAT Description:** 

**UTM East:** 459.79400635 3773.5490723 UTM North: Application Date: 10/07/1987 08/12/1988 PO Issue Date: NAICS Code: 812320 SIC Code: 7216

Name: SIERRA ONE HOUR CLEANERS

Direction Distance

Elevation Site Database(s) EPA ID Number

# SIERRA ONE HOUR CLEANERS (Continued)

1000368640

**EDR ID Number** 

Address: 8260 SIERRA AVE City,State,Zip: FONTANA, CA 92335

 Facility ID:
 58628

 Application Number:
 306605

 Permit Number:
 D94656

 Status:
 S

Representative Name: DAE JAE JO
Representative Telephone: 714 8233064
Permit Status: INACTIVE
BCAT Number: 000601

BCAT Description: DRY CLEANING, DRY-TO-DRY NON-VENT, PERC

CCAT Number: 04

CCAT Description: VAPOR RECOVERY UNIT COMPRESS & CONDENSE

UTM East: 459.79400635
UTM North: 3773.5490723
Application Date: 08/11/1995
PO Issue Date: 11/29/1995
NAICS Code: 812320
SIC Code: 7216

Name: SIERRA ONE HOUR CLEANERS

Address: 8260 SIERRA AVE City, State, Zip: FONTANA, CA 92335

 Facility ID:
 58628

 Application Number:
 405998

 Permit Number:
 F54680

 Status:
 S

Representative Name:

Representative Telephone:

Permit Status:

BCAT Number:

DAE JAE JO
714 8233064

INACTIVE
000603

BCAT Description: DRY CLEANING, DRY-TO-DRY NV, W/ SIC, PERC

CCAT Number: 04

CCAT Description: VAPOR RECOVERY UNIT COMPRESS & CONDENSE

UTM East: 459.79400635
UTM North: 3773.5490723
Application Date: 08/27/2002
PO Issue Date: 08/31/2002
NAICS Code: 812320
SIC Code: 7216

Name: SIERRA ONE HOUR CLEANERS

Address: 8260 SIERRA AVE
City, State, Zip: FONTANA, CA 92335

 Facility ID:
 7100

 Application Number:
 C41248

 Permit Number:
 M26357

 Status:
 O

Representative Name:
Representative Telephone:
Permit Status:
BCAT Number:
Not reported
INACTIVE
000234

BCAT Description: DRY CLEANING EQUIP PERCHLOROETHYLENE

CCAT Number: Not reported CCAT Description: Not reported

UTM East: 0 UTM North: 0

Direction Distance

Elevation Site Database(s) EPA ID Number

# SIERRA ONE HOUR CLEANERS (Continued)

1000368640

**EDR ID Number** 

Application Date: 12/31/9999
PO Issue Date: 09/15/1982
NAICS Code: Not reported
SIC Code: 7216

EMI:

Name: SIERRA ONE HOUR CLEANERS, DAE

Address: 8260 SIERRA AV

City, State, Zip: FONTANA, CA 923350000

 Year:
 1990

 County Code:
 36

 Air Basin:
 SC

 Facility ID:
 58628

 Air District Name:
 SC

 SIC Code:
 7216

Air District Name: SOUTH COAST AQMD

Community Health Air Pollution Info System: Not reported Consolidated Emission Reporting Rule: Not reported

Total Organic Hydrocarbon Gases Tons/Yr: 2
Reactive Organic Gases Tons/Yr: 0
Carbon Monoxide Emissions Tons/Yr: 0
NOX - Oxides of Nitrogen Tons/Yr: 0
SOX - Oxides of Sulphur Tons/Yr: 0
Particulate Matter Tons/Yr: 0
Part. Matter 10 Micrometers and Smllr Tons/Yr:0

HAZNET:

Name: SIERRA ONE HOUR CLEANERS

Address: 8260 SIERRA AVE Address 2: Not reported

City, State, Zip: FONTANA, CA 923350000

Contact: JANICE J LEE
Telephone: 9098233064
Mailing Name: Not reported
Mailing Address: 8260 SIERRA AVE

Year: 2005

 Gepaid:
 CAD982014995

 TSD EPA ID:
 CAT000613893

CA Waste Code: 741 - Liquids with halogenated organic compounds >= 1,000 Mg./L

Disposal Method: H01 - Transfer Station

Tons: 0.175

Year: 2004

 Gepaid:
 CAD982014995

 TSD EPA ID:
 CAT000613893

CA Waste Code: 741 - Liquids with halogenated organic compounds >= 1,000 Mg./L

Disposal Method: H01 - Transfer Station

Tons: 0.1

Year: 2001

 Gepaid:
 CAD982014995

 TSD EPA ID:
 CAD008302903

CA Waste Code: 211 - Halogenated solvents (chloroforms, methyl chloride,

perchloroethylene, etc)

Disposal Method:

Direction Distance

Elevation Site Database(s) EPA ID Number

# SIERRA ONE HOUR CLEANERS (Continued)

1000368640

**EDR ID Number** 

Tons: 0

Year: 2001

 Gepaid:
 CAD982014995

 TSD EPA ID:
 CAD008302903

CA Waste Code: 211 - Halogenated solvents (chloroforms, methyl chloride,

perchloroethylene, etc)

Disposal Method: H01 - Transfer Station

Tons: 0.08

Year: 1999

 Gepaid:
 CAD982014995

 TSD EPA ID:
 CAD981397417

CA Waste Code: 211 - Halogenated solvents (chloroforms, methyl chloride,

perchloroethylene, etc)

Disposal Method: R01 - Recycler

Tons: 0.2941

Year: 1997

 Gepaid:
 CAD982014995

 TSD EPA ID:
 CAD981397417

CA Waste Code: 211 - Halogenated solvents (chloroforms, methyl chloride,

perchloroethylene, etc)

Disposal Method: R01 - Recycler

Tons: 0.2941

Year: 1995

Gepaid: CAD982014995 TSD EPA ID: CAD981397417

CA Waste Code: 211 - Halogenated solvents (chloroforms, methyl chloride,

perchloroethylene, etc)

Disposal Method:

Tons: 0.3983

Year: 1995

 Gepaid:
 CAD982014995

 TSD EPA ID:
 CAD981397417

CA Waste Code: 211 - Halogenated solvents (chloroforms, methyl chloride,

perchloroethylene, etc)

Disposal Method: R01 - Recycler

Tons: 0.4214

Year: 1995

 Gepaid:
 CAD982014995

 TSD EPA ID:
 CAD981397417

CA Waste Code: -

Disposal Method: R01 - Recycler

Tons:

Additional Info:

Year: 1997

Gen EPA ID: CAD982014995

Shipment Date: 19970630

Creation Date: 12/4/1997 0:00:00

Receipt Date: 19970701

Direction Distance

Elevation Site Database(s) **EPA ID Number** 

# SIERRA ONE HOUR CLEANERS (Continued)

1000368640

**EDR ID Number** 

Manifest ID: 96741229 CAD981414386 Trans EPA ID: Trans Name: Not reported Trans 2 EPA ID: Not reported Trans 2 Name: Not reported CAD981397417 TSDF EPA ID: Not reported Trans Name: TSDF Alt EPA ID: Not reported TSDF Alt Name: Not reported

Waste Code Description: 211 - Halogenated solvents (chloroform, methyl chloride,

perchloroethylene, etc.

RCRA Code: F002 Meth Code: R01 - Recycler Quantity Tons: 0.0834 Waste Quantity: 20 Quantity Unit: G

Additional Code 1: Not reported Additional Code 2: Not reported Additional Code 3: Not reported Additional Code 4: Not reported Additional Code 5: Not reported

Shipment Date: 19970630 Creation Date: 12/4/1997 0:00:00 Receipt Date: 19970701 Manifest ID: 96741229 Trans EPA ID: CAD981414386 Trans Name: Not reported Trans 2 EPA ID: Not reported Trans 2 Name: Not reported TSDF EPA ID: CAD981397417 Trans Name: Not reported TSDF Alt EPA ID: Not reported

Not reported 211 - Halogenated solvents (chloroform, methyl chloride, Waste Code Description:

perchloroethylene, etc.

RCRA Code: F002 Meth Code: R01 - Recycler **Quantity Tons:** 0.2107 Waste Quantity: 0.25 Quantity Unit:

Additional Code 1: Not reported Additional Code 2: Not reported Additional Code 3: Not reported Additional Code 4: Not reported Additional Code 5: Not reported

Additional Info:

TSDF Alt Name:

2004 Year:

Gen EPA ID: CAD982014995

Shipment Date: 20041227

Creation Date: 3/13/2007 18:30:13

Receipt Date: 20041231 Manifest ID: 24120875 Trans EPA ID: TXR000050930

SAFETY-KLEEN SYSTEMS INC Trans Name:

Direction Distance

**EDR ID Number** Elevation Site Database(s) **EPA ID Number** 

#### SIERRA ONE HOUR CLEANERS (Continued)

1000368640

Trans 2 EPA ID: Not reported Not reported Trans 2 Name: TSDF EPA ID: CAT000613893

Trans Name: SAFETY-KLEEN SYSTEMS INC

TSDF Alt EPA ID: CAT000613893 TSDF Alt Name: Not reported

741 - Liquids with halogenated organic compounds > 1000 mg/l Waste Code Description:

RCRA Code: F002

Meth Code: H01 - Transfer Station

Quantity Tons: 0.1 Waste Quantity: 200 Quantity Unit:

Additional Code 1: Not reported Additional Code 2: Not reported Additional Code 3: Not reported Additional Code 4: Not reported Additional Code 5: Not reported

Additional Info:

Year: 2001

Gen EPA ID: CAD982014995

Shipment Date: 20010108 4/9/2001 0:00:00 Creation Date: Receipt Date: 20010111 Manifest ID: 20589573 Trans EPA ID: CAD983657719 Trans Name: Not reported Trans 2 EPA ID: Not reported Not reported Trans 2 Name: TSDF EPA ID: CAD008302903 Trans Name: Not reported TSDF Alt EPA ID: CAD008302903 TSDF Alt Name: Not reported

211 - Halogenated solvents (chloroform, methyl chloride, Waste Code Description:

perchloroethylene, etc.

RCRA Code:

Meth Code: - Not reported

Quantity Tons: 0 Waste Quantity: 0

Quantity Unit: Not reported Additional Code 1: Not reported Additional Code 2: Not reported Additional Code 3: Not reported Additional Code 4: Not reported Additional Code 5: Not reported

Shipment Date: 20010108 Creation Date: 4/9/2001 0:00:00 Receipt Date: 20010111 Manifest ID: 20589573 Trans EPA ID: CAD983657719 Trans Name: Not reported Trans 2 EPA ID: Not reported Trans 2 Name: Not reported TSDF EPA ID: CAD008302903 Trans Name: Not reported

Distance

Elevation Site Database(s) **EPA ID Number** 

#### SIERRA ONE HOUR CLEANERS (Continued)

1000368640

**EDR ID Number** 

TSDF Alt EPA ID: CAD008302903 TSDF Alt Name: Not reported

Waste Code Description: 211 - Halogenated solvents (chloroform, methyl chloride,

perchloroethylene, etc.

RCRA Code: F002

H01 - Transfer Station Meth Code:

Quantity Tons: 0.08 Waste Quantity: 160 Quantity Unit:

Additional Code 1: Not reported Additional Code 2: Not reported Additional Code 3: Not reported Additional Code 4: Not reported Additional Code 5: Not reported

Additional Info:

TSDF Alt Name:

Year: 1995

Gen EPA ID: CAD982014995

Shipment Date: 19951003 Creation Date: 7/26/1996 0:00:00 Receipt Date: 19951005 Manifest ID: 95944164 Trans EPA ID: CAD981414386 Trans Name: Not reported Not reported Trans 2 EPA ID: Not reported Trans 2 Name: TSDF EPA ID: CAD981397417 Trans Name: Not reported TSDF Alt EPA ID: Not reported

Not reported Waste Code Description: 211 - Halogenated solvents (chloroform, methyl chloride,

perchloroethylene, etc.

RCRA Code: F002

R01 - Recycler Meth Code:

Quantity Tons: 0

Waste Quantity:

**Quantity Unit:** Not reported Not reported Additional Code 1: Additional Code 2: Not reported Additional Code 3: Not reported Additional Code 4: Not reported Additional Code 5: Not reported

Shipment Date: 19951003 7/26/1996 0:00:00 Creation Date: Receipt Date: 19951005 Manifest ID: 95944164 CAD981414386 Trans EPA ID: Trans Name: Not reported Not reported Trans 2 EPA ID: Trans 2 Name: Not reported TSDF EPA ID: CAD981397417 Not reported Trans Name: TSDF Alt EPA ID: Not reported TSDF Alt Name: Not reported

Waste Code Description: 211 - Halogenated solvents (chloroform, methyl chloride,

Distance

**EDR ID Number** Elevation Site Database(s) **EPA ID Number** 

# SIERRA ONE HOUR CLEANERS (Continued)

1000368640

perchloroethylene, etc.

RCRA Code: F002 Meth Code: R01 - Recycler **Quantity Tons:** 0.2107 Waste Quantity: 0.25 **Quantity Unit:** 

Additional Code 1: Not reported Additional Code 2: Not reported Additional Code 3: Not reported Additional Code 4: Not reported Additional Code 5: Not reported

Shipment Date: 19950606

Creation Date: 10/24/1995 0:00:00 Receipt Date: Not reported Manifest ID: 95661651 Trans EPA ID: CAD981414386 Trans Name: Not reported Trans 2 EPA ID: Not reported Trans 2 Name: Not reported TSDF EPA ID: CAD981397417 Trans Name: Not reported TSDF Alt EPA ID: Not reported TSDF Alt Name: Not reported

Waste Code Description: 211 - Halogenated solvents (chloroform, methyl chloride,

perchloroethylene, etc.

RCRA Code: F002 Meth Code: - Not reported 0.2107 Quantity Tons: Waste Quantity: 0.25 Quantity Unit:

Additional Code 1: Not reported Additional Code 2: Not reported Additional Code 3: Not reported Not reported Additional Code 4: Additional Code 5: Not reported

Shipment Date: 19950606

10/24/1995 0:00:00 Creation Date: Receipt Date: Not reported Manifest ID: 95661651 Trans EPA ID: CAD981414386 Trans Name: Not reported Trans 2 EPA ID: Not reported Not reported Trans 2 Name: TSDF EPA ID: CAD981397417 Trans Name: Not reported TSDF Alt EPA ID: Not reported TSDF Alt Name: Not reported

Waste Code Description: 211 - Halogenated solvents (chloroform, methyl chloride,

perchloroethylene, etc.

RCRA Code: F002 Meth Code: - Not reported Quantity Tons: 0.1876 Waste Quantity: 45 Quantity Unit: G

Additional Code 1: Not reported

Distance

**EDR ID Number** Elevation Site Database(s) **EPA ID Number** 

#### SIERRA ONE HOUR CLEANERS (Continued)

1000368640

Additional Code 2: Not reported Not reported Additional Code 3: Additional Code 4: Not reported Additional Code 5: Not reported

Shipment Date: 19950308 Creation Date: 4/2/1996 0:00:00 Receipt Date: 19950309 Manifest ID: 95218581 Trans EPA ID: CAD981414386 Trans Name: Not reported Trans 2 EPA ID: Not reported Trans 2 Name: Not reported TSDF EPA ID: CAD981397417 Trans Name: Not reported TSDF Alt EPA ID: CAD981397417 TSDF Alt Name: Not reported Waste Code Description: - Not reported RCRA Code: Not reported Meth Code: R01 - Recycler

Quantity Tons: 0 Waste Quantity: 0

Quantity Unit: Not reported Additional Code 1: Not reported Additional Code 2: Not reported Additional Code 3: Not reported Additional Code 4: Not reported Additional Code 5: Not reported

Shipment Date: 19950308 Creation Date: 4/2/1996 0:00:00 Receipt Date: 19950309 Manifest ID: 95218581 Trans EPA ID: CAD981414386 Trans Name: Not reported Not reported Trans 2 EPA ID: Trans 2 Name: Not reported TSDF EPA ID: CAD981397417 Trans Name: Not reported TSDF Alt EPA ID: CAD981397417 TSDF Alt Name: Not reported

Waste Code Description: 211 - Halogenated solvents (chloroform, methyl chloride,

perchloroethylene, etc.

RCRA Code: F002

Meth Code: R01 - Recycler 0.2107 Quantity Tons: Waste Quantity: 0.25 Quantity Unit:

Additional Code 1: Not reported Additional Code 2: Not reported Additional Code 3: Not reported Additional Code 4: Not reported Not reported Additional Code 5:

Additional Info:

Year: 1999

Gen EPA ID: CAD982014995

Direction Distance Elevation

Elevation Site Database(s) EPA ID Number

# SIERRA ONE HOUR CLEANERS (Continued)

1000368640

**EDR ID Number** 

Shipment Date: 19990420 9/1/1999 0:00:00 Creation Date: Receipt Date: 19990422 Manifest ID: 99176987 Trans EPA ID: CAD981414386 Trans Name: Not reported Trans 2 EPA ID: Not reported Trans 2 Name: Not reported TSDF EPA ID: CAD981397417 Trans Name: Not reported CAD981397417 TSDF Alt EPA ID: TSDF Alt Name: Not reported

Waste Code Description: 211 - Halogenated solvents (chloroform, methyl chloride,

perchloroethylene, etc.

RCRA Code: F002 Meth Code: R01 - Recycler Quantity Tons: 0.0834

Waste Quantity: 20
Quantity Unit: G

Additional Code 1: Not reported Additional Code 2: Not reported Additional Code 3: Not reported Additional Code 4: Not reported Additional Code 5: Not reported

Shipment Date: 19990420 Creation Date: 9/1/1999 0:00:00 Receipt Date: 19990422 Manifest ID: 99176987 CAD981414386 Trans EPA ID: Not reported Trans Name: Trans 2 EPA ID: Not reported Trans 2 Name: Not reported CAD981397417 TSDF EPA ID: Not reported Trans Name: TSDF Alt EPA ID: CAD981397417 TSDF Alt Name: Not reported

Waste Code Description: 211 - Halogenated solvents (chloroform, methyl chloride,

perchloroethylene, etc.

RCRA Code: F002

Meth Code:R01 - RecyclerQuantity Tons:0.2107Waste Quantity:0.25Quantity Unit:Y

Additional Code 1: Not reported Additional Code 2: Not reported Additional Code 3: Not reported Additional Code 4: Not reported Additional Code 5: Not reported Not reported

Additional Info:

Year: 2005

Gen EPA ID: CAD982014995

Shipment Date: 20050826

Creation Date: 4/13/2006 18:47:49

Receipt Date: 20050902

Direction Distance

**EDR ID Number** Elevation Site Database(s) **EPA ID Number** 

# SIERRA ONE HOUR CLEANERS (Continued)

1000368640

Manifest ID: 24371554 TXR000050930 Trans EPA ID:

Trans Name: SAFETY-KLEEN SYSTEMS INC

Trans 2 EPA ID: Not reported Trans 2 Name: Not reported TSDF EPA ID: CAT000613893

SAFETY-KLEEN SYSTEMS INC Trans Name:

TSDF Alt EPA ID: CAT000613893 TSDF Alt Name: Not reported

Waste Code Description: 741 - Liquids with halogenated organic compounds > 1000 mg/l

RCRA Code: F002

Meth Code: H01 - Transfer Station

Quantity Tons: 0.05 Waste Quantity: 100 Quantity Unit:

Additional Code 1: Not reported Additional Code 2: Not reported Additional Code 3: Not reported Additional Code 4: Not reported Not reported Additional Code 5:

Shipment Date: 20050328

Creation Date: 7/21/2005 18:31:13

Receipt Date: 20050331 Manifest ID: 24263050 Trans EPA ID: TXR000050930

Trans Name: SAFETY-KLEEN SYSTEMS INC

Trans 2 EPA ID: Not reported Trans 2 Name: Not reported TSDF EPA ID: CAT000613893

SAFETY-KLEEN SYSTEMS INC Trans Name:

TSDF Alt EPA ID: CAT000613893 TSDF Alt Name: Not reported

Waste Code Description: 741 - Liquids with halogenated organic compounds > 1000 mg/l

F002 RCRA Code:

Meth Code: H01 - Transfer Station

**Quantity Tons:** 0.125 Waste Quantity: 250 **Quantity Unit:** 

Additional Code 1: Not reported Additional Code 2: Not reported Additional Code 3: Not reported Additional Code 4: Not reported Additional Code 5: Not reported

San Bern. Co. Permit:

SIERRA ONE HOUR CLEANERS Name:

8260 SIERRA AVE Address: FONTANA, CA 92335 City,State,Zip: Region: SAN BERNARDINO Facility ID: FA0006179

Owner: LEE, PAUL Permit Number: PT0001301

Permit Category: HAZARDOUS MATERIALS 1-3 CHEMICALS

Facility Status: **INACTIVE** Expiration Date: 04/30/2021

Direction Distance

Elevation Site Database(s) EPA ID Number

# SIERRA ONE HOUR CLEANERS (Continued)

1000368640

**EDR ID Number** 

Name: SIERRA ONE HOUR CLEANERS

Address: 8260 SIERRA AVE
City,State,Zip: FONTANA, CA 92335
Region: SAN BERNARDINO

Facility ID: FA0006179
Owner: LEE, PAUL
Permit Number: PT0001302

Permit Category: CONDITIONALLY EXEMPT SM QTY GENERATOR

Facility Status: INACTIVE Expiration Date: 04/30/2021

HWTS:

Name: SIERRA ONE HOUR CLEANERS

Address: 8260 SIERRA AVE
Address 2: Not reported

FONTANA, CA 92335 City,State,Zip: EPA ID: CAD982014995 Inactive Date: 06/30/2021 Create Date: 06/17/1988 Last Act Date: Not reported Mailing Name: Not reported Mailing Address: 8260 SIERRA AVE Mailing Address 2: Not reported

Mailing City, State, Zip: FONTANA, CA 923353527

Owner Name: JANICE J LEE
Owner Address: 8260 SIERRA AVE
Owner Address 2: Not reported

Owner City, State, Zip: FONTANA, CA 923353527

Contact Name: JANICE J LEE
Contact Address: 8260 SIERRA AVE
Contact Address 2: Not reported

City, State, Zip: FONTANA, CA 92335

Facility Status: Inactive
Facility Type: PERMANENT
Category: FEDERAL
Latitude: 34.103696
Longitude: -117.43581

NAICS:

EPA ID: CAD982014995

Create Date: 2002-12-03 15:25:10.000

NAICS Code: 81232

NAICS Description: Drycleaning and Laundry Services (except Coin-Operated)

Issued EPA ID Date: 1988-06-17 00:00:00

Inactive Date: Not reported

Facility Name: SIERRA ONE HOUR CLEANERS

Facility Address: 8260 SIERRA AVE
Facility Address 2: Not reported
Facility City: FONTANA
Facility County: Not reported
Facility State: CA
Facility Zip: 923350000

Direction Distance

Distance EDR ID Number Elevation Site EDR ID Number Database(s) EPA ID Number

D12 SIERRA CLEANERS, PAUL C LEE DBA DRYCLEANERS S121695378

N/A

NW 8260 SIERRA AVE 1/8-1/4 FONTANA, CA 92335

0.138 mi.

729 ft. Site 4 of 4 in cluster D

Relative: DRYCLEAN SOUTH COAST:

 Higher
 Name:
 SIERRA CLEANERS, PAUL C LEE DBA

 Actual:
 Address:
 8260 SIERRA AVE

Actual: Address: 8260 SIERRA AVE
1302 ft. City, State, Zip: FONTANA, CA 92335

Facility ID: 139176
Application Number: 424068
Permit Number: F66870
Status: A
Representative Name: PAUL LEE

Representative Name: PAUL LEE
Representative Telephone: 909 8233064
Permit Status: INACTIVE
BCAT Number: 000603

BCAT Description: DRY CLEANING, DRY-TO-DRY NV, W/ SIC, PERC

**CCAT Number:** Not reported **CCAT Description:** Not reported 459.79400635 UTM East: UTM North: 3773.5490723 Application Date: 02/12/2004 PO Issue Date: 03/09/2004 NAICS Code: 812320 SIC Code: 7216

Name: SIERRA CLEANERS, PAUL C LEE DBA

Address: 8260 SIERRA AVE City,State,Zip: FONTANA, CA 92335

 Facility ID:
 139176

 Application Number:
 468897

 Permit Number:
 F90278

 Status:
 A

Representative Name: PAUL LEE
Representative Telephone: 909 8233064
Permit Status: INACTIVE
BCAT Number: 000603

BCAT Description: DRY CLEANING, DRY-TO-DRY NV, W/SIC, PERC

**CCAT Number:** Not reported CCAT Description: Not reported 459.79400635 **UTM East: UTM North:** 3773.5490723 Application Date: 04/24/2007 PO Issue Date: 05/31/2007 NAICS Code: 812320 SIC Code: 7216

 13
 VANESSA SOTO
 RCRA NonGen / NLR
 1026478688

 North
 8193 WHEELER AVE
 CAC003084589

North 8193 WHEELER AVE 1/8-1/4 FONTANA, CA 92335

0.179 mi. 947 ft.

Relative: RCRA NonGen / NLR:

**Higher** Date Form Received by Agency: 20200918

Actual: VANESSA SOTO

1311 ft.Handler Address:8193 WHEELER AVEHandler City, State, Zip:FONTANA, CA 92335

Map ID MAP FINDINGS
Direction

Distance Elevation Site

on Site Database(s) EPA ID Number

**VANESSA SOTO (Continued)** 

1026478688

**EDR ID Number** 

EPA ID: CAC003084589
Contact Name: VANESSA SOTO
Contact Address: 8193 WHEELER AVE
Contact City, State, Zip: FONTANA, CA 92335
Contact Telephone: 909-440-3338
Contact Fax: Not reported

Contact Email: FAVILA@BURNS-ENVIRO.COM

Contact Title: Not reported EPA Region: 09

Land Type: Not reported

Federal Waste Generator Description: Not a generator, verified

Non-Notifier: Not reported
Biennial Report Cycle: Not reported
Accessibility: Not reported
Active Site Indicator: Not reported
State District Owner: Not reported
State District: Not reported

Mailing Address:
Mailing City, State, Zip:
Owner Name:

Not reported

Ret Topolited

Not reported

YANE SEA SOTO

Owner Type: Other

Operator Name: VANESSA SOTO

Operator Type: Other Short-Term Generator Activity: No Importer Activity: No Mixed Waste Generator: Nο Transporter Activity: Nο Transfer Facility Activity: No Recycler Activity with Storage: No Small Quantity On-Site Burner Exemption: No Smelting Melting and Refining Furnace Exemption: Nο **Underground Injection Control:** No Off-Site Waste Receipt: No Universal Waste Indicator: No Universal Waste Destination Facility: No Federal Universal Waste: No

Active Site Fed-Reg Treatment Storage and Disposal Facility:
Active Site Converter Treatment storage and Disposal Facility:
Active Site State-Reg Treatment Storage and Disposal Facility:
Not reported
Not reported

Active Site State-Reg Handler: -

Federal Facility Indicator: Not reported

Hazardous Secondary Material Indicator: N

Sub-Part K Indicator: Not reported

Commercial TSD Indicator: No

Treatment Storage and Disposal Type:

2018 GPRA Permit Baseline:

Not on the Baseline

2018 GPRA Renewals Baseline:

Not on the Baseline

Permit Renewals Workload Universe:

Permit Workload Universe:

Permit Progress Universe:

Post-Closure Workload Universe:

Closure Workload Universe:

Not reported
Not reported
Not reported
Not reported

202 GPRA Corrective Action Baseline:

Corrective Action Workload Universe:

No Subject to Corrective Action Universe:

No Non-TSDFs Where RCRA CA has Been Imposed Universe:

No TSDFs Potentially Subject to CA Under 3004 (u)/(v) Universe:

No

Direction Distance

**EDR ID Number** Elevation Site Database(s) **EPA ID Number** 

No

#### **VANESSA SOTO (Continued)**

1026478688

TSDFs Only Subject to CA under Discretionary Auth Universe: No

No NCAPS ranking Corrective Action Priority Ranking:

Environmental Control Indicator: No Institutional Control Indicator: No Human Exposure Controls Indicator: N/A Groundwater Controls Indicator: N/A

Operating TSDF Universe: Not reported Full Enforcement Universe: Not reported

Significant Non-Complier Universe: No Unaddressed Significant Non-Complier Universe: No Addressed Significant Non-Complier Universe: No Significant Non-Complier With a Compliance Schedule Universe: No

Financial Assurance Required: Not reported Handler Date of Last Change: 20200920 Recognized Trader-Importer: No Recognized Trader-Exporter: No Importer of Spent Lead Acid Batteries: No Exporter of Spent Lead Acid Batteries: No Recycler Activity Without Storage: No Manifest Broker: No Sub-Part P Indicator:

Handler - Owner Operator:

Owner/Operator Indicator: Owner

Owner/Operator Name: VANESSA SOTO

Legal Status: Other Date Became Current: Not reported Date Ended Current: Not reported

8193 WHEELER AVE Owner/Operator Address: Owner/Operator City, State, Zip: FONTANA, CA 92335 Owner/Operator Telephone: 909-440-3338

Owner/Operator Telephone Ext: Not reported Owner/Operator Fax: Not reported Owner/Operator Email: Not reported

Owner/Operator Indicator: Operator

Owner/Operator Name: VANESSA SOTO

Legal Status: Other Date Became Current: Not reported Date Ended Current: Not reported

Owner/Operator Address: 8193 WHEELER AVE Owner/Operator City, State, Zip: FONTANA, CA 92335

Owner/Operator Telephone: 909-440-3338 Owner/Operator Telephone Ext: Not reported Owner/Operator Fax: Not reported Owner/Operator Email: Not reported

Historic Generators:

Receive Date: 20200918

Handler Name: VANESSA SOTO

Federal Waste Generator Description: Not a generator, verified

State District Owner: Not reported

Large Quantity Handler of Universal Waste: No Recognized Trader Importer: No Recognized Trader Exporter: No

Direction Distance

**EDR ID Number** Elevation Site Database(s) **EPA ID Number** 

**VANESSA SOTO (Continued)** 1026478688

Spent Lead Acid Battery Importer: No Spent Lead Acid Battery Exporter: No Current Record: Yes

Non Storage Recycler Activity: Not reported Electronic Manifest Broker: Not reported

List of NAICS Codes and Descriptions:

NAICS Code:

NAICS Description: ALL OTHER WASTE MANAGEMENT SERVICES

Facility Has Received Notices of Violations:

Violations: No Violations Found

**Evaluation Action Summary:** 

No Evaluations Found **Evaluations:** 

STATER BROS. MARKETS 005 CERS HAZ WASTE \$109117884 E14

NW 8228 N SIERRA AVE **HAZNET** N/A

1/8-1/4 FONTANA, CA 92335 San Bern. Co. Permit

0.180 mi. **CERS** 949 ft. Site 1 of 2 in cluster E **HWTS** 

Relative: **CERS HAZ WASTE:** 

Higher Name: STATER BROS. MARKETS 005

Address: 8228 N SIERRA AVE Actual: FONTANA, CA 92335 1306 ft. City,State,Zip:

Site ID: 156977 CERS ID: 10052965

CERS Description: Hazardous Waste Generator

HAZNET:

STATER BROTHERS DEVELOPMENT, INC. Name:

Address: 8228 N SIERRA AVENUE

Address 2: Not reported

FONTANA, CA 92335 City,State,Zip: Contact: **CHRIS BOYER** Telephone: 9096202238 Mailing Name: Not reported

Mailing Address: 301 S TIPPECANOE AVENUE

Year: 2016

CAC002880645 Gepaid: TSD EPA ID: CAD009007626

CA Waste Code: 151 - Asbestos containing waste

H132 - Landfill Or Surface Impoundment That Will Be Closed As Disposal Method:

Landfill( To Include On-Site Treatment And/Or Stabilization)

Tons: 9.2

San Bern. Co. Permit:

STATER BROS, MARKETS 005 Name:

Address: 8228 N SIERRA AVE City,State,Zip: FONTANA, CA 92335 SAN BERNARDINO Region:

Direction Distance

Elevation Site Database(s) **EPA ID Number** 

# STATER BROS. MARKETS 005 (Continued)

S109117884

**EDR ID Number** 

Facility ID: FA0011478

STATER BROS. MARKETS Owner:

Permit Number: PT0019881

Permit Category: HAZARDOUS MATERIALS 1-3 CHEMICALS

Facility Status: ACTIVE Expiration Date: 03/31/2022

Name: STATER BROS, MARKETS 005

8228 N SIERRA AVE Address: City,State,Zip: FONTANA, CA 92335 Region: SAN BERNARDINO

FA0011478 Facility ID:

Owner: STATER BROS. MARKETS

Permit Number: PT0024981

Permit Category: CONDITIONALLY EXEMPT SM QTY GENERATOR

Facility Status: ACTIVE Expiration Date: 03/31/2022

CERS:

Name: STATER BROS. MARKETS 005

Address: 8228 N SIERRA AVE City,State,Zip: FONTANA, CA 92335

Site ID: 156977 10052965 CERS ID:

**CERS** Description: Chemical Storage Facilities

Violations:

Site ID: 156977

Site Name: Stater Bros. Markets 005

07-14-2016 Violation Date:

HSC 6.5 Multiple - California Health and Safety Code, Chapter 6.5, Citation:

Section(s) Multiple

Violation Description: Hazardous Waste Generator Program - Operations/Maintenance - General

Violation Notes: Returned to compliance on 07/14/2016. Failure to note accumulation

start date on labels (CCR 66262.34(f)(2))

San Bernardino County Fire Department Violation Division:

HW Violation Program: Violation Source: CERS,

Site ID: 156977

Site Name: Stater Bros. Markets 005

Violation Date: 07-14-2016

Citation: HSC 6.5 Multiple - California Health and Safety Code, Chapter 6.5,

Section(s) Multiple

Hazardous Waste Generator Program - Operations/Maintenance - General Violation Description: Violation Notes:

Returned to compliance on 07/14/2016. Failure to manage hazardous

waste lawfully (CHSC 25154)

Violation Division: San Bernardino County Fire Department

Violation Program: HW Violation Source: CERS, Site ID: 156977

Site Name: Stater Bros. Markets 005

Violation Date: 07-14-2016

Citation: HSC 6.5 Multiple - California Health and Safety Code, Chapter 6.5,

Section(s) Multiple

Violation Description: Hazardous Waste Generator Program - Operations/Maintenance - General

Direction Distance

Elevation Site Database(s) EPA ID Number

# STATER BROS. MARKETS 005 (Continued)

S109117884

**EDR ID Number** 

Violation Notes: Returned to compliance on 07/14/2016. Failure to label hazardous waste

containers (CCR 66262.34(f)(3))

Violation Division: San Bernardino County Fire Department

Violation Program: HW Violation Source: CERS,

Site ID: 156977

Site Name: Stater Bros. Markets 005

Violation Date: 08-26-2019

Citation: 22 CCR 12 66262.34(f) - California Code of Regulations, Title 22,

Chapter 12, Section(s) 66262.34(f)

Violation Description: Failure to properly label hazardous waste accumulation containers and

portable tanks with the following requirements: "Hazardous Waste",

name and address of the generator, physical and chemical

characteristics of the Hazardous Waste, and starting accumulation

date.

Violation Notes: Returned to compliance on 08/26/2019. OBSERVATION: Observed (2)

5-gallon containers of toxic waste without hazardous waste labels.

CORRECTED ON SITE: Mr. Aaron Mosher placed complete hazardous waste

labels on each container of toxic waste.

Violation Division: San Bernardino County Fire Department

Violation Program: HW
Violation Source: CERS,

Evaluation:

Eval General Type: Compliance Evaluation Inspection

Eval Date: 07-14-2016

Violations Found: No

Eval Type: Routine done by local agency

Eval Notes: Routine inspection

Eval Division: San Bernardino County Fire Department

Eval Program: HMRRP Eval Source: CERS,

Eval General Type: Compliance Evaluation Inspection

Eval Date: 07-14-2016

Violations Found: Ye

Eval Type: Routine done by local agency

Eval Notes: Routine inspection

Eval Division: San Bernardino County Fire Department

Eval Program: HW Eval Source: CERS,

Eval General Type: Compliance Evaluation Inspection

Eval Date: 08-26-2019

Violations Found: No

Eval Type: Routine done by local agency

Eval Notes: Not reported

Eval Division: San Bernardino County Fire Department

Eval Program: HMRRP Eval Source: CERS,

Eval General Type: Compliance Evaluation Inspection

Eval Date: 08-26-2019 Violations Found: Yes

Eval Type: Routine done by local agency

Eval Notes: Not reported

Direction Distance

Elevation Site Database(s) EPA ID Number

# STATER BROS. MARKETS 005 (Continued)

S109117884

**EDR ID Number** 

Eval Division: San Bernardino County Fire Department

Eval Program: HW Eval Source: CERS,

**Enforcement Action:** 

Site ID: 156977

Site Name: Stater Bros. Markets 005 Site Address: 8228 N SIERRA AVE

 Site City:
 FONTANA

 Site Zip:
 92335

 Enf Action Date:
 07-14-2016

Enf Action Type: Notice of Violation (Unified Program)

Enf Action Description: Notice of Violation Issued by the Inspector at the Time of Inspection

Enf Action Notes: Not reported

Enf Action Division: San Bernardino County Fire Department

Enf Action Program: HW Enf Action Source: CERS,

Affiliation:

Affiliation Type Desc: **Document Preparer** Entity Name: Arianna Nunez **Entity Title:** Not reported Affiliation Address: Not reported Not reported Affiliation City: Affiliation State: Not reported Affiliation Country: Not reported Affiliation Zip: Not reported

Affiliation Phone: ,

Affiliation Type Desc: Facility Mailing Address
Entity Name: Mailing Address
Entity Title: Not reported
Affiliation Address: 8228 N. Sierra Ave.

Affiliation City: Fontana
Affiliation State: CA

Affiliation Country: Not reported
Affiliation Zip: 92335
Affiliation Phone: ,

Affiliation Type Desc: Identification Signer Entity Name: Giovanna Moreno

Entity Title: Environmental Health and Safety Manager

Affiliation Address: Not reported
Affiliation City: Not reported
Affiliation State: Not reported
Affiliation Country: Not reported
Affiliation Zip: Not reported

Affiliation Phone: ,

Affiliation Type Desc:
Entity Name:
Entity Title:
Affiliation Address:
Affiliation City:

Legal Owner
Stater Bros. Markets
Not reported
PO BOX 150
SAN BERNARDINO

Affiliation State: CA

Affiliation Country: United States

Direction Distance Elevation

ance EDR ID Number vation Site Database(s) EPA ID Number

#### STATER BROS. MARKETS 005 (Continued)

S109117884

Affiliation Zip: 92402

Affiliation Phone: (909) 733-5000,

Affiliation Type Desc: Operator

Entity Name: Stater Bros. Markets 005

Entity Title: Not reported
Affiliation Address: Not reported
Affiliation City: Not reported
Affiliation State: Not reported
Affiliation Country: Not reported
Affiliation Zip: Not reported
Affiliation Phone: (909) 733-5000,

Affiliation Type Desc: Parent Corporation
Entity Name: Stater Bros. Markets

Entity Title: Not reported
Affiliation Address: Not reported
Affiliation City: Not reported
Affiliation State: Not reported
Affiliation Country: Not reported
Affiliation Zip: Not reported

Affiliation Phone:

Affiliation Type Desc: CUPA District

Entity Name: San Bernardino County Fire

Entity Title: Not reported
Affiliation Address: 620 South E Street
Affiliation City: San Bernardino

Affiliation State: CA

Affiliation Country: Not reported
Affiliation Zip: 92415-0153
Affiliation Phone: (909) 386-8401,

Affiliation Type Desc:
Entity Name:
Entity Title:
Affiliation Address:
Affiliation City:
Environmental Contact
Giovanna Moreno
Not reported
P.O. Box 150
SAN BERNARDINO

Affiliation State: CA

Affiliation Country: Not reported Affiliation Zip: 92402
Affiliation Phone: .

Affiliation Type Desc: Property Owner
Entity Name: Stater Bros. Markets
Entity Title: Not reported

Affiliation Address: P.O. Box 150
Affiliation City: San Bernardino

Affiliation State: CA

Affiliation Country: United States
Affiliation Zip: 92402
Affiliation Phone: (909) 733-5000,

HWTS:

Name: STATER BROTHERS DEVELOPMENT, INC.

Address: 8228 N SIERRA AVENUE

Direction Distance

**EDR ID Number** Elevation Site Database(s) **EPA ID Number** 

# STATER BROS. MARKETS 005 (Continued)

S109117884

Address 2: Not reported

FONTANA, CA 92335 City,State,Zip: CAC002880645 EPA ID: Inactive Date: 01/05/2017 Create Date: 10/05/2016 Last Act Date: Not reported Mailing Name: Not reported

Mailing Address: 301 S TIPPECANOE AVENUE

Mailing Address 2: Not reported

Mailing City, State, Zip: SAN BERNARDINO, CA 92408

STATER BROTHERS DEVELOPMENT, INC. Owner Name:

301 S TIPPECANOE AVENUE Owner Address:

Owner Address 2: Not reported

Owner City, State, Zip: SAN BERNARDINO, CA 92408

Contact Name: **CHRIS BOYER** 

301 S TIPPECANOE AVENUE Contact Address:

Contact Address 2: Not reported

SAN BERNARDINO, CA 92408 City, State, Zip:

Facility Status: Inactive **TEMPORARY** Facility Type: Category: STATE Latitude: -90 Longitude: 180

E15 STATER BROS MARKETS # 5 NO. FONTANA RCRA NonGen / NLR 1024822313

CAL000340274

NW 8228 SIERRA AVE 1/8-1/4 FONTANA, CA 92335

0.180 mi.

949 ft. Site 2 of 2 in cluster E

Relative: RCRA NonGen / NLR:

Higher Date Form Received by Agency: 20090203 STATER BROS MARKETS # 5 NO. FONTANA Handler Name: Actual: Handler Address: 8228 SIERRA AVE 1306 ft.

Handler City, State, Zip: FONTANA, CA 92335-3527 EPA ID: CAL000340274 Contact Name: CHERYL SKALICKY Contact Address: 301 S. TIPPECANOE AVE.

Contact City, State, Zip: SAN BERNARDINO, CA 92408 Contact Telephone: 909-733-5288 Contact Fax: 909-733-4288

Contact Email: CHERYL.SKALICKY@STATERBROS.COM

Contact Title: Not reported EPA Region: 09

Land Type: Not reported

Federal Waste Generator Description: Not a generator, verified

Non-Notifier: Not reported Biennial Report Cycle: Not reported Accessibility: Not reported Active Site Indicator: Handler Activities State District Owner: Not reported State District: Not reported Mailing Address: **PO BOX 150** 

Mailing City, State, Zip: SAN BERNARDINO, CA 92402-0000

Owner Name: STATER BROS MARKETS

Owner Type: Other

Operator Name: CHERYL SKALICKY

Operator Type: Other Map ID MAP FINDINGS
Direction

Distance Elevation Site EDR ID Number

Database(s) EPA ID Number

# STATER BROS MARKETS # 5 NO. FONTANA (Continued)

1024822313

Short-Term Generator Activity: No Importer Activity: No Mixed Waste Generator: Nο Transporter Activity: No Transfer Facility Activity: No Recycler Activity with Storage: No Small Quantity On-Site Burner Exemption: No Smelting Melting and Refining Furnace Exemption: Nο **Underground Injection Control:** No Off-Site Waste Receipt: No Universal Waste Indicator: Yes Universal Waste Destination Facility: Yes Federal Universal Waste: No

Active Site Fed-Reg Treatment Storage and Disposal Facility:
Active Site Converter Treatment storage and Disposal Facility:
Not reported
Not reported
Not reported

Active Site State-Reg Handler:

Federal Facility Indicator: Not reported

Hazardous Secondary Material Indicator: N

Sub-Part K Indicator: Not reported

Commercial TSD Indicator: No Treatment Storage and Disposal Type: Not re

Treatment Storage and Disposal Type:

2018 GPRA Permit Baseline:

2018 GPRA Renewals Baseline:

Permit Renewals Workload Universe:

Not on the Baseline

Not reported

Not reported

Not reported

Not reported

Permit Workload Universe:

Permit Progress Universe:

Post-Closure Workload Universe:

Closure Workload Universe:

Not reported
Not reported
Not reported
Not reported
Not reported
Not reported
No

Corrective Action Workload Universe:

Subject to Corrective Action Universe:

No
Non-TSDFs Where RCRA CA has Been Imposed Universe:

TSDFs Potentially Subject to CA Under 3004 (u)/(v) Universe:

TSDFs Only Subject to CA under Discretionary Auth Universe:

No

Corrective Action Priority Ranking: No NCAPS ranking

Environmental Control Indicator:

Institutional Control Indicator:

Human Exposure Controls Indicator:

No
Groundwater Controls Indicator:

N/A

Operating TSDF Universe:

Full Enforcement Universe:

Not reported
Not reported

Significant Non-Complier Universe: No
Unaddressed Significant Non-Complier Universe: No
Addressed Significant Non-Complier Universe: No
Significant Non-Complier With a Compliance Schedule Universe: No

Financial Assurance Required:
Handler Date of Last Change:
Recognized Trader-Importer:
No
Recognized Trader-Exporter:
No
Importer of Spent Lead Acid Batteries:
No
No
No

Exporter of Spent Lead Acid Batteries: No Recycler Activity Without Storage: No Manifest Broker: No Sub-Part P Indicator: No

Map ID MAP FINDINGS
Direction

Distance

Elevation Site Database(s) EPA ID Number

# STATER BROS MARKETS # 5 NO. FONTANA (Continued)

1024822313

**EDR ID Number** 

Handler - Owner Operator:

Owner/Operator Indicator: Owner

Owner/Operator Name: STATER BROS MARKETS

Legal Status:OtherDate Became Current:Not reportedDate Ended Current:Not reported

Owner/Operator Address: 301 S TIPPECANOE AVE

Owner/Operator City, State, Zip: SAN BERNARDINO, CA 92408-0121

Owner/Operator Telephone: 909-733-5000
Owner/Operator Telephone Ext: Not reported
Owner/Operator Fax: Not reported
Owner/Operator Email: Not reported

Owner/Operator Indicator: Operator

Owner/Operator Name: CHERYL SKALICKY

Legal Status:OtherDate Became Current:Not reportedDate Ended Current:Not reported

Owner/Operator Address: 301 S. TIPPECANOE AVE.
Owner/Operator City, State, Zip: SAN BERNARDINO, CA 92408

Owner/Operator Telephone: 909-733-5288
Owner/Operator Telephone Ext: Not reported
Owner/Operator Fax: Not reported
Owner/Operator Email: Not reported

Historic Generators:

Receive Date: 20090203
Handler Name: STATER BROS MARKETS # 5 NO. FONTANA

Federal Waste Generator Description: Not a generator, verified

State District Owner: Not reported

Large Quantity Handler of Universal Waste: No Recognized Trader Importer: No Recognized Trader Exporter: No Spent Lead Acid Battery Importer: No Spent Lead Acid Battery Exporter: No Current Record: Yes Non Storage Recycler Activity: Not reported Electronic Manifest Broker: Not reported

List of NAICS Codes and Descriptions:

NAICS Code: 45291

NAICS Description: WAREHOUSE CLUBS AND SUPERCENTERS

Facility Has Received Notices of Violations:

Violations: No Violations Found

**Evaluation Action Summary:** 

Evaluations: No Evaluations Found

Direction Distance

Distance EDR ID Number Database(s) EPA ID Number

16 CENTER STAGE THEATRE San Bern. Co. Permit S104573387 SSW 8463 SIERRA AVE N/A

8463 SIERRA AVE FONTANA, CA 92335

1/8-1/4 0.188 mi. 992 ft.

Relative: San Bern. Co. Permit:

Lower Name: CENTER STAGE THEATRE

Actual: Address: 8463 SIERRA AVE
1280 ft. City,State,Zip: FONTANA, CA 92335
Region: SAN BERNARDINO

Facility ID: FA0012486
Owner: CITY OF FONTANA

Permit Number: PT0021799

Permit Category: BULK CO2 AT RETAIL FOOD FACILITIES

Facility Status: INACTIVE Expiration Date: 05/31/2010

\_\_\_\_

F17 FONTANA UNIFIED SCHOOL DIST RCRA-LQG 1000396135
SE 8426 MANGO AVE LUST CAD981631278

1/8-1/4 FONTANA, CA 92335 FINDS 0.189 mi. ECHO 996 ft. Site 1 of 6 in cluster F Cortese

Relative: RCRA-LQG:

LowerDate Form Received by Agency:19870209Actual:Handler Name:FONTANA UNIFIED SCHOOL DIST

1286 ft. Handler Address: 8426 MANGO AVE

Handler City,State,Zip: FONTANA, CA 92335 EPA ID: CAD981631278

Contact Name: ENVIRONMENTAL MANAGER

Contact Address: 8426 MANGO AVE
Contact City, State, Zip: FONTANA, CA 92335
Contact Telephone: 714-350-7412

Contact Telephone: 714-350-7412
Contact Fax: Not reported
Contact Email: Not reported
Contact Title: Not reported
EPA Region: 09
Land Type: Other

Federal Waste Generator Description: Large Quantity Generator

Non-Notifier: Not reported
Biennial Report Cycle: Not reported
Accessibility: Not reported
Active Site Indicator: Handler Activities

State District Owner: CA
State District: 4

Mailing Address: 8426 MANGO AVE Mailing City, State, Zip: FONTANA, CA 92335

Owner Name:FONTANAOwner Type:PrivateOperator Name:Not reportedOperator Type:Not reported

Short-Term Generator Activity: No Importer Activity: No Mixed Waste Generator: No Transporter Activity: No Transfer Facility Activity: No Recycler Activity with Storage: No Small Quantity On-Site Burner Exemption: No Smelting Melting and Refining Furnace Exemption: No

Map ID MAP FINDINGS
Direction

Distance Elevation Site

Database(s)

1000396135

**EDR ID Number** 

**EPA ID Number** 

#### **FONTANA UNIFIED SCHOOL DIST (Continued)**

Underground Injection Control:

Off-Site Waste Receipt:

No
Universal Waste Indicator:

Universal Waste Destination Facility:

No
Federal Universal Waste:

No

Active Site Fed-Reg Treatment Storage and Disposal Facility:
Active Site Converter Treatment storage and Disposal Facility:
Active Site State-Reg Treatment Storage and Disposal Facility:
Active Site State-Reg Handler:

Not reported
Not reported
---

Federal Facility Indicator: Not reported

Hazardous Secondary Material Indicator: N

Sub-Part K Indicator: Not reported

Commercial TSD Indicator: No

Treatment Storage and Disposal Type: Not reported 2018 GPRA Permit Baseline: Not on the Baseline 2018 GPRA Renewals Baseline: Not on the Baseline Permit Renewals Workload Universe: Not reported Permit Workload Universe: Not reported Permit Progress Universe: Not reported Post-Closure Workload Universe: Not reported Closure Workload Universe: Not reported

202 GPRA Corrective Action Baseline:

Corrective Action Workload Universe:

Subject to Corrective Action Universe:

No
Non-TSDFs Where RCRA CA has Been Imposed Universe:

TSDFs Potentially Subject to CA Under 3004 (u)/(v) Universe:

TSDFs Only Subject to CA under Discretionary Auth Universe:

No

Corrective Action Priority Ranking: No NCAPS ranking

Environmental Control Indicator: No
Institutional Control Indicator: No
Human Exposure Controls Indicator: N/A
Groundwater Controls Indicator: N/A

Operating TSDF Universe:

Full Enforcement Universe:

Not reported

Not reported

Significant Non-Complier Universe: No Unaddressed Significant Non-Complier Universe: No Addressed Significant Non-Complier Universe: No Significant Non-Complier With a Compliance Schedule Universe: No

Financial Assurance Required: Not reported Handler Date of Last Change: 20020627 Recognized Trader-Importer: No Recognized Trader-Exporter: No Importer of Spent Lead Acid Batteries: No Exporter of Spent Lead Acid Batteries: No Recycler Activity Without Storage: No Manifest Broker: No Sub-Part P Indicator: No

Handler - Owner Operator:

Owner/Operator Indicator:
Owner/Operator Name:
Legal Status:
Date Became Current:
Date Ended Current:
Owner/Operator Address:
Owner/Operator Address:
Owner/Operator Address:
Owner/Operator Indicator:
FONTANA
Private
Not reported
Not reported
NOT REQUIRED

Owner/Operator City, State, Zip: NOT REQUIRED, ME 99999

Direction Distance

**EDR ID Number** Elevation Site Database(s) **EPA ID Number** 

#### **FONTANA UNIFIED SCHOOL DIST (Continued)**

1000396135

Owner/Operator Telephone: 415-555-1212 Owner/Operator Telephone Ext: Not reported Owner/Operator Fax: Not reported Owner/Operator Email: Not reported

Historic Generators:

19870209 Receive Date: FONTANA UNIFIED SCHOOL DIST Handler Name:

Federal Waste Generator Description: Large Quantity Generator

State District Owner: CA Large Quantity Handler of Universal Waste: No Recognized Trader Importer: No Recognized Trader Exporter: No Spent Lead Acid Battery Importer: No Spent Lead Acid Battery Exporter: No Current Record: Yes Non Storage Recycler Activity: Not reported

Electronic Manifest Broker: Not reported

List of NAICS Codes and Descriptions:

NAICS Codes: No NAICS Codes Found

Facility Has Received Notices of Violations:

Violations: No Violations Found

**Evaluation Action Summary:** 

**Evaluations:** No Evaluations Found

LUST REG 8:

FONTANA UNIFIED SCHOOL DIST. Name:

8426 MANGO AVE Address:

**FONTANA** City:

Region: 8

County: San Bernardino Regional Board: Santa Ana Region Facility Status: Case Closed Case Number: 083600161T Local Case Num: 90178 Case Type: Soil only

Substance: **Unleaded Gasoline** Qty Leaked: Not reported Abate Method: Not reported Cross Street: ARROW Enf Type: Not reported Funding: Not reported Tank Closure How Discovered: How Stopped: Not reported Leak Cause: Structure Failure

Leak Source: Tank Global ID: T0607100020 How Stopped Date: 1/19/1987 2/2/1987 Enter Date: Date Confirmation of Leak Began: 1/19/1987 Date Preliminary Assessment Began: Not reported

Map ID MAP FINDINGS Direction

Distance Elevation

Site Database(s) **EPA ID Number** 

# **FONTANA UNIFIED SCHOOL DIST (Continued)**

1000396135

**EDR ID Number** 

Discover Date: 1/19/1987 **Enforcement Date:** Not reported 8/1/1987 Close Date: Date Prelim Assessment Workplan Submitted: Not reported Date Pollution Characterization Began: 2/4/1987 Date Remediation Plan Submitted: Not reported Date Remedial Action Underway: Not reported Date Post Remedial Action Monitoring: Not reported Enter Date: 2/2/1987 **GW Qualifies:** Not reported Soil Qualifies: Not reported Operator: Not reported Facility Contact: Not reported Interim: Not reported Oversite Program: LUST Latitude: 34.100566 Longitude: -117.4314862 MTBE Date: Not reported Max MTBE GW: Not reported

MTBE Concentration: 0

Max MTBE Soil: Not reported

MTBE Fuel:

MTBE Tested: Site NOT Tested for MTBE.Includes Unknown and Not Analyzed.

MTBE Class:

RS Staff: Staff Initials: RR1

Local Agency Lead Agency: Local Agency: 36000L

Hydr Basin #: UPPER SANTA ANA VALL

Beneficial: Not reported Not reported Priority: Cleanup Fund Id: Not reported Work Suspended: Not reported

Summary: Not reported

FINDS:

Registry ID: 110002730885

Click Here:

Environmental Interest/Information System:

California Hazardous Waste Tracking System - Datamart (HWTS-DATAMART) provides California with information on hazardous waste shipments for generators, transporters, and treatment, storage, and disposal facilities.

RCRAInfo is a national information system that supports the Resource Conservation and Recovery Act (RCRA) program through the tracking of events and activities related to facilities that generate, transport, and treat, store, or dispose of hazardous waste. RCRAInfo allows RCRA program staff to track the notification, permit, compliance, and

corrective action activities required under RCRA.

STATE MASTER

Click this hyperlink while viewing on your computer to access additional FINDS: detail in the EDR Site Report.

ECHO:

1000396135 Envid:

Direction Distance

**EDR ID Number** Elevation Site Database(s) **EPA ID Number** 

# **FONTANA UNIFIED SCHOOL DIST (Continued)**

1000396135

Registry ID: 110002730885

DFR URL: http://echo.epa.gov/detailed-facility-report?fid=110002730885

FONTANA UNIFIED SCHOOL DIST Name:

8426 MANGO AVE Address: City, State, Zip: FONTANA, CA 92335

CORTESE:

FONTANA UNIFIED SCHOOL DIST. Name:

Address: 8426 MANGO AVE City, State, Zip: FONTANA, CA 92335

Region: CORTESE Envirostor Id: Not reported T0607100020 Global ID:

LUST CLEANUP SITE Site/Facility Type:

Cleanup Status: **COMPLETED - CASE CLOSED** 

Status Date: Not reported Site Code: Not reported Latitude: Not reported Longitude: Not reported Owner: Not reported Not reported Enf Type: Swat R: Not reported Flag: active Order No: Not reported Waste Discharge System No: Not reported Effective Date: Not reported Not reported Region 2: WID Id: Not reported

Solid Waste Id No: Not reported Waste Management Uit Name: Not reported File Name: Active Open

F18 FONTANA UNIFIED SCHOOL DIST. LUST

S111760396 8426 MANGO AVE SE **CERS** N/A 1/8-1/4 FONTANA, CA 92335

0.189 mi.

996 ft. Site 2 of 6 in cluster F

Relative: LUST: Lower FONTANA UNIFIED SCHOOL DIST. Name:

Address: 8426 MANGO AVE Actual: City, State, Zip: FONTANA, CA 92335 1286 ft.

Lead Agency: SAN BERNARDINO COUNTY

Case Type: LUST Cleanup Site

Geo Track: http://geotracker.waterboards.ca.gov/profile\_report.asp?global\_id=T0607100020

Global Id: T0607100020 Latitude: 34.1010953 Longitude: -117.4314162

Status: Completed - Case Closed

Status Date: 08/01/1987 Case Worker: Not reported RB Case Number: 083600161T Not reported Local Agency: Local Agency File Location: Local Case Number: 90178 Potential Media Affect: Soil Potential Contaminants of Concern: Gasoline

Direction Distance

**EDR ID Number** Elevation Site Database(s) **EPA ID Number** 

**FONTANA UNIFIED SCHOOL DIST. (Continued)** 

S111760396

Site History:

Not reported

LUST:

T0607100020 Global Id: Action Type: Other 01/19/1987 Date: Action: Leak Reported

Global Id: T0607100020 Action Type: Other Date: 01/19/1987 Action: Leak Stopped

Global Id: T0607100020 Action Type: Other 01/19/1987 Date: Action: Leak Discovery

LUST:

Global Id: T0607100020

Status: Open - Case Begin Date

01/19/1987 Status Date:

Global Id: T0607100020

Status: Open - Site Assessment

Status Date: 01/19/1987

Global Id: T0607100020

Status: Open - Site Assessment

02/04/1987 Status Date:

Global Id: T0607100020

Status: Completed - Case Closed

Status Date: 08/01/1987

CERS:

Name: FONTANA UNIFIED SCHOOL DIST.

Address: 8426 MANGO AVE City,State,Zip: FONTANA, CA 92335

Site ID: 215834 CERS ID: T0607100020

**CERS** Description: Leaking Underground Storage Tank Cleanup Site

HIST UST U001574874 **MAINTENANCE** 

SE **8426 MANGO** 1/8-1/4 FONTANA, CA 92335

0.189 mi.

F19

996 ft. Site 3 of 6 in cluster F

HIST UST: Relative:

Lower Name: MAINTENANCE Address: 8426 MANGO Actual: City, State, Zip: FONTANA, CA 92335 1286 ft.

File Number:

URL: http://geotracker.waterboards.ca.gov/ustpdfs/pdf/00029EB1.pdf

STATE Region:

N/A

Direction Distance

**EDR ID Number** Elevation Site Database(s) **EPA ID Number** 

**MAINTENANCE** (Continued) U001574874

Facility ID: 00000033543 Facility Type: Other Other Type: SCHOOL Contact Name: Not reported 7148296245 Telephone:

FONTANA UNIFIED SCHOOL DISTRIC Owner Name:

9680 CITRUS AVENUE Owner Address: Owner City, St, Zip: FONTANA, CA 92335

Total Tanks: 0002

Tank Num: 001 1-3000 Container Num: Year Installed: Not reported Tank Capacity: 00003000 Tank Used for: **PRODUCT** Type of Fuel: **UNLEADED** Container Construction Thickness: Not reported

Leak Detection: None

002 Tank Num: Container Num: 2-4000 Year Installed: 1980 Tank Capacity: 00004000 Tank Used for: **PRODUCT** Type of Fuel: UNLEADED Container Construction Thickness: Not reported Leak Detection: None

Click here for Geo Tracker PDF:

F20 **FONTANA UNIFIED SCH DIST WAREHOUSE** San Bern. Co. Permit

SE 8426 MANGO AVE 1/8-1/4 FONTANA, CA 92335

0.189 mi.

996 ft. Site 4 of 6 in cluster F

Relative: San Bern. Co. Permit: Lower FONTANA UNIFIED SCH DIST WAREHOUSE Name:

Address: 8426 MANGO AVE Actual: FONTANA, CA 92335 City,State,Zip: 1286 ft. Region: SAN BERNARDINO

Facility ID: FA0003273

Owner: Fontana Unified School District

Permit Number: PT0004664

Permit Category: HAZARDOUS MATERIALS 11-30 CHEMICALS

Facility Status: **ACTIVE** Expiration Date: 09/30/2021

CERS:

Name: FONTANA UNIFIED SCH DIST WAREHOUSE

Address: 8426 MANGO AVE City,State,Zip: FONTANA, CA 92335

Site ID: 117118 CERS ID: 10039336

**CERS** Description: Chemical Storage Facilities

Violations:

Site ID: 117118 S111456338

N/A

**CERS** 

Direction Distance

Elevation Site Database(s) EPA ID Number

# FONTANA UNIFIED SCH DIST WAREHOUSE (Continued)

S111456338

**EDR ID Number** 

Site Name: FONTANA UNIFIED SCH DIST WAREHOUSE

Violation Date: 10-18-2019
Citation: Un-Specified

Violation Description: Business Plan Program - Administration/Documentation - General Local

Ordinance

Violation Notes: Returned to compliance on 12/18/2019. OBSERVATION: CUPA permit expired

9/30/2019. The facility was observed to handle hazardous materials above the reportable threshold of 55 gallons for liquids, 500 pounds for solids, or 200 cubic feet for compressed gases. CORRECTIVE ACTION:

Contact this Department and pay all balances within 30 days of

inspection.

Violation Division: San Bernardino County Fire Department

Violation Program: HMRRP Violation Source: CERS,

Site ID: 117118

Site Name: FONTANA UNIFIED SCH DIST WAREHOUSE

Violation Date: 08-01-2016

Citation: HSC 6.95 25508(a)(1) - California Health and Safety Code, Chapter

6.95, Section(s) 25508(a)(1)

Violation Description: Failure to complete and electronically submit a business plan when

storing/handling a hazardous material at or above reportable

quantities

Violation Notes: Returned to compliance on 10/18/2019. ELECTRIC BATTERY DISCLOSURE WAS

NOT PRESENT IN THE FACILITY INVENTORY.

Violation Division: San Bernardino County Fire Department

Violation Program: HMRRP Violation Source: CERS,

Evaluation:

Eval General Type: Compliance Evaluation Inspection

Eval Date: 08-01-2016

Violations Found: Yes

Eval Type: Routine done by local agency Eval Notes: REGULAR INSPECTION.

Eval Division: San Bernardino County Fire Department

Eval Program: HMRRP Eval Source: CERS,

Eval General Type: Compliance Evaluation Inspection

Eval Date: 10-18-2019 Violations Found: Yes

Eval Type: Routine done by local agency

Eval Notes: Not reported

Eval Division: San Bernardino County Fire Department

Eval Program: HMRRP Eval Source: CERS,

Enforcement Action:

Site ID: 117118

Site Name: FONTANA UNIFIED SCH DIST WAREHOUSE

Site Address: 8426 MANGO AVE

 Site City:
 FONTANA

 Site Zip:
 92335

 Enf Action Date:
 08-01-2016

Enf Action Type: Notice of Violation (Unified Program)

Direction Distance

Elevation Site Database(s) EPA ID Number

# FONTANA UNIFIED SCH DIST WAREHOUSE (Continued)

S111456338

**EDR ID Number** 

Enf Action Description: Notice of Violation Issued by the Inspector at the Time of Inspection

Enf Action Notes: Not reported

Enf Action Division: San Bernardino County Fire Department

Enf Action Program: HMRRP Enf Action Source: CERS,

Coordinates:

Site ID: 117118

Facility Name: FONTANA UNIFIED SCH DIST WAREHOUSE

Env Int Type Code: HMBP
Program ID: 10039336
Coord Name: Not reported
Ref Point Type Desc: Unknown,
Latitude: 34.100564
Longitude: -117.431465

Affiliation:

Affiliation Type Desc: Facility Mailing Address
Entity Name: Mailing Address
Entity Title: Not reported

Affiliation Address: 9680 Citrus Ave., Bldg 22A-Risk Mgt.

Affiliation City: Fontana
Affiliation State: CA
Affiliation Country: Not reported
Affiliation Zip: 92335
Affiliation Phone:

Affiliation Type Desc: Identification Signer Entity Name: Larry Wilkie

Entity Title: Director of Risk Management

Affiliation Address: Not reported
Affiliation City: Not reported
Affiliation State: Not reported
Affiliation Country: Not reported
Affiliation Zip: Not reported

Affiliation Phone:

Affiliation Type Desc: Legal Owner

Entity Name: Fontana Unified School District

Entity Title: Not reported

Affiliation Address: 9680 Citrus Ave., Bldg 22A-Risk Mgt.

Affiliation City: Fontana
Affiliation State: CA

Affiliation Country: United States
Affiliation Zip: 92335

Affiliation Phone: (909) 357-5000,

Affiliation Type Desc: Operator

Entity Name: Carlos Velasquez (Warehouse Supervisor)

Entity Title: Not reported
Affiliation Address: Not reported
Affiliation City: Not reported
Affiliation State: Not reported
Affiliation Country: Not reported
Affiliation Zip: Not reported
Affiliation Phone: (909) 357-5000,

Distance

Elevation Site Database(s) **EPA ID Number** 

# FONTANA UNIFIED SCH DIST WAREHOUSE (Continued)

S111456338

**EDR ID Number** 

Affiliation Type Desc: **Document Preparer** Erika Alvarez **Entity Name:** Entity Title: Not reported Affiliation Address: Not reported Affiliation City: Not reported Affiliation State: Not reported Affiliation Country: Not reported Affiliation Zip: Not reported

Affiliation Phone:

Affiliation Type Desc: **Environmental Contact** 

Entity Name: Eric Barnes Entity Title: Not reported Affiliation Address: 16653 Pineridge Dr Affiliation City: Granada Hills

Affiliation State:

Affiliation Country: Not reported 91344 Affiliation Zip: Affiliation Phone:

Affiliation Type Desc: Property Owner

Fontana Unified School District **Entity Name:** 

**Entity Title:** Not reported Affiliation Address: 9680 Citrus Ave.

Affiliation City: Fontana Affiliation State: CA Affiliation Country: **United States** Affiliation Zip: 92335

Affiliation Phone: (909) 357-5000,

Affiliation Type Desc: **CUPA** District

**Entity Name:** San Bernardino County Fire

Entity Title: Not reported Affiliation Address: 620 South E Street Affiliation City: San Bernardino

Affiliation State: CA

Affiliation Country: Not reported Affiliation Zip: 92415-0153 (909) 386-8401, Affiliation Phone:

Affiliation Type Desc: Parent Corporation

Entity Name: Fontana Unified School District

Entity Title: Not reported Affiliation Address: Not reported Affiliation City: Not reported Affiliation State: Not reported Affiliation Country: Not reported Affiliation Zip: Not reported

Affiliation Phone:

Direction Distance

Distance EDR ID Number EDevation Site EDR ID Number Database(s) EPA ID Number

F21 FONTANA JUNIOR HIGH SCHOOL San Bern. Co. Permit S103674035

N/A

SE 8425 MANGO AVE 1/8-1/4 FONTANA, CA 92335

0.193 mi.

1019 ft. Site 5 of 6 in cluster FRelative: San Bern. Co. Permit:

Lower Name: FONTANA JUNIOR HIGH SCHOOL

Actual: Address: 8425 MANGO AVE
1287 ft. City,State,Zip: FONTANA, CA 92335
Region: SAN BERNARDINO

Facility ID: FA0005977

Owner: Fontana Unified School District

Permit Number: PT0003578

Permit Category: HAZMAT HANDLER 0-10 EMPLOYEES

Facility Status: INACTIVE Expiration Date: 05/31/2008

F22 FUSD-FONTANA MIDDLE SCHOOL RCRA NonGen / NLR 1024783557 SE 8425 MANGO AVE CAD982027906

SE 8425 MANGO AVE 1/8-1/4 FONTANA, CA 92335

0.193 mi.

Relative:

1019 ft. Site 6 of 6 in cluster F

RCRA NonGen / NLR:

Lower Date Form Received by Agency: 19880617
Actual: FUSD-FONTANA MIDDLE SCHOOL

1287 ft. Handler Address: 8425 MANGO AVE

Handler City, State, Zip: FONTANA, CA 92335-0000

 EPA ID:
 CAD982027906

 Contact Name:
 ERIKA ALVAREZ

 Contact Address:
 9680 CITRUS AVE

 Contact City,State,Zip:
 FONTANA, CA 92335

 Contact Telephone:
 909-357-7600

 Contact Fax:
 909-357-7640

Contact Email: GARCER@FUSD.NET

Contact Title: Not reported

EPA Region: 09

Land Type: Not reported Federal Waste Generator Description: Not a generator, verified

Non-Notifier:

Biennial Report Cycle:

Accessibility:

Active Site Indicator:

State District Owner:

Not reported

Handler Activities

Not reported

Handler Activities

Active Site Indicator:
State District Owner:
State District:
Mailing Address:
Mailing City, State, Zip:

Handler Activities
Not reported
Not reported
P680 CITRUS AVE
FONTANA, CA 92335-5571

Owner Name: FONTANA UNIFIED SCHOOL DISTRICT

Owner Type: Other

Operator Name: ERIKA ALVAREZ

Operator Type: Other Short-Term Generator Activity: No Importer Activity: No Mixed Waste Generator: No Transporter Activity: No Transfer Facility Activity: No Recycler Activity with Storage: No Small Quantity On-Site Burner Exemption: No Smelting Melting and Refining Furnace Exemption: No

Direction Distance

Elevation Site **EPA ID Number** Database(s)

# **FUSD-FONTANA MIDDLE SCHOOL (Continued)**

1024783557

**EDR ID Number** 

**Underground Injection Control:** No Off-Site Waste Receipt: No Universal Waste Indicator: Yes Universal Waste Destination Facility: Yes Federal Universal Waste: No

Active Site Fed-Reg Treatment Storage and Disposal Facility: Not reported Active Site Converter Treatment storage and Disposal Facility: Not reported Active Site State-Reg Treatment Storage and Disposal Facility: Not reported Active Site State-Reg Handler:

Federal Facility Indicator: Not reported

Hazardous Secondary Material Indicator: Ν

Sub-Part K Indicator: Not reported Commercial TSD Indicator: No

Treatment Storage and Disposal Type: Not reported

2018 GPRA Permit Baseline: Not on the Baseline 2018 GPRA Renewals Baseline: Not on the Baseline

Permit Renewals Workload Universe: Not reported Permit Workload Universe: Not reported Permit Progress Universe: Not reported Post-Closure Workload Universe: Not reported Closure Workload Universe: Not reported

202 GPRA Corrective Action Baseline: No Corrective Action Workload Universe: No Subject to Corrective Action Universe: No Non-TSDFs Where RCRA CA has Been Imposed Universe: No TSDFs Potentially Subject to CA Under 3004 (u)/(v) Universe: No TSDFs Only Subject to CA under Discretionary Auth Universe: Nο

Corrective Action Priority Ranking: No NCAPS ranking

**Environmental Control Indicator:** No Institutional Control Indicator: No Human Exposure Controls Indicator: N/A Groundwater Controls Indicator: N/A

Operating TSDF Universe: Not reported Full Enforcement Universe: Not reported

Significant Non-Complier Universe: No Unaddressed Significant Non-Complier Universe: No Addressed Significant Non-Complier Universe: No Significant Non-Complier With a Compliance Schedule Universe: No

Financial Assurance Required: Not reported Handler Date of Last Change: 20180905 Recognized Trader-Importer: No Recognized Trader-Exporter: No Importer of Spent Lead Acid Batteries: No Exporter of Spent Lead Acid Batteries: No Recycler Activity Without Storage: No Manifest Broker: No Sub-Part P Indicator: No

Handler - Owner Operator:

Owner/Operator Indicator: Operator

Owner/Operator Name: ERIKA ALVAREZ

Legal Status: Other Date Became Current: Not reported Date Ended Current: Not reported Owner/Operator Address: 9680 CITRUS AVE Owner/Operator City, State, Zip: FONTANA, CA 92335

Direction Distance

**EDR ID Number** Elevation Site Database(s) **EPA ID Number** 

#### **FUSD-FONTANA MIDDLE SCHOOL (Continued)**

1024783557

Owner/Operator Telephone: 909-357-7600 Owner/Operator Telephone Ext: Not reported Owner/Operator Fax: Not reported Owner/Operator Email: Not reported

Owner/Operator Indicator: Owner

Owner/Operator Name: FONTANA UNIFIED SCHOOL DISTRICT

Legal Status: Other Date Became Current: Not reported Date Ended Current: Not reported

Owner/Operator Address: 9680 CITRUS AVE - RISK MGT. Owner/Operator City, State, Zip: FONTANA, CA 92335-5571

Owner/Operator Telephone: 909-357-7600 Owner/Operator Telephone Ext: Not reported Owner/Operator Fax: Not reported Owner/Operator Email: Not reported

Historic Generators:

Receive Date: 19880617 FUSD-FONTANA MIDDLE SCHOOL Handler Name:

Federal Waste Generator Description: Not a generator, verified

State District Owner: Not reported

Large Quantity Handler of Universal Waste: No Recognized Trader Importer: No Recognized Trader Exporter: No Spent Lead Acid Battery Importer: Nο Spent Lead Acid Battery Exporter: No Current Record: Yes

Non Storage Recycler Activity: Not reported Electronic Manifest Broker: Not reported

List of NAICS Codes and Descriptions:

NAICS Code:

NAICS Description: **ELEMENTARY AND SECONDARY SCHOOLS** 

Facility Has Received Notices of Violations:

Violations: No Violations Found

**Evaluation Action Summary:** 

No Evaluations Found Evaluations:

**FIRE STATION #71** AST A100419956 N/A

South 16980 ARROW BLVD 1/8-1/4 FONTANA, CA 92335

0.194 mi.

G23

Site 1 of 3 in cluster G 1024 ft.

Relative: AST:

FIRE STATION #71 Lower Name: 16980 ARROW BLVD Address: Actual: City/Zip: FONTANA,92335 1279 ft.

Certified Unified Program Agencies: Not reported

County of San Bernardino Fleet Management Department Owner:

Total Gallons: Not reported CERSID: 10472920

Direction Distance

**EDR ID Number** Elevation Site **EPA ID Number** Database(s)

FIRE STATION #71 (Continued)

A100419956

CAL000459414

Facility ID: FA0002272

FLEET MANAGEMENT Business Name:

909-387-7855 Phone: 909-387-8001 Fax: Mailing Address: 210 N.Lena Road Mailing Address City: San Bernardino

Mailing Address State: CA

Mailing Address Zip Code: Not reported

Operator Name: County of San Bernardino Fleet Management Department

Operator Phone: 909-387-7855 Owner Phone: 909-387-7855 Owner Mail Address: 210 N.Lena Road

Owner State: CA

Owner Zip Code: Not reported Owner Country: **United States** Property Owner Name: Not reported Property Owner Phone: Not reported Property Owner Mailing Address: Not reported Property Owner City: Not reported Property Owner Stat: Not reported Property Owner Zip Code: Not reported Property Owner Country: Not reported EPAID: Not reported

SAN BERNARDINO COUNTY FIRE PROTECTION DISTRICT STN RCRA NonGen / NLR 1026722349

South 16980 ARROW BLVD 1/8-1/4 FONTANA, CA 92335

0.194 mi.

G24

1024 ft. Site 2 of 3 in cluster G

Relative: RCRA NonGen / NLR:

Lower Date Form Received by Agency: 20210113

SAN BERNARDINO COUNTY FIRE PROTECTION DISTRICT STN 71 Handler Name: Actual: Handler Address: 16980 ARROW BLVD

1279 ft. Handler City, State, Zip: FONTANA, CA 92335-0000

EPA ID: CAL000459414 Contact Name: ON DUTY CAPTAIN Contact Address: 16980 ARROW BLVD Contact City, State, Zip: FONTANA, CA 92335-0000

Contact Telephone: 909-829-4471 Contact Fax: Not reported Contact Email: Not reported Contact Title: Not reported EPA Region: 09

Land Type: Not reported

Federal Waste Generator Description: Not a generator, verified

Non-Notifier: Not reported Biennial Report Cycle: Not reported Accessibility: Not reported Active Site Indicator: Not reported State District Owner: Not reported State District: Not reported Mailing Address: 17001 UPLAND AVE Mailing City, State, Zip: FONTANA, CA 92335

Owner Name: SAN BERNARDINO CO FIRE PROTECTION DIST

Owner Type: Other

Operator Name: ON DUTY CAPTAIN

Operator Type: Other Map ID MAP FINDINGS
Direction

Distance Elevation Site EDR ID Number

Database(s) EPA ID Number

#### SAN BERNARDINO COUNTY FIRE PROTECTION DISTRICT STN 71 (Continued)

1026722349

Short-Term Generator Activity: No Importer Activity: No Mixed Waste Generator: No Transporter Activity: No Transfer Facility Activity: No Recycler Activity with Storage: No Small Quantity On-Site Burner Exemption: No Smelting Melting and Refining Furnace Exemption: Nο **Underground Injection Control:** No Off-Site Waste Receipt: No Universal Waste Indicator: No Universal Waste Destination Facility: No Federal Universal Waste: No

Active Site Fed-Reg Treatment Storage and Disposal Facility:
Active Site Converter Treatment storage and Disposal Facility:
Active Site State-Reg Treatment Storage and Disposal Facility:
Not reported
Not reported

Active Site State-Reg Handler: -

Federal Facility Indicator: Not reported

Hazardous Secondary Material Indicator: N

Sub-Part K Indicator: Not reported

Commercial TSD Indicator: No

Treatment Storage and Disposal Type: Not reported

2018 GPRA Permit Baseline:

2018 GPRA Renewals Baseline:

Permit Renewals Workload Universe:

Permit Workload Universe:

Not reported

Not reported

Not reported

Permit Workload Universe:

Permit Progress Universe:

Post-Closure Workload Universe:

Closure Workload Universe:

Not reported

Corrective Action Workload Universe:

Subject to Corrective Action Universe:

No
Non-TSDFs Where RCRA CA has Been Imposed Universe:

TSDFs Potentially Subject to CA Under 3004 (u)/(v) Universe:

No
TSDFs Only Subject to CA under Discretionary Auth Universe:

No

Corrective Action Priority Ranking: No NCAPS ranking

Environmental Control Indicator:

Institutional Control Indicator:

No
Human Exposure Controls Indicator:

N/A
Groundwater Controls Indicator:

N/A

Operating TSDF Universe:

Full Enforcement Universe:

Not reported
Not reported

Significant Non-Complier Universe: No
Unaddressed Significant Non-Complier Universe: No
Addressed Significant Non-Complier Universe: No
Significant Non-Complier With a Compliance Schedule Universe: No

Financial Assurance Required:
Handler Date of Last Change:
Recognized Trader-Importer:
No
Recognized Trader-Exporter:
No

No

Exporter of Spent Lead Acid Batteries: No Recycler Activity Without Storage: No Manifest Broker: No Sub-Part P Indicator: No

Importer of Spent Lead Acid Batteries:

Direction Distance

**EDR ID Number** Elevation Site Database(s) **EPA ID Number** 

#### SAN BERNARDINO COUNTY FIRE PROTECTION DISTRICT STN 71 (Continued)

1026722349

Handler - Owner Operator:

Owner/Operator Indicator: Operator

Owner/Operator Name: ON DUTY CAPTAIN

Legal Status: Other Date Became Current: Not reported Date Ended Current: Not reported

16980 ARROW BLVD Owner/Operator Address: Owner/Operator City, State, Zip: FONTANA, CA 92335-0000

Owner/Operator Telephone: 909-829-4471 Owner/Operator Telephone Ext: Not reported Owner/Operator Fax: Not reported Owner/Operator Email: Not reported

Owner/Operator Indicator: Owner

Owner/Operator Name: SAN BERNARDINO CO FIRE PROTECTION DIST

Legal Status: Other Date Became Current: Not reported **Date Ended Current:** Not reported

Owner/Operator Address: 157 W 5TH ST 2ND FLOOR Owner/Operator City, State, Zip: SAN BERNARDINO, CA 92415

Owner/Operator Telephone: 909-387-5974 Owner/Operator Telephone Ext: Not reported Owner/Operator Fax: Not reported Owner/Operator Email: Not reported

Historic Generators:

Receive Date: 20210113

SAN BERNARDINO COUNTY FIRE PROTECTION DISTRICT STN 71 Handler Name:

Federal Waste Generator Description: Not a generator, verified

State District Owner: Not reported

Large Quantity Handler of Universal Waste: No Recognized Trader Importer: No Recognized Trader Exporter: No Spent Lead Acid Battery Importer: No Spent Lead Acid Battery Exporter: No Current Record: Yes Non Storage Recycler Activity: No Electronic Manifest Broker: No

List of NAICS Codes and Descriptions:

NAICS Code:

NAICS Description: ALL OTHER WASTE MANAGEMENT SERVICES

Facility Has Received Notices of Violations:

Violations: No Violations Found

**Evaluation Action Summary:** 

Evaluations: No Evaluations Found

Direction Distance

Elevation Site Database(s) **EPA ID Number** 

**G25 FIRE STATION #71 CERS TANKS** S112877163 South 16980 ARROW BLVD **HAZNET** N/A

1/8-1/4 FONTANA, CA 92335 San Bern. Co. Permit

0.194 mi. **CIWQS** 

1024 ft. Site 3 of 3 in cluster G **CERS HWTS** 

Relative:

Lower **CERS TANKS:** 

FIRE STATION #71 Name: Actual: Address: 16980 ARROW BLVD 1279 ft. City,State,Zip: FONTANA, CA 92335

> Site ID: 116535 CERS ID: 10472920

**CERS** Description: Aboveground Petroleum Storage

HAZNET:

SAN BERNARDINO FAC MGMT CTY Name:

Address: 16980 ARROW BLVD

Address 2: Not reported

City,State,Zip: FONTANA, CA 923350000

Contact: LES WIGINGTOM 9093875963 Telephone: Mailing Name: Not reported 200 SO LENA RD Mailing Address:

1997 Year:

CAC001242600 Gepaid: TSD EPA ID: CAT080013352

241 - Tank bottom waste CA Waste Code:

Disposal Method: R01 - Recycler

Tons: 0.417

Additional Info:

Year: 1997

Gen EPA ID: CAC001242600

Shipment Date: 19970312 Creation Date: 6/26/1997 0:00:00 Receipt Date: 19970312 Manifest ID: 96201782 Trans EPA ID: CAT080012800 Trans Name: Not reported Trans 2 EPA ID: Not reported Not reported Trans 2 Name: TSDF EPA ID: CAT080013352 Not reported Trans Name:

TSDF Alt EPA ID: Not reported TSDF Alt Name: Not reported

Waste Code Description: 241 - Tank bottom waste 251 Still bottoms with halogenated organics

RCRA Code: Not reported R01 - Recycler Meth Code:

Quantity Tons: 0.417 100 Waste Quantity: Quantity Unit:

Additional Code 1: Not reported Additional Code 2: Not reported Additional Code 3: Not reported **EDR ID Number** 

Direction Distance

Elevation Site Database(s) **EPA ID Number** 

## FIRE STATION #71 (Continued)

S112877163

**EDR ID Number** 

Additional Code 4: Not reported Additional Code 5: Not reported

San Bern. Co. Permit:

Name: FIRE STATION #71 16980 ARROW BLVD Address: FONTANA, CA 92335 City,State,Zip: SAN BERNARDINO Region:

Facility ID: FA0002272

Owner: SBCo FLEET MANAGEMENT DEPT

Permit Number: PT0026333

Permit Category: HAZARDOUS MATERIALS 1-3 CHEMICALS SPECIAL

Facility Status: **ACTIVE** Expiration Date: 01/31/2022

FIRE STATION #71 Name: 16980 ARROW BLVD Address: City,State,Zip: FONTANA, CA 92335 Region: SAN BERNARDINO

Facility ID: FA0002272

Owner: SBCo FLEET MANAGEMENT DEPT

Permit Number: PT0026332

Permit Category: APSA 1,320-10,000 GAL FAC CAPACITY

Facility Status: ACTIVE Expiration Date: 01/31/2022

CIWQS:

**FIRE STATION 71** Name:

Address: 16980 ARROW BOULEVARD City,State,Zip: FONTANA, CA 92335

Agency: City of Fontana

Agency Address: 8353 Sierra, Fotnana, CA 92336

Place/Project Type: Facility SIC/NAICS: Not reported

Region:

Program: MNSTW1 Regulatory Measure Status: Terminated Regulatory Measure Type: Region 8 MS4 CIPs

Order Number: R8-2010-0036 WDID: Not reported NPDES Number: CAS618036 Adoption Date: Not reported Effective Date: 04/19/2011 Termination Date: 10/03/2012 Expiration/Review Date: Not reported Design Flow: Not reported Major/Minor: Not reported Complexity: Not reported TTWQ: Not reported Enforcement Actions within 5 years: 0

Violations within 5 years:

34.099376 Latitude: Longitude: -117.434121

CERS:

FIRE STATION #71 Name:

Direction Distance

Elevation Site Database(s) EPA ID Number

FIRE STATION #71 (Continued)

S112877163

**EDR ID Number** 

Address: 16980 ARROW BLVD City, State, Zip: FONTANA, CA 92335

 Site ID:
 116535

 CERS ID:
 10472920

CERS Description: Chemical Storage Facilities

Evaluation:

Eval General Type: Compliance Evaluation Inspection

Eval Date: 02-21-2018

Violations Found: No

Eval Type: Routine done by local agency

Eval Notes: Not reported

Eval Division: San Bernardino County Fire Department

Eval Program: APSA Eval Source: CERS,

Eval General Type: Compliance Evaluation Inspection

Eval Date: 05-13-2021

Violations Found: No

Eval Type: Routine done by local agency

Eval Notes: Not reported

Eval Division: San Bernardino County Fire Department

Eval Program: APSA Eval Source: CERS,

Eval General Type: Compliance Evaluation Inspection

Eval Date: 02-21-2018

Violations Found: No

Eval Type: Routine done by local agency

Eval Notes: Not reported

Eval Division: San Bernardino County Fire Department

Eval Program: HMRRP Eval Source: CERS,

Eval General Type: Compliance Evaluation Inspection

Eval Date: 05-13-2021

Violations Found: No

Eval Type: Routine done by local agency

Eval Notes: Not reported

Eval Division: San Bernardino County Fire Department

Eval Program: HMRRP Eval Source: CERS,

Eval General Type: Compliance Evaluation Inspection

Eval Date: 10-14-2014

Violations Found: No

Eval Type: Routine done by local agency

Eval Notes: Routine inspection

Eval Division: San Bernardino County Fire Department

Eval Program: HMRRP Eval Source: CERS,

Eval General Type: Compliance Evaluation Inspection

Eval Date: 10-14-2014

Violations Found: No

Eval Type: Routine done by local agency

Eval Notes: Routine inspection

Eval Division: San Bernardino County Fire Department

Direction Distance

**EDR ID Number** Elevation Site Database(s) **EPA ID Number** 

#### FIRE STATION #71 (Continued)

S112877163

Eval Program: **APSA** Eval Source: CERS,

Coordinates:

Site ID: 116535 Facility Name: Fire Station #71

Env Int Type Code: APSA Program ID: 10472920 Coord Name: Not reported

Ref Point Type Desc: Entrance point of a facility or station,

Latitude: 34.099730 Longitude: -117.434160

Affiliation:

Affiliation Type Desc: **Environmental Contact** 

Entity Name: Lauren Finwall Entity Title: Not reported Affiliation Address: 210 N. Lena Road Affiliation City: San Bernardino

Affiliation State: CA

Affiliation Country: Not reported Affiliation Zip: 92415-0842

Affiliation Phone:

Affiliation Type Desc: **Facility Mailing Address** Entity Name: Mailing Address **Entity Title:** Not reported Affiliation Address: 210 N.Lena Road Affiliation City: San Bernardino

Affiliation State: CA

Affiliation Country: Not reported Affiliation Zip: 92415-0842

Affiliation Phone:

Affiliation Type Desc: Identification Signer Entity Name: Lauren Finwall

**Entity Title:** Regulatory Environmental Specialist

Affiliation Address: Not reported Affiliation City: Not reported Affiliation State: Not reported Affiliation Country: Not reported Affiliation Zip: Not reported

Affiliation Phone:

Affiliation Type Desc: Operator

Entity Name: County of San Bernardino Fleet Management Department

**Entity Title:** Not reported Affiliation Address: Not reported Affiliation City: Not reported Affiliation State: Not reported Affiliation Country: Not reported Affiliation Zip: Not reported Affiliation Phone: (909) 387-7855,

Affiliation Type Desc: Parent Corporation Entity Name: SBCO FIRE DIVISION 1

Direction Distance Elevation

vation Site Database(s) EPA ID Number

## FIRE STATION #71 (Continued)

S112877163

**EDR ID Number** 

Entity Title: Not reported
Affiliation Address: Not reported
Affiliation City: Not reported
Affiliation State: Not reported
Affiliation Country: Not reported
Affiliation Zip: Not reported

Affiliation Phone: ,

Affiliation Type Desc: **Document Preparer** Entity Name: Lauren Finwall Entity Title: Not reported Affiliation Address: Not reported Affiliation City: Not reported Affiliation State: Not reported Affiliation Country: Not reported Affiliation Zip: Not reported

Affiliation Phone:

Affiliation Type Desc: Legal Owner

Entity Name: County of San Bernardino Fleet Management Department

Entity Title: Not reported
Affiliation Address: 210 N.Lena Road
Affiliation City: San Bernardino
Affiliation State: CA
Affiliation Country: United States

Affiliation Country: United States
Affiliation Zip: 92415-0842
Affiliation Phone: (909) 387-7855,

Affiliation Type Desc: CUPA District

Entity Name: San Bernardino County Fire

Entity Title: Not reported
Affiliation Address: 620 South E Street
Affiliation City: San Bernardino

Affiliation State: CA

Affiliation Country: Not reported
Affiliation Zip: 92415-0153
Affiliation Phone: (909) 386-8401,

HWTS:

Name: SAN BERNARDINO FAC MGMT CTY

Address: 16980 ARROW BLVD

Address 2: Not reported

FONTANA, CA 92335 City, State, Zip: EPA ID: CAC001242600 10/25/2000 Inactive Date: Create Date: 03/06/1997 Last Act Date: Not reported Mailing Name: Not reported 200 SO LENA RD Mailing Address: Mailing Address 2: Not reported

Mailing City, State, Zip: SAN BERNARDINO, CA 924150000 Owner Name: COUNTY OF SAN BERNARDINO

Owner Address: 200 SO LENA RD
Owner Address 2: Not reported

Owner City, State, Zip: SAN BERNARDINO, CA 924150000

Contact Name: LES WIGINGTOM

Direction Distance

Distance Elevation Site EDR ID Number Database(s) EPA ID Number

FIRE STATION #71 (Continued) S112877163

Contact Address: 200 SO LENA RD Contact Address 2: Not reported

City, State, Zip: SAN BERNARDINO, CA 924150000

Facility Status: Inactive
Facility Type: TEMPORARY
Category: STATE
Latitude: 34.099377
Longitude: -117.435338

\_\_\_\_\_

26 MILLER COMMUNITY CENTER San Bern. Co. Permit S104765051
South 17004 ARROW CERS N/A

South 17004 ARROW 1/8-1/4 FONTANA, CA 92335

0.205 mi. 1081 ft.

Relative: San Bern. Co. Permit:

Lower Name: MILLER COMMUNITY CENTER

 Actual:
 Address:
 17004 ARROW

 1279 ft.
 City,State,Zip:
 FONTANA, CA 92335

 Region:
 SAN BERNARDINO

 Facility ID:
 FA0002032

Owner: CITY OF FONTANA

Permit Number: PT0006772

Permit Category: HAZARDOUS MATERIALS 4-10 CHEMICALS

Facility Status: ACTIVE Expiration Date: 04/30/2022

CERS:

Name: MILLER COMMUNITY CENTER

Address: 17004 ARROW
City,State,Zip: FONTANA, CA 92335

Site ID: 135319 CERS ID: 10037359

CERS Description: Chemical Storage Facilities

Evaluation:

Eval General Type: Compliance Evaluation Inspection

Eval Date: 05-27-2021

Violations Found: No

Eval Type: Routine done by local agency

Eval Notes: Not reported

Eval Division: San Bernardino County Fire Department

Eval Program: HMRRP Eval Source: CERS,

Eval General Type: Compliance Evaluation Inspection

Eval Date: 07-08-2015

Violations Found: No

Eval Type: Routine done by local agency

Eval Notes: ROUTINE HANDLER INSPECTION-MILLER COMMUNITY CENTER

Eval Division: San Bernardino County Fire Department

Eval Program: HMRRP Eval Source: CERS,

Eval General Type: Compliance Evaluation Inspection

Eval Date: 05-07-2018 Violations Found: No

Eval Type: Routine done by local agency

Direction Distance

Elevation Site Database(s) EPA ID Number

#### **MILLER COMMUNITY CENTER (Continued)**

S104765051

**EDR ID Number** 

Eval Notes: Not reported

Eval Division: San Bernardino County Fire Department

Eval Program: HMRRP Eval Source: CERS,

Affiliation:

Affiliation Type Desc: Operator Entity Name: Mike Spinger Entity Title: Not reported Affiliation Address: Not reported Affiliation City: Not reported Affiliation State: Not reported Affiliation Country: Not reported Affiliation Zip: Not reported Affiliation Phone: (909) 428-8811,

Affiliation Type Desc: Property Owner
Entity Name: CITY OF FONTANA
Entity Title: Not reported
Affiliation Address: 8353 SIERRA AVE.

Affiliation City: FONTANA

Affiliation State: CA

Affiliation Country: United States
Affiliation Zip: 92335

Affiliation Phone: (909) 350-6760,

Affiliation Type Desc: CUPA District

Entity Name: San Bernardino County Fire

Entity Title: Not reported
Affiliation Address: 620 South E Street
Affiliation City: San Bernardino

Affiliation State: CA

Affiliation Country: Not reported
Affiliation Zip: 92415-0153
Affiliation Phone: (909) 386-8401,

Affiliation Type Desc: **Document Preparer Entity Name:** SAL ROMERO Entity Title: Not reported Affiliation Address: Not reported Affiliation City: Not reported Affiliation State: Not reported Affiliation Country: Not reported Not reported Affiliation Zip:

Affiliation Phone: ,

Affiliation Type Desc: Environmental Contact Entity Name: ARMANDO MARTINEZ

Entity Title: Not reported

Affiliation Address: 16489 ORANGE WAY

Affiliation City: Fontana
Affiliation State: CA

Affiliation Country: Not reported Affiliation Zip: 92335-9233

Affiliation Phone: ,

Affiliation Type Desc: Facility Mailing Address

Direction Distance

Elevation Site Database(s) EPA ID Number

## MILLER COMMUNITY CENTER (Continued)

S104765051

**EDR ID Number** 

Entity Name: Mailing Address
Entity Title: Not reported

Affiliation Address: 16489 ORANGE WAY

Affiliation City: FONTANA
Affiliation State: CA

Affiliation Country: Not reported Affiliation Zip: 92335

Affiliation Phone: ,

Affiliation Type Desc: Parent Corporation
Entity Name: CITY OF FONTANA

Entity Title: Not reported
Affiliation Address: Not reported
Affiliation City: Not reported
Affiliation State: Not reported
Affiliation Country: Not reported
Affiliation Zip: Not reported

Affiliation Phone: ,

Affiliation Type Desc: Identification Signer Entity Name: PHILLIP BURUM

Entity Title: DEPUTY CITY MANAGER

Affiliation Address: Not reported
Affiliation City: Not reported
Affiliation State: Not reported
Affiliation Country: Not reported
Affiliation Zip: Not reported

Affiliation Phone: ,

Affiliation Type Desc:
Entity Name:
CITY OF FONTANA
Entity Title:
Affiliation Address:

Legal Owner
CITY OF FONTANA
Not reported
8353 SIERRA AVE

Affiliation City: FONTANA

Affiliation State: CA

Affiliation Country: United States
Affiliation Zip: 92335-9233
Affiliation Phone: (909) 350-6760,

H27 C&K COMPLETE AUTO REPAIR NNW 8181 SIERRA AVE STE B 1/8-1/4 FONTANA, CA 92335

1/8-1/4 FONTANA, CA 923 0.218 mi.

0.216 1111.

1312 ft.

1153 ft. Site 1 of 11 in cluster H

Relative: San Bern. Co. Permit:

HigherName:C&K COMPLETE AUTO REPAIRActual:Address:8181 SIERRA AVE STE B

City,State,Zip: FONTANA, CA 92335
Region: SAN BERNARDINO
Facility ID: FA0010917

Facility ID: FA0010917
Owner: CRUZ, JOSE M
Permit Number: PT0018821

Permit Category: SPECIAL HANDLER

Facility Status: INACTIVE Expiration Date: 02/28/2014

S106803303

N/A

San Bern. Co. Permit

Direction Distance

**EDR ID Number** Elevation Site Database(s) **EPA ID Number** 

#### **C&K COMPLETE AUTO REPAIR (Continued)**

S106803303

Name: **C&K COMPLETE AUTO REPAIR** 8181 SIERRA AVE STE B Address: City,State,Zip: FONTANA, CA 92335 SAN BERNARDINO Region: Facility ID: FA0010917 Owner: CRUZ, JOSE M Permit Number: PT0018820

Permit Category: SPECIAL GENERATOR

Facility Status: **INACTIVE** Expiration Date: 02/28/2014

FONTANA AUTO TECH Name: Address: 8181 SIERRA AVE STE B City,State,Zip: FONTANA, CA 92335 Region: SAN BERNARDINO

Facility ID: FA0009461

TAROREH, RICHARD Owner:

Permit Number: PT0017750

Permit Category: SPECIAL HANDLER

Facility Status: INACTIVE Expiration Date: 03/31/2008

FONTANA AUTO TECH Name: Address: 8181 SIERRA AVE STE B City,State,Zip: FONTANA, CA 92335 Region: SAN BERNARDINO

Facility ID: FA0009461

Owner: TAROREH, RICHARD

Permit Number: PT0016333

Permit Category: SPECIAL GENERATOR

Facility Status: INACTIVE Expiration Date: 03/31/2008

H28 **ELITE BMW & BENZ MD'S** 1026492414 RCRA NonGen / NLR NNW 8181 SIERRA AVE UNIT C CAL000457198

1/8-1/4 FONTANA, CA 92335

0.218 mi. 1153 ft.

Site 2 of 11 in cluster H RCRA NonGen / NLR: Relative:

Higher Date Form Received by Agency: 20200929

Handler Name: ELITE BMW & BENZ MD'S Actual:

Handler Address: 8181 SIERRA AVE UNIT C 1312 ft. Handler City, State, Zip: FONTANA, CA 92335 CAL000457198 EPA ID:

Contact Name: **EDWARD HERNANDEZ** Contact Address: 8657 ROSENA AVE Contact City, State, Zip: FONTANA, CA 92335 Contact Telephone: 909-997-1731

Contact Fax: Not reported EDWARD@ELITEBMWBENZ.COM Contact Email:

Contact Title: Not reported

EPA Region: nα

Land Type: Not reported

Federal Waste Generator Description: Not a generator, verified

Non-Notifier: Not reported Biennial Report Cycle: Not reported Accessibility: Not reported

Map ID MAP FINDINGS Direction

Distance Elevation Site

**EDR ID Number EPA ID Number** Database(s)

## **ELITE BMW & BENZ MD'S (Continued)**

1026492414

Active Site Indicator: Not reported State District Owner: Not reported State District: Not reported

8181 SIERRA AVE UNIT C Mailing Address: Mailing City, State, Zip: FONTANA, CA 92335 Owner Name: **EDWARD HERNANDEZ** Other

Owner Type:

Operator Name: **EDWARD HERNANDEZ** 

Operator Type: Other Short-Term Generator Activity: No Importer Activity: No Mixed Waste Generator: No Transporter Activity: No Transfer Facility Activity: No Recycler Activity with Storage: No Small Quantity On-Site Burner Exemption: No Smelting Melting and Refining Furnace Exemption: Nο **Underground Injection Control:** No Off-Site Waste Receipt: No Universal Waste Indicator: No Universal Waste Destination Facility: No Federal Universal Waste: No

Active Site Fed-Reg Treatment Storage and Disposal Facility: Not reported Active Site Converter Treatment storage and Disposal Facility: Not reported Active Site State-Reg Treatment Storage and Disposal Facility: Not reported Active Site State-Reg Handler:

Federal Facility Indicator: Not reported Hazardous Secondary Material Indicator:

Sub-Part K Indicator: Not reported

Commercial TSD Indicator: No

Treatment Storage and Disposal Type: Not reported 2018 GPRA Permit Baseline: Not on the Baseline 2018 GPRA Renewals Baseline: Not on the Baseline Permit Renewals Workload Universe: Not reported Permit Workload Universe: Not reported Permit Progress Universe: Not reported Post-Closure Workload Universe: Not reported Closure Workload Universe: Not reported

202 GPRA Corrective Action Baseline: No Corrective Action Workload Universe: No Subject to Corrective Action Universe: No Non-TSDFs Where RCRA CA has Been Imposed Universe: No TSDFs Potentially Subject to CA Under 3004 (u)/(v) Universe: No TSDFs Only Subject to CA under Discretionary Auth Universe: No

Corrective Action Priority Ranking: No NCAPS ranking

**Environmental Control Indicator:** No Institutional Control Indicator: No Human Exposure Controls Indicator: N/A Groundwater Controls Indicator: N/A

Operating TSDF Universe: Not reported Full Enforcement Universe: Not reported

Significant Non-Complier Universe: No Unaddressed Significant Non-Complier Universe: No Addressed Significant Non-Complier Universe: No Significant Non-Complier With a Compliance Schedule Universe: No

Financial Assurance Required: Not reported Handler Date of Last Change: 20201008

Distance EDR ID Number
Elevation Site EDR ID Number
Database(s) EPA ID Number

ELITE BMW & BENZ MD'S (Continued)

1026492414

Recognized Trader-Importer:

Recognized Trader-Exporter:

No
Importer of Spent Lead Acid Batteries:

No
Exporter of Spent Lead Acid Batteries:

No
Recycler Activity Without Storage:

No
Manifest Broker:

No
Sub-Part P Indicator:

No

Handler - Owner Operator:

Owner/Operator Indicator: Operator

Owner/Operator Name: EDWARD HERNANDEZ

Legal Status:OtherDate Became Current:Not reportedDate Ended Current:Not reportedOwner/Operator Address:8657 ROSENA AVEOwner/Operator City, State, Zip:FONTANA, CA 92335Owner/Operator Telephone:909-997-1731

Owner/Operator Telephone: 909-997-173
Owner/Operator Telephone Ext: Not reported
Owner/Operator Fax: Not reported
Owner/Operator Email: Not reported

Owner/Operator Indicator: Owner

Owner/Operator Name: EDWARD HERNANDEZ

Legal Status:OtherDate Became Current:Not reportedDate Ended Current:Not reportedOwner/Operator Address:8657 ROSENA AVEOwner/Operator City, State, Zip:FONTANA, CA 92335

Owner/Operator Telephone: 909-997-1731
Owner/Operator Telephone Ext: Not reported
Owner/Operator Fax: Not reported
Owner/Operator Email: Not reported

Historic Generators:

Receive Date: 20200929

Handler Name: ELITE BMW & BENZ MD'S

Federal Waste Generator Description: Not a generator, verified

State District Owner: Not reported

Large Quantity Handler of Universal Waste: No Recognized Trader Importer: No Recognized Trader Exporter: No Spent Lead Acid Battery Importer: No Spent Lead Acid Battery Exporter: No Current Record: Yes

Non Storage Recycler Activity:

Electronic Manifest Broker:

Not reported

Not reported

List of NAICS Codes and Descriptions:

NAICS Code: 811111

NAICS Description: GENERAL AUTOMOTIVE REPAIR

Facility Has Received Notices of Violations:

Violations: No Violations Found

Direction Distance

**EDR ID Number** Elevation Site Database(s) **EPA ID Number** 

#### **ELITE BMW & BENZ MD'S (Continued)**

1026492414

**Evaluation Action Summary:** 

No Evaluations Found **Evaluations:** 

H29 **ELITE BMW & BENZ MD'S** San Bern. Co. Permit S124798759 8181 SIERRA AVE UNIT C **HWTS** N/A

NNW 1/8-1/4 FONTANA, CA 92335

0.218 mi.

1153 ft. Site 3 of 11 in cluster H

Relative: San Bern. Co. Permit: Higher Name: ELITE BMW & BENZ MD'S

Address: 8181 SIERRA AVE UNIT C Actual: 1312 ft. City,State,Zip: FONTANA, CA 92335 SAN BERNARDINO Region:

Facility ID: FA0018821

Owner: **EDWARD HERNANDEZ** 

Permit Number: PT0040644

Permit Category: HAZARDOUS MATERIALS 1-3 CHEMICALS

Facility Status: **ACTIVE** Expiration Date: 05/31/2022

Name: ELITE BMW & BENZ MD'S Address: 8181 SIERRA AVE UNIT C City,State,Zip: FONTANA, CA 92335 Region: SAN BERNARDINO

Facility ID: FA0018821

Owner: **EDWARD HERNANDEZ** 

Permit Number: PT0040645

Permit Category: SMALL QUANTITY GENERATOR

Facility Status: **ACTIVE** Expiration Date: 05/31/2022

HWTS:

Name: ELITE BMW & BENZ MD'S Address: 8181 SIERRA AVE UNIT C

Address 2: Not reported

FONTANA, CA 92335 City,State,Zip: CAL000457198 EPA ID: Inactive Date: 06/30/2021 Create Date: 09/29/2020 Last Act Date: Not reported Mailing Name: Not reported

Mailing Address: 8181 SIERRA AVE UNIT C

Mailing Address 2: Not reported

Mailing City, State, Zip: FONTANA, CA 92335 Owner Name: **EDWARD HERNANDEZ** Owner Address: 8657 ROSENA AVE

Owner Address 2: Not reported

Owner City, State, Zip: FONTANA, CA 92335 Contact Name: **EDWARD HERNANDEZ** Contact Address: 8657 ROSENA AVE

Contact Address 2: Not reported

City,State,Zip: FONTANA, CA 92335

Facility Status: Inactive Facility Type: **PERMANENT** Category: STATE

Direction Distance

**EDR ID Number** Elevation Site Database(s) **EPA ID Number** 

## **ELITE BMW & BENZ MD'S (Continued)**

S124798759

Latitude: 34.10505898 -117.43529096 Longitude:

NAICS:

EPA ID: CAL000457198

Create Date: 2020-09-29 14:29:52.403

NAICS Code: 811111

NAICS Description: General Automotive Repair Issued EPA ID Date: 2020-09-29 14:29:52.40000

Inactive Date: Not reported

Facility Name: ELITE BMW & BENZ MD'S Facility Address: 8181 SIERRA AVE UNIT C

Facility Address 2: Not reported Facility City: **FONTANA** Facility County: Not reported Facility State: CA Facility Zip: 92335

Name: ALL IN AUTO CENTER Address: 8181 SIERRA AVE Address 2: Not reported

FONTANA, CA 92335 City,State,Zip: EPA ID: CAL000104485 06/30/1998 Inactive Date: 07/18/1997 Create Date: Last Act Date: Not reported Not reported Mailing Name: Mailing Address: PO BOX 989 Mailing Address 2: Not reported

Mailing City, State, Zip: FONTANA, CA 923350000

Owner Name: CARL BRADFORD & WILLIE WEBB

Owner Address: Not reported Owner Address 2: Not reported Owner City, State, Zip: Not reported Contact Name: CARL BRADFORD

Contact Address: **INACT PER 98VQ FINAL NOTICE** 

Not reported Contact Address 2: City, State, Zip: Not reported Facility Status: Inactive Facility Type: **PERMANENT** Category: STATE Latitude: 34.105152 Longitude: -117.435702

S108419351 H30 **BAJA SUR AUTOS** San Bern. Co. Permit NNW 8181 SIERRA AVE STE A N/A

FONTANA, CA 92335 1/8-1/4 0.218 mi.

Site 4 of 11 in cluster H

1153 ft. San Bern. Co. Permit: Relative:

Higher **BAJA SUR AUTOS** Name: Address: 8181 SIERRA AVE STE A Actual: 1312 ft.

City,State,Zip: FONTANA, CA 92335 Region: SAN BERNARDINO

Facility ID: FA0010783 **BAJA SUR AUTOS** Owner:

Direction Distance

**EDR ID Number** Elevation Site Database(s) **EPA ID Number** 

**BAJA SUR AUTOS (Continued)** S108419351

Permit Number: PT0018512

Permit Category: CONDITIONALLY EXEMPT SMALL QUANTITY GENERATOR

Facility Status: **INACTIVE** Expiration Date: 01/31/2008

H31 **EXPRESS AUTO REPAIR** RCRA-SQG 1004676826 NNW 8185 SIERRA AVE **FINDS** CAR000090001

1/8-1/4 FONTANA, CA 92335

0.220 mi.

1159 ft. Site 5 of 11 in cluster H

Relative: RCRA-SQG:

Higher Date Form Received by Agency: 20010112

**EXPRESS AUTO REPAIR** Handler Name: Actual:

8185 SIERRA AVE 1312 ft. Handler Address: Handler City, State, Zip: FONTANA, CA 92335

> EPA ID: CAR000090001 Contact Name: SAMER DAOUD Contact Address: 8185 SIERRA AVE Contact City, State, Zip: FONTANA, CA 92335 Contact Telephone: 909-854-2820

Contact Fax: Not reported Contact Email: Not reported Contact Title: Not reported EPA Region: 09 Private Land Type:

Federal Waste Generator Description: **Small Quantity Generator** 

Non-Notifier: Not reported Biennial Report Cycle: Not reported Accessibility: Not reported Active Site Indicator: Handler Activities State District Owner: Not reported State District: Not reported Mailing Address: 8185 SIERRA AVE Mailing City, State, Zip: FONTANA, CA 92335 Owner Name: **EXPRESS AUTO REPAIR** 

Owner Type: Private Operator Name: Not reported Not reported Operator Type:

Short-Term Generator Activity: No Importer Activity: No Mixed Waste Generator: No Transporter Activity: No Transfer Facility Activity: Nο Recycler Activity with Storage: No Small Quantity On-Site Burner Exemption: No Smelting Melting and Refining Furnace Exemption: No **Underground Injection Control:** No Off-Site Waste Receipt: No Universal Waste Indicator: No Universal Waste Destination Facility: No Federal Universal Waste: No

Active Site Fed-Reg Treatment Storage and Disposal Facility: Not reported Active Site Converter Treatment storage and Disposal Facility: Not reported Active Site State-Reg Treatment Storage and Disposal Facility: Not reported

Active Site State-Reg Handler:

Federal Facility Indicator: Not reported

Hazardous Secondary Material Indicator: NN **ECHO** 

Distance EDR ID Number
Elevation Site EDR ID Number
Database(s) EPA ID Number

**EXPRESS AUTO REPAIR (Continued)** 

1004676826

Sub-Part K Indicator: Not reported Commercial TSD Indicator: No

Treatment Storage and Disposal Type: Not reported 2018 GPRA Permit Baseline: Not on the Baseline 2018 GPRA Renewals Baseline: Not on the Baseline Permit Renewals Workload Universe: Not reported Permit Workload Universe: Not reported Permit Progress Universe: Not reported Post-Closure Workload Universe: Not reported Closure Workload Universe: Not reported

202 GPRA Corrective Action Baseline:

Corrective Action Workload Universe:

Subject to Corrective Action Universe:

No
Non-TSDFs Where RCRA CA has Been Imposed Universe:

TSDFs Potentially Subject to CA Under 3004 (u)/(v) Universe:

TSDFs Only Subject to CA under Discretionary Auth Universe:

No

Corrective Action Priority Ranking: No NCAPS ranking

Environmental Control Indicator:

No
Institutional Control Indicator:

No
Human Exposure Controls Indicator:

N/A
Groundwater Controls Indicator:

N/A

Operating TSDF Universe:

Full Enforcement Universe:

Not reported

Not reported

Significant Non-Complier Universe:
Unaddressed Significant Non-Complier Universe:
No Addressed Significant Non-Complier Universe:
No Significant Non-Complier With a Compliance Schedule Universe:
No

Financial Assurance Required:
Handler Date of Last Change:
Recognized Trader-Importer:
No
Recognized Trader-Exporter:
No
Importer of Spent Lead Acid Batteries:
No
Exporter of Spent Lead Acid Batteries:
No

Recycler Activity Without Storage: Not reported Manifest Broker: Not reported

Sub-Part P Indicator: No

Hazardous Waste Summary:

Waste Code: D000
Waste Description: Not Defined

Waste Code: D039

Waste Description: TETRACHLOROETHYLENE

Handler - Owner Operator:

Owner/Operator Indicator: Owner

Owner/Operator Name: EXPRESS AUTO REPAIR

Legal Status:PrivateDate Became Current:Not reportedDate Ended Current:Not reportedOwner/Operator Address:8185 SIERRA AVEOwner/Operator City, State, Zip:FONTANA, CA 92335Owner/Operator Telephone:909-854-2820

Owner/Operator Telephone: 909-854-2820
Owner/Operator Telephone Ext: Not reported
Owner/Operator Fax: Not reported

Direction Distance Elevation

stance EDR ID Number evation Site Database(s) EPA ID Number

Not reported

**EXPRESS AUTO REPAIR (Continued)** 

1004676826

Owner/Operator Email:

Historic Generators:

Receive Date: 20010112

Handler Name: EXPRESS AUTO REPAIR

Federal Waste Generator Description: Small Quantity Generator

State District Owner: Not reported

Large Quantity Handler of Universal Waste:

Recognized Trader Importer:

No
Recognized Trader Exporter:

No
Spent Lead Acid Battery Importer:

No
Spent Lead Acid Battery Exporter:

No
Current Record:

Yes

Non Storage Recycler Activity: Not reported Electronic Manifest Broker: Not reported

List of NAICS Codes and Descriptions:

NAICS Codes: No NAICS Codes Found

Facility Has Received Notices of Violations:

Violations: No Violations Found

**Evaluation Action Summary:** 

Evaluations: No Evaluations Found

FINDS:

Registry ID: 110012226723

Click Here:

Environmental Interest/Information System:

California Hazardous Waste Tracking System - Datamart (HWTS-DATAMART) provides California with information on hazardous waste shipments for generators, transporters, and treatment, storage, and disposal facilities.

RCRAInfo is a national information system that supports the Resource Conservation and Recovery Act (RCRA) program through the tracking of events and activities related to facilities that generate, transport, and treat, store, or dispose of hazardous waste. RCRAInfo allows RCRA program staff to track the notification, permit, compliance, and corrective action activities required under RCRA.

STATE MASTER

<u>Click this hyperlink</u> while viewing on your computer to access additional FINDS: detail in the EDR Site Report.

ECHO:

Envid: 1004676826 Registry ID: 110012226723

DFR URL: http://echo.epa.gov/detailed-facility-report?fid=110012226723

Name: EXPRESS AUTO REPAIR
Address: 8185 SIERRA AVE
City, State, Zip: FONTANA, CA 92335

Direction Distance

Distance Elevation Site EDR ID Number

Database(s) EPA ID Number

H32 RUPART, GARY SWEEPS UST S101591708
NNW 8185 SIERRA AVE CA FID UST N/A

1/8-1/4 FONTANA, CA 92335 0.220 mi.

1159 ft. Site 6 of 11 in cluster H

Relative: SWEEPS UST:

HigherName:RUPART, GARYActual:Address:8185 SIERRA AVE1312 ft.City:FONTANA

City: FONTANA
Status: Active
Comp Number: 15137
Number: 2

Board Of Equalization: 44-020595
Referral Date: 03-24-92
Action Date: 03-24-92
Created Date: 09-23-88
Owner Tank Id: Not reported

SWRCB Tank Id: 36-000-015137-000001

Tank Status: A
Capacity: 1
Active Date: 09-23-88

Tank Use: UNKNOWN STG: P

Content: UNKNOWN

Number Of Tanks: 2

Name: RUPART, GARY Address: 8185 SIERRA AVE

City: FONTANA
Status: Active
Comp Number: 15137
Number: 2

Board Of Equalization: 44-020595
Referral Date: 03-24-92
Action Date: 03-24-92
Created Date: 09-23-88
Owner Tank Id: Not reported

SWRCB Tank ld: 36-000-015137-000002

Tank Status: A
Capacity: 1
Active Date: 09-23-88
Tank Use: UNKNOWN

STG: P

Content: UNKNOWN Number Of Tanks: Not reported

CA FID UST:

Facility ID: 36008703 Regulated By: **UTNKA** Regulated ID: Not reported Cortese Code: Not reported SIC Code: Not reported Facility Phone: Not reported Not reported Mail To: Mailing Address: 8201 SIERRA AVE Mailing Address 2: Not reported Mailing City, St, Zip: **FONTANA 92335** Contact: Not reported

Direction Distance

**EDR ID Number** Elevation Site Database(s) **EPA ID Number** 

**RUPART, GARY (Continued)** S101591708

Contact Phone: Not reported Not reported DUNs Number: NPDES Number: Not reported Not reported EPA ID: Comments: Not reported Status: Active

H33 **MANDOS ALTERNATORS** RCRA NonGen / NLR

1024864905 8183 SIERRA AVE CAL000433472

1/8-1/4 FONTANA, CA 92335

0.220 mi.

NNW

1159 ft. Site 7 of 11 in cluster H Relative: RCRA NonGen / NLR:

Higher Date Form Received by Agency: 20180205

Handler Name: MANDOS ALTERNATORS

Actual:

Handler Address: 8183 SIERRA AVE 1312 ft. Handler City, State, Zip: FONTANA, CA 92335 EPA ID: CAL000433472

Contact Name: **LUIS VIZCAINO** Contact Address: 832 BUNKERHILL DR Contact City, State, Zip: SAN BERNARDINO, CA 92410

Contact Telephone: 909-961-9933 Contact Fax: Not reported

Contact Email: LUISVIZCAINO\_90@ICLOUD.COM

Contact Title: Not reported EPA Region: 09

Land Type: Not reported

Federal Waste Generator Description: Not a generator, verified

Non-Notifier: Not reported Biennial Report Cycle: Not reported Accessibility: Not reported Active Site Indicator: Handler Activities State District Owner: Not reported State District: Not reported Mailing Address: 8183 SIERRA AVE Mailing City, State, Zip: FONTANA, CA 92335

LUIS ARMANDO VIZCAINO Owner Name: Owner Type: Other

LUIS VIZCAINO Operator Name:

Operator Type: Other Short-Term Generator Activity: No Importer Activity: No Mixed Waste Generator: Nο Transporter Activity: No Transfer Facility Activity: No Recycler Activity with Storage: No Small Quantity On-Site Burner Exemption: No Smelting Melting and Refining Furnace Exemption: No **Underground Injection Control:** No Off-Site Waste Receipt: No Universal Waste Indicator: Yes Universal Waste Destination Facility: Yes

Active Site Fed-Reg Treatment Storage and Disposal Facility: Not reported Active Site Converter Treatment storage and Disposal Facility: Not reported Active Site State-Reg Treatment Storage and Disposal Facility: Not reported

No

Active Site State-Reg Handler:

Federal Universal Waste:

MAP FINDINGS Map ID Direction

Distance

**EDR ID Number** Elevation Site Database(s) **EPA ID Number** 

#### **MANDOS ALTERNATORS (Continued)**

1024864905

Federal Facility Indicator: Not reported

Hazardous Secondary Material Indicator: Ν

Sub-Part K Indicator: Not reported

Commercial TSD Indicator: No

Treatment Storage and Disposal Type: Not reported 2018 GPRA Permit Baseline: Not on the Baseline 2018 GPRA Renewals Baseline: Not on the Baseline Permit Renewals Workload Universe: Not reported Permit Workload Universe: Not reported Permit Progress Universe: Not reported Post-Closure Workload Universe: Not reported Closure Workload Universe: Not reported

202 GPRA Corrective Action Baseline: No Corrective Action Workload Universe: No Subject to Corrective Action Universe: No Non-TSDFs Where RCRA CA has Been Imposed Universe: No TSDFs Potentially Subject to CA Under 3004 (u)/(v) Universe: Nο TSDFs Only Subject to CA under Discretionary Auth Universe: No

Corrective Action Priority Ranking: No NCAPS ranking

**Environmental Control Indicator:** No Institutional Control Indicator: No Human Exposure Controls Indicator: N/A Groundwater Controls Indicator: N/A

Operating TSDF Universe: Not reported Full Enforcement Universe: Not reported

Significant Non-Complier Universe: No Unaddressed Significant Non-Complier Universe: No Addressed Significant Non-Complier Universe: No Significant Non-Complier With a Compliance Schedule Universe: No

Financial Assurance Required: Not reported Handler Date of Last Change: 20180907 Recognized Trader-Importer: No Recognized Trader-Exporter: No Importer of Spent Lead Acid Batteries: No

Exporter of Spent Lead Acid Batteries: No Recycler Activity Without Storage: No Manifest Broker: No Sub-Part P Indicator: No

Handler - Owner Operator:

Owner/Operator Indicator: Operator Owner/Operator Name: **LUIS VIZCAINO** 

Legal Status: Other Date Became Current: Not reported Date Ended Current: Not reported

Owner/Operator Address: 832 BUNKERHILL DR

Owner/Operator City, State, Zip: SAN BERNARDINO, CA 92410

Owner/Operator Telephone: 909-961-9933 Owner/Operator Telephone Ext: Not reported Owner/Operator Fax: Not reported Owner/Operator Email: Not reported

Owner/Operator Indicator: Owner

Owner/Operator Name: LUIS ARMANDO VIZCAINO

Legal Status: Other Date Became Current: Not reported

Direction Distance

**EDR ID Number** Elevation Site Database(s) **EPA ID Number** 

MANDOS ALTERNATORS (Continued)

1024864905

Date Ended Current: Not reported 832 BUNKERHILL Owner/Operator Address:

Owner/Operator City, State, Zip: SAN BERNARDINO, CA 92410

Owner/Operator Telephone: 909-961-9933 Owner/Operator Telephone Ext: Not reported Owner/Operator Fax: Not reported Owner/Operator Email: Not reported

Historic Generators:

Receive Date: 20180205

Handler Name: MANDOS ALTERNATORS

Federal Waste Generator Description: Not a generator, verified

State District Owner: Not reported

Large Quantity Handler of Universal Waste: No Recognized Trader Importer: No Recognized Trader Exporter: No Spent Lead Acid Battery Importer: No Spent Lead Acid Battery Exporter: No Current Record: Yes

Non Storage Recycler Activity: Not reported Electronic Manifest Broker: Not reported

List of NAICS Codes and Descriptions:

NAICS Code: 811198

NAICS Description: ALL OTHER AUTOMOTIVE REPAIR AND MAINTENANCE

Facility Has Received Notices of Violations:

Violations: No Violations Found

**Evaluation Action Summary:** 

Evaluations: No Evaluations Found

H34 **EXPRESS AUTO REPAIR** San Bern. Co. Permit

NNW 8185 SIERRA AVE

1/8-1/4 FONTANA, CA 92335

0.220 mi.

1159 ft. Site 8 of 11 in cluster H

Relative: San Bern. Co. Permit: Higher Name: **EXPRESS AUTO REPAIR** 

Address: 8185 SIERRA AVE Actual: City,State,Zip: FONTANA, CA 92335 1312 ft. Region: SAN BERNARDINO

> Facility ID: FA0010416 DAOUD, SAM Owner: Permit Number: PT0017721

Permit Category: HAZARDOUS MATERIALS 1-3 CHEMICALS

Facility Status: **INACTIVE** Expiration Date: 05/31/2018

**EXPRESS AUTO REPAIR** Name: Address: 8185 SIERRA AVE City,State,Zip: FONTANA, CA 92335 SAN BERNARDINO Region:

Facility ID: FA0010416 S107863346

N/A

**HWTS** 

Direction Distance

Elevation Site Database(s) EPA ID Number

## **EXPRESS AUTO REPAIR (Continued)**

S107863346

**EDR ID Number** 

Owner: DAOUD, SAM Permit Number: PT0017722

Permit Category: SMALL QUANTITY GENERATOR

Facility Status: INACTIVE Expiration Date: 05/31/2018

HWTS:

Name: EXPRESS AUTO REPAIR

Address: 8185 SIERRA AVE

Address 2: Not reported

 City, State, Zip:
 FONTANA, CA 92335

 EPA ID:
 CAR000090001

 Inactive Date:
 06/30/2015

Create Date: 04/03/2001
Last Act Date: 04/03/2001
Mailing Name: Not reported
Mailing Address: 8185 SIERRA AVE
Mailing Address 2: Not reported

Mailing City, State, Zip: FONTANA, CA 923350000 Owner Name: MAHA DAOUD GEN PTNR

Owner Address: 8185 SIERRA AVE

Owner Address 2: Not reported

Owner City, State, Zip: FONTANA, CA 923350000

Contact Name: GEORGIA STUART BOOKKEEPER

Contact Address: 8185 SIERRA AVE
Contact Address 2: Not reported

City, State, Zip: FONTANA, CA 92335

Facility Status: Inactive
Facility Type: PERMANENT
Category: FEDERAL
Latitude: 34.105134
Longitude: -117.435702

NAICS:

EPA ID: CAR000090001

Create Date: 2002-03-14 16:36:30.000

NAICS Code: 811111

NAICS Description: General Automotive Repair
Issued EPA ID Date: 2001-04-03 00:00:00
Inactive Date: 2015-06-30 00:00:00
Facility Name: EXPRESS AUTO REPAIR

Facility Address:

Facility Address:

Facility Address 2:

Facility City:

FONTANA

Facility County:

Not reported

Not reported

Facility State: CA

Facility Zip: 923350000

Direction Distance

**EDR ID Number** Elevation Site Database(s) **EPA ID Number** 

135 **FONTANA WATER COMPANY** HIST UST U001574848 SW

8440 NUEVO AVE N/A

1/8-1/4 FONTANA, CA 92335

0.227 mi. 1199 ft.

HIST UST: Relative:

Lower FONTANA WATER COMPANY Name:

8440 NUEVO AVE Address: Actual: City,State,Zip: FONTANA, CA 92335 1281 ft.

Site 1 of 2 in cluster I

File Number: Not reported URL: Not reported Region: STATE Facility ID: 00000008542 Facility Type: Other

Other Type: PUBLIC UTILITY Contact Name: I.G. HOLMBERG Telephone: 8184486183

Owner Name: SAN GABRIEL VALLEY WATER COMPA

11142 EAST GARVEY AVENUE Owner Address:

Owner City, St, Zip: EL MONTE, CA 91733

0002 Total Tanks:

Tank Num: 001 Container Num: 5 Year Installed: 1977 Tank Capacity: 00005000 Tank Used for: **PRODUCT** Type of Fuel: **UNLEADED** Container Construction Thickness: Not reported

Leak Detection: None

Tank Num: 002 Container Num:

Year Installed: Not reported Tank Capacity: 00000500 Tank Used for: **PRODUCT REGULAR** Type of Fuel: Container Construction Thickness: Not reported Leak Detection: None

**FONTANA WATER COMPANY** HIST UST \$118410214

SW **8440 NUEVO ST** 1/8-1/4 FONTANA, CA 92335

0.227 mi.

136

1199 ft. Site 2 of 2 in cluster I

HIST UST: Relative:

Lower FONTANA WATER COMPANY Name:

Address: 8440 NUEVO ST Actual: City,State,Zip: FONTANA, CA 92335 1281 ft.

File Number: 0002A5D1

URL: http://geotracker.waterboards.ca.gov/ustpdfs/pdf/0002A5D1.pdf

Region: Not reported Facility ID: Not reported Facility Type: Not reported Other Type: Not reported Contact Name: Not reported Telephone: Not reported Owner Name: Not reported N/A

Direction Distance

**EDR ID Number** Elevation Site Database(s) **EPA ID Number** 

## **FONTANA WATER COMPANY (Continued)**

S118410214

Owner Address: Not reported Not reported Owner City, St, Zip: Total Tanks: Not reported

Tank Num: Not reported Container Num: Not reported Not reported Year Installed: Not reported Tank Capacity: Tank Used for: Not reported Type of Fuel: Not reported Container Construction Thickness: Not reported Leak Detection: Not reported

Click here for Geo Tracker PDF:

**GOTZ DOMESTIC & FOREIGN AUTO REPAIR LLC** H37 **RCRA NonGen / NLR** 1026827029 NNW CAL000461984

8171 SIERRA AVE FONTANA, CA 92335 1/8-1/4

0.237 mi.

1253 ft. Site 9 of 11 in cluster H

Relative: RCRA NonGen / NLR:

Contact Fax:

Higher Date Form Received by Agency: 20210421

GOTZ DOMESTIC & FOREIGN AUTO REPAIR LLC Handler Name: Actual: Handler Address: 8171 SIERRA AVE 1314 ft. Handler City, State, Zip: FONTANA. CA 92335

EPA ID: CAL000461984 Contact Name: **ROGER GOTZ** 9937 WALNUT GROVE AVE Contact Address:

Contact City, State, Zip: RIVERSIDE, CA 92503 Contact Telephone: 951-329-0864

Contact Email: ROGERGOTZ@YAHOO.COM

Contact Title: Not reported

EPA Region: 09 Land Type: Not reported

Federal Waste Generator Description: Not a generator, verified

Non-Notifier: Not reported Biennial Report Cycle: Not reported Accessibility: Not reported Active Site Indicator: Not reported State District Owner: Not reported State District: Not reported

Mailing Address: 9937 WALNUT GROVE AVE Mailing City, State, Zip: RIVERSIDE, CA 92503

Owner Name: GOTZ DOMESTIC & FOREIGN AUTO REPAIR LL

Not reported

Owner Type: Other

Operator Name: **ROGER GOTZ** 

Operator Type: Other Short-Term Generator Activity: No Importer Activity: No Mixed Waste Generator: No Transporter Activity: No Transfer Facility Activity: No Recycler Activity with Storage: No Small Quantity On-Site Burner Exemption: No Smelting Melting and Refining Furnace Exemption: No **Underground Injection Control:** No

Map ID MAP FINDINGS
Direction

Distance Elevation Site

Database(s)

## GOTZ DOMESTIC & FOREIGN AUTO REPAIR LLC (Continued)

1026827029

**EDR ID Number** 

**EPA ID Number** 

Off-Site Waste Receipt:

Universal Waste Indicator:

Universal Waste Destination Facility:

No Federal Universal Waste:

No

Active Site Fed-Reg Treatment Storage and Disposal Facility:
Active Site Converter Treatment storage and Disposal Facility:
Not reported
Not reported
Not reported
Not reported

Active Site State-Reg Handler: --Federal Facility Indicator: No

Federal Facility Indicator:

Hazardous Secondary Material Indicator:

Not reported
N

Sub-Part K Indicator: Not reported

Commercial TSD Indicator: No

Treatment Storage and Disposal Type: Not reported 2018 GPRA Permit Baseline: Not on the Baseline 2018 GPRA Renewals Baseline: Not on the Baseline Permit Renewals Workload Universe: Not reported Permit Workload Universe: Not reported Permit Progress Universe: Not reported Post-Closure Workload Universe: Not reported Closure Workload Universe: Not reported

202 GPRA Corrective Action Baseline:

Corrective Action Workload Universe:

No Subject to Corrective Action Universe:

No Non-TSDFs Where RCRA CA has Been Imposed Universe:

No TSDFs Potentially Subject to CA Under 3004 (u)/(v) Universe:

No TSDFs Only Subject to CA under Discretionary Auth Universe:

No

Corrective Action Priority Ranking: No NCAPS ranking

Environmental Control Indicator:

Institutional Control Indicator:

No
Human Exposure Controls Indicator:

N/A
Groundwater Controls Indicator:

N/A

Operating TSDF Universe:

Full Enforcement Universe:

Not reported

Not reported

Significant Non-Complier Universe: No
Unaddressed Significant Non-Complier Universe: No
Addressed Significant Non-Complier Universe: No
Significant Non-Complier With a Compliance Schedule Universe: No

Financial Assurance Required: Not reported Handler Date of Last Change: 20210422 Recognized Trader-Importer: No Recognized Trader-Exporter: No Importer of Spent Lead Acid Batteries: No Exporter of Spent Lead Acid Batteries: No Recycler Activity Without Storage: No Manifest Broker: No Sub-Part P Indicator: No

Handler - Owner Operator:

Owner/Operator Indicator:
Owner/Operator Name:
ROGER GOTZ
Legal Status:
Other
Date Became Current:
Not reported
Not reported

Owner/Operator Address: 9937 WALNUT GROVE AVE Owner/Operator City,State,Zip: RIVERSIDE, CA 92503

Owner/Operator Telephone: 951-329-0864

Direction Distance

**EDR ID Number** Elevation Site Database(s) **EPA ID Number** 

#### **GOTZ DOMESTIC & FOREIGN AUTO REPAIR LLC (Continued)**

1026827029

Owner/Operator Telephone Ext: Not reported Not reported Owner/Operator Fax: Owner/Operator Email: Not reported

Owner/Operator Indicator: Owner

Owner/Operator Name: GOTZ DOMESTIC & FOREIGN AUTO REPAIR LL

Legal Status: Other Date Became Current: Not reported Date Ended Current: Not reported Owner/Operator Address: 8171 SIERRA AVE FONTANA, CA 92335 Owner/Operator City, State, Zip:

Owner/Operator Telephone: 951-329-0864 Owner/Operator Telephone Ext: Not reported Owner/Operator Fax: Not reported Owner/Operator Email: Not reported

Historic Generators:

Receive Date: 20210421

Handler Name: GOTZ DOMESTIC & FOREIGN AUTO REPAIR LLC Federal Waste Generator Description: Not a generator, verified

State District Owner: Not reported

Large Quantity Handler of Universal Waste: No Recognized Trader Importer: No Recognized Trader Exporter: No Spent Lead Acid Battery Importer: No Spent Lead Acid Battery Exporter: No Current Record: Yes Non Storage Recycler Activity: No Electronic Manifest Broker: No

List of NAICS Codes and Descriptions:

NAICS Code: 811111

NAICS Description: GENERAL AUTOMOTIVE REPAIR

Facility Has Received Notices of Violations:

Violations: No Violations Found

**Evaluation Action Summary:** 

Evaluations: No Evaluations Found

**ALL-STAR TRANSMISSIONS** RCRA NonGen / NLR 1024817584

H38 NNW 8171 SIERRA AVE

CAL000321963

1/8-1/4 FONTANA, CA 92335 0.237 mi.

1253 ft. Site 10 of 11 in cluster H

Relative: RCRA NonGen / NLR: Higher Date Form Received by Agency: 20070709

**ALL-STAR TRANSMISSIONS** Handler Name: Actual:

Handler Address: 8171 SIERRA AVE 1314 ft.

Handler City, State, Zip: FONTANA, CA 92335-4043

EPA ID: CAL000321963 Contact Name: **ALL-STAR TRANS** Contact Address: 8171 SIERRA AVE

Contact City, State, Zip: FONTANA, CA 92335-0000 Map ID MAP FINDINGS Direction

Distance Elevation

**EDR ID Number** Site Database(s) **EPA ID Number** 

## **ALL-STAR TRANSMISSIONS (Continued)**

Federal Universal Waste:

1024817584

Contact Telephone: 909-355-3818 Contact Fax: 909-355-6989

DONVO.57@GMAIL.COM Contact Email:

Contact Title: Not reported

EPA Region: 09

Land Type: Not reported

Federal Waste Generator Description: Not a generator, verified

Non-Notifier: Not reported Biennial Report Cycle: Not reported Accessibility: Not reported Active Site Indicator: Handler Activities State District Owner: Not reported State District: Not reported Mailing Address: 8171 SIERRA AVE

Mailing City, State, Zip: FONTANA, CA 92335-4043

Owner Name: **DUONG VO** Owner Type: Other

Operator Name: **ALL-STAR TRANS** 

Operator Type: Other Short-Term Generator Activity: No Importer Activity: No Mixed Waste Generator: No Transporter Activity: No Transfer Facility Activity: No Recycler Activity with Storage: No Small Quantity On-Site Burner Exemption: Nο Smelting Melting and Refining Furnace Exemption: Nο **Underground Injection Control:** No Off-Site Waste Receipt: No Universal Waste Indicator: Yes Universal Waste Destination Facility: Yes

Active Site Fed-Reg Treatment Storage and Disposal Facility: Not reported Active Site Converter Treatment storage and Disposal Facility: Not reported Active Site State-Reg Treatment Storage and Disposal Facility: Not reported

Nο

Active Site State-Reg Handler:

Federal Facility Indicator: Not reported

Hazardous Secondary Material Indicator: Ν Sub-Part K Indicator: Not reported

Commercial TSD Indicator: No

Treatment Storage and Disposal Type: Not reported 2018 GPRA Permit Baseline: Not on the Baseline 2018 GPRA Renewals Baseline: Not on the Baseline Permit Renewals Workload Universe: Not reported

Permit Workload Universe: Not reported Permit Progress Universe: Not reported Post-Closure Workload Universe: Not reported Closure Workload Universe: Not reported 202 GPRA Corrective Action Baseline: No

Corrective Action Workload Universe: No Subject to Corrective Action Universe: No Non-TSDFs Where RCRA CA has Been Imposed Universe: No TSDFs Potentially Subject to CA Under 3004 (u)/(v) Universe: No TSDFs Only Subject to CA under Discretionary Auth Universe: No

Corrective Action Priority Ranking: No NCAPS ranking

**Environmental Control Indicator:** No Institutional Control Indicator: No

Distance
Elevation Site Database(s)

**ALL-STAR TRANSMISSIONS (Continued)** 

1024817584

**EDR ID Number** 

**EPA ID Number** 

Human Exposure Controls Indicator: N/A
Groundwater Controls Indicator: N/A

Operating TSDF Universe:

Full Enforcement Universe:

Not reported
Not reported

Significant Non-Complier Universe: No Unaddressed Significant Non-Complier Universe: No Addressed Significant Non-Complier Universe: No Significant Non-Complier With a Compliance Schedule Universe: No

Financial Assurance Required: Not reported Handler Date of Last Change: 20180905 Recognized Trader-Importer: No Recognized Trader-Exporter: No Importer of Spent Lead Acid Batteries: No Exporter of Spent Lead Acid Batteries: No Recycler Activity Without Storage: No Manifest Broker: No Sub-Part P Indicator: Nο

Handler - Owner Operator:

Owner/Operator Indicator: Operator

Owner/Operator Name: ALL-STAR TRANS

 Legal Status:
 Other

 Date Became Current:
 Not reported

 Date Ended Current:
 Not reported

 Owner/Operator Address:
 8171 SIERRA AVE

Owner/Operator City, State, Zip: FONTANA, CA 92335-0000

Owner/Operator Telephone: 909-355-3818
Owner/Operator Telephone Ext: Not reported
Owner/Operator Fax: Not reported
Owner/Operator Email: Not reported

Owner/Operator Indicator: Owner Owner/Operator Name: **DUONG VO** Legal Status: Other Date Became Current: Not reported Not reported Date Ended Current: Owner/Operator Address: 8171 SIERRA AVE FONTANA, CA 92335 Owner/Operator City, State, Zip: Owner/Operator Telephone: 909-355-3818

Owner/Operator Telephone Ext:

Owner/Operator Fax:

Owner/Operator Email:

Not reported

Not reported

Historic Generators:

Receive Date: 20070709

Handler Name: ALL-STAR TRANSMISSIONS

Federal Waste Generator Description: Not a generator, verified

State District Owner: Not reported

Large Quantity Handler of Universal Waste:

Recognized Trader Importer:

No
Recognized Trader Exporter:

No
Spent Lead Acid Battery Importer:

No
Spent Lead Acid Battery Exporter:

No
Current Record:

Yes

Non Storage Recycler Activity: Not reported

Direction Distance

**EDR ID Number** Elevation Site Database(s) **EPA ID Number** 

**ALL-STAR TRANSMISSIONS (Continued)** 

1024817584

Electronic Manifest Broker: Not reported

List of NAICS Codes and Descriptions:

NAICS Code:

NAICS Description: ALL OTHER WASTE MANAGEMENT SERVICES

Facility Has Received Notices of Violations:

Violations: No Violations Found

**Evaluation Action Summary:** 

Evaluations: No Evaluations Found

**SPEEDWAY MUFFLER** S105697544 H39 **HAZNET** NNW 8171 SIERRA AVE San Bern. Co. Permit N/A **HWTS** 

1/8-1/4 FONTANA, CA 92335

0.237 mi.

1253 ft. Site 11 of 11 in cluster H

Relative: HAZNET:

Higher **ALL-STAR TRANSMISSIONS** Name:

8171 SIERRA AVE Address: Actual:

Not reported Address 2: 1314 ft.

City,State,Zip: FONTANA, CA 923354043

Contact: **ALL-STAR TRANS** Telephone: 9093553818 Mailing Name: Not reported Mailing Address: 8171 SIERRA AVE

2019 Year:

Gepaid: CAL000321963 TSD EPA ID: CAT080013352

CA Waste Code: 221 - Waste oil and mixed oil

Disposal Method: H039 - Other Recovery Of Reclamation For Reuse Including Acid

Regeneration, Organics Recovery Ect

0.00000 Tons:

Year: 2018

Gepaid: CAL000321963 TSD EPA ID: CAT080013352

CA Waste Code: 221 - Waste oil and mixed oil

Disposal Method: H039 - Other Recovery Of Reclamation For Reuse Including Acid

Regeneration, Organics Recovery Ect

Tons: 0.00000

Year: 2017

Gepaid: CAL000321963 TSD EPA ID: CAT080013352

CA Waste Code: 221 - Waste oil and mixed oil

Disposal Method: H039 - Other Recovery Of Reclamation For Reuse Including Acid

Regeneration, Organics Recovery Ect

Tons: 1.539

Year: 2017

Gepaid: CAL000321963 TSD EPA ID: CAD099452708

Direction Distance Elevation

stance EDR ID Number evation Site Database(s) EPA ID Number

SPEEDWAY MUFFLER (Continued)

S105697544

CA Waste Code: 221 - Waste oil and mixed oil

Disposal Method: H039 - Other Recovery Of Reclamation For Reuse Including Acid

Regeneration, Organics Recovery Ect

Tons: 1.14

Year: 2016

 Gepaid:
 CAL000321963

 TSD EPA ID:
 CAT080013352

CA Waste Code: 221 - Waste oil and mixed oil

Disposal Method: H039 - Other Recovery Of Reclamation For Reuse Including Acid

Regeneration, Organics Recovery Ect

Tons: 1.083

Year: 2016

 Gepaid:
 CAL000321963

 TSD EPA ID:
 CAD099452708

CA Waste Code: 221 - Waste oil and mixed oil

Disposal Method: H039 - Other Recovery Of Reclamation For Reuse Including Acid

Regeneration, Organics Recovery Ect

Tons: 2.394

Year: 2015

 Gepaid:
 CAL000321963

 TSD EPA ID:
 CAD099452708

CA Waste Code: 221 - Waste oil and mixed oil

Disposal Method: H039 - Other Recovery Of Reclamation For Reuse Including Acid

Regeneration, Organics Recovery Ect

Tons: 2.641

Additional Info:

Year: 2016

Gen EPA ID: CAL000321963

 Shipment Date:
 20151030

 Creation Date:
 2/4/2016 22:15:36

 Receipt Date:
 20151102

 Manifest ID:
 002943219GBF

 Trans EPA ID:
 CAD982488470

Trans Name: SWIFT OIL & VACUUM INC

Trans 2 EPA ID: Not reported
Trans 2 Name: Not reported
TSDF EPA ID: CAD099452708

Trans Name: INDUSTRIAL SERVICE OIL CO INC

TSDF Alt EPA ID: Not reported TSDF Alt Name: Not reported

Waste Code Description: 221 - Waste oil and mixed oil

RCRA Code: Not reported

Meth Code: H039 - Other Recovery Of Reclamation For Reuse Including Acid

Regeneration, Organics Recovery Ect

Quantity Tons: 1.026
Waste Quantity: 270
Quantity Unit: G

Additional Code 1: Not reported
Additional Code 2: Not reported
Additional Code 3: Not reported
Additional Code 4: Not reported

Direction Distance

**EDR ID Number** Elevation Site Database(s) **EPA ID Number** 

#### SPEEDWAY MUFFLER (Continued)

S105697544

Additional Code 5: Not reported

Shipment Date: 20150805 Creation Date: 11/5/2015 22:15:27 Receipt Date: 20150806

Manifest ID: 002576701GBF Trans EPA ID: CAD982488470

Trans Name: **SWIFT OIL & VACUUM INC** 

Trans 2 EPA ID: Not reported Trans 2 Name: Not reported TSDF EPA ID: CAD099452708

INDUSTRIAL SERVICE OIL CO INC Trans Name:

TSDF Alt EPA ID: Not reported TSDF Alt Name: Not reported

221 - Waste oil and mixed oil Waste Code Description:

RCRA Code: Not reported

Meth Code: H039 - Other Recovery Of Reclamation For Reuse Including Acid

Regeneration, Organics Recovery Ect

Quantity Tons: 0.76 200 Waste Quantity: Quantity Unit: G

Additional Code 1: Not reported Additional Code 2: Not reported Additional Code 3: Not reported Additional Code 4: Not reported Additional Code 5: Not reported

Shipment Date: 20150410 Creation Date: 7/8/2015 22:15:29 Receipt Date: 20150413 Manifest ID: 002576148GBF Trans EPA ID: CAD982488470

Trans Name: SWIFT OIL & VACUUM INC

Trans 2 EPA ID: Not reported Not reported Trans 2 Name: TSDF EPA ID: CAD099452708

Trans Name: INDUSTRIAL SERVICE OIL CO INC

TSDF Alt EPA ID: Not reported TSDF Alt Name: Not reported

221 - Waste oil and mixed oil Waste Code Description:

RCRA Code: Not reported

Meth Code: H039 - Other Recovery Of Reclamation For Reuse Including Acid

Regeneration, Organics Recovery Ect

Quantity Tons: 0.855 Waste Quantity: 225 Quantity Unit: G

Additional Code 1: Not reported Additional Code 2: Not reported Additional Code 3: Not reported Additional Code 4: Not reported Additional Code 5: Not reported

Additional Info:

Year: 2017

Gen EPA ID: CAL000321963

Shipment Date: 20171127

Direction Distance

**EDR ID Number** Elevation Site Database(s) **EPA ID Number** 

#### SPEEDWAY MUFFLER (Continued)

S105697544

Creation Date: 6/13/2018 18:30:46 Receipt Date: 20171128 Manifest ID: 003417765GBF Trans EPA ID: CAD982488470

Trans Name: **SWIFT OIL & VACUUM INC** 

Trans 2 EPA ID: Not reported Trans 2 Name: Not reported TSDF EPA ID: CAT080013352 Trans Name: **DEMENNO KERDOON** 

TSDF Alt EPA ID: Not reported TSDF Alt Name: Not reported

221 - Waste oil and mixed oil Waste Code Description:

RCRA Code: Not reported

Meth Code: H039 - Other Recovery Of Reclamation For Reuse Including Acid

Regeneration, Organics Recovery Ect

**Quantity Tons:** 0.855 Waste Quantity: 225 Quantity Unit: G

Additional Code 1: Not reported Additional Code 2: Not reported Additional Code 3: Not reported Additional Code 4: Not reported Additional Code 5: Not reported

Shipment Date: 20170727

Creation Date: 5/31/2018 18:30:42

Receipt Date: 20170728 Manifest ID: 003417288GBF Trans EPA ID: CAD982488470

Trans Name: SWIFT OIL & VACUUM INC

Trans 2 EPA ID: Not reported Trans 2 Name: Not reported TSDF EPA ID: CAT080013352 Trans Name: **DEMENNO KERDOON** 

TSDF Alt EPA ID: Not reported TSDF Alt Name: Not reported

Waste Code Description: 221 - Waste oil and mixed oil

RCRA Code: Not reported

H039 - Other Recovery Of Reclamation For Reuse Including Acid Meth Code:

Regeneration, Organics Recovery Ect

Quantity Tons: 0.684 Waste Quantity: 180 Quantity Unit: G

Additional Code 1: Not reported Additional Code 2: Not reported Additional Code 3: Not reported Additional Code 4: Not reported Additional Code 5: Not reported

Shipment Date: 20170323 Creation Date: 5/19/2017 18:30:21 Receipt Date: 20170323 Manifest ID: 003417986GBF Trans EPA ID: CAD982488470

Trans Name: SWIFT OIL & VACUUM INC

Trans 2 EPA ID: Not reported Trans 2 Name: Not reported

Direction Distance

**EDR ID Number** Elevation Site Database(s) **EPA ID Number** 

## SPEEDWAY MUFFLER (Continued)

S105697544

TSDF EPA ID: CAD099452708

INDUSTRIAL SERVICE OIL CO INC Trans Name:

TSDF Alt EPA ID: Not reported TSDF Alt Name: Not reported

221 - Waste oil and mixed oil Waste Code Description:

RCRA Code: Not reported

Meth Code: H039 - Other Recovery Of Reclamation For Reuse Including Acid

Regeneration, Organics Recovery Ect

**Quantity Tons:** 1.14 Waste Quantity: 300 Quantity Unit: G

Additional Code 1: Not reported Additional Code 2: Not reported Additional Code 3: Not reported Additional Code 4: Not reported Additional Code 5: Not reported

Additional Info:

Year: 2015

Gen EPA ID: CAL000321963

Shipment Date: 20151030 Creation Date: 2/4/2016 22:15:36 Receipt Date: 20151102 Manifest ID: 002943219GBF Trans EPA ID: CAD982488470

SWIFT OIL & VACUUM INC Trans Name:

Trans 2 EPA ID: Not reported Trans 2 Name: Not reported TSDF EPA ID: CAD099452708

Trans Name: INDUSTRIAL SERVICE OIL CO INC

TSDF Alt EPA ID: Not reported TSDF Alt Name: Not reported

Waste Code Description: 221 - Waste oil and mixed oil

RCRA Code: Not reported

Meth Code: H039 - Other Recovery Of Reclamation For Reuse Including Acid

Regeneration, Organics Recovery Ect

**Quantity Tons:** 1.026 270 Waste Quantity: Quantity Unit: G

Additional Code 1: Not reported Additional Code 2: Not reported Additional Code 3: Not reported Additional Code 4: Not reported Additional Code 5: Not reported

Shipment Date: 20150805 11/5/2015 22:15:27 Creation Date: Receipt Date: 20150806 Manifest ID: 002576701GBF Trans EPA ID: CAD982488470

Trans Name: SWIFT OIL & VACUUM INC

Trans 2 EPA ID: Not reported Trans 2 Name: Not reported TSDF EPA ID: CAD099452708

Trans Name: INDUSTRIAL SERVICE OIL CO INC

TSDF Alt EPA ID: Not reported

Direction Distance

**EDR ID Number** Elevation Site Database(s) **EPA ID Number** 

## SPEEDWAY MUFFLER (Continued)

S105697544

TSDF Alt Name: Not reported

221 - Waste oil and mixed oil Waste Code Description:

RCRA Code: Not reported

Meth Code: H039 - Other Recovery Of Reclamation For Reuse Including Acid

Regeneration, Organics Recovery Ect

Quantity Tons: 0.76 Waste Quantity: 200 Quantity Unit: G

Additional Code 1: Not reported Additional Code 2: Not reported Not reported Additional Code 3: Additional Code 4: Not reported Additional Code 5: Not reported

Shipment Date: 20150410 Creation Date: 7/8/2015 22:15:29 Receipt Date: 20150413 002576148GBF Manifest ID: Trans EPA ID: CAD982488470

SWIFT OIL & VACUUM INC Trans Name:

Trans 2 EPA ID: Not reported Trans 2 Name: Not reported TSDF EPA ID: CAD099452708

Trans Name: INDUSTRIAL SERVICE OIL CO INC

TSDF Alt EPA ID: Not reported TSDF Alt Name: Not reported

221 - Waste oil and mixed oil Waste Code Description:

RCRA Code: Not reported

H039 - Other Recovery Of Reclamation For Reuse Including Acid Meth Code:

Regeneration, Organics Recovery Ect

Quantity Tons: 0.855 Waste Quantity: 225 Quantity Unit:

Additional Code 1: Not reported Additional Code 2: Not reported Additional Code 3: Not reported Additional Code 4: Not reported Additional Code 5: Not reported

San Bern. Co. Permit:

SPEEDWAY MUFFLER Name: Address: 8171 SIERRA AVE City,State,Zip: FONTANA, CA 92335 Region: SAN BERNARDINO

Facility ID: FA0006337

JENNER DAVID RICHARD Owner:

Permit Number: PT0005851

Permit Category: HAZMAT HANDLER 0-10 EMPLOYEES

Facility Status: INACTIVE Expiration Date: 09/30/2007

HWTS:

ALL-STAR TRANSMISSIONS Name:

Address: 8171 SIERRA AVE Address 2: Not reported

City, State, Zip: FONTANA, CA 92335

Direction Distance

Distance Elevation Site EDR ID Number

Database(s) EPA ID Number

#### SPEEDWAY MUFFLER (Continued)

S105697544

EPA ID: CAL000321963
Inactive Date: 06/30/2020
Create Date: 07/09/2007
Last Act Date: Not reported
Mailing Name: Not reported
Mailing Address: 8171 SIERRA AVE
Mailing Address 2: Not reported

Mailing City, State, Zip: FONTANA, CA 923354043

Owner Name: DUONG VO
Owner Address: 8171 SIERRA AVE
Owner Address 2: Not reported
Owner City,State,Zip: FONTANA, CA 92335

Contact Name:

Contact Address:

Contact Address:

Contact Address:

Contact Address 2:

FONTANA, CA 9233

ALL-STAR TRANS

8171 SIERRA AVE

Not reported

City,State,Zip: FONTANA, CA 923350000

Facility Status: Inactive
Facility Type: PERMANENT
Category: STATE
Latitude: 34.105362
Longitude: -117.435824

NAICS:

EPA ID: CAL000321963

Create Date: 2007-07-09 13:31:48.113

NAICS Code: 99999

NAICS Description: Not Otherwise Specified Issued EPA ID Date: 2007-07-09 13:31:48.08300 Inactive Date: 2020-06-30 00:00:00

Facility Name: ALL-STAR TRANSMISSIONS

Facility Address: 8171 SIERRA AVE
Facility Address 2: Not reported
Facility City: FONTANA
Facility County: Not reported

Facility State: CA

Facility Zip: 923354043

CIRCLE K STORE #2705802 LUST S108744577

 J40
 CIRCLE K STORE #2705802
 LUST S10874

 NNW
 16900 FOOTHILL BLVD
 CERS HAZ WASTE N/A

 1/4-1/2
 FONTANA, CA 92335
 CERS TANKS

 0.329 mi.
 San Bern. Co. Permit

 1735 ft.
 Site 1 of 3 in cluster J
 CERS

Relative: LUST:
Higher Name: CIRCLE K #5802

Actual:Address:16900 FOOTHILL BOULEVARD1323 ft.City,State,Zip:FONTANA, CA 92335

Lead Agency: SAN BERNARDINO COUNTY

Case Type: LUST Cleanup Site

Geo Track: http://geotracker.waterboards.ca.gov/profile\_report.asp?global\_id=T0607122160

Global Id: T0607122160
Latitude: 34.107004
Longitude: -117.435309

Status: Completed - Case Closed

Status Date: 02/24/2005
Case Worker: Not reported
RB Case Number: 083604012T

Direction Distance

Elevation Site Database(s) EPA ID Number

# CIRCLE K STORE #2705802 (Continued)

S108744577

**EDR ID Number** 

Local Agency:Not reportedFile Location:Local AgencyLocal Case Number:2004018Potential Media Affect:SoilPotential Contaminants of Concern:GasolineSite History:Not reported

LUST:

 Global Id:
 T0607122160

 Action Type:
 Other

 Date:
 05/27/2004

 Action:
 Leak Reported

 Global Id:
 T0607122160

 Action Type:
 REMEDIATION

 Date:
 05/05/2005

 Action:
 Not reported

 Global Id:
 T0607122160

 Action Type:
 Other

 Date:
 05/20/2004

 Action:
 Leak Stopped

 Global Id:
 T0607122160

 Action Type:
 ENFORCEMENT

 Date:
 02/24/2005

Action: Closure/No Further Action Letter

 Global Id:
 T0607122160

 Action Type:
 Other

 Date:
 05/20/2004

 Action:
 Leak Discovery

LUST:

Global Id: T0607122160

Status: Open - Case Begin Date

Status Date: 05/20/2004

Global Id: T0607122160

Status: Open - Site Assessment

Status Date: 05/21/2004

Global Id: T0607122160

Status: Open - Site Assessment

Status Date: 06/04/2004

Global Id: T0607122160

Status: Completed - Case Closed

Status Date: 02/24/2005

Name: TOSCO/ UNOCAL #6319
Address: 16900 FOOTHILL BLVD
City,State,Zip: FONTANA, CA 92335
Lead Agency: SAN BERNARDINO COUNTY

Case Type: LUST Cleanup Site

Geo Track: http://geotracker.waterboards.ca.gov/profile\_report.asp?global\_id=T0607100483

Direction Distance

Elevation Site Database(s) EPA ID Number

## CIRCLE K STORE #2705802 (Continued)

S108744577

**EDR ID Number** 

Global Id: T0607100483 Latitude: 34.107004 Longitude: -117.435309

Status: Completed - Case Closed

Status Date: 08/01/1998

Case Worker: JC

RB Case Number: 083603195T

Local Agency: SAN BERNARDINO COUNTY

File Location: Local Agency
Local Case Number: 98106
Potential Media Affect: Soil
Potential Contaminants of Concern: Gasoline
Site History: Not reported

LUST:

Global Id: T0607100483

Contact Type:
Contact Name:

Organization Name:
Address:
City:
SAN BERNARDINO
SAN

Phone Number: Not reported

LUST:

 Global Id:
 T0607100483

 Action Type:
 Other

 Date:
 04/14/1998

 Action:
 Leak Reported

 Global Id:
 T0607100483

 Action Type:
 ENFORCEMENT

 Date:
 08/01/1998

Action: Closure/No Further Action Letter

LUST:

Global Id: T0607100483

Status: Open - Case Begin Date

Status Date: 02/18/1998

Global Id: T0607100483

Status: Open - Site Assessment

Status Date: 04/14/1998

Global Id: T0607100483

Status: Completed - Case Closed

Status Date: 08/01/1998

CERS HAZ WASTE:

Name: CIRCLE K STORE #2705802 Address: 16900 FOOTHILL BLVD City,State,Zip: FONTANA, CA 92335

 Site ID:
 19143

 CERS ID:
 10045669

CERS Description: Hazardous Waste Generator

Direction Distance

Elevation Site Database(s) EPA ID Number

# CIRCLE K STORE #2705802 (Continued)

S108744577

**EDR ID Number** 

CERS TANKS:

Name: CIRCLE K STORE #2705802 Address: 16900 FOOTHILL BLVD City,State,Zip: FONTANA, CA 92335

Site ID: 19143 CERS ID: 10045669

CERS Description: Underground Storage Tank

San Bern. Co. Permit:

Name: CIRCLE K STORE #2705802
Address: 16900 FOOTHILL BLVD
City,State,Zip: FONTANA, CA 92335
Region: SAN BERNARDINO

Facility ID: FA0006749

Owner: CIRCLE K STORES INC.

Permit Number: PT0002172

Permit Category: HAZMAT HANDLER, UST ONLY - PER YEAR

Facility Status: ACTIVE Expiration Date: 10/31/2022

Name: CIRCLE K STORE #2705802
Address: 16900 FOOTHILL BLVD
City,State,Zip: FONTANA, CA 92335
Region: SAN BERNARDINO

Facility ID: FA0006749

Owner: CIRCLE K STORES INC.

Permit Number: PT0002173

Permit Category: WASTE INCIDENTAL UST OPERATION ONLY -PER YEAR

Facility Status: ACTIVE Expiration Date: 10/31/2022

Name: CIRCLE K STORE #2705802
Address: 16900 FOOTHILL BLVD
City,State,Zip: FONTANA, CA 92335
Region: SAN BERNARDINO

Facility ID: FA0006749

Owner: CIRCLE K STORES INC.

Permit Number: PT0025706

Permit Category: COMPLEX ANNUAL INSP VPH/ > 8 DISP (PER TANK)

Facility Status: ACTIVE Expiration Date: 10/31/2022

Name: CIRCLE K STORE #2705802
Address: 16900 FOOTHILL BLVD
City,State,Zip: FONTANA, CA 92335
Region: SAN BERNARDINO
Footility ID: FA0006740

Facility ID: FA0006749

Owner: CIRCLE K STORES INC.

Permit Number: PT0025707

Permit Category: COMPLEX ANNUAL INSP VPH/ > 8 DISP (PER TANK)

Facility Status: ACTIVE Expiration Date: 10/31/2022

Name: CIRCLE K STORE #2705802 Address: 16900 FOOTHILL BLVD City,State,Zip: FONTANA, CA 92335

Direction Distance

Elevation Site Database(s) EPA ID Number

# CIRCLE K STORE #2705802 (Continued)

S108744577

**EDR ID Number** 

Region: SAN BERNARDINO

Facility ID: FA0006749

Owner: CIRCLE K STORES INC.

Permit Number: PT0025708

Permit Category: COMPLEX ANNUAL INSP VPH/ > 8 DISP (PER TANK)

Facility Status: ACTIVE Expiration Date: 10/31/2022

Name: CIRCLE K STORE #2705802
Address: 16900 FOOTHILL BLVD
City,State,Zip: FONTANA, CA 92335
Region: SAN BERNARDINO

Facility ID: FA0006749

Owner: CIRCLE K STORES INC.

Permit Number: PT0012076

Permit Category: REGULAR UST ANNUAL INSPECTION (PER TANK)

Facility Status: INACTIVE Expiration Date: 10/31/2012

Name: CIRCLE K STORE #2705802
Address: 16900 FOOTHILL BLVD
City,State,Zip: FONTANA, CA 92335
Region: SAN BERNARDINO
Facility ID: FA0006749
Owner: CIRCLE K STORES INC.

Owner: CIRCLE K ST Permit Number: PT0012077

Permit Category: REGULAR UST ANNUAL INSPECTION (PER TANK)

Facility Status: INACTIVE Expiration Date: 10/31/2012

CERS:

Name: CIRCLE K STORE #2705802 Address: 16900 FOOTHILL BLVD City,State,Zip: FONTANA, CA 92335

 Site ID:
 19143

 CERS ID:
 10045669

CERS Description: Chemical Storage Facilities

Violations:

Site ID: 19143

Site Name: CIRCLE K STORE #2705802

Violation Date: 10-27-2021

Citation: HSC 6.7 25284, 25286 - California Health and Safety Code, Chapter 6.7,

Section(s) 25284, 25286

Violation Description: Failure to submit a complete and accurate application for a permit to

operate a UST, or for renewal of the permit.

Violation Notes: Returned to compliance on 11/05/2021. OBSERVATION: CERS Tank

ID#10045669-003 (Diesel) Tank Information lists Dispensers as being Single Walled. Dispensers were observed as being double walled.

CORRECTIVE ACTION: Update CERS Tank Information page for CERS Tank ID#10045669-003 field Under Dispenser Containment (UDC) > Construction

Type to "Double-Walled."

Violation Division: San Bernardino County Fire Department

Violation Program: UST Violation Source: UST,

Site ID: 19143

Distance EDR ID Number Elevation Site EDR ID Number Database(s) EPA ID Number

CIRCLE K STORE #2705802 (Continued)

S108744577

Site Name: CIRCLE K STORE #2705802

Violation Date: 09-28-2015

Citation: 23 CCR 16 2638 - California Code of Regulations, Title 23, Chapter 16,

Section(s) 2638

Violation Description: Failure to test leak detection equipment as required every 12 months

(VPH, sensor, LLD, ATG, etc.) and/or submit monitoring system certification to the CUPA within 30 days of completion of the test

Violation Notes: Returned to compliance on 09/28/2015. MONITORING CERTIFICATION WAS DUE

ON 9/10/15 AND IS PAST DUE. COMPLIANCE REQUIREMENT: ANNUAL MONITORING

CERTIFICATION WAS COMPLETED TODAY. ENUSRE NEXT MONITORING CERTIFICATION IS COMPLETED BY 9/10/16. VIOLATION CORRECTED.

Violation Division: San Bernardino County Fire Department

Violation Program: UST Violation Source: CERS,

Site ID: 19143

Site Name: CIRCLE K STORE #2705802

Violation Date: 10-01-2019

Citation: 23 CCR 16 2712(b)(1)(G) - California Code of Regulations, Title 23,

Chapter 16, Section(s) 2712(b)(1)(G)

Violation Description: Failure to comply with one or more of the following overfill

prevention equipment requirements: Alert the transfer operator when the tank is 90 percent full by restricting the flow into the tank or triggering an audible and visual alarm; or Restrict delivery of flow to the tank at least 30 minutes before the tank overfills, provided the restriction occurs when the tank is filled to no more than 95 percent of capacity; and activate an audible alarm at least five minutes before the tank overfills; or Provide positive shut-off of flow to the tank when the tank is filled to no more than 95 percent of capacity; or Provide positive shut-off of flow to the tank so that none of the fittings located on the top of the tank are exposed to product due to overfilling. Install/retrofit overfill prevention

equipment that does not use flow restrictors on vent piping to meet overfill prevention equipment requirements when the overfill

prevention equipment is installed, repaired, or replaced on and after October 1, 2018. For USTs installed before October 1, 2018, perform an inspection by October 13, 2018 and every 36 months thereafter. For USTs installed on and after October 1, 2018, perform an inspection at installation and every 36 months thereafter. Inspected within 30 days after a repair to the overfill prevention equipment. Inspected using an applicable manufacturer guidelines, industry codes, engineering standards, or a method approved by a professional engineer. Inspected by a certified UST service technician. Maintain records of overfill

prevention equipment inspection for 36 months.

Violation Notes: Returned to compliance on 11/20/2019. OVERFILL PREVENTION INSPECTION

REPORT DATED 11/5/2018 NOTED FAILURE FOR THE 87 FILL TUBE SHUT OF VALVE SET AT 96%. IMMEDIATELY SUBMIT PLANS TO THIS DEPARTMENT FOR THE REPLACEMENT OF THE PREVIOUSLY MENTIONED FAILED 87 OVERFILL SHUT OFF DEVICE WITH FINAL INSPECTION WITNESSED BY THIS DEPARTMENT WITHIN 30

DAYS.

Violation Division: San Bernardino County Fire Department

Violation Program: UST Violation Source: CERS,

Site ID: 19143

Site Name: CIRCLE K STORE #2705802

Violation Date: 09-22-2016

Distance

Elevation Site Database(s) EPA ID Number

# CIRCLE K STORE #2705802 (Continued)

S108744577

**EDR ID Number** 

Citation: 23 CCR 16 2665 - California Code of Regulations, Title 23, Chapter 16,

Section(s) 2665

Violation Description: Failure of the overfill prevention system to meet one of the following

requirements: Alert the transfer operator when the tank is 90 percent full by restricting the flow into the tank or triggering an audible and visual alarm; or Restrict delivery of flow to the tank at least 30 minutes before the tank overfills, provided the restriction occurs when the tank is filled to no more than 95 percent of capacity; and activate an audible alarm at least five minutes before the tank overfills; or Provide positive shut-off of flow to the tank when the tank is filled to no more than 95 percent of capacity; or Provide positive shut-off of flow to the tank so that none of the fittings located on the top of the tank are exposed to product due to

overfilling.

Violation Notes: Returned to compliance on 09/22/2016. OBSERVATION: THE LIGHT/ VISUAL

EXTERNAL OVERFILL ALARM FAILED WHEN TESTED. COMPLIANCE MET ON SITE: TECHNICIAN REPLACED LIGHT BULB AND RE-TESTED VISUAL ALARM- PASSED

Violation Division: San Bernardino County Fire Department

Violation Program: UST Violation Source: UST CERS,

Site ID: 19143

Site Name: CIRCLE K STORE #2705802

Violation Date: 10-01-2018

Citation: HSC 6.7 25284, 25286 - California Health and Safety Code, Chapter 6.7,

Section(s) 25284, 25286

Violation Description: Failure to submit a complete and accurate application for a permit to

operate a UST, or for renewal of the permit.

Violation Notes: Returned to compliance on 10/25/2018. Observation: Designated operator

statement was submitted on 7/31/17 and needs to be updated via CERS. Received signed copy of the certificate of compliance on 10/25/18. Environmental contact made DO statement correction on CERS. GV Corrective Action: Update Designated operator statement on CERS.

Violation Division: San Bernardino County Fire Department

Violation Program: UST Violation Source: CERS,

Site ID: 19143

Site Name: CIRCLE K STORE #2705802

Violation Date: 10-27-2021 Citation: Un-Specified

Violation Description: UST Program - Administration/Documentation - General Local Ordinance -

Must include violation description and proper ordinance citation in

the "comment" section.

Violation Notes: OBSERVATION: A Cold Start was conducted on 10/19/2021. There was no

notification or UST Plan Check Permit submitted. CORRECTIVE ACTION:

Submit as-built UST Plan Check permit within 30 days.

Violation Division: San Bernardino County Fire Department

Violation Program: UST Violation Source: CERS,

Site ID: 19143

Site Name: CIRCLE K STORE #2705802

Violation Date: 09-22-2016

Citation: 23 CCR 6.7 25284, 25286 - California Code of Regulations, Title 23,

Chapter 6.7, Section(s) 25284, 25286

Violation Description: Failure to submit a complete and accurate application for a permit to

Distance Elevation

vation Site Database(s) EPA ID Number

# CIRCLE K STORE #2705802 (Continued)

S108744577

**EDR ID Number** 

operate a UST, or for renewal of the permit.

Violation Notes: Returned to compliance on 09/23/2016. COMPLIANCE ACTIVITY:

(09/23/2016) UST INFORMATION UPDATED IN CERS. OBSERVATION: THE UST DOCUMENTATION NOTED IN CERS LISTED THE UDCS WITHOUT SECONDARY CONTAINMENT. DURING THE INSPECTION, FACILITY'S UDCS WERE OBSERVED TO HAVE SECONDARY CONTAINMENT. COMPLIANCE REQUIREMENT: UPDATE UST

INFORMATION IN CERS WITH THE CORRECT INFORMATION.

Violation Division: San Bernardino County Fire Department

Violation Program: UST Violation Source: UST CERS,

Site ID: 19143

Site Name: CIRCLE K STORE #2705802

Violation Date: 10-26-2020

Citation: 23 CCR 16 2641(j) - California Code of Regulations, Title 23, Chapter

16, Section(s) 2641(j)

Violation Description: Failure of the leak detection equipment to be installed, calibrated,

operated, and/or maintained properly.

Violation Notes: Returned to compliance on 10/26/2020. CORRECTIVE ACTION: The Veeder

Root 208 and 304 were replaced and tested/certified operation this date by IDECO. This violation has been corrected. OBSERVATION: The 87 UST Fill and the Vent Sump 304 Brine were not operational this date

and did not activate an audible visual alarm.

Violation Division: San Bernardino County Fire Department

Violation Program: UST Violation Source: CERS,

Site ID: 19143

Site Name: CIRCLE K STORE #2705802

Violation Date: 09-28-2015

Citation: 23 CCR 16 2715 - California Code of Regulations, Title 23, Chapter 16,

Section(s) 2715

Violation Description: Failure to comply with one or more of the designated operator monthly

inspection requirements: failed to inspect the monthly alarm history report; attach a copy of the alarm history; failed to inspect for the presence of liquid or debris in the spill container/spill bucket and under dispenser containment; failed to inspect the under dispenser containment to ensure that monitoring equipment is placed in the proper position; failure to inspect for liquid or debris in the

containment sump where an alarm occurred or for which there is no record of a service visit; or failure to check that all testing and

maintenance has been completed and documented.

Violation Notes: Returned to compliance on 09/22/2016. LIQUID SENSOR ALARM WAS NOT

LISTED ON DO REPORT FOR 5/8/15. COMPLIANCE REQUIREMENT: SUBMIT COPY OF DO REPORT INDICATING CAUSE AND CORRECTIVE ACTION FOR LISTED ALARM

WITHIN 30 DAYS. SUBMIT A SIGNED CERTIFICATE OF COMPLIANCE WITH

REQUIRED DOCUMENTATION.

Violation Division: San Bernardino County Fire Department

Violation Program: UST Violation Source: CERS,

Site ID: 19143

Site Name: CIRCLE K STORE #2705802

Violation Date: 10-26-2020

Citation: HSC 6.7 25290.1(e) - California Health and Safety Code, Chapter 6.7,

Section(s) 25290.1(e)

Violation Description: Failure to maintain the interstitial space such that a breach in the

Distance EDR ID Number
Elevation Site EPA ID Number

# CIRCLE K STORE #2705802 (Continued)

S108744577

primary or secondary containment is detected before the liquid or vapor phase of the hazardous substance stored in the UST tank is released into the environment, i.e., vapor, pressure, hydrostatic

(VPH) monitoring.

Violation Notes: Returned to compliance on 10/27/2021. CORRECTIVE ACTION: The brine was

cleaned up by IDECO this date. Send a certified technician to investigate the brine loss and determine if there are any leaks within thirty (30) days. OBSERVATION: Brine was observed in the bottom of the

sumps for each STP sump.

Violation Division: San Bernardino County Fire Department

Violation Program: UST Violation Source: CERS,

Site ID: 19143

Site Name: CIRCLE K STORE #2705802

Violation Date: 10-27-2021

Citation: 23 CCR 16 2641(h) - California Code of Regulations, Title 23, Chapter

16, Section(s) 2641(h)

Violation Description: Failure to have an approved UST Monitoring Plan.

Violation Notes: OBSERVATION: All (3) Tanks have Under Dispenser Containment (UDC)

Monitoring listed as "Yes" for "UDC Monitoring Stops Flow of Product at Dispenser" - this option is only for electronic stand alone sensors or float and chains, each of which was not observed. In Record Keeping for all 3 tank pages, "No" is selected for Visual Inspection Records - UST owner/operators must maintain records for at least 36 months. CORRECTIVE ACTION: Change Monitoring Plan Field Under Dispenser Containment (UDC) Monitoring > UDC Monitoring Stops Flow of Product at Dispenser to No for all (3) Tank pages. Change field Record Keeping >

Visual Inspection Records to "Yes." Submit the Certificate of

Compliance to ustcompliance@sbcfire.org with a cc to the inspector on

site once the CERS submission has been completed.

Violation Division: San Bernardino County Fire Department

Violation Program: UST Violation Source: CERS,

Site ID: 19143

Site Name: CIRCLE K STORE #2705802

Violation Date: 10-01-2019

Citation: HSC 6.7 25292.1(a) - California Health and Safety Code, Chapter 6.7,

Section(s) 25292.1(a)

Violation Description: Failure to operate the UST system to prevent unauthorized releases

including leaks, spills, and/or overfills.

Violation Notes: Returned to compliance on 11/22/2019. LEAKS OF PRODUCT WERE OBSERVED

INSIDE THE FOLLOWING DISPENSERS: -#7/8 CENTER PRODUCT LINE WEEPING FROM PIPING CONNECTORS ABOVE THE SHEAR VALVE. -#5/6 CENTER AND

WEST-MOST LINES WEEPING PRODUCT ABOVE THE SHEAR VALVE. -#3/4 WEST-MOST LINE WEEPING PRODUCT FROM PIPING CONNECTIONS ABOVE THE SHEAR VALVE. IMMEDIATELY INVESTIGATE THE CAUSE OF THE ABOVE MENTIONED LEAKS AND REPAIR. SUBMIT DOCUMENTATION OF COMPLIANCE TO THIS DEPARTMENT WITHIN 30 DAYS. NOTE: CONTACT THIS DEPARTMENT FOR APPROVAL PRIOR TO ANY

REPAIRS REQUIRING PERMITS.

Violation Division: San Bernardino County Fire Department

Violation Program: UST Violation Source: CERS,

Site ID: 19143

Site Name: CIRCLE K STORE #2705802

Direction Distance

Elevation Site Database(s) EPA ID Number

# CIRCLE K STORE #2705802 (Continued)

S108744577

**EDR ID Number** 

Violation Date: 10-01-2019

Citation: 23 CCR 16 2641(j) - California Code of Regulations, Title 23, Chapter

16, Section(s) 2641(j)

Violation Description: Failure of the leak detection equipment to be installed, calibrated,

operated, and/or maintained properly.

Violation Notes: Returned to compliance on 10/01/2019. DISPENSER #3/4 VR304 SENSOR WAS

NOT PROGRAMMED FOR PUMP SHUT DOWN UPON INITIAL TEST. THE SENSOR WAS PROGRAMMED FOR SHUT DOWN BY THE UST TECHNICIAN AND VIOLATION CORRECTED

DURING INSPECTION.

Violation Division: San Bernardino County Fire Department

Violation Program: UST Violation Source: CERS,

Site ID: 19143

Site Name: CIRCLE K STORE #2705802

Violation Date: 10-01-2019

Citation: HSC 6.95 25508(a)(1) - California Health and Safety Code, Chapter

6.95, Section(s) 25508(a)(1)

Violation Description: Failure to establish and electronically submit an adequate emergency

response plan and procedures for a release or threatened release of a

hazardous material.

Violation Notes: Returned to compliance on 11/12/2019. EMERGENCY RESPONSE TELEPHONE

NUMBER LISTED ON THE PLAN FOR THE LOCAL CUPA IS INCORRECT, NOTING THAT

THE NUMBER IS (909) 386-8401. THE EMERGENCY NUMBER OF THE LOCAL HAZARDOUS MATERIALS EMERGENCY RESPONSE IS (800) 33-TOXIC OR (909) 386-8425. IMMEDIATELY CORRECT THIS DISCREPANCY ON LINE IN CERS AND

SUBMIT CURRENT/CORRECT EMERGENCY RESPONSE PLAN ON LINE IN CERS AND SUBMIT DOCUMENTATION OF COMPLIANCE TO THIS DEPARTMENT WITHIN 30 DAYS.

Violation Division: San Bernardino County Fire Department

Violation Program: HMRRP Violation Source: CERS,

Site ID: 19143

Site Name: CIRCLE K STORE #2705802

Violation Date: 09-22-2016

Citation: HSC 6.7 29291(b) - California Health and Safety Code, Chapter 6.7,

Section(s) 29291(b)

Violation Description: Failure of the UST system to be designed and constructed with a

monitoring system capable of detecting the entry of the hazardous

substance into the secondary containment.

Violation Notes: Returned to compliance on 09/22/2016. OBSERVATION: THE LIQUID SENSOR(

VR 208) LOCATED IN THE DIESEL FILL SUMP FAILED WHEN TESTED. COMPLIANCE MET ON SITE: TECHNICIAN REPLACED AND RE-TESTED NEW SENSOR- PASSED

Violation Division: San Bernardino County Fire Department

Violation Program: UST Violation Source: CERS,

Site ID: 19143

Site Name: CIRCLE K STORE #2705802

Violation Date: 09-28-2015

Citation: HSC 6.95 25508(d) - California Health and Safety Code, Chapter 6.95,

Section(s) 25508(d)

Violation Description: Failure to complete and/or electronically submit a business plan when

storing/handling a hazardous material at or above reportable

quantities.

Violation Notes: Returned to compliance on 09/22/2016. CERS SUBMITTAL DID NOT INCLUDE

HAZARDOUS WASTE INVENTORY GENERATED AT FACILITY. COMPLIANCE

Direction Distance

Elevation Site Database(s) EPA ID Number

# CIRCLE K STORE #2705802 (Continued)

S108744577

**EDR ID Number** 

REQUIREMENT: UPDATED CERS TO INCLUDE HAZARDOUS WASTE INVENTORY GENERATED AT FACILITY. SUBMIT A SIGNED CERTIFICATE OF COMPLIANCE

WITHIN 30 DAYS.

Violation Division: San Bernardino County Fire Department

Violation Program: HMRRP Violation Source: CERS,

Site ID: 19143

Site Name: CIRCLE K STORE #2705802

Violation Date: 10-01-2019

Citation: 23 CCR 16 2716(e) - California Code of Regulations, Title 23, Chapter

16, Section(s) 2716(e)

Violation Description: For designated operator (DO) monthly inspections conducted before

October 1, 2018, failure to comply with one or more of the following requirements: Be performed by an ICC certified DO. Inspect monthly alarm history report, check that alarms are documented and responded

to appropriately, and attach a copy. Inspect for the presence of liquid/debris in spill containers. Inspect for the presence of

liquid/debris in under dispenser containment (UDC) and ensure that the monitoring equipment is positioned correctly. Inspect for liquid or debris in containment sumps where an alarm occurred with no service visit. Check that all testing and maintenance has been completed and documented. Verify that all facility employees have been trained in accordance with 23 CCR 2715(c). For designated operator (DO) 30 day inspections conducted on and after October 1, 2018, failure to conduct the designated UST operator visual inspection at least once every 30

days.

Violation Notes: Returned to compliance on 10/31/2019. FACILITY HAS FAILED TO PROVIDE

UST DESIGNATED OPERATOR TRAINING FOR THE FOLLOWING EMPLOYEES: -DARIUS JONES - NOTED ON SEPTEMBER MONTHLY REPORT -SAMUEL RODRIGUEZ- NOTED ON THE SEPTEMBER AND OCTOBER MONTHLY REPORT. IMMEDIATELY PROVIDE TRAINING THE THE ABOVE NAMED EMPLOYEES AND SUBMIT DOCUMENTATION OF COMPLIANCE

TO THIS DEPARTMENT WITHIN 30 DAYS.

Violation Division: San Bernardino County Fire Department

Violation Program: UST Violation Source: CERS,

Site ID: 19143

Site Name: CIRCLE K STORE #2705802

Violation Date: 09-03-2013

Citation: 23 CCR 16 2715 - California Code of Regulations, Title 23, Chapter 16,

Section(s) 2715

Violation Description: Failure to comply with one or more of the designated operator monthly inspection requirements: failed to inspect the monthly alarm history

report; attach a copy of the alarm history; failed to inspect for the presence of liquid or debris in the spill container/spill bucket and under dispenser containment; failed to inspect the under dispenser containment to ensure that monitoring equipment is placed in the proper position; failure to inspect for liquid or debris in the containment sump where an alarm occurred or for which there is no record of a service visit; or failure to check that all testing and

maintenance has been completed and documented.

Violation Notes: Returned to compliance on 09/10/2014. ALL ALARMS AND ALARM RESPONSES

MUST BE COMPLETELY DOCUMENTED AS THEY OCCUR (INCLUDING THE

SMARTSENSORS). THE DESIGNATED OPERATOR FAILED TO RECORD SEVERAL S5 (91

VENT) ALARMS THAT REGISTERED ON 3/21/13, 6/3/13 AND 8/20/13. ALSO, THE

D.O. CHECKLIST COMPLETED/DATED ON 7/23/13 DID NOT HAVE A CORRESPONDING

Direction Distance

Elevation Site Database(s) EPA ID Number

# CIRCLE K STORE #2705802 (Continued)

Violation Division:

S108744577

**EDR ID Number** 

ALARM HISTORY PRINT OUT AS REQUIRED. REQUIREMENT: IMMEDIATELY BEGIN TO RECORD ALL "S" SENSOR ALARMS AND PROVIDE ANY/ALL CORRESPONDING WORK ORDERS DESCRIBING WORK PERFORMED TO RETURN SYSTEM TO ALL FUNCTIONS

NORMAL. COMPLIANCE TO BE VERIFIED VIA INSPECTION. PROVIDE ALARM

HISTORY PRINT-OUTS EVERY MONTH.
San Bernardino County Fire Department

Violation Program: UST Violation Source: CERS,

Site ID: 19143

Site Name: CIRCLE K STORE #2705802

Violation Date: 10-01-2018

Citation: 23 CCR 16 2641(j) - California Code of Regulations, Title 23, Chapter

16, Section(s) 2641(j)

Violation Description: Failure of the leak detection equipment to be installed, calibrated,

operated, and/or maintained properly.

Violation Notes: Returned to compliance on 10/01/2018. Observation: Annual Monitoring

Certification was past due as of 9/20/18. Operator complied with

requirement on 10/01/18.

Violation Division: San Bernardino County Fire Department

Violation Program: UST Violation Source: CERS,

Evaluation:

Eval General Type: Compliance Evaluation Inspection

Eval Date: 09-03-2013

Violations Found: No

Eval Type: Routine done by local agency
Eval Notes: UST HANDLER INSPECTION

Eval Division: San Bernardino County Fire Department

Eval Program: HMRRP Eval Source: CERS,

Eval General Type: Compliance Evaluation Inspection

Eval Date: 09-03-2013

Violations Found: Yes

Eval Type: Routine done by local agency

Eval Notes: UST FIELD INSPECTION-ANNUAL MONITORING SYSTEM CERTIFICATION (VPH SITE;

TIME ONSTE PROLONGED. SITE REQUIRES EARLY START TO AVOID AFTER HOURS INSPECTION TIME); 3 TANKS W/TOM BENSON. CONTRACTOR HAD A LATE START.

Eval Division: San Bernardino County Fire Department

Eval Program: UST Eval Source: CERS,

Eval General Type: Compliance Evaluation Inspection

Eval Date: 09-10-2014

Violations Found: No

Eval Type: Routine done by local agency Eval Notes: UST HANDLER INSPECTION

Eval Division: San Bernardino County Fire Department

Eval Program: HMRRP Eval Source: CERS,

Eval General Type: Compliance Evaluation Inspection

Eval Date: 09-28-2015 Violations Found: Yes

Eval Type: Routine done by local agency

Direction Distance

Elevation Site Database(s) EPA ID Number

# CIRCLE K STORE #2705802 (Continued)

S108744577

**EDR ID Number** 

Eval Notes: ANNUAL MONITORING CERTIFICATION Eval Division: San Bernardino County Fire Department

Eval Program: UST Eval Source: CERS,

Eval General Type: Compliance Evaluation Inspection

Eval Date: 10-26-2020

Violations Found: No

Eval Type: Routine done by local agency

Eval Notes: ANNUAL UST, HW, HMBEP INSPECTION Eval Division: San Bernardino County Fire Department

Eval Program: HMRRP Eval Source: CERS,

Eval General Type: Compliance Evaluation Inspection

Eval Date: 10-26-2020 Violations Found: Yes

Eval Type: Routine done by local agency

Eval Notes: ANNUAL UST, HW, HMBEP INSPECTION Eval Division: San Bernardino County Fire Department

Eval Program: UST Eval Source: CERS,

Eval General Type: Compliance Evaluation Inspection

Eval Date: 11-22-2019

Violations Found: No

Eval Type: Routine done by local agency

Eval Notes: CIRCLE K | UST FOLLOW UP | HW C01 | HM C01

Eval Division: San Bernardino County Fire Department

Eval Program: HW Eval Source: CERS,

Eval General Type: Compliance Evaluation Inspection

Eval Date: 09-10-2014

Violations Found: No

Eval Type: Routine done by local agency
Eval Notes: UST MONITORING CERTIFICATION
Eval Division: San Bernardino County Fire Department

Eval Program: UST Eval Source: CERS,

Eval General Type: Compliance Evaluation Inspection

Eval Date: 09-22-2016

Violations Found: No

Eval Type: Routine done by local agency
Eval Notes: CIRCLE K- UST INSPECTION

Eval Division: San Bernardino County Fire Department

Eval Program: HMRRP Eval Source: CERS,

Eval General Type: Compliance Evaluation Inspection

Eval Date: 09-28-2015 Violations Found: Yes

Eval Type: Routine done by local agency

Eval Notes: HAZMAT HANDLER INSPECTION UST ONLY
Eval Division: San Bernardino County Fire Department

Eval Program: HMRRP

Direction Distance

Elevation Site Database(s) EPA ID Number

# CIRCLE K STORE #2705802 (Continued)

S108744577

**EDR ID Number** 

Eval Source: CERS,

Eval General Type: Compliance Evaluation Inspection

Eval Date: 10-01-2019 Violations Found: Yes

Eval Type: Routine done by local agency

Eval Notes: UST ANNUAL INSPECTION WITH MONITORING SYSTEM CERTIFICAITON.

Eval Division: San Bernardino County Fire Department

Eval Program: UST Eval Source: CERS,

Eval General Type: Compliance Evaluation Inspection

Eval Date: 10-27-2021 Violations Found: Yes

Eval Type: Routine done by local agency

Eval Notes: Not reported

Eval Division: San Bernardino County Fire Department

Eval Program: UST Eval Source: CERS,

Eval General Type: Compliance Evaluation Inspection

Eval Date: 11-22-2019

Violations Found: No

Eval Type: Routine done by local agency

Eval Notes: CIRCLE K | UST FOLLOW UP | HW C01 | HM C01

Eval Division: San Bernardino County Fire Department

Eval Program: HMRRP Eval Source: CERS,

Eval General Type: Compliance Evaluation Inspection

Eval Date: 09-19-2017

Violations Found: No

Eval Type: Routine done by local agency

Eval Notes: ANNUAL UST INSPECTION WITH UST MONITORING CERTIFICATION

Eval Division: San Bernardino County Fire Department

Eval Program: UST Eval Source: CERS,

Eval General Type: Compliance Evaluation Inspection

Eval Date: 09-22-2016

Violations Found: No

Eval Type: Routine done by local agency

Eval Notes: CIRCLE K- UST WASTE INSPECTION
Eval Division: San Bernardino County Fire Department

Eval Program: HW Eval Source: CERS,

Eval General Type: Compliance Evaluation Inspection

Eval Date: 09-28-2015

Violations Found: No

Eval Type: Routine done by local agency

Eval Notes: WASTE INCIDENTAL TO UST INSPECTION
Eval Division: San Bernardino County Fire Department

Eval Program: HW Eval Source: CERS,

Eval General Type: Compliance Evaluation Inspection

Direction Distance

Elevation Site Database(s) EPA ID Number

# CIRCLE K STORE #2705802 (Continued)

S108744577

**EDR ID Number** 

Eval Date: 10-01-2018 Violations Found: Yes

Eval Type: Routine done by local agency

Eval Notes: On-site for the Annual Monitoring Certification for the UST

Eval Division: San Bernardino County Fire Department

Eval Program: UST Eval Source: CERS,

Eval General Type: Other/Unknown
Eval Date: 10-01-2019
Violations Found: Yes

Eval Type: Other, not routine, done by local agency

Eval Notes: HAZARDOUS MATERIALS INSPECTION - UST ONLY

Eval Division: San Bernardino County Fire Department

Eval Program: HMRRP Eval Source: CERS,

Eval General Type: Compliance Evaluation Inspection

Eval Date: 10-27-2021

Violations Found: No

Eval Type: Routine done by local agency
Eval Notes: ANNUAL HAZMAT INSPECTION
Eval Division: San Bernardino County Fire Department

Eval Program: HMRRP Eval Source: CERS,

Eval General Type: Compliance Evaluation Inspection

Eval Date: 10-27-2021

Violations Found: No

Eval Type: Routine done by local agency
Eval Notes: ANNUAL WASTE INSPECTION
Eval Division: San Bernardino County Fire Department

Eval Program: HW Eval Source: CERS,

Eval General Type: Compliance Evaluation Inspection

Eval Date: 09-22-2016 Violations Found: Yes

Eval Type: Routine done by local agency

Eval Notes: CIRCLE K- UST MONITORING CERTIFICATION

Eval Division: San Bernardino County Fire Department

Eval Program: UST Eval Source: CERS,

Eval General Type: Compliance Evaluation Inspection

Eval Date: 10-26-2020

Violations Found: No

Eval Type: Routine done by local agency

Eval Notes: ANNUAL UST, HW, HMBEP INSPECTION Eval Division: San Bernardino County Fire Department

Eval Program: HW Eval Source: CERS,

Eval General Type: Other/Unknown Eval Date: 11-20-2019

Violations Found: No

Eval Type: Other, not routine, done by local agency

Direction Distance

Elevation Site Database(s) EPA ID Number

# CIRCLE K STORE #2705802 (Continued)

S108744577

**EDR ID Number** 

Eval Notes: PLAN CHECK FINAL | REINSPECTION Eval Division: San Bernardino County Fire Department

Eval Program: UST Eval Source: CERS,

Eval General Type: Other/Unknown Eval Date: 01-22-2019

Violations Found: No

Eval Type: Other, not routine, done by local agency

Eval Notes: CIRCLE K | UST FOLLOW UP | HW C01 | HM C01

Eval Division: San Bernardino County Fire Department

Eval Program: UST Eval Source: CERS,

**Enforcement Action:** 

Site ID: 19143

Site Name: CIRCLE K STORE #2705802 Site Address: 16900 FOOTHILL BLVD

 Site City:
 FONTANA

 Site Zip:
 92335

 Enf Action Date:
 09-03-2013

Enf Action Type: Notice of Violation (Unified Program)

Enf Action Description: Notice of Violation Issued by the Inspector at the Time of Inspection

Enf Action Notes: Not reported

Enf Action Division: San Bernardino County Fire Department

Enf Action Program: UST Enf Action Source: CERS,

Site ID: 19143

Site Name: CIRCLE K STORE #2705802 Site Address: 16900 FOOTHILL BLVD

 Site City:
 FONTANA

 Site Zip:
 92335

 Enf Action Date:
 09-22-2016

Enf Action Type: Notice of Violation (Unified Program)

Enf Action Description: Notice of Violation Issued by the Inspector at the Time of Inspection

Enf Action Notes: Not reported

Enf Action Division: San Bernardino County Fire Department

Enf Action Program: UST
Enf Action Source: CERS,
Site ID: 19143

Site Name: CIRCLE K STORE #2705802 Site Address: 16900 FOOTHILL BLVD

Site City: FONTANA
Site Zip: 92335
Enf Action Date: 09-28-2015

Enf Action Type: Notice of Violation (Unified Program)

Enf Action Description: Notice of Violation Issued by the Inspector at the Time of Inspection

Enf Action Notes: Not reported

Enf Action Division: San Bernardino County Fire Department

Enf Action Program: HMRRP Enf Action Source: CERS,

Site ID: 19143

Site Name: CIRCLE K STORE #2705802 Site Address: 16900 FOOTHILL BLVD

Direction Distance

**EDR ID Number** Elevation Site Database(s) **EPA ID Number** 

### CIRCLE K STORE #2705802 (Continued)

S108744577

Site City: **FONTANA** Site Zip: 92335 Enf Action Date: 09-28-2015

Enf Action Type: Notice of Violation (Unified Program)

Enf Action Description: Notice of Violation Issued by the Inspector at the Time of Inspection

Enf Action Notes: Not reported

Enf Action Division: San Bernardino County Fire Department

Enf Action Program: UST Enf Action Source: CERS.

Coordinates:

Site ID: 19143

Facility Name: CIRCLE K STORE #2705802

Env Int Type Code: **HWG** Program ID: 10045669 Coord Name: Not reported Ref Point Type Desc: Unknown, Latitude: 34.107002 Longitude: -117.435310

Affiliation:

Affiliation Type Desc: Operator

Entity Name: Circle K Stores Inc. Entity Title: Not reported Affiliation Address: Not reported Affiliation City: Not reported Affiliation State: Not reported Affiliation Country: Not reported Affiliation Zip: Not reported Affiliation Phone: (602) 722-1301,

Affiliation Type Desc: Parent Corporation **Entity Name:** Circle K Stores Inc. Entity Title: Not reported Affiliation Address: Not reported Affiliation City: Not reported Affiliation State: Not reported Affiliation Country: Not reported Affiliation Zip: Not reported

Affiliation Phone:

Affiliation Type Desc: **UST Permit Applicant** Entity Name: Robert Velasco Entity Title: Agent For Circle K Affiliation Address: Not reported Affiliation City: Not reported Affiliation State: Not reported Affiliation Country: Not reported Affiliation Zip: Not reported Affiliation Phone: (661) 250-9300,

Affiliation Type Desc: **UST Tank Owner** Entity Name: Circle K Stores Inc. Entity Title: Not reported

Affiliation Address: P.O. Box 52085, Attn: Environmental

Affiliation City: Phoenix

Distance

Elevation Site Database(s) EPA ID Number

# CIRCLE K STORE #2705802 (Continued)

S108744577

**EDR ID Number** 

Affiliation State: AZ

Affiliation Country: United States
Affiliation Zip: 85072
Affiliation Phone: (602) 722-1301,

Affiliation Type Desc: CUPA District

Entity Name: San Bernardino County Fire

Entity Title: Not reported
Affiliation Address: 620 South E Street
Affiliation City: San Bernardino

Affiliation State: CA

Affiliation Country: Not reported
Affiliation Zip: 92415-0153
Affiliation Phone: (909) 386-8401,

Affiliation Type Desc: Environmental Contact Entity Name: Denise Anderson Entity Title: Not reported

Affiliation Address: P.O. Box 52085, Attn: Environmental

Affiliation City: Phoenix
Affiliation State: AZ

Affiliation Country: Not reported
Affiliation Zip: 85072
Affiliation Phone: ,

Affiliation Type Desc: Property Owner
Entity Name: Circle K Stores Inc.
Entity Title: Not reported

Affiliation Address: P.O. Box 52085, Attn: Environmental

Affiliation City: Phoenix Affiliation State: AZ

Affiliation Country: United States
Affiliation Zip: 85072

Affiliation Phone: (602) 722-1301,

**Document Preparer** Affiliation Type Desc: Entity Name: Robert Velasco **Entity Title:** Not reported Affiliation Address: Not reported Affiliation City: Not reported Affiliation State: Not reported Affiliation Country: Not reported Affiliation Zip: Not reported

Affiliation Phone:

Affiliation Type Desc: UST Tank Operator Entity Name: Circle K Stores Inc. Entity Title: Not reported

Affiliation Address: P.O. Box 52085, Attn: Environmental

Affiliation City: Phoenix
Affiliation State: AZ
Affiliation Country: United States
Affiliation Zip: 85072

Affiliation Phone: (602) 722-1301,

Affiliation Type Desc: Facility Mailing Address
Entity Name: Mailing Address

Direction Distance

**EDR ID Number** Elevation Site Database(s) **EPA ID Number** 

# CIRCLE K STORE #2705802 (Continued)

S108744577

Entity Title: Not reported

P.O. Box 52085, Attn: Environmental Affiliation Address:

Affiliation City: Phoenix Affiliation State: ΑZ Not reported Affiliation Country: 85072 Affiliation Zip: Affiliation Phone:

Affiliation Type Desc: Identification Signer Entity Name: Robert Velasco Entity Title: Agent For Circle K Affiliation Address: Not reported Affiliation City: Not reported Affiliation State: Not reported Affiliation Country: Not reported Affiliation Zip: Not reported

Affiliation Phone:

Affiliation Type Desc: Legal Owner Circle K Stores Inc. **Entity Name:** Entity Title: Not reported

P.O. Box 52085, Attn: Environmental Affiliation Address:

Affiliation City: Phoenix Affiliation State: ΑZ **United States** Affiliation Country: Affiliation Zip: 85072 Affiliation Phone: (602) 722-1301,

**UST Property Owner Name** Affiliation Type Desc:

**Entity Name:** Circle K Stores Inc. Entity Title: Not reported

Affiliation Address: P.O. Box 52085, Attn: Environmental

Affiliation City: Phoenix Affiliation State: ΑZ

**United States** Affiliation Country: Affiliation Zip: 85072

Affiliation Phone: (602) 722-1301,

Name: **CIRCLE K #5802** 

16900 FOOTHILL BOULEVARD Address:

City,State,Zip: FONTANA, CA 92335

Site ID: 258257 CERS ID: T0607122160

**CERS** Description: Leaking Underground Storage Tank Cleanup Site

LUST S106448105 J41 **CIRCLE K #5802** NNW **16900 FOOTHILL BOULEVARD** N/A Cortese

FONTANA, CA 92335 1/4-1/2

0.329 mi.

1735 ft. Site 2 of 3 in cluster J

Relative: LUST REG 8:

Higher Name: **CIRCLE K #5802** 

Address: 16900 FOOTHILL BOULEVARD Actual:

**FONTANA** City: 1323 ft.

Region:

San Bernardino County:

Direction Distance

Elevation Site Database(s) EPA ID Number

CIRCLE K #5802 (Continued)

Regional Board: Santa Ana Region
Facility Status: Pollution Characterization

Case Number: 083604012T Local Case Num: 2004018 Case Type: Soil only Substance: Gasoline Qty Leaked: Not reported Abate Method: Not reported Cross Street: SIERRA AVENUE Enf Type: Not reported Funding: Not reported OM

How Discovered: RPP How Stopped: Leak Cause: Other Cause Leak Source: Piping Global ID: T0607122160 How Stopped Date: 5/20/2004 Enter Date: Not reported Date Confirmation of Leak Began: 6/4/2004 Date Preliminary Assessment Began: Not reported Discover Date: 5/20/2004 **Enforcement Date:** Not reported

Date Prelim Assessment Workplan Submitted: Not reported Date Pollution Characterization Began: 6/4/2004 Date Remediation Plan Submitted: Not reported Date Remedial Action Underway: Not reported Date Post Remedial Action Monitoring: Not reported Enter Date: Not reported **GW Qualifies:** Not reported Not reported Soil Qualifies: Operator: Not reported Facility Contact: Not reported Interim: Not reported

Oversite Program:

Latitude:

Longitude:

Not reported

0

0

MTBE Date: Not reported Max MTBE GW: Not reported

MTBE Concentration: 0

Max MTBE Soil: Not reported

MTBE Fuel:

MTBE Tested: Site NOT Tested for MTBE.Includes Unknown and Not Analyzed.

Not reported

MTBE Class:

Staff: NOM Staff Initials: LH6

Lead Agency:
Local Agency:
36000L
Hydr Basin #:
Not reported
Beneficial:
Priority:
Not reported
Cleanup Fund Id:
Work Suspended:
Not reported
Not reported

Summary: Not reported

CORTESE:

Close Date:

Name: CIRCLE K #5802

**EDR ID Number** 

S106448105

Direction Distance

Elevation Site Database(s) EPA ID Number

CIRCLE K #5802 (Continued) S106448105

Address: 16900 FOOTHILL BOULEVARD

City,State,Zip: FONTANA, CA 92335
Region: CORTESE

Region: CORTESE
Envirostor Id: Not reported
Global ID: T0607122160

Site/Facility Type: LUST CLEANUP SITE

Cleanup Status: COMPLETED - CASE CLOSED

Status Date: Not reported Site Code: Not reported Latitude: Not reported Longitude: Not reported Owner: Not reported Enf Type: Not reported Swat R: Not reported Flag: active Order No: Not reported Waste Discharge System No: Not reported Effective Date: Not reported Region 2: Not reported WID Id: Not reported Solid Waste Id No: Not reported Waste Management Uit Name: Not reported File Name: Active Open

 J42
 TOSCO/ UNOCAL #6319
 LUST S104753985

 NNW
 16900 FOOTHILL BLVD
 Cortese N/A

 1/4-1/2
 FONTANA, CA 92335
 HIST CORTESE

Not reported

1/4-1/2 FONTANA, CA 92335 0.329 mi.

1735 ft. Site 3 of 3 in cluster J

 Relative:
 LUST REG 8:

 Higher
 Name:
 TOSCO/ UNOCAL #6319

 Actual:
 Address:
 16900 FOOTHILL BLVD

 1323 ft.
 City:
 FONTANA

1323 ft. City: Region:

How Stopped:

8 County: San Bernardino Regional Board: Santa Ana Region Case Closed Facility Status: Case Number: 083603195T 98106 Local Case Num: Case Type: Soil only Substance: Gasoline Qty Leaked: Not reported Abate Method: Not reported Cross Street: SIERR Enf Type: Not reported Not reported Funding: Not reported How Discovered:

Leak Cause: Not reported Leak Source: Not reported Global ID: T0607100483 How Stopped Date: Not reported 9/11/1998 Enter Date: Date Confirmation of Leak Began: Not reported Date Preliminary Assessment Began: Not reported Discover Date: Not reported Not reported **Enforcement Date:** 

**CERS** 

**EDR ID Number** 

Direction Distance

**EDR ID Number** Elevation Site Database(s) **EPA ID Number** 

### TOSCO/ UNOCAL #6319 (Continued)

S104753985

Close Date: 8/1/1998 Date Prelim Assessment Workplan Submitted: 4/14/1998 Date Pollution Characterization Began: Not reported Date Remediation Plan Submitted: Not reported Date Remedial Action Underway: Not reported Date Post Remedial Action Monitoring: Not reported Enter Date: 9/11/1998 GW Qualifies: Not reported Soil Qualifies: Not reported Operator: Not reported Not reported Facility Contact: Interim: Not reported LUST Oversite Program: Latitude: 34.1068078 Longitude: -117.4357434 MTBE Date: Not reported Max MTBE GW: Not reported

MTBE Concentration:

Max MTBE Soil: Not reported

MTBE Fuel:

MTBE Tested: Site NOT Tested for MTBE.Includes Unknown and Not Analyzed.

MTBE Class:

NOM Staff: Staff Initials: JC3

Local Agency Lead Agency: Local Agency: 36000L

Hydr Basin #: **UPPER SANTA ANA VALL** 

Beneficial: Not reported Priority: Not reported Cleanup Fund Id: Not reported Work Suspended: Not reported

Summary: 9/97 SHALLOW SOIL GAS SURVEY CONDUCTED. 3/98 PIPING UPGRADED, SOIL SAMPLES

COLLECTED GASOLINE CONTAMINATED SOIL DETECTED.

CORTESE:

TOSCO/ UNOCAL #6319 Name: Address: 16900 FOOTHILL BLVD City, State, Zip: FONTANA, CA 92335

**CORTESE** Region: Envirostor Id: Not reported Global ID: T0607100483

Site/Facility Type: LUST CLEANUP SITE

Cleanup Status: **COMPLETED - CASE CLOSED** 

Status Date: Not reported Not reported Site Code: Latitude: Not reported Longitude: Not reported Not reported Owner: Not reported Enf Type: Swat R: Not reported Flag: active Order No: Not reported Waste Discharge System No: Not reported Not reported Effective Date: Region 2: Not reported WID Id: Not reported Solid Waste Id No: Not reported

Direction Distance

**EDR ID Number** Elevation Site Database(s) **EPA ID Number** 

TOSCO/ UNOCAL #6319 (Continued)

S104753985

Waste Management Uit Name: Not reported File Name: Active Open

HIST CORTESE:

edr\_fname: TOSCO/ UNOCAL #6319

16900 edr\_fadd1:

FONTANA, CA 92335 City, State, Zip:

CORTESE Region: Facility County Code: 36 Reg By: **LTNKA** Reg Id: 083603195T

CERS:

TOSCO/ UNOCAL #6319 Name: 16900 FOOTHILL BLVD Address: City,State,Zip: FONTANA, CA 92335

Site ID: 190668 CERS ID: T0607100483

Leaking Underground Storage Tank Cleanup Site **CERS** Description:

Affiliation:

Affiliation Type Desc: Local Agency Caseworker

Entity Name: JACKSON CRUTSINGER - SAN BERNARDINO COUNTY

Entity Title: Not reported

Affiliation Address: 620 SOUTH E STREET SAN BERNARDINO Affiliation City:

Affiliation State: CA

Affiliation Country: Not reported Affiliation Zip: Not reported

Affiliation Phone:

**TEXACO SERVICE STATION** LUST S103674731

South 8689 SIERRA AVE Cortese N/A FONTANA, CA 92335 **HIST CORTESE** 1/4-1/2 0.435 mi. **CERS** 

2296 ft.

43

LUST: Relative: Lower **TEXACO SERVICE STATION** Name:

Address: 8689 SIERRA AVE Actual: City,State,Zip: FONTANA, CA 92335 1258 ft.

Lead Agency: SAN BERNARDINO COUNTY

Case Type: LUST Cleanup Site

Geo Track: http://geotracker.waterboards.ca.gov/profile\_report.asp?global\_id=T0607100344

T0607100344 Global Id: Latitude: 34.09615 Longitude: -117.435396

Status: Completed - Case Closed

Status Date: 02/02/1995 Case Worker: JC

RB Case Number: 083602531T SAN BERNARDINO COUNTY Local Agency:

File Location: Local Agency Local Case Number: 94049 Potential Media Affect: Soil Potential Contaminants of Concern: Gasoline

Direction Distance

Elevation Site Database(s) EPA ID Number

# **TEXACO SERVICE STATION (Continued)**

S103674731

**EDR ID Number** 

Site History: Not reported

LUST:

Global Id: T0607100344

Contact Type:
Contact Name:

Organization Name:
Address:
City:
San BERNARDINO
SAN

Phone Number: Not reported

LUST:

 Global Id:
 T0607100344

 Action Type:
 ENFORCEMENT

 Date:
 02/02/1995

Action: Closure/No Further Action Letter

 Global Id:
 T0607100344

 Action Type:
 Other

 Date:
 08/23/1994

 Action:
 Leak Reported

 Global Id:
 T0607100344

 Action Type:
 REMEDIATION

 Date:
 08/22/1994

 Action:
 Excavation

 Global Id:
 T0607100344

 Action Type:
 Other

 Date:
 08/22/1994

 Action:
 Leak Discovery

LUST:

Global Id: T0607100344

Status: Open - Case Begin Date

Status Date: 08/22/1994

Global Id: T0607100344

Status: Open - Site Assessment

Status Date: 08/23/1994

Global Id: T0607100344

Status: Completed - Case Closed

Status Date: 02/02/1995

LUST REG 8:

Name: TEXACO SERVICE STATION

Address: 8689 SIERRA AVE

City: FONTANA

Region: 8

County: San Bernardino
Regional Board: Santa Ana Region
Facility Status: Case Closed
Case Number: 083602531T

Direction Distance

**EDR ID Number** Elevation Site Database(s) **EPA ID Number** 

# **TEXACO SERVICE STATION (Continued)**

S103674731

Local Case Num: 94049 Soil only Case Type: Substance: Gasoline Qty Leaked: Not reported Abate Method: Not reported **ORANGE** Cross Street: **CLOS** Enf Type: Funding: Not reported How Discovered: Tank Closure How Stopped: Not reported UNK Leak Cause: Leak Source: UNK T0607100344 Global ID:

How Stopped Date: Not reported 11/18/1994 Enter Date: Date Confirmation of Leak Began: Not reported Date Preliminary Assessment Began: 8/23/1994 8/22/1994 Discover Date: **Enforcement Date:** Not reported 2/2/1995 Close Date: Date Prelim Assessment Workplan Submitted: Not reported Date Pollution Characterization Began: Not reported Date Remediation Plan Submitted: Not reported Date Remedial Action Underway: Not reported Date Post Remedial Action Monitoring: Not reported Enter Date: 11/18/1994 **GW Qualifies:** Not reported Soil Qualifies: Not reported Operator: Not reported Facility Contact: Not reported Not reported Interim: Oversite Program: LUST Latitude: 34.0960552 Longitude: -117.4355863 MTBE Date: Not reported Max MTBE GW: Not reported

MTBE Concentration:

Max MTBE Soil: Not reported

MTBE Fuel:

MTBE Tested: MTBE Detected. Site tested for MTBE & MTBE detected

MTBE Class: RS Staff: Staff Initials: JC3

Lead Agency: Local Agency Local Agency: 36000L

Hydr Basin #: UPPER SANTA ANA VALL

Beneficial: Not reported Priority: Not reported Cleanup Fund Id: Not reported Not reported Work Suspended:

Summary: Not reported

CORTESE:

**TEXACO SERVICE STATION** Name:

Address: 8689 SIERRA AVE City,State,Zip: FONTANA, CA 92335

Region: **CORTESE** 

Direction Distance

Elevation Site Database(s) EPA ID Number

# **TEXACO SERVICE STATION (Continued)**

S103674731

**EDR ID Number** 

Envirostor Id: Not reported Global ID: T0607100344

Site/Facility Type: LUST CLEANUP SITE

Cleanup Status: COMPLETED - CASE CLOSED

Status Date: Not reported Site Code: Not reported Latitude: Not reported Not reported Longitude: Owner: Not reported Enf Type: Not reported Swat R: Not reported Flag: active Order No: Not reported Waste Discharge System No: Not reported Not reported Effective Date: Not reported Region 2: WID Id: Not reported Solid Waste Id No: Not reported Waste Management Uit Name: Not reported Active Open File Name:

HIST CORTESE:

edr\_fname: TEXACO SERVICE STATION

 edr\_fadd1:
 8689 SIERRA

 City,State,Zip:
 FONTANA, CA

 Region:
 CORTESE

 Facility County Code:
 36

 Reg By:
 LTNKA

Reg By: LTNKA Reg Id: 083602531T

CERS:

Name: TEXACO SERVICE STATION

Address: 8689 SIERRA AVE City,State,Zip: FONTANA, CA 92335

Site ID: 203758 CERS ID: 70607100344

CERS Description: Leaking Underground Storage Tank Cleanup Site

Affiliation:

Affiliation Type Desc: Local Agency Caseworker

Entity Name: JACKSON CRUTSINGER - SAN BERNARDINO COUNTY

Entity Title: Not reported

Affiliation Address: 620 SOUTH E STREET
Affiliation City: SAN BERNARDINO

Affiliation State: CA

Affiliation Country: Not reported Affiliation Zip: Not reported

Affiliation Phone: ,

Direction Distance

Elevation Site Database(s) EPA ID Number

 K44
 APARTMENT COMPLEX
 LUST
 \$103975465

 NNE
 7986 MANGO AVENUE
 NPDES
 N/A

1/4-1/2 FONTANA, CA 92335

0.457 mi.

Actual:

1337 ft.

2415 ft. Site 1 of 3 in cluster K

Relative: LUST: Higher Name:

Name: LARREA PROPERTY
Address: 7986 MANGO AVE
City,State,Zip: FONTANA, CA 92335

Lead Agency: SAN BERNARDINO COUNTY

Case Type: LUST Cleanup Site

Geo Track: http://geotracker.waterboards.ca.gov/profile\_report.asp?global\_id=T0607100498

 Global Id:
 T0607100498

 Latitude:
 34.108708

 Longitude:
 -117.432246

Status: Completed - Case Closed

Status Date: 04/28/2000

Case Worker: CB

RB Case Number: 083603243T

Local Agency: SAN BERNARDINO COUNTY

File Location: Local Agency
Local Case Number: 98044
Potential Media Affect: Soil
Potential Contaminants of Concern: Gasoline
Site History: Not reported

LUST:

Global Id: T0607100498

Contact Type: Local Agency Caseworker
Contact Name: CURTIS BRUNDAGE
Organization Name: SAN BERNARDINO COUNTY

Address: 620 S. E STREET
City: SAN BERNARDINO
Email: cbrundage@sbcfire.org

Phone Number: Not reported

LUST:

Global Id: T0607100498
Action Type: ENFORCEMENT
Date: 04/28/2000

Action: Closure/No Further Action Letter

 Global Id:
 T0607100498

 Action Type:
 Other

 Date:
 08/20/1998

 Action:
 Leak Reported

 Global Id:
 T0607100498

 Action Type:
 REMEDIATION

 Date:
 06/17/1998

 Action:
 Not reported

 Global Id:
 T0607100498

 Action Type:
 Other

 Date:
 06/17/1998

 Action:
 Leak Discovery

**EDR ID Number** 

Direction Distance Elevation

Site Database(s) **EPA ID Number** 

# **APARTMENT COMPLEX (Continued)**

S103975465

**EDR ID Number** 

LUST:

T0607100498 Global Id:

Status: Open - Case Begin Date

Status Date: 06/17/1998

T0607100498 Global Id:

Completed - Case Closed Status:

04/28/2000 Status Date:

NPDES:

APARTMENT COMPLEX Name: Address: 7986 MANGO AVENUE City,State,Zip: FONTANA, CA 92335 Facility Status: Not reported

NPDES Number: Not reported Region: Not reported Agency Number: Not reported Regulatory Measure ID: Not reported Place ID: Not reported Order Number: Not reported WDID: 8 36W003434 Regulatory Measure Type: Construction Program Type: Not reported Adoption Date Of Regulatory Measure: Not reported Effective Date Of Regulatory Measure: Not reported Termination Date Of Regulatory Measure: Not reported Expiration Date Of Regulatory Measure: Not reported Discharge Address: Not reported Discharge Name: Not reported Discharge City: Not reported Discharge State: Not reported Discharge Zip: Not reported Expired Status: 07/31/2018 Status Date: Operator Name: Mike Mahmoudi Operator Address: Not reported Operator City: Not reported Not reported Operator State: Operator Zip: Not reported

NPDES as of 03/2018:

CAS000002 NPDES Number: Status: Active Agency Number: 0 Region: 490936 Regulatory Measure ID:

2009-0009-DWQ Order Number: Regulatory Measure Type: Enrollee Place ID: Not reported WDID: 8 36W003434 Program Type: Construction Adoption Date Of Regulatory Measure: Not reported Effective Date Of Regulatory Measure: 10/09/2017 Expiration Date Of Regulatory Measure: Not reported Termination Date Of Regulatory Measure: Not reported

Discharge Name: Mike Mahmoudi

Distance
Elevation Site

Database(s)

EDR ID Number EPA ID Number

### **APARTMENT COMPLEX (Continued)**

Certification Date:

S103975465

Discharge Address: 15594 Valley Boulevard Discharge City: Fontana Discharge State: California Discharge Zip: 92335 Received Date: Not reported Processed Date: Not reported Status: Not reported Status Date: Not reported Place Size: Not reported Place Size Unit: Not reported Contact: Not reported Contact Title: Not reported Contact Phone: Not reported Contact Phone Ext: Not reported Contact Email: Not reported Operator Name: Not reported Not reported Operator Address: Operator City: Not reported Operator State: Not reported Operator Zip: Not reported **Operator Contact:** Not reported Operator Contact Title: Not reported Not reported **Operator Contact Phone:** Operator Contact Phone Ext: Not reported Operator Contact Email: Not reported Operator Type: Not reported Developer: Not reported Developer Address: Not reported Developer City: Not reported Developer State: Not reported Developer Zip: Not reported **Developer Contact:** Not reported **Developer Contact Title:** Not reported Constype Linear Utility Ind: Not reported Not reported **Emergency Phone:** Emergency Phone Ext: Not reported Constype Above Ground Ind: Not reported Constype Below Ground Ind: Not reported Constype Cable Line Ind: Not reported Constype Comm Line Ind: Not reported Constype Commertial Ind: Not reported Not reported Constype Electrical Line Ind: Constype Gas Line Ind: Not reported Constype Industrial Ind: Not reported Constype Other Description: Not reported Constype Other Ind: Not reported Constype Recons Ind: Not reported Constype Residential Ind: Not reported Constype Transport Ind: Not reported Constype Utility Description: Not reported Constype Utility Ind: Not reported Constype Water Sewer Ind: Not reported Not reported Dir Discharge Uswater Ind: Receiving Water Name: Not reported Certifier: Not reported Certifier Title: Not reported

Not reported

Direction Distance

**EDR ID Number** Elevation Site Database(s) **EPA ID Number** 

### **APARTMENT COMPLEX (Continued)**

S103975465

**CERS** 

Primary Sic: Not reported Secondary Sic: Not reported Tertiary Sic: Not reported

K45 LARREA PROPERTY S105691386 LUST Cortese N/A

NNE 7986 MANGO AVE 1/4-1/2 FONTANA, CA 92335

0.457 mi.

2415 ft. Site 2 of 3 in cluster K

LUST REG 8: Relative: Higher Name: LARREA PROPERTY 7986 MANGO AVE Address: Actual: **FONTANA** 1337 ft. City:

Region: 8 County: San Bernardino Regional Board: Santa Ana Region Facility Status: Case Closed Case Number: 083603243T Local Case Num: 98044 Case Type: Soil only Substance: Gasoline Qty Leaked: Not reported Abate Method: Not reported Cross Street: Not reported Enf Type: **CLOS** Funding: Not reported

Not reported How Discovered: How Stopped: Not reported Leak Cause: Not reported Leak Source: Not reported Global ID: T0607100498 Not reported How Stopped Date: Enter Date: 9/30/1998 Date Confirmation of Leak Began: Not reported Date Preliminary Assessment Began: Not reported 6/17/1998 Discover Date: **Enforcement Date:** Not reported 4/28/2000 Close Date: Date Prelim Assessment Workplan Submitted: Not reported Date Pollution Characterization Began: Not reported Date Remediation Plan Submitted: Not reported Date Remedial Action Underway: Not reported Not reported Date Post Remedial Action Monitoring: Enter Date: 9/30/1998

**GW Qualifies:** Not reported Soil Qualifies: Not reported Operator: Not reported Facility Contact: Not reported Interim: Not reported Oversite Program: LUST 34.1086518 Latitude: Longitude: -117.4315052 MTBE Date: Not reported

MTBE Concentration:

Max MTBE GW:

Max MTBE Soil: Not reported

Not reported

Direction Distance

**EDR ID Number** Elevation Site Database(s) **EPA ID Number** 

# LARREA PROPERTY (Continued)

S105691386

MTBE Fuel:

MTBE Detected. Site tested for MTBE & MTBE detected MTBE Tested:

MTBE Class:

Staff: NOM Staff Initials: CB5 Lead Agency:

Local Agency Local Agency: 36000L

Hydr Basin #: UPPER SANTA ANA VALL

Beneficial: Not reported Priority: Not reported Not reported Cleanup Fund Id: Work Suspended: Not reported

Summary: Not reported

CORTESE:

LARREA PROPERTY Name: 7986 MANGO AVE Address: City,State,Zip: FONTANA, CA 92335

Region: CORTESE Envirostor Id: Not reported Global ID: T0607100498

LUST CLEANUP SITE Site/Facility Type:

Cleanup Status: **COMPLETED - CASE CLOSED** Status Date: Not reported

Not reported Site Code: Latitude: Not reported Not reported Lonaitude: Owner: Not reported Enf Type: Not reported Not reported Swat R: Flag: active Order No: Not reported Waste Discharge System No: Not reported Effective Date: Not reported Region 2: Not reported WID Id: Not reported Solid Waste Id No: Not reported Waste Management Uit Name: Not reported File Name: Active Open

CERS:

Name: LARREA PROPERTY 7986 MANGO AVE Address: City,State,Zip: FONTANA, CA 92335

Site ID: 201640 CERS ID: T0607100498

**CERS** Description: Leaking Underground Storage Tank Cleanup Site

Affiliation:

Local Agency Caseworker Affiliation Type Desc:

Entity Name: **CURTIS BRUNDAGE - SAN BERNARDINO COUNTY** 

Entity Title: Not reported Affiliation Address: 620 S. E STREET SAN BERNARDINO Affiliation City:

Affiliation State: CA

Affiliation Country: Not reported Affiliation Zip: Not reported

Direction Distance

Distance Elevation Site EDR ID Number

EDR ID Number

EPA ID Number

### LARREA PROPERTY (Continued)

S105691386

Affiliation Phone:

OIDOLE IX

 L46
 CIRCLE K
 LUST
 \$109285150

 NNW
 7980 N SIERRA AVE
 Cortese
 N/A

1/4-1/2 FONTANA, CA 92336 CERS

0.460 mi.

2428 ft. Site 1 of 2 in cluster L

Relative: LUST: Higher Name: CIRCLE K

Actual: Address: 7980 N SIERRA AVE 1333 ft. City,State,Zip: FONTANA, CA 92336

Lead Agency: SAN BERNARDINO COUNTY

Case Type: LUST Cleanup Site

Geo Track: http://geotracker.waterboards.ca.gov/profile\_report.asp?global\_id=T0607100167

Global Id: T0607100167
Latitude: 34.108818
Longitude: -117.436191

Status: Completed - Case Closed

 Status Date:
 06/03/1993

 Case Worker:
 CR2

 RB Case Number:
 083601396T

Local Agency: SAN BERNARDINO COUNTY

File Location:

Local Agency
Local Case Number:

Potential Media Affect:

Potential Contaminants of Concern:
Site History:

Local Agency

87014

Soil

Casoline

Not reported

LUST:

Global Id: T0607100167

Contact Type: Regional Board Caseworker
Contact Name: CARL BERNHARDT

Organization Name: SANTA ANA RWQCB (REGION 8)
Address: 3737 MAIN STREET, SUITE 500

City: RIVERSIDE

Email: carl.bernhardt@waterboards.ca.gov

Phone Number: 9517824495

Global Id: T0607100167

Contact Type:
Contact Name:
Contact Name:
Craftherine RICHARDS
Organization Name:
Address:
City:
City:
City:
Cordant Agency Caseworker
CATHERINE RICHARDS
SAN BERNARDINO COUNTY
620 SOUTH E STREET
SAN BERNARDINO
Crichards@sbcfire.org

Phone Number: 9093868419

LUST:

 Global Id:
 T0607100167

 Action Type:
 Other

 Date:
 01/26/1990

 Action:
 Leak Reported

Global Id: T0607100167
Action Type: ENFORCEMENT
Date: 06/03/1993

Direction Distance

**EDR ID Number** Elevation Site Database(s) **EPA ID Number** 

CIRCLE K (Continued) S109285150

Action: Closure/No Further Action Letter

Global Id: T0607100167 Action Type: Other Date: 01/18/1990 Leak Stopped Action:

Global Id: T0607100167 Action Type: Other Date: 01/18/1990 Action: Leak Discovery

LUST:

T0607100167 Global Id:

Status: Open - Case Begin Date

01/18/1990 Status Date:

Global Id: T0607100167

Status: Open - Site Assessment

02/02/1990 Status Date:

T0607100167 Global Id:

Status: Completed - Case Closed

06/03/1993 Status Date:

CORTESE:

CIRCLE K Name:

Address: 7980 N SIERRA AVE City,State,Zip: FONTANA, CA 92336

Region: **CORTESE** Envirostor Id: Not reported Global ID: T0607100167

Site/Facility Type: LUST CLEANUP SITE

Cleanup Status: COMPLETED - CASE CLOSED Status Date: Not reported

Site Code: Not reported Not reported Latitude: Longitude: Not reported Owner: Not reported Enf Type: Not reported Swat R: Not reported Flag: active Order No: Not reported Waste Discharge System No: Not reported Effective Date: Not reported Region 2: Not reported WID Id: Not reported Solid Waste Id No: Not reported Not reported Waste Management Uit Name: File Name: Active Open

CERS:

CIRCLE K Name:

Address: 7980 N SIERRA AVE City, State, Zip: FONTANA, CA 92336

Direction Distance

**EDR ID Number** Elevation Site Database(s) **EPA ID Number** 

CIRCLE K (Continued) S109285150

Site ID: 209911 CERS ID: T0607100167

CERS Description: Leaking Underground Storage Tank Cleanup Site

Affiliation:

Affiliation Type Desc: Local Agency Caseworker

CATHERINE RICHARDS - SAN BERNARDINO COUNTY **Entity Name:** 

Entity Title: Not reported

Affiliation Address: 620 SOUTH E STREET Affiliation City: SAN BERNARDINO

Affiliation State: CA

Affiliation Country: Not reported Affiliation Zip: Not reported Affiliation Phone: 9093868419,

L47 **CIRCLE K STORE #349** LUST 1000174061 NNW 7980 SIERRA ST SWEEPS UST CAD981680432

1/4-1/2 FONTANA, CA 92335 **HIST UST** 0.460 mi.

**CA FID UST** 2428 ft. Site 2 of 2 in cluster L RCRA NonGen / NLR

**FINDS** Relative: **ECHO** Higher **HIST CORTESE** 

Actual:

LUST REG 8: 1333 ft. Name: CIRCLE K 7980 SIERRA AVE Address:

**FONTANA** City:

Region:

County: San Bernardino Regional Board: Santa Ana Region Facility Status: Case Closed Case Number: 083601396T Local Case Num: 87014 Soil only Case Type: Substance: Gasoline Qty Leaked: Not reported Abate Method: Not reported BARBEE Cross Street: Enf Type: **CLOS** Funding: Not reported

How Discovered: Subsurface Monitoring

How Stopped: Not reported Leak Cause: UNK Leak Source: **Piping** T0607100167 Global ID: How Stopped Date: 1/18/1990 Enter Date: 2/1/1990 Date Confirmation of Leak Began: Not reported Date Preliminary Assessment Began: 2/2/1990 Discover Date: 1/18/1990 **Enforcement Date:** 1/1/1965 Close Date: 6/3/1993 Date Prelim Assessment Workplan Submitted: Not reported Date Pollution Characterization Began: Not reported Date Remediation Plan Submitted: Not reported

Not reported

Date Remedial Action Underway:

Direction Distance

**EDR ID Number** Elevation Site Database(s) **EPA ID Number** 

### CIRCLE K STORE #349 (Continued)

1000174061

Date Post Remedial Action Monitoring: Not reported 2/1/1990 Enter Date: **GW Qualifies:** Not reported Soil Qualifies: Not reported Operator: Not reported Not reported Facility Contact: Not reported Interim: LUST Oversite Program: Latitude: 34.1087168 Longitude: -117.4359064 MTBE Date: Not reported Max MTBE GW: Not reported

MTBE Concentration: 0

Max MTBE Soil: Not reported

MTBE Fuel:

Site NOT Tested for MTBE.Includes Unknown and Not Analyzed. MTBE Tested:

MTBE Class:

CAB Staff: Staff Initials: CR2

Local Agency Lead Agency:

36000L Local Agency:

Hydr Basin #: UPPER SANTA ANA VALL

Beneficial: Not reported Priority: Not reported Cleanup Fund Id: Not reported Not reported Work Suspended:

CIRCLE K #349

NO RECORDS EXIST AT THE REGIONAL BOARD OFFICE Summary:

SWEEPS UST:

Name:

Address: 7980 SIERRA City: **FONTANA** Status: Active Comp Number: 8760 Number: Board Of Equalization: 44-020483 Referral Date: 07-28-92 Action Date: 07-28-92

Owner Tank Id:

Created Date:

SWRCB Tank Id: 36-000-008760-000001

02-29-88

Tank Status: Α Capacity: 9940 08-26-88 Active Date: Tank Use: M.V. FUEL

STG: Content: **LEADED** 

Number Of Tanks: 2

CIRCLE K #349 Name: Address: 7980 SIERRA City: **FONTANA** Status: Active Comp Number: 8760 Number: 9

Board Of Equalization: 44-020483 07-28-92 Referral Date:

Direction Distance

**EDR ID Number** Elevation Site Database(s) **EPA ID Number** 

# CIRCLE K STORE #349 (Continued)

1000174061

Action Date: 07-28-92 Created Date: 02-29-88

Owner Tank Id: 2

SWRCB Tank Id: 36-000-008760-000002

Tank Status: Α 9940 Capacity: Active Date: 08-26-88 Tank Use: M.V. FUEL

STG:

Content: **REG UNLEADED** Number Of Tanks: Not reported

HIST UST:

Name: CIRCLE K 349 Address: 7980 SIERRA City,State,Zip: FONTANA, CA 92335

File Number: 00029C3D

URL: http://geotracker.waterboards.ca.gov/ustpdfs/pdf/00029C3D.pdf

Region: STATE 00000013609 Facility ID: Facility Type: Gas Station Other Type: Not reported Contact Name: KEN ZIMMERMAN Telephone: 7149239496

CIRCLE K CORPORATION Owner Name: Owner Address: 4500 SOUTH 40 STREET Owner City, St, Zip: PHOENIX, AZ 85040

Total Tanks: 0002

Tank Num: 001 Container Num:

Year Installed: Not reported 00009940 Tank Capacity: **PRODUCT** Tank Used for: REGULAR Type of Fuel: Container Construction Thickness: Not reported Leak Detection: Stock Inventor

002 Tank Num: Container Num: 2

Year Installed: Not reported Tank Capacity: 00009940 Tank Used for: **PRODUCT** UNLEADED Type of Fuel: Container Construction Thickness: Not reported Leak Detection: Stock Inventor

Click here for Geo Tracker PDF:

CA FID UST:

Facility ID: 36000329 Regulated By: **UTNKA** Regulated ID: 00013609 Cortese Code: Not reported SIC Code: Not reported Facility Phone: Not reported

MAP FINDINGS Map ID Direction

Distance

Elevation Site Database(s) **EPA ID Number** 

### CIRCLE K STORE #349 (Continued)

1000174061

**EDR ID Number** 

Mail To: Not reported 7980 SIERRA Mailing Address: Mailing Address 2: Not reported Mailing City, St, Zip: FONTANA 92335 Contact: Not reported Contact Phone: Not reported Not reported **DUNs Number:** Not reported NPDES Number: Not reported EPA ID: Comments: Not reported Active Status:

RCRA NonGen / NLR:

Date Form Received by Agency: 19930610

CIRCLE K STORE #349 Handler Name:

7980 SIERRA ST Handler Address: Handler City, State, Zip: FONTANA, CA 92335 EPA ID: CAD981680432

Contact Name: **ENVIRONMENTAL MANAGER** Contact Address: 7980 SIERRA ST Contact City, State, Zip: FONTANA, CA 92335

Contact Telephone: 916-334-2445 Contact Fax: Not reported Contact Email: Not reported Contact Title: Not reported EPA Region: 09 Land Type: Other

Federal Waste Generator Description: Not a generator, verified

Non-Notifier: Not reported Biennial Report Cycle: Not reported Accessibility: Not reported Active Site Indicator: Not reported

State District Owner: CA State District:

5811 MANZANITA AVE Mailing Address: Mailing City, State, Zip: CARMICHAEL, CA 95608

CIRCLE K CORP Owner Name: Owner Type: Private **NOT REQUIRED** Operator Name:

Operator Type: Private Short-Term Generator Activity: No Importer Activity: No Mixed Waste Generator: No Transporter Activity: No Transfer Facility Activity: Nο Recycler Activity with Storage: No Small Quantity On-Site Burner Exemption: No Smelting Melting and Refining Furnace Exemption: No Underground Injection Control: No Off-Site Waste Receipt: No Universal Waste Indicator: No Universal Waste Destination Facility: No Federal Universal Waste:

Active Site Fed-Reg Treatment Storage and Disposal Facility: Not reported Active Site Converter Treatment storage and Disposal Facility: Not reported Active Site State-Reg Treatment Storage and Disposal Facility: Not reported

No

Active Site State-Reg Handler:

Distance EDR ID Number
Elevation Site EDR ID Number
Database(s) EPA ID Number

CIRCLE K STORE #349 (Continued)

1000174061

Federal Facility Indicator: Not reported

Hazardous Secondary Material Indicator: NN

Sub-Part K Indicator: Not reported

Commercial TSD Indicator: No

Treatment Storage and Disposal Type: Not reported 2018 GPRA Permit Baseline: Not on the Baseline Not on the Baseline 2018 GPRA Renewals Baseline: Permit Renewals Workload Universe: Not reported Permit Workload Universe: Not reported Permit Progress Universe: Not reported Post-Closure Workload Universe: Not reported Closure Workload Universe: Not reported

202 GPRA Corrective Action Baseline:

Corrective Action Workload Universe:

No Subject to Corrective Action Universe:

Non-TSDFs Where RCRA CA has Been Imposed Universe:

TSDFs Potentially Subject to CA Under 3004 (u)/(v) Universe:

TSDFs Only Subject to CA under Discretionary Auth Universe:

No

Corrective Action Priority Ranking: No NCAPS ranking

Environmental Control Indicator:

Institutional Control Indicator:

No
Human Exposure Controls Indicator:

N/A
Groundwater Controls Indicator:

N/A

Operating TSDF Universe:

Full Enforcement Universe:

Not reported

Not reported

Significant Non-Complier Universe:

Unaddressed Significant Non-Complier Universe:

No Addressed Significant Non-Complier Universe:

No Significant Non-Complier With a Compliance Schedule Universe:

No

Financial Assurance Required:
Handler Date of Last Change:
Recognized Trader-Importer:
No
Recognized Trader-Exporter:
No
Importer of Spent Lead Acid Batteries:
No
Exporter of Spent Lead Acid Batteries:
No

Recycler Activity Without Storage:

Manifest Broker:

Not reported
Not reported

Sub-Part P Indicator: No

Handler - Owner Operator:

Owner/Operator Indicator: Operator
Owner/Operator Name: NOT REQUIRED

Legal Status: Private
Date Became Current: Not reported
Date Ended Current: Not reported
Owner/Operator Address: NOT REQUIRED

Owner/Operator City,State,Zip: NOT REQUIRED, ME 99999

Owner/Operator Telephone: 415-555-1212
Owner/Operator Telephone Ext: Not reported
Owner/Operator Fax: Not reported
Owner/Operator Email: Not reported

Owner/Operator Indicator: Owner

Owner/Operator Name: CIRCLE K CORP

Legal Status: Private
Date Became Current: Not reported

MAP FINDINGS Map ID Direction

Distance Elevation

**EDR ID Number** Site Database(s) **EPA ID Number** 

CIRCLE K STORE #349 (Continued)

1000174061

Date Ended Current: Not reported NOT REQUIRED Owner/Operator Address:

Owner/Operator City, State, Zip: NOT REQUIRED, ME 99999

Owner/Operator Telephone: 415-555-1212 Owner/Operator Telephone Ext: Not reported Owner/Operator Fax: Not reported Owner/Operator Email: Not reported

Historic Generators:

Receive Date: 19930610

Handler Name: CIRCLE K STORE #349

Federal Waste Generator Description: Not a generator, verified

State District Owner: CA Large Quantity Handler of Universal Waste: No Recognized Trader Importer: No

Recognized Trader Exporter: No Spent Lead Acid Battery Importer: No Spent Lead Acid Battery Exporter: No Current Record: Yes

Non Storage Recycler Activity: Not reported Electronic Manifest Broker: Not reported

List of NAICS Codes and Descriptions:

NAICS Codes: No NAICS Codes Found

Facility Has Received Notices of Violations:

Violations: No Violations Found

Evaluation Action Summary:

**Evaluations:** No Evaluations Found

FINDS:

Registry ID: 110002749349

Click Here:

Environmental Interest/Information System:

RCRAInfo is a national information system that supports the Resource Conservation and Recovery Act (RCRA) program through the tracking of events and activities related to facilities that generate, transport, and treat, store, or dispose of hazardous waste. RCRAInfo allows RCRA program staff to track the notification, permit, compliance, and

corrective action activities required under RCRA.

Click this hyperlink while viewing on your computer to access additional FINDS: detail in the EDR Site Report.

ECHO:

Envid: 1000174061 Registry ID: 110002749349

DFR URL: http://echo.epa.gov/detailed-facility-report?fid=110002749349

CIRCLE K STORE #349 Name: Address: 7980 SIERRA ST City, State, Zip: FONTANA, CA 92335

Direction Distance

Distance Elevation Site EDR ID Number

EDR ID Number

EPA ID Number

CIRCLE K STORE #349 (Continued)

1000174061

HIST CORTESE:

edr\_fname: CIRCLE K edr\_fadd1: 7980

City, State, Zip: FONTANA, CA 92336

Region: CORTESE
Facility County Code: 36
Reg By: LTNKA
Reg Id: 083601396T

\_\_\_\_\_

K48 LARKEA HIST CORTESE \$104753233

NNE 7986 N/A

1/4-1/2 FONTANA, CA 92335

0.465 mi.

2454 ft. Site 3 of 3 in cluster K

Relative: HIST CORTESE:
Higher edr\_fname: LARKEA
Actual: edr\_fadd1: 7986

1337 ft. City,State,Zip: FONTANA, CA 92335

Region: CORTESE Facility County Code: 36

Reg By: LTNKA
Reg Id: 083603243T

M49 7-ELEVEN STORE 2134/25806 LUST 1000282047 ESE 17305 ARROW BLVD HIST UST N/A

ESE 17305 ARROW BLVD HIST UST N/A 1/4-1/2 FONTANA, CA 92335 San Bern. Co. Permit

0.473 mi.

2495 ft. Site 1 of 2 in cluster M

Relative: LUST:

**Lower** Name: 7/11 # 25806

Actual: Address: 17305 ARROW BOULEVARD
1278 ft. City,State,Zip: FONTANA, CA 92335
Lead Agency: SAN BERNARDINO COUNTY

Case Type: LUST Cleanup Site

Geo Track: http://geotracker.waterboards.ca.gov/profile\_report.asp?global\_id=T0607155886

Global Id: T0607155886 Latitude: 34.099265 Longitude: -117.428614

Status: Completed - Case Closed

Status Date: 06/11/2009

Case Worker: JC
RB Case Number: Not repo

RB Case Number: Not reported
Local Agency: SAN BERNARDINO COUNTY

File Location: Local Agency
Local Case Number: 2004009
Potential Media Affect: Soil

Potential Media Affect: Soil

Potential Contaminants of Concern: Gasoline

Site History: Not reported

LUST:

Global Id: T0607155886

Contact Type: Local Agency Caseworker
Contact Name: JACKSON CRUTSINGER
Organization Name: SAN BERNARDINO COUNTY

Direction Distance

Elevation Site Database(s) EPA ID Number

## 7-ELEVEN STORE 2134/25806 (Continued)

1000282047

**EDR ID Number** 

Address: 620 SOUTH E STREET
City: SAN BERNARDINO
Email: jcrutsinger@sbcfire.org

Phone Number: Not reported

LUST:

 Global Id:
 T0607155886

 Action Type:
 Other

 Date:
 03/10/2004

 Action:
 Leak Reported

 Global Id:
 T0607155886

 Action Type:
 REMEDIATION

 Date:
 01/07/2005

 Action:
 Not reported

 Global Id:
 T0607155886

 Action Type:
 ENFORCEMENT

 Date:
 03/08/2005

Action: Closure/No Further Action Letter

 Global Id:
 T0607155886

 Action Type:
 Other

 Date:
 10/06/2003

 Action:
 Leak Stopped

 Global Id:
 T0607155886

 Action Type:
 Other

 Date:
 10/06/2003

 Action:
 Leak Discovery

LUST:

Global Id: T0607155886

Status: Open - Case Begin Date

Status Date: 10/06/2003

Global Id: T0607155886

Status: Open - Site Assessment

Status Date: 03/10/2004

Global Id: T0607155886

Status: Completed - Case Closed

Status Date: 03/08/2005

Global Id: T0607155886

Status: Completed - Case Closed

Status Date: 06/11/2009

HIST UST:

Name: 7-ELEVEN STORE 2134/25806

Address: 17305 ARROW BLVD City, State, Zip: FONTANA, CA 92335

File Number: Not reported URL: Not reported Region: STATE

Direction Distance

Elevation Site Database(s) EPA ID Number

## 7-ELEVEN STORE 2134/25806 (Continued)

1000282047

**EDR ID Number** 

Facility ID: 00000063654

Facility Type: Other

Other Type: CONVENIENCE STORE W/

Contact Name: BOB READ Telephone: 7143591113

Owner Name: THE SOUTHLAND CORPORATION
Owner Address: 1240 S. STATE COLLEGE BLVD., S

Owner City, St, Zip: ANAHEIM, CA 92806

Total Tanks: 0003

001 Tank Num: Container Num: 01 1985 Year Installed: Tank Capacity: 00010000 **PRODUCT** Tank Used for: UNLEADED Type of Fuel: Container Construction Thickness: Not reported Leak Detection: Stock Inventor, 10

Tank Num: 002 Container Num: 02 Year Installed: 1985 Tank Capacity: 00010000 Tank Used for: **PRODUCT** Type of Fuel: REGULAR Container Construction Thickness: Not reported Leak Detection: Stock Inventor, 10

003 Tank Num: Container Num: 03 Year Installed: 1985 Tank Capacity: 00010000 Tank Used for: **PRODUCT** Type of Fuel: **UNLEADED** Container Construction Thickness: Not reported Leak Detection: Stock Inventor, 10

## San Bern. Co. Permit:

 Name:
 7 ELEVEN STORE #25806

 Address:
 17305 ARROW HWY

 City,State,Zip:
 FONTANA, CA 92335

 Region:
 SAN BERNARDINO

 Facility ID:
 FA0006125

 Owner:
 7-ELEVEN INC

Owner: 7-ELEVEN IN Permit Number: PT0003139

Permit Category: HAZMAT HANDLER, UST ONLY - PER YEAR

Facility Status: INACTIVE Expiration Date: 07/31/2004

Name: 7 ELEVEN STORE #25806
Address: 17305 ARROW HWY
City,State,Zip: FONTANA, CA 92335
Region: SAN BERNARDINO
Facility ID: FA0006125
Owner: 7-ELEVEN INC

Permit Number: PT0011339
Permit Category: REGULAR UST ANNUAL INSPECTION (PER TANK)

Direction Distance

Distance Elevation Site EDR ID Number

EDR ID Number

EPA ID Number

## 7-ELEVEN STORE 2134/25806 (Continued)

1000282047

Facility Status: INACTIVE Expiration Date: 07/31/2004

 Name:
 7 ELEVEN STORE #25806

 Address:
 17305 ARROW HWY

 City,State,Zip:
 FONTANA, CA 92335

 Region:
 SAN BERNARDINO

 Facility ID:
 FA0006125

 Owner:
 7-ELEVEN INC

Permit Category: REGULAR UST ANNUAL INSPECTION (PER TANK)

Facility Status: INACTIVE Expiration Date: 07/31/2004

Permit Number: PT0011340

Name: 7 ELEVEN STORE #25806
Address: 17305 ARROW HWY
City,State,Zip: FONTANA, CA 92335
Region: SAN BERNARDINO
Facility ID: FA0006125
Owner: 7-ELEVEN INC
Permit Number: PT0011341

Permit Category: REGULAR UST ANNUAL INSPECTION (PER TANK)

Facility Status: INACTIVE Expiration Date: 07/31/2004

M50 7/11 # 25806 LUST \$106387304 ESE 17305 ARROW BOULEVARD Cortese N/A

1/4-1/2 FONTANA, CA 92335

0.473 mi.

2495 ft. Site 2 of 2 in cluster M

Relative: LUST REG 8: Lower Name:

 Lower
 Name:
 7/11 # 25806

 Actual:
 Address:
 17305 ARROW BOULEVARD

1278 ft. City: FONTANA

Region:

County: San Bernardino
Regional Board: Santa Ana Region
Facility Status: Pollution Characterization

Case Number:

Local Case Num:

Case Type:

Soil only

Substance:

Gasoline

Qty Leaked:

Abate Method:

Cross Street:

Not reported

Not reported

PALMETTO AVENUE

Enf Type: Not reported Funding: Not reported How Discovered: Tank Closure How Stopped: Close Tank Leak Cause: UNK Leak Source: UNK

Global ID: T0607155886
How Stopped Date: 10/6/2003
Enter Date: Not reported
Date Confirmation of Leak Began: 3/11/2004
Date Preliminary Assessment Began: Not reported
Discover Date: 10/6/2003

**CERS** 

MAP FINDINGS Map ID

Direction Distance

**EDR ID Number** Elevation Site Database(s) **EPA ID Number** 

7/11 # 25806 (Continued) S106387304

**Enforcement Date:** Not reported Not reported Close Date: Date Prelim Assessment Workplan Submitted: Not reported Date Pollution Characterization Began: 3/11/2004 Date Remediation Plan Submitted: Not reported Date Remedial Action Underway: Not reported Date Post Remedial Action Monitoring: Not reported Enter Date: Not reported **GW Qualifies:** Not reported

Soil Qualifies:

Operator: Not reported Facility Contact: Not reported Not reported Interim: Oversite Program: Not reported

Latitude: Longitude: 0

MTBE Date: Not reported Max MTBE GW: Not reported

MTBE Concentration: 0 Max MTBE Soil: 1.7 MTBE Fuel:

MTBE Tested: MTBE Detected. Site tested for MTBE & MTBE detected

MTBE Class:

Staff: Not reported Staff Initials: JC3 Lead Agency: Local Agency Local Agency: 36000L Hydr Basin #: Not reported

Beneficial: Not reported Priority: Not reported Not reported Cleanup Fund Id: Work Suspended: Not reported

Summary: Not reported

CORTESE:

Name: 7/11 # 25806

17305 ARROW BOULEVARD Address:

City, State, Zip: FONTANA, CA 92335

**CORTESE** Region: Envirostor Id: Not reported Global ID: T0607155886

Site/Facility Type: LUST CLEANUP SITE

Cleanup Status: **COMPLETED - CASE CLOSED** 

Status Date: Not reported Not reported Site Code: Latitude: Not reported Longitude: Not reported Not reported Owner: Not reported Enf Type: Not reported Swat R: Flag: active Order No: Not reported Waste Discharge System No: Not reported Not reported Effective Date: Region 2: Not reported WID Id: Not reported Solid Waste Id No: Not reported

Direction Distance

Distance Elevation Site EDR ID Number

Database(s) EPA ID Number

7/11 # 25806 (Continued) S106387304

Waste Management Uit Name: Not reported File Name: Active Open

CERS:

Name: 7/11 # 25806

Address: 17305 ARROW BOULEVARD City, State, Zip: FONTANA, CA 92335

 Site ID:
 209530

 CERS ID:
 T0607155886

CERS Description: Leaking Underground Storage Tank Cleanup Site

Affiliation:

Affiliation Type Desc: Local Agency Caseworker

Entity Name: JACKSON CRUTSINGER - SAN BERNARDINO COUNTY

Entity Title: Not reported

Affiliation Address: 620 SOUTH E STREET
Affiliation City: SAN BERNARDINO

Affiliation State: CA

Affiliation Country: Not reported Affiliation Zip: Not reported

Affiliation Phone: ,

N51 ALMOND ELEMENTARY SCHOOL ENVIROSTOR S107735826
South FOOTHILL BOULEVARD/WEST ALMOND AVENUE SCH N/A

1/2-1 FONTANA, CA 92335

0.687 mi.

3625 ft. Site 1 of 4 in cluster N

Relative: ENVIROSTOR:

Lower Name: ALMOND ELEMENTARY SCHOOL

Actual: Address: FOOTHILL BOULEVARD/WEST ALMOND AVENUE

**1238 ft.** City,State,Zip: FONTANA, CA 92335

Facility ID: 36010009
Status: No Further Action
Status Date: 05/14/2002
Site Code: 404126
Site Type: School Cleanup

Site Type Detailed: School
Acres: 9.5
NPL: NO
Regulatory Agencies: DTSC
Lead Agency: DTSC
Program Manager: Not reported
Supervisor: Javier Hinojosa

Division Branch: Southern California Schools & Brownfields Outreach

Assembly: 47 Senate: 20

Special Program: Not reported

Restricted Use: NO

Site Mgmt Req: NONE SPECIFIED Funding: School District Latitude: 34.0924 Longitude: -117.4344

APN: NONE SPECIFIED

Past Use: AGRICULTURAL - ROW CROPS

Potential COC: DDE DDT Silver
Confirmed COC: NONE SPECIFIED

Direction Distance

Elevation Site Database(s) EPA ID Number

## **ALMOND ELEMENTARY SCHOOL (Continued)**

S107735826

**EDR ID Number** 

Potential Description: SOIL

Alias Name: ALMOND ELEMENTARY SCHOOL SITE

Alias Type: Alternate Name

Alias Name: FONTANA UNIFIED SCHOOL DISTRICT

Alias Type: Alternate Name

Alias Name: FONTANA USD/PROP. ALMOND ELEM SCH/VCA

Alias Type: Alternate Name

Alias Name: 404126

Alias Type: Project Code (Site Code)

Alias Name: 36010009

Alias Type: Envirostor ID Number

Completed Info:

Completed Area Name: PROJECT WIDE Completed Sub Area Name: Not reported

Completed Document Type: Preliminary Endangerment Assessment Report

Completed Date: 05/14/2001 Comments: Not reported

Completed Area Name: PROJECT WIDE Completed Sub Area Name: Not reported

Completed Document Type: Supplemental Site Investigation Report

Completed Date: 05/14/2002 Comments: Not reported

Completed Area Name: PROJECT WIDE Completed Sub Area Name: Not reported

Completed Document Type: Preliminary Endangerment Assessment Workplan

Completed Date: 09/07/2000 Comments: PEA Workplan

Completed Area Name: PROJECT WIDE Completed Sub Area Name: Not reported

Completed Document Type: Cost Recovery Closeout Memo

Completed Date: 05/14/2002 Comments: Not reported

Completed Area Name: PROJECT WIDE Completed Sub Area Name: Not reported

Completed Document Type: Environmental Oversight Agreement

Completed Date: 08/14/2000 Comments: Not reported

Future Area Name: Not reported Future Sub Area Name: Not reported Not reported Future Document Type: Future Due Date: Not reported Schedule Area Name: Not reported Not reported Schedule Sub Area Name: Not reported Schedule Document Type: Schedule Due Date: Not reported Schedule Revised Date: Not reported

SCH:

Name: ALMOND ELEMENTARY SCHOOL

Address: FOOTHILL BOULEVARD/WEST ALMOND AVENUE

Direction Distance

Elevation Site Database(s) EPA ID Number

### **ALMOND ELEMENTARY SCHOOL (Continued)**

S107735826

**EDR ID Number** 

City, State, Zip: FONTANA, CA 92335

Facility ID: 36010009
Site Type: School Cleanup

Site Type Detail: School

Site Mgmt. Req.: NONE SPECIFIED

Acres: 9.5
National Priorities List: NO
Cleanup Oversight Agencies: DTSC
Lead Agency: DTSC
Lead Agency Description: \* DTSC
Project Manager: Not reported
Supervisor: Javier Hinojosa

Division Branch: Southern California Schools & Brownfields Outreach

 Site Code:
 404126

 Assembly:
 47

 Senate:
 20

Special Program Status: Not reported
Status: No Further Action
Status Date: 05/14/2002

Restricted Use: NO

Funding: School District
Latitude: 34.0924
Longitude: -117.4344

APN: NONE SPECIFIED

Past Use: AGRICULTURAL - ROW CROPS

Potential COC: DDE, DDE, DDT, Silver Confirmed COC: NONE SPECIFIED

Potential Description: SOIL

Alias Name: ALMOND ELEMENTARY SCHOOL SITE

Alias Type: Alternate Name

Alias Name: FONTANA UNIFIED SCHOOL DISTRICT

Alias Type: Alternate Name

Alias Name: FONTANA USD/PROP. ALMOND ELEM SCH/VCA

Alias Type: Alternate Name

Alias Name: 404126

Alias Type: Project Code (Site Code)

Alias Name: 36010009

Alias Type: Envirostor ID Number

Completed Info:

Completed Area Name: PROJECT WIDE Completed Sub Area Name: Not reported

Completed Document Type: Preliminary Endangerment Assessment Report

Completed Date: 05/14/2001 Comments: Not reported

Completed Area Name: PROJECT WIDE
Completed Sub Area Name: Not reported

Completed Document Type: Supplemental Site Investigation Report

Completed Date: 05/14/2002 Comments: Not reported

Completed Area Name: PROJECT WIDE Completed Sub Area Name: Not reported

Completed Document Type: Preliminary Endangerment Assessment Workplan

Completed Date: 09/07/2000 Comments: PEA Workplan

MAP FINDINGS Map ID

Direction Distance

**EDR ID Number** Elevation Site Database(s) **EPA ID Number** 

## **ALMOND ELEMENTARY SCHOOL (Continued)**

S107735826

S118756834

N/A

**ENVIROSTOR** 

SCH

Completed Area Name: PROJECT WIDE Completed Sub Area Name: Not reported

Completed Document Type: Cost Recovery Closeout Memo

Completed Date: 05/14/2002 Comments: Not reported

Completed Area Name: **PROJECT WIDE** Completed Sub Area Name: Not reported

Completed Document Type: **Environmental Oversight Agreement** 

Completed Date: 08/14/2000 Comments: Not reported

Future Area Name: Not reported Future Sub Area Name: Not reported Future Document Type: Not reported Future Due Date: Not reported Not reported Schedule Area Name: Schedule Sub Area Name: Not reported Schedule Document Type: Not reported Schedule Due Date: Not reported Schedule Revised Date: Not reported

N52 WAYNE RUBLE MIDDLE SCHOOL NO. 7 CYPRESS AVE/WALNUT AVE/JUNIPER AVE South

1/2-1 FONTANA, CA 92334

0.687 mi.

3625 ft. Site 2 of 4 in cluster N

ENVIROSTOR: Relative:

Lower WAYNE RUBLE MIDDLE SCHOOL NO. 7 Name: Address: CYPRESS AVE/WALNUT AVE/JUNIPER AVE Actual:

City, State, Zip: FONTANA, CA 92334 1238 ft.

Facility ID: 36990003

Status: No Action Required

Status Date: 06/27/2000 Site Code: 404037

Site Type: School Investigation

Site Type Detailed: School Acres: 25 NPL: NO Regulatory Agencies: **SMBRP** Lead Agency: **SMBRP** Not reported Program Manager: Supervisor: Mark Malinowski

Division Branch: Southern California Schools & Brownfields Outreach

Assembly: 47 Senate: 20

Special Program: Not reported

Restricted Use: NO

Site Mgmt Req: NONE SPECIFIED Funding: School District Latitude: 34.0924 Longitude: -117.4344 APN: NONE SPECIFIED

Past Use:

NONE SPECIFIED No Contaminants found Potential COC:

Confirmed COC: NONE SPECIFIED

Potential Description: **NMA** 

Direction Distance

Elevation Site Database(s) EPA ID Number

### WAYNE RUBLE MIDDLE SCHOOL NO. 7 (Continued)

S118756834

**EDR ID Number** 

Alias Name: FONTANA UNIFIED SCHOOL DISTRICT

Alias Type: Alternate Name

Alias Name: FONTANA USD-MID SCH 7

Alias Type: Alternate Name

Alias Name: FONTANA USD/WAYNE RUBLE MIDDLE SCH/VCA

Alias Type: Alternate Name

Alias Name: WAYNE RUBLE MIDDLE SCHOOL

Alias Type: Alternate Name

Alias Name: 404010

Alias Type: Project Code (Site Code)

Alias Name: 404037

Alias Type: Project Code (Site Code)

Alias Name: 36990003

Alias Type: Envirostor ID Number

Completed Info:

Completed Area Name: PROJECT WIDE Completed Sub Area Name: Not reported

Completed Document Type: Cost Recovery Closeout Memo

Completed Date: 01/12/2000 Comments: Not reported

Completed Area Name: PROJECT WIDE Completed Sub Area Name: Not reported

Completed Document Type: Site Inspections/Visit (Non LUR)

Completed Date: 07/07/2000 Comments: Not reported

Completed Area Name: PROJECT WIDE
Completed Sub Area Name: Not reported
Completed Document Type: Phase 1
Completed Date: 11/17/2000
Comments: Not reported

Completed Area Name: PROJECT WIDE Completed Sub Area Name: Not reported

Completed Document Type: Cost Recovery Closeout Memo

Completed Date: 09/30/2003 Comments: Not reported

Completed Area Name: PROJECT WIDE Completed Sub Area Name: Not reported

Completed Document Type: Environmental Oversight Agreement

Completed Date: 06/27/2000 Comments: Not reported

Completed Area Name: PROJECT WIDE
Completed Sub Area Name: Not reported
Completed Document Type: Phase 1
Completed Date: 12/24/1999
Comments: Not reported

Future Area Name:

Future Sub Area Name:

Not reported

MAP FINDINGS Map ID

Direction Distance

Elevation Site Database(s) **EPA ID Number** 

## WAYNE RUBLE MIDDLE SCHOOL NO. 7 (Continued)

S118756834

**EDR ID Number** 

Schedule Document Type: Not reported Not reported Schedule Due Date: Not reported Schedule Revised Date:

SCH:

WAYNE RUBLE MIDDLE SCHOOL NO. 7 Name: CYPRESS AVE/WALNUT AVE/JUNIPER AVE Address:

City, State, Zip: FONTANA, CA 92334

Facility ID: 36990003

Site Type: School Investigation Site Type Detail: School Site Mgmt. Req.: NONE SPECIFIED

Acres: National Priorities List: NO Cleanup Oversight Agencies: **SMBRP** SMBRP Lead Agency:

Lead Agency Description: DTSC - Site Cleanup Program

Project Manager: Not reported Supervisor: Mark Malinowski

Division Branch: Southern California Schools & Brownfields Outreach

Site Code: 404037 Assembly: 47 20 Senate:

Special Program Status: Not reported Status: No Action Required

06/27/2000 Status Date:

Restricted Use: NO

School District Funding: Latitude: 34.0924 Longitude: -117.4344 APN: NONE SPECIFIED

Past Use: NONE

Potential COC: NONE SPECIFIED, No Contaminants found

Confirmed COC: NONE SPECIFIED

Potential Description: NMA

Alias Name: FONTANA UNIFIED SCHOOL DISTRICT

Alias Type: Alternate Name

Alias Name: FONTANA USD-MID SCH 7

Alias Type: Alternate Name

FONTANA USD/WAYNE RUBLE MIDDLE SCH/VCA Alias Name:

Alias Type: Alternate Name

Alias Name: WAYNE RUBLE MIDDLE SCHOOL

Alias Type: Alternate Name

Alias Name: 404010

Project Code (Site Code) Alias Type:

Alias Name: 404037

Project Code (Site Code) Alias Type:

36990003 Alias Name:

**Envirostor ID Number** Alias Type:

Completed Info:

Completed Area Name: PROJECT WIDE Completed Sub Area Name: Not reported

Completed Document Type: Cost Recovery Closeout Memo

Completed Date: 01/12/2000 Comments: Not reported

Direction Distance

Elevation Site Database(s) EPA ID Number

## WAYNE RUBLE MIDDLE SCHOOL NO. 7 (Continued)

S118756834

**EDR ID Number** 

Completed Area Name: PROJECT WIDE Completed Sub Area Name: Not reported

Completed Document Type: Site Inspections/Visit (Non LUR)

Completed Date: 07/07/2000 Comments: Not reported

Completed Area Name: PROJECT WIDE
Completed Sub Area Name: Not reported
Completed Document Type: Phase 1
Completed Date: 11/17/2000
Comments: Not reported

Completed Area Name: PROJECT WIDE Completed Sub Area Name: Not reported

Completed Document Type: Cost Recovery Closeout Memo

Completed Date: 09/30/2003 Comments: Not reported

Completed Area Name: PROJECT WIDE Completed Sub Area Name: Not reported

Completed Document Type: Environmental Oversight Agreement

Completed Date: 06/27/2000 Comments: Not reported

Completed Area Name: PROJECT WIDE
Completed Sub Area Name: Not reported
Completed Document Type: Phase 1
Completed Date: 12/24/1999
Comments: Not reported

Future Area Name: Not reported Future Sub Area Name: Not reported Not reported Future Document Type: Future Due Date: Not reported Not reported Schedule Area Name: Not reported Schedule Sub Area Name: Schedule Document Type: Not reported Schedule Due Date: Not reported Schedule Revised Date: Not reported

N53 CITRUS CONTINUATION HIGH SCHOOL South CITRUS AVENUE/SANTA ANA AVENUE

FONTANA, CA 92334

0.687 mi.

1/2-1

3625 ft. Site 3 of 4 in cluster N

Relative: ENVIROSTOR: Name

Lower Name: CITRUS CONTINUATION HIGH SCHOOL Actual: Address: CITRUS AVENUE/SANTA ANA AVENUE

1238 ft. City,State,Zip: FONTANA, CA 92334

 Facility ID:
 36010003

 Status:
 No Further Action

 Status Date:
 04/26/2001

 Site Code:
 404050

Site Type: School Investigation

Site Type Detailed: School Acres: 10 NPL: NO S109548223

N/A

**ENVIROSTOR** 

SCH

Direction Distance

Elevation Site Database(s) EPA ID Number

## CITRUS CONTINUATION HIGH SCHOOL (Continued)

S109548223

**EDR ID Number** 

Regulatory Agencies: SMBRP
Lead Agency: SMBRP
Program Manager: Not reported
Supervisor: Mark Malinowski

Division Branch: Southern California Schools & Brownfields Outreach

Assembly: 47 Senate: 20

Special Program: Not reported

Restricted Use: NO

Site Mgmt Req: NONE SPECIFIED Funding: School District Statitude: 34.0924 Longitude: -117.4344

APN: NONE SPECIFIED

Past Use: AGRICULTURAL - ROW CROPS
Potential COC: DDE Copper and compounds

Confirmed COC: NONE SPECIFIED

Potential Description: SOIL

Alias Name: CITRUS CONTINUATION HIGH SCHOOL

Alias Type: Alternate Name

Alias Name: FONTANA UNIFIED SCHOOL DISTRICT

Alias Type: Alternate Name

Alias Name: FONTANA USD-CITRUS HIGH SCH

Alias Type: Alternate Name

Alias Name: FONTANA USD-PROPOSED CITRUS HIGH SCH/VCA

Alias Type: Alternate Name

Alias Name: 404009

Alias Type: Project Code (Site Code)

Alias Name: 404050

Alias Type: Project Code (Site Code)

Alias Name: 36010003

Alias Type: Envirostor ID Number

Completed Info:

Completed Area Name: PROJECT WIDE Completed Sub Area Name: Not reported

Completed Document Type: Site Inspections/Visit (Non LUR)

Completed Date: 08/25/2000 Comments: 08/25/2000

Completed Area Name: PROJECT WIDE Completed Sub Area Name: Not reported

Completed Document Type: Cost Recovery Closeout Memo

Completed Date: 01/12/2000 Comments: Not reported

Completed Area Name: PROJECT WIDE Completed Sub Area Name: Not reported

Completed Document Type: Cost Recovery Closeout Memo

Completed Date: 05/04/2001 Comments: Not reported

Completed Area Name: PROJECT WIDE Completed Sub Area Name: Not reported

Completed Document Type: Preliminary Endangerment Assessment Report

Completed Date: 07/25/2000 Comments: Not reported

Direction Distance

Elevation Site Database(s) EPA ID Number

## CITRUS CONTINUATION HIGH SCHOOL (Continued)

Completed Area Name: PROJECT WIDE Completed Sub Area Name: Not reported

Completed Document Type: Preliminary Endangerment Assessment Report

Completed Date: 04/26/2001 Comments: Not reported

Completed Area Name: PROJECT WIDE
Completed Sub Area Name: Not reported
Completed Document Type: Phase 1
Completed Date: 12/22/1999
Comments: Not reported

Completed Area Name: PROJECT WIDE Completed Sub Area Name: Not reported

Completed Document Type: Preliminary Endangerment Assessment Workplan

Completed Date: 08/21/2000 Comments: Not reported

Completed Area Name: PROJECT WIDE Completed Sub Area Name: Not reported

Completed Document Type: Environmental Oversight Agreement

Completed Date: 06/27/2000 Comments: Not reported

Future Area Name: Not reported Not reported Future Sub Area Name: Future Document Type: Not reported Future Due Date: Not reported Schedule Area Name: Not reported Not reported Schedule Sub Area Name: Not reported Schedule Document Type: Schedule Due Date: Not reported Schedule Revised Date: Not reported

## SCH:

Name: CITRUS CONTINUATION HIGH SCHOOL Address: CITRUS AVENUE/SANTA ANA AVENUE

City, State, Zip: FONTANA, CA 92334

Facility ID: 36010003

Site Type: School Investigation

Site Type Detail: School

Site Mgmt. Req.: NONE SPECIFIED

Acres: 10
National Priorities List: NO
Cleanup Oversight Agencies: SMBRP
Lead Agency: SMBRP

Lead Agency Description: DTSC - Site Cleanup Program

Project Manager: Not reported Supervisor: Mark Malinowski

Division Branch: Southern California Schools & Brownfields Outreach

 Site Code:
 404050

 Assembly:
 47

 Senate:
 20

Special Program Status: Not reported
Status: No Further Action
Status Date: 04/26/2001

**EDR ID Number** 

S109548223

Direction Distance

Elevation Site Database(s) EPA ID Number

## CITRUS CONTINUATION HIGH SCHOOL (Continued)

S109548223

**EDR ID Number** 

Restricted Use: NO

Funding: School District
Latitude: 34.0924
Longitude: -117.4344
APN: NONE SPECIFIED

Past Use: AGRICULTURAL - ROW CROPS

Potential COC: AGRICULTURAL - ROW CROPS

DDE, DDE, Copper and compounds

Confirmed COC: NONE SPECIFIED

Potential Description: SOIL

Alias Name: CITRUS CONTINUATION HIGH SCHOOL

Alias Type: Alternate Name

Alias Name: FONTANA UNIFIED SCHOOL DISTRICT

Alias Type: Alternate Name

Alias Name: FONTANA USD-CITRUS HIGH SCH

Alias Type: Alternate Name

Alias Name: FONTANA USD-PROPOSED CITRUS HIGH SCH/VCA

Alias Type: Alternate Name

Alias Name: 404009

Alias Type: Project Code (Site Code)

Alias Name: 404050

Alias Type: Project Code (Site Code)

Alias Name: 36010003

Alias Type: Envirostor ID Number

Completed Info:

Completed Area Name: PROJECT WIDE Completed Sub Area Name: Not reported

Completed Document Type: Site Inspections/Visit (Non LUR)

Completed Date: 08/25/2000 Comments: Not reported

Completed Area Name: PROJECT WIDE Completed Sub Area Name: Not reported

Completed Document Type: Cost Recovery Closeout Memo

Completed Date: 01/12/2000 Comments: Not reported

Completed Area Name: PROJECT WIDE Completed Sub Area Name: Not reported

Completed Document Type: Cost Recovery Closeout Memo

Completed Date: 05/04/2001 Comments: Not reported

Completed Area Name: PROJECT WIDE Completed Sub Area Name: Not reported

Completed Document Type: Preliminary Endangerment Assessment Report

Completed Date: 07/25/2000 Comments: Not reported

Completed Area Name: PROJECT WIDE Completed Sub Area Name: Not reported

Completed Document Type: Preliminary Endangerment Assessment Report

Completed Date: 04/26/2001
Comments: Not reported

Completed Area Name: PROJECT WIDE
Completed Sub Area Name: Not reported
Completed Document Type: Phase 1

Direction Distance

Elevation Site Database(s) EPA ID Number

## CITRUS CONTINUATION HIGH SCHOOL (Continued)

S109548223

**EDR ID Number** 

Completed Date: 12/22/1999
Comments: Not reported

Completed Area Name: PROJECT WIDE Completed Sub Area Name: Not reported

Completed Document Type: Preliminary Endangerment Assessment Workplan

Completed Date: 08/21/2000
Comments: Not reported

Completed Area Name: PROJECT WIDE Completed Sub Area Name: Not reported

Completed Document Type: Environmental Oversight Agreement

Completed Date: 06/27/2000 Comments: Not reported

Future Area Name: Not reported Not reported Future Sub Area Name: Future Document Type: Not reported Future Due Date: Not reported Not reported Schedule Area Name: Schedule Sub Area Name: Not reported Schedule Document Type: Not reported Not reported Schedule Due Date: Schedule Revised Date: Not reported

N54 NAVAL INDUSTRIAL RESERVE PLANT TAYLOR FORGE LAB

FUDS 1024903834

N/A

South

1/2-1 FONTANA, CA

0.698 mi.

3688 ft. Site 4 of 4 in cluster N

Relative: FUDS:

Lower EPA Region:

Actual: Installation ID: CA99799F597400

**1237 ft.** Congressional District Number: 35

Name: NAVAL INDUSTRIAL RESERVE PLANT TAYLOR FORGE LAB

FUDS Number: J09CA1080 City: FONTANA

State: CA
County: SAN BERNARDINO

County: SAN B
Object ID: 7830

USACE Division:
USACE District:
Sacramento District (SPK)
Status:
Properties without projects

Current Owner: Not reported

EMS Map Link: https://fudsportal.usace.army.mil/ems/ems/inventory/map/map?id=61359

Eligibility: Ineligible Has Projects: No

NPL Status: Not on the NPL

Property History: N/A

Project Required: No

Feature Description:
Latitude:
Square 24.09222222
Longitude:
-117.43416667

MAP FINDINGS Map ID

Direction Distance

**EDR ID Number** Elevation Site Database(s) **EPA ID Number** 

**O55 HAYWARD BOMB PLANT FUDS** 1024903926 N/A

South

FONTANA, CA 1/2-1

0.738 mi.

Site 1 of 2 in cluster O 3895 ft.

FUDS: Relative:

Lower EPA Region:

Installation ID: CA99799F999600 Actual:

Congressional District Number: 1235 ft.

Name: HAYWARD BOMB PLANT

FUDS Number: J09CA7173 **FONTANA** City: State: CA

SAN BERNARDINO County:

Object ID: 9485 **USACE** Division: SPD

**USACE** District: Los Angeles District (SPL) Properties without projects Status:

Current Owner: Not reported

EMS Map Link: https://fudsportal.usace.army.mil/ems/ems/inventory/map/map?id=54252

Ineligible Eligibility: Has Projects: No

Not on the NPL NPL Status:

Property History: N/A

Project Required: No

Feature Description: Not reported Latitude: 34.09166667 Longitude: -117.43333333

**O56 HAYWARD BOMB PLANT ENVIROSTOR** S110493896 N/A

South

1/2-1 FONTANA, CA

0.738 mi.

3897 ft. Site 2 of 2 in cluster O

Relative: **ENVIROSTOR:** Lower

Name: HAYWARD BOMB PLANT Address: Not reported Actual: FONTANA, CA City,State,Zip: 1234 ft. Facility ID: 80000875

> Status: Inactive - Needs Evaluation

Status Date: 07/01/2005 Site Code: Not reported Site Type: Military Evaluation

Site Type Detailed: **FUDS** Acres: Not reported NPL: NO Regulatory Agencies: **SMBRP SMBRP** Lead Agency: Program Manager: Not reported Supervisor: Douglas Bautista Division Branch: Cleanup Cypress

Assembly: 47 Senate: 20

Special Program: Not reported

Restricted Use: NO

NONE SPECIFIED Site Mgmt Req:

Funding: **DERA**  Map ID MAP FINDINGS Direction

Direction

Elevation Site Database(s) EPA ID Number

## **HAYWARD BOMB PLANT (Continued)**

S110493896

**EDR ID Number** 

Latitude: 34.09166 Longitude: -117.4333

NONE SPECIFIED APN: Past Use: NONE SPECIFIED Potential COC: Explosives (UXO, MEC NONE SPECIFIED Confirmed COC: Potential Description: NONE SPECIFIED Alias Name: CA99799F999600 Alias Type: Federal Facility ID Alias Name: J09CA7173

Alias Type: INPR
Alias Name: 80000875

Alias Type: Envirostor ID Number

Completed Info:

Completed Area Name: PROJECT WIDE Completed Sub Area Name: Not reported

Completed Document Type: Inventory Project Report (INPR)

Completed Date: 04/29/1999 Comments: Not reported

Future Area Name: Not reported Not reported Future Sub Area Name: Future Document Type: Not reported Not reported Future Due Date: Not reported Schedule Area Name: Schedule Sub Area Name: Not reported Schedule Document Type: Not reported Schedule Due Date: Not reported Schedule Revised Date: Not reported

Count: 2 records. ORPHAN SUMMARY

City	EDR ID Site Name	Site Address	Zip Database(s)
FONTANA	S120712723 SIERRA LAKE CLEANERS	16953 SIERRA PKY	92336 DRYCLEANERS
FONTANA	S125431916 SCE - FLANCO	SOUTHWESTERN CORNER OF ORANGE	92335 ENVIROSTOR, VCP

To maintain currency of the following federal and state databases, EDR contacts the appropriate governmental agency on a monthly or quarterly basis, as required.

**Number of Days to Update:** Provides confirmation that EDR is reporting records that have been updated within 90 days from the date the government agency made the information available to the public.

## STANDARD ENVIRONMENTAL RECORDS

### Lists of Federal NPL (Superfund) sites

NPL: National Priority List

National Priorities List (Superfund). The NPL is a subset of CERCLIS and identifies over 1,200 sites for priority cleanup under the Superfund Program. NPL sites may encompass relatively large areas. As such, EDR provides polygon coverage for over 1,000 NPL site boundaries produced by EPA's Environmental Photographic Interpretation Center (EPIC) and regional EPA offices.

Date of Government Version: 04/27/2022 Source: EPA
Date Data Arrived at EDR: 05/05/2022 Telephone: N/A

Date Made Active in Reports: 05/31/2022 Last EDR Contact: 07/01/2022

Number of Days to Update: 26 Next Scheduled EDR Contact: 10/10/2022
Data Release Frequency: Quarterly

**NPL Site Boundaries** 

Sources

EPA's Environmental Photographic Interpretation Center (EPIC)

Telephone: 202-564-7333

EPA Region 1 EPA Region 6

Telephone 617-918-1143 Telephone: 214-655-6659

EPA Region 3 EPA Region 7

Telephone 215-814-5418 Telephone: 913-551-7247

EPA Region 4 EPA Region 8

Telephone 404-562-8033 Telephone: 303-312-6774

EPA Region 5 EPA Region 9

Telephone 312-886-6686 Telephone: 415-947-4246

EPA Region 10

Telephone 206-553-8665

Proposed NPL: Proposed National Priority List Sites

A site that has been proposed for listing on the National Priorities List through the issuance of a proposed rule in the Federal Register. EPA then accepts public comments on the site, responds to the comments, and places on the NPL those sites that continue to meet the requirements for listing.

Date of Government Version: 04/27/2022 Source: EPA
Date Data Arrived at EDR: 05/05/2022 Telephone: N/A

Number of Days to Update: 26 Next Scheduled EDR Contact: 10/10/2022
Data Release Frequency: Quarterly

NPL LIENS: Federal Superfund Liens

Federal Superfund Liens. Under the authority granted the USEPA by CERCLA of 1980, the USEPA has the authority to file liens against real property in order to recover remedial action expenditures or when the property owner received notification of potential liability. USEPA compiles a listing of filed notices of Superfund Liens.

Date of Government Version: 10/15/1991 Date Data Arrived at EDR: 02/02/1994 Date Made Active in Reports: 03/30/1994

Number of Days to Update: 56

Source: EPA

Telephone: 202-564-4267 Last EDR Contact: 08/15/2011

Next Scheduled EDR Contact: 11/28/2011 Data Release Frequency: No Update Planned

### Lists of Federal Delisted NPL sites

Delisted NPL: National Priority List Deletions

The National Oil and Hazardous Substances Pollution Contingency Plan (NCP) establishes the criteria that the EPA uses to delete sites from the NPL. In accordance with 40 CFR 300.425.(e), sites may be deleted from the NPL where no further response is appropriate.

Date of Government Version: 04/27/2022 Date Data Arrived at EDR: 05/05/2022 Date Made Active in Reports: 05/31/2022

Number of Days to Update: 26

Source: EPA Telephone: N/A

Last EDR Contact: 07/01/2022

Next Scheduled EDR Contact: 10/10/2022 Data Release Frequency: Quarterly

### Lists of Federal sites subject to CERCLA removals and CERCLA orders

FEDERAL FACILITY: Federal Facility Site Information listing

A listing of National Priority List (NPL) and Base Realignment and Closure (BRAC) sites found in the Comprehensive Environmental Response, Compensation and Liability Information System (CERCLIS) Database where EPA Federal Facilities Restoration and Reuse Office is involved in cleanup activities.

Date of Government Version: 05/25/2021 Date Data Arrived at EDR: 06/24/2021 Date Made Active in Reports: 09/20/2021

Number of Days to Update: 88

Source: Environmental Protection Agency Telephone: 703-603-8704

Last EDR Contact: 06/27/2022

Next Scheduled EDR Contact: 10/10/2022 Data Release Frequency: Varies

### SEMS: Superfund Enterprise Management System

SEMS (Superfund Enterprise Management System) tracks hazardous waste sites, potentially hazardous waste sites, and remedial activities performed in support of EPA's Superfund Program across the United States. The list was formerly know as CERCLIS, renamed to SEMS by the EPA in 2015. The list contains data on potentially hazardous waste sites that have been reported to the USEPA by states, municipalities, private companies and private persons, pursuant to Section 103 of the Comprehensive Environmental Response, Compensation, and Liability Act (CERCLA). This dataset also contains sites which are either proposed to or on the National Priorities List (NPL) and the sites which are in the screening and assessment phase for possible inclusion on the NPL.

Date of Government Version: 04/27/2022 Date Data Arrived at EDR: 05/05/2022 Date Made Active in Reports: 05/31/2022

Number of Days to Update: 26

Source: EPA

Telephone: 800-424-9346 Last EDR Contact: 07/01/2022

Next Scheduled EDR Contact: 10/24/2022 Data Release Frequency: Quarterly

#### Lists of Federal CERCLA sites with NFRAP

SEMS-ARCHIVE: Superfund Enterprise Management System Archive

SEMS-ARCHIVE (Superfund Enterprise Management System Archive) tracks sites that have no further interest under the Federal Superfund Program based on available information. The list was formerly known as the CERCLIS-NFRAP, renamed to SEMS ARCHIVE by the EPA in 2015. EPA may perform a minimal level of assessment work at a site while it is archived if site conditions change and/or new information becomes available. Archived sites have been removed and archived from the inventory of SEMS sites. Archived status indicates that, to the best of EPA's knowledge, assessment at a site has been completed and that EPA has determined no further steps will be taken to list the site on the National Priorities List (NPL), unless information indicates this decision was not appropriate or other considerations require a recommendation for listing at a later time. The decision does not necessarily mean that there is no hazard associated with a given site; it only means that based upon available information, the location is not judged to be potential NPL site.

Date of Government Version: 04/27/2022 Date Data Arrived at EDR: 05/05/2022 Date Made Active in Reports: 05/31/2022

Number of Days to Update: 26

Source: EPA

Telephone: 800-424-9346 Last EDR Contact: 07/01/2022

Next Scheduled EDR Contact: 10/24/2022 Data Release Frequency: Quarterly

#### Lists of Federal RCRA facilities undergoing Corrective Action

CORRACTS: Corrective Action Report

CORRACTS identifies hazardous waste handlers with RCRA corrective action activity.

Date of Government Version: 06/20/2022 Date Data Arrived at EDR: 06/21/2022 Date Made Active in Reports: 06/28/2022

Number of Days to Update: 7

Source: EPA

Telephone: 800-424-9346 Last EDR Contact: 06/21/2022

Next Scheduled EDR Contact: 10/03/2022 Data Release Frequency: Quarterly

#### Lists of Federal RCRA TSD facilities

RCRA-TSDF: RCRA - Treatment, Storage and Disposal

RCRAInfo is EPA's comprehensive information system, providing access to data supporting the Resource Conservation and Recovery Act (RCRA) of 1976 and the Hazardous and Solid Waste Amendments (HSWA) of 1984. The database includes selective information on sites which generate, transport, store, treat and/or dispose of hazardous waste as defined by the Resource Conservation and Recovery Act (RCRA). Transporters are individuals or entities that move hazardous waste from the generator offsite to a facility that can recycle, treat, store, or dispose of the waste. TSDFs treat, store, or dispose of the waste.

Date of Government Version: 06/20/2022 Date Data Arrived at EDR: 06/21/2022 Date Made Active in Reports: 06/28/2022

Number of Days to Update: 7

Source: Environmental Protection Agency

Telephone: (415) 495-8895 Last EDR Contact: 06/21/2022

Next Scheduled EDR Contact: 10/03/2022 Data Release Frequency: Quarterly

## Lists of Federal RCRA generators

RCRA-LQG: RCRA - Large Quantity Generators

RCRAInfo is EPA's comprehensive information system, providing access to data supporting the Resource Conservation and Recovery Act (RCRA) of 1976 and the Hazardous and Solid Waste Amendments (HSWA) of 1984. The database includes selective information on sites which generate, transport, store, treat and/or dispose of hazardous waste as defined by the Resource Conservation and Recovery Act (RCRA). Large quantity generators (LQGs) generate over 1,000 kilograms (kg) of hazardous waste, or over 1 kg of acutely hazardous waste per month.

Date of Government Version: 06/20/2022 Date Data Arrived at EDR: 06/21/2022 Date Made Active in Reports: 06/28/2022

Number of Days to Update: 7

Source: Environmental Protection Agency Telephone: (415) 495-8895

Last EDR Contact: 06/21/2022

Next Scheduled EDR Contact: 10/03/2022 Data Release Frequency: Quarterly

#### RCRA-SQG: RCRA - Small Quantity Generators

RCRAInfo is EPA's comprehensive information system, providing access to data supporting the Resource Conservation and Recovery Act (RCRA) of 1976 and the Hazardous and Solid Waste Amendments (HSWA) of 1984. The database includes selective information on sites which generate, transport, store, treat and/or dispose of hazardous waste as defined by the Resource Conservation and Recovery Act (RCRA). Small quantity generators (SQGs) generate between 100 kg and 1,000 kg of hazardous waste per month.

Date of Government Version: 06/20/2022 Date Data Arrived at EDR: 06/21/2022 Date Made Active in Reports: 06/28/2022

Number of Days to Update: 7

Source: Environmental Protection Agency

Telephone: (415) 495-8895 Last EDR Contact: 06/21/2022

Next Scheduled EDR Contact: 10/03/2022 Data Release Frequency: Quarterly

RCRA-VSQG: RCRA - Very Small Quantity Generators (Formerly Conditionally Exempt Small Quantity Generators)
RCRAInfo is EPA's comprehensive information system, providing access to data supporting the Resource Conservation
and Recovery Act (RCRA) of 1976 and the Hazardous and Solid Waste Amendments (HSWA) of 1984. The database
includes selective information on sites which generate, transport, store, treat and/or dispose of hazardous waste
as defined by the Resource Conservation and Recovery Act (RCRA). Very small quantity generators (VSQGs) generate
less than 100 kg of hazardous waste, or less than 1 kg of acutely hazardous waste per month.

Date of Government Version: 06/20/2022 Date Data Arrived at EDR: 06/21/2022 Date Made Active in Reports: 06/28/2022

Number of Days to Update: 7

Source: Environmental Protection Agency

Telephone: (415) 495-8895 Last EDR Contact: 06/21/2022

Next Scheduled EDR Contact: 10/03/2022 Data Release Frequency: Quarterly

### Federal institutional controls / engineering controls registries

#### LUCIS: Land Use Control Information System

LUCIS contains records of land use control information pertaining to the former Navy Base Realignment and Closure properties.

Date of Government Version: 02/08/2022 Date Data Arrived at EDR: 02/11/2022 Date Made Active in Reports: 05/10/2022

Number of Days to Update: 88

Source: Department of the Navy Telephone: 843-820-7326 Last EDR Contact: 05/05/2022

Next Scheduled EDR Contact: 08/22/2022 Data Release Frequency: Varies

#### US ENG CONTROLS: Engineering Controls Sites List

A listing of sites with engineering controls in place. Engineering controls include various forms of caps, building foundations, liners, and treatment methods to create pathway elimination for regulated substances to enter environmental media or effect human health.

Date of Government Version: 02/21/2022 Date Data Arrived at EDR: 02/23/2022 Date Made Active in Reports: 05/24/2022

Number of Days to Update: 90

Source: Environmental Protection Agency

Telephone: 703-603-0695 Last EDR Contact: 05/24/2022

Next Scheduled EDR Contact: 09/05/2022 Data Release Frequency: Varies

### US INST CONTROLS: Institutional Controls Sites List

A listing of sites with institutional controls in place. Institutional controls include administrative measures, such as groundwater use restrictions, construction restrictions, property use restrictions, and post remediation care requirements intended to prevent exposure to contaminants remaining on site. Deed restrictions are generally required as part of the institutional controls.

Date of Government Version: 02/21/2022 Date Data Arrived at EDR: 02/23/2022 Date Made Active in Reports: 05/24/2022

Number of Days to Update: 90

Source: Environmental Protection Agency

Telephone: 703-603-0695 Last EDR Contact: 05/04/2022

Next Scheduled EDR Contact: 09/05/2022

Data Release Frequency: Varies

#### Federal ERNS list

ERNS: Emergency Response Notification System

Emergency Response Notification System. ERNS records and stores information on reported releases of oil and hazardous substances.

Date of Government Version: 06/14/2022 Date Data Arrived at EDR: 06/15/2022 Date Made Active in Reports: 06/21/2022

Number of Days to Update: 6

Source: National Response Center, United States Coast Guard

Telephone: 202-267-2180 Last EDR Contact: 06/15/2022

Next Scheduled EDR Contact: 10/03/2022 Data Release Frequency: Quarterly

### Lists of state- and tribal (Superfund) equivalent sites

RESPONSE: State Response Sites

Identifies confirmed release sites where DTSC is involved in remediation, either in a lead or oversight capacity.

These confirmed release sites are generally high-priority and high potential risk.

Date of Government Version: 01/24/2022 Date Data Arrived at EDR: 01/25/2022 Date Made Active in Reports: 04/13/2022

Number of Days to Update: 78

Source: Department of Toxic Substances Control

Telephone: 916-323-3400 Last EDR Contact: 04/26/2022

Next Scheduled EDR Contact: 08/08/2022 Data Release Frequency: Quarterly

### Lists of state- and tribal hazardous waste facilities

ENVIROSTOR: EnviroStor Database

The Department of Toxic Substances Control's (DTSC's) Site Mitigation and Brownfields Reuse Program's (SMBRP's) EnviroStor database identifes sites that have known contamination or sites for which there may be reasons to investigate further. The database includes the following site types: Federal Superfund sites (National Priorities List (NPL)); State Response, including Military Facilities and State Superfund; Voluntary Cleanup; and School sites. EnviroStor provides similar information to the information that was available in CalSites, and provides additional site information, including, but not limited to, identification of formerly-contaminated properties that have been released for reuse, properties where environmental deed restrictions have been recorded to prevent inappropriate land uses, and risk characterization information that is used to assess potential impacts to public health and the environment at contaminated sites.

Date of Government Version: 01/24/2022 Date Data Arrived at EDR: 01/25/2022 Date Made Active in Reports: 04/13/2022

Number of Days to Update: 78

Source: Department of Toxic Substances Control

Telephone: 916-323-3400 Last EDR Contact: 04/26/2022

Next Scheduled EDR Contact: 08/08/2022 Data Release Frequency: Quarterly

### Lists of state and tribal landfills and solid waste disposal facilities

SWF/LF (SWIS): Solid Waste Information System

Active, Closed and Inactive Landfills. SWF/LF records typically contain an inventory of solid waste disposal facilities or landfills. These may be active or inactive facilities or open dumps that failed to meet RCRA Section 4004 criteria for solid waste landfills or disposal sites.

Date of Government Version: 02/07/2022 Date Data Arrived at EDR: 02/08/2022 Date Made Active in Reports: 05/05/2022

Number of Days to Update: 86

Source: Department of Resources Recycling and Recovery

Telephone: 916-341-6320 Last EDR Contact: 05/09/2022

Next Scheduled EDR Contact: 08/22/2022 Data Release Frequency: Quarterly

## Lists of state and tribal leaking storage tanks

#### LUST REG 3: Leaking Underground Storage Tank Database

Leaking Underground Storage Tank locations. Monterey, San Benito, San Luis Obispo, Santa Barbara, Santa Cruz counties.

Date of Government Version: 05/19/2003 Date Data Arrived at EDR: 05/19/2003 Date Made Active in Reports: 06/02/2003

Number of Days to Update: 14

Source: California Regional Water Quality Control Board Central Coast Region (3)

Telephone: 805-542-4786 Last EDR Contact: 07/18/2011

Next Scheduled EDR Contact: 10/31/2011 Data Release Frequency: No Update Planned

#### LUST REG 4: Underground Storage Tank Leak List

Los Angeles, Ventura counties. For more current information, please refer to the State Water Resources Control Board's LUST database.

Date of Government Version: 09/07/2004 Date Data Arrived at EDR: 09/07/2004 Date Made Active in Reports: 10/12/2004

Number of Days to Update: 35

Source: California Regional Water Quality Control Board Los Angeles Region (4)

Telephone: 213-576-6710 Last EDR Contact: 09/06/2011

Next Scheduled EDR Contact: 12/19/2011
Data Release Frequency: No Update Planned

### LUST REG 6L: Leaking Underground Storage Tank Case Listing

For more current information, please refer to the State Water Resources Control Board's LUST database.

Date of Government Version: 09/09/2003 Date Data Arrived at EDR: 09/10/2003 Date Made Active in Reports: 10/07/2003

Number of Days to Update: 27

Source: California Regional Water Quality Control Board Lahontan Region (6)

Telephone: 530-542-5572 Last EDR Contact: 09/12/2011

Next Scheduled EDR Contact: 12/26/2011 Data Release Frequency: No Update Planned

### LUST REG 7: Leaking Underground Storage Tank Case Listing

Leaking Underground Storage Tank locations. Imperial, Riverside, San Diego, Santa Barbara counties.

Date of Government Version: 02/26/2004 Date Data Arrived at EDR: 02/26/2004 Date Made Active in Reports: 03/24/2004

Number of Days to Update: 27

Source: California Regional Water Quality Control Board Colorado River Basin Region (7)

Telephone: 760-776-8943 Last EDR Contact: 08/01/2011

Next Scheduled EDR Contact: 11/14/2011
Data Release Frequency: No Update Planned

### LUST REG 8: Leaking Underground Storage Tanks

California Regional Water Quality Control Board Santa Ana Region (8). For more current information, please refer to the State Water Resources Control Board's LUST database.

Date of Government Version: 02/14/2005 Date Data Arrived at EDR: 02/15/2005 Date Made Active in Reports: 03/28/2005

Number of Days to Update: 41

Source: California Regional Water Quality Control Board Santa Ana Region (8)

Telephone: 909-782-4496 Last EDR Contact: 08/15/2011

Next Scheduled EDR Contact: 11/28/2011 Data Release Frequency: No Update Planned

### LUST REG 9: Leaking Underground Storage Tank Report

Orange, Riverside, San Diego counties. For more current information, please refer to the State Water Resources Control Board's LUST database.

Date of Government Version: 03/01/2001 Date Data Arrived at EDR: 04/23/2001 Date Made Active in Reports: 05/21/2001

Number of Days to Update: 28

Source: California Regional Water Quality Control Board San Diego Region (9)

Telephone: 858-637-5595 Last EDR Contact: 09/26/2011

Next Scheduled EDR Contact: 01/09/2012 Data Release Frequency: No Update Planned

# LUST: Leaking Underground Fuel Tank Report (GEOTRACKER)

Leaking Underground Storage Tank (LUST) Sites included in GeoTracker. GeoTracker is the Water Boards data management system for sites that impact, or have the potential to impact, water quality in California, with emphasis on groundwater.

Date of Government Version: 05/23/2022 Date Data Arrived at EDR: 05/23/2022 Date Made Active in Reports: 05/24/2022

Number of Days to Update: 1

Source: State Water Resources Control Board

Telephone: see region list Last EDR Contact: 05/23/2022

Next Scheduled EDR Contact: 09/19/2022 Data Release Frequency: Quarterly

LUST REG 2: Fuel Leak List

Leaking Underground Storage Tank locations. Alameda, Contra Costa, Marin, Napa, San Francisco, San Mateo, Santa

Clara, Solano, Sonoma counties.

Date of Government Version: 09/30/2004 Date Data Arrived at EDR: 10/20/2004 Date Made Active in Reports: 11/19/2004

Number of Days to Update: 30

Source: California Regional Water Quality Control Board San Francisco Bay Region (2)

Telephone: 510-622-2433 Last EDR Contact: 09/19/2011

Next Scheduled EDR Contact: 01/02/2012
Data Release Frequency: No Update Planned

LUST REG 1: Active Toxic Site Investigation

Del Norte, Humboldt, Lake, Mendocino, Modoc, Siskiyou, Sonoma, Trinity counties. For more current information,

please refer to the State Water Resources Control Board's LUST database.

Date of Government Version: 02/01/2001 Date Data Arrived at EDR: 02/28/2001 Date Made Active in Reports: 03/29/2001

Number of Days to Update: 29

Source: California Regional Water Quality Control Board North Coast (1)

Telephone: 707-570-3769 Last EDR Contact: 08/01/2011

Next Scheduled EDR Contact: 11/14/2011 Data Release Frequency: No Update Planned

LUST REG 6V: Leaking Underground Storage Tank Case Listing

Leaking Underground Storage Tank locations. Inyo, Kern, Los Angeles, Mono, San Bernardino counties.

Date of Government Version: 06/07/2005 Date Data Arrived at EDR: 06/07/2005 Date Made Active in Reports: 06/29/2005

Number of Days to Update: 22

Source: California Regional Water Quality Control Board Victorville Branch Office (6)

Telephone: 760-241-7365 Last EDR Contact: 09/12/2011

Next Scheduled EDR Contact: 12/26/2011
Data Release Frequency: No Update Planned

LUST REG 5: Leaking Underground Storage Tank Database

Leaking Underground Storage Tank locations. Alameda, Alpine, Amador, Butte, Colusa, Contra Costa, Calveras, El Dorado, Fresno, Glenn, Kern, Kings, Lake, Lassen, Madera, Mariposa, Merced, Modoc, Napa, Nevada, Placer, Plumas,

Sacramento, San Joaquin, Shasta, Solano, Stanislaus, Sutter, Tehama, Tulare, Tuolumne, Yolo, Yuba counties.

Date of Government Version: 07/01/2008 Date Data Arrived at EDR: 07/22/2008 Date Made Active in Reports: 07/31/2008

Number of Days to Update: 9

Source: California Regional Water Quality Control Board Central Valley Region (5)

Telephone: 916-464-4834 Last EDR Contact: 07/01/2011

Next Scheduled EDR Contact: 10/17/2011 Data Release Frequency: No Update Planned

INDIAN LUST R7: Leaking Underground Storage Tanks on Indian Land

LUSTs on Indian land in Iowa, Kansas, and Nebraska

Date of Government Version: 10/12/2021 Date Data Arrived at EDR: 11/15/2021 Date Made Active in Reports: 02/08/2022

Number of Days to Update: 85

Source: EPA Region 7 Telephone: 913-551-7003 Last EDR Contact: 06/13/2022

Next Scheduled EDR Contact: 10/31/2022 Data Release Frequency: Varies

INDIAN LUST R4: Leaking Underground Storage Tanks on Indian Land LUSTs on Indian land in Florida, Mississippi and North Carolina.

Date of Government Version: 05/28/2021 Date Data Arrived at EDR: 06/22/2021 Date Made Active in Reports: 09/20/2021

Number of Days to Update: 90

Source: EPA Region 4 Telephone: 404-562-8677 Last EDR Contact: 06/13/2022

Next Scheduled EDR Contact: 10/31/2022 Data Release Frequency: Varies

INDIAN LUST R1: Leaking Underground Storage Tanks on Indian Land
A listing of leaking underground storage tank locations on Indian Land.

Date of Government Version: 04/28/2021 Date Data Arrived at EDR: 06/11/2021 Date Made Active in Reports: 09/07/2021

Number of Days to Update: 88

Source: EPA Region 1 Telephone: 617-918-1313 Last EDR Contact: 06/13/2022

Next Scheduled EDR Contact: 10/31/2022 Data Release Frequency: Varies

INDIAN LUST R6: Leaking Underground Storage Tanks on Indian Land LUSTs on Indian land in New Mexico and Oklahoma.

Date of Government Version: 10/12/2021

Date of Government Version: 10/12/2021 Date Data Arrived at EDR: 11/15/2021 Date Made Active in Reports: 02/08/2022

Number of Days to Update: 85

Source: EPA Region 6 Telephone: 214-665-6597 Last EDR Contact: 06/13/2022

Next Scheduled EDR Contact: 10/31/2022 Data Release Frequency: Varies

INDIAN LUST R5: Leaking Underground Storage Tanks on Indian Land

Leaking underground storage tanks located on Indian Land in Michigan, Minnesota and Wisconsin.

Date of Government Version: 10/12/2021 Date Data Arrived at EDR: 11/15/2021 Date Made Active in Reports: 02/08/2022

Number of Days to Update: 85

Source: EPA, Region 5 Telephone: 312-886-7439 Last EDR Contact: 06/13/2022

Next Scheduled EDR Contact: 10/31/2022 Data Release Frequency: Varies

INDIAN LUST R10: Leaking Underground Storage Tanks on Indian Land LUSTs on Indian land in Alaska, Idaho, Oregon and Washington.

Date of Government Version: 10/12/2021 Date Data Arrived at EDR: 11/15/2021 Date Made Active in Reports: 02/08/2022

Number of Days to Update: 85

Source: EPA Region 10 Telephone: 206-553-2857 Last EDR Contact: 06/13/2022

Next Scheduled EDR Contact: 10/31/2022 Data Release Frequency: Varies

INDIAN LUST R9: Leaking Underground Storage Tanks on Indian Land LUSTs on Indian land in Arizona, California, New Mexico and Nevada

Date of Government Version: 10/12/2021 Date Data Arrived at EDR: 11/15/2021 Date Made Active in Reports: 02/08/2022

Number of Days to Update: 85

Source: Environmental Protection Agency

Telephone: 415-972-3372 Last EDR Contact: 06/13/2022

Next Scheduled EDR Contact: 10/31/2022 Data Release Frequency: Varies

INDIAN LUST R8: Leaking Underground Storage Tanks on Indian Land

LUSTs on Indian land in Colorado, Montana, North Dakota, South Dakota, Utah and Wyoming.

Date of Government Version: 10/12/2021 Date Data Arrived at EDR: 11/15/2021 Date Made Active in Reports: 02/08/2022

Number of Days to Update: 85

Source: EPA Region 8 Telephone: 303-312-6271 Last EDR Contact: 06/13/2022

Next Scheduled EDR Contact: 10/31/2022 Data Release Frequency: Varies

CPS-SLIC: Statewide SLIC Cases (GEOTRACKER)

Cleanup Program Sites (CPS; also known as Site Cleanups [SC] and formerly known as Spills, Leaks, Investigations, and Cleanups [SLIC] sites) included in GeoTracker. GeoTracker is the Water Boards data management system for sites that impact, or have the potential to impact, water quality in California, with emphasis on groundwater.

Date of Government Version: 05/23/2022 Date Data Arrived at EDR: 05/23/2022 Date Made Active in Reports: 05/24/2022

Number of Days to Update: 1

Source: State Water Resources Control Board Telephone: 866-480-1028

Last EDR Contact: 05/23/2022

Next Scheduled EDR Contact: 09/19/2022

Data Release Frequency: Varies

SLIC REG 1: Active Toxic Site Investigations

The SLIC (Spills, Leaks, Investigations and Cleanup) program is designed to protect and restore water quality

from spills, leaks, and similar discharges.

Date of Government Version: 04/03/2003 Date Data Arrived at EDR: 04/07/2003 Date Made Active in Reports: 04/25/2003

Number of Days to Update: 18

Source: California Regional Water Quality Control Board, North Coast Region (1)

Telephone: 707-576-2220 Last EDR Contact: 08/01/2011

Next Scheduled EDR Contact: 11/14/2011 Data Release Frequency: No Update Planned

SLIC REG 2: Spills, Leaks, Investigation & Cleanup Cost Recovery Listing

The SLIC (Spills, Leaks, Investigations and Cleanup) program is designed to protect and restore water quality

from spills, leaks, and similar discharges.

Date of Government Version: 09/30/2004 Date Data Arrived at EDR: 10/20/2004 Date Made Active in Reports: 11/19/2004

Number of Days to Update: 30

Source: Regional Water Quality Control Board San Francisco Bay Region (2)

Telephone: 510-286-0457 Last EDR Contact: 09/19/2011

Next Scheduled EDR Contact: 01/02/2012 Data Release Frequency: No Update Planned

SLIC REG 3: Spills, Leaks, Investigation & Cleanup Cost Recovery Listing

The SLIC (Spills, Leaks, Investigations and Cleanup) program is designed to protect and restore water quality

from spills, leaks, and similar discharges.

Date of Government Version: 05/18/2006 Date Data Arrived at EDR: 05/18/2006 Date Made Active in Reports: 06/15/2006

Number of Days to Update: 28

Source: California Regional Water Quality Control Board Central Coast Region (3)

Telephone: 805-549-3147 Last EDR Contact: 07/18/2011

Next Scheduled EDR Contact: 10/31/2011 Data Release Frequency: No Update Planned

SLIC REG 4: Spills, Leaks, Investigation & Cleanup Cost Recovery Listing

The SLIC (Spills, Leaks, Investigations and Cleanup) program is designed to protect and restore water quality

from spills, leaks, and similar discharges.

Date of Government Version: 11/17/2004 Date Data Arrived at EDR: 11/18/2004 Date Made Active in Reports: 01/04/2005

Number of Days to Update: 47

Source: Region Water Quality Control Board Los Angeles Region (4)

Telephone: 213-576-6600 Last EDR Contact: 07/01/2011

Next Scheduled EDR Contact: 10/17/2011
Data Release Frequency: No Update Planned

SLIC REG 5: Spills, Leaks, Investigation & Cleanup Cost Recovery Listing

The SLIC (Spills, Leaks, Investigations and Cleanup) program is designed to protect and restore water quality

from spills, leaks, and similar discharges.

Date of Government Version: 04/01/2005 Date Data Arrived at EDR: 04/05/2005 Date Made Active in Reports: 04/21/2005

Number of Days to Update: 16

Source: Regional Water Quality Control Board Central Valley Region (5)

Telephone: 916-464-3291 Last EDR Contact: 09/12/2011

Next Scheduled EDR Contact: 12/26/2011 Data Release Frequency: No Update Planned

SLIC REG 6V: Spills, Leaks, Investigation & Cleanup Cost Recovery Listing

The SLIC (Spills, Leaks, Investigations and Cleanup) program is designed to protect and restore water quality

from spills, leaks, and similar discharges.

Date of Government Version: 05/24/2005 Date Data Arrived at EDR: 05/25/2005 Date Made Active in Reports: 06/16/2005

Number of Days to Update: 22

Source: Regional Water Quality Control Board, Victorville Branch

Telephone: 619-241-6583 Last EDR Contact: 08/15/2011

Next Scheduled EDR Contact: 11/28/2011 Data Release Frequency: No Update Planned

SLIC REG 6L: SLIC Sites

The SLIC (Spills, Leaks, Investigations and Cleanup) program is designed to protect and restore water quality

from spills, leaks, and similar discharges.

Date of Government Version: 09/07/2004 Date Data Arrived at EDR: 09/07/2004 Date Made Active in Reports: 10/12/2004

Number of Days to Update: 35

Source: California Regional Water Quality Control Board, Lahontan Region

Telephone: 530-542-5574 Last EDR Contact: 08/15/2011

Next Scheduled EDR Contact: 11/28/2011 Data Release Frequency: No Update Planned

SLIC REG 7: SLIC List

The SLIC (Spills, Leaks, Investigations and Cleanup) program is designed to protect and restore water quality

from spills, leaks, and similar discharges.

Date of Government Version: 11/24/2004 Date Data Arrived at EDR: 11/29/2004 Date Made Active in Reports: 01/04/2005

Number of Days to Update: 36

Source: California Regional Quality Control Board, Colorado River Basin Region

Telephone: 760-346-7491 Last EDR Contact: 08/01/2011

Next Scheduled EDR Contact: 11/14/2011 Data Release Frequency: No Update Planned

SLIC REG 8: Spills, Leaks, Investigation & Cleanup Cost Recovery Listing

The SLIC (Spills, Leaks, Investigations and Cleanup) program is designed to protect and restore water quality

from spills, leaks, and similar discharges.

Date of Government Version: 04/03/2008 Date Data Arrived at EDR: 04/03/2008 Date Made Active in Reports: 04/14/2008

Number of Days to Update: 11

Source: California Region Water Quality Control Board Santa Ana Region (8)

Telephone: 951-782-3298 Last EDR Contact: 09/12/2011

Next Scheduled EDR Contact: 12/26/2011 Data Release Frequency: No Update Planned

SLIC REG 9: Spills, Leaks, Investigation & Cleanup Cost Recovery Listing

The SLIC (Spills, Leaks, Investigations and Cleanup) program is designed to protect and restore water quality

from spills, leaks, and similar discharges.

Date of Government Version: 09/10/2007 Date Data Arrived at EDR: 09/11/2007 Date Made Active in Reports: 09/28/2007

Number of Days to Update: 17

Source: California Regional Water Quality Control Board San Diego Region (9)

Telephone: 858-467-2980 Last EDR Contact: 08/08/2011

Next Scheduled EDR Contact: 11/21/2011 Data Release Frequency: No Update Planned

### Lists of state and tribal registered storage tanks

FEMA UST: Underground Storage Tank Listing

A listing of all FEMA owned underground storage tanks.

Date of Government Version: 10/14/2021 Date Data Arrived at EDR: 11/05/2021 Date Made Active in Reports: 02/01/2022

Number of Days to Update: 88

Source: FEMA

Telephone: 202-646-5797 Last EDR Contact: 06/29/2022

Next Scheduled EDR Contact: 10/17/2022 Data Release Frequency: Varies

MILITARY UST SITES: Military UST Sites (GEOTRACKER)

Military ust sites

Date of Government Version: 05/23/2022 Date Data Arrived at EDR: 05/23/2022 Date Made Active in Reports: 06/02/2022

Number of Days to Update: 10

Source: State Water Resources Control Board

Telephone: 866-480-1028 Last EDR Contact: 05/23/2022

Next Scheduled EDR Contact: 09/19/2022

Data Release Frequency: Varies

UST CLOSURE: Proposed Closure of Underground Storage Tank (UST) Cases

UST cases that are being considered for closure by either the State Water Resources Control Board or the Executive Director have been posted for a 60-day public comment period. UST Case Closures being proposed for consideration by the State Water Resources Control Board. These are primarily UST cases that meet closure criteria under the decisional framework in State Water Board Resolution No. 92-49 and other Board orders. UST Case Closures proposed for consideration by the Executive Director pursuant to State Water Board Resolution No. 2012-0061. These are cases that meet the criteria of the Low-Threat UST Case Closure Policy. UST Case Closure Review Denials and Approved Orders.

Date of Government Version: 03/07/2022 Date Data Arrived at EDR: 03/08/2022 Date Made Active in Reports: 06/03/2022

Number of Days to Update: 87

Source: State Water Resources Control Board

Telephone: 916-327-7844 Last EDR Contact: 06/09/2022

Next Scheduled EDR Contact: 09/19/2022 Data Release Frequency: Varies

UST: Active UST Facilities

Active UST facilities gathered from the local regulatory agencies

Date of Government Version: 03/07/2022 Date Data Arrived at EDR: 03/08/2022 Date Made Active in Reports: 06/02/2022

Number of Days to Update: 86

Source: SWRCB Telephone: 916-341-5851 Last EDR Contact: 06/07/2022

Next Scheduled EDR Contact: 09/19/2022 Data Release Frequency: Semi-Annually

AST: Aboveground Petroleum Storage Tank Facilities

A listing of aboveground storage tank petroleum storage tank locations.

Date of Government Version: 07/06/2016 Date Data Arrived at EDR: 07/12/2016 Date Made Active in Reports: 09/19/2016

Number of Days to Update: 69

Source: California Environmental Protection Agency

Telephone: 916-327-5092 Last EDR Contact: 06/09/2022

Next Scheduled EDR Contact: 09/26/2022 Data Release Frequency: Varies

INDIAN UST R4: Underground Storage Tanks on Indian Land

The Indian Underground Storage Tank (UST) database provides information about underground storage tanks on Indian land in EPA Region 4 (Alabama, Florida, Georgia, Kentucky, Mississippi, North Carolina, South Carolina, Tennessee and Tribal Nations)

Date of Government Version: 05/28/2021 Date Data Arrived at EDR: 06/22/2021 Date Made Active in Reports: 09/20/2021

Number of Days to Update: 90

Source: EPA Region 4 Telephone: 404-562-9424 Last EDR Contact: 06/13/2022

Next Scheduled EDR Contact: 10/31/2022 Data Release Frequency: Varies

INDIAN UST R6: Underground Storage Tanks on Indian Land

The Indian Underground Storage Tank (UST) database provides information about underground storage tanks on Indian land in EPA Region 6 (Louisiana, Arkansas, Oklahoma, New Mexico, Texas and 65 Tribes).

Date of Government Version: 10/12/2021 Date Data Arrived at EDR: 11/15/2021 Date Made Active in Reports: 02/08/2022

Number of Days to Update: 85

Source: EPA Region 6 Telephone: 214-665-7591 Last EDR Contact: 06/13/2022

Next Scheduled EDR Contact: 10/31/2022 Data Release Frequency: Varies

INDIAN UST R5: Underground Storage Tanks on Indian Land

The Indian Underground Storage Tank (UST) database provides information about underground storage tanks on Indian land in EPA Region 5 (Michigan, Minnesota and Wisconsin and Tribal Nations).

Date of Government Version: 04/06/2021 Date Data Arrived at EDR: 06/11/2021 Date Made Active in Reports: 09/07/2021

Number of Days to Update: 88

Source: EPA Region 5 Telephone: 312-886-6136 Last EDR Contact: 06/13/2022

Next Scheduled EDR Contact: 10/31/2022 Data Release Frequency: Varies

INDIAN UST R10: Underground Storage Tanks on Indian Land

The Indian Underground Storage Tank (UST) database provides information about underground storage tanks on Indian land in EPA Region 10 (Alaska, Idaho, Oregon, Washington, and Tribal Nations).

Date of Government Version: 10/12/2021 Date Data Arrived at EDR: 11/15/2021 Date Made Active in Reports: 02/08/2022

Number of Days to Update: 85

Source: EPA Region 10 Telephone: 206-553-2857 Last EDR Contact: 06/13/2022

Next Scheduled EDR Contact: 10/31/2022 Data Release Frequency: Varies

INDIAN UST R1: Underground Storage Tanks on Indian Land

The Indian Underground Storage Tank (UST) database provides information about underground storage tanks on Indian land in EPA Region 1 (Connecticut, Maine, Massachusetts, New Hampshire, Rhode Island, Vermont and ten Tribal Nations).

Date of Government Version: 10/14/2021 Date Data Arrived at EDR: 11/15/2021 Date Made Active in Reports: 02/08/2022

Number of Days to Update: 85

Source: EPA, Region 1 Telephone: 617-918-1313 Last EDR Contact: 06/13/2022

Next Scheduled EDR Contact: 10/31/2022 Data Release Frequency: Varies

INDIAN UST R9: Underground Storage Tanks on Indian Land

The Indian Underground Storage Tank (UST) database provides information about underground storage tanks on Indian land in EPA Region 9 (Arizona, California, Hawaii, Nevada, the Pacific Islands, and Tribal Nations).

Date of Government Version: 10/12/2021 Date Data Arrived at EDR: 11/15/2021 Date Made Active in Reports: 02/08/2022

Number of Days to Update: 85

Source: EPA Region 9 Telephone: 415-972-3368 Last EDR Contact: 06/13/2022

Next Scheduled EDR Contact: 10/31/2022 Data Release Frequency: Varies

INDIAN UST R7: Underground Storage Tanks on Indian Land

The Indian Underground Storage Tank (UST) database provides information about underground storage tanks on Indian land in EPA Region 7 (Iowa, Kansas, Missouri, Nebraska, and 9 Tribal Nations).

Date of Government Version: 10/12/2021 Date Data Arrived at EDR: 11/15/2021 Date Made Active in Reports: 02/08/2022

Number of Days to Update: 85

Source: EPA Region 7 Telephone: 913-551-7003 Last EDR Contact: 06/13/2022

Next Scheduled EDR Contact: 10/31/2022

Data Release Frequency: Varies

INDIAN UST R8: Underground Storage Tanks on Indian Land

The Indian Underground Storage Tank (UST) database provides information about underground storage tanks on Indian land in EPA Region 8 (Colorado, Montana, North Dakota, South Dakota, Utah, Wyoming and 27 Tribal Nations).

Date of Government Version: 10/12/2021 Date Data Arrived at EDR: 11/15/2021 Date Made Active in Reports: 02/08/2022

Number of Days to Update: 85

Source: EPA Region 8 Telephone: 303-312-6137 Last EDR Contact: 06/13/2022

Next Scheduled EDR Contact: 10/31/2022 Data Release Frequency: Varies

Lists of state and tribal voluntary cleanup sites

INDIAN VCP R7: Voluntary Cleanup Priority Lisitng

A listing of voluntary cleanup priority sites located on Indian Land located in Region 7.

Date of Government Version: 03/20/2008 Date Data Arrived at EDR: 04/22/2008 Date Made Active in Reports: 05/19/2008

Number of Days to Update: 27

Source: EPA, Region 7 Telephone: 913-551-7365 Last EDR Contact: 07/08/2021

Next Scheduled EDR Contact: 07/20/2009 Data Release Frequency: Varies

Source: EPA, Region 1

INDIAN VCP R1: Voluntary Cleanup Priority Listing

A listing of voluntary cleanup priority sites located on Indian Land located in Region 1.

Date of Government Version: 07/27/2015 Date Data Arrived at EDR: 09/29/2015 Date Made Active in Reports: 02/18/2016

Telephone: 617-918-1102 Last EDR Contact: 06/15/2022 Number of Days to Update: 142

Next Scheduled EDR Contact: 10/03/2022 Data Release Frequency: Varies

VCP: Voluntary Cleanup Program Properties

Contains low threat level properties with either confirmed or unconfirmed releases and the project proponents have request that DTSC oversee investigation and/or cleanup activities and have agreed to provide coverage for DTSC's costs.

Date of Government Version: 01/24/2022 Date Data Arrived at EDR: 01/25/2022 Date Made Active in Reports: 04/13/2022 Source: Department of Toxic Substances Control Telephone: 916-323-3400

Last EDR Contact: 04/26/2022

Next Scheduled EDR Contact: 08/08/2022 Data Release Frequency: Quarterly

#### Lists of state and tribal brownfield sites

Number of Days to Update: 78

BROWNFIELDS: Considered Brownfieds Sites Listing

A listing of sites the SWRCB considers to be Brownfields since these are sites have come to them through the MOA

Date of Government Version: 03/21/2022 Date Data Arrived at EDR: 03/21/2022 Date Made Active in Reports: 06/14/2022

Source: State Water Resources Control Board Telephone: 916-323-7905

Last EDR Contact: 06/21/2022

Number of Days to Update: 85

Next Scheduled EDR Contact: 10/03/2022 Data Release Frequency: Quarterly

### ADDITIONAL ENVIRONMENTAL RECORDS

#### Local Brownfield lists

US BROWNFIELDS: A Listing of Brownfields Sites

Brownfields are real property, the expansion, redevelopment, or reuse of which may be complicated by the presence or potential presence of a hazardous substance, pollutant, or contaminant. Cleaning up and reinvesting in these properties takes development pressures off of undeveloped, open land, and both improves and protects the environment. Assessment, Cleanup and Redevelopment Exchange System (ACRES) stores information reported by EPA Brownfields grant recipients on brownfields properties assessed or cleaned up with grant funding as well as information on Targeted Brownfields Assessments performed by EPA Regions. A listing of ACRES Brownfield sites is obtained from Cleanups in My Community. Cleanups in My Community provides information on Brownfields properties for which information is reported back to EPA, as well as areas served by Brownfields grant programs.

Date of Government Version: 02/23/2022 Date Data Arrived at EDR: 03/10/2022 Date Made Active in Reports: 03/10/2022

Number of Days to Update: 0

Source: Environmental Protection Agency

Telephone: 202-566-2777 Last EDR Contact: 06/13/2022

Next Scheduled EDR Contact: 09/26/2022 Data Release Frequency: Semi-Annually

## Local Lists of Landfill / Solid Waste Disposal Sites

WMUDS/SWAT: Waste Management Unit Database

Waste Management Unit Database System. WMUDS is used by the State Water Resources Control Board staff and the Regional Water Quality Control Boards for program tracking and inventory of waste management units. WMUDS is composed of the following databases: Facility Information, Scheduled Inspections Information, Waste Management Unit Information, SWAT Program Information, SWAT Report Summary Information, SWAT Report Summary Data, Chapter 15 (formerly Subchapter 15) Information, Chapter 15 Monitoring Parameters, TPCA Program Information, RCRA Program Information, Closure Information, and Interested Parties Information.

Date of Government Version: 04/01/2000 Date Data Arrived at EDR: 04/10/2000 Date Made Active in Reports: 05/10/2000

Number of Days to Update: 30

Source: State Water Resources Control Board

Telephone: 916-227-4448 Last EDR Contact: 04/21/2022

Next Scheduled EDR Contact: 08/08/2022 Data Release Frequency: No Update Planned

SWRCY: Recycler Database

A listing of recycling facilities in California.

Date of Government Version: 03/07/2022 Date Data Arrived at EDR: 03/08/2022 Date Made Active in Reports: 06/02/2022

Number of Days to Update: 86

Source: Department of Conservation

Telephone: 916-323-3836 Last EDR Contact: 06/07/2022

Next Scheduled EDR Contact: 09/19/2022 Data Release Frequency: Quarterly

HAULERS: Registered Waste Tire Haulers Listing A listing of registered waste tire haulers.

Date of Government Version: 02/15/2022 Date Data Arrived at EDR: 02/24/2022 Date Made Active in Reports: 05/25/2022

Number of Days to Update: 90

Source: Integrated Waste Management Board

Telephone: 916-341-6422 Last EDR Contact: 05/19/2022

Next Scheduled EDR Contact: 08/22/2022 Data Release Frequency: Varies

INDIAN ODI: Report on the Status of Open Dumps on Indian Lands

Location of open dumps on Indian land.

Date of Government Version: 12/31/1998 Date Data Arrived at EDR: 12/03/2007 Date Made Active in Reports: 01/24/2008

Number of Days to Update: 52

Source: Environmental Protection Agency

Telephone: 703-308-8245 Last EDR Contact: 04/21/2022

Next Scheduled EDR Contact: 08/08/2022 Data Release Frequency: Varies

DEBRIS REGION 9: Torres Martinez Reservation Illegal Dump Site Locations

A listing of illegal dump sites location on the Torres Martinez Indian Reservation located in eastern Riverside County and northern Imperial County, California.

Date of Government Version: 01/12/2009 Date Data Arrived at EDR: 05/07/2009 Date Made Active in Reports: 09/21/2009

Number of Days to Update: 137

Source: EPA, Region 9 Telephone: 415-947-4219 Last EDR Contact: 07/12/2022

Next Scheduled EDR Contact: 10/31/2022 Data Release Frequency: No Update Planned

ODI: Open Dump Inventory

An open dump is defined as a disposal facility that does not comply with one or more of the Part 257 or Part 258 Subtitle D Criteria.

Date of Government Version: 06/30/1985 Date Data Arrived at EDR: 08/09/2004 Date Made Active in Reports: 09/17/2004

Number of Days to Update: 39

Source: Environmental Protection Agency

Telephone: 800-424-9346 Last EDR Contact: 06/09/2004 Next Scheduled EDR Contact: N/A

Data Release Frequency: No Update Planned

IHS OPEN DUMPS: Open Dumps on Indian Land

A listing of all open dumps located on Indian Land in the United States.

Date of Government Version: 04/01/2014
Date Data Arrived at EDR: 08/06/2014
Date Made Active in Reports: 01/29/2015

Number of Days to Update: 176

Source: Department of Health & Human Serivces, Indian Health Service

Telephone: 301-443-1452 Last EDR Contact: 04/28/2022

Next Scheduled EDR Contact: 08/08/2022

Data Release Frequency: Varies

#### Local Lists of Hazardous waste / Contaminated Sites

US HIST CDL: National Clandestine Laboratory Register

A listing of clandestine drug lab locations that have been removed from the DEAs National Clandestine Laboratory Register.

Date of Government Version: 02/22/2022 Date Data Arrived at EDR: 02/23/2022 Date Made Active in Reports: 05/10/2022

Number of Days to Update: 76

Source: Drug Enforcement Administration

Telephone: 202-307-1000 Last EDR Contact: 05/24/2022

Next Scheduled EDR Contact: 09/05/2022 Data Release Frequency: No Update Planned

HIST CAL-SITES: Calsites Database

The Calsites database contains potential or confirmed hazardous substance release properties. In 1996, California EPA reevaluated and significantly reduced the number of sites in the Calsites database. No longer updated by the state agency. It has been replaced by ENVIROSTOR.

Date of Government Version: 08/08/2005 Date Data Arrived at EDR: 08/03/2006 Date Made Active in Reports: 08/24/2006

Number of Days to Update: 21

Source: Department of Toxic Substance Control

Telephone: 916-323-3400 Last EDR Contact: 02/23/2009

Next Scheduled EDR Contact: 05/25/2009 Data Release Frequency: No Update Planned

SCH: School Property Evaluation Program

This category contains proposed and existing school sites that are being evaluated by DTSC for possible hazardous materials contamination. In some cases, these properties may be listed in the CalSites category depending on the level of threat to public health and safety or the environment they pose.

Date of Government Version: 01/24/2022 Date Data Arrived at EDR: 01/25/2022 Date Made Active in Reports: 04/13/2022

Number of Days to Update: 78

Source: Department of Toxic Substances Control

Telephone: 916-323-3400 Last EDR Contact: 04/26/2022

Next Scheduled EDR Contact: 08/08/2022 Data Release Frequency: Quarterly

CDL: Clandestine Drug Labs

A listing of drug lab locations. Listing of a location in this database does not indicate that any illegal drug lab materials were or were not present there, and does not constitute a determination that the location either requires or does not require additional cleanup work.

Date of Government Version: 12/31/2019 Date Data Arrived at EDR: 01/20/2021 Date Made Active in Reports: 04/08/2021

Number of Days to Update: 78

Source: Department of Toxic Substances Control

Telephone: 916-255-6504 Last EDR Contact: 07/13/2022

Next Scheduled EDR Contact: 10/17/2022 Data Release Frequency: Varies

CERS HAZ WASTE: CERS HAZ WASTE

List of sites in the California Environmental Protection Agency (CalEPA) Regulated Site Portal which fall under the Hazardous Chemical Management, Hazardous Waste Onsite Treatment, Household Hazardous Waste Collection, Hazardous Waste Generator, and RCRA LQ HW Generator programs.

Date of Government Version: 04/18/2022 Date Data Arrived at EDR: 04/19/2022 Date Made Active in Reports: 07/12/2022

Number of Days to Update: 84

Source: CalEPA Telephone: 916-323-2514 Last EDR Contact: 04/19/2022

Next Scheduled EDR Contact: 08/01/2022 Data Release Frequency: Quarterly

TOXIC PITS: Toxic Pits Cleanup Act Sites

Toxic PITS Cleanup Act Sites. TOXIC PITS identifies sites suspected of containing hazardous substances where cleanup has not yet been completed.

Date of Government Version: 07/01/1995 Date Data Arrived at EDR: 08/30/1995 Date Made Active in Reports: 09/26/1995

Number of Days to Update: 27

Source: State Water Resources Control Board

Telephone: 916-227-4364 Last EDR Contact: 01/26/2009

Next Scheduled EDR Contact: 04/27/2009 Data Release Frequency: No Update Planned

### US CDL: Clandestine Drug Labs

A listing of clandestine drug lab locations. The U.S. Department of Justice ("the Department") provides this web site as a public service. It contains addresses of some locations where law enforcement agencies reported they found chemicals or other items that indicated the presence of either clandestine drug laboratories or dumpsites. In most cases, the source of the entries is not the Department, and the Department has not verified the entry and does not guarantee its accuracy. Members of the public must verify the accuracy of all entries by, for example, contacting local law enforcement and local health departments.

Date of Government Version: 02/22/2022 Date Data Arrived at EDR: 02/23/2022 Date Made Active in Reports: 05/10/2022

Number of Days to Update: 76

Source: Drug Enforcement Administration

Telephone: 202-307-1000 Last EDR Contact: 05/24/2022

Next Scheduled EDR Contact: 09/05/2022 Data Release Frequency: Quarterly

### PFAS: PFAS Contamination Site Location Listing

A listing of PFAS contaminated sites included in the GeoTracker database.

Date of Government Version: 03/07/2022 Date Data Arrived at EDR: 03/08/2022 Date Made Active in Reports: 06/02/2022

Number of Days to Update: 86

Source: State Water Resources Control Board

Telephone: 866-480-1028 Last EDR Contact: 06/07/2022

Next Scheduled EDR Contact: 09/19/2022 Data Release Frequency: Varies

### AQUEOUS FOAM: Former Fire Training Facility Assessments Listing

Airports shown on this list are those believed to use Aqueous Film Forming Foam (AFFF), and certified by the Federal Aviation Administration (FAA) under Title 14, Code of Federal Regulations (CFR), Part 139 (14 CFR Part 139). This list was created by SWRCB using information available from the FAA. Location points shown are from the latitude and longitude listed on the FAA airport master record.

Date of Government Version: 02/20/2020 Date Data Arrived at EDR: 12/10/2021 Date Made Active in Reports: 02/25/2022

Number of Days to Update: 77

Source: State Water Resources Control Board

Telephone: 916-341-5455 Last EDR Contact: 06/10/2022

Next Scheduled EDR Contact: 09/19/2022 Data Release Frequency: Varies

# Local Lists of Registered Storage Tanks

#### SWEEPS UST: SWEEPS UST Listing

Statewide Environmental Evaluation and Planning System. This underground storage tank listing was updated and maintained by a company contacted by the SWRCB in the early 1990's. The listing is no longer updated or maintained. The local agency is the contact for more information on a site on the SWEEPS list.

Date of Government Version: 06/01/1994 Date Data Arrived at EDR: 07/07/2005 Date Made Active in Reports: 08/11/2005

Number of Days to Update: 35

Source: State Water Resources Control Board

Telephone: N/A

Last EDR Contact: 06/03/2005 Next Scheduled EDR Contact: N/A

Data Release Frequency: No Update Planned

### HIST UST: Hazardous Substance Storage Container Database

The Hazardous Substance Storage Container Database is a historical listing of UST sites. Refer to local/county source for current data.

Date of Government Version: 10/15/1990 Date Data Arrived at EDR: 01/25/1991 Date Made Active in Reports: 02/12/1991

Number of Days to Update: 18

Source: State Water Resources Control Board

Telephone: 916-341-5851 Last EDR Contact: 07/26/2001 Next Scheduled EDR Contact: N/A

Data Release Frequency: No Update Planned

SAN FRANCISCO AST: Aboveground Storage Tank Site Listing

Aboveground storage tank sites

Date of Government Version: 02/03/2022 Date Data Arrived at EDR: 02/04/2022 Date Made Active in Reports: 05/02/2022

Number of Days to Update: 87

Source: San Francisco County Department of Public Health

Telephone: 415-252-3896 Last EDR Contact: 04/28/2022

Next Scheduled EDR Contact: 08/15/2022 Data Release Frequency: Varies

CA FID UST: Facility Inventory Database

The Facility Inventory Database (FID) contains a historical listing of active and inactive underground storage tank locations from the State Water Resource Control Board. Refer to local/county source for current data.

Date of Government Version: 10/31/1994 Date Data Arrived at EDR: 09/05/1995 Date Made Active in Reports: 09/29/1995

Number of Days to Update: 24

Source: California Environmental Protection Agency

Telephone: 916-341-5851 Last EDR Contact: 12/28/1998 Next Scheduled EDR Contact: N/A

Data Release Frequency: No Update Planned

CERS TANKS: California Environmental Reporting System (CERS) Tanks

List of sites in the California Environmental Protection Agency (CalEPA) Regulated Site Portal which fall under the Aboveground Petroleum Storage and Underground Storage Tank regulatory programs.

Date of Government Version: 04/18/2022 Date Data Arrived at EDR: 04/19/2022 Date Made Active in Reports: 07/12/2022

Number of Days to Update: 84

Source: California Environmental Protection Agency

Telephone: 916-323-2514 Last EDR Contact: 04/19/2022

Next Scheduled EDR Contact: 08/01/2022 Data Release Frequency: Quarterly

#### Local Land Records

LIENS: Environmental Liens Listing

A listing of property locations with environmental liens for California where DTSC is a lien holder.

Date of Government Version: 02/24/2022 Date Data Arrived at EDR: 02/25/2022 Date Made Active in Reports: 03/09/2022

Number of Days to Update: 12

Source: Department of Toxic Substances Control

Telephone: 916-323-3400 Last EDR Contact: 05/25/2022

Next Scheduled EDR Contact: 09/12/2022

Data Release Frequency: Varies

#### LIENS 2: CERCLA Lien Information

A Federal CERCLA ('Superfund') lien can exist by operation of law at any site or property at which EPA has spent Superfund monies. These monies are spent to investigate and address releases and threatened releases of contamination. CERCLIS provides information as to the identity of these sites and properties.

Date of Government Version: 04/27/2022 Date Data Arrived at EDR: 05/05/2022 Date Made Active in Reports: 05/31/2022

Number of Days to Update: 26

Source: Environmental Protection Agency

Telephone: 202-564-6023 Last EDR Contact: 07/01/2022

Next Scheduled EDR Contact: 10/10/2022 Data Release Frequency: Semi-Annually

**DEED: Deed Restriction Listing** 

Site Mitigation and Brownfields Reuse Program Facility Sites with Deed Restrictions & Hazardous Waste Management Program Facility Sites with Deed / Land Use Restriction. The DTSC Site Mitigation and Brownfields Reuse Program (SMBRP) list includes sites cleaned up under the program's oversight and generally does not include current or former hazardous waste facilities that required a hazardous waste facility permit. The list represents deed restrictions that are active. Some sites have multiple deed restrictions. The DTSC Hazardous Waste Management Program (HWMP) has developed a list of current or former hazardous waste facilities that have a recorded land use restriction at the local county recorder's office. The land use restrictions on this list were required by the DTSC HWMP as a result of the presence of hazardous substances that remain on site after the facility (or part of the facility) has been closed or cleaned up. The types of land use restriction include deed notice, deed restriction, or a land use restriction that binds current and future owners.

Date of Government Version: 02/28/2022 Date Data Arrived at EDR: 02/28/2022 Date Made Active in Reports: 05/25/2022

Number of Days to Update: 86

Source: DTSC and SWRCB Telephone: 916-323-3400 Last EDR Contact: 05/31/2022

Next Scheduled EDR Contact: 09/12/2022 Data Release Frequency: Semi-Annually

### Records of Emergency Release Reports

HMIRS: Hazardous Materials Information Reporting System

Hazardous Materials Incident Report System. HMIRS contains hazardous material spill incidents reported to DOT.

Date of Government Version: 03/21/2022 Date Data Arrived at EDR: 03/21/2022 Date Made Active in Reports: 06/14/2022

Number of Days to Update: 85

Source: U.S. Department of Transportation

Telephone: 202-366-4555 Last EDR Contact: 06/21/2022

Next Scheduled EDR Contact: 10/03/2022 Data Release Frequency: Quarterly

CHMIRS: California Hazardous Material Incident Report System

California Hazardous Material Incident Reporting System. CHMIRS contains information on reported hazardous material incidents (accidental releases or spills).

Date of Government Version: 04/03/2022 Date Data Arrived at EDR: 04/19/2022 Date Made Active in Reports: 07/12/2022

Number of Days to Update: 84

Source: Office of Emergency Services

Telephone: 916-845-8400 Last EDR Contact: 04/19/2022

Next Scheduled EDR Contact: 08/01/2022 Data Release Frequency: Semi-Annually

LDS: Land Disposal Sites Listing (GEOTRACKER)

Land Disposal sites (Landfills) included in GeoTracker. GeoTracker is the Water Boards data management system for sites that impact, or have the potential to impact, water quality in California, with emphasis on groundwater.

Date of Government Version: 05/23/2022 Date Data Arrived at EDR: 05/23/2022 Date Made Active in Reports: 05/24/2022

Number of Days to Update: 1

Source: State Water Qualilty Control Board

Telephone: 866-480-1028 Last EDR Contact: 05/23/2022

Next Scheduled EDR Contact: 09/19/2022 Data Release Frequency: Quarterly

MCS: Military Cleanup Sites Listing (GEOTRACKER)

Military sites (consisting of: Military UST sites; Military Privatized sites; and Military Cleanup sites [formerly known as DoD non UST]) included in GeoTracker. GeoTracker is the Water Boards data management system for sites that impact, or have the potential to impact, water quality in California, with emphasis on groundwater.

Date of Government Version: 05/23/2022 Date Data Arrived at EDR: 05/23/2022 Date Made Active in Reports: 05/24/2022

Number of Days to Update: 1

Source: State Water Resources Control Board

Telephone: 866-480-1028 Last EDR Contact: 05/23/2022

Next Scheduled EDR Contact: 09/19/2022 Data Release Frequency: Quarterly

#### SPILLS 90: SPILLS90 data from FirstSearch

Spills 90 includes those spill and release records available exclusively from FirstSearch databases. Typically, they may include chemical, oil and/or hazardous substance spills recorded after 1990. Duplicate records that are already included in EDR incident and release records are not included in Spills 90.

Date of Government Version: 06/06/2012 Date Data Arrived at EDR: 01/03/2013 Date Made Active in Reports: 02/22/2013

Number of Days to Update: 50

Source: FirstSearch Telephone: N/A

Last EDR Contact: 01/03/2013 Next Scheduled EDR Contact: N/A

Data Release Frequency: No Update Planned

#### Other Ascertainable Records

#### RCRA NonGen / NLR: RCRA - Non Generators / No Longer Regulated

RCRAInfo is EPA's comprehensive information system, providing access to data supporting the Resource Conservation and Recovery Act (RCRA) of 1976 and the Hazardous and Solid Waste Amendments (HSWA) of 1984. The database includes selective information on sites which generate, transport, store, treat and/or dispose of hazardous waste as defined by the Resource Conservation and Recovery Act (RCRA). Non-Generators do not presently generate hazardous waste.

Date of Government Version: 06/20/2022 Date Data Arrived at EDR: 06/21/2022 Date Made Active in Reports: 06/28/2022

Number of Days to Update: 7

Source: Environmental Protection Agency

Telephone: (415) 495-8895 Last EDR Contact: 06/21/2022

Next Scheduled EDR Contact: 10/03/2022 Data Release Frequency: Quarterly

#### FUDS: Formerly Used Defense Sites

The listing includes locations of Formerly Used Defense Sites properties where the US Army Corps of Engineers is actively working or will take necessary cleanup actions.

Date of Government Version: 12/01/2021 Date Data Arrived at EDR: 02/15/2022 Date Made Active in Reports: 05/10/2022

Number of Days to Update: 84

Source: U.S. Army Corps of Engineers

Telephone: 202-528-4285 Last EDR Contact: 05/17/2022

Next Scheduled EDR Contact: 08/29/2022 Data Release Frequency: Varies

### DOD: Department of Defense Sites

This data set consists of federally owned or administered lands, administered by the Department of Defense, that have any area equal to or greater than 640 acres of the United States, Puerto Rico, and the U.S. Virgin Islands.

Date of Government Version: 06/07/2021 Date Data Arrived at EDR: 07/13/2021 Date Made Active in Reports: 03/09/2022

Number of Days to Update: 239

Source: USGS

Telephone: 888-275-8747 Last EDR Contact: 07/13/2022

Next Scheduled EDR Contact: 10/24/2022 Data Release Frequency: Varies

### FEDLAND: Federal and Indian Lands

Federally and Indian administrated lands of the United States. Lands included are administrated by: Army Corps of Engineers, Bureau of Reclamation, National Wild and Scenic River, National Wildlife Refuge, Public Domain Land, Wilderness, Wilderness Study Area, Wildlife Management Area, Bureau of Indian Affairs, Bureau of Land Management, Department of Justice, Forest Service, Fish and Wildlife Service, National Park Service.

Date of Government Version: 04/02/2018
Date Data Arrived at EDR: 04/11/2018
Date Made Active in Reports: 11/06/2019

Number of Days to Update: 574

Source: U.S. Geological Survey Telephone: 888-275-8747 Last EDR Contact: 07/08/2022

Next Scheduled EDR Contact: 10/17/2022

Data Release Frequency: N/A

# SCRD DRYCLEANERS: State Coalition for Remediation of Drycleaners Listing

The State Coalition for Remediation of Drycleaners was established in 1998, with support from the U.S. EPA Office of Superfund Remediation and Technology Innovation. It is comprised of representatives of states with established drycleaner remediation programs. Currently the member states are Alabama, Connecticut, Florida, Illinois, Kansas, Minnesota, Missouri, North Carolina, Oregon, South Carolina, Tennessee, Texas, and Wisconsin.

Date of Government Version: 01/01/2017 Date Data Arrived at EDR: 02/03/2017 Date Made Active in Reports: 04/07/2017

Number of Days to Update: 63

Source: Environmental Protection Agency

Telephone: 615-532-8599 Last EDR Contact: 05/06/2022

Next Scheduled EDR Contact: 08/22/2022 Data Release Frequency: Varies

### US FIN ASSUR: Financial Assurance Information

All owners and operators of facilities that treat, store, or dispose of hazardous waste are required to provide proof that they will have sufficient funds to pay for the clean up, closure, and post-closure care of their facilities.

Date of Government Version: 03/21/2022 Date Data Arrived at EDR: 03/21/2022 Date Made Active in Reports: 06/14/2022

Number of Days to Update: 85

Source: Environmental Protection Agency

Telephone: 202-566-1917 Last EDR Contact: 06/21/2022

Next Scheduled EDR Contact: 10/03/2022 Data Release Frequency: Quarterly

### EPA WATCH LIST: EPA WATCH LIST

EPA maintains a "Watch List" to facilitate dialogue between EPA, state and local environmental agencies on enforcement matters relating to facilities with alleged violations identified as either significant or high priority. Being on the Watch List does not mean that the facility has actually violated the law only that an investigation by EPA or a state or local environmental agency has led those organizations to allege that an unproven violation has in fact occurred. Being on the Watch List does not represent a higher level of concern regarding the alleged violations that were detected, but instead indicates cases requiring additional dialogue between EPA, state and local agencies - primarily because of the length of time the alleged violation has gone unaddressed or unresolved.

Date of Government Version: 08/30/2013 Date Data Arrived at EDR: 03/21/2014 Date Made Active in Reports: 06/17/2014

Number of Days to Update: 88

Source: Environmental Protection Agency

Telephone: 617-520-3000 Last EDR Contact: 04/28/2022

Next Scheduled EDR Contact: 08/15/2022 Data Release Frequency: Quarterly

### 2020 COR ACTION: 2020 Corrective Action Program List

The EPA has set ambitious goals for the RCRA Corrective Action program by creating the 2020 Corrective Action Universe. This RCRA cleanup baseline includes facilities expected to need corrective action. The 2020 universe contains a wide variety of sites. Some properties are heavily contaminated while others were contaminated but have since been cleaned up. Still others have not been fully investigated yet, and may require little or no remediation. Inclusion in the 2020 Universe does not necessarily imply failure on the part of a facility to meet its RCRA obligations.

Date of Government Version: 09/30/2017 Date Data Arrived at EDR: 05/08/2018 Date Made Active in Reports: 07/20/2018

Number of Days to Update: 73

Source: Environmental Protection Agency

Telephone: 703-308-4044 Last EDR Contact: 05/06/2022

Next Scheduled EDR Contact: 08/15/2022 Data Release Frequency: Varies

#### TSCA: Toxic Substances Control Act

Toxic Substances Control Act. TSCA identifies manufacturers and importers of chemical substances included on the TSCA Chemical Substance Inventory list. It includes data on the production volume of these substances by plant site.

Date of Government Version: 12/31/2016 Date Data Arrived at EDR: 06/17/2020 Date Made Active in Reports: 09/10/2020

Number of Days to Update: 85

Source: EPA

Telephone: 202-260-5521 Last EDR Contact: 06/14/2022

Next Scheduled EDR Contact: 09/26/2022 Data Release Frequency: Every 4 Years

### TRIS: Toxic Chemical Release Inventory System

Toxic Release Inventory System. TRIS identifies facilities which release toxic chemicals to the air, water and land in reportable quantities under SARA Title III Section 313.

Date of Government Version: 12/31/2018 Date Data Arrived at EDR: 08/14/2020 Date Made Active in Reports: 11/04/2020

Number of Days to Update: 82

Source: EPA

Telephone: 202-566-0250 Last EDR Contact: 05/20/2022

Next Scheduled EDR Contact: 08/29/2022 Data Release Frequency: Annually

SSTS: Section 7 Tracking Systems

Section 7 of the Federal Insecticide, Fungicide and Rodenticide Act, as amended (92 Stat. 829) requires all registered pesticide-producing establishments to submit a report to the Environmental Protection Agency by March 1st each year. Each establishment must report the types and amounts of pesticides, active ingredients and devices being produced, and those having been produced and sold or distributed in the past year.

Date of Government Version: 01/19/2022 Date Data Arrived at EDR: 01/19/2022 Date Made Active in Reports: 04/11/2022

Number of Days to Update: 82

Source: EPA Telephone: 202-564-4203 Last EDR Contact: 04/20/2022

Next Scheduled EDR Contact: 08/01/2022 Data Release Frequency: Annually

ROD: Records Of Decision

Record of Decision. ROD documents mandate a permanent remedy at an NPL (Superfund) site containing technical and health information to aid in the cleanup.

Date of Government Version: 04/27/2022 Date Data Arrived at EDR: 05/05/2022 Date Made Active in Reports: 05/31/2022

Number of Days to Update: 26

Source: EPA

Telephone: 703-416-0223 Last EDR Contact: 07/01/2022

Next Scheduled EDR Contact: 09/12/2022 Data Release Frequency: Annually

#### RMP: Risk Management Plans

When Congress passed the Clean Air Act Amendments of 1990, it required EPA to publish regulations and guidance for chemical accident prevention at facilities using extremely hazardous substances. The Risk Management Program Rule (RMP Rule) was written to implement Section 112(r) of these amendments. The rule, which built upon existing industry codes and standards, requires companies of all sizes that use certain flammable and toxic substances to develop a Risk Management Program, which includes a(n): Hazard assessment that details the potential effects of an accidental release, an accident history of the last five years, and an evaluation of worst-case and alternative accidental releases; Prevention program that includes safety precautions and maintenance, monitoring, and employee training measures; and Emergency response program that spells out emergency health care, employee training measures and procedures for informing the public and response agencies (e.g the fire department) should an accident occur.

Date of Government Version: 04/27/2022 Date Data Arrived at EDR: 05/04/2022 Date Made Active in Reports: 05/10/2022

Number of Days to Update: 6

Source: Environmental Protection Agency Telephone: 202-564-8600

Last EDR Contact: 04/18/2022

Next Scheduled EDR Contact: 08/01/2022 Data Release Frequency: Varies

### RAATS: RCRA Administrative Action Tracking System

RCRA Administration Action Tracking System. RAATS contains records based on enforcement actions issued under RCRA pertaining to major violators and includes administrative and civil actions brought by the EPA. For administration actions after September 30, 1995, data entry in the RAATS database was discontinued. EPA will retain a copy of the database for historical records. It was necessary to terminate RAATS because a decrease in agency resources made it impossible to continue to update the information contained in the database.

Date of Government Version: 04/17/1995 Date Data Arrived at EDR: 07/03/1995 Date Made Active in Reports: 08/07/1995

Number of Days to Update: 35

Source: EPA

Telephone: 202-564-4104 Last EDR Contact: 06/02/2008

Next Scheduled EDR Contact: 09/01/2008 Data Release Frequency: No Update Planned

PRP: Potentially Responsible Parties

A listing of verified Potentially Responsible Parties

Date of Government Version: 01/25/2022 Date Data Arrived at EDR: 02/03/2022 Date Made Active in Reports: 02/25/2022

Number of Days to Update: 22

Source: EPA

Telephone: 202-564-6023 Last EDR Contact: 07/01/2022

Next Scheduled EDR Contact: 08/15/2022 Data Release Frequency: Quarterly

PADS: PCB Activity Database System

PCB Activity Database. PADS Identifies generators, transporters, commercial storers and/or brokers and disposers of PCB's who are required to notify the EPA of such activities.

Date of Government Version: 01/20/2022 Date Data Arrived at EDR: 01/20/2022 Date Made Active in Reports: 03/25/2022

Number of Days to Update: 64

Source: EPA

Telephone: 202-566-0500 Last EDR Contact: 07/08/2022

Next Scheduled EDR Contact: 10/17/2022 Data Release Frequency: Annually

ICIS: Integrated Compliance Information System

The Integrated Compliance Information System (ICIS) supports the information needs of the national enforcement and compliance program as well as the unique needs of the National Pollutant Discharge Elimination System (NPDES) program.

Date of Government Version: 11/18/2016 Date Data Arrived at EDR: 11/23/2016 Date Made Active in Reports: 02/10/2017

Number of Days to Update: 79

Source: Environmental Protection Agency

Telephone: 202-564-2501 Last EDR Contact: 06/28/2022

Next Scheduled EDR Contact: 10/17/2022 Data Release Frequency: Quarterly

FTTS: FIFRA/ TSCA Tracking System - FIFRA (Federal Insecticide, Fungicide, & Rodenticide Act)/TSCA (Toxic Substances Control Act)

FTTS tracks administrative cases and pesticide enforcement actions and compliance activities related to FIFRA, TSCA and EPCRA (Emergency Planning and Community Right-to-Know Act). To maintain currency, EDR contacts the Agency on a quarterly basis.

Date of Government Version: 04/09/2009 Date Data Arrived at EDR: 04/16/2009

Date Made Active in Reports: 05/11/2009

Number of Days to Update: 25

Source: EPA/Office of Prevention, Pesticides and Toxic Substances

Telephone: 202-566-1667 Last EDR Contact: 08/18/2017

Next Scheduled EDR Contact: 12/04/2017 Data Release Frequency: No Update Planned

FTTS INSP: FIFRA/ TSCA Tracking System - FIFRA (Federal Insecticide, Fungicide, & Rodenticide Act)/TSCA (Toxic Substances Control Act) A listing of FIFRA/TSCA Tracking System (FTTS) inspections and enforcements.

Date of Government Version: 04/09/2009 Date Data Arrived at EDR: 04/16/2009 Date Made Active in Reports: 05/11/2009

Number of Days to Update: 25

Source: EPA

Telephone: 202-566-1667 Last EDR Contact: 08/18/2017

Next Scheduled EDR Contact: 12/04/2017 Data Release Frequency: No Update Planned

MLTS: Material Licensing Tracking System

MLTS is maintained by the Nuclear Regulatory Commission and contains a list of approximately 8,100 sites which possess or use radioactive materials and which are subject to NRC licensing requirements. To maintain currency, EDR contacts the Agency on a quarterly basis.

Date of Government Version: 03/11/2022 Date Data Arrived at EDR: 03/15/2022 Date Made Active in Reports: 06/14/2022

Number of Days to Update: 91

Source: Nuclear Regulatory Commission

Telephone: 301-415-7169 Last EDR Contact: 07/13/2022

Next Scheduled EDR Contact: 10/31/2022 Data Release Frequency: Quarterly

COAL ASH DOE: Steam-Electric Plant Operation Data
A listing of power plants that store ash in surface ponds.

Date of Government Version: 12/31/2020 Date Data Arrived at EDR: 11/30/2021 Date Made Active in Reports: 02/22/2022

Number of Days to Update: 84

Source: Department of Energy Telephone: 202-586-8719 Last EDR Contact: 06/02/2022

Next Scheduled EDR Contact: 09/12/2022 Data Release Frequency: Varies

COAL ASH EPA: Coal Combustion Residues Surface Impoundments List

A listing of coal combustion residues surface impoundments with high hazard potential ratings.

Date of Government Version: 01/12/2017 Date Data Arrived at EDR: 03/05/2019 Date Made Active in Reports: 11/11/2019

Number of Days to Update: 251

Source: Environmental Protection Agency

Telephone: N/A

Last EDR Contact: 05/25/2022

Next Scheduled EDR Contact: 09/12/2022 Data Release Frequency: Varies

PCB TRANSFORMER: PCB Transformer Registration Database

The database of PCB transformer registrations that includes all PCB registration submittals.

Date of Government Version: 09/13/2019 Date Data Arrived at EDR: 11/06/2019 Date Made Active in Reports: 02/10/2020

Number of Days to Update: 96

Source: Environmental Protection Agency

Telephone: 202-566-0517 Last EDR Contact: 05/06/2022

Next Scheduled EDR Contact: 08/15/2022

Data Release Frequency: Varies

RADINFO: Radiation Information Database

The Radiation Information Database (RADINFO) contains information about facilities that are regulated by U.S. Environmental Protection Agency (EPA) regulations for radiation and radioactivity.

Date of Government Version: 07/01/2019 Date Data Arrived at EDR: 07/01/2019 Date Made Active in Reports: 09/23/2019

Number of Days to Update: 84

Source: Environmental Protection Agency

Telephone: 202-343-9775 Last EDR Contact: 06/23/2022

Next Scheduled EDR Contact: 10/10/2022 Data Release Frequency: Quarterly

HIST FTTS: FIFRA/TSCA Tracking System Administrative Case Listing

A complete administrative case listing from the FIFRA/TSCA Tracking System (FTTS) for all ten EPA regions. The information was obtained from the National Compliance Database (NCDB). NCDB supports the implementation of FIFRA (Federal Insecticide, Fungicide, and Rodenticide Act) and TSCA (Toxic Substances Control Act). Some EPA regions are now closing out records. Because of that, and the fact that some EPA regions are not providing EPA Headquarters with updated records, it was decided to create a HIST FTTS database. It included records that may not be included in the newer FTTS database updates. This database is no longer updated.

Date of Government Version: 10/19/2006 Date Data Arrived at EDR: 03/01/2007 Date Made Active in Reports: 04/10/2007

Number of Days to Update: 40

Source: Environmental Protection Agency

Telephone: 202-564-2501 Last EDR Contact: 12/17/2007

Next Scheduled EDR Contact: 03/17/2008

Data Release Frequency: No Update Planned

HIST FTTS INSP: FIFRA/TSCA Tracking System Inspection & Enforcement Case Listing

A complete inspection and enforcement case listing from the FIFRA/TSCA Tracking System (FTTS) for all ten EPA regions. The information was obtained from the National Compliance Database (NCDB). NCDB supports the implementation of FIFRA (Federal Insecticide, Fungicide, and Rodenticide Act) and TSCA (Toxic Substances Control Act). Some EPA regions are now closing out records. Because of that, and the fact that some EPA regions are not providing EPA Headquarters with updated records, it was decided to create a HIST FTTS database. It included records that may not be included in the newer FTTS database updates. This database is no longer updated.

Date of Government Version: 10/19/2006 Date Data Arrived at EDR: 03/01/2007 Date Made Active in Reports: 04/10/2007

Number of Days to Update: 40

Source: Environmental Protection Agency

Telephone: 202-564-2501 Last EDR Contact: 12/17/2008

Next Scheduled EDR Contact: 03/17/2008 Data Release Frequency: No Update Planned

DOT OPS: Incident and Accident Data

Department of Transporation, Office of Pipeline Safety Incident and Accident data.

Date of Government Version: 01/02/2020 Date Data Arrived at EDR: 01/28/2020 Date Made Active in Reports: 04/17/2020

Number of Days to Update: 80

Source: Department of Transporation, Office of Pipeline Safety

Telephone: 202-366-4595 Last EDR Contact: 04/26/2022

Next Scheduled EDR Contact: 08/08/2022 Data Release Frequency: Quarterly

CONSENT: Superfund (CERCLA) Consent Decrees

Major legal settlements that establish responsibility and standards for cleanup at NPL (Superfund) sites. Released periodically by United States District Courts after settlement by parties to litigation matters.

Date of Government Version: 03/31/2022 Date Data Arrived at EDR: 04/14/2022 Date Made Active in Reports: 07/12/2022

Number of Days to Update: 89

Source: Department of Justice, Consent Decree Library

Telephone: Varies

Last EDR Contact: 06/29/2022

Next Scheduled EDR Contact: 10/17/2022

Data Release Frequency: Varies

**BRS: Biennial Reporting System** 

The Biennial Reporting System is a national system administered by the EPA that collects data on the generation and management of hazardous waste. BRS captures detailed data from two groups: Large Quantity Generators (LQG) and Treatment, Storage, and Disposal Facilities.

Date of Government Version: 12/31/2019 Date Data Arrived at EDR: 03/02/2022 Date Made Active in Reports: 03/25/2022

Number of Days to Update: 23

Source: EPA/NTIS Telephone: 800-424-9346 Last EDR Contact: 06/21/2022

Next Scheduled EDR Contact: 10/03/2022 Data Release Frequency: Biennially

INDIAN RESERV: Indian Reservations

This map layer portrays Indian administered lands of the United States that have any area equal to or greater than 640 acres.

Date of Government Version: 12/31/2014 Date Data Arrived at EDR: 07/14/2015 Date Made Active in Reports: 01/10/2017

Number of Days to Update: 546

Source: USGS

Telephone: 202-208-3710 Last EDR Contact: 07/08/2022

Next Scheduled EDR Contact: 10/17/2022 Data Release Frequency: Semi-Annually

FUSRAP: Formerly Utilized Sites Remedial Action Program

DOE established the Formerly Utilized Sites Remedial Action Program (FUSRAP) in 1974 to remediate sites where radioactive contamination remained from Manhattan Project and early U.S. Atomic Energy Commission (AEC) operations.

Date of Government Version: 07/26/2021 Date Data Arrived at EDR: 07/27/2021 Date Made Active in Reports: 10/22/2021

Number of Days to Update: 87

Source: Department of Energy Telephone: 202-586-3559 Last EDR Contact: 04/28/2022

Next Scheduled EDR Contact: 08/15/2022 Data Release Frequency: Varies

UMTRA: Uranium Mill Tailings Sites

Uranium ore was mined by private companies for federal government use in national defense programs. When the mills shut down, large piles of the sand-like material (mill tailings) remain after uranium has been extracted from the ore. Levels of human exposure to radioactive materials from the piles are low; however, in some cases tailings were used as construction materials before the potential health hazards of the tailings were recognized.

Date of Government Version: 08/30/2019 Date Data Arrived at EDR: 11/15/2019 Date Made Active in Reports: 01/28/2020

Number of Days to Update: 74

Source: Department of Energy Telephone: 505-845-0011 Last EDR Contact: 05/16/2022

Next Scheduled EDR Contact: 08/29/2022 Data Release Frequency: Varies

LEAD SMELTER 1: Lead Smelter Sites

A listing of former lead smelter site locations.

Date of Government Version: 04/27/2022 Date Data Arrived at EDR: 05/05/2022 Date Made Active in Reports: 05/31/2022

Number of Days to Update: 26

Source: Environmental Protection Agency

Telephone: 703-603-8787 Last EDR Contact: 09/01/2022

Next Scheduled EDR Contact: 10/10/2022 Data Release Frequency: Varies

LEAD SMELTER 2: Lead Smelter Sites

A list of several hundred sites in the U.S. where secondary lead smelting was done from 1931and 1964. These sites

may pose a threat to public health through ingestion or inhalation of contaminated soil or dust

Date of Government Version: 04/05/2001 Date Data Arrived at EDR: 10/27/2010 Date Made Active in Reports: 12/02/2010

Number of Days to Update: 36

Source: American Journal of Public Health

Telephone: 703-305-6451 Last EDR Contact: 12/02/2009 Next Scheduled EDR Contact: N/A

Data Release Frequency: No Update Planned

US AIRS (AFS): Aerometric Information Retrieval System Facility Subsystem (AFS)

The database is a sub-system of Aerometric Information Retrieval System (AIRS). AFS contains compliance data on air pollution point sources regulated by the U.S. EPA and/or state and local air regulatory agencies. This information comes from source reports by various stationary sources of air pollution, such as electric power plants, steel mills, factories, and universities, and provides information about the air pollutants they produce. Action, air program, air program pollutant, and general level plant data. It is used to track emissions and compliance data from industrial plants.

Date of Government Version: 10/12/2016 Date Data Arrived at EDR: 10/26/2016 Date Made Active in Reports: 02/03/2017

Number of Days to Update: 100

Source: EPA

Telephone: 202-564-2496 Last EDR Contact: 09/26/2017

Next Scheduled EDR Contact: 01/08/2018 Data Release Frequency: Annually

US AIRS MINOR: Air Facility System Data A listing of minor source facilities.

Date of Government Version: 10/12/2016 Date Data Arrived at EDR: 10/26/2016 Date Made Active in Reports: 02/03/2017

Number of Days to Update: 100

Source: EPA

Telephone: 202-564-2496 Last EDR Contact: 09/26/2017

Next Scheduled EDR Contact: 01/08/2018 Data Release Frequency: Annually

US MINES: Mines Master Index File

Contains all mine identification numbers issued for mines active or opened since 1971. The data also includes violation information.

Date of Government Version: 02/01/2022 Date Data Arrived at EDR: 02/23/2022 Date Made Active in Reports: 05/24/2022

Number of Days to Update: 90

Source: Department of Labor, Mine Safety and Health Administration

Telephone: 303-231-5959 Last EDR Contact: 05/25/2022

Next Scheduled EDR Contact: 09/05/2022 Data Release Frequency: Semi-Annually

MINES VIOLATIONS: MSHA Violation Assessment Data

Mines violation and assessment information. Department of Labor, Mine Safety & Health Administration.

Date of Government Version: 03/21/2022 Date Data Arrived at EDR: 03/22/2022 Date Made Active in Reports: 03/25/2022

Number of Days to Update: 3

Source: DOL, Mine Safety & Health Admi

Telephone: 202-693-9424 Last EDR Contact: 05/26/2022

Next Scheduled EDR Contact: 09/12/2022 Data Release Frequency: Quarterly

#### US MINES 2: Ferrous and Nonferrous Metal Mines Database Listing

This map layer includes ferrous (ferrous metal mines are facilities that extract ferrous metals, such as iron ore or molybdenum) and nonferrous (Nonferrous metal mines are facilities that extract nonferrous metals, such as gold, silver, copper, zinc, and lead) metal mines in the United States.

Date of Government Version: 05/06/2020 Date Data Arrived at EDR: 05/27/2020 Date Made Active in Reports: 08/13/2020 Number of Days to Update: 78

Source: USGS Telephone: 703-648-7709 Last EDR Contact: 05/27/2022 Next Scheduled EDR Contact: 09/05/2022

Data Release Frequency: Varies

#### US MINES 3: Active Mines & Mineral Plants Database Listing

Active Mines and Mineral Processing Plant operations for commodities monitored by the Minerals Information Team of the USGS.

Date of Government Version: 04/14/2011 Date Data Arrived at EDR: 06/08/2011 Date Made Active in Reports: 09/13/2011

Number of Days to Update: 97

Source: USGS Telephone: 703-648-7709 Last EDR Contact: 05/27/2022

Next Scheduled EDR Contact: 09/05/2022 Data Release Frequency: Varies

#### ABANDONED MINES: Abandoned Mines

An inventory of land and water impacted by past mining (primarily coal mining) is maintained by OSMRE to provide information needed to implement the Surface Mining Control and Reclamation Act of 1977 (SMCRA). The inventory contains information on the location, type, and extent of AML impacts, as well as, information on the cost associated with the reclamation of those problems. The inventory is based upon field surveys by State, Tribal, and OSMRE program officials. It is dynamic to the extent that it is modified as new problems are identified and existing problems are reclaimed.

Date of Government Version: 03/10/2022 Date Data Arrived at EDR: 03/10/2022 Date Made Active in Reports: 06/14/2022

Number of Days to Update: 96

Source: Department of Interior Telephone: 202-208-2609 Last EDR Contact: 06/14/2022

Next Scheduled EDR Contact: 09/19/2022 Data Release Frequency: Quarterly

# FINDS: Facility Index System/Facility Registry System

Facility Index System. FINDS contains both facility information and 'pointers' to other sources that contain more detail. EDR includes the following FINDS databases in this report: PCS (Permit Compliance System), AIRS (Aerometric Information Retrieval System), DOCKET (Enforcement Docket used to manage and track information on civil judicial enforcement cases for all environmental statutes), FURS (Federal Underground Injection Control), C-DOCKET (Criminal Docket System used to track criminal enforcement actions for all environmental statutes), FFIS (Federal Facilities Information System), STATE (State Environmental Laws and Statutes), and PADS (PCB Activity Data System).

Date of Government Version: 05/13/2022 Date Data Arrived at EDR: 05/18/2022 Date Made Active in Reports: 05/31/2022

Number of Days to Update: 13

Source: EPA

Telephone: (415) 947-8000 Last EDR Contact: 05/18/2022

Next Scheduled EDR Contact: 09/12/2022 Data Release Frequency: Quarterly

UXO: Unexploded Ordnance Sites

A listing of unexploded ordnance site locations

Date of Government Version: 12/31/2020 Date Data Arrived at EDR: 01/11/2022 Date Made Active in Reports: 02/14/2022

Number of Days to Update: 34

Source: Department of Defense Telephone: 703-704-1564 Last EDR Contact: 07/07/2022

Next Scheduled EDR Contact: 10/24/2022 Data Release Frequency: Varies

DOCKET HWC: Hazardous Waste Compliance Docket Listing

A complete list of the Federal Agency Hazardous Waste Compliance Docket Facilities.

Date of Government Version: 05/06/2021 Date Data Arrived at EDR: 05/21/2021 Date Made Active in Reports: 08/11/2021

Number of Days to Update: 82

Source: Environmental Protection Agency

Telephone: 202-564-0527 Last EDR Contact: 05/19/2022

Next Scheduled EDR Contact: 09/05/2022 Data Release Frequency: Varies

ECHO: Enforcement & Compliance History Information

ECHO provides integrated compliance and enforcement information for about 800,000 regulated facilities nationwide.

Date of Government Version: 04/02/2022 Date Data Arrived at EDR: 04/05/2022 Date Made Active in Reports: 06/28/2022

Number of Days to Update: 84

Source: Environmental Protection Agency

Telephone: 202-564-2280 Last EDR Contact: 07/01/2022

Next Scheduled EDR Contact: 10/17/2022 Data Release Frequency: Quarterly

FUELS PROGRAM: EPA Fuels Program Registered Listing

This listing includes facilities that are registered under the Part 80 (Code of Federal Regulations) EPA Fuels

Programs. All companies now are required to submit new and updated registrations.

Date of Government Version: 02/17/2022 Date Data Arrived at EDR: 02/17/2022 Date Made Active in Reports: 05/10/2022

Number of Days to Update: 82

Source: EPA Telephone: 800-385-6164

Last EDR Contact: 05/17/2022

Next Scheduled EDR Contact: 08/29/2022 Data Release Frequency: Quarterly

CA BOND EXP. PLAN: Bond Expenditure Plan

Department of Health Services developed a site-specific expenditure plan as the basis for an appropriation of

Hazardous Substance Cleanup Bond Act funds. It is not updated.

Date of Government Version: 01/01/1989 Date Data Arrived at EDR: 07/27/1994 Date Made Active in Reports: 08/02/1994

Number of Days to Update: 6

Source: Department of Health Services

Telephone: 916-255-2118 Last EDR Contact: 05/31/1994 Next Scheduled EDR Contact: N/A

Data Release Frequency: No Update Planned

CORTESE: "Cortese" Hazardous Waste & Substances Sites List

The sites for the list are designated by the State Water Resource Control Board (LUST), the Integrated Waste

Board (SWF/LS), and the Department of Toxic Substances Control (Cal-Sites).

Date of Government Version: 03/21/2022 Date Data Arrived at EDR: 03/21/2022 Date Made Active in Reports: 06/14/2022

Number of Days to Update: 85

Source: CAL EPA/Office of Emergency Information

Telephone: 916-323-3400 Last EDR Contact: 06/21/2022

Next Scheduled EDR Contact: 10/03/2022 Data Release Frequency: Quarterly

CUPA LIVERMORE-PLEASANTON: CUPA Facility Listing

list of facilities associated with the various CUPA programs in Livermore-Pleasanton

Date of Government Version: 12/07/2021 Date Data Arrived at EDR: 05/09/2022 Date Made Active in Reports: 05/17/2022

Number of Days to Update: 8

Source: Livermore-Pleasanton Fire Department

Telephone: 925-454-2361 Last EDR Contact: 05/09/2022

Next Scheduled EDR Contact: 08/22/2022 Data Release Frequency: Varies

DRYCLEAN SOUTH COAST: South Coast Air Quality Management District Drycleaner Listing

A listing of dry cleaners in the South Coast Air Quality Management District

Date of Government Version: 02/17/2022 Date Data Arrived at EDR: 02/24/2022 Date Made Active in Reports: 05/18/2022

Number of Days to Update: 83

Source: South Coast Air Quality Management District

Telephone: 909-396-3211 Last EDR Contact: 05/19/2022

Next Scheduled EDR Contact: 09/05/2022 Data Release Frequency: Varies

#### **DRYCLEANERS: Cleaner Facilities**

A list of drycleaner related facilities that have EPA ID numbers. These are facilities with certain SIC codes: power laundries, family and commercial; garment pressing and cleaner's agents; linen supply; coin-operated laundries and cleaning; drycleaning plants, except rugs; carpet and upholster cleaning; industrial launderers; laundry and garment services.

Date of Government Version: 08/27/2021 Date Data Arrived at EDR: 09/01/2021 Date Made Active in Reports: 11/19/2021

Number of Days to Update: 79

Source: Department of Toxic Substance Control

Telephone: 916-327-4498 Last EDR Contact: 06/01/2022

Next Scheduled EDR Contact: 09/12/2022 Data Release Frequency: Annually

# DRYCLEAN AVAQMD: Antelope Valley Air Quality Management District Drycleaner Listing A listing of dry cleaners in the Antelope Valley Air Quality Management District.

Date of Government Version: 02/24/2022 Date Data Arrived at EDR: 02/25/2022 Date Made Active in Reports: 05/18/2022

Number of Days to Update: 82

Source: Antelope Valley Air Quality Management District

Telephone: 661-723-8070 Last EDR Contact: 05/25/2022

Next Scheduled EDR Contact: 09/12/2022

Data Release Frequency: Varies

#### EMI: Emissions Inventory Data

Toxics and criteria pollutant emissions data collected by the ARB and local air pollution agencies.

Date of Government Version: 12/31/2019 Date Data Arrived at EDR: 06/10/2021 Date Made Active in Reports: 08/27/2021

Number of Days to Update: 78

Source: California Air Resources Board

Telephone: 916-322-2990 Last EDR Contact: 06/13/2022

Next Scheduled EDR Contact: 09/26/2022 Data Release Frequency: Varies

### ENF: Enforcement Action Listing

A listing of Water Board Enforcement Actions. Formal is everything except Oral/Verbal Communication, Notice of Violation, Expedited Payment Letter, and Staff Enforcement Letter.

Date of Government Version: 04/12/2022 Date Data Arrived at EDR: 04/19/2022 Date Made Active in Reports: 05/31/2022

Number of Days to Update: 42

Source: State Water Resoruces Control Board

Telephone: 916-445-9379 Last EDR Contact: 04/19/2022

Next Scheduled EDR Contact: 08/01/2022 Data Release Frequency: Varies

### Financial Assurance 1: Financial Assurance Information Listing

Financial Assurance information

Date of Government Version: 01/13/2022 Date Data Arrived at EDR: 01/14/2022 Date Made Active in Reports: 04/08/2022

Number of Days to Update: 84

Source: Department of Toxic Substances Control

Telephone: 916-255-3628 Last EDR Contact: 04/28/2022

Next Scheduled EDR Contact: 08/01/2022

Data Release Frequency: Varies

#### Financial Assurance 2: Financial Assurance Information Listing

A listing of financial assurance information for solid waste facilities. Financial assurance is intended to ensure that resources are available to pay for the cost of closure, post-closure care, and corrective measures if the owner or operator of a regulated facility is unable or unwilling to pay.

Date of Government Version: 02/23/2022 Date Data Arrived at EDR: 02/24/2022 Date Made Active in Reports: 05/18/2022

Number of Days to Update: 83

Source: California Integrated Waste Management Board

Telephone: 916-341-6066 Last EDR Contact: 05/19/2022

Next Scheduled EDR Contact: 08/22/2022 Data Release Frequency: Varies

HAZNET: Facility and Manifest Data

Facility and Manifest Data. The data is extracted from the copies of hazardous waste manifests received each year by the DTSC. The annual volume of manifests is typically 700,000 - 1,000,000 annually, representing approximately 350,000 - 500,000 shipments. Data are from the manifests submitted without correction, and therefore many contain some invalid values for data elements such as generator ID, TSD ID, waste category, and disposal method. This database begins with calendar year 1993.

Date of Government Version: 12/31/2019 Date Data Arrived at EDR: 04/15/2020 Date Made Active in Reports: 07/02/2020

Number of Days to Update: 78

Source: California Environmental Protection Agency

Telephone: 916-255-1136 Last EDR Contact: 07/05/2022

Next Scheduled EDR Contact: 10/17/2022 Data Release Frequency: Annually

ICE: ICE

Contains data pertaining to the Permitted Facilities with Inspections / Enforcements sites tracked in Envirostor.

Date of Government Version: 02/14/2022 Date Data Arrived at EDR: 02/15/2022 Date Made Active in Reports: 05/12/2022

Number of Days to Update: 86

Source: Department of Toxic Subsances Control

Telephone: 877-786-9427 Last EDR Contact: 05/17/2022

Next Scheduled EDR Contact: 08/29/2022 Data Release Frequency: Quarterly

HIST CORTESE: Hazardous Waste & Substance Site List

The sites for the list are designated by the State Water Resource Control Board [LUST], the Integrated Waste Board [SWF/LS], and the Department of Toxic Substances Control [CALSITES]. This listing is no longer updated by the state agency.

Date of Government Version: 04/01/2001 Date Data Arrived at EDR: 01/22/2009 Date Made Active in Reports: 04/08/2009

Number of Days to Update: 76

Source: Department of Toxic Substances Control

Telephone: 916-323-3400 Last EDR Contact: 01/22/2009 Next Scheduled EDR Contact: N/A

Data Release Frequency: No Update Planned

HWP: EnviroStor Permitted Facilities Listing

Detailed information on permitted hazardous waste facilities and corrective action ("cleanups") tracked in EnviroStor.

Date of Government Version: 02/14/2022 Date Data Arrived at EDR: 02/15/2022 Date Made Active in Reports: 05/12/2022

Number of Days to Update: 86

Source: Department of Toxic Substances Control

Telephone: 916-323-3400 Last EDR Contact: 05/17/2022

Next Scheduled EDR Contact: 08/29/2022 Data Release Frequency: Quarterly

HWT: Registered Hazardous Waste Transporter Database

A listing of hazardous waste transporters. In California, unless specifically exempted, it is unlawful for any person to transport hazardous wastes unless the person holds a valid registration issued by DTSC. A hazardous waste transporter registration is valid for one year and is assigned a unique registration number.

Date of Government Version: 04/05/2022 Date Data Arrived at EDR: 04/05/2022 Date Made Active in Reports: 06/27/2022

Number of Days to Update: 83

Source: Department of Toxic Substances Control

Telephone: 916-440-7145 Last EDR Contact: 07/05/2022

Next Scheduled EDR Contact: 10/17/2022 Data Release Frequency: Quarterly

MINES: Mines Site Location Listing

A listing of mine site locations from the Office of Mine Reclamation.

Date of Government Version: 03/07/2022 Date Data Arrived at EDR: 03/08/2022 Date Made Active in Reports: 06/01/2022

Number of Days to Update: 85

Source: Department of Conservation Telephone: 916-322-1080

Last EDR Contact: 06/07/2022

Next Scheduled EDR Contact: 09/19/2022 Data Release Frequency: Quarterly

MWMP: Medical Waste Management Program Listing

The Medical Waste Management Program (MWMP) ensures the proper handling and disposal of medical waste by permitting and inspecting medical waste Offsite Treatment Facilities (PDF) and Transfer Stations (PDF) throughout the

state. MWMP also oversees all Medical Waste Transporters.

Date of Government Version: 02/17/2022 Date Data Arrived at EDR: 02/28/2022 Date Made Active in Reports: 05/25/2022

Number of Days to Update: 86

Source: Department of Public Health

Telephone: 916-558-1784 Last EDR Contact: 05/31/2022

Next Scheduled EDR Contact: 09/12/2022

Data Release Frequency: Varies

NPDES: NPDES Permits Listing

A listing of NPDES permits, including stormwater.

Date of Government Version: 02/07/2022 Date Data Arrived at EDR: 02/08/2022 Date Made Active in Reports: 05/05/2022

Number of Days to Update: 86

Source: State Water Resources Control Board

Telephone: 916-445-9379 Last EDR Contact: 05/09/2022

Next Scheduled EDR Contact: 08/22/2022 Data Release Frequency: Quarterly

PEST LIC: Pesticide Regulation Licenses Listing

A listing of licenses and certificates issued by the Department of Pesticide Regulation. The DPR issues licenses and/or certificates to: Persons and businesses that apply or sell pesticides; Pest control dealers and brokers; Persons who advise on agricultural pesticide applications.

Date of Government Version: 02/28/2022 Date Data Arrived at EDR: 02/28/2022 Date Made Active in Reports: 05/25/2022

Number of Days to Update: 86

Source: Department of Pesticide Regulation

Telephone: 916-445-4038 Last EDR Contact: 05/31/2022

Next Scheduled EDR Contact: 09/12/2022 Data Release Frequency: Quarterly

PROC: Certified Processors Database
A listing of certified processors.

Date of Government Version: 03/07/2022 Date Data Arrived at EDR: 03/08/2022 Date Made Active in Reports: 06/02/2022

Number of Days to Update: 86

Source: Department of Conservation

Telephone: 916-323-3836 Last EDR Contact: 06/07/2022

Next Scheduled EDR Contact: 09/19/2022 Data Release Frequency: Quarterly

NOTIFY 65: Proposition 65 Records

Listings of all Proposition 65 incidents reported to counties by the State Water Resources Control Board and the Regional Water Quality Control Board. This database is no longer updated by the reporting agency.

Date of Government Version: 03/11/2022 Date Data Arrived at EDR: 03/15/2022 Date Made Active in Reports: 06/08/2022

Number of Days to Update: 85

Source: State Water Resources Control Board

Telephone: 916-445-3846 Last EDR Contact: 06/09/2022

Next Scheduled EDR Contact: 09/26/2022 Data Release Frequency: No Update Planned

UIC: UIC Listing

A listing of wells identified as underground injection wells, in the California Oil and Gas Wells database.

Date of Government Version: 03/07/2022 Date Data Arrived at EDR: 03/08/2022 Date Made Active in Reports: 06/02/2022

Number of Days to Update: 86

Source: Deaprtment of Conservation

Telephone: 916-445-2408 Last EDR Contact: 06/07/2022

Next Scheduled EDR Contact: 09/19/2022 Data Release Frequency: Varies

UIC GEO: Underground Injection Control Sites (GEOTRACKER)

Underground control injection sites

Date of Government Version: 05/23/2022 Date Data Arrived at EDR: 05/23/2022 Date Made Active in Reports: 06/02/2022

Number of Days to Update: 10

Source: State Water Resource Control Board

Telephone: 866-480-1028 Last EDR Contact: 05/23/2022

Next Scheduled EDR Contact: 09/19/2022

Data Release Frequency: Varies

WASTEWATER PITS: Oil Wastewater Pits Listing

Water officials discovered that oil producers have been dumping chemical-laden wastewater into hundreds of unlined pits that are operating without proper permits. Inspections completed by the Central Valley Regional Water Quality Control Board revealed the existence of previously unidentified waste sites. The water boards review found that more than one-third of the region's active disposal pits are operating without permission.

Date of Government Version: 02/11/2021 Date Data Arrived at EDR: 07/01/2021 Date Made Active in Reports: 09/29/2021

Number of Days to Update: 90

Source: RWQCB, Central Valley Region

Telephone: 559-445-5577 Last EDR Contact: 07/08/2022

Next Scheduled EDR Contact: 10/17/2022

Data Release Frequency: Varies

WDS: Waste Discharge System

Sites which have been issued waste discharge requirements.

Date of Government Version: 06/19/2007 Date Data Arrived at EDR: 06/20/2007 Date Made Active in Reports: 06/29/2007

Number of Days to Update: 9

Source: State Water Resources Control Board

Telephone: 916-341-5227 Last EDR Contact: 05/12/2022

Next Scheduled EDR Contact: 08/29/2022 Data Release Frequency: No Update Planned

WIP: Well Investigation Program Case List

Well Investigation Program case in the San Gabriel and San Fernando Valley area.

Date of Government Version: 07/03/2009 Date Data Arrived at EDR: 07/21/2009 Date Made Active in Reports: 08/03/2009

Number of Days to Update: 13

Source: Los Angeles Water Quality Control Board

Telephone: 213-576-6726 Last EDR Contact: 06/14/2022

Next Scheduled EDR Contact: 10/03/2022 Data Release Frequency: No Update Planned

MILITARY PRIV SITES: Military Privatized Sites (GEOTRACKER)

Military privatized sites

Date of Government Version: 05/23/2022 Date Data Arrived at EDR: 05/23/2022 Date Made Active in Reports: 06/02/2022

Number of Days to Update: 10

Source: State Water Resources Control Board

Telephone: 866-480-1028 Last EDR Contact: 05/23/2022

Next Scheduled EDR Contact: 09/19/2022

Data Release Frequency: Varies

PROJECT: Project Sites (GEOTRACKER)

Projects sites

Date of Government Version: 05/23/2022 Date Data Arrived at EDR: 05/23/2022 Date Made Active in Reports: 06/02/2022

Number of Days to Update: 10

Source: State Water Resources Control Board

Telephone: 866-480-1028 Last EDR Contact: 05/23/2022

Next Scheduled EDR Contact: 09/19/2022 Data Release Frequency: Varies

#### WDR: Waste Discharge Requirements Listing

In general, the Waste Discharge Requirements (WDRs) Program (sometimes also referred to as the "Non Chapter 15 (Non 15) Program") regulates point discharges that are exempt pursuant to Subsection 20090 of Title 27 and not subject to the Federal Water Pollution Control Act. Exemptions from Title 27 may be granted for nine categories of discharges (e.g., sewage, wastewater, etc.) that meet, and continue to meet, the preconditions listed for each specific exemption. The scope of the WDRs Program also includes the discharge of wastes classified as inert, pursuant to section 20230 of Title 27.

Date of Government Version: 03/07/2022 Date Data Arrived at EDR: 03/08/2022 Date Made Active in Reports: 06/03/2022

Number of Days to Update: 87

Source: State Water Resources Control Board

Telephone: 916-341-5810 Last EDR Contact: 06/07/2022

Next Scheduled EDR Contact: 09/19/2022 Data Release Frequency: Quarterly

### CIWQS: California Integrated Water Quality System

The California Integrated Water Quality System (CIWQS) is a computer system used by the State and Regional Water Quality Control Boards to track information about places of environmental interest, manage permits and other orders, track inspections, and manage violations and enforcement activities.

Date of Government Version: 02/28/2022 Date Data Arrived at EDR: 02/28/2022 Date Made Active in Reports: 05/25/2022

Number of Days to Update: 86

Source: State Water Resources Control Board

Telephone: 866-794-4977 Last EDR Contact: 05/31/2022

Next Scheduled EDR Contact: 09/12/2022

Data Release Frequency: Varies

#### CERS: CalEPA Regulated Site Portal Data

The CalEPA Regulated Site Portal database combines data about environmentally regulated sites and facilities in California into a single database. It combines data from a variety of state and federal databases, and provides an overview of regulated activities across the spectrum of environmental programs for any given location in California. These activities include hazardous materials and waste, state and federal cleanups, impacted ground and surface waters, and toxic materials

Date of Government Version: 04/18/2022 Date Data Arrived at EDR: 04/19/2022 Date Made Active in Reports: 07/12/2022

Number of Days to Update: 84

Source: California Environmental Protection Agency

Telephone: 916-323-2514 Last EDR Contact: 04/19/2022

Next Scheduled EDR Contact: 08/01/2022 Data Release Frequency: Varies

### NON-CASE INFO: Non-Case Information Sites (GEOTRACKER)

Non-Case Information sites

Date of Government Version: 05/23/2022 Date Data Arrived at EDR: 05/23/2022 Date Made Active in Reports: 06/02/2022

Number of Days to Update: 10

Source: State Water Resources Control Board

Telephone: 866-480-1028 Last EDR Contact: 05/23/2022

Next Scheduled EDR Contact: 09/19/2022 Data Release Frequency: Varies

### OTHER OIL GAS: Other Oil & Gas Projects Sites (GEOTRACKER)

Other Oil & Gas Projects sites

Date of Government Version: 05/23/2022 Date Data Arrived at EDR: 05/23/2022 Date Made Active in Reports: 06/02/2022

Number of Days to Update: 10

Source: State Water Resources Control Board

Telephone: 866-480-1028 Last EDR Contact: 05/23/2022

Next Scheduled EDR Contact: 09/19/2022

Data Release Frequency: Varies

PROD WATER PONDS: Produced Water Ponds Sites (GEOTRACKER)

Produced water ponds sites

Date of Government Version: 05/23/2022 Date Data Arrived at EDR: 05/23/2022 Date Made Active in Reports: 06/02/2022

Number of Days to Update: 10

Source: State Water Resources Control Board

Telephone: 866-480-1028 Last EDR Contact: 05/23/2022

Next Scheduled EDR Contact: 09/19/2022

Data Release Frequency: Varies

SAMPLING POINT: Sampling Point? Public Sites (GEOTRACKER)

Sampling point - public sites

Date of Government Version: 05/23/2022 Date Data Arrived at EDR: 05/23/2022 Date Made Active in Reports: 06/02/2022

Number of Days to Update: 10

Source: State Water Resources Control Board

Telephone: 866-480-1028 Last EDR Contact: 05/23/2022

Next Scheduled EDR Contact: 09/19/2022

Data Release Frequency: Varies

WELL STIM PROJ: Well Stimulation Project (GEOTRACKER)

Includes areas of groundwater monitoring plans, a depiction of the monitoring network, and the facilities, boundaries, and subsurface characteristics of the oilfield and the features (oil and gas wells, produced water ponds, UIC

wells, water supply wells, etc?) being monitored

Date of Government Version: 05/23/2022 Date Data Arrived at EDR: 05/23/2022 Date Made Active in Reports: 06/02/2022

Number of Days to Update: 10

Source: State Water Resources Control Board

Telephone: 866-480-1028 Last EDR Contact: 05/23/2022

Next Scheduled EDR Contact: 09/19/2022

Data Release Frequency: Varies

HWTS: Hazardous Waste Tracking System

DTSC maintains the Hazardous Waste Tracking System that stores ID number information since the early 1980s and manifest data since 1993. The system collects both manifest copies from the generator and destination facility.

Date of Government Version: 04/05/2022 Date Data Arrived at EDR: 04/05/2022 Date Made Active in Reports: 04/26/2022

Number of Days to Update: 21

Source: Department of Toxic Substances Control

Telephone: 916-324-2444 Last EDR Contact: 07/06/2022

Next Scheduled EDR Contact: 10/17/2022 Data Release Frequency: Varies

MINES MRDS: Mineral Resources Data System

Mineral Resources Data System

Date of Government Version: 04/06/2018 Date Data Arrived at EDR: 10/21/2019 Date Made Active in Reports: 10/24/2019

Number of Days to Update: 3

Source: USGS

Telephone: 703-648-6533 Last EDR Contact: 05/27/2022

Next Scheduled EDR Contact: 09/05/2022

Data Release Frequency: Varies

PCS INACTIVE: Listing of Inactive PCS Permits

An inactive permit is a facility that has shut down or is no longer discharging.

Date of Government Version: 11/05/2014 Date Data Arrived at EDR: 01/06/2015 Date Made Active in Reports: 05/06/2015

Number of Days to Update: 120

Source: EPA

Telephone: 202-564-2496 Last EDR Contact: 06/28/2022

Next Scheduled EDR Contact: 10/17/2022 Data Release Frequency: Semi-Annually

PCS: Permit Compliance System

PCS is a computerized management information system that contains data on National Pollutant Discharge Elimination System (NPDES) permit holding facilities. PCS tracks the permit, compliance, and enforcement status of NPDES facilities.

Date of Government Version: 07/14/2011 Date Data Arrived at EDR: 08/05/2011 Date Made Active in Reports: 09/29/2011

Number of Days to Update: 55

Source: EPA, Office of Water Telephone: 202-564-2496 Last EDR Contact: 06/28/2022

Next Scheduled EDR Contact: 10/17/2022 Data Release Frequency: Semi-Annually

PCS ENF: Enforcement data

No description is available for this data

Date of Government Version: 12/31/2014 Date Data Arrived at EDR: 02/05/2015 Date Made Active in Reports: 03/06/2015

Number of Days to Update: 29

Source: EPA

Telephone: 202-564-2497 Last EDR Contact: 06/28/2022

Next Scheduled EDR Contact: 10/17/2022 Data Release Frequency: Varies

#### **EDR HIGH RISK HISTORICAL RECORDS**

#### **EDR Exclusive Records**

EDR MGP: EDR Proprietary Manufactured Gas Plants

The EDR Proprietary Manufactured Gas Plant Database includes records of coal gas plants (manufactured gas plants) compiled by EDR's researchers. Manufactured gas sites were used in the United States from the 1800's to 1950's to produce a gas that could be distributed and used as fuel. These plants used whale oil, rosin, coal, or a mixture of coal, oil, and water that also produced a significant amount of waste. Many of the byproducts of the gas production, such as coal tar (oily waste containing volatile and non-volatile chemicals), sludges, oils and other compounds are potentially hazardous to human health and the environment. The byproduct from this process was frequently disposed of directly at the plant site and can remain or spread slowly, serving as a continuous source of soil and groundwater contamination.

Date of Government Version: N/A Date Data Arrived at EDR: N/A Date Made Active in Reports: N/A Number of Days to Update: N/A

Source: EDR. Inc. Telephone: N/A Last EDR Contact: N/A

Next Scheduled EDR Contact: N/A

Data Release Frequency: No Update Planned

### EDR Hist Auto: EDR Exclusive Historical Auto Stations

EDR has searched selected national collections of business directories and has collected listings of potential gas station/filling station/service station sites that were available to EDR researchers. EDR's review was limited to those categories of sources that might, in EDR's opinion, include gas station/filling station/service station establishments. The categories reviewed included, but were not limited to gas, gas station, gasoline station, filling station, auto, automobile repair, auto service station, service station, etc. This database falls within a category of information EDR classifies as "High Risk Historical Records", or HRHR. EDR's HRHR effort presents unique and sometimes proprietary data about past sites and operations that typically create environmental concerns, but may not show up in current government records searches.

Date of Government Version: N/A Date Data Arrived at EDR: N/A Date Made Active in Reports: N/A

Number of Days to Update: N/A

Source: EDR, Inc. Telephone: N/A Last EDR Contact: N/A

Next Scheduled EDR Contact: N/A Data Release Frequency: Varies

#### EDR Hist Cleaner: EDR Exclusive Historical Cleaners

EDR has searched selected national collections of business directories and has collected listings of potential dry cleaner sites that were available to EDR researchers. EDR's review was limited to those categories of sources that might, in EDR's opinion, include dry cleaning establishments. The categories reviewed included, but were not limited to dry cleaners, cleaners, laundry, laundromat, cleaning/laundry, wash & dry etc. This database falls within a category of information EDR classifies as "High Risk Historical Records", or HRHR. EDR's HRHR effort presents unique and sometimes proprietary data about past sites and operations that typically create environmental concerns, but may not show up in current government records searches.

Date of Government Version: N/A
Date Data Arrived at EDR: N/A
Date Made Active in Reports: N/A
Number of Days to Update: N/A

Source: EDR, Inc. Telephone: N/A Last EDR Contact: N/A

Next Scheduled EDR Contact: N/A Data Release Frequency: Varies

#### **EDR RECOVERED GOVERNMENT ARCHIVES**

#### Exclusive Recovered Govt. Archives

RGA LF: Recovered Government Archive Solid Waste Facilities List

The EDR Recovered Government Archive Landfill database provides a list of landfills derived from historical databases and includes many records that no longer appear in current government lists. Compiled from Records formerly available from the Department of Resources Recycling and Recovery in California.

Date of Government Version: N/A
Date Data Arrived at EDR: 07/01/2013
Date Made Active in Reports: 01/13/2014
Number of Days to Update: 196

Source: Department of Resources Recycling and Recovery Telephone: N/A

Last EDR Contact: 06/01/2012 Next Scheduled EDR Contact: N/A Data Release Frequency: Varies

RGA LUST: Recovered Government Archive Leaking Underground Storage Tank

The EDR Recovered Government Archive Leaking Underground Storage Tank database provides a list of LUST incidents derived from historical databases and includes many records that no longer appear in current government lists. Compiled from Records formerly available from the State Water Resources Control Board in California.

Date of Government Version: N/A
Date Data Arrived at EDR: 07/01/2013
Date Made Active in Reports: 12/30/2013
Number of Days to Update: 182

Source: State Water Resources Control Board

Telephone: N/A

Last EDR Contact: 06/01/2012 Next Scheduled EDR Contact: N/A Data Release Frequency: Varies

### **COUNTY RECORDS**

### ALAMEDA COUNTY:

CS ALAMEDA: Contaminated Sites

A listing of contaminated sites overseen by the Toxic Release Program (oil and groundwater contamination from chemical releases and spills) and the Leaking Underground Storage Tank Program (soil and ground water contamination from leaking petroleum USTs).

Date of Government Version: 01/09/2019 Date Data Arrived at EDR: 01/11/2019 Date Made Active in Reports: 03/05/2019 Number of Days to Update: 53

Source: Alameda County Environmental Health Services

Source: Alameda County Environmental Health Services

Telephone: 510-567-6700 Last EDR Contact: 06/28/2022

Next Scheduled EDR Contact: 10/17/2022 Data Release Frequency: Semi-Annually

UST ALAMEDA: Underground Tanks

Number of Days to Update: 80

Underground storage tank sites located in Alameda county.

Date of Government Version: 12/28/2021 Date Data Arrived at EDR: 12/28/2021 Date Made Active in Reports: 03/18/2022

Telephone: 510-567-6700

Last EDR Contact: 06/29/2022

Next Scheduled EDR Contact: 10/17/2022 Data Release Frequency: Semi-Annually

AMADOR COUNTY:

CUPA AMADOR: CUPA Facility List

Cupa Facility List

Date of Government Version: 02/04/2022 Date Data Arrived at EDR: 02/04/2022 Date Made Active in Reports: 05/02/2022

Number of Days to Update: 87

Source: Amador County Environmental Health

Telephone: 209-223-6439 Last EDR Contact: 05/12/2022

Next Scheduled EDR Contact: 08/15/2022

Data Release Frequency: Varies

#### **BUTTE COUNTY:**

CUPA BUTTE: CUPA Facility Listing

Cupa facility list.

Date of Government Version: 04/21/2017 Date Data Arrived at EDR: 04/25/2017 Date Made Active in Reports: 08/09/2017

Number of Days to Update: 106

Source: Public Health Department Telephone: 530-538-7149 Last EDR Contact: 06/28/2022

Next Scheduled EDR Contact: 10/17/2022 Data Release Frequency: No Update Planned

#### CALVERAS COUNTY:

CUPA CALVERAS: CUPA Facility Listing

Cupa Facility Listing

Date of Government Version: 03/17/2022 Date Data Arrived at EDR: 03/18/2022 Date Made Active in Reports: 06/08/2022

Number of Days to Update: 82

Source: Calveras County Environmental Health

Telephone: 209-754-6399 Last EDR Contact: 06/14/2022

Next Scheduled EDR Contact: 10/03/2022 Data Release Frequency: Quarterly

#### COLUSA COUNTY:

CUPA COLUSA: CUPA Facility List

Cupa facility list.

Date of Government Version: 04/06/2020 Date Data Arrived at EDR: 04/23/2020 Date Made Active in Reports: 07/10/2020

Number of Days to Update: 78

Source: Health & Human Services Telephone: 530-458-0396 Last EDR Contact: 04/28/2022

Next Scheduled EDR Contact: 08/15/2022 Data Release Frequency: Semi-Annually

### CONTRA COSTA COUNTY:

SL CONTRA COSTA: Site List

List includes sites from the underground tank, hazardous waste generator and business plan/2185 programs.

Date of Government Version: 04/21/2022 Date Data Arrived at EDR: 04/22/2022 Date Made Active in Reports: 07/12/2022

Number of Days to Update: 81

Source: Contra Costa Health Services Department

Telephone: 925-646-2286 Last EDR Contact: 04/21/2022

Next Scheduled EDR Contact: 08/08/2022 Data Release Frequency: Semi-Annually

# DEL NORTE COUNTY:

CUPA DEL NORTE: CUPA Facility List

Cupa Facility list

Date of Government Version: 01/10/2022 Date Data Arrived at EDR: 01/26/2022 Date Made Active in Reports: 04/14/2022

Number of Days to Update: 78

Source: Del Norte County Environmental Health Division

Telephone: 707-465-0426 Last EDR Contact: 05/04/2022

Next Scheduled EDR Contact: 08/08/2022

Data Release Frequency: Varies

#### EL DORADO COUNTY:

CUPA EL DORADO: CUPA Facility List

CUPA facility list.

Date of Government Version: 02/16/2022 Date Data Arrived at EDR: 02/17/2022 Date Made Active in Reports: 05/10/2022

Number of Days to Update: 82

Source: El Dorado County Environmental Management Department

Telephone: 530-621-6623 Last EDR Contact: 06/14/2022

Next Scheduled EDR Contact: 08/08/2022

Data Release Frequency: Varies

#### FRESNO COUNTY:

CUPA FRESNO: CUPA Resources List

Certified Unified Program Agency. CUPA's are responsible for implementing a unified hazardous materials and hazardous waste management regulatory program. The agency provides oversight of businesses that deal with hazardous materials, operate underground storage tanks or aboveground storage tanks.

Date of Government Version: 06/28/2021 Date Data Arrived at EDR: 12/21/2021 Date Made Active in Reports: 03/03/2022

Number of Days to Update: 72

Source: Dept. of Community Health Telephone: 559-445-3271 Last EDR Contact: 07/01/2022

Next Scheduled EDR Contact: 10/10/2022 Data Release Frequency: Semi-Annually

### GLENN COUNTY:

CUPA GLENN: CUPA Facility List

Cupa facility list

Date of Government Version: 01/22/2018 Date Data Arrived at EDR: 01/24/2018 Date Made Active in Reports: 03/14/2018

Number of Days to Update: 49

Source: Glenn County Air Pollution Control District

Telephone: 830-934-6500 Last EDR Contact: 07/12/2022

Next Scheduled EDR Contact: 10/31/2022 Data Release Frequency: No Update Planned

### **HUMBOLDT COUNTY:**

CUPA HUMBOLDT: CUPA Facility List

CUPA facility list.

Date of Government Version: 08/12/2021 Date Data Arrived at EDR: 08/12/2021 Date Made Active in Reports: 11/08/2021

Number of Days to Update: 88

Source: Humboldt County Environmental Health

Telephone: N/A

Last EDR Contact: 05/12/2022

Next Scheduled EDR Contact: 08/29/2022 Data Release Frequency: Semi-Annually

#### IMPERIAL COUNTY:

CUPA IMPERIAL: CUPA Facility List

Cupa facility list.

Date of Government Version: 04/18/2022 Date Data Arrived at EDR: 04/19/2022 Date Made Active in Reports: 07/12/2022

Number of Days to Update: 84

Source: San Diego Border Field Office

Telephone: 760-339-2777 Last EDR Contact: 07/13/2022

Next Scheduled EDR Contact: 10/31/2022 Data Release Frequency: Varies

#### INYO COUNTY:

CUPA INYO: CUPA Facility List

Cupa facility list.

Date of Government Version: 04/02/2018 Date Data Arrived at EDR: 04/03/2018 Date Made Active in Reports: 06/14/2018

Number of Days to Update: 72

Source: Inyo County Environmental Health Services

Telephone: 760-878-0238 Last EDR Contact: 05/12/2022

Next Scheduled EDR Contact: 08/29/2022

Data Release Frequency: Varies

#### KERN COUNTY:

CUPA KERN: CUPA Facility List

A listing of sites included in the Kern County Hazardous Material Business Plan.

Date of Government Version: 02/10/2022 Date Data Arrived at EDR: 02/11/2022 Date Made Active in Reports: 05/04/2022

Number of Days to Update: 82

Source: Kern County Public Health Telephone: 661-321-3000 Last EDR Contact: 04/28/2022

Next Scheduled EDR Contact: 08/15/2022 Data Release Frequency: Varies

UST KERN: Underground Storage Tank Sites & Tank Listing

Kern County Sites and Tanks Listing.

Date of Government Version: 02/10/2022 Date Data Arrived at EDR: 02/11/2022 Date Made Active in Reports: 05/04/2022

Number of Days to Update: 82

Source: Kern County Environment Health Services Department

Telephone: 661-862-8700 Last EDR Contact: 04/28/2022

Next Scheduled EDR Contact: 08/15/2022 Data Release Frequency: Quarterly

### KINGS COUNTY:

CUPA KINGS: CUPA Facility List

A listing of sites included in the county's Certified Unified Program Agency database. California's Secretary for Environmental Protection established the unified hazardous materials and hazardous waste regulatory program as required by chapter 6.11 of the California Health and Safety Code. The Unified Program consolidates the administration, permits, inspections, and enforcement activities.

Date of Government Version: 12/03/2020 Date Data Arrived at EDR: 01/26/2021 Date Made Active in Reports: 04/14/2021

Number of Days to Update: 78

Source: Kings County Department of Public Health

Telephone: 559-584-1411 Last EDR Contact: 05/25/2022

Next Scheduled EDR Contact: 08/29/2022

Data Release Frequency: Varies

# LAKE COUNTY:

CUPA LAKE: CUPA Facility List

Cupa facility list

Date of Government Version: 02/10/2022 Date Data Arrived at EDR: 02/11/2022 Date Made Active in Reports: 05/04/2022

Number of Days to Update: 82

Source: Lake County Environmental Health

Telephone: 707-263-1164 Last EDR Contact: 07/07/2022

Next Scheduled EDR Contact: 10/24/2022 Data Release Frequency: Varies

LASSEN COUNTY:

CUPA LASSEN: CUPA Facility List

Cupa facility list

Date of Government Version: 07/31/2020 Date Data Arrived at EDR: 08/21/2020 Date Made Active in Reports: 11/09/2020

Number of Days to Update: 80

Source: Lassen County Environmental Health

Telephone: 530-251-8528 Last EDR Contact: 07/12/2022

Next Scheduled EDR Contact: 10/31/2022

Data Release Frequency: Varies

LOS ANGELES COUNTY:

AOCONCERN: Key Areas of Concerns in Los Angeles County

San Gabriel Valley areas where VOC contamination is at or above the MCL as designated by region 9 EPA office. Date of Government Version: 3/30/2009 Exide Site area is a cleanup plan of lead-impacted soil surrounding the former

Exide Facility as designated by the DTSC. Date of Government Version: 7/17/2017

Date of Government Version: 03/30/2009 Date Data Arrived at EDR: 03/31/2009 Date Made Active in Reports: 10/23/2009

Number of Days to Update: 206

Source: N/A Telephone: N/A

Last EDR Contact: 06/09/2022

Next Scheduled EDR Contact: 09/26/2022 Data Release Frequency: No Update Planned

HMS LOS ANGELES: HMS: Street Number List

Industrial Waste and Underground Storage Tank Sites.

Date of Government Version: 04/04/2022 Date Data Arrived at EDR: 04/05/2022 Date Made Active in Reports: 04/13/2022

Number of Days to Update: 8

Source: Department of Public Works

Telephone: 626-458-3517 Last EDR Contact: 06/29/2022

Next Scheduled EDR Contact: 10/17/2022 Data Release Frequency: Semi-Annually

LF LOS ANGELES: List of Solid Waste Facilities Solid Waste Facilities in Los Angeles County.

> Date of Government Version: 04/11/2022 Date Data Arrived at EDR: 04/12/2022 Date Made Active in Reports: 07/05/2022

Number of Days to Update: 84

Source: La County Department of Public Works

Telephone: 818-458-5185 Last EDR Contact: 07/11/2022

Next Scheduled EDR Contact: 10/24/2022

Data Release Frequency: Varies

LF LOS ANGELES CITY: City of Los Angeles Landfills

Landfills owned and maintained by the City of Los Angeles.

Date of Government Version: 01/01/2022 Date Data Arrived at EDR: 01/21/2022 Date Made Active in Reports: 04/11/2022

Number of Days to Update: 80

Source: Engineering & Construction Division

Telephone: 213-473-7869 Last EDR Contact: 07/06/2022

Next Scheduled EDR Contact: 10/24/2022

Data Release Frequency: Varies

#### LOS ANGELES AST: Active & Inactive AST Inventory

A listing of active & inactive above ground petroleum storage tank site locations, located in the City of Los Angeles.

Date of Government Version: 06/01/2019 Date Data Arrived at EDR: 06/25/2019 Date Made Active in Reports: 08/22/2019

Number of Days to Update: 58

Source: Los Angeles Fire Department

Telephone: 213-978-3800 Last EDR Contact: 06/14/2022

Next Scheduled EDR Contact: 10/03/2022 Data Release Frequency: Varies

#### LOS ANGELES CO LF METHANE: Methane Producing Landfills

This data was created on April 30, 2012 to represent known disposal sites in Los Angeles County that may produce and emanate methane gas. The shapefile contains disposal sites within Los Angeles County that once accepted degradable refuse material. Information used to create this data was extracted from a landfill survey performed by County Engineers (Major Waste System Map, 1973) as well as historical records from CalRecycle, Regional Water Quality Control Board, and Los Angeles County Department of Public Health

Date of Government Version: 01/10/2022 Date Data Arrived at EDR: 01/12/2022 Date Made Active in Reports: 04/04/2022

Number of Days to Update: 82

Source: Los Angeles County Department of Public Works

Telephone: 626-458-6973 Last EDR Contact: 07/06/2022

Next Scheduled EDR Contact: 10/24/2022 Data Release Frequency: No Update Planned

### LOS ANGELES HM: Active & Inactive Hazardous Materials Inventory

A listing of active & inactive hazardous materials facility locations, located in the City of Los Angeles.

Date of Government Version: 01/13/2022 Date Data Arrived at EDR: 03/21/2022 Date Made Active in Reports: 06/15/2022

Number of Days to Update: 86

Source: Los Angeles Fire Department

Telephone: 213-978-3800 Last EDR Contact: 06/24/2022

Next Scheduled EDR Contact: 10/03/2022 Data Release Frequency: Varies

### LOS ANGELES UST: Active & Inactive UST Inventory

A listing of active & inactive underground storage tank site locations and underground storage tank historical sites, located in the City of Los Angeles.

Date of Government Version: 01/13/2022 Date Data Arrived at EDR: 03/21/2022 Date Made Active in Reports: 06/15/2022

Number of Days to Update: 86

Source: Los Angeles Fire Department

Telephone: 213-978-3800 Last EDR Contact: 06/24/2022

Next Scheduled EDR Contact: 10/03/2022

Data Release Frequency: Varies

### SITE MIT LOS ANGELES: Site Mitigation List

Industrial sites that have had some sort of spill or complaint.

Date of Government Version: 05/26/2021 Date Data Arrived at EDR: 07/09/2021 Date Made Active in Reports: 09/29/2021

Number of Days to Update: 82

Source: Community Health Services

Telephone: 323-890-7806 Last EDR Contact: 04/14/2022

Next Scheduled EDR Contact: 07/25/2022 Data Release Frequency: Annually

### UST EL SEGUNDO: City of El Segundo Underground Storage Tank

Underground storage tank sites located in El Segundo city.

Date of Government Version: 01/21/2017 Date Data Arrived at EDR: 04/19/2017 Date Made Active in Reports: 05/10/2017

Number of Days to Update: 21

Source: City of El Segundo Fire Department

Telephone: 310-524-2236 Last EDR Contact: 07/06/2022

Next Scheduled EDR Contact: 10/24/2022 Data Release Frequency: No Update Planned

UST LONG BEACH: City of Long Beach Underground Storage Tank
Underground storage tank sites located in the city of Long Beach.

Date of Government Version: 04/22/2019 Date Data Arrived at EDR: 04/23/2019 Date Made Active in Reports: 06/27/2019

Number of Days to Update: 65

Source: City of Long Beach Fire Department

Telephone: 562-570-2563 Last EDR Contact: 07/12/2022

Next Scheduled EDR Contact: 10/31/2022 Data Release Frequency: Varies

UST TORRANCE: City of Torrance Underground Storage Tank
Underground storage tank sites located in the city of Torrance.

Date of Government Version: 04/20/2022 Date Data Arrived at EDR: 04/21/2022 Date Made Active in Reports: 07/12/2022

Number of Days to Update: 82

Source: City of Torrance Fire Department

Telephone: 310-618-2973 Last EDR Contact: 07/13/2022

Next Scheduled EDR Contact: 10/31/2022 Data Release Frequency: Semi-Annually

#### MADERA COUNTY:

CUPA MADERA: CUPA Facility List

A listing of sites included in the county's Certified Unified Program Agency database. California's Secretary for Environmental Protection established the unified hazardous materials and hazardous waste regulatory program as required by chapter 6.11 of the California Health and Safety Code. The Unified Program consolidates the administration, permits, inspections, and enforcement activities.

Date of Government Version: 08/10/2020 Date Data Arrived at EDR: 08/12/2020 Date Made Active in Reports: 10/23/2020

Number of Days to Update: 72

Source: Madera County Environmental Health

Telephone: 559-675-7823 Last EDR Contact: 05/12/2022

Next Scheduled EDR Contact: 08/29/2022

Data Release Frequency: Varies

#### MARIN COUNTY:

UST MARIN: Underground Storage Tank Sites Currently permitted USTs in Marin County.

> Date of Government Version: 09/26/2018 Date Data Arrived at EDR: 10/04/2018 Date Made Active in Reports: 11/02/2018

Number of Days to Update: 29

Source: Public Works Department Waste Management

Telephone: 415-473-6647 Last EDR Contact: 06/22/2022

Next Scheduled EDR Contact: 10/10/2022 Data Release Frequency: Semi-Annually

### MENDOCINO COUNTY:

UST MENDOCINO: Mendocino County UST Database

A listing of underground storage tank locations in Mendocino County.

Date of Government Version: 09/22/2021 Date Data Arrived at EDR: 11/18/2021 Date Made Active in Reports: 11/22/2021

Number of Days to Update: 4

Source: Department of Public Health

Telephone: 707-463-4466 Last EDR Contact: 05/19/2022

Next Scheduled EDR Contact: 09/05/2022 Data Release Frequency: Annually

# MERCED COUNTY:

CUPA MERCED: CUPA Facility List

CUPA facility list.

Date of Government Version: 02/15/2022 Date Data Arrived at EDR: 02/17/2022 Date Made Active in Reports: 05/11/2022

Number of Days to Update: 83

Source: Merced County Environmental Health

Telephone: 209-381-1094 Last EDR Contact: 07/07/2022

Next Scheduled EDR Contact: 08/29/2022

Data Release Frequency: Varies

#### MONO COUNTY:

CUPA MONO: CUPA Facility List

**CUPA Facility List** 

Date of Government Version: 02/22/2021 Date Data Arrived at EDR: 03/02/2021 Date Made Active in Reports: 05/19/2021

Number of Days to Update: 78

Source: Mono County Health Department

Telephone: 760-932-5580 Last EDR Contact: 05/19/2022

Next Scheduled EDR Contact: 09/05/2022

Data Release Frequency: Varies

#### MONTEREY COUNTY:

CUPA MONTEREY: CUPA Facility Listing

CUPA Program listing from the Environmental Health Division.

Date of Government Version: 10/04/2021 Date Data Arrived at EDR: 10/06/2021 Date Made Active in Reports: 12/29/2021

Number of Days to Update: 84

Source: Monterey County Health Department

Telephone: 831-796-1297 Last EDR Contact: 07/07/2022

Next Scheduled EDR Contact: 10/10/2022

Data Release Frequency: Varies

#### NAPA COUNTY:

LUST NAPA: Sites With Reported Contamination

A listing of leaking underground storage tank sites located in Napa county.

Date of Government Version: 01/09/2017 Date Data Arrived at EDR: 01/11/2017 Date Made Active in Reports: 03/02/2017

Number of Days to Update: 50

Source: Napa County Department of Environmental Management

Telephone: 707-253-4269 Last EDR Contact: 05/19/2022

Next Scheduled EDR Contact: 09/05/2022 Data Release Frequency: No Update Planned

UST NAPA: Closed and Operating Underground Storage Tank Sites Underground storage tank sites located in Napa county.

Date of Government Version: 09/05/2019

Date Data Arrived at EDR: 09/09/2019 Date Made Active in Reports: 10/31/2019

Number of Days to Update: 52

Source: Napa County Department of Environmental Management

Telephone: 707-253-4269 Last EDR Contact: 05/19/2022

Next Scheduled EDR Contact: 09/05/2022 Data Release Frequency: No Update Planned

### **NEVADA COUNTY:**

CUPA NEVADA: CUPA Facility List CUPA facility list.

Date of Government Version: 01/25/2022 Date Data Arrived at EDR: 01/26/2022 Date Made Active in Reports: 04/14/2022

Number of Days to Update: 78

Source: Community Development Agency

Telephone: 530-265-1467 Last EDR Contact: 04/21/2022

Next Scheduled EDR Contact: 08/08/2022 Data Release Frequency: Varies

#### **ORANGE COUNTY:**

IND\_SITE ORANGE: List of Industrial Site Cleanups

Petroleum and non-petroleum spills.

Date of Government Version: 01/14/2022 Date Data Arrived at EDR: 02/03/2022 Date Made Active in Reports: 04/14/2022

Number of Days to Update: 70

Source: Health Care Agency Telephone: 714-834-3446 Last EDR Contact: 05/02/2022

Next Scheduled EDR Contact: 08/15/2022 Data Release Frequency: Annually

LUST ORANGE: List of Underground Storage Tank Cleanups Orange County Underground Storage Tank Cleanups (LUST).

Date of Government Version: 01/14/2022 Date Data Arrived at EDR: 02/04/2022 Date Made Active in Reports: 05/02/2022

Number of Days to Update: 87

Source: Health Care Agency Telephone: 714-834-3446 Last EDR Contact: 05/02/2022

Next Scheduled EDR Contact: 08/15/2022 Data Release Frequency: Quarterly

UST ORANGE: List of Underground Storage Tank Facilities
Orange County Underground Storage Tank Facilities (UST).

Date of Government Version: 01/14/2022 Date Data Arrived at EDR: 02/01/2022 Date Made Active in Reports: 04/18/2022

Number of Days to Update: 76

Source: Health Care Agency Telephone: 714-834-3446 Last EDR Contact: 05/03/2022

Next Scheduled EDR Contact: 08/15/2022 Data Release Frequency: Quarterly

### PLACER COUNTY:

MS PLACER: Master List of Facilities

List includes aboveground tanks, underground tanks and cleanup sites.

Date of Government Version: 05/25/2022 Date Data Arrived at EDR: 05/26/2022 Date Made Active in Reports: 06/01/2022

Number of Days to Update: 6

Source: Placer County Health and Human Services

Telephone: 530-745-2363 Last EDR Contact: 05/25/2022

Next Scheduled EDR Contact: 09/12/2022 Data Release Frequency: Semi-Annually

#### PLUMAS COUNTY:

CUPA PLUMAS: CUPA Facility List

Plumas County CUPA Program facilities.

Date of Government Version: 03/31/2019 Date Data Arrived at EDR: 04/23/2019 Date Made Active in Reports: 06/26/2019

Number of Days to Update: 64

Source: Plumas County Environmental Health

Telephone: 530-283-6355 Last EDR Contact: 07/12/2022

Next Scheduled EDR Contact: 10/31/2022

Data Release Frequency: Varies

#### RIVERSIDE COUNTY:

LUST RIVERSIDE: Listing of Underground Tank Cleanup Sites

Riverside County Underground Storage Tank Cleanup Sites (LUST).

Date of Government Version: 03/31/2022 Date Data Arrived at EDR: 03/31/2022 Date Made Active in Reports: 04/08/2022

Number of Days to Update: 8

Source: Department of Environmental Health

Telephone: 951-358-5055 Last EDR Contact: 06/09/2022

Next Scheduled EDR Contact: 09/26/2022 Data Release Frequency: Quarterly

UST RIVERSIDE: Underground Storage Tank Tank List

Underground storage tank sites located in Riverside county.

Date of Government Version: 03/31/2022 Date Data Arrived at EDR: 03/31/2022 Date Made Active in Reports: 04/08/2022

Number of Days to Update: 8

Source: Department of Environmental Health

Telephone: 951-358-5055 Last EDR Contact: 06/09/2022

Next Scheduled EDR Contact: 09/26/2022 Data Release Frequency: Quarterly

#### SACRAMENTO COUNTY:

CS SACRAMENTO: Toxic Site Clean-Up List

List of sites where unauthorized releases of potentially hazardous materials have occurred.

Date of Government Version: 06/18/2021 Date Data Arrived at EDR: 09/28/2021 Date Made Active in Reports: 12/14/2021

Number of Days to Update: 77

Source: Sacramento County Environmental Management

Telephone: 916-875-8406 Last EDR Contact: 06/30/2022

Next Scheduled EDR Contact: 10/10/2022 Data Release Frequency: Quarterly

ML SACRAMENTO: Master Hazardous Materials Facility List

Any business that has hazardous materials on site - hazardous material storage sites, underground storage tanks, waste generators.

Date of Government Version: 05/04/2022 Date Data Arrived at EDR: 06/30/2022 Date Made Active in Reports: 07/05/2022

Number of Days to Update: 5

Source: Sacramento County Environmental Management

Telephone: 916-875-8406 Last EDR Contact: 06/30/2022

Next Scheduled EDR Contact: 10/10/2022 Data Release Frequency: Quarterly

### SAN BENITO COUNTY:

CUPA SAN BENITO: CUPA Facility List

Cupa facility list

Date of Government Version: 04/29/2022 Date Data Arrived at EDR: 04/29/2022 Date Made Active in Reports: 05/05/2022

Number of Days to Update: 6

Source: San Benito County Environmental Health

Telephone: N/A

Last EDR Contact: 04/28/2022

Next Scheduled EDR Contact: 08/15/2022 Data Release Frequency: Varies

#### SAN BERNARDINO COUNTY:

PERMITS SAN BERNARDINO: Hazardous Material Permits

This listing includes underground storage tanks, medical waste handlers/generators, hazardous materials handlers, hazardous waste generators, and waste oil generators/handlers.

Date of Government Version: 05/12/2022 Date Data Arrived at EDR: 05/12/2022 Date Made Active in Reports: 05/18/2022

Number of Days to Update: 6

Source: San Bernardino County Fire Department Hazardous Materials Division

Telephone: 909-387-3041 Last EDR Contact: 04/28/2022

Next Scheduled EDR Contact: 08/15/2022 Data Release Frequency: Quarterly

#### SAN DIEGO COUNTY:

#### HMMD SAN DIEGO: Hazardous Materials Management Division Database

The database includes: HE58 - This report contains the business name, site address, business phone number, establishment 'H' permit number, type of permit, and the business status. HE17 - In addition to providing the same information provided in the HE58 listing, HE17 provides inspection dates, violations received by the establishment, hazardous waste generated, the quantity, method of storage, treatment/disposal of waste and the hauler, and information on underground storage tanks. Unauthorized Release List - Includes a summary of environmental contamination cases in San Diego County (underground tank cases, non-tank cases, groundwater contamination, and soil contamination are included.)

Date of Government Version: 02/28/2022 Date Data Arrived at EDR: 02/28/2022 Date Made Active in Reports: 05/25/2022

Number of Days to Update: 86

Source: Hazardous Materials Management Division

Telephone: 619-338-2268 Last EDR Contact: 05/31/2022

Next Scheduled EDR Contact: 09/12/2022 Data Release Frequency: Quarterly

LF SAN DIEGO: Solid Waste Facilities

San Diego County Solid Waste Facilities.

Date of Government Version: 10/27/2021 Date Data Arrived at EDR: 03/04/2022 Date Made Active in Reports: 05/31/2022

Number of Days to Update: 88

Source: Department of Health Services

Telephone: 619-338-2209 Last EDR Contact: 07/12/2022

Next Scheduled EDR Contact: 10/31/2022 Data Release Frequency: Varies

### SAN DIEGO CO LOP: Local Oversight Program Listing

A listing of all LOP release sites that are or were under the County of San Diego's jurisdiction. Included are closed or transferred cases, open cases, and cases that did not have a case type indicated. The cases without a case type are mostly complaints; however, some of them could be LOP cases.

Date of Government Version: 07/22/2021 Date Data Arrived at EDR: 10/19/2021 Date Made Active in Reports: 01/13/2022

Number of Days to Update: 86

Source: Department of Environmental Health

Telephone: 858-505-6874 Last EDR Contact: 07/13/2022

Next Scheduled EDR Contact: 10/31/2022 Data Release Frequency: Varies

### SAN DIEGO CO SAM: Environmental Case Listing

The listing contains all underground tank release cases and projects pertaining to properties contaminated with hazardous substances that are actively under review by the Site Assessment and Mitigation Program.

Date of Government Version: 03/23/2010 Date Data Arrived at EDR: 06/15/2010 Date Made Active in Reports: 07/09/2010

Number of Days to Update: 24

Source: San Diego County Department of Environmental Health

Telephone: 619-338-2371 Last EDR Contact: 05/25/2022

Next Scheduled EDR Contact: 09/12/2022 Data Release Frequency: No Update Planned

### SAN FRANCISCO COUNTY:

CUPA SAN FRANCISCO CO: CUPA Facility Listing Cupa facilities

Date of Government Version: 02/03/2022 Date Data Arrived at EDR: 02/04/2022 Date Made Active in Reports: 02/11/2022

Number of Days to Update: 7

Source: San Francisco County Department of Environmental Health

Telephone: 415-252-3896 Last EDR Contact: 04/28/2022

Next Scheduled EDR Contact: 08/15/2022 Data Release Frequency: Varies

LUST SAN FRANCISCO: Local Oversite Facilities

A listing of leaking underground storage tank sites located in San Francisco county.

Date of Government Version: 09/19/2008 Date Data Arrived at EDR: 09/19/2008 Date Made Active in Reports: 09/29/2008

Number of Days to Update: 10

Source: Department Of Public Health San Francisco County

Telephone: 415-252-3920 Last EDR Contact: 04/28/2022

Next Scheduled EDR Contact: 08/15/2022 Data Release Frequency: No Update Planned

UST SAN FRANCISCO: Underground Storage Tank Information
Underground storage tank sites located in San Francisco county.

Date of Government Version: 02/03/2022 Date Data Arrived at EDR: 02/04/2022 Date Made Active in Reports: 05/02/2022

Number of Days to Update: 87

Source: Department of Public Health

Telephone: 415-252-3920 Last EDR Contact: 04/28/2022

Next Scheduled EDR Contact: 08/15/2022 Data Release Frequency: Quarterly

#### SAN FRANCISO COUNTY:

SAN FRANCISCO MAHER: Maher Ordinance Property Listing

a listing of properties that fall within a Maher Ordinance, for all of San Francisco

Date of Government Version: 01/18/2022 Date Data Arrived at EDR: 01/20/2022 Date Made Active in Reports: 04/27/2022

Number of Days to Update: 97

Source: San Francisco Planning Telephone: 628-652-7483 Last EDR Contact: 07/05/2022

Next Scheduled EDR Contact: 10/31/2022 Data Release Frequency: Varies

### SAN JOAQUIN COUNTY:

UST SAN JOAQUIN: San Joaquin Co. UST

A listing of underground storage tank locations in San Joaquin county.

Date of Government Version: 06/22/2018 Date Data Arrived at EDR: 06/26/2018 Date Made Active in Reports: 07/11/2018

Number of Days to Update: 15

Source: Environmental Health Department

Telephone: N/A

Last EDR Contact: 06/09/2022

Next Scheduled EDR Contact: 09/26/2022 Data Release Frequency: Semi-Annually

#### SAN LUIS OBISPO COUNTY:

CUPA SAN LUIS OBISPO: CUPA Facility List

Cupa Facility List.

Date of Government Version: 02/15/2022 Date Data Arrived at EDR: 02/16/2022 Date Made Active in Reports: 05/13/2022

Number of Days to Update: 86

Source: San Luis Obispo County Public Health Department

Telephone: 805-781-5596 Last EDR Contact: 05/12/2022

Next Scheduled EDR Contact: 08/29/2022 Data Release Frequency: Varies

SAN MATEO COUNTY:

BI SAN MATEO: Business Inventory

List includes Hazardous Materials Business Plan, hazardous waste generators, and underground storage tanks.

Date of Government Version: 02/20/2020 Date Data Arrived at EDR: 02/20/2020 Date Made Active in Reports: 04/24/2020

Number of Days to Update: 64

Source: San Mateo County Environmental Health Services Division

Telephone: 650-363-1921 Last EDR Contact: 06/10/2022

Next Scheduled EDR Contact: 09/19/2022 Data Release Frequency: Annually

LUST SAN MATEO: Fuel Leak List

A listing of leaking underground storage tank sites located in San Mateo county.

Date of Government Version: 03/29/2019 Date Data Arrived at EDR: 03/29/2019 Date Made Active in Reports: 05/29/2019

Number of Days to Update: 61

Source: San Mateo County Environmental Health Services Division

Telephone: 650-363-1921 Last EDR Contact: 06/02/2022

Next Scheduled EDR Contact: 09/19/2022 Data Release Frequency: Semi-Annually

SANTA BARBARA COUNTY:

CUPA SANTA BARBARA: CUPA Facility Listing

CUPA Program Listing from the Environmental Health Services division.

Date of Government Version: 09/08/2011 Date Data Arrived at EDR: 09/09/2011 Date Made Active in Reports: 10/07/2011

Number of Days to Update: 28

Source: Santa Barbara County Public Health Department

Telephone: 805-686-8167 Last EDR Contact: 05/12/2022

Next Scheduled EDR Contact: 08/29/2022 Data Release Frequency: No Update Planned

SANTA CLARA COUNTY:

CUPA SANTA CLARA: Cupa Facility List

Cupa facility list

Date of Government Version: 02/14/2022 Date Data Arrived at EDR: 02/16/2022 Date Made Active in Reports: 05/12/2022

Number of Days to Update: 85

Source: Department of Environmental Health

Telephone: 408-918-1973 Last EDR Contact: 05/12/2022

Next Scheduled EDR Contact: 08/29/2022

Data Release Frequency: Varies

HIST LUST SANTA CLARA: HIST LUST - Fuel Leak Site Activity Report

A listing of open and closed leaking underground storage tanks. This listing is no longer updated by the county.

Leaking underground storage tanks are now handled by the Department of Environmental Health.

Date of Government Version: 03/29/2005 Date Data Arrived at EDR: 03/30/2005 Date Made Active in Reports: 04/21/2005

Number of Days to Update: 22

Source: Santa Clara Valley Water District

Telephone: 408-265-2600 Last EDR Contact: 03/23/2009

Next Scheduled EDR Contact: 06/22/2009 Data Release Frequency: No Update Planned

LUST SANTA CLARA: LOP Listing

A listing of leaking underground storage tanks located in Santa Clara county.

Date of Government Version: 03/03/2014 Date Data Arrived at EDR: 03/05/2014 Date Made Active in Reports: 03/18/2014

Number of Days to Update: 13

Source: Department of Environmental Health

Telephone: 408-918-3417 Last EDR Contact: 05/19/2022

Next Scheduled EDR Contact: 09/05/2022 Data Release Frequency: No Update Planned

SAN JOSE HAZMAT: Hazardous Material Facilities

Hazardous material facilities, including underground storage tank sites.

Date of Government Version: 11/03/2020 Date Data Arrived at EDR: 11/05/2020 Date Made Active in Reports: 01/26/2021

Number of Days to Update: 82

Source: City of San Jose Fire Department

Telephone: 408-535-7694 Last EDR Contact: 04/28/2022

Next Scheduled EDR Contact: 08/15/2022 Data Release Frequency: Annually

#### SANTA CRUZ COUNTY:

CUPA SANTA CRUZ: CUPA Facility List CUPA facility listing.

> Date of Government Version: 01/21/2017 Date Data Arrived at EDR: 02/22/2017 Date Made Active in Reports: 05/23/2017

Number of Days to Update: 90

Source: Santa Cruz County Environmental Health

Telephone: 831-464-2761 Last EDR Contact: 05/12/2022

Next Scheduled EDR Contact: 08/29/2022

Data Release Frequency: Varies

#### SHASTA COUNTY:

CUPA SHASTA: CUPA Facility List

Cupa Facility List.

Date of Government Version: 06/15/2017 Date Data Arrived at EDR: 06/19/2017 Date Made Active in Reports: 08/09/2017

Number of Days to Update: 51

Source: Shasta County Department of Resource Management

Telephone: 530-225-5789 Last EDR Contact: 05/12/2022

Next Scheduled EDR Contact: 08/29/2022

Data Release Frequency: Varies

#### SOLANO COUNTY:

LUST SOLANO: Leaking Underground Storage Tanks

A listing of leaking underground storage tank sites located in Solano county.

Date of Government Version: 06/04/2019 Date Data Arrived at EDR: 06/06/2019 Date Made Active in Reports: 08/13/2019

Number of Days to Update: 68

Source: Solano County Department of Environmental Management

Telephone: 707-784-6770 Last EDR Contact: 05/25/2022

Next Scheduled EDR Contact: 09/12/2022 Data Release Frequency: Quarterly

UST SOLANO: Underground Storage Tanks

Underground storage tank sites located in Solano county.

Date of Government Version: 09/15/2021 Date Data Arrived at EDR: 09/16/2021 Date Made Active in Reports: 12/09/2021

Number of Days to Update: 84

Source: Solano County Department of Environmental Management

Telephone: 707-784-6770 Last EDR Contact: 05/25/2022

Next Scheduled EDR Contact: 09/12/2022 Data Release Frequency: Quarterly

### SONOMA COUNTY:

CUPA SONOMA: Cupa Facility List

Cupa Facility list

Date of Government Version: 07/02/2021 Date Data Arrived at EDR: 07/06/2021 Date Made Active in Reports: 07/14/2021

Number of Days to Update: 8

Source: County of Sonoma Fire & Emergency Services Department

Telephone: 707-565-1174 Last EDR Contact: 06/14/2022

Next Scheduled EDR Contact: 10/03/2022 Data Release Frequency: Varies

LUST SONOMA: Leaking Underground Storage Tank Sites

A listing of leaking underground storage tank sites located in Sonoma county.

Date of Government Version: 06/30/2021 Date Data Arrived at EDR: 06/30/2021 Date Made Active in Reports: 09/24/2021

Number of Days to Update: 86

Source: Department of Health Services

Telephone: 707-565-6565 Last EDR Contact: 06/14/2022

Next Scheduled EDR Contact: 10/04/2021 Data Release Frequency: Quarterly

#### STANISLAUS COUNTY:

CUPA STANISLAUS: CUPA Facility List

Cupa facility list

Date of Government Version: 02/08/2022 Date Data Arrived at EDR: 02/10/2022 Date Made Active in Reports: 05/04/2022

Number of Days to Update: 83

Source: Stanislaus County Department of Ennvironmental Protection

Telephone: 209-525-6751 Last EDR Contact: 07/11/2022

Next Scheduled EDR Contact: 10/24/2022

Data Release Frequency: Varies

#### SUTTER COUNTY:

UST SUTTER: Underground Storage Tanks

Underground storage tank sites located in Sutter county.

Date of Government Version: 11/23/2021 Date Data Arrived at EDR: 11/29/2021 Date Made Active in Reports: 02/11/2022

Number of Days to Update: 74

Source: Sutter County Environmental Health Services

Telephone: 530-822-7500 Last EDR Contact: 05/25/2022

Next Scheduled EDR Contact: 09/12/2022 Data Release Frequency: Semi-Annually

### TEHAMA COUNTY:

CUPA TEHAMA: CUPA Facility List

Cupa facilities

Date of Government Version: 01/13/2021 Date Data Arrived at EDR: 01/14/2021 Date Made Active in Reports: 04/06/2021

Number of Days to Update: 82

Source: Tehama County Department of Environmental Health

Telephone: 530-527-8020 Last EDR Contact: 04/28/2022

Next Scheduled EDR Contact: 08/15/2022 Data Release Frequency: Varies

### TRINITY COUNTY:

CUPA TRINITY: CUPA Facility List

Cupa facility list

Date of Government Version: 04/18/2022 Date Data Arrived at EDR: 04/19/2022 Date Made Active in Reports: 07/12/2022

Number of Days to Update: 84

Source: Department of Toxic Substances Control

Telephone: 760-352-0381 Last EDR Contact: 07/13/2022

Next Scheduled EDR Contact: 10/31/2022

Data Release Frequency: Varies

### TULARE COUNTY:

CUPA TULARE: CUPA Facility List Cupa program facilities

Date of Government Version: 04/26/2021 Date Data Arrived at EDR: 04/28/2021 Date Made Active in Reports: 07/13/2021

Number of Days to Update: 76

Source: Tulare County Environmental Health Services Division

Telephone: 559-624-7400 Last EDR Contact: 07/12/2022

Next Scheduled EDR Contact: 08/15/2022

Data Release Frequency: Varies

#### TUOLUMNE COUNTY:

CUPA TUOLUMNE: CUPA Facility List

Cupa facility list

Date of Government Version: 04/23/2018 Date Data Arrived at EDR: 04/25/2018 Date Made Active in Reports: 06/25/2018

Number of Days to Update: 61

Source: Divison of Environmental Health

Telephone: 209-533-5633 Last EDR Contact: 07/12/2022

Next Scheduled EDR Contact: 10/31/2022 Data Release Frequency: Varies

#### **VENTURA COUNTY:**

BWT VENTURA: Business Plan, Hazardous Waste Producers, and Operating Underground Tanks

The BWT list indicates by site address whether the Environmental Health Division has Business Plan (B), Waste Producer (W), and/or Underground Tank (T) information.

Date of Government Version: 12/27/2021 Date Data Arrived at EDR: 01/20/2022 Date Made Active in Reports: 04/08/2022

Number of Days to Update: 78

Source: Ventura County Environmental Health Division

Telephone: 805-654-2813 Last EDR Contact: 04/18/2022

Next Scheduled EDR Contact: 08/01/2022 Data Release Frequency: Quarterly

#### LF VENTURA: Inventory of Illegal Abandoned and Inactive Sites

Ventura County Inventory of Closed, Illegal Abandoned, and Inactive Sites.

Date of Government Version: 12/01/2011 Date Data Arrived at EDR: 12/01/2011 Date Made Active in Reports: 01/19/2012

Number of Days to Update: 49

Source: Environmental Health Division

Telephone: 805-654-2813 Last EDR Contact: 06/22/2022

Next Scheduled EDR Contact: 10/10/2022 Data Release Frequency: No Update Planned

### LUST VENTURA: Listing of Underground Tank Cleanup Sites

Ventura County Underground Storage Tank Cleanup Sites (LUST).

Date of Government Version: 05/29/2008 Date Data Arrived at EDR: 06/24/2008 Date Made Active in Reports: 07/31/2008

Number of Days to Update: 37

Source: Environmental Health Division

Telephone: 805-654-2813 Last EDR Contact: 05/04/2022

Next Scheduled EDR Contact: 08/22/2022 Data Release Frequency: No Update Planned

#### MED WASTE VENTURA: Medical Waste Program List

To protect public health and safety and the environment from potential exposure to disease causing agents, the Environmental Health Division Medical Waste Program regulates the generation, handling, storage, treatment and disposal of medical waste throughout the County.

Date of Government Version: 12/27/2021 Date Data Arrived at EDR: 01/20/2022 Date Made Active in Reports: 04/11/2022

Number of Days to Update: 81

Source: Ventura County Resource Management Agency

Telephone: 805-654-2813 Last EDR Contact: 04/18/2022

Next Scheduled EDR Contact: 08/01/2022 Data Release Frequency: Quarterly

UST VENTURA: Underground Tank Closed Sites List

Ventura County Operating Underground Storage Tank Sites (UST)/Underground Tank Closed Sites List.

Date of Government Version: 02/28/2022 Date Data Arrived at EDR: 03/08/2022 Date Made Active in Reports: 06/02/2022

Number of Days to Update: 86

Source: Environmental Health Division

Telephone: 805-654-2813 Last EDR Contact: 06/07/2022

Next Scheduled EDR Contact: 09/19/2022 Data Release Frequency: Quarterly

#### YOLO COUNTY:

UST YOLO: Underground Storage Tank Comprehensive Facility Report Underground storage tank sites located in Yolo county.

Date of Government Version: 03/24/2022 Date Data Arrived at EDR: 03/31/2022 Date Made Active in Reports: 06/27/2022

Number of Days to Update: 88

Source: Yolo County Department of Health

Telephone: 530-666-8646 Last EDR Contact: 06/22/2022

Next Scheduled EDR Contact: 10/10/2022 Data Release Frequency: Annually

#### YUBA COUNTY:

CUPA YUBA: CUPA Facility List

CUPA facility listing for Yuba County.

Date of Government Version: 01/26/2022 Date Data Arrived at EDR: 01/27/2022 Date Made Active in Reports: 04/14/2022

Number of Days to Update: 77

Source: Yuba County Environmental Health Department

Telephone: 530-749-7523 Last EDR Contact: 04/21/2022

Next Scheduled EDR Contact: 08/08/2022

Data Release Frequency: Varies

### OTHER DATABASE(S)

Depending on the geographic area covered by this report, the data provided in these specialty databases may or may not be complete. For example, the existence of wetlands information data in a specific report does not mean that all wetlands in the area covered by the report are included. Moreover, the absence of any reported wetlands information does not necessarily mean that wetlands do not exist in the area covered by the report.

CT MANIFEST: Hazardous Waste Manifest Data

Facility and manifest data. Manifest is a document that lists and tracks hazardous waste from the generator through transporters to a tsd facility.

Date of Government Version: 12/03/2021 Date Data Arrived at EDR: 02/11/2022 Date Made Active in Reports: 05/06/2022

Number of Days to Update: 84

Source: Department of Energy & Environmental Protection

Telephone: 860-424-3375 Last EDR Contact: 05/09/2022

Next Scheduled EDR Contact: 08/22/2022 Data Release Frequency: No Update Planned

NJ MANIFEST: Manifest Information

Hazardous waste manifest information.

Date of Government Version: 12/31/2018 Date Data Arrived at EDR: 04/10/2019 Date Made Active in Reports: 05/16/2019

Number of Days to Update: 36

Source: Department of Environmental Protection

Telephone: N/A

Last EDR Contact: 06/28/2022

Next Scheduled EDR Contact: 10/17/2022 Data Release Frequency: Annually

NY MANIFEST: Facility and Manifest Data

Manifest is a document that lists and tracks hazardous waste from the generator through transporters to a TSD

acility.

Date of Government Version: 01/01/2019 Date Data Arrived at EDR: 10/29/2021 Date Made Active in Reports: 01/19/2022

Number of Days to Update: 82

Source: Department of Environmental Conservation

Telephone: 518-402-8651 Last EDR Contact: 04/28/2022

Next Scheduled EDR Contact: 08/08/2022 Data Release Frequency: Quarterly

PA MANIFEST: Manifest Information

Hazardous waste manifest information.

Date of Government Version: 06/30/2018 Date Data Arrived at EDR: 07/19/2019 Date Made Active in Reports: 09/10/2019

Number of Days to Update: 53

Source: Department of Environmental Protection

Telephone: 717-783-8990 Last EDR Contact: 07/06/2022

Next Scheduled EDR Contact: 10/24/2022 Data Release Frequency: Annually

RI MANIFEST: Manifest information Hazardous waste manifest information

> Date of Government Version: 12/31/2020 Date Data Arrived at EDR: 11/30/2021 Date Made Active in Reports: 02/18/2022

Number of Days to Update: 80

Source: Department of Environmental Management

Telephone: 401-222-2797 Last EDR Contact: 05/16/2022

Next Scheduled EDR Contact: 08/29/2022 Data Release Frequency: Annually

WI MANIFEST: Manifest Information
Hazardous waste manifest information.

Date of Government Version: 05/31/2018 Date Data Arrived at EDR: 06/19/2019 Date Made Active in Reports: 09/03/2019

Number of Days to Update: 76

Source: Department of Natural Resources

Telephone: N/A

Last EDR Contact: 06/03/2022

Next Scheduled EDR Contact: 09/19/2022 Data Release Frequency: Annually

### Oil/Gas Pipelines

Source: Endeavor Business Media

Petroleum Bundle (Crude Oil, Refined Products, Petrochemicals, Gas Liquids (LPG/NGL), and Specialty Gases (Miscellaneous)) N = Natural Gas Bundle (Natural Gas, Gas Liquids (LPG/NGL), and Specialty Gases (Miscellaneous)). This map includes information copyrighted by Endeavor Business Media. This information is provided on a best effort basis and Endeavor Business Media does not guarantee its accuracy nor warrant its fitness for any particular purpose. Such information has been reprinted with the permission of Endeavor Business Media.

### Electric Power Transmission Line Data

Source: Endeavor Business Media

This map includes information copyrighted by Endeavor Business Media. This information is provided on a best effort basis and Endeavor Business Media does not guarantee its accuracy nor warrant its fitness for any particular purpose. Such information has been reprinted with the permission of Endeavor Business Media.

Sensitive Receptors: There are individuals deemed sensitive receptors due to their fragile immune systems and special sensitivity to environmental discharges. These sensitive receptors typically include the elderly, the sick, and children. While the location of all sensitive receptors cannot be determined, EDR indicates those buildings and facilities - schools, daycares, hospitals, medical centers, and nursing homes - where individuals who are sensitive receptors are likely to be located.

#### AHA Hospitals:

Source: American Hospital Association, Inc.

Telephone: 312-280-5991

The database includes a listing of hospitals based on the American Hospital Association's annual survey of hospitals.

Medical Centers: Provider of Services Listing

Source: Centers for Medicare & Medicaid Services

Telephone: 410-786-3000

A listing of hospitals with Medicare provider number, produced by Centers of Medicare & Medicaid Services,

a federal agency within the U.S. Department of Health and Human Services.

**Nursing Homes** 

Source: National Institutes of Health

Telephone: 301-594-6248

Information on Medicare and Medicaid certified nursing homes in the United States.

Public Schools

Source: National Center for Education Statistics

Telephone: 202-502-7300

The National Center for Education Statistics' primary database on elementary

and secondary public education in the United States. It is a comprehensive, annual, national statistical database of all public elementary and secondary schools and school districts, which contains data that are

comparable across all states.

Private Schools

Source: National Center for Education Statistics

Telephone: 202-502-7300

The National Center for Education Statistics' primary database on private school locations in the United States.

Daycare Centers: Licensed Facilities Source: Department of Social Services

Telephone: 916-657-4041

Flood Zone Data: This data was obtained from the Federal Emergency Management Agency (FEMA). It depicts 100-year and 500-year flood zones as defined by FEMA. It includes the National Flood Hazard Layer (NFHL) which incorporates Flood Insurance Rate Map (FIRM) data and Q3 data from FEMA in areas not covered by NFHL.

Source: FEMA

Telephone: 877-336-2627

Date of Government Version: 2003, 2015

NWI: National Wetlands Inventory. This data, available in select counties across the country, was obtained by EDR in 2002, 2005 and 2010 from the U.S. Fish and Wildlife Service.

State Wetlands Data: Wetland Inventory
Source: Department of Fish and Wildlife

Telephone: 916-445-0411

Current USGS 7.5 Minute Topographic Map Source: U.S. Geological Survey

### STREET AND ADDRESS INFORMATION

© 2015 TomTom North America, Inc. All rights reserved. This material is proprietary and the subject of copyright protection and other intellectual property rights owned by or licensed to Tele Atlas North America, Inc. The use of this material is subject to the terms of a license agreement. You will be held liable for any unauthorized copying or disclosure of this material.

### **GEOCHECK®-PHYSICAL SETTING SOURCE ADDENDUM**

#### **TARGET PROPERTY ADDRESS**

17001 UPLAND AVE 17001 UPLAND AVE FONTANA, CA 92335

#### **TARGET PROPERTY COORDINATES**

Latitude (North): 34.102359 - 34<sup>6</sup> '8.49" Longitude (West): 117.434004 - 117<sup>2</sup> 26' 2.41"

Universal Tranverse Mercator: Zone 11 UTM X (Meters): 459967.8 UTM Y (Meters): 3773395.8

Elevation: 1296 ft. above sea level

#### **USGS TOPOGRAPHIC MAP**

Target Property Map: 12015969 FONTANA, CA

Version Date: 2018

EDR's GeoCheck Physical Setting Source Addendum is provided to assist the environmental professional in forming an opinion about the impact of potential contaminant migration.

Assessment of the impact of contaminant migration generally has two principle investigative components:

- 1. Groundwater flow direction, and
- 2. Groundwater flow velocity.

Groundwater flow direction may be impacted by surface topography, hydrology, hydrogeology, characteristics of the soil, and nearby wells. Groundwater flow velocity is generally impacted by the nature of the geologic strata.

#### **GROUNDWATER FLOW DIRECTION INFORMATION**

Groundwater flow direction for a particular site is best determined by a qualified environmental professional using site-specific well data. If such data is not reasonably ascertainable, it may be necessary to rely on other sources of information, such as surface topographic information, hydrologic information, hydrogeologic data collected on nearby properties, and regional groundwater flow information (from deep aquifers).

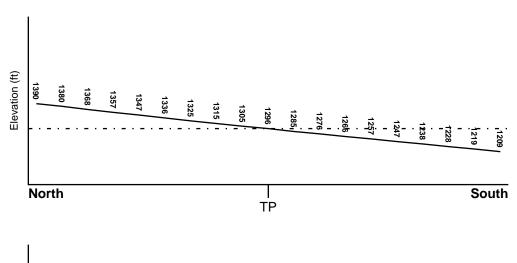
#### **TOPOGRAPHIC INFORMATION**


Surface topography may be indicative of the direction of surficial groundwater flow. This information can be used to assist the environmental professional in forming an opinion about the impact of nearby contaminated properties or, should contamination exist on the target property, what downgradient sites might be impacted.

#### TARGET PROPERTY TOPOGRAPHY

General Topographic Gradient: General South

#### SURROUNDING TOPOGRAPHY: ELEVATION PROFILES





Source: Topography has been determined from the USGS 7.5' Digital Elevation Model and should be evaluated on a relative (not an absolute) basis. Relative elevation information between sites of close proximity should be field verified.

#### HYDROLOGIC INFORMATION

Surface water can act as a hydrologic barrier to groundwater flow. Such hydrologic information can be used to assist the environmental professional in forming an opinion about the impact of nearby contaminated properties or, should contamination exist on the target property, what downgradient sites might be impacted.

Refer to the Physical Setting Source Map following this summary for hydrologic information (major waterways and bodies of water).

#### **FEMA FLOOD ZONE**

Flood Plain Panel at Target Property FEMA Source Type

06071C8656H FEMA FIRM Flood data

Additional Panels in search area: FEMA Source Type

06071C8652HFEMA FIRM Flood data06071C8654HFEMA FIRM Flood data06071C8658HFEMA FIRM Flood data

**NATIONAL WETLAND INVENTORY** 

NWI Electronic
NWI Quad at Target Property
Data Coverage

FONTANA YES - refer to the Overview Map and Detail Map

#### HYDROGEOLOGIC INFORMATION

Hydrogeologic information obtained by installation of wells on a specific site can often be an indicator of groundwater flow direction in the immediate area. Such hydrogeologic information can be used to assist the environmental professional in forming an opinion about the impact of nearby contaminated properties or, should contamination exist on the target property, what downgradient sites might be impacted.

#### Site-Specific Hydrogeological Data\*:

Search Radius: 1.25 miles Status: Not found

#### **AQUIFLOW**®

Search Radius: 1.000 Mile.

EDR has developed the AQUIFLOW Information System to provide data on the general direction of groundwater flow at specific points. EDR has reviewed reports submitted by environmental professionals to regulatory authorities at select sites and has extracted the date of the report, groundwater flow direction as determined hydrogeologically, and the depth to water table.

LOCATION GENERAL DIRECTION

MAP ID FROM TP GROUNDWATER FLOW

Not Reported

#### **GROUNDWATER FLOW VELOCITY INFORMATION**

Groundwater flow velocity information for a particular site is best determined by a qualified environmental professional using site specific geologic and soil strata data. If such data are not reasonably ascertainable, it may be necessary to rely on other sources of information, including geologic age identification, rock stratigraphic unit and soil characteristics data collected on nearby properties and regional soil information. In general, contaminant plumes move more quickly through sandy-gravelly types of soils than silty-clayey types of soils.

#### GEOLOGIC INFORMATION IN GENERAL AREA OF TARGET PROPERTY

Geologic information can be used by the environmental professional in forming an opinion about the relative speed at which contaminant migration may be occurring.

#### **ROCK STRATIGRAPHIC UNIT**

#### **GEOLOGIC AGE IDENTIFICATION**

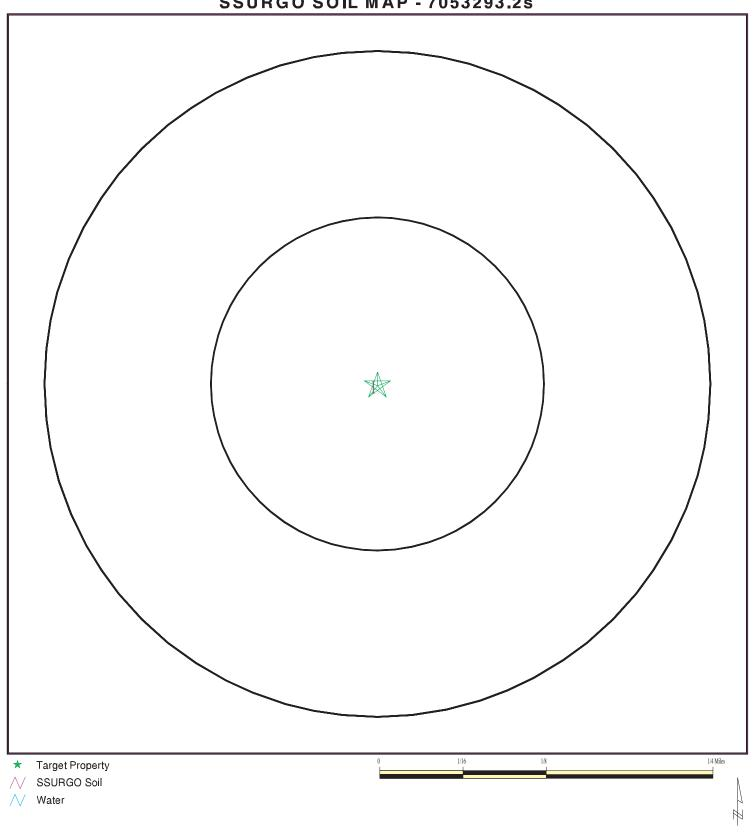
Era: Cenozoic Category: Stratifed Sequence

System: Quaternary Series: Quaternary

Code: Q (decoded above as Era, System & Series)

Geologic Age and Rock Stratigraphic Unit Source: P.G. Schruben, R.E. Arndt and W.J. Bawiec, Geology of the Conterminous U.S. at 1:2,500,000 Scale - a digital representation of the 1974 P.B. King and H.M. Beikman Map, USGS Digital Data Series DDS - 11 (1994).

## **SSURGO SOIL MAP - 7053293.2s**



SITE NAME: 17001 Upland Ave ADDRESS: 17001 Upland Ave Fontana CA 92335 LAT/LONG: 34.102359 / 117.434004

CLIENT: Ninyo & Moore CONTACT: Aileen Chea INQUIRY #: 7053293.2s

DATE: July 14, 2022 2:33 pm

#### DOMINANT SOIL COMPOSITION IN GENERAL AREA OF TARGET PROPERTY

The U.S. Department of Agriculture's (USDA) Soil Conservation Service (SCS) leads the National Cooperative Soil Survey (NCSS) and is responsible for collecting, storing, maintaining and distributing soil survey information for privately owned lands in the United States. A soil map in a soil survey is a representation of soil patterns in a landscape. The following information is based on Soil Conservation Service SSURGO data.

Soil Map ID: 1

Soil Component Name: TUJUNGA

Soil Surface Texture: gravelly loamy sand

Hydrologic Group: Class A - High infiltration rates. Soils are deep, well drained to

excessively drained sands and gravels.

Soil Drainage Class: Somewhat excessively drained

Hydric Status: Not hydric

Corrosion Potential - Uncoated Steel: Moderate

Depth to Bedrock Min: > 0 inches

Depth to Watertable Min: > 0 inches

	Soil Layer Information							
	Воц	ındary		( laceitication		Saturated hydraulic		
Layer	Upper Lower Soil Texture		Soil Texture Class	AASHTO Group Unified Soil		conductivity micro m/sec		
1	0 inches	35 inches	gravelly loamy sand	Granular materials (35 pct. or less passing No. 200), Stone Fragments, Gravel and Sand.	COARSE-GRAINED SOILS, Sands, Clean Sands, Poorly graded sand. COARSE-GRAINED SOILS, Sands, Sands with fines, Silty Sand.	Max: 141 Min: 42	Max: 7.3 Min: 6.1	
2	35 inches	59 inches	gravelly sand	Granular materials (35 pct. or less passing No. 200), Stone Fragments, Gravel and Sand.	COARSE-GRAINED SOILS, Sands, Clean Sands, Poorly graded sand. COARSE-GRAINED SOILS, Sands, Sands with fines, Silty Sand.	Max: 141 Min: 42	Max: 7.3 Min: 6.1	

#### **LOCAL / REGIONAL WATER AGENCY RECORDS**

EDR Local/Regional Water Agency records provide water well information to assist the environmental professional in assessing sources that may impact ground water flow direction, and in forming an opinion about the impact of contaminant migration on nearby drinking water wells.

#### WELL SEARCH DISTANCE INFORMATION

DATABASE SEARCH DISTANCE (miles)

Federal USGS 1.000

Federal FRDS PWS Nearest PWS within 1 mile

State Database 1.000

#### FEDERAL USGS WELL INFORMATION

MAP ID	WELL ID	LOCATION FROM TP
B5	USGS40000140950	1/2 - 1 Mile SSW
C13	USGS40000141334	1/2 - 1 Mile North

#### FEDERAL FRDS PUBLIC WATER SUPPLY SYSTEM INFORMATION

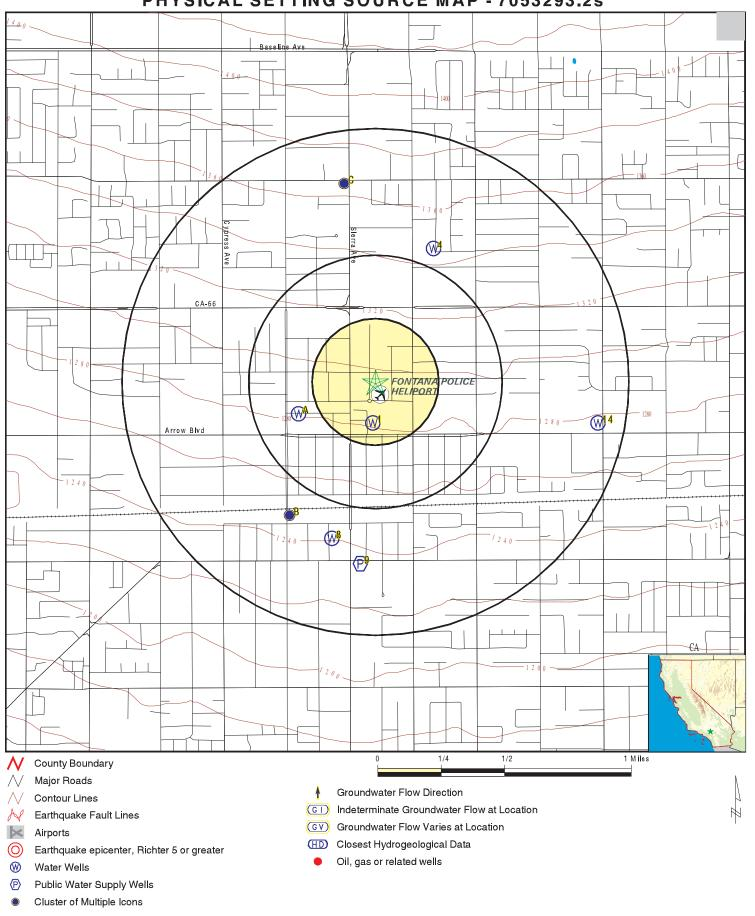
MAP ID	WELL ID	LOCATION FROM TP
9	CA3601058	1/2 - 1 Mile South

Note: PWS System location is not always the same as well location.

#### STATE DATABASE WELL INFORMATION

MAP ID	WELL ID	LOCATION FROM TP
1 A2 A3 4 B6 B7 8 C10 C11 C12	988 CADDW0000015512 18804 CADWR0000022932 CADDW0000003272 CAUSGSN00018453 CADWR0000034946 CADDW0000021043 CADWR900006864 CAUSGSN00000161 18802	1/8 - 1/4 Mile South 1/4 - 1/2 Mile WSW 1/4 - 1/2 Mile WSW 1/2 - 1 Mile NNE 1/2 - 1 Mile SSW 1/2 - 1 Mile SSW 1/2 - 1 Mile SSW 1/2 - 1 Mile North 1/2 - 1 Mile North 1/2 - 1 Mile North 1/2 - 1 Mile SST

## PHYSICAL SETTING SOURCE MAP - 7053293.2s



SITE NAME: 17001 Upland Ave ADDRESS: 17001 Upland Ave Fontana CA 92335 LAT/LONG: 34.102359 / 117.434004 CLIENT: Ninyo & Moore CONTACT: Aileen Chea INQUIRY #: 7053293.2s

DATE: July 14, 2022 2:33 pm

Map ID Direction Distance

Elevation EDR ID Number Database

**CA WELLS** South 988

1/8 - 1/4 Mile Lower

> Seq: 988 Prim sta c: 01S/05W-06J01 S

Frds no: 3610041029 County: 36 User id: TAN District: 13 Water type: System no: 3610041

Source nam: WELL F-18A (34) Station ty: WELL/AMBNT/MUN/INTAKE/SUPPLY

Latitude: 340600.0 Longitude: 1172600.0 Precision: 8 Status: ΑU Not Reported Not Reported Comment 1: Comment 2: Comment 3: Not Reported Comment 4: Not Reported Comment 5: Not Reported Comment 6: Not Reported

Not Reported Comment 7:

System no: 3610041 System nam: San Gabriel Valley Wc - Fontana

Hqname: SAN GABRIEL VALLEY WATER CO Address: P.O. BOX 987

City: **FONTANA** State: CA

Zip: 92334 Zip ext: Not Reported Pop serv: 102599 Connection: 29314

Area serve: **FONTANA** 

Δ2 wsw **CA WELLS** CADDW0000015512

1/4 - 1/2 Mile Lower

> Well ID: 3610041-039 **MUNICIPAL** Well Type:

Department of Health Services Source:

Other Name: WELL F-25A - INACTIVE **GAMA PFAS Testing:** Not Reported

Groundwater Quality Data: https://gamagroundwater.waterboards.ca.gov/gama/gamamap/public/GamaDataDisplay.asp?dataset=DHS&samp\_

date=&global\_id=&assigned\_name=3610041-039&store\_num=

GeoTracker Data: Not Reported

A3 WSW **CA WELLS** 18804

1/4 - 1/2 Mile Lower

> 18804 Prim sta c: 3610041-039 Seq: Frds no: 3610041039 County: 36

District: User id: TAN 13 System no: 3610041 Water type: G WELL F-25A - INACTIVE WELL/AMBNT/MUN/INTAKE Source nam: Station ty:

1172620.0 Latitude: 340602.0 Longitude:

Status: Precision: 3 IU

Not Reported Comment 2: Comment 1: Not Reported Comment 3: Not Reported Comment 4: Not Reported Comment 5: Not Reported Comment 6: Not Reported

Comment 7: Not Reported

System no: 3610041 System nam: San Gabriel Valley Wc - Fontana

SAN GABRIEL VALLEY WATER CO P.O. BOX 987 Hqname: Address:

**FONTANA** City: State: CA

Zip: 92334 Zip ext: Not Reported

29314 102599 Connection: Pop serv:

Area serve: **FONTANA** 

NNE **CA WELLS** CADWR0000022932

1/2 - 1 Mile Higher

> Well ID: 01S05W06J001S Well Type: UNK

Source: Department of Water Resources

Other Name: 01S05W06J001S **GAMA PFAS Testing:** Not Reported

Groundwater Quality Data: https://gamagroundwater.waterboards.ca.gov/gama/gamamap/public/GamaDataDisplay.asp?dataset=DWR&samp\_

date=&global\_id=&assigned\_name=01S05W06J001S&store\_num=

GeoTracker Data: Not Reported

SSW 1/2 - 1 Mile **FED USGS** USGS40000140950

Lower

Organization ID: USGS-CA

Organization Name: USGS California Water Science Center

Monitor Location: 001S005W07R001S Type: Well Description: Not Reported HUC: 18070203 Drainage Area: Not Reported Not Reported **Drainage Area Units:** Contrib Drainage Area: Not Reported Contrib Drainage Area Unts: Not Reported Aquifer: Not Reported Formation Type: Not Reported Aquifer Type: Not Reported Construction Date: 1930

Well Depth: 852 Well Depth Units: ft 872 ft Well Hole Depth: Well Hole Depth Units:

**B6** SSW **CA WELLS** CADDW000003272

1/2 - 1 Mile Lower

> **MUNICIPAL** Well ID: 3610041-010 Well Type:

Department of Health Services Source: Other Name: WELL F-35A (11) - ABANDONED

**GAMA PFAS Testing:** Not Reported

Groundwater Quality Data: https://gamagroundwater.waterboards.ca.gov/gama/gamamap/public/GamaDataDisplay.asp?dataset=DHS&samp\_

date=&global\_id=&assigned\_name=3610041-010&store\_num=

GeoTracker Data: Not Reported

**B7** SSW **CA WELLS** CAUSGSN00018453

Lower

1/2 - 1 Mile

Well ID: USGS-340541117262401 Well Type: UNK

United States Geological Survey Source:

Other Name: USGS-340541117262401 GAMA PFAS Testing: Not Reported

Groundwater Quality Data: https://gamagroundwater.waterboards.ca.gov/gama/gamamap/public/GamaDataDisplay.asp?dataset=USGSNEW&s

amp\_date=&global\_id=&assigned\_name=USGS-340541117262401&store\_num=

GeoTracker Data: Not Reported

Map ID Direction Distance

Elevation Database EDR ID Number

SSW 1/2 - 1 Mile **CA WELLS** CADWR0000034946

91739

Lower

Well ID: 01S05W07R001S Well Type: UNK

Department of Water Resources Source:

01S05W07R001S GAMA PFAS Testing: Not Reported Other Name:

Groundwater Quality Data: https://gamagroundwater.waterboards.ca.gov/gama/gamamap/public/GamaDataDisplay.asp?dataset=DWR&samp\_

date=&global\_id=&assigned\_name=01S05W07R001S&store\_num=

GeoTracker Data: Not Reported

**FRDS PWS** CA3601058 South 1/2 - 1 Mile

Lower

1/2 - 1 Mile Higher

Epa region: State:

CA3601058 KAISER STEEL RESOURCES Pwsid: Pwsname:

Not Reported Stateserved: Cityserved: CA Zipserved: Not Reported Fipscounty: 06071 Status: Closed Retpopsrvd:

Pwssvcconn: Psource longname: Groundwater **NTNCWS** Pwstype: Owner: Private Contact: Not Reported Contactorgname: Not Reported Contactphone: Not Reported Contactaddress1: Not Reported

Contactaddress2: 9401 ETIWANDA AV # 101 Contactcity: RANCHO CUCAMONGA

Contactzip:

Contactstate: CA Pwsactivitycode: ı

PWS ID: CA3601058

PWS type: System Owner/Responsible Party PWS name: KAISER STEEL RESOURCES PWS address: Not Reported PWS state: PWS city: RANCHO CUCAMONGA CA PWS ID: CA3601058 PWS zip: 91730

Activity status: Active Date system activated: Not Reported Date system deactivated: 00000025 Not Reported Retail population: System name: KAISER STEEL RESOURCES System address: KAISER STEEL RESOURCES

9401 ETIWANDA AVE. System address: System city: **FONTANA** 

92335 System state: CA System zip:

Population served: Under 101 Persons Treatment: Untreated

Latitude: 340531 Longitude: 1172603

C10 **CA WELLS** CADDW0000021043 North

Well ID: 3610041-029 Well Type: **MUNICIPAL** 

Source: Department of Health Services Other Name: WELL F-18A (34) - INACTIVE

**GAMA PFAS Testing:** Not Reported

Groundwater Quality Data: https://gamagroundwater.waterboards.ca.gov/gama/gamamap/public/GamaDataDisplay.asp?dataset=DHS&samp\_

date=&global\_id=&assigned\_name=3610041-029&store\_num=

GeoTracker Data: Not Reported

Map ID Direction Distance

Elevation Database EDR ID Number

C11 North

**CA WELLS** CADWR9000006864

1/2 - 1 Mile Higher

> State Well #: 01S05W06J001S Station ID: 48052 Well Name: CHINO-1002082 Chino Basin Name: Well Use: Residential Single Well Well Type: Well Depth: 884 Well Completion Rpt #: Not Reported

C12 North 1/2 - 1 Mile Higher

**CA WELLS** CAUSGSN00000161

Well Type: Well ID: USGS-340649117260701 UNK

Source: United States Geological Survey

Other Name: USGS-340649117260701 GAMA PFAS Testing: Not Reported

Groundwater Quality Data: https://gamagroundwater.waterboards.ca.gov/gama/gamamap/public/GamaDataDisplay.asp?dataset=USGSNEW&s

amp\_date=&global\_id=&assigned\_name=USGS-340649117260701&store\_num=

GeoTracker Data: Not Reported

C13 North 1/2 - 1 Mile

**FED USGS** USGS40000141334

Higher USGS-CA Organization ID:

Organization Name: USGS California Water Science Center Monitor Location: 001S005W06J001S Well Type:

NAWQA DATA ENTRY COM + VER 09-26-2000 SNHAMLIN Description:

HUC: 18070203 Drainage Area: Not Reported **Drainage Area Units:** Not Reported Contrib Drainage Area: Not Reported

Contrib Drainage Area Unts: California Coastal Basin aquifers Not Reported Aquifer: Formation Type: Cenozoic Erathem Aquifer Type: Unconfined single aquifer

Construction Date: Not Reported Well Depth: 887

Well Depth Units: Well Hole Depth: Not Reported

Well Hole Depth Units: Not Reported

Ground water levels, Number of Measurements: 3 Level reading date: 2004-05-04 Feet to sea level: Not Reported Feet below surface:

Note: Not Reported

2000-04 Level reading date: Feet below surface: 561

Feet to sea level: Not Reported Note: Not Reported

Level reading date: 2000-03-28 Feet below surface: 561

Feet to sea level: Not Reported Note: Not Reported

Map ID Direction Distance

Distance Elevation			Database	EDR ID Number
14 East 1/2 - 1 Mile Lower			CA WELLS	18802
Seq: Frds no: District: System no: Source nam: Latitude: Precision: Comment 1: Comment 3: Comment 5: Comment 7:	18802 3610041036 13 3610041 WELL F-04A 340600.0 3 Not Reported Not Reported Not Reported Not Reported	Prim sta c: County: User id: Water type: Station ty: Longitude: Status: Comment 2: Comment 4: Comment 6:	3610041-03 36 TAN G WELL 1172504.0 AR Not Reporte Not Reporte	ed ed
System no: Hqname: City: Zip: Pop serv: Area serve:	3610041 SAN GABRIEL VALLEY WATER CO FONTANA 92334 102599 FONTANA	System nam: Address: State: Zip ext: Connection:	San Gabriel P.O. BOX 9 CA Not Reporte 29314	
Sample date: Chemical: Dlr:	18-APR-12 NITRATE (AS NO3) 2.	Finding: Report units:	64. MG/L	
Sample date: Chemical: DIr:	18-APR-12 PERCHLORATE 4.	Finding: Report units:	8.3 UG/L	
Sample date: Chemical: Dlr:	02-FEB-12 PH, FIELD 0.	Finding: Report units:	7.7 Not Reporte	ed
Sample date: Chemical: Dlr:	02-FEB-12 PH, LABORATORY 0.	Finding: Report units:	7.54 Not Reporte	ed
Sample date: Chemical: DIr:	02-FEB-12 ALKALINITY (TOTAL) AS CACO3 0.	Finding: Report units:	170. MG/L	
Sample date: Chemical: DIr:	02-FEB-12 BICARBONATE ALKALINITY 0.	Finding: Report units:	210. MG/L	
Sample date: Chemical: DIr:	02-FEB-12 HARDNESS (TOTAL) AS CACO3 0.	Finding: Report units:	230. MG/L	
Sample date: Chemical: DIr:	02-FEB-12 CALCIUM 0.	Finding: Report units:	77. MG/L	
Sample date: Chemical: Dlr:	02-FEB-12 MAGNESIUM 0.	Finding: Report units:	9.2 MG/L	

Sample date: Chemical: Dlr:	02-FEB-12 SODIUM 0.	Finding: Report units:	19. MG/L
Sample date: Chemical: Dlr:	02-FEB-12 POTASSIUM 0.	Finding: Report units:	2.3 MG/L
Sample date: Chemical: Dlr:	02-FEB-12 CHLORIDE 0.	Finding: Report units:	17. MG/L
Sample date: Chemical: Dlr:	02-FEB-12 SULFATE 0.5	Finding: Report units:	37. MG/L
Sample date: Chemical: Dlr:	02-FEB-12 FLUORIDE (F) (NATURAL-SOURCE) 0.1	Finding: Report units:	0.23 MG/L
Sample date: Chemical: Dlr:	02-FEB-12 ZINC 50.	Finding: Report units:	97. UG/L
Sample date: Chemical: Dlr:	02-FEB-12 GROSS ALPHA 3.	Finding: Report units:	3.5 PCI/L
Sample date: Chemical: Dlr:	02-FEB-12 GROSS ALPHA COUNTING ERROR 0.	Finding: Report units:	0.753 PCI/L
Sample date: Chemical: Dlr:	02-FEB-12 TOTAL DISSOLVED SOLIDS 0.	Finding: Report units:	310. MG/L
Sample date: Chemical: Dlr:	02-FEB-12 LANGELIER INDEX @ 60 C 0.	Finding: Report units:	0.744 Not Reported
Sample date: Chemical: Dlr:	02-FEB-12 LANGELIER INDEX AT SOURCE TEMP. 0.	Finding: Report units:	0.242 Not Reported
Sample date: Chemical: Dlr:	02-FEB-12 NITRATE (AS NO3) 2.	Finding: Report units:	62. MG/L
Sample date: Chemical: Dlr:	02-FEB-12 AGGRSSIVE INDEX (CORROSIVITY) 0.	Finding: Report units:	12.1 Not Reported
Sample date: Chemical: Dlr:	02-FEB-12 NITRATE + NITRITE (AS N) 0.4	Finding: Report units:	14000. MG/L
Sample date: Chemical: Dlr:	02-FEB-12 PERCHLORATE 4.	Finding: Report units:	7.4 UG/L
Sample date: Chemical:	02-FEB-12 GROSS ALPHA MDA95	Finding: Report units:	1. PCI/L

DIr: 0.

Sample date: 02-FEB-12 Finding: 550. Chemical: SPECIFIC CONDUCTANCE Report units: US

DIr: 0.

Sample date: 02-FEB-12 Finding: 21.2 Chemical: SOURCE TEMPERATURE C Report units: C

DIr: 0.

#### AREA RADON INFORMATION

State Database: CA Radon

Radon Test Results

Zipcode	Num Tests	> 4 pCi/L
	<del></del>	
92335	56	0

Federal EPA Radon Zone for SAN BERNARDINO County: 2

Note: Zone 1 indoor average level > 4 pCi/L.

: Zone 2 indoor average level >= 2 pCi/L and <= 4 pCi/L.

: Zone 3 indoor average level < 2 pCi/L.

Federal Area Radon Information for SAN BERNARDINO COUNTY, CA

Number of sites tested: 18

Area	Average Activity	% <4 pCi/L	% 4-20 pCi/L	% >20 pCi/L
Living Area - 1st Floor Living Area - 2nd Floor	0.678 pCi/L Not Reported	100% Not Reported	0% Not Reported	0% Not Reported
Basement	Not Reported	Not Reported	Not Reported	Not Reported

### PHYSICAL SETTING SOURCE RECORDS SEARCHED

#### **TOPOGRAPHIC INFORMATION**

USGS 7.5' Digital Elevation Model (DEM)

Source: United States Geologic Survey

EDR acquired the USGS 7.5' Digital Elevation Model in 2002 and updated it in 2006. The 7.5 minute DEM corresponds to the USGS 1:24,000- and 1:25,000-scale topographic quadrangle maps. The DEM provides elevation data with consistent elevation units and projection.

Current USGS 7.5 Minute Topographic Map Source: U.S. Geological Survey

#### HYDROLOGIC INFORMATION

Flood Zone Data: This data was obtained from the Federal Emergency Management Agency (FEMA). It depicts 100-year and 500-year flood zones as defined by FEMA. It includes the National Flood Hazard Layer (NFHL) which incorporates Flood Insurance Rate Map (FIRM) data and Q3 data from FEMA in areas not covered by NFHL.

Source: FEMA

Telephone: 877-336-2627

Date of Government Version: 2003, 2015

NWI: National Wetlands Inventory. This data, available in select counties across the country, was obtained by EDR in 2002, 2005 and 2010 from the U.S. Fish and Wildlife Service.

State Wetlands Data: Wetland Inventory Source: Department of Fish and Wildlife

Telephone: 916-445-0411

#### **HYDROGEOLOGIC INFORMATION**

AQUIFLOW<sup>R</sup> Information System

Source: EDR proprietary database of groundwater flow information

EDR has developed the AQUIFLOW Information System (AIS) to provide data on the general direction of groundwater flow at specific points. EDR has reviewed reports submitted to regulatory authorities at select sites and has extracted the date of the report, hydrogeologically determined groundwater flow direction and depth to water table information.

#### **GEOLOGIC INFORMATION**

Geologic Age and Rock Stratigraphic Unit

Source: P.G. Schruben, R.E. Arndt and W.J. Bawiec, Geology of the Conterminous U.S. at 1:2,500,000 Scale - A digital representation of the 1974 P.B. King and H.M. Beikman Map, USGS Digital Data Series DDS - 11 (1994).

STATSGO: State Soil Geographic Database

Source: Department of Agriculture, Natural Resources Conservation Service (NRCS)

The U.S. Department of Agriculture's (USDA) Natural Resources Conservation Service (NRCS) leads the national Conservation Soil Survey (NCSS) and is responsible for collecting, storing, maintaining and distributing soil survey information for privately owned lands in the United States. A soil map in a soil survey is a representation of soil patterns in a landscape. Soil maps for STATSGO are compiled by generalizing more detailed (SSURGO) soil survey maps.

SSURGO: Soil Survey Geographic Database

Source: Department of Agriculture, Natural Resources Conservation Service (NRCS)

Telephone: 800-672-5559

SSURGO is the most detailed level of mapping done by the Natural Resources Conservation Service, mapping scales generally range from 1:12,000 to 1:63,360. Field mapping methods using national standards are used to construct the soil maps in the Soil Survey Geographic (SSURGO) database. SSURGO digitizing duplicates the original soil survey maps. This level of mapping is designed for use by landowners, townships and county natural resource planning and management.

#### PHYSICAL SETTING SOURCE RECORDS SEARCHED

#### LOCAL / REGIONAL WATER AGENCY RECORDS

FEDERAL WATER WELLS

PWS: Public Water Systems

Source: EPA/Office of Drinking Water

Telephone: 202-564-3750

Public Water System data from the Federal Reporting Data System. A PWS is any water system which provides water to at least 25 people for at least 60 days annually. PWSs provide water from wells, rivers and other sources.

PWS ENF: Public Water Systems Violation and Enforcement Data

Source: EPA/Office of Drinking Water

Telephone: 202-564-3750

Violation and Enforcement data for Public Water Systems from the Safe Drinking Water Information System (SDWIS) after August 1995. Prior to August 1995, the data came from the Federal Reporting Data System (FRDS).

USGS Water Wells: USGS National Water Inventory System (NWIS)

This database contains descriptive information on sites where the USGS collects or has collected data on surface water and/or groundwater. The groundwater data includes information on wells, springs, and other sources of groundwater.

#### OTHER STATE DATABASE INFORMATION

Groundwater Ambient Monitoring & Assessment Program

State Water Resources Control Board

Telephone: 916-341-5577

The GAMA Program is Californias comprehensive groundwater quality monitoring program. GAMA collects data by testing the untreated, raw water in different types of wells for naturally-occurring and man-made chemicals. The GAMA data includes Domestic, Monitoring and Municipal well types from the following sources, Department of Water Resources, Department of Heath Services, EDF, Agricultural Lands, Lawrence Livermore National Laboratory, Department of Pesticide Regulation, United States Geological Survey, Groundwater Ambient Monitoring and Assessment Program and Local Groundwater Projects.

Water Well Database

Source: Department of Water Resources

Telephone: 916-651-9648

California Drinking Water Quality Database Source: Department of Public Health

Telephone: 916-324-2319

The database includes all drinking water compliance and special studies monitoring for the state of California since 1984. It consists of over 3,200,000 individual analyses along with well and water system information.

California Oil and Gas Well Locations

Source: Dept of Conservation, Geologic Energy Management Division

Telephone: 916-323-1779

Oil and Gas well locations in the state.

California Earthquake Fault Lines

Source: California Division of Mines and Geology

The fault lines displayed on EDR's Topographic map are digitized quaternary fault lines prepared in 1975 by the United State Geological Survey. Additional information (also from 1975) regarding activity at specific fault lines comes from California's Preliminary Fault Activity Map prepared by the California Division of Mines and Geology.

**RADON** 

State Database: CA Radon

Source: Department of Public Health

Telephone: 916-210-8558 Radon Database for California

#### PHYSICAL SETTING SOURCE RECORDS SEARCHED

Area Radon Information

Source: USGS

Telephone: 703-356-4020

The National Radon Database has been developed by the U.S. Environmental Protection Agency

(USEPA) and is a compilation of the EPA/State Residential Radon Survey and the National Residential Radon Survey. The study covers the years 1986 - 1992. Where necessary data has been supplemented by information collected at

private sources such as universities and research institutions.

EPA Radon Zones Source: EPA

Telephone: 703-356-4020

Sections 307 & 309 of IRAA directed EPA to list and identify areas of U.S. with the potential for elevated indoor

radon levels.

#### **OTHER**

Airport Landing Facilities: Private and public use landing facilities

Source: Federal Aviation Administration, 800-457-6656

Epicenters: World earthquake epicenters, Richter 5 or greater

Source: Department of Commerce, National Oceanic and Atmospheric Administration

California Earthquake Fault Lines: The fault lines displayed on EDR's Topographic map are digitized quaternary fault lines, prepared in 1975 by the United State Geological Survey. Additional information (also from 1975) regarding activity at specific fault lines comes from California's Preliminary Fault Activity Map prepared by the California Division of Mines and Geology.

#### STREET AND ADDRESS INFORMATION

© 2015 TomTom North America, Inc. All rights reserved. This material is proprietary and the subject of copyright protection and other intellectual property rights owned by or licensed to Tele Atlas North America, Inc. The use of this material is subject to the terms of a license agreement. You will be held liable for any unauthorized copying or disclosure of this material.

## **APPENDIX D**

Regulatory Documentation



JULY 19, 2022

VIA EMAIL achea@ninyoandmoore.com

Aileen Chea 475 Goddard Avenue, Suite 200 Irvine, Ca. 92618

Re: Public Records Act Request Received July 14, 2022

Dear Ms. Chea:

On July 14, 2022, the City of Fontana received your request for Public Records, made under the California Public Records Act (Gov Code §§ 6250-6276.48). In your request you have requested the following.

1. Request for all available records of underground storage tanks, hazardous materials, hazardous waste generator information, reports of spills, incidents, and complaints for a site at the address 17001 Upland Avenue in the City of Fontana.

#### In Response:

2. The City of Fontana does not have any responsive documents to this request.

Sincerely,

Susana Gallardo

Susana Gallardo

Administrative Assistant



# Jared Blumenfeld Secretary for Environmental Protection

## Meredith Williams, Ph.D., Director 9211 Oakdale Avenue

Chatsworth, California 91311



July 19, 2022

Aileen Chea
Ninyo & Moore
achea@ninyoandmoore.com

Public Records Request Number: PR3-071422-06

Location: 17001 Upland Ave, Fontana, CA 92335

Dear Ms., Chea:

On July 14, 2022, the Department of Toxic Substances Control (DTSC) received your email of the same date requesting records under the Public Records Act. After a thorough review of our files, no site records were found pertaining to the site/facility referenced above.

Many of our records are available on EnviroStor, an online database that provides non-confidential, public access to DTSC's data management system. It tracks our cleanup, permitting, enforcement, and investigation efforts at hazardous waste facilities and sites with known or suspected contamination issues. EnviroStor is available 24/7, 365 days a year. The data reflects the latest updates as they are entered in the system. Access it from your computer or smartphone, the local library – anywhere Internet access is available. Just go to <a href="https://www.envirostor.dtsc.ca.gov">www.envirostor.dtsc.ca.gov</a>. You will find a step-by-step tour of EnviroStor under the "How to Use EnviroStor" menu on the website.

If you have any questions or would like further information regarding your request, please contact me at 747-249-1019 or via email at <a href="mailto:ChatsworthFileRoom@dtsc.ca.gov">ChatsworthFileRoom@dtsc.ca.gov</a>.

Sincerely,

Roya Riahi Nejad

Roya Riahi Nejad

Records Mgmt. Asst. Coordinator

### **Aileen Chea**

From: WB-RB8-FileReview8 < FileReview8@waterboards.ca.gov>

**Sent:** Thursday, July 14, 2022 12:44 PM

To: Aileen Chea

Subject: RE: Public Records Request - Fontana, CA

Good afternoon,

After careful review of our records, we show we have no files for the following site:

#### 17001 Upland Avenue, Fontana, CA

If we can be of further assistance, please do not hesitate to contact us again.

Thank you, File Review Desk 3737 Main St. Suite 500 Riverside, CA 92501

From: Aileen Chea <achea@ninyoandmoore.com>

Sent: Thursday, July 14, 2022 12:18 PM

To: WB-RB8-FileReview8 < FileReview8@waterboards.ca.gov>

Subject: Public Records Request - Fontana, CA

#### **EXTERNAL:**

Hello Public Records Administrator,

Ninyo & Moore is currently conducting work for a client with interests in the City of Fontana, California. This email is intended as a formal request for records for the following address:

• 17001 Upland Avenue, Fontana, CA

Thank you,



Aileen Chea

Staff Engineer
Ninyo & Moore | Geotechnical & Environmental Sciences Consultants
475 Goddard, Suite 200 | Irvine, CA 92618
949.753.7070 (x12292)

35+ Years of Quality Service | ninyoandmoore.com







#### SAN BERNARDINO COUNTY FIRE PROTECTION DISTRICT

620 South "E" Street ◆ San Bernardino, CA 92415-0153 ◆ (909) 386-8401 ◆ Fax (909) 386-8460

Office of the Fire Marshal **Hazardous Materials Division** sbcfire.org

Daniel R. Munsey Fire Chief/Fire Warden

Michael A. Horton Fire Marshal/Deputy Fire Warden

July 20, 2022

22071304 Fontana NRL Ninyo & Moore

NINYO AND MOORE 475 GODDARD, SUITE 200 **IRVINE, CA 92618** 

**ATTENTION:** AILEEN CHEA

**SUBJECT:** CERTIFIED RECORD SEARCH FINDINGS

17001 UPLAND AVENUE, FONTANA, CALIFORNIA

This is to confirm that the OFM Hazardous Materials Division (HMD) has searched its records for any file(s) pertaining to the subject property, as described in your request, and finds that no records exist for the above site description(s).

Records maintained by OFM-HMD date back to early 1980's. Records searched include:

- facilities with hazardous waste generator permits, hazardous materials handler permits, underground storage tank permits, universal waste permits, tiered permits, EPCRA facilities, RMP facilities, Cal ARP facilities, and/or waste recycling generators, including inactive and/or out of business records, as well as non-permitted facility actions;
- logs of permits issued for the removal, installation, and/or modification of underground storage tanks;
- records and databases pertaining to illicit dumping, spill reports and release notifications, and complaints;
- incidents responded to by the hazardous materials emergency response team;
- and sites undergoing remediation for contaminated soil and/or groundwater.

Donna Juday

**DONNA JUDAY** 

Office Specialist Office of the Fire Marshal Hazardous Materials Division

## **Application for Building Permit** CITY OF FONTANA

**POST OFFICE BOX 518** FONTANA, CA 92335-3598 (909) 350-7640 INSPECTION REQUESTS (909) 350-7693

Job Address: 17001 UPLAND AVE

Owner: FONTANA PUBLIC FINANCING AUTHORI

8353 SIERRA AVE FONTANA CA

COMPLETED

92335

Phone:

CONTRACTOR

REY-CREST ROOFING & WATER PROOFI

3065 VERDUBO RD. LOS ANGELES, CA

90065

Phones 213-257-9329

**Phones** 

License Number: 334758

License Number:

## LICENSED CONTRACTORS DECLARATION

! hereby affirm under penalty of perjury that I am licensed under	r provisions of	Chapter 9 (commer	ncing with Section 700
of Division 3 of the Business and Professions Code, and my license	in full togge <u>n</u>	od ogrado	À
License Cleas C-39 License No. 3	734	190	/)
	- /	1.1.1	
Day 1/28/ 97 Contrador Standing	m []	ANGS	

## **OWNER - BUILDER DECLARATION**

I, as owner of the property, or my employees with wages a	s theirable compensation	na Wada the work	and the Mructur
is not intended or offered for sale (Sec. 7044, Business and Profe	sasion Come: The Conta	Ctors Cornee Law	does not apply to
an owner of property who builds or improves thereon, and who employees, provided that such improvements are not intended of	dog such was himself	or health or throu	gh his or her ow
employees, provided that such improvements are not interded to sold within one year of completion, the owner-builder will have th	and the same that	he or sheated hold	
the purpose of sale.).			

	# w.	`\# ##	and the second	73 . <b>22</b>		4-
I, as owner of the property, am exclusively contracting Business and Professions Code: The Contractors License La thereon, and who contracts for such projects with a contractor	garan ligan	ogd glyggill	tions to comet	rice the	rojeca (Sec.	. 7044,
Business and Professions Code: The Contractors License La		ALC: NO.	Of blob	22"#	DUMENTO ST	biones
thereon, and who contracts for such projects with a contractor	s) licerises	pullment to	the Contract	Section of the		OF STREET

## WORKERS' COMPEN

# WORKERS' COMPENSATIO

NOTICE TO APPLICANT: If, after making this Certificate of Exemption, you should become subject to the Workers Compensation provisions of the Labor Code, you must forthwith comply with such provisions or this permit shall be deamed

## CONSTRUCTION LENDING AGENCY

ша репи	ia maued (Sec. Suc	17, GW. G.).
Lender's Na	me	

### HAZARDOUS MATERIAL DECLARATION

NO LAN YES

L. A. PA. 90065

**OFFICE** 

REROOF PERMIT \*\*\*\*

Permit No.: B0008917 Issued Date: /- 26-1997

Permit Exp. Date: 7-27-1997

Permit Type: REROOF PERMIT 94

Tract No:

Lot No:

APN No: 0192-031-260000

Codes: 1994

Valuation:

11,700.00

Roof Area (sf): 11700

# of Stories:

Type of Construction:

DESCRIPTION:

POR A

REROOF: 117 SQUARES OF HOT MOP/TEAR OFF

E SUMARY:	
Building Paralta 52400-4821(6043):	-2.67
Britiding (1an Ok., \$2300-4453(6004):	.0
SMT	1.17
Microfile524004495(6038):	1.5
Plan CK Non Bus (1902300-0124(6088):	.00
Salut August Call None	A.

Total Parmit Feet Due:

				IOD OADD
1 1 1/11	٠	*	e	JOB CARD

PERMIT NO.	
------------	--

NO.	OPERATION	DATE	INSPECTOR	ADDITIONAL INFORMATION
		<b>BUILDING AP</b>		
1	Set Backs			
2	Spec. Inspection			
3	Ftgs. & Forms			
4	Slab Grade			
5	Steel			A RECORD OF THE RESERVE OF THE RESER
6	Grout Blocks			
7	Bond Beams			The second secon
8	Roof Deck			
9 10	Framing Insulation Walls			
	Vents	/		
11 12	Gar. Firewall			1 ( 1 × 1 ) 1 ( 200 × 1 d × 1 d 200 ×
13	Fireplace PL		The state of the s	
14	Ext. Lath			
15	Int. Lath			cuanti
16	Drywall			Canada (m. 17. 17. 17. 17. 17. 17. 17. 17. 17. 17
17	Insul. Ceiling (Batts)			
18	Insul. Ceiling (Blown)			
19	Ext. Grading			
20	Pool Pregunite			
21	Pool Fence Gate			
	Mobile Home Set-up			
23	OCC Insp.			
<u> </u>	Shear Panel	<u> </u>		
	Hold Downs			
<u> </u>	T-Bar			
24		PLUMBING AF	DDDOVALS	
		PLUMPING AF	PROVALS	
	Grd. Plumbing Water Piping			
26 27	Rough Plumbing			
28	Vents			
20	Sewage Disposal			
30	Sewer			
	Water Heater			
32	Water Softner			
			7	
34	Gas Test			
	Solar			
	Sewer C.O.			e e e e e e e e e e e e e e e e e e e
36	FINAL			
		LECTRICAL A	PPROVALS	
37	Power Pole			
38	Conduit			
	Service Entrance			
	Wiring			
	Grounding Wire			
	Bonding			
	Fixtures			
	Service OCC Sign			
	FINAL	-		
		ECHANICAL A	APPROVALS	SEWAGE SYSTEM SIZE & LOCATION  Tank Pit Leach Line
47	Ventilation System			Tank Pit Leach Line REAR OF PROPERTY LINE
	Plenums & Ducts			
	Furnace Compart.			
	Inlets - Outlets			•
51	Combustion Air			·
52	Compressor			
	Appliance Clear			
	Fire Damper		<u> </u>	
	Smoke Detec. Device			
26	Commercial Hood			
E7	FINAL			1
	PERMIT FINAL	11/16/00	x) 065.	<b>P/L</b>
	APP / CORR	.,		
	CERT. OF OCC			
		IRE SPRINKLI	R SYSTEM	
61	ROUGH			
	FINAL			
	OTHER			,
	FIRE	DEPARTMEN	T APPROVALS	
	ROUGH			
<u></u>	FINAL			
4	OTHER	ı		<u> </u>

## Application for Building Permit CITY OF FONTANA POST OFFICE BOX 518 FONTANA, CA 92335-3598 (714) 350-7640 Building <del>)00</del>5 ONING Address Owner/Applica FONTANA OF\_ CITY Mailing 8313 SEMA AUS Address Zip 9 2335 FONTANA Contractor/ UI-11771 T-CHIA Address 75 CHIT WILHIRA CIXA, VIH ANH Tel. 714-550-7223 4 675901 & Classif. Arch. Engr., Designer Address City State LICENSED CONTRACTORS DECLARATION ereby affirm that I am licensed under provisions of Chapter 9 (commencing with Section 7000) on 3 of the Business and Professions Code, and my license is in full force and effect. License No. 675901 10 Class C - 10 Bl 3/2/94 Signature X Andr OWNER-BUILDER DECLARATION Owner X **WORKER'S COMPENSATION DECLARATION** reby affirm that I have a certificate to self-insure, or or a certified copy thereof (Sec. 3800, Labor Code). Company Company Company Certified copy is hereby fuffished. Date 3 3 7 Signature CERTIFICATE OF EXEMPTION FROM WORKERS COMPENSATION INSURANCE This section need not be completed if the permit is for one hundred \$100) or less. I certify that is the performance of the work for which this permit is issued, I shyllow temploy any person in any manner so as to become subject to Workers' Compensation Laws of Oslifornia. Date NOTICE TO APPLICANT: If, after making this Certificate of Exemption, you should become subject to the Workery Compensation provisions of the Labor Code, you must forthwith comply with such provisions or this permit shall be deemed revoked. CONSTRUCTION LENDING AGENCY I hereby affirm that there is a construction of the last of the la HAZARDOUS MATERIAL DECLARATION Will the applicant or future building occupant handle a hazardous material or a mixture containing a hazardous material equal to or greater than the amounts specified on the Hazardous Materials Information Guide? er or Authorized Agent NOTE: OWNER SHALL BE RESPONSIBLE FOR THE LEGAL AND ACTUAL PHYSICAL SETBACKS FROM PROPERTY LINE AS REQUIRED BY ORDINANCE OF THE CITY OF FONTANA I DO HEREBY AGREE that all work in connection with this Building and Safety D comply with all the laws and requirements of the City of Fontana, hereinsfiter called 0 that in performance of said work, I shall not violate any law of the State of California, Workmand' Compensation Insurance, licenses and other regulations of the State, harmless from any and all liability for personal injury and properly damage caused by employees, agents or representatives on the premises. I agree that this premit in whitest have plants and in a state of the premit of the state of the st

Marine 130 Dalla full

DES	SIGN REVIEW NO	١.	PERMIT NO.	499	
L		11/2/GC 04			
1-8	autil Pi	acks for	- occupi	ht Zin	724
	LIGHTIN	VE RETO	WFIF F		1
1		Occ. Group		# of Stories	
	it No.		APN No.	////	
	RDS: Prop. faces	/ setbacksri	aht	reat	
Are	a Increase Allowe	d: 🗆 Yes 🗆 N	Roof Type		
Fi	•	equired		cupancy	4
	cc. Grp	Area		- 1/1	4 %
O	oc. Grp	Area		7	10
	rcel Size		tal Bidg. Area	<i>_</i>	8.7.
	QUAN.		\$ _	FÉ	
ų,			Chipilon:		E
GRADE			52200-4801		
5	issue	Fees	J2200 400 T		•
BUILDING					į.
Ē	issue	Fees	52400-4805		*-
[ <u>, , </u>	96 Pa	ZHUN T	Fur occup	17 52000	67
ELEC.		SALUISTS			
	issue	Fees	52400-4805	Ø	
표			· · · · · · · · · · · · · · · · · · ·		
MECH			52400-4807		
စ္	istue,	Fees	52400-4607		
MBİ					
PLUMB	Issue	Fees	52400-4803		,
ENERGY			3 1	7	
ENE	ssue	Fees	52300-4	<b>3</b>	
MISC.	<del></del>	A Nu	***		
[≥	ssue	Mees.		, ·	
	Grading	19	52300-44 52300-44		· 
ECK	Mechanical	* 199 <sub>4</sub>	52300-4 52300-4	J53	
PLAN CHEC	ElectricalC	17 y b	52300-4 52300-4 52800-4	153	
<u>₹</u>	Sewer System Other		52600-44	151 <u></u>	
į.	TOTAL PLAN	CHECK FEE		* [	
*	Sower Evene	lon	81240-4	R15	
is.	SMI	nent	710-2	533	
	Landscape Ins Tree Deposit	pection Fee	53200-4 33200-4	469 631	
	Tree Inspection Landecape Pla	n Check	<u>82400-4</u> 53350-4	830 <u> </u>	
İ	City Wide Devi North Fontana	el	62400-4	859	
	Special Tax- Micro-Film She	ets @ omm'l Final	52400-4	495	
	Police Facilities	3	51320-44	83/	
1	LIDIALY FACILIOS	· · · · · · · · · · · · · · · · · · ·	3.1 <b>34U-4</b>		·
		r			
	Receipt		TOTAL DUE	$\phi$	
AP	PROVALS:	FINAL	<u> </u>	DATE	
	Bidg	-		•	
<b>l</b> .	Pin. Chk Ping	·			_
<b>-</b>		DING AND SAFETY	ISSUED BY	Date	<del></del>

elurine < 1 827/4

1 2			INSPECTOR	
2	BUILDING	APPROVALS		ADDITIONAL INFORMATION
	Set Backs			
	Spec. Inspection			
3	Figs. & Forms		1	
3A	Siab Grade			
4	Steel	<del></del>	<del> </del>	
5	Grout Blocks	<del></del>	<del> </del>	
	Bond Beams		<del> </del>	<del></del>
6			<b></b>	
7	Roof Deck		<b></b>	
8	Framing		<b></b>	
8A	Insulation Walls			
9	Vents			
0	Gar. Firewall			
1	Fireplace PL			
2	Ext Lath			
3	Int Lath		1	<u></u>
3A	Drywali		1	•
4	Insul Ceiling (Batts)		<del> </del>	
4A	Insul Ceiling (Blown)		<del> </del>	
			<del> </del>	
5	Ext. Grading		<u> </u>	
6	Pool Pregunite		<b> </b>	
7	Pool Fence Gate		<b></b>	
8	Mobile Home Set-up		L	
9	OCC Inep.			
0	FINAL			
	PLUMBING	APPROVALS		
1	Grd. Plumbing		1	
2	Water Piping		<del> </del>	
3	Rough Plumbing		<del> </del>	
4	Vents		<del> </del>	
25	Sewage Disposal		<del> </del>	
26	Sawer	· · · · · · · · · · · · · · · · · · ·	<del> </del>	
			<del> </del>	
27	Water Heater		<del></del>	
28	Water Softener			
:8	Water Service			
30	Gas Test			
31	Solar			
				· · · · · · · · · · · · · · · · · · ·
32	FINAL			
	ELECTING	AL APPROVALS		
33	Power Pole		T	
34	Conduit			
34A	Service Entrance		1	
34B	Wiring	)		
	Wiring		<del> </del>	
35	Grounding Wire			
35 3 <b>6</b>	Grounding Wire Bonding			
35 36 37	Grounding Wire Bonding Fixtures			
35 36 37 38	Grounding Wire Bonding Fixtures Service			
35 36 37 38	Grounding Wire Bonding Fixtures			
35 36 37 38	Grounding Wire Bonding Fixtures Service			
35 36 37 38 39	Grounding Wire Bonding Fixtures Service OCC Sign			
35 36 37 38 39	Grounding Wire Bonding Fixtures Service OCC Sign	AL APPROVALS		
35 36 37 38 38 39	Grounding Wire Bonding Fixtures Service OCC Sign	AL APPROVALS		
35 36 37 38 39	Grounding Wire Bonding Fixtures Service OCC Sign  FINAL MECHANIC Ventilation System	AL APPROVALS		
35 36 37 38 39 40	Grounding Wire Bonding Fixtures Service OCC Sign  FINAL MECHANIC Ventilation System Plenums & Ducts	AL APPROVALS		
35 36 37 38 39 40 41	Grounding Wire Bonding Fixtures Service OCC Sign  FINAL MECHANIC Ventilation System Plenums & Ducts Furnace Compart.	AL APPROVALS		
35 36 37 38 39 40 41 42 43	Grounding Wire Bonding Fixtures Service OCC Sign  FINAL MECHANIC Ventilation System Plenums & Ducts Furnace Compart. Inlets — Outlets	AL APPROVALS		
35 36 37 38 39 40 41 42 43 44	Grounding Wire Bonding Fixtures Service OCC Sign  FINAL MECHANIC Ventilation System Plenums & Ducts Furnace Compart. Inlets — Outlets Combuetion Air	AL APPROVALS		
35 36 37 38 39 40 41 42 43 44 45	Grounding Wire Bonding Fixtures Service OCC Sign  FINAL MECHANIC Ventilation System Plenums & Ducts Furnace Compart. Inlets — Outlets Combustion Air Compressor	AL APPROVALS		
35 36 37 38 39 40 41 42 43 44 45 46 47	Grounding Wire Bonding Fixtures Service OCC Sign  FINAL MECHANIC Ventilation System Plenums & Ducts Furnace Compart. Inlets — Outlets Combuetion Air Compressor Appliance Clear	AL APPROVALS		
348 35 36 37 38 39 40 41 42 43 44 45 46 47	Grounding Wire Bonding Fixtures Service OCC Sign  FINAL MECHANIC Ventilation System Plenums & Ducts Furnace Compart. Inlets — Outlets Combuetion Air Compressor Appliance Clear Fire Damper	AL APPROVALS		
35 36 37 38 39 40 41 42 43 44 45 46 47 48 49	Grounding Wire Bonding Fixtures Service OCC Sign  FINAL MECHANIC Ventilation System Plenums & Ducts Furnace Compart. Inlets — Outlets Combustion Air Compressor Appliance Clear Fire Damper Smoke Deten. Device	AL APPROVALS		
35 36 37 38 39 40 41 42 43 44 45 46 47 48	Grounding Wire Bonding Fixtures Service OCC Sign  FINAL MECHANIC Ventilation System Plenums & Ducts Furnace Compart. Inlets — Outlets Combuetion Air Compressor Appliance Clear Fire Damper	AL APPROVALS		
35 36 37 38 39 40 41 42 43 44 45 46 47 48 49	Grounding Wire Bonding Fixtures Service OCC Sign  FINAL MECHANIC Ventilation System Plenums & Ducts Furnace Compart. Inlets — Outlets Combustion Air Compressor Appliance Clear Fire Damper Smoke Deten. Device Commercial Hood	AL APPROVALS		
35 36 37 38 39 40 41 42 43 44 45 46 17 48 49 50	Grounding Wire Bonding Fixtures Service OCC Sign  FINAL MECHANIC Ventilation System Plenums & Ducts Furnace Compart. Inlets — Outlets Combustion Air Compressor Appliance Clear Fire Damper Smoke Deten. Device Commercial Hood	AL APPROVALS		
35 36 37 38 39 40 41 42 43 44 45 46 17 48 49 50	Grounding Wire Bonding Fixtures Service OCC Sign  FINAL MECHANIC  Ventilation System Plenums & Ducts Furnace Compart. Inlets — Outlets Combustion Air Compressor Appliance Clear Fire Damper Smoke Deten, Device Commercial Hood  FINAL PERMIT FINAL	AL APPROVALS		
15 16 17 18 19 10 11 12 13 14 15 16 17 18 19 19	Grounding Wire Bonding Fixtures Service OCC Sign  FINAL MECHANIC Ventilation System Plenums & Ducts Furnace Compart. Inlets — Outlets Combustion Air Compressor Appliance Clear Fire Damper Smoke Deten. Device Commercial Hood	AL APPROVALS		
35 36 37 38 39 30 31 32 33 44 45 56 39 50	Grounding Wire Bonding Fixtures Service OCC Sign  FINAL MECHANIC  Ventilation System Plenums & Ducts Furnace Compart. Inlets — Outlets Combuetion Air Compressor Appliance Clear Fire Damper Smoke Deten. Device Commercial Hood  FINAL PERSON FINAL APP/CORR	SIZE & LOCATION		
15 16 17 18 19 10 11 12 13 14 15 16 17 18 19 19	Grounding Wire Bonding Fixtures Service OCC Sign  FINAL MECHANIC Ventilation System Plenums & Ducts Furnace Compart. Inlets — Outlets Combustion Air Compressor Appliance Clear Fire Damper Smoke Deten. Device Commercial Hood  FINAL PERMIT FINAL APP/CORR		Leach Line	
35 36 37 38 39 40 41 42 43 44 45 46 47 48 49 50	Grounding Wire Bonding Fixtures Service OCC Sign  FINAL MECHANIC Ventilation System Plenums & Ducts Furnace Compart. Inlets — Outlets Combustion Air Compressor Appliance Clear Fire Damper Smoke Deten. Device Commercial Hood  FINAL PERMIT FINAL APP/CORR SEWAGE SYSTEM	SIZE & LOCATION		
15 16 17 18 19 10 11 12 13 14 15 16 17 18 19 19	Grounding Wire Bonding Fixtures Service OCC Sign  FINAL MECHANIC Ventilation System Plenums & Ducts Furnace Compart. Inlets — Outlets Combustion Air Compressor Appliance Clear Fire Damper Smoke Deten. Device Commercial Hood  FINAL PERMIT FINAL APP/CORR SEWAGE SYSTEM			
35 36 37 38 39 40 41 42 43 44 45 46 47 48 49 50	Grounding Wire Bonding Fixtures Service OCC Sign  FINAL MECHANIC Ventilation System Plenums & Ducts Furnace Compart. Inlets — Outlets Combustion Air Compressor Appliance Clear Fire Damper Smoke Deten. Device Commercial Hood  FINAL PERMIT FINAL APP/CORR SEWAGE SYSTEM	SIZE & LOCATION		
35 36 37 38 39 40 41 42 43 44 45 46 47 48 49 50	Grounding Wire Bonding Fixtures Service OCC Sign  FINAL MECHANIC Ventilation System Plenums & Ducts Furnace Compart. Inlets — Outlets Combustion Air Compressor Appliance Clear Fire Damper Smoke Deten. Device Commercial Hood  FINAL PERMIT FINAL APP/CORR SEWAGE SYSTEM	SIZE & LOCATION		
35 36 37 38 39 40 41 42 43 44 45 46 47 48 49 50	Grounding Wire Bonding Fixtures Service OCC Sign  FINAL MECHANIC Ventilation System Plenums & Ducts Furnace Compart. Inlets — Outlets Combustion Air Compressor Appliance Clear Fire Damper Smoke Deten. Device Commercial Hood  FINAL PERMIT FINAL APP/CORR SEWAGE SYSTEM	SIZE & LOCATION		
35 36 37 38 39 40 41 42 43 44 45 46 47 48 49 50	Grounding Wire Bonding Fixtures Service OCC Sign  FINAL MECHANIC Ventilation System Plenums & Ducts Furnace Compart. Inlets — Outlets Combustion Air Compressor Appliance Clear Fire Damper Smoke Deten. Device Commercial Hood  FINAL PERMIT PINAL APP/CORR  SEWAGE SYSTEM Tank Pit REAR OF P	SIZE & LOCATION		
35 36 37 38 39 40 41 42 43 44 45 46 47 48 49 50	Grounding Wire Bonding Fixtures Service OCC Sign  FINAL MECHANIC Ventilation System Plenums & Ducts Furnace Compart. Inlets — Outlets Combustion Air Compressor Appliance Clear Fire Damper Smoke Deten. Device Commercial Hood  FINAL PERMIT PINAL APP/CORR  SEWAGE SYSTEM Tank Pit REAR OF P	SIZE & LOCATION		
35 36 37 38 39 40 41 42 43 44 45 46 47 48 49 50	Grounding Wire Bonding Fixtures Service OCC Sign  FINAL MECHANIC Ventilation System Plenums & Ducts Furnace Compart. Inlets — Outlets Combustion Air Compressor Appliance Clear Fire Damper Smoke Deten. Device Commercial Hood  FINAL PERMIT PINAL APP/CORR  SEWAGE SYSTEM Tank Pit REAR OF P	SIZE & LOCATION		
15 16 17 18 19 10 11 12 13 14 14 15 16 17 18 19 10	Grounding Wire Bonding Fixtures Service OCC Sign  FINAL MECHANIC Ventilation System Plenums & Ducts Furnace Compart. Inlets — Outlets Combustion Air Compressor Appliance Clear Fire Damper Smoke Deten. Device Commercial Hood  FINAL PERMIT PINAL APP/CORR  SEWAGE SYSTEM Tank Pit REAR OF P	SIZE & LOCATION		
5 6 7 8 9 0 1 1 2 3 3 4 5 6 6 7 8 9 9 0	Grounding Wire Bonding Fixtures Service OCC Sign  FINAL MECHANIC Ventilation System Plenums & Ducts Furnace Compart. Inlets — Outlets Combustion Air Compressor Appliance Clear Fire Damper Smoke Deten. Device Commercial Hood  FINAL PERMIT PINAL APP/CORR  SEWAGE SYSTEM Tank Pit REAR OF P	SIZE & LOCATION		

## Application for Building Permit CITY OF FONTANA

**POST OFFICE BOX 518** FONTANA, CA 92335-3598 (909) 350-7640 INSPECTION REQUEST'S (909) 350-7693

92333

ob Address: 17005 UPLAND AVE

8353 SIERRA AVE

wher: CITY OF FONTANA

FONTANA CA

17001

Issue Date: 07/26/1996 Perait Exp.Date: 01/22/1997

**Codes: 1994** 

Permit Type: BLDG COMBINATION PHT 94

Type of Construction:

Permit No.: B0006287

Occupancy Group(s): B Use Zone: C

# of Stories: 1

Tract No.:

Rear :

Lot No.:

APN No.: 0192-031-100000

YARDS: Property Faces: N/C

Frantı Right:

FIRE SPRINKLERS: N

By Ordinances N For Areas N For Occupancys N

Lefts

**Building Area:** 

Valuations

82,000.00

## hone: ONTRACTOR ARCHITECT MOREBEN, DOUBLAS INFORM, TON CONSTRUCTION 70 W. 6TH STREET SUITE 210 AN BERNARDING, CA Phone: 707-887-7700 **240**1 License Humber: 448496 License Number: C14504 LICENSED CONTRACTORS DECLARATION OWNER - BUILDER DECLARATION WORKERS' COMPENSATION OF CLARK I hereby affirm under penalty of perjury one of the following I have and will maintain workers' compe performance of the work for which this permit is

## CERTIFICATE OF EXEMPTION P WORKERS' COMPENSATION INSURANCE

### CONSTRUCTION LENDING AGENCY

affirm under penulty of perjury that there is a co it is issued (Sec. 3097, Civ. C.).

## HAZARDOUS MATERIAL DECLARATION

**∠** NO

YES

OWNER SHALL BE RESPONSIBLE FOR THE LEGAL AND ACTUAL PHYSICAL SETBACKS FROM PROPERTY IS REQUIRED BY ORDINANCE OF THE CITY OF FONTANA.

9 Permits are subject to expiration if work is not commenced within 180 days after date of issuance or if work is

1 DO HEREBY AGREE that all work in con laws and requirements of the City of Fortas shall not violate any law of the State of Cal other regulations of the State. I agree to damage caused by any work done by me, in ma

OFFICE

DESCRIPTION:

T.I. EASTERN PORTION OF BLDS & GUN RANGE. MEMOREL MENS RESTROOM & SHOWER, CREATE BREAK ROOM WITH CABINETS AND SINK, NEW FLOOR COVERINGS & PAINT, RE PAIR CEILINGS, REMODEL OVERHANG AT WEST ENTRY OF THE BUILDING WING & INSTALL NEW ENTRY BOOK, REPAIR MENTILATION SYSTEM IN/FROM BASEMENT OUN RANCE, INSTALL RODITIONAL SOUNDPROOFING FOR GUN RANGE. AND ALL OTHER NCCL. WORK SHOWN ON THE PLANS. NEW
6 MICH CHAIN LANGENCE & GATE AT NEW TRAGH ENCL.
AT NEST THE OF ANGEL LIPS, AND AROUND VENTILATION
EDULPMENT AT MEST SIZE OF THE BUILDING ELL-SOUTH
OF THE POORMAY.

		. "	at 🤏	200	965 M
801.00	0-4901 (2103)	ુ <b>52¥</b> 0	ESKIT	ILDING P	
47.75	0-1005 (2105)	52 <b>4</b>	PERMIT	CTRICAL	BL/
52.50	4903 (204)		ERRIT	SHOP	
507.00	1405 (AD4)		AN CHECK	<i>a a a a a a a a a a</i>	
7.63	453 (604)		The state of the s	MOING P	r diame
6.44	453 (604)			BICAL	
22.00	61 (607)			INTERM	EN
.00	6024 (6668)	a And 5275	34 FEET (45	W ŠK NŪ	PL
.00	D-4615 (9605)		es tor	ER CON	SEI
.00	-477 (238)	532		rh eg	ST(
.00	0-10437 (2124)	24	SHEET	DOD SAN	
17.22	0-2533 <b>(</b> 863)	- Fi			
1.50	0-449 <b>8</b> (6038)	240		to fru	MI
	* <b>//</b>		Part Consul	The said	

1,463.04 Total Payments: 1,463.04

PERMIT NO. 2002687

NO.	OPERATION	DATE	INSPECTOR	ADDITIONAL INFORMATION
	I	BUILDING AF	PROVALS	
1_	Set Backs	] -n ; -		
2_	Spec. Inspection	<del>- a '</del>		190 Main 1900 in 190 pt.
3	Ftgs. & Forms	1176 7 16	0 40 ft 465	1704 JWG 1 1 WY 1 1 3 WH
4		5 m 1 1 m	3 a 10 m d d d d d d d d d d d d d d d d d d	A wilding to yell y
5	Steel Grout Blocks		V 1.20 (Co. 1.20 Co.	
<u>6</u> 7	Bond Beams			3.6° (4.4°)
	Roof Deck	N# 12#36	VI MARKANI DA VIATA	
9	Framing 1991	231" 1	1 No. 1	
10	Insulation Walls	.,,,,,,,,,,,,,,,,,,,,,,,,,,,,,,,,,,,,,,	<del> </del>	- (317) (317
11	Vents	b .	2.6 448 5278	THE CONTRACTOR OF STATE OF THE
12	Gar. Firewall	B*	grasmer a ra	The same to the sa
13	Fireplace PL			10 million An Am (B) (B)
14		25 to 21 E		
15	Int. Lath		20 A 1 A 1 A 1 A 1 A 1 A 1 A 1 A 1 A 1 A	Page State of the State of the And the
16	Drywall			र्वा । व्यक्तिकार्थने प्रदेशका रहता । विकास के किस्सार के कार्यका कर कार्यका । विकास कर कार्यका कर कार्यका विकास
17	Insul. Celling (Blatts)	13010 10 11-11	Na Marine Control	
18	Insul. Ceiling (Blown)	进程 计分类指令	a Albertal Bras	
19	Ext. Gratting	J. 1	11 网络克克斯(基) 2	
20	Pool Pregunite		over 23 stee	
21	Pool Feilice Gate		A egin of the good to	
22	Mobile Home Set-up	ea≱eg wolle wil die	12 <b>94</b> 12 2 2	
23	OCC Insp.	THE RESERVE	ાદ છુક્ક હુમાં જુકાં	
	Shear Panel Seed See H			
	Hold Downs Sale 34 A	3 [4] · 水流 · 水流	Millian distriction	
	T-Bar Win Carting to the telephone	are the street	শা কুল : শুস্ত - ভুন	
24	FINAL 1979 PT.		Bar 15 76 B + H 5 1	
		<b>PLUMBING AI</b>	PPROVALS	
25	Grd. Plumbing		*YĀ :	
26	Water Piping	10 10 mm 1 3 <b>3</b> 6	the state of the	
27	Rough Plumbing	The second		
28	Vents 10 20	1 1 1 1 1 1 1 1 1 1 1 1 1 1 1 1 1 1 1	(1) 5/19 (4) (4) (4)	
29	Sewage Disposal	1.0 1.	EST TO SERVICE	
30	Sewer	an its College	127 (1987) (1981) 34	
31_	Water Heater	* <u> </u>	11 · 12 24 24 34 44 14 4 1	
32_	Water Signal	TTEN OUTT		
33_				
34	Gas Test.	टा सहस्राह्य ।	17 m - 1 17 m - 17 m 1967 - 1847 m 1	
35	Solar	we sake yake his	SCHEDULE CONTRACTOR	
	Sewer C.O.		Beth the grand place	
36	FINAL	<u> </u>	1.62	
L		LECTRICAL A	PPROVALS'	
37	Power Pole			
38	Conduit			
39	Service Entrance	2 / 547 /		
40	Wiring	FR #8 31 /94		
41	Grounding Wire			
42	Bonding			
43_	Fixtures			
44	Service			
	OCC Sign			
46	FINAL	ECHANICAL I	ADDDOVAL C	SEWAGE SYSTEM SIZE & LOCATION
4=		ECHANICAL A	AFFRUVALS	Tank Pit Leach Lin
47	Ventilation System			REAR OF PROPERTY LINE
48	Plenums & Ducts Furnace Compart.			
49	Inlets - Outlets	<del> </del>		
50	Combustion Air			
51_	Compressor			
52 53	Appliance Clear			
54	Fire Damper			81.440
55	Smoke Detec. Device		,	
56	Commercial Hood	1	This lity	earles .
		Extined	e word to to	whete.
57	FINAL	EXI	7-8.99	
58	PERMIT FINAL	hill	TIM.	P/L
59	APP / CORR	09		
60	CERT. OF OCC			
		IRE SPRINKL	ER SYSTEM	
61	ROUGH			
	FINAL			
	OTHER			
		DEPARTMEN	T APPROVALS	
	ROUGH			
	FINAL			
	OTHER			

## 7-78

## APPLICATION FOR

## COMMERCIAL CONSTRUCTION

#### PERMIT

Department of Building
CITY OF FONTANA

JOB ADDRESS / 7	700 1 Upl	and
	LEGAL DESCRIPTION	1
Lot No.	Blk. No.	Tract
	1 7 7	
OWNER C	ty of Fort	ena
Address	8353 Lu	ra
Builder or Contractor	Howard E	dmiston
Address 95	73 Sier	<b>4</b>
Plans By		
Title		·
	ESCRIPTION OF BUI	DING
USE OF BUILDING	In to Police	wasters
TYPE OF CONSTRUCTION	(Firing Range	Fire Zone
OCCUPANCY	<u>, , , , , , , , , , , , , , , , , , , </u>	No. Stories
Floor Area		Howable Area
Reduced by Fire Zone		Increased by Yards
		<u></u>
VALUE OF CON	istriction_s 33	4,307.
PLAN CHECK FI PERMIT FEE		TOTAL FEE_\$
Signature of APPLICANT	ducia	
Issued Permit No.	177/ Date /	2/22 1977
Checked By	Lynnes - whi	
	1	
		I

## INSPECTION RECORD

Yards	
Trenches	
Forms	
Column Footings	
FRAMING	
Heavy Timber Framing	
FRAME LATH	
Miscellaneous	
and the state of t	
MASONRY	
Wall Steel	
Column Steel	
Bond Beam mid MAR 0 2 1978	
Joist Ties	
STRUCTURAL or LIGHT STEEL	
	·
Final Inspection Date	
CERTIFICATE OF OCCUPANCY ISSUED	19
Signature of INSPECTOR	
CORRECTIONS OR REMARKS	· · · · ·

#### APPLICATION FOR

### **ELECTRICAL PERMIT**

Department of Building CITY OF FONTANA

JOB ADDRESS	17000	j u		ممعا	
Use of Build		+.	Carrie	000	·
OWNER	4	T	RXV	13	200
Address	and .	<del>) ~~</del>	A-A-A-A-		
CONTRACTO	OR	<del>/</del> -			
	· · · · · · · · · · · · · · · · · · ·				
	TYPE OF	OCCUPA	NCY		<del></del>
RESIDENTIA				<b>MERCI</b>	AL Z
7.76	GHTING			WER	
Meter Service		Meter		VV ISIC	
Conduit Size	Oly La	Condui			<del>-: · · -</del>
Wire Size		Wire S			· ···
Switch Size		Switch			···
	L BOARD	_	PANEL	BOARI	<del></del>
Breakers	Fuses	Breake	rs	Fases	<del></del>
No. Light Cir	cuit	No. Motor Circuit			
No. Appliance	e Circuit	MOTORS			
RANGE	W. Heater	No.	Н. Р.	Phase	Volt
Space Heater				-	
Miscellaneous					
	٠.				
		_ 		<u> </u>	<u> </u>
WIRING I	NSTALLATION		PERMI'	T FEES	
St. Tube	Conduit	No. Ou	tlets		\$
BX.	Other	No. Fix	tures		
No. Lights	Switches	Motors			
Rec.	Fix.	Range			
Sign	Туре	Miscella	aneous		
No. Trans.	Wts.	SERVI	CE		
P. F. Corr.		PERMI	T		
		TOTA	L FEE	SNO	\$F20
Signature of APPLICANT					
Issued Permit No.		Date	.=_		19
Checked By				<del></del>	
<del></del>	Owners Declara	tion on O	ther Sid	0	

"I certify that in the performance of the work for which this permit is issued I shall not employ any person in any manner so as to become subject to the workmen's compensation laws of California.

	•	
tion laws of California.		
Signature of OWNER		
	ı r	
Date		19
INSP	ECTION RECORD	
Conduit	Steel Tube	
Wiring		
Range		
Miscellaneous:		
D	·	
Rough Wiring O. K.		19 .
Complete and O. K.		19 .
O. K. Turned in to Edison Company		19 .
-	·	
<u> </u>		
<u> </u>	· · · · · · · · · · · · · · · · · · ·	
<del></del> -		
		·
		<del></del>
<del>_</del>	··	
	<u> </u>	
· ·		,

## APPLICATION FOR

## ELECTRICAL PERMIT

# Department of Building and Safety CITY OF FONTANA

JOB ADDRESS 1700	LIPLAND
Use of Building	Joseph Market Committee Co
OWNER CITY OF FONTAM	A RELICE 829-8208
Address Same	
CONTRACTOR	2 S OCHONE
:	
<b>COMPLETS</b> D	Ft. @
Sq.	Ft. @
Sq.	Pt. @
Other MOBIL OFFIC	
	12.50
	12.50
Permit	10,00
	TOTAL FEE \$ 35,00
Rough Wiring OK	19
Complete	
:	
Utility Co. Notified	
Issued 2 -1100	4<
Permit No. 55 9 22	Date 7-3 19 8
this permit is issued I shall	formance of the work for which not employ any person in any ect to the workmen's compensa-
SIGNATURE OF AP	PLICANT OR OWNER
Date 4/-5	1985

## APPLICATION FOR

# HEATING, AIR CONDITION, REPRIGERATION, VENTILATING and COMPORT COOLING PERMITS

# Department of Building and Safety CITY OF FONTANA

JOB ADDRESS				
Use of Building				
OWNER				PHONE
Address				
CONTRACTOR				PHONE
1 1 1 1 1 1 1				
Installations				Fees
	90			
Permit				
		1. 1111	TAL FEE	
	INSPECTI	11 11 1		
1 1 1 1 1 1 1 1 1 1 1 1 1 1 1 1 1 1 1	<u> </u>			
				<u> </u>
Issued				
Permit No.		Di	11 1 1 1 1 1	19
I certify tha this permit is iss manner so as to	t in the per ued I shall	formance not emi	of the wor	k for which
manner so as to tion laws of Cali	become subj	ect to th	e workmen	s compensa-
don laws of Can	Oillia			
Date	NATURE OF A	PPLICANT (	OR OWNER	19

### APPLICATION FOR ELECTRICAL PERMIT

### Department of Building and Safety CITY OF FONTANA

JOB ADDRESS	170	01	Upl	land	·
Use of Build	ing				
OWNER	City of	700	tan	PHON	E
Address	10				
CONTRACI	OR Low	and	€0	PHON	ton
	·				<del></del>
			<u>-</u>		
	Sc	q. Ft. @	<u> </u>		
	Sc	q. Ft. @	9		
	Sc	q. Ft. @	D		
Other					
Permit	CUM	PL	ETE	D	
			TOTAL	FEE \$	
Rough Wirir	g OK				19
Complete					19
<del></del>					
	·		<u> </u>	·_ ·	
Utility Co. N	lotified	7/	8/78	<del>-</del>	- :
Issued Permit No.	12177		Date		19 77
I certification in the second	Othat in the p is issued I sha s to become su california.	erforma Il not bject to	employ :	he work tany perso	for which n in any compensa-
Data	SIGNATURE OF	APPLICA	NT OR OW	NER _	10

#### APPLICATION FOR

### HEATING, AIR CONDITION, REFRIGERATION, VENTILATING and COMPORT COOLING PERMITS

### Department of Building and Safety CITY OF FONTANA

		1/2		
JOB ADDRESS		- <del></del>		
Use of Building	1			
OWNER				PHONE
Address		. ;		
CONTRACTOR		:		PHONE
1 1 1				
Installations				Fees
		"		
	1			
Permit		-		
		: 1	TOTAL	FEE \$
	INSPE	CTION	RECORE	15 15 15 15 15
	1	<u>'. 1</u>		<u>liga e la liga de la liga.</u> El la la la la la la la la la la la la la
		:		
Issued			<u> </u>	
Permit No.	<u> </u>	/	Date	19
I certify th	at in the	perfor	mance of t	he work for which
manner so as to	become	subject	to the wo	any person in any orkmen's compensa-
tion laws of Ca	iitorna:		/	
(M)()	111	/>		
• .	IGNATURE C	F APPL	CANT OR OW	1.0
Date		•		19

### APPLICATION FOR MISCELLANEOUS CONSTRUCTION

Department of Building CITY OF FONTANA

1OB		74.5 F 4 4 (1 - 10 e)	1 1
ADDRESS	17005	LIPLAND	
OWNER (	aty of	Ferma	POUCE
Address 50	me_		
Contractor	Jarre	U Elec	trica
DESC	KIPTION OF	WORK TO BE	DONE
	<u> </u>		Fees
NOB!	- OFFICE	SET-UP	40,00
. 1	COMPLET	FD	1
	<u>voim EE</u>	and the second	: 1
· · · · · · · · · · · · · · · · · · ·		<del> </del>	
- <del></del>			
			1
1.1		1	<u> </u>
· · · · · · · · · · · · · · · · · · ·	*		
	•	<u> </u>	
	<u> </u>		
		<u> </u>	<u> </u>
		-	<b>!</b>
			<u> </u>
, i		Plan Check	1
		Building	in the second
Permit No.	<u>3542</u> 1	State Levy	
VALUE		TOTAL FEE	40.00
OF WORK	\$	Date 4-5	19 💍
this permit is	issued I shall ay be in viola lifornia. Med L.	erformance of the motern of the workmen	person in any
CONTR. LIC. NO	436 9	3/ CITY LIC. N	10

# INSPECTION RECORD Forms Framing Lath Miscellaneous CORRECTIONS OR REMARKS 451511 COMPLETE And O.K.

Date

PLOT PLAN SKETCH

## APPLICATION FOR MISCELLANEOUS CONSTRUCTION

Department of Building
CITY OF FONTANA

DDRESS	17005	! u	PLAN	Q I	
WNER	CITY OF	70,07	ሕ <b>-</b> /	صررد	$\varepsilon$
Address 🝮	ane	\$15. 1 1 1 La 10		t disample of the	1 1 1 1 1 1 1 1 1 1 1 1 1 1 1 1 1 1 1
Contractor	Have	10	) F\	(no (	bic>
۸d					77.4
DES	SCRIPTION C	F W	ORK TO	BE I	ONE
			. A. E A.		Fees
d ()	<u> </u>	· · ·	- 11	1 1 1 1 1 1 1 1 1 1 1 1 1 1 1 1 1 1 1 1	
100	BIL OFF	100	<u> </u>	<b>.</b>	46.00
100					
	COMPLE	TED		l li	
<u> </u>		2	- 1 1 1 1 1 1 1 1 1 1 1 1 1 1 1 1 1 1 1	1 1	
		11 :		01 010 101	
	et e e e e e e e e e e e e e e e e e e	<u> </u>			
+ (f)   1	profite to a second second profite second second		: 1	1 1 110	f 
116					
<u> </u>		18.	<u> </u>	1 (11)	
		1	1.10		
- 1		1 1.		, ph	
				9	
				. 1	<u> </u>
- 41 · 1			Plan (	heck	
		<u> </u>	Bu		1
Permit No.	<u> 3542</u>	<u> </u>	State	Levy	
VALUE		V 1	TOTAL	FEE _	40.00
	K—\$	1	Date (	(1	C 200

#### RECORD INSPECTION

### APPLICATION FOR ELECTRICAL PERMIT

### Department of Building and Safety CITY OF FONTANA

JOB ADDRESS	170	01	Upl	land	·
Use of Build	ing				
OWNER	City of	700	tan	PHON	E
Address	10				
CONTRACI	OR Low	and	€0	PHON	ton
	·				<del></del>
			<u>-</u>		
	Sc	q. Ft. @	<u> </u>		
	Sc	q. Ft. @	9		
	Sc	q. Ft. @	D		
Other					
Permit	CUM	PL	ETE	D	
			TOTAL	FEE \$	
Rough Wirir	g OK				19
Complete					19
<del></del>					
	·		<u> </u>	·_ ·	
Utility Co. N	lotified	7/	8/78	<del>-</del>	- :
Issued Permit No.	12177		Date		19 77
I certification in the second	Othat in the p is issued I sha s to become su california.	erforma Il not bject to	employ :	he work tany perso	for which n in any compensa-
Data	SIGNATURE OF	APPLICA	NT OR OW	NER _	10

#### APPLICATION FOR

### HEATING, AIR CONDITION, REFRIGERATION, VENTILATING and COMPORT COOLING PERMITS

### Department of Building and Safety CITY OF FONTANA

		1/2		
JOB ADDRESS		- <del></del>		
Use of Building				
OWNER				PHONE
Address		. ;		
CONTRACTOR		:		PHONE
1 1 1				
Installations				Fees
		"		
	1			
Permit		-		
		: 1	TOTAL	FEE \$
	INSPE	CTION	RECORE	15 15 15 15 15
	1	<u>'. 1</u>		<u>liga e la liga de la liga.</u> El la la la la la la la la la la la la la
		:		
Issued			<u> </u>	
Permit No.	<u> </u>	/	Date	19
I certify th	at in the	perfor	mance of t	he work for which
manner so as to	become	subject	to the wo	any person in any orkmen's compensa-
tion laws of Ca	iitorna:		/	
(M)()	111	/>		
• .	IGNATURE C	F APPL	CANT OR OW	1.0
Date		•		19

### APPLICATION FOR MISCELLANEOUS CONSTRUCTION

Department of Building CITY OF FONTANA

TOB	1 1 1 1 1 1 1 1 1	
ADDRESS 17005	LPLAND	
OWNER CITY OF F	TO NATING	POUCE_
Address Same		
Contractor Lavel	2 L S D C	trica
Add		
DESCRIPTION OF W	ORK TO BE	-
· <del></del>		Fees
MOBIL OFFICE	SET-UP	40,00
		<u>l</u> _
COMPLETE	<b>D</b>	
		<u> </u>
11.	1 10	<u> </u>
<u> </u>		<u> </u>
	<u> </u>	
		· ·
1.		1
1	Plan Check	<del></del>
	Building	. P
Permit No. 35424	State Levy	
	TOTAL FEE	40.00
VALUE OF WORK—\$	Date U-5	19 85
I certify that in the perfethis permit is issued I shall number that may be in violation tion laws of California.	ormance of the woot employ anvis	ork for which
V James R. A.	arrell	
	ERMITTEE	
CONTR. LIC. NO. 436 93	CITY LIG. N	<b>6</b> .

# INSPECTION RECORD Forms Framing Lath Miscellaneous CORRECTIONS OR REMARKS 451511 COMPLETE And O.K.

Date

PLOT PLAN SKETCH

### APPLICATION FOR MISCELLANEOUS CONSTRUCTION Department of Building CITY OF FONTANA

ddress S	ane		N> 7	$\overline{\Delta}$	
ontractor ddre		ره کا	V The CHANG	<u> </u>	
	CRIPTION	OF V	ORK TO E	E DX	)VE
		<u> </u>		Ī	Fees
d (				1 - 101   1   1   1   1   1   1   1   1   1	
MG	BIL OF	FICE	シモノートョン	544	46.00
1,1,1,1					
	COMPL	ETE		li li	1.00
1.	Joini -	7.7			
		1- 1			11111
• • •					
· 31"					
11.					
		1 (1)		10.1	1
		1			1
				100 E	
		10.7			<u></u>
# <sub>1</sub> *			Plan Chec		
1.1		<u> </u>	Buildin		
Permit No.	<u> 354</u>	<u>a 5</u>	State Le		<u> </u>
VALUE			TOTAL FI	EE	40.00
OF WOR	K—\$		Date 4 -	<u> </u>	19 <
- bramer r	may be in v	Sentering 186.	ormance of the of the of the work	TO DO	SUI III AIII

#### RECORD INSPECTION

#### APPLICATION FOR

MISCELLANEOUS CONSTRUCTION
Department of Building
CITY OF FONTANA

ADDRESS /	7003 Was	AND	100
Zone Classificat	ion—No.		the second
	LEGAL DESCR	IPTION	
Lot No.	Blk, No.	Tract	·
			l'art
OWNER CL,	y of For	NTANA	
Address 33 Builder	53 STER	ra Ave,	
or Contractor	L. J. CONST	RUCTION	6_
Address			
Plans By			
DESCR	INTERIOR OF FOR	KELD BE DON	E <sub>.</sub>
Kemadel	& Kepa	- build	109
purcha	sed from	San Ber	nordino
County	and to b	e used	<del>// -</del>
For Je	rice sep	artmen	<u> </u>
7 20777			1.
100		<b>2</b>	
STATE LEVY	- No Fo	es 1294	ires
VALUE OF WORK—\$	25,815	FEE_\$	
Issued Permit No.	829	Date 7-24	1974
		nce of the work	for which
this permit is i	hat in the performa ssued I shall not	employ any perso	on in any
tion laws of Ca	Decome subject to	the workmen's	compensa-
<u> </u>	rarp.		
	SIGNATURE OF APPLICA	NT OR OWNER	7//
Date 7- 7	7.6		1974

#### INSPECTION RECORD

	INSPEC	TION RECO	ORD	
Forms				
Framing Lath				
Miscellaneo	ELS			
COMPLET And O.K.	E Date			19
Signature of INSPECTO	f in i			
	CORRECTIO	ONS OR RE	MARKS	

#### PLOT PLAN SKETCH

The state of the s

an get

والمراجعين والمراجع و

### APPLICATION FOR

MISCELLANEOUS CONSTRUCTION

Department of Building

CITY OF FONTANA

JOB ADDRESS 1700-1	aplovel
OWNER Fontons	Palice Dent
Address	
Contractor Ounce	
Address	en en en en en en en en en en en en en e
DESCRIPTION OF	WORK TO BE DONE
	Fees
646 FEET OF	CHAIN
LINK FENCE 6	, FEET
IN HEIGHT TO	BE
ERECTED AROU	NO THE
REAR PARKING	207
OF POLICE DEF	PARTMENT.
BUSHES AND N	PATERING
SYSTEM TO	BE W-
STALLED ON O	UTSIDE
OF FENCE.	
COMPLETED	
	Plan Check
	Building 38.50
Permit No. 3/467	State Levy 50
VALUE	TOTAL FEE 39-00
OF WORK—\$ 2, 32	5 Date 4-20 1983
I certify that in the perf	formance of the work for which
manner that may be in violation	not employ any person in any on of the workmen's compensa-
tion laws of California.	
X Buthwat	Ky , C.O.P.
SIGNATURE OF	ERINTEE
CONTR. LIC. NO.	CITY LIC. NO.

إعابة السيد			TATODI					-   18 1	e# •	
			INSPE	3C110	N RE	CORD				43
	Forms								31	
4.	Framing		· i ·							
ď.	Lath		1	17 11 11					41	
	Miscellan	eous					H	H.L.	Sala e	
ij.,		1		1 15					. <del></del> 	<u>;'</u>
) () ()	1 :		- S		- d-a				Ä.	
ŀ							I i i		dal i i i Algra	
									die S	1
j.				pa di			H.		1. Tar	
		COR	RECT	IONS	OR R	EMAR	KS			
		<del></del>					1 7			. 1
j		1	1	1 - 41			1		1 1 1 1 1 1 1 1 1 1 1 1 1 1 1 1 1 1 1	
į.			1 1						. 11 -	·
Š.			<u>. 313.</u>						ig Post	
ì.	<u> </u>		1							1 13 Table 1
÷	1 to 1 to 1	1 14 - 4 1 10 - 4 2		13- <u>17-11</u> 13-18-12		<u> </u>			293 943	4
1		<u>                                     </u>	1941	<u> 18. júli</u> 11. júli		<u>15 (5 - 49</u> 15 - 15	<u> </u>	<u>  1     -</u>   4       -	<u> </u>	
ř.	COMPI And O	K.			D	ate			19	, 1
÷.			PLOT	PLAN	1 SKI	ЕТСН				
1										
ia ji s				la fil						
ŧ.,			"							
k i V Jest									1.0.2	:
) )			1						alii Vali	4
3										
5 . 0 .										1
1										
ļ.										!! !
A Committee of the comm										
										.! '
						P des 11	 		* * * * * * * * * * * * * * * * * * *	
-:		to the second	il ili						. 1	1344

## APPLICATION FOR MISCELLANEOUS CONSTRUCTION

Department of Building
CITY OF FONTANA

ADDRESS 1700 4 Uplo	
OWNER Tity of Fortons -	- Police,
Address 8353 Silver our For	ton Dept
Contractor Jim Harrell	
Add	
DESCRIPTION OF WORK TO BE	DONE Fees
Paris (en lose)	
for front trailer	
COMPLETED	
CONTELLED	
Elicheral	7< 40
for from & less	25.00
- Maretto )	
	·
	<u> </u>
Plan Check	<u> </u>
Building	10.00
Permit No. 39828 State Levy	-50
VALUE DO TOTAL FEE	rofee
OF WORK—\$500 Date 5-7	19 86
I certify that in the performance of the withis permit is issued I shall not employ any p	erson in any
manner that may be in violation of the workmention laws of California.	's compensa-
$\mathcal{O}_{\mathcal{O}}$	
SIGNATURE OF PERMITTEE	
CONTR. LIC. NO. 436 93/ CITY LIC. NO.	<u> </u>

### INSPECTION RECORD

1		INSPE	CTION	RECOR	D	
i		<u> </u>			Ť	
Forms	'					
Framing	<u> </u>					
Leth			. ::			
Miscellar	ieous		J			
		1.				
	· · · · · · · · · · · · · · · · · · ·	<u>'</u>	100 000 000	·	11	11   10
<del></del>			<u> </u>		1	
			1 1 <sub>2 1</sub>	<u>: 1  :                                 </u>		
	11	J	<u> </u>	·     ·		1. 1. 2.
-	<u>co</u>	RRECTI	ONS O	R REMA	RKS	
· <u>··</u> ·				<u> </u>		
	1 1 1	<u> </u>				
<u> </u>	<u> </u>	1	<u> </u>			
	1 1			10   1   1   1   1   1   1   1   1   1		
· · · · · · · · · · · · · · · · · · ·	- <u>i</u>		<u>  4148</u>   11.8			
	1	1 1		14  0		
1	<u> </u>	,	<u> </u>	<u>: 11. 1</u> : 11. 1		
COMP And C				Date		19
	:	PLOT	PLAN	SKETCH	1	
•						
1		1				
		· .				
						H · i
:	4					
1.		į		3		10
1			1			
}						
1 '		1,				
1						
	$\beta \geq \frac{3}{4}$					
1						

### APPLICATION FOR MISCELLANEOUS CONSTRUCTION Department of Building CITY OF FONTANA

JOB ADDRESS	1700\$	UPLAN	<b>O</b>	
OWNER C	ith of fo	~ TAMA	fonce	12न्द्रा
Address Sa	ne.			
Contractor (	el Am	orican	Die C	onlike
Address / (	0834 (	us,	Fort	20-e5
DESCI	RIPTION OF	WORK TO		
273				Fees
A/C	5 Pag	<u> </u>	aler j	<u>-i</u>
12 4010	<u>Pupa</u>	TCH POO	/h	
	COMPLE	TED		
MECHA	40A1	10,0	0	
C	aunes	60		ص. د
1.		1.50		<u>-</u>
E Com	CAC	[a]C	ر ا	
2 HP	some son	5,00	2 15	S(00)
		1 1 1 1		
			d,	
		1		·
			1 1	
<u> </u>		Plan Che		
41 <u>.</u>		Build		<del></del>
Permit No.	<u>36728</u>	State L	ev y	
VALUE	_	TOTAL F	EE 310	<u> 0 (c</u>
OF WORK-	-3	Date 🔀	19_	<u>85.</u>
I certify this permit is is manner that ma- ion laws of Cali	y be in violatio	tot emplov a	DV Derson	in any
Ka	las (	for	==	
1	IGNATURE OF P	ERMITTEE	· · · · · · · · · · · · · · · · · · ·	
ONTR. LIC. NO.	<u>447872</u>	CITY:LIC	. NO.	

#### INSPECTION RECORD

A CONTRACTOR OF THE CONTRACTOR		4 9	1	 :	4	· (	1		r.			
	C(							Misc	Leth	Fran		
	OMPL					*	<u> </u>	ellane	1.14			
	ETE K			<u>CO</u> 1	<u> </u>							i Farit
PLOT				 RRECTI		4				<del></del>	INSPE	ii Markini
		<u> </u>		ONS							11 (6.3	
	1 1.1			OR						1 411	N. siR	
	Date			REM	<u> </u>				!	¥	ECO	
				ARKS							KD	
		- (1)				_						
	19								Yes s	8. i 5. i		
	4 :	-		:` 	-  -		-		† -	1 :		ħ.P

#### Application for Building Permit CITY OF FONTANA

POST OFFICE BOX 518 FONTANA, CA 92335-3598 (909) 350-7640 INSPECTION REQUEST'S (909) 350-7693

Job Address: 17005 (PLAND AVE 17001

Owner: CITY OF FONTANA 8353 SIERRA AVE FONTANA CA

92335

Phone:

CONTRACTOR

GIBFORD, TON CONSTRUCTION 370 W. 6TH STREET SUITE 210 SAN BERNARDING, CA

ARCHITECT

92401 Phone: 909-889-9708 License Number: 448496

Phone: 909-355-6688 92335 License Number: C14504

#### LICENSED CONTRACTORS DECLARATION

#### OWNER - BUILDER DECLARATION

I hereby affirm under penalty of perjury that I am exempt from the Confractors Lic 7031.5, Business and Professions Code Any city or county which requires a permit repair any structure, prior to its issuance, also requires the applicant for such permit licensed prusuant to the provisions of the Contractors License Law (Chapter 9 code of the Business and Professions Code) or that he or she is exempt therefrom and violation of Saction 7031.5 by any applicant for a permit subjects the applicant to a collect (Scott).

I, as owner of the property, or my employees with wages as it is not intended or offered for sale (Sec. 7044, Business and Profession owner of projectly who builds or improves thereon, and who doe employees; provided that such improvements are not intended or, is sold within one year of completion; the owner-builder will have the builds.

J	I am exempt under Sec_	 	_ !	B.&P.C. I	for this r	esson
_				18		12.00

Owner's Signature

#### WORKERS COMPENSATION DECLARATION

aby affirm under penalty of perjury one of the following declaration

CERTIFICATE OF EXEMPTION FROM WORKERS' COMPENSATION INSURANCE

#### CONSTRUCTION LENDING AGENCY

by affirm under penalty of pening that the emit is issued.(Sec. 3097, Civ. C.).

Signature of Applicant or Agent

HAZARDOUS MATERIAL DECLARATION

NO

OWNER OF AUTHORIZED A SHALL BE RESPONSIBLE FOR THE LEGAL AND ACTUAL PHYSICAL SETBACKS FROM I

OFFICE

Permit No.: B0006552 Issue Date: 08/13/1996 Permit Exp.Date: 02/09/1997

Project:

Codes: 1994

Permit Type: BUILDING PERMIT 94

Type of Construction:

Occupancy Group(s): Use Zone:

# of Stories:

Tract No.: APN No.: 0192-031-100000

Front: N/A YARDS: Property Faces: N/A Rear: N/A Left: N/A Right: N/A

Lot No.:

FIRE SPRINKLERS:

By Ordinance: For Area: For Occupancy:

3,500.00 Building Area: Valuation:

DESCRIPTION:

INSTALL EXTERIOR DOOR FOR ACCESS TO GAN RANGE

FEE SUNWARY:

109.00 BUILDING PERMIT 52400-4801 (2103) BUILDING PLAN CHECK 52300-4453 (6004) 57.20 ENGINEERING PLAN CHEC53300-4461 (6007) 22.00 .00 THE EDE MON-BUSINESS 52200-6024 (6064) HAN CK NOW BUSINESS 52300-6024 (6088) \_00 710-2533 ( 863) 52400-4495 (6038) .74 MICRO FILM 4.50 SOUTHRIDGE SPECTAL PERSON (1037)

> Total Fees....: 193\_44 Total Payments: 193.44



0		!	İ			1
				- 11	11:34	,
		1		N	- i - i-	
	ter.		- 1	- 36	. :N	1
15	٩		12		3.17	1
	IO	R	(	:/	۱R	E

		h , '	The second second second	and the second of the second o	! !	Pr. (2-11)	1.5		T.
O.	OPERATION		DATE		SPEC	TOR		ADDITIONAL INFORMATIO	N
· []	Set Backs		BUILDING AP	PROVALS	100				
	Spec. Inspection			uklinding ha. des t	5	yuk 2 la .	<u> Herri</u>		
1	Ftgs. & Forms Slab Grade	<u> </u>		<u> </u>			10 1		l shallone
	Steel		takili tod	The state of the state of	3 (G. 1) 3. (G. 1)				
**	Grout Blocks Bond Beams		in a second second		<u>1933 (</u> 15 A A	h a visa in 1	10 10 Maria - Ja		
1	Roof Deck		CANAL REPORT	Joseph T. Disper			[[]] · [		1
-	Framing Salarian Framing Framing Salarian Francisco		g	Ships Harps	<u>14 (2).</u> 3 (4) 1				
	Vents			erk celesaka Palak i		Programme and the second		LEUTO LABORIO DE LA PROPERTO DEL PROPERTO DEL PROPERTO DE LA PROPERTO DEL PROPERTO DEL PROPERTO DE LA PROPERTO DE LA PROPERTO DE LA PROPERTO DE LA PROPERTO DE LA PROPERTO DE LA PROPERTO DE LA PROPERTO DE LA PROPERTO DE LA PROPERTO DE LA PROPERTO DE LA PROPERTO DE LA PROPERTO DE LA PROPERTO DE LA PROPERTO DEL PROPERTO DEL PROPERTO DE LA PROPERTO DE LA PROPERTO DE LA PROPERTO DELA PROPERTO DEL PROPERTO DEL PROPERTO DEL PROPERTO DEL PROPERTO DE	war da
$\overline{}$	Gar. Firewall	<u>kaddi siri</u> L	The same and	ral-samental A	1 <u>1 1 1 1 1 1 1 1 1 1 1 1 1 1 1 1 1 1 </u>			TO SECURIOR NAMES OF COLUMN SECURIOR SE	
	Ext. Lath	1 . 	1024 04	ergranish man a file of	<u> </u>		14	All and the state of the state	
$\neg$	Int. Lath Drywall			The second second second second second second second second second second second second second second second se	<u> </u>		156-6-19		1-30 (\$9.50
-	Insul. Ceiling (Ba		diference as in this see se	urkadifa di median di J	13 A 1	Palle Lings	16		
$\neg$	Insul, Ceiling (Blo Ext. Grading	1 1 1	No Make-Wall	1   東京   1   1   1   1   1   1   1   1   1	113.	n opisk <u>i i i</u> Podlatek	<u> </u>		A 3 4
4	Pool Pregunite	(44)	LA TERRATORS I	saka sake de inalee ar kul	11.2		101 61	Maria   A. A. A. A. A. A. A. A. A. A. A. A. A.	1 11
-	Pool Fence Gate  Mobile Home Set	-up ##4		D GG ME SHOOT SHOUT SHOOT SHOUT SHOOT SHOOT SHOOT SHOOT SHOOT SHOOT SHOOT SHOOT SHOOT SHOOT SHOUT SHOOT SHOOT SHOOT SHOOT SHOOT SHOOT SHOOT SHOOT SHOOT SHOOT SHOUT SHOOT SHOUT SHOOT SHOUT SHOOT SHOOT SHOOT SHOOT SHOUT SHOT SHOT SHOUT SHOUT SHOUT SHOUT SHOUT SHOUT SHOUT SHOUT SHOUT	- <u>IV</u>	r i die Proese. Nach bestellt	<u>                                    </u>	The property of the second sec	1
1	OCC Insp.	(2)(1)	ila, iki (mir 1786-1 <del>72</del>	ettekkelikik et ak el					1 1 11 0
	Shear Ranel Hold Downs	L Major	nie skoppiekoj ob	The first of the state of the s	trii,	n dalpi in yosi Nalaya, ba 187	1864 II 1865 El		
1	T-Bar 🖟				5,35	\$ \$2.5 \text{\$\frac{1}{2}\$} \t	11.		7. 10
	FINAL		LUMBING AF	PPROVALS	<u> </u>	<u>li dirimpingang</u> Residia di dis		Haliffer of the second of the	1 200
	Grd. Plumbing		Jan 2 1 1 1 1 1 1 1 1 1 1 1 1 1 1 1 1 1 1		7 11 1		Hyd. 3		
	Water Riping Rough Plumbing	***			<u> </u>				
	Vents				10.70				
1	Sewage Disposal				5. 5 F. Iz	<u>                                     </u>	13 5 7 B		18.
_	Sewer Water Heater	i [48]: 23]							1.4.1.1.19kul.
	Water Softner Water Service		1		P   1				
	Gas Test				i i				1
	Solar							[2] 그런데 그 존생하였다.	
	Sewer C.O. FINAL	100 100 00 100 100 00 100 100 100 100 10							
		E	LECTRICAL A	PPROVALS	14		11 - 1		
$\neg$	Power Pole			<u> </u>			191-251		
	Conduit Service Entrance				7 7 1				
	Wiring				1 1 1 1 1 1 1 1 1 1 1 1 1 1 1 1 1 1 1		sity je sil Video sen	[10] 10 10 10 10 10 10 10 10 10 10 10 10 10	14 5 1 1 1 1 1 1 1 1 1 1 1 1 1 1 1 1 1 1
	Grounding Wire Bonding	<u> </u>			2.11 1 1 1 1 1 1 1 1 1 1 1 1 1 1 1 1 1 1				
	Fixtures	1.11.						hand to have a second to the	1 1/2
	Service OCC Sign				1 (1) (1)	Rand I	<u> </u>		
	FINAL		IFOLIA NIO ALI	PPPOVALE				SEWAGE SYSTEM SIZE & LOCA	
	Ventilation Syster		IECHANICAL A	APROVALS	19.10			Tank REAR OF PROPERTY LINE	Leach Li
	Plenums & Ducts				1. 401 Maria	R PFI I	<u>]                                    </u>		1 1 1 1 1 1
-1	Furnace Compari Inlets Outlets	Leann Ca Leann Canada Leann Canada	in the second of	es∰ Chigitan sot went nation	<u>ক সামুন্</u> র		u uchak asab		
į.	Combustion Air		朝日 (21) 建建筑				dat Indiana		
	Compressor  Appliance Clear	Private pri			31	n edile e <u>i i i</u> E 250 p. bi.	<u> 181 : 51</u>		
_	Fire Damper	N 4d					Jan 1		
_	Smoke Detec. De Commercial Hoo				- 13 kg				
7	[1 ]A. S				100	hasiil ii			
_	PERMIT FINAL		HMW	12-9-91				P/L	
1	APP / CORR	1 9			97 [7		14 14		
di T	CERT. OF OCC	i de	IRE SPRINKLI	FR SYSTEM	<u>e, dêdî</u> Çendê	Rojella IV. e Rojella IV. e. la	13		
	ROUGH	1111111111	INC SPRINKLI				[4] 4.4.1		
Ц	FINAL OTHER				海温度 日本新				
1	VITIEN	FIRE	<b>DEPARTMEN</b>	T APPROVALS		Grand Francisco			
;	ROUGH FINAL	<u>                                     </u>		1. 1. 1. 1. 1. 1. 1. 1. 1. 1. 1. 1. 1. 1			64) + 54 <i>0</i> 4 147		
21			1 1 11	le i dia dia dia dia dia dia dia dia dia d	188				1 1 1 1 1 1 1 1 1

### CITY OF FONTANA

POST OFFICE BOX 518 FONTANA, CA 92335-3598 (909) 350-7640 AFTER HOURS INSPECTION REQUEST (909) 350-7693

Job Address: 17005 LFLAND AVE 17001

Owner: FUNTANA PUBLIC FINANCING AUTHORI

8353 SIERRA AVE FONTANA CA

COMPLETED

Phone: CONTRACTOR GIBFORD, TON CONSTRUCTION 370 W. 6TH STREET SUITE 210 SAN BERNARDING, CA

ARCHITECT ANDRESEN. DOUGLAS

92335

924 Li

ا در منطقه است. مرتب در مروده های بازیر کار این الفران می این این این این است. در منطقه است مرتب در مروده های بازیر کار این الفران می این این این این این این این این این ای	
01 Phones 909-889-9708	
icense Number: 448496	License Number: C14504
LICENSED CONTRAC	TORS DECLARATION
I hereby affirm under penalty of perjury that I am licen of Division 3 of the Business and Professions Code, and my	ised under provisions of Chapter 9 (commencing with Section 7000)
	DA8496 A
icense Class  1/6/9/6 Contractor	IRM GABFORO LONST
ميران بالكانسان ورويستين والمتاور في	
OWNER - BUILDE	
I hereby affirm under penalty of perjury that I am exemp 7031.5; Business and Professions Code: Any city or count	it from the Contractors License Law 65 the following reason (Sec.) by which requires a permit to construct, after, improve, demolish or
repair any structure, prior to its sistence, also requires the licensed present to the provisions of the Contractors Lice	ty which requires a permit to construct, after, improve, demolish or applicant for such permit to the signed sharement that he or she is used. (Chapter 9 (commencing with Section 7000), and this section 7000, and the sec
of the Business and Professions Code) or that he or she violation of Section 7031.5 by any applicant for a permit st	is exempt therefrom and the basis for the alleged exemption. Any objects the applicant to a civil penalty of notations than five hundred
dollars (\$500).):	
is not intended or offered for sale (Sec. 7044, Business and	ages as their sole compensation will so the work, and the structure d Professions Code: The Contractors Biograps Law does not apply to
an owner of property who builds or improves themon, and employees, provided that such improvements are not inter	d who does such work durser or nersellor through his or her own need or offered for sale! It however, the bill throw approvement is
sold within one year of completion, the owner-builder will he purpose of sale.).	eve the burden of parting that he or shell did died of experiento
[] I, as owner of the property, em exclusively contract	cting with licensed contractors to constitution the project (Sec. 7044, Law does not apply to an owner of peoplety who hultes or improves
Business and Professions Code: The Contractors License thereon, and who contracts for such projects with a contract	Law cose not apply to an owner of propent was suited in increves tor(s) licensed presuant to the Contactors represented in the contactors represented in the
Lam exempt under Sec	C. to this reason
The same of the sa	

# WORKERS COMPENSATION DECL

#### CERTIFICATE OF EXEMPTION FROM WORKERS' COMPENSATION INSURANCE

#### **CONSTRUCTION LENDING AGENCY**

HAZARDOUS	MATERIAL DE	CLA	RATIO	M /
Vill the applicant or future building or	cupant handle a hazardous material or	a	YES /	ሺ/
nixture containing a hezardous mate pecified on the Hezardous Materials i	rial equal to or greater than the amount	ts: L	YES /	

YES

72401

OFFICE

Permit No.: B0005295

Issue Date: 07/16/1996 Pereit Exp.Date: 01/12/1997

Project:

Codes: 1994

Permit Type: BUILDING PERMIT 94

Type of Construction: III-N Occupancy Group(s): B

Use Zone: C-4

# of Stories: 1

Tract No.:

Lot No.:

APN No.: 0192-031-260000

YARDS: Property Faces: NORTH Front: N/C Left: 18' Right: Rear:

FIRE SPRINKLERS: N

By Ordinance: N For Area: N For Occupancy: N

**Duilding Area:** 

Valuation:

4,500.00

DESCRIPTION:

INSTALL 6 NEW 4'X 4' WINDOWS IN MASONRY WALL AT EAST WALL OF EAST ANNEX BUILDING, SOUTH WING ABOVE THE SHOOTING RANGE.

FEE SUPPRINCY;			
BUILDING PERMIT	52400-4801	(2103) Hayan and a	121.50
BUTLDING PLAN CHECK	52300-4453	(6004)	65.33
ENGINEERING PUNN CHE			22.00
THSPECT NON-DUSTNESS			.00
PLAN CHANNE MINES	52300-6024	(6088)	.00
		( 863)	.95
NICRO PILN	102	(6038)	4.50
SOUTHRIDGE SPECIAL			.00
- Andreas - Andr	775		A 1 4 1 1 1 1 7 1

Total Fees. Total Paymentsa 214.28 214.28

JOB CARD

PERMIT NO.

NO.	OPERALION	DATE DATE	INSPECTOR INSPECTOR	ADDITIONAL INFORMATION
31	Set Backs	BUILDING AP	PROVALS	
2	Spec. Inspection			
3	Ftgs. & Forms	Warrish and a second		
4	Slab Grade		<ul> <li>(4) (2) (2) (2) (2) (3) (4) (3) (4) (4) (4) (4) (4) (4) (4) (4) (4) (4</li></ul>	等
5	Steel	Agas va a		
6	Grout Blocks	1 1 1 1 1 1 1 1 1 1 1 1 1 1 1 1 1 1 1	1 1 2 1 1 1 1 1 1 1 1 1 1 1 1 1 1 1 1 1	[1] [1] [2] [2] [2] [2] [2] [2] [3] [3] [3] [4] [4] [4] [4] [4] [4] [4] [4] [4] [4
7	Bond Beams	# 12 = 11= 13 p.m.	H 4 4 4 4 4 4 4 4 4 4 4 4 4 4 4 4 4 4 4	THE PARTIE OF A
8	Roof Deck	and	all action within in	- ESZ(字 ) (3 研究於4年
9	Framing	1 1 1 1 1 1 1 1 1 1 1 1 1 1 1 1 1 1 1	Remark of American States of the Control of the Con	
10	Insulation Walls			the state of the s
11	Vents	9, 19	Conservation (Marx)	
12	Gar. Firewall	A Park to the last	A COLUMN TO THE REAL PROPERTY OF THE PARTY O	Serva (Section) Kertopathico Ner Jano
13	Fireplace PL			d street built 200
14	Ext. Lath	Ú-11F-71	A STATE OF THE STA	Community (1)
15	Int. Lath	الموسد شب ، ومرا <u>سمت ، به المواهد الم</u>	10 - 10 - 10 - 10 - 10 - 10 - 10 - 10 -	10-10-10-10-10-10-10-10-10-10-10-10-10-1
16	Drywall		THE SECOND STATES OF THE SECOND SECON	reference to the second to the
17	Insul. Ceiling (Batts)	Commission of Park		
18	Insul. Ceiling (Blown)			
19	Ext. Grading	1 - 1 - 1 - 1 - 1 - 1 - 1	Marketone (in the control of the con	
20	Pool Pregunite		Harvis and the Allertin	AN CONTROL OF THE CON
21		el complete de la com	Transfer of Alexander States	
22		The state of the		The second of th
23	OCC Insp.	A SERVICE AND STREET	PAY2 3-41 CONTRACT	[解释表列第4月] 医可含氯化学强能量 12.15
	Shear Panel	Light Store of any		
	Hold Downs	alega japanna ders	HOME TO BE TO THE STATE OF THE	[출발하다 하면 4일 2일 2절 15일 기계 15일 기계 16일
	T-Barot 1			
24		ri pakadim eta	The state of the s	
		PLUMBING AF	PROVALS	
25	Grd. Plumbing	1 h 1 1 1 1		
26	Water Piping	3 h		
27	Rough Plumbing	10 To tot		
28	Vents	s is for		Barry Commence of the state of
29	Sewage Disposal			
30	Sewer	g a d 2 JP/8, \$50,		BOOK TO THE PROPERTY OF THE PR
34	Water Heater			The first term of the second state of the second se
	Water Softener			
33	Water Service	The state of the s	Maritania de la composición del composición de la composición de la composición de la composición del composición de la composición de la composición de la composición de la composición de la composición de la composición de la composición de la composición de la composición de la composición de la composición de la composición de la composición de la composición de la	
34	Gas Test Solar	<u> </u>		
35 36	FINAL			CONTINUE TO THE
30		LECTRICAL A	POROVALS	COMPLETED
37	Power Pole	LLCINICALA	FO WALS WAS A STREET	
38	Conduit			
39	Service Entrance	1. 7. 7. 4		
40	Wiring			
41	Grounding Wire			
42	Bonding			
43	Fixtures			
44	Service		The state of the s	
45	OCC Sign			
46	FINAL		10.1 10.0 11.0 11.0 11.0 11.0 11.0 11.0	think is the company of the state of
,	A Francisco V	IECHANICAL A	IPPROVALS IN THE INTERPRETATION OF THE INTER	
47	Ventilation System	100		[15] [15] [16] [16] [16] [16] [16] [16] [16] [16
48	Plenums & Ducts			
49	Furnace Compart.	10.00		
50	Inlets - Outlets			
51	Combustion Air	Print 2 (1-11)		
52	Compressor	1 -	(1) (2) (2) (3) (4) (4) (4) (4) (4) (4) (4) (4) (4) (4	
53	Appliance Clear			[情望 700 x 16] \$P\$ 15 5 8 18 4 5 5 4 5 1 1 1 1 1 1
54	Fire Damper			
55	Smoke Detec. Device	1 1 1 1 1 1 1 1 1 1 1 1 1 1 1 1 1 1 1 1		
56	Commercial Hood			
57 [	FINAL	il par		
57. 58	PERMIT FINAL	ICINI.	16 1 1 1 1 1 1 1 1 1 1 1 1 1 1 1 1 1 1	1943年6月 - 40 - 50 - 50 - 50 - 50 - 50 - 50 - 50
58 59	APP / CORR	<u>inga sata ang til</u> Milinga sa ang tilang		
		GE SYSTEM S	IZE & LOCATION	
<del>.</del>	Tank	Pit	Leach Line	
		REAR OF PROF		
	and the second of the second o		그는 그리 한 문학 하는 것이 되는 것이 되면 되었다. 생각이 없는데, 생각이 되었다.	the contract of the contract o

P/L



#### CITY OF FONTANA

**Department Of Building & Safety** 8353 Sierra Avenue, Fontana, CA 92335-3528 (909) 350-7640

Inspection Requests: (909) 350-7693



Job Address: 17001 UPLAND AV

Permit Number: BLD16-003436

APN: 019203126

Tract #:

Lot #:

Permit Type: COMBINATION

Issue Date: 09/20/2016

Fire Sprinkler:

<u>Due</u> \$0.00

\$0.00

\$0.00

\$0.00

\$0.00

Description: PERMIT FOR INSTALLING (3) NEW ANTENNAS, INSTALL NEW

Front:

STEALTH FRP SCREENING AND INSTALL (3) NEW RRU'S (T-MOBILE)

#### ALL MATERIALS SHALL BE INSTALLED PER MANUFACTURER SPECIFICATIONS FOR HIGH WIND AREA.

Left:

Code Year: 2013

Occ Group(s):

Specific Plan:

Census Code: OS - OTHER STUFF

Fee Summary:

Const Type:

# Stories: 0

Set Backs:

Non-Res Floor Area: 0

Rear:

Non-Res Canopy: 0

Right:

Valuation: \$30,000.00

Applicant (Issued To):

**CHRIS VOSS** 

Property Faces:

Owner:

FONTANA PUBLIC FINANCING AUTHO 8353 SIERRA AVE FONTANA, CA 92335

Contractor:

R L CLOTWORTHY CONSTRUCTION INC **26079 JEFFERSON AVENUE MURRIETA, CA 92592** 

(951) 693-5130

Architect:

Fee Details	<u>Amount</u>	<u>Paid</u>
OTHER FEES	\$17.40	\$17.40
PC BUILDING	\$0.00	\$0.00
BUILDING PERMIT FEES	\$151.00	\$151.00
FIRE FEES	\$155.00	\$155.00
Fee Totals:	\$323.40	\$323.40

I DO HEREBY AGREE that all work in connection with this Department of Building & Safety permit shall comply with all the laws and requirements of the State of California, herein called the State, and the City of Fontana, herein called the City, and I hereby certify that in performance of said work, I shall not violate any State law, including provisions for workers' compensation insurance, licenses and other regulations of the State. I agree to hold the City harmless from any and all liability for personal injury and property damage caused by any work done by me, my employees, agents or representatives on the premise. I agree that this permit shall not make the City subject to any claim for liability arising from any work done thereunder and I agree to pay the amount of such claim against the City. (I certify that I have read this application and state that the information that I have provided and all information, on both front and back, is correct. I agree to comply with all City and County ordinances and State laws relating to building construction, and hereby authorize representatives of the City to enter upon the above-mentioned property for inspection purposes.)

Owner shall be responsible for the legal and actual physical setbacks from the property line as required by City ordinance. This permit will expire if work is not commenced within 180 days after the date of issuance, or if work is suspended for 180 days, or per City ordinance. The issuance of this permit and/or approval of plans, specifications and/or computations shall not be construed to permit, or approve, any violation of any provision of any State, County, or City code, ordinance or law. Permits presuming to give authority to violate or cancel the provisions of such codes, ordinances, or laws shall not be valid.

899 Permit Final: Inspector

Date 8/24/2017

LICENSED CONTRACTOR DECLARATION
I hereby affirm under penalty of perjury that I am licensed under provisions of Chapter 9 (commencing with Section 7000) of Division 3 of the Business and Professions Code, and my license is in full force and effect.
License Class: B License No.: 803626
Date: 09/20/2016 Contractor Signature:
 OWNER - BUILDER DECLARATION
I hereby affirm under penalty of perjury that I am exempt from the Contractor's State License Law for the following reason (Sec. 7031.d, Business and Professions Code: Any city or county that requires a permit to construct, alter, improve, demolish, or repair any structure, prior to issuance, also requires the applicant for the permit to file a signed statement that he or she is licensed pursuant to the provisions of the Contractor's State License Law (Chapter 9 (commencing with Section 7000) of Division 3 of the Business and Professional Code) or that he or she is exempt therefrom and the basis for the alleged exemption. Any violation of Section 7031.5 by any applicant for a permit subjects the applicant to a civil penalty of not more than five hundred dollars (\$500).):
I, as owner of the property, or my employees with wages as their sole compensation, will do the work, and the structure is not intended or offered for sale (Sec. 7044, Business and Professional Code: The Contractor's State License Law does not apply to an owner of property who builds or improves thereon, and who does such work himself or herself or though his or her own employees, provided that such improvement is solid within one year of completion, the owner-builder will have the
 I, as owner of the property, am exclusively contracting with licensed contractors to construct the project (Sec. 7044, Business and Professional Code: The Contractor's State License Law does not apply to an owner of property who builds or improves thereon, and who contracts for such projects with a contractor(s) licensed pursuant to the Contractor's State License Law).
Law exampt from licensure under the Contractoral State License Law for the following recess:
l am exempt from licensure under the Contractors' State License Law for the following reason:
for my personal residence in which I must have resided for at least one year prior to completion of the improvements covered by this permit, I cannot legally sell a structure that I have built as an owner-builder if it has not been constructed in its entirety by licensed contractors. I understand that a copy of the applicable law, Section 7044 of the Business and Professions <b>Code</b> , is available upon request when this application is submitted or at the following Web site: http://www.leginfo.ca.gov/calaw.html.
Date: 09/20/2016 Signature of Property Owner or Authorized Agent
WORKER'S COMPENSATION DECLARATION
WARNING: FAILURE TO SECURE WORKERS' COMPENSATION COVERAGE IS UNLAWFUL, AND SHALL SUBJECT AN EMPLOYER TO CRIMINAL PENALTIES AND CIVIL FINES UP TO ONE HUNDRED THOUSAND DOLLARS (\$100,000), IN ADDITION TO THE COST OF COMPENSATION, DAMAGES AS PROVIDED FOR IN SECTION 3706 OF THE LABOR CODE, INTEREST, AND ATTORNEY'S FEES.
I hereby affirm under penalty of perjury one of the following declarations:
I have and will maintain a certificate of consent to self-insure for workers' compensation, issued by the Director of Industrial Relations as provided for by Section 3700 of the Labor <b>Code</b> , for the performance of the work for which this permit is issued.
I have and will maintain worker's compensation insurance, as required by Section 3700 of the Labor Code, for performance of the work for which this permit is issued. My worker's compensation insurance carrier and policy number are:
Name of AgentPhone #:
Carrier STATE COMPENSATION INSURAI Policy No 9073510 Expiration Date: 10/01/2016
I certify that, in the performance of the work for which this permit is issued, I shall not employ any person in any manner so as to become subject to the workers' compensation laws of California, and agree that, if I should become subject to the workers' compensation provisions of Section 3700 of the Labor <b>Code</b> , I shall forthwith comply with those provisions.
 Signature of Applicant
DECLARATION REGARDING CONSTRUCTION LENDING AGENCY I hereby affirm under penalty of perjury that there ( _ ) is ( _ ) is not a construction lending agency for the performance of the work for which this permit is issued. (Sec 3097, Civ.C.)
Lender's Name Branch
Lender's Address
Signature of Applicant



#### CITY OF FONTANA

#### Department Of Building & Safety

8353 Sierra Avenue, Fontana, CA 92335-3528 (909) 350-7640 Inspection Requests: (909) 350-7693



Job Address: 17001 UPLAND AV

Permit Number: BLD17-001217

APN: 019203126

Tract #:

Lot #:

Permit Type: RE-ROOF

Issue Date: 03/09/2017

Description: PERMIT TO REMOVE AND REPLACE 8,100 SF OF BUILT-UP ROOF FOR

THE CITY HALL EAST ANNEX BUILDING.

#### ALL MATERIALS SHALL BE INSTALLED PER MANUFACTURER SPECIFICATIONS FOR HIGH WIND AREA.

Code Year: 2016

Occ Group(s):

Specific Plan:

Census Code: OS - OTHER STUFF

Const Type:

# Stories: 0

Non-Res Floor Area: 0

Non-Res Canopy: 0

Fire Sprinkler:

Property Faces:

Set Backs:

Front:

Rear:

Left:

Right:

Valuation: \$26,973.00

#### Applicant (Issued To):

ROY O HUFFMAN ROOF CO.

Owner:

FONTANA PUBLIC FINANCING AUTHO 8353 SIERRA AVE **FONTANA, CA 92335** 

Contractor:

ROY O HUFFMAN ROOF CO. 888 MARLBOROUGH AVE RIVERSIDE, CA

(951) 786-4101

Architect:

I DO HEREBY AGREE that all work in connection with this Department of Building & Safety permit shall comply with all the laws and requirements of the State of California, herein called the State, and the City of Fontana, herein called the City, and I hereby certify that in performance of said work, I shall not violate any State law, including provisions for workers' compensation insurance, licenses and other regulations of the State. I agree to hold the City harmless from any and all liability for personal injury and property damage caused by any work done by me, my employees, agents or representatives on the premise. I agree that this permit shall not make the City subject to any claim for liability arising from any work done thereunder and I agree to pay the amount of such claim against the City. (I certify that I have read this application and state that the information that I have provided and all information, on both front and back, is correct. I agree to comply with all City and County ordinances and State laws relating to building construction, and hereby authorize representatives of the City to enter upon the above-mentioned property for inspection purposes.)

<u>.</u>	ee Summary	•	
<u>Fee Details</u>	<u>Amount</u>	<u>Paid</u>	<u>Due</u>
OTHER FEES	\$16.55	\$16.55	\$0.00
BUILDING PERMIT FEES	\$318.00	\$318.00	\$0.00
Fee Totals:	\$334.55	\$334.55	\$0.00

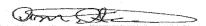
NOTE: Owner shall be responsible for the legal and actual physical setbacks from the property line as required by City ordinance. This permit will expire if work is not commenced within 180 days after the date of issuance, or if work is suspended for 180 days, or per City ordinance. The issuance of this permit and/or approval of plans, specifications and/or computations shall not be construed to permit, or approve, any violation of any provision of any State, County, or City code, ordinance or law. Permits presuming to give authority to violate or cancel the provisions of such codes, ordinances, or laws shall not be valid.

899 Permit Final: Inspector Nosa Date 121717

#### LICENSED CONTRACTOR DECLARATION

I hereby affirm under penalty of perjury that I am licensed under provisions of Chapter 9 (commencing with Section 7000) of Division 3 of the Business and Provision 4 of the Business and Provision 4 of the Business and Provision 5 of the Business and Provision 5 of the Business and Provision 6 of the Business and Provision 7 of the Business Andrews 1 of the Business Andrews 1 of the Business Andrews 1 of the Business Andrews 1 of the Business 2 of the Business 2 of the Business 2 of the Business 2 of the Business 2 of the Business 2 of the Business 2 of the Business 2 of the Business 2 of the Business 2 of the Business 2 of the Bu

Date: 03/09/2017 Contractor Signature:



#### **OWNER - BUILDER DECLARATION**

Lender's Name \_\_\_\_ Lender's Address \_

Signature of Applicant\_\_\_

I hereby affirm under penalty of perjury that I am exempt from the Contractor's State License Law for the following reason (Sec. 7031.d, Business and Professions Code: Any city or county that requires a permit to construct, alter, improve, demolish, or repair any structure, prior to issuance, also requires the applicant for the permit to file a signed statement that he or she is licensed pursuant to the provisions of the Contractor's State License Law (Chapter 9 (commencing with Section 7000) of Division 3 of the Business and Professional Code) or that he or she is exempt therefrom and the basis for the alleged exemption. Any violation of Section 7031.5 by any applicant for a permit subjects the applicant to a civil penalty of not more than five hundred dollars (\$500).):

	y of not more than five hundred dollars (\$500).):
	I, as owner of the property, or my employees with wages as their sole compensation, will do the work, and the structure is not intended or offered for sale (Sec. 7044, Business and Professional Code: The Contractor's State License Law does not apply to an owner of property who builds or improves thereon, and who does such work himself or herself or though his or her own employees, provided that such improvement is solid within one year of completion, the owner-builder will have the
<u> </u>	I, as owner of the property, am exclusively contracting with licensed contractors to construct the project(Sec. 7044, Business and Professional Code: The Contractor's State License Law does not apply to an owner of property who builds or improves thereon, and who contracts for such projects with a contractor(s) licensed pursuant to the Contractor's State License Law).
	I am exempt from licensure under the Contractors' State License Law for the following reason:
for my cannot that a or at th	signature below I certify that I am the property owner or authorized to act on the property owner's behalf, and I acknowledge that, except personal residence in which I must have resided for at least one year prior to completion of the improvements covered by this permit, I legally sell a structure that I have built as an owner-builder if it has not been constructed in its entirety by licensed contractors. I understand copy of the applicable law, Section 7044 of the Business and Professions <b>Code</b> , is available upon request when this application is submitted ne following Web site: http://www.leginfo.ca.gov/calaw.html.
	KER'S COMPENSATION DECLARATION
PENAL	NG: FAILURE TO SECURE WORKERS' COMPENSATION COVERAGE IS UNLAWFUL, AND SHALL SUBJECT AN EMPLOYER TO CRIMINAL FIES AND CIVIL FINES UP TO ONE HUNDRED THOUSAND DOLLARS (\$100,000), IN ADDITION TO THE COST OF COMPENSATION, DAMAGES AS DED FOR IN SECTION 3706 OF THE LABOR <b>CODE</b> , INTEREST, AND ATTORNEY'S FEES.
I hereb	y affirm under penalty of perjury one of the following declarations:
	I have and will maintain a certificate of consent to self-insure for workers' compensation, issued by the Director of Industrial Relations as provided for by Section 3700 of the Labor <b>Code</b> , for the performance of the work for which this permit is issued.
Ø	I have and will maintain worker's compensation insurance, as required by Section 3700 of the Labor Code, for performance of the work for which this permit is issued. My worker's compensation insurance carrier and policy number are:
	Name of Agent Phone #:
	Carrier STATE COMPENSATION INSURAN Policy No 9149360 Expiration Date: 01/01/2018
	I certify that, in the performance of the work for which this permit is issued, I shall not employ any person in any manner so as to become subject to the workers' compensation laws of California, and agree that, if I should become subject to the workers' compensation provisions of Section 3700 of the Labor <b>Code</b> , I shall forthwith comply with those provisions.
Signatu	rre of Applicant
i hereb	ARATION REGARDING CONSTRUCTION LENDING AGENCY  y affirm under penalty of perjury that there ( _ ) is ( _ ) is not a construction lending agency for the performance of the work for which this is issued. (Sec 3097. Civ. C.)



#### CITY OF FONTANA

**Department Of Building & Safety** 

8353 Sierra Avenue, Fontana, CA 92335-3528 (909) 350-7640 Inspection Requests: (909) 350-7693



17001

Job Address: 17005 UPLAND AV

Tract#:

Lot #:

Permit Type: COMM TENANT IMP

Permit Number: BLD17-002373

Issue Date: 05/18/2017

Description: PERMIT FOR A 3,200 SF TENANT IMPROVEMENT TO THE EAST ANNEX

BLDG. TO CREATE OFFICES AND REMODEL THE BREKAROOM

ICITY PROJECT ACCOUNT NUMBER 9433100696.81301

#### ALL MATERIALS SHALL BE INSTALLED PER MANUFACTURER SPECIFICATIONS FOR HIGH WIND AREA.

Left:

Code Year: 2016

APN: 019203110

Occ Group(s): B:

Specific Plan:

Census Code: 437 - ALT/ADD: NON-RES NON-HSKPG

Const Type: VB

# Stories: 0

Non-Res Floor Area: 10450

Non-Res Canopy: 0

Fire Sprinkler: NO

**Property Faces:** 

Set Backs:

Rear:

Right:

Valuation: \$224,000.00

Applicant (Issued To):

SHAWN MATEJCEK

Owner:

**CITY OF FONTANA** 8353 SIERRA AVE FONTANA, CA 92335

Contractor:

**CITY OF FONTANA - PUBLIC WORKS** 8353 SIERRA AVE FONTANA, CA 92335

Architect:

**HOLT ARCHITECTURE 70225 HWY 111. SUITE D RANCHO MIRAGE, CA 92270** (760) 328-5280

I DO HEREBY AGREE that all work in connection with this Department of Building & Safety permit shall comply with all the laws and requirements of the State of California, herein called the State, and the City of Fontana, herein called the City, and I hereby certify that in performance of said work, I shall not violate any State law, including provisions for workers' compensation insurance, licenses and other regulations of the State. I agree to hold the City harmless from any and all liability for personal injury and property damage caused by any work done by me, my employees, agents or representatives on the premise. I agree that this permit shall not make the City subject to any claim for liability arising from any work done thereunder and I agree to pay the amount of such claim against the City. (I certify that I have read this application and state that the information that I have provided and all information, on both front and back, is correct. I agree to comply with all City and County ordinances and State laws relating to building construction, and hereby authorize representatives of the City to enter upon the above-mentioned property for inspection purposes.)

<del> </del>			
	Fee Summar	<u>v:</u>	
Fee Details	<u>Amount</u>	<u>Paid</u>	<u>Due</u>
ELECTRICAL PERMITS	\$303.00	\$303.00	\$0.00
OTHER FEES	\$147.72	\$147.72	\$0.00
PC ELECTRICAL	\$131.00	\$131.00	\$0.00
PC PLUMBING	\$16.00	\$16.00	\$0.00
PC TENANT IMPROVEMENT	\$0.00	\$0.00	\$0.00
PLUMBING PERMITS	\$27.00	\$27.00	\$0.00
TENANT IMPROVEMENT	\$799.00	\$799.00	\$0.00
FIRE FEES	\$170.00	\$170.00	\$0.00
Fee Totals:	\$1,593.72	\$1,593.72	\$0.00

Owner shall be responsible for the legal and actual physical setbacks from the property line as required by City ordinance. This permit will expire if work is not commenced within 180 days after the date of issuance, or if work is suspended for 180 days, or per City ordinance. The issuance of this permit and/or approval of plans, specifications and/or computations shall not be construed to permit, or approve, any violation of any provision of any State, County, or City code, ordinance or law. Permits presuming to give authority to violate or cancel the provisions of such codes, ordinances, or laws shall not be valid.

Date 9/28/2017

899 Permit Final:

My.

	LICEN	ISED CONTRACTOR DECLARATION
		affirm under penalty of perjury that I am licensed under provisions of Chapter 9 (commencing with Section 7000) of Division 3 of the Business and ons Code, and my license is in full force and effect.
	Licens	e Class: License No.:
	Date: (	05/18/2017 Contractor Signature:
	OWN	ER - BUILDER DECLARATION
-	and Pro also red License therefr	y affirm under penalty of perjury that I am exempt from the Contractor's State License Law for the following reason (Sec. 7031.d, Business of Sec. 2015) of Country that requires a permit to construct, alter, improve, demolish, or repair any structure, prior to issuance, quires the applicant for the permit to file a signed statement that he or she is licensed pursuant to the provisions of the Contractor's State Law (Chapter 9 (commencing with Section 7000) of Division 3 of the Business and Professional Code) or that he or she is exempt om and the basis for the alleged exemption. Any violation of Section 7031.5 by any applicant for a permit subjects the applicant to a civil of not more than five hundred dollars (\$500).):
	☑	I, as owner of the property, or my employees with wages as their sole compensation, will do the work, and the structure is not intended or offered for sale (Sec. 7044, Business and Professional Code: The Contractor's State License Law does not apply to an owner of property who builds or improves thereon, and who does such work himself or herself or though his or her own employees, provided that such improvement is solid within one year of completion, the owner-builder will have the
		I, as owner of the property, am exclusively contracting with licensed contractors to construct the project(Sec. 7044, Business and Professional Code: The Contractor's State License Law does not apply to an owner of property who builds or improves thereon, and who contracts for such projects with a contractor(s) licensed pursuant to the Contractor's State License Law).
		I am exempt from licensure under the Contractors' State License Law for the following reason:
	for my cannot	signature below I certify that I am the property owner or authorized to act on the property owner's behalf, and I acknowledge that, except personal residence in which I must have resided for at least one year prior to completion of the improvements covered by this permit, I legally sell a structure that I have built as an owner-builder if it has not been constructed in its entirety by licensed contractors. I understand copy of the applicable law, Section 7044 of the Business and Professions <b>Code</b> , is available upon request when this application is submitted
	or at th	e following Web site: http://www.leginfo.ca.gov/calaw.html.  5/18/2017 Signature of Property Owner or Authorized Agent
	or at th	e following Web site: http://www.leginfo.ca.gov/calaw.html.
	or at the Date: OWOR WARNI PENALT	e following Web site: http://www.leginfo.ca.gov/calaw.html.  5/18/2017 Signature of Property Owner or Authorized Agent
	or at the Date: 0 WOR WARNI PENALT	e following Web site: http://www.leginfo.ca.gov/calaw.html.  5/18/2017 Signature of Property Owner or Authorized Agent  KER'S COMPENSATION DECLARATION  NG: FAILURE TO SECURE WORKERS' COMPENSATION COVERAGE IS UNLAWFUL, AND SHALL SUBJECT AN EMPLOYER TO CRIMINAL TIES AND CIVIL FINES UP TO ONE HUNDRED THOUSAND DOLLARS (\$100,000), IN ADDITION TO THE COST OF COMPENSATION, DAMAGES AS
	or at the Date: 0 WOR WARNI PENALT	the following Web site: http://www.leginfo.ca.gov/calaw.html.  5/18/2017 Signature of Property Owner or Authorized Agent  KER'S COMPENSATION DECLARATION  NG: FAILURE TO SECURE WORKERS' COMPENSATION COVERAGE IS UNLAWFUL, AND SHALL SUBJECT AN EMPLOYER TO CRIMINAL TIES AND CIVIL FINES UP TO ONE HUNDRED THOUSAND DOLLARS (\$100,000), IN ADDITION TO THE COST OF COMPENSATION, DAMAGES AS DED FOR IN SECTION 3706 OF THE LABOR CODE, INTEREST, AND ATTORNEY'S FEES.
	Or at the Date: 0  WOR  WARNI PENALT PROVIE	the following Web site: http://www.leginfo.ca.gov/calaw.html.  5/18/2017 Signature of Property Owner or Authorized Agent  KER'S COMPENSATION DECLARATION  NG: FAILURE TO SECURE WORKERS' COMPENSATION COVERAGE IS UNLAWFUL, AND SHALL SUBJECT AN EMPLOYER TO CRIMINAL TIES AND CIVIL FINES UP TO ONE HUNDRED THOUSAND DOLLARS (\$100,000), IN ADDITION TO THE COST OF COMPENSATION, DAMAGES AS DED FOR IN SECTION 3706 OF THE LABOR CODE, INTEREST, AND ATTORNEY'S FEES.  I have and will maintain a certificate of consent to self-insure for workers' compensation, issued by the Director of Industrial Relations as
	WOR WARNI PENALI PROVIE I hereb	E following Web site: http://www.leginfo.ca.gov/calaw.html.  5/18/2017 Signature of Property Owner or Authorized Agent  KER'S COMPENSATION DECLARATION  NG: FAILURE TO SECURE WORKERS' COMPENSATION COVERAGE IS UNLAWFUL, AND SHALL SUBJECT AN EMPLOYER TO CRIMINAL TIES AND CIVIL FINES UP TO ONE HUNDRED THOUSAND DOLLARS (\$100,000), IN ADDITION TO THE COST OF COMPENSATION, DAMAGES AS DED FOR IN SECTION 3706 OF THE LABOR CODE, INTEREST, AND ATTORNEY'S FEES.  If have and will maintain a certificate of consent to self-insure for workers' compensation, issued by the Director of Industrial Relations as provided for by Section 3700 of the Labor Code, for the performance of the work for which this permit is issued.  I have and will maintain worker's compensation insurance, as required by Section 3700 of the Labor Code, for performance of the work for
	WOR WARNI PENALI PROVIE I hereb	E following Web site: http://www.leginfo.ca.gov/calaw.html.  5/18/2017 Signature of Property Owner or Authorized Agent  KER'S COMPENSATION DECLARATION  NG: FAILURE TO SECURE WORKERS' COMPENSATION COVERAGE IS UNLAWFUL, AND SHALL SUBJECT AN EMPLOYER TO CRIMINAL FIES AND CIVIL FINES UP TO ONE HUNDRED THOUSAND DOLLARS (\$100,000), IN ADDITION TO THE COST OF COMPENSATION, DAMAGES AS DED FOR IN SECTION 3706 OF THE LABOR CODE, INTEREST, AND ATTORNEY'S FEES.  I have and will maintain a certificate of consent to self-insure for workers' compensation, issued by the Director of Industrial Relations as provided for by Section 3700 of the Labor Code, for the performance of the work for which this permit is issued.  I have and will maintain worker's compensation insurance, as required by Section 3700 of the Labor Code, for performance of the work for which this permit is issued. My worker's compensation insurance carrier and policy number are:
	WOR WARNI PENALI PROVIE I hereb	e following Web site: http://www.leginfo.ca.gov/calaw.html.  5/18/2017 Signature of Property Owner or Authorized Agent  KER'S COMPENSATION DECLARATION  NG: FAILURE TO SECURE WORKERS' COMPENSATION COVERAGE IS UNLAWFUL, AND SHALL SUBJECT AN EMPLOYER TO CRIMINAL TIES AND CIVIL FINES UP TO ONE HUNDRED THOUSAND DOLLARS (\$100,000), IN ADDITION TO THE COST OF COMPENSATION, DAMAGES AS DED FOR IN SECTION 3706 OF THE LABOR CODE, INTEREST, AND ATTORNEY'S FEES.  y affirm under penalty of perjury one of the following declarations:  I have and will maintain a certificate of consent to self-insure for workers' compensation, issued by the Director of Industrial Relations as provided for by Section 3700 of the Labor Code, for the performance of the work for which this permit is issued.  I have and will maintain worker's compensation insurance, as required by Section 3700 of the Labor Code, for performance of the work for which this permit is issued. My worker's compensation insurance carrier and policy number are:  Name of Agent Phone #:
	Or at the Date: 0  WOR WARNIPENALT PROVIE I hereb	E following Web site: http://www.leginfo.ca.gov/calaw.html.    5/18/2017   Signature of Property Owner or Authorized Agent
	WOR WARNI PENALT PROVIE I hereb  Signatu  DECL I hereb	e following Web site: http://www.leginfo.ca.gov/calaw.html.  5/18/2017 Signature of Property Owner or Authorized Agent  KER'S COMPENSATION DECLARATION  NG: FAILURE TO SECURE WORKERS' COMPENSATION COVERAGE IS UNLAWFUL, AND SHALL SUBJECT AN EMPLOYER TO CRIMINAL TIES AND CIVIL FINES UP TO ONE HUNDRED THOUSAND DOLLARS (\$100,000). IN ADDITION TO THE COST OF COMPENSATION, DAMAGES AS 50ED FOR IN SECTION 3706 OF THE LABOR CODE, INTEREST, AND ATTORNEY'S FEES.  y affirm under penalty of perjury one of the following declarations:  I have and will maintain a certificate of consent to self-insure for workers' compensation, issued by the Director of Industrial Relations as provided for by Section 3700 of the Labor Code, for the performance of the work for which this permit is issued.  I have and will maintain worker's compensation insurance, as required by Section 3700 of the Labor Code, for performance of the work for which this permit is issued. My worker's compensation insurance carrier and policy number are:  Name of Agent Phone #:  Carrier Policy No Expiration Date:  I certify that, in the performance of the work for which this permit is issued, I shall not employ any person in any manner so as to become subject to the workers' compensation laws of California, and agree that, if I should become subject to the workers' compensation provisions of Section 3700 of the Labor Code, I shall forthwith comply with those provisions.  ARATION REGARDING CONSTRUCTION LENDING AGENCY y affirm under penalty of perjury that there (_) is (_) is not a construction lending agency for the performance of the work for which this interest (see 2007. (%) 2007.
	WOR WARNI PENALT PROVIE I hereb  Signatu  DECL I hereb permit Lender	e following Web site: http://www.leginfo.ca.gov/calaw.html.  5/18/2017 Signature of Property Owner or Authorized Agent  KER'S COMPENSATION DECLARATION  NG: FAILURE TO SECURE WORKERS' COMPENSATION COVERAGE IS UNLAWFUL, AND SHALL SUBJECT AN EMPLOYER TO CRIMINAL TIES AND CIVIL FINES UP TO ONE HUNDRED THOUSAND DOLLARS (\$100,000), IN ADDITION TO THE COST OF COMPENSATION, DAMAGES AS DED FOR IN SECTION 3706 OF THE LABOR CODE, INTEREST, AND ATTORNEY'S FEES.  1 have and will maintain a certificate of consent to self-insure for workers' compensation, issued by the Director of Industrial Relations as provided for by Section 3700 of the Labor Code, for the performance of the work for which this permit is issued.  1 have and will maintain worker's compensation insurance, as required by Section 3700 of the Labor Code, for performance of the work for which this permit is issued. My worker's compensation insurance carrier and policy number are:  Name of Agent Phone #:  Carrier Policy No Expiration Date:  1 certify that, in the performance of the work for which this permit is issued, I shall not employ any person in any manner so as to become subject to the workers' compensation laws of California, and agree that, if I should become subject to the workers' compensation provisions of Section 3700 of the Labor Code, I shall forthwith comply with those provisions.  ARATION REGARDING CONSTRUCTION LENDING AGENCY affirm under penalty of perjury that there (_) is (_) is not a construction lending agency for the performance of the work for which this



#### CITY OF FONTANA

Department Of Building & Safety 8353 Sierra Avenue, Fontana, CA 92335-3528 (909) 350-7640 Inspection Requests: (909) 350-7693

GOMPLETED

Job Address: 17001 UPLAND AV

Permit Number: BLD17-004237

APN: 019203126

Tract #:

Lot #:

Permit Type: SIGN

Issue Date: 09/21/2017

Description: PERMIT TO INSTALL (1) PVC LETTER SIGN WITH ALUMINUM OVERLAY

#### ALL MATERIALS SHALL BE INSTALLED PER MANUFACTURER SPECIFICATIONS FOR HIGH WIND AREA.

Left:

Code Year: 2016

Occ Group(s):

Specific Plan:

Census Code: OS - OTHER STUFF

Const Type:

# Stories: 0

Non-Res Floor Area: 0

Non-Res Canopy: 0

Fire Sprinkler:

**Property Faces:** 

Set Backs:

Front:

Rear:

Right:

Valuation: \$800.00

#### Applicant (Issued To):

**ALFRED SIGNS** 

Owner:

FONTANA PUBLIC FINANCING AUTHO 8353 SIERRA AVE FONTANA, CA 92335

Contractor:

ALFRED SIGNS 14976 FOOTHILL BLVD, STE 800 FONTANA, CA 92335

(909) 823-6680

Architect:

	Fee Summary:		
<u>Fee Details</u>	<u>Amount</u>	<u>Paid</u>	<u>Due</u>
SIGNS/FENCE AND WALLS PERMI	\$96.00	\$96.00	\$0.00
OTHER FEES	\$8.50	\$8.50	\$0.00
PC SIGNS/FENCE AND WALLS	\$100.00	\$100.00	\$0.00
Fee Totals:	\$204.50	\$204.50	\$0.00

I DO HEREBY AGREE that all work in connection with this Department of Building & Safety permit shall comply with all the laws and requirements of the State of California, herein called the State, and the City of Fontana, herein called the City, and I hereby certify that in performance of said work, I shall not violate any State law, including provisions for workers' compensation insurance, licenses and other regulations of the State. I agree to hold the City harmless from any and all liability for personal injury and property damage caused by any work done by me, my employees, agents or representatives on the premise. I agree that this permit shall not make the City subject to any claim for liability arising from any work done thereunder and I agree to pay the amount of such claim against the City. (I certify that I have read this application and state that the information that I have provided and all information, on both front and back, is correct. I agree to comply with all City and County ordinances and State laws relating to building construction, and hereby authorize representatives of the City to enter upon the above-mentioned property for inspection purposes.)

Date9/21/2017 Signature

899 Permit Final:

Mprofe June Chans

Inspector

NOTE: Owner shall be responsible for the legal and actual physical setbacks from the property line as required by City ordinance. This permit will expire if work is not commenced within 180 days after the date of issuance, or if work is suspended for 180 days, or per City ordinance. The issuance of this permit and/or approval of plans, specifications and/or computations shall not be construed to permit, or approve, any violation of any provision of any State, County, or City code, ordinance or law. Permits presuming to give authority to violate or cancel the provisions of such codes, ordinances, or laws shall not be valid.

Date 5/15/2018

WORN PENAL AS PR I here  Signat  DECI I here this po	RKER'S COMPENSATION DECLARATION  NING: FAILURE TO SECURE WORKERS' COMPENSATION COVERAGE IS UNLAWFUL, AND SHALL SUBJECT AN EMPLOYER TO CRIMINAL INTERES AND CIVIL FINES UP TO ONE HUNDRED THOUSAND DOLLARS (\$100,000), IN ADDITION TO THE COST OF COMPENSATION, DAMAGES (OVIDED FOR IN SECTION 3706 OF THE LABOR CODE, INTEREST, AND ATTORNEY'S FEES.  Bely affirm under penalty of perjury one of the following declarations:  I have and will maintain a certificate of consent to self-insure for workers' compensation, issued by the Director of Industrial Relations as provided for by Section 3700 of the Labor Code, for the performance of the work for which this permit is issued.  I have and will maintain worker's compensation insurance, as required by Section 3700 of the Labor Code, for performance of the work for which this permit is issued. My worker's compensation insurance carrier and policy number are:  Name of Agent Policy No Expiration Date:  I certify that, in the performance of the work for which this permit is issued, I shall not employ any person in any manner so as to become subject to the workers' compensation laws of California, and agree that, if I should become subject to the workers' compensation provisions of Section 3700 of the Labor Code, I shall forthwith comply with those provisions.  LARATION REGARDING CONSTRUCTION LENDING AGENCY by affirm under penalty of perjury that there (_) is (_) is not a construction lending agency for the performance of the work for which termit is issued. (Sec 3097, Civ.C.) are in the performance of the work for which there is subject.  Branch Bran
WOF WARN PENAL AS PRIL here	RKER'S COMPENSATION DECLARATION  NING: FAILURE TO SECURE WORKERS' COMPENSATION COVERAGE IS UNLAWFUL, AND SHALL SUBJECT AN EMPLOYER TO CRIMINAL LITIES AND CIVIL FINES UP TO ONE HUNDRED THOUSAND DOLLARS (\$100,000), IN ADDITION TO THE COST OF COMPENSATION, DAMAGES ROVIDED FOR IN SECTION 3706 OF THE LABOR CODE, INTEREST, AND ATTORNEY'S FEES.  Beby affirm under penalty of perjury one of the following declarations:  I have and will maintain a certificate of consent to self-insure for workers' compensation, issued by the Director of Industrial Relations as provided for by Section 3700 of the Labor Code, for the performance of the work for which this permit is issued.  I have and will maintain worker's compensation insurance, as required by Section 3700 of the Labor Code, for performance of the work for which this permit is issued. My worker's compensation insurance carrier and policy number are:  Name of Agent Phone #:  Carrier Policy No Expiration Date:  I certify that, in the performance of the work for which this permit is issued, I shall not employ any person in any manner so as to become subject to the workers' compensation laws of California, and agree that, if I should become subject to the workers' compensation provisions of Section 3700 of the Labor Code, I shall forthwith comply with those provisions.  LARATION REGARDING CONSTRUCTION LENDING AGENCY by affirm under penalty of perjury that there ( _ ) is ( _ ) is not a construction lending agency for the performance of the work for which termit is issued. (Sec 3097, Civ.C.)
WOF WARN PENAI AS PR I here	RKER'S COMPENSATION DECLARATION  NING: FAILURE TO SECURE WORKERS' COMPENSATION COVERAGE IS UNLAWFUL, AND SHALL SUBJECT AN EMPLOYER TO CRIMINAL LITIES AND CIVIL FINES UP TO ONE HUNDRED THOUSAND DOLLARS (\$100,000), IN ADDITION TO THE COST OF COMPENSATION, DAMAGES ROVIDED FOR IN SECTION 3706 OF THE LABOR CODE, INTEREST, AND ATTORNEY'S FEES.  Beby affirm under penalty of perjury one of the following declarations:  I have and will maintain a certificate of consent to self-insure for workers' compensation, issued by the Director of Industrial Relations as provided for by Section 3700 of the Labor Code, for the performance of the work for which this permit is issued.  I have and will maintain worker's compensation insurance, as required by Section 3700 of the Labor Code, for performance of the work for which this permit is issued. My worker's compensation insurance carrier and policy number are:  Name of Agent
WOF WARN PENAI AS PR I here	RKER'S COMPENSATION DECLARATION  NING: FAILURE TO SECURE WORKERS' COMPENSATION COVERAGE IS UNLAWFUL, AND SHALL SUBJECT AN EMPLOYER TO CRIMINAL LITIES AND CIVIL FINES UP TO ONE HUNDRED THOUSAND DOLLARS (\$100,000), IN ADDITION TO THE COST OF COMPENSATION, DAMAGES ROVIDED FOR IN SECTION 3706 OF THE LABOR CODE, INTEREST, AND ATTORNEY'S FEES.  Beby affirm under penalty of perjury one of the following declarations:  I have and will maintain a certificate of consent to self-insure for workers' compensation, issued by the Director of Industrial Relations as provided for by Section 3700 of the Labor Code, for the performance of the work for which this permit is issued.  I have and will maintain worker's compensation insurance, as required by Section 3700 of the Labor Code, for performance of the work for which this permit is issued. My worker's compensation insurance carrier and policy number are:  Name of Agent
WOF WARN PENAI AS PR I here	RKER'S COMPENSATION DECLARATION  NING: FAILURE TO SECURE WORKERS' COMPENSATION COVERAGE IS UNLAWFUL, AND SHALL SUBJECT AN EMPLOYER TO CRIMINAL LITIES AND CIVIL FINES UP TO ONE HUNDRED THOUSAND DOLLARS (\$100,000), IN ADDITION TO THE COST OF COMPENSATION, DAMAGES ROVIDED FOR IN SECTION 3706 OF THE LABOR CODE, INTEREST, AND ATTORNEY'S FEES.  Beby affirm under penalty of perjury one of the following declarations:  I have and will maintain a certificate of consent to self-insure for workers' compensation, issued by the Director of Industrial Relations as provided for by Section 3700 of the Labor Code, for the performance of the work for which this permit is issued.  I have and will maintain worker's compensation insurance, as required by Section 3700 of the Labor Code, for performance of the work for which this permit is issued. My worker's compensation insurance carrier and policy number are:  Name of Agent
WOF WARN PENAI AS PR I here	RKER'S COMPENSATION DECLARATION  NING: FAILURE TO SECURE WORKERS' COMPENSATION COVERAGE IS UNLAWFUL, AND SHALL SUBJECT AN EMPLOYER TO CRIMINAL ALTIES AND CIVIL FINES UP TO ONE HUNDRED THOUSAND DOLLARS (\$100,000), IN ADDITION TO THE COST OF COMPENSATION, DAMAGES COVIDED FOR IN SECTION 3706 OF THE LABOR CODE, INTEREST, AND ATTORNEY'S FEES.  Beby affirm under penalty of perjury one of the following declarations:  I have and will maintain a certificate of consent to self-insure for workers' compensation, issued by the Director of Industrial Relations as provided for by Section 3700 of the Labor Code, for the performance of the work for which this permit is issued.  I have and will maintain worker's compensation insurance, as required by Section 3700 of the Labor Code, for performance of the work for which this permit is issued. My worker's compensation insurance carrier and policy number are:  Name of Agent
WOF WARN PENAI AS PR I here	RKER'S COMPENSATION DECLARATION  NING: FAILURE TO SECURE WORKERS' COMPENSATION COVERAGE IS UNLAWFUL, AND SHALL SUBJECT AN EMPLOYER TO CRIMINAL LITIES AND CIVIL FINES UP TO ONE HUNDRED THOUSAND DOLLARS (\$100,000), IN ADDITION TO THE COST OF COMPENSATION, DAMAGES ROVIDED FOR IN SECTION 3706 OF THE LABOR CODE, INTEREST, AND ATTORNEY'S FEES.  Beby affirm under penalty of perjury one of the following declarations:  I have and will maintain a certificate of consent to self-insure for workers' compensation, issued by the Director of Industrial Relations as provided for by Section 3700 of the Labor Code, for the performance of the work for which this permit is issued.  I have and will maintain worker's compensation insurance, as required by Section 3700 of the Labor Code, for performance of the work for which this permit is issued. My worker's compensation insurance carrier and policy number are:
WOF WARN PENAL AS PR I here	RKER'S COMPENSATION DECLARATION  NING: FAILURE TO SECURE WORKERS' COMPENSATION COVERAGE IS UNLAWFUL, AND SHALL SUBJECT AN EMPLOYER TO CRIMINAL SALTIES AND CIVIL FINES UP TO ONE HUNDRED THOUSAND DOLLARS (\$100,000), IN ADDITION TO THE COST OF COMPENSATION, DAMAGES ROVIDED FOR IN SECTION 3706 OF THE LABOR CODE, INTEREST, AND ATTORNEY'S FEES.  Beby affirm under penalty of perjury one of the following declarations:  I have and will maintain a certificate of consent to self-insure for workers' compensation, issued by the Director of Industrial Relations
WOI WARN PENA AS PR	RKER'S COMPENSATION DECLARATION  NING: FAILURE TO SECURE WORKERS' COMPENSATION COVERAGE IS UNLAWFUL, AND SHALL SUBJECT AN EMPLOYER TO CRIMINAL ALTIES AND CIVIL FINES UP TO ONE HUNDRED THOUSAND DOLLARS (\$100,000), IN ADDITION TO THE COST OF COMPENSATION, DAMAGES ROVIDED FOR IN SECTION 3706 OF THE LABOR CODE, INTEREST, AND ATTORNEY'S FEES.  Seby affirm under penalty of perjury one of the following declarations:
WOI WARN PENA AS PR	RKER'S COMPENSATION DECLARATION  NING: FAILURE TO SECURE WORKERS' COMPENSATION COVERAGE IS UNLAWFUL, AND SHALL SUBJECT AN EMPLOYER TO CRIMINAL LITIES AND CIVIL FINES UP TO ONE HUNDRED THOUSAND DOLLARS (\$100,000), IN ADDITION TO THE COST OF COMPENSATION, DAMAGES ROVIDED FOR IN SECTION 3706 OF THE LABOR CODE, INTEREST, AND ATTORNEY'S FEES.
Date:	09/21/2017 Signature of Property Owner or Authorized Agent
excep permi I unde	y signature below I certify that I am the property owner or authorized to act on the property owner's behalf, and I acknowledge that, of for my personal residence in which I must have resided for at least one year prior to completion of the improvements covered by this it, I cannot legally sell a structure that I have built as an owner-builder if it has not been constructed in its entirety by licensed contractors. Iterstand that a copy of the applicable law, Section 7044 of the Business and Professions Code, is available upon request when this cation is submitted or at the following Web site: http://www.leginfo.ca.gov/calaw.html.
	I am exempt from licensure under the Contractors' State License Law for the following reason:
	improves thereon, and who contracts for such projects with a contractor(s) licensed pursuant to the Contractor's State License Law).
	I, as owner of the property, am exclusively contracting with licensed contractors to construct the project(Sec. 7044, Business and Professional Code: The Contractor's State License Law does not apply to an owner of property who builds or
	I, as owner of the property, or my employees with wages as their sole compensation, will do the work, and the structure is not intended or offered for sale (Sec. 7044, Business and Professional Code: The Contractor's State License Law does not apply to an owner of property who builds or improves thereon, and who does such work himself or herself or though his or her own employees, provided that such improvement is solid within one year of completion, the owner-builder will
Busine to issu Contr	by affirm under penalty of perjury that I am exempt from the Contractor's State License Law for the following reason (Sec. 7031.d, less and Professions Code: Any city or county that requires a permit to construct, alter, improve, demolish, or repair any structure, prior uance, also requires the applicant for the permit to file a signed statement that he or she is licensed pursuant to the provisions of the ractor's State License Law (Chapter 9 (commencing with Section 7000) of Division 3 of the Business and Professional Code) or that he or seempt therefrom and the basis for the alleged exemption. Any violation of Section 7031.5 by any applicant for a permit subjects the
OWI	NER - BUILDER DECLARATION
 *********	:: 09/21/2017 Contractor Signature: Wheel South
 Date:	nse Class: <u>C-45</u> License No.: <u>782854</u>
Licen	
Code, a	by affirm under penalty of perjury that I am licensed under provisions of Chapter 9 (commencing with Section 7000) of Division 3 of the Business and Professio and my license is in full force and effect.



#### CITY OF FONTANA

#### **Department Of Building & Safety**

8353 Sierra Avenue, Fontana, CA 92335-3528 (909) 350-7640 Inspection Requests: (909) 350-7693



Job Address: 17001 UPLAND AV

Permit Number: BLD19-001826

APN: 019203126

Tract#:

Lot #:

Permit Type: BUILDING

Issue Date: 04/25/2019

Description: PERMIT FOR T-MOBILE CELL SITE MODIFICATIONS - REMOVE

AND REPLACE (3) EXISITING ANTENNAS. (3) RRU'S WITH NEW RADIO 4449 (RRU'S); INSTALLATION OF (1) NEW HYBRID CABLE AND REPLACE

EXISITNG BREAKER WITH NEW BREAKER.

#### ALL MATERIALS SHALL BE INSTALLED PER MANUFACTURER SPECIFICATIONS FOR HIGH WIND AREA.

Code Year: 2016 Occ Group(s): Specific Plan: Census Code: OS - OTHER STUFF Const Type: # Stories: 0 Non-Res Floor Area: 0 Non-Res Canopy: 0 Fire Sprinkler: **Property Faces:** Set Backs: Valuation: \$15,000.00 Front: Rear: Left: Right:

Applicant (Issued To):

**CHRIS VOSS** 

Owner:

FONTANA PUBLIC FINANCING AUTHO 8353 SIERRA AVE FONTANA, CA 92335

Contractor:

**ERICSSON INC** 6300 LEGACY DR PLANO, TX 75024

(469) 266-7025

Architect:

	Fee Summary	<u>:</u>	
Fee Details	<u>Amount</u>	<u>Paid</u>	<u>Due</u>
OTHER FEES	\$30.20	\$30.20	\$0.00
PC BUILDING	\$0.00	\$0.00	\$0.00
BUILDING PERMIT FEES	\$151.00	\$151.00	\$0.00
Fee Totals:	\$181.20	\$181.20	\$0.00

I DO HEREBY AGREE that all work in connection with this Department of Building & Safety permit shall comply with all the laws and requirements of the State of California, herein called the State, and the City of Fontana, herein called the City, and I hereby certify that in performance of said work, I shall not violate any State law, including provisions for workers' compensation insurance, licenses and other regulations of the State. I agree to hold the City harmless from any and all liability for personal injury and property damage caused by any work done by me, my employees, agents or representatives on the premise. I agree that this permit shall not make the City subject to any claim for liability arising from any work done thereunder and I agree to pay the amount of such claim against the City. (I certify that I have read this application and state that the information that I have provided and all information, on both front and back, is correct. I agree to comply with all City and County ordinances and State laws relating to building construction, and hereby authorize representatives of the City to enter upon the above-mentioned property for inspection purposes.)

Date4/25/2019 Signature -

NOTE: Owner shall be responsible for the legal and actual physical setbacks from the property line as required by City ordinance. This permit will expire if work is not commenced within 180 days after the date of issuance, or if work is suspended for 180 days, or per City ordinance. The Issuance of this permit and/or approval of plans, specifications and/or computations shall not be construed to permit, or approve, any violation of any provision of any State, County, or City code, ordinance or law. Permits presuming to give authority to violate or cancel the provisions of such codes, ordinances, or laws shall not be valid.

Inspector Illine 899 Permit Final:

	SED CONTRACTOR DECLARATION	
	affirm under penalty of perjury that I am licensed under provisions of Chapter 9 (commencing with Section 7000) of Division 3 of the Business and Profes d my license is in full force and effect.	sio
1111	2-Class: C+7, A; B, C10 License No.: 698896	
 Same in in	A service former former	
	ER - BUILDER DECLARATION	
Busines to issua Contrac	y affirm under penalty of perjury that I am exempt from the Contractor's State License Law for the following reason (Sec. 7031.d, s and Professions Code: Any city or county that requires a permit to construct, alter, improve, demolish, or repair any structure, prior nce, also requires the applicant for the permit to file a signed statement that he or she is licensed pursuant to the provisions of the tor's State License Law (Chapter 9 (commencing with Section 7000) of Division 3 of the Business and Professional Code) or that he or xempt therefrom and the basis for the alleged exemption. Any violation of Section 7031.5 by any applicant for a permit subjects the	
	I, as owner of the property, or my employees with wages as their sole compensation, will do the work, and the structure is not intended or offered for sale (Sec. 7044, Business and Professional Code: The Contractor's State License Law does not apply to an owner of property who builds or improves thereon, and who does such work himself or herself or though his or her own employees, provided that such improvement is solid within one year of completion, the owner-builder will	
	I, as owner of the property, am exclusively contracting with licensed contractors to construct the project(Sec. 7044, Business and Professional Code: The Contractor's State License Law does not apply to an owner of property who builds or improves thereon, and who contracts for such projects with a contractor(s) licensed pursuant to the Contractor's State License Law).	
	I am exempt from licensure under the Contractors' State License Law for the following reason:	_
applicat	stand that a copy of the applicable law, Section 7044 of the Business and Professions <b>Code</b> , is available upon request when the following Web site: http://www.leginfo.ca.gov/calaw.html.  1/25/2019 Signature of Property Owner or Authorized Agent	nis
WORK	KER'S COMPENSATION DECLARATION	
PENALT	NG: FAILURE TO SECURE WORKERS' COMPENSATION COVERAGE IS UNLAWFUL, AND SHALL SUBJECT AN EMPLOYER TO CRIMINALIES AND CIVIL FINES UP TO ONE HUNDRED THOUSAND DOLLARS (\$100,000), IN ADDITION TO THE COST OF COMPENSATION, DAMAG VIDED FOR IN SECTION 3706 OF THE LABOR CODE, INTEREST, AND ATTORNEY'S FEES.	
I hereby	affirm under penalty of perjury one of the following declarations:	
	I have and will maintain a certificate of consent to self-insure for workers' compensation, issued by the Director of Industrial Relatio as provided for by Section 3700 of the Labor <b>Code</b> , for the performance of the work for which this permit is issued.	ns
	I have and will maintain worker's compensation insurance, as required by Section 3700 of the Labor Code, for performance of the work for which this permit is issued. My worker's compensation insurance carrier and policy number are:	
	Name of AgentPhone #:	
	Carrier ACE AMERICAN INSURANCE CON Policy No WLRC64785692 Expiration Date: 05/01/2019	
Ш	I certify that, in the performance of the work for which this permit is issued, I shall not employ any person in any manner so as to become subject to the workers' compensation laws of California, and agree that, if I should become subject to the workers' compensation provisions of Section 3700 of the Labor <b>Code</b> , I shall forthwith comply with those provisions.	
Signatur	re of Applicant	
I hereby	ARATION REGARDING CONSTRUCTION LENDING AGENCY affirm under penalty of perjury that there ( _ ) is ( _ ) is not a construction lending agency for the performance of the work for which mit is issued. (Sec 3097, Civ.C.)	
	s Name Branch	
	s Address	
Signatu	re of Applicant	



#### **Building Permit**

#### CITY OF FONTANA

Department Of Building & Safety

8353 Sierra Avenue, Fontana, CA 92335-3528 (909) 350-7640 Inspection Requests: (909) 350-7693



Job Address: 17001 UPLAND AV

APN: 019203126

Tract #:

Lot #:

Permit Type: ALTERNATE ENERGY

Issue Date: 11/19/2019

Permit Number: BLD19-005734

Description: PERMIT FOR PV SYSTEM TO INCLUDE ROOF MOUNTED BALLAST SYSTEM AT DSO/EAST ANNEX, 108 MODS, 2,728 SF. [CITY PROJECT - FEE EXEMPT]

Front:

ALL MATERIALS SHALL BE INSTALLED PER MANUFACTURER SPECIFICATIONS FOR HIGH WIND AREA.

Left:

Code Year: 2016 Const Type: Occ Group(s): # Stories: 0 Specific Plan:

Rear:

Census Code: AE - ALTERNATE ENERGY

Fire Sprinkler:

Property Faces:

Set Backs:

Non-Res Living Area: 0

Non-Res Canopy: 0

Right:

Valuation: \$130,988.00

Applicant (Issued To):

**DESERT SOLAR DBA DS ENERGY SOLUTIONS** 

Owner:

FONTANA PUBLIC FINANCING AUTHO 8353 SIERRA AVE FONTANA, CA 92335

Contractor:

DESERT SOLAR DBA DS ENERGY SOLUTIONS 18231 STODDARD WELLS RD VICTORVILLE, CA 92394

(844) 373-6374

Architect:

I DO HEREBY AGREE that all work in connection with this Department of Building & Safety permit shall comply with all the laws and requirements of the State of California, herein called the State, and the City of Fontana, herein called the City, and I hereby certify that in performance of said work, I shall not violate any State law, including provisions for workers' compensation insurance, licenses and other regulations of the State. I agree to hold the City harmless from any and all liability for personal injury and property damage caused by any work done by me, my employees, agents or representatives on the premise. I agree that this permit shall not make the City subject to any claim for liability arising from any work done thereunder and I agree to pay the amount of such claim against the City. (I certify that I have read this application and state that the information that I have provided and all information, on both front and back, is correct. I agree to comply with all City and County ordinances and State laws relating to building construction, and hereby authorize representatives of the City to enter upon the above-mentioned property for inspection purposes.)

Fee Summary:

Fee Details Amount Paid Due

Fee Totals:

NOTE: Owner shall be responsible for the legal and actual physical setbacks from the property line as required by City ordinance. This permit will expire if work is not commenced within 180 days after the date of issuance, or if work is suspended for 180 days, or per City ordinance. The issuance of this permit and/or approval of plans, specifications and/or computations shall not be construed to permit, or approve, any violation of any provision of any State, County, or City code, ordinance or law. Permits presuming to give authority to violate or cancel the provisions of such codes, ordinances, or laws shall not be valid.

899 Permit Final: Inspector Wtth August Date 4/27 3020

	LICENSED CONTRACTOR DECLARATION
	I hereby affirm under penalty of perjury that I am licensed under provisions of Chapter 9 (commencing with Section 7000) of Division 3 of the Business and Professions Code, and my license is in full force and effect.
	License Class: B License No.: 942290
	Date: 11/19/2019 Contractor Signature:
<del>,</del>	OWALED DELINE DECLARATION
	OWNER - BUILDER DECLARATION
	I hereby affirm under penalty of perjury that I am exempt from the Contractor's State License Law for the following reason (Sec. 7031.d, Business and Professions Code: Any city or county that requires a permit to construct, alter, improve, demolish, or repair any structure, prior to issuance, also requires the applicant for the permit to file a signed statement that he or she is licensed pursuant to the provisions of the Contractors State License Law (Chapter 9 (commencing with Section 7000) of Division 3 of the Business and Professional Code) or that he or she is exempt therefrom and the basis for the alleged exemption. Any violation of Section 7031.5 by any applicant for a permit subjects the applicant to a civil penalty of not more than five hundred dollars (\$500).):
	I, as owner of the property, or my employees with wages as their sole compensation, will do the work, and the structure is not intended or offered for sale (Sec. 7044, Business and Professional Code: The Contractor's State License Law does not apply to an owner of property who builds or improves thereon, and who does such work himself or herself or though his or her own employees, provided that such improvement is solid within one year of completion, the owner-builder will have the
	I, as owner of the property, am exclusively contracting with licensed contractors to construct the project(Sec. 7044, Business and Professional Code: The Contractor's State License Law does not apply to an owner of property who builds or improves thereon, and who contracts for such projects with a contractor(s) licensed pursuant to the Contractor's State License Law).
	I am exempt from licensure under the Contractors' State License Law for the following reason:
	By my signature below I certify that I am the property owner or authorized to act on the property owner's behalf, and I acknowledge that, except for my personal residence in which I must have resided for at least one year prior to completion of the improvements covered by this permit, I cannot legally sell a structure that I have built as an owner-builder if it has not been constructed in its entirety by licensed contractors. I understand that a copy of the applicable law, Section 7044 of the Business and Professions <b>Code</b> , is available upon request when this application is submitted
	or at the following Web site: http://www.leginfo.ca.gov/calaw.html.
	or at the following Web site: http://www.leginfo.ca.gov/calaw.html.
-	or at the following Web site: http://www.leginfo.ca.gov/calaw.html.  Date: Signature of Property Owner or Authorized Agent
	or at the following Web site: http://www.leginfo.ca.gov/calaw.html.  Date: Signature of Property Owner or Authorized Agent  WORKER'S COMPENSATION DECLARATION  WARNING: FAILURE TO SECURE WORKERS' COMPENSATION COVERAGE IS UNLAWFUL, AND SHALL SUBJECT AN EMPLOYER TO CRIMINAL PENALTIES AND CIVIL FINES UP TO ONE HUNDRED THOUSAND DOLLARS (\$100,000), IN ADDITION TO THE COST OF COMPENSATION, DAMAGES AS
	or at the following Web site: http://www.leginfo.ca.gov/calaw.html.  Date: Signature of Property Owner or Authorized Agent
	or at the following Web site: http://www.leginfo.ca.gov/calaw.html.  Date: Signature of Property Owner or Authorized Agent
	or at the following Web site: http://www.leginfo.ca.gov/calaw.html.  Date: Signature of Property Owner or Authorized Agent  WORKER'S COMPENSATION DECLARATION  WARNING: FAILURE TO SECURE WORKERS' COMPENSATION COVERAGE IS UNLAWFUL, AND SHALL SUBJECT AN EMPLOYER TO CRIMINAL PENALTIES AND CIVIL FINES UP TO ONE HUNDRED THOUSAND DOLLARS (\$100,000), IN ADDITION TO THE COST OF COMPENSATION, DAMAGES AS PROVIDED FOR IN SECTION 3706 OF THE LABOR CODE, INTEREST, AND ATTORNEY'S FEES.  I hereby affirm under penalty of perjury one of the following declarations:  I have and will maintain a certificate of consent to self-insure for workers' compensation, issued by the Director of Industrial Relations as provided for by Section 3700 of the Labor Code, for the performance of the work for which this permit is issued.
	or at the following Web site: http://www.leginfo.ca.gov/calaw.html.  Date: Signature of Property Owner or Authorized Agent  WORKER'S COMPENSATION DECLARATION  WARNING: FAILURE TO SECURE WORKERS' COMPENSATION COVERAGE IS UNLAWFUL, AND SHALL SUBJECT AN EMPLOYER TO CRIMINAL PENALTIES AND CIVIL FINES UP TO ONE HUNDRED THOUSAND DOLLARS (\$100,000), IN ADDITION TO THE COST OF COMPENSATION, DAMAGES AS PROVIDED FOR IN SECTION 3706 OF THE LABOR CODE, INTEREST, AND ATTORNEY'S FEES.  I hereby affirm under penalty of perjury one of the following declarations:  I have and will maintain a certificate of consent to self-insure for workers' compensation, issued by the Director of Industrial Relations as provided for by Section 3700 of the Labor Code, for the performance of the work for which this permit is issued.  I have and will maintain worker's compensation insurance, as required by Section 3700 of the Labor Code, for performance of the work for which this permit is issued. My worker's compensation insurance carrier and policy number are:
	or at the following Web site: http://www.leginfo.ca.gov/calaw.html.  Date: Signature of Property Owner or Authorized Agent  WORKER'S COMPENSATION DECLARATION  WARNING: FAILURE TO SECURE WORKERS' COMPENSATION COVERAGE IS UNLAWFUL, AND SHALL SUBJECT AN EMPLOYER TO CRIMINAL PENALTIES AND CIVIL FINES UP TO ONE HUNDRED THOUSAND DOLLARS (\$100,000), IN ADDITION TO THE COST OF COMPENSATION, DAMAGES AS PROVIDED FOR IN SECTION 3706 OF THE LABOR CODE, INTEREST, AND ATTORNEY'S FEES.  I hereby affirm under penalty of perjury one of the following declarations  I have and will maintain a certificate of consent to self-insure for workers' compensation, issued by the Director of Industrial Relations as provided for by Section 3700 of the Labor Code, for the performance of the work for which this permit is issued.  I have and will maintain worker's compensation insurance, as required by Section 3700 of the Labor Code, for performance of the work for which this permit is issued. My worker's compensation insurance carrier and policy number are:  Name of Agent Phone #
	or at the following Web site: http://www.leginfo.ca.gov/calaw.html.  Date: Signature of Property Owner or Authorized Agent
	Or at the following Web site: http://www.leginfo.ca.gov/calaw.html.  Date: Signature of Property Owner or Authorized Agent  WORKER'S COMPENSATION DECLARATION  WARNING: FAILURE TO SECURE WORKERS' COMPENSATION COVERAGE IS UNLAWFUL, AND SHALL SUBJECT AN EMPLOYER TO CRIMINAL PENALTIES AND CIVIL FINES UP TO ONE HUNDRED THOUSAND DOLLARS (\$100,000), IN ADDITION TO THE COST OF COMPENSATION, DAMAGES AS PROVIDED FOR IN SECTION 3706 OF THE LABOR CODE, INTEREST, AND ATTORNEY'S FEES.  I hereby affirm under penalty of perjury one of the following declarations  I have and will maintain a certificate of consent to self-insure for workers' compensation, issued by the Director of Industrial Relations as provided for by Section 3700 of the Labor Code, for the performance of the work for which this permit is issued.  I have and will maintain worker's compensation insurance, as required by Section 3700 of the Labor Code, for performance of the work for which this permit is issued. My worker's compensation insurance carrier and policy number are:  Name of Agent Phone #  Carrier: WORKERS COMP Policy No: C66788234 Expiration Date: 10/01/2020  I certify that, in the performance of the work for which this permit is issued, I shall not employ any person in any manner so as to become subject to the workers' compensation laws of California, and agree that, if I should become subject to the workers' compensation provisions of Section 3700 of the Labor Code, I shall forthwith comply with those provisions.  Signature of Applicant  DECLARATION REGARDING CONSTRUCTION LENDING AGENCY I hereby affirm under penalty of perjury that there () is () is not a construction lending agency for the performance of the work for which this
	or at the following Web site: http://www.leginfo.ca.gov/calaw.html.  Date: Signature of Property Owner or Authorized Agent  WORKER'S COMPENSATION DECLARATION  WARNING: FAILURE TO SECURE WORKERS' COMPENSATION COVERAGE IS UNLAWFUL, AND SHALL SUBJECT AN EMPLOYER TO CRIMINAL PENALTIES AND CIVIL FINES UP TO ONE HUNDRED THOUSAND DOLLARS (\$1200,000), IN ADDITION TO THE COST OF COMPENSATION, DAMAGES AS PROVIDED FOR IN SECTION 3706 OF THE LABOR CODE, INTEREST, AND ATTORNEY'S FEES.  I hereby affirm under penalty of perjury one of the following declarations:  I have and will maintain a certificate of consent to self-insure for workers' compensation, issued by the Director of Industrial Relations as provided for by Section 3700 of the Labor Code, for the performance of the work for which this permit is issued.  I have and will maintain worker's compensation insurance, as required by Section 3700 of the Labor Code, for performance of the work for which this permit is issued. My worker's compensation insurance carrier and policy number are:  Name of Agent Phone #  Carrier: WORKERS COMP Policy No: C66788234 Expiration Date: 10/01/2020  I certify that, in the performance of the work for which this permit is issued, I shall not employ any person in any manner so as to become subject to the workers' compensation laws of California, and agree that, if I should become subject to the workers' compensation provisions of Section 3700 of the Labor Code, I shall forthwith comply with those provisions.  Signature of Applicant  DECLARATION REGARDING CONSTRUCTION LENDING AGENCY
	Or at the following Web site: http://www.leginfo.ca.gov/calaw.html.  Date: Signature of Property Owner or Authorized Agent  WORKER'S COMPENSATION DECLARATION  WARNING: FAILURE TO SECURE WORKERS' COMPENSATION COVERAGE IS UNLAWFUL, AND SHALL SUBJECT AN EMPLOYER TO CRIMINAL PENALTIES AND CIVIL FINES UP TO ONE HUNDRED THOUSAND DOLLARS (\$100,000), IN ADDITION TO THE COST OF COMPENSATION, DAMAGES AS PROVIDED FOR IN SECTION 3750 OF THE LABOR CODE, INTEREST, AND ATTORNEY'S FEES.  I hereby affirm under penalty of perjury one of the following declarations  I have and will maintain a certificate of consent to self-insure for workers' compensation, issued by the Director of Industrial Relations as provided for by Section 3700 of the Labor Code, for the performance of the work for which this permit is issued.  I have and will maintain worker's compensation insurance, as required by Section 3700 of the Labor Code, for performance of the work for which this permit is issued. My worker's compensation insurance carrier and policy number are:  Name of Agent Phone #  Carrier: WORKERS COMP Policy No: C66788234 Expiration Date: 10/01/2020  I certify that, in the performance of the work for which this permit is issued, I shall not employ any person in any manner so as to become subject to the workers' compensation laws of California, and agree that, if I should become subject to the workers' compensation provisions of Section 3700 of the Labor Code, I shall forthwith comply with those provisions.  Signature of Applicant  DECLARATION REGARDING CONSTRUCTION LENDING AGENCY  I hereby affirm under penalty of perjury that there (_ ) is (_ ) is not a construction lending agency for the performance of the work for which this permit is issued. (Sec 3097, Civ.C.)



#### Application for Building Permit

### CITY OF FONTANA

**Department Of Building & Safety** 

8353 Sierra Avenue, Fontana, CA 92335-3528 (909) 350-7640 Inspection Requests: (909) 350-7693



Job Address: 17001 UPLAND AV

Permit Number: BLD16-004175

APN: 019203126

Tract #:

Lot #:

Permit Type: COMBINATION

Issue Date: 03/28/2017

Description: PERMIT FOR A T-MOBILE CELL SITE MODIFICATION

TO INSTALL (3) NEW RRU'S ON EXISTING SITE AND PAINT TO MATCH AS REQUIRED

#### ALL MATERIALS SHALL BE INSTALLED PER MANUFACTURER SPECIFICATIONS FOR HIGH WIND AREA.

Census Code: OS - OTHER STUFF Code Year: 2013 Specific Plan: Occ Group(s): # Stories: 0 Non-Res Floor Area: 0 Non-Res Canopy: 0 Fire Sprinkler: Const Type: Left: Right: Valuation: \$12,000.00 **Property Faces:** Set Backs: Front: Rear:

Applicant (Issued To):

**CHRIS VOSS** 

Owner:

FONTANA PUBLIC FINANCING AUTHO 8353 SIERRA AVE FONTANA, CA 92335

Contractor:

JITNEY COMPANY INC **1541 COMMERCE ST CORONA, CA 92880** 

(951) 888-1122

Architect:

I DO HEREBY AGREE that all work in connection with this Department of Building & Safety permit shall comply with all the laws and requirements of the State of California, herein called the State, and the City of Fontana, herein called the City, and I hereby certify that in performance of said work, I shall not violate any State law, including provisions for workers' compensation insurance, licenses and other regulations of the State. I agree to hold the City harmless from any and all liability for personal injury and property damage caused by any work done by me, my employees, agents or representatives on the premise. I agree that this permit shall not make the City subject to any claim for liability arising from any work done thereunder and I agree to pay the amount of such claim against the City. (I certify that I have read this application and state that the information that I have provided and all information, on both front and back, is correct. I agree to comply with all City and County ordinances and State laws relating to building construction, and hereby authorize representatives of the City to enter upon the above-mentioned property for inspection purposes.)

	Fee Summary	<u>:</u>	
Fee Details	Amount	<u>Paid</u>	<u>Due</u>
OTHER FEES	\$32.36	\$32.36	\$0.00
PC BUILDING	\$0.00	\$0.00	\$0.00
PC ELECTRICAL	\$231.00	\$231.00	\$0.00
ELECTRICAL PERMITS	\$426.00	\$426.00	\$0.00
FIRE FEES	\$155.00	\$155.00	\$0.00
Fee Totals:	\$844.36	\$844.36	\$0.00

NOTE: Owner shall be responsible for the legal and actual physical setbacks from the property line as required by City ordinance. This permit will expire if work is not commenced within 180 days after the date of issuance, or if work is suspended for 180 days, or per City ordinance. The issuance of this permit and/or approval of plans, specifications and/or computations shall not be construed to permit, or approve, any violation of any provision of any State, County, or City code, ordinance or law. Permits presuming to give authority to violate or cancel the provisions of such codes, ordinances, or laws shall not be valid.

Date 2/24/2017

899 Permit Final:

LICENSED CONTRACTOR DECLARATION
I hereby affirm under penalty of perjury that I am licensed under provisions of Chapter 9 (commencing with Section 7000) of Division 3 of the Business and Professions Code, and my license is in full force and effect.
License Class: A, B, C10 License No.: 719304
Date: 03/28/2017 Contractor Signature:
OWNER - BUILDER DECLARATION
I hereby affirm under penalty of perjury that I am exempt from the Contractor's State License Law for the following reason (Sec. 7031.d, Business and Professions Code: Any city or county that requires a permit to construct, alter, improve, demolish, or repair any structure, prior to issuance, also requires the applicant for the permit to file a signed statement that he or she is licensed pursuant to the provisions of the Contractor's State License Law (Chapter 9 (commencing with Section 7000) of Division 3 of the Business and Professional Code) or that he or she is exempt therefrom and the basis for the alleged exemption. Any violation of Section 7031.5 by any applicant for a permit subjects the applicant to a civil penalty of not more than five hundred dollars (\$500).):
I, as owner of the property, or my employees with wages as their sole compensation, will do the work, and the structure is not intended or offered for sale (Sec. 7044, Business and Professional Code: The Contractor's State License Law does not apply to an owner of property who builds or improves thereon, and who does such work himself or herself or though his or her own employees, provided that such improvement is solid within one year of completion, the owner-builder will have the
I, as owner of the property, am exclusively contracting with licensed contractors to construct the project(Sec. 7044, Business and Professional Code: The Contractor's State License Law does not apply to an owner of property who builds or improves thereon, and who contracts for such projects with a contractor(s) licensed pursuant to the Contractor's State License Law).
I am exempt from licensure under the Contractors' State License Law for the following reason:
cannot legally sell a structure that I have built as an owner-builder if it has not been constructed in its entirety by licensed contractors. I understand that a copy of the applicable law, Section 7044 of the Business and Professions <b>Code</b> , is available upon request when this application is submitted or at the following Web site: http://www.leginfo.ca.gov/calaw.html.  Date: 03/28/2017 Signature of Property Owner or Authorized Agent
 WODVEDIC COMPENSATION DECLARATION
WORKER'S COMPENSATION DECLARATION  WARNING: FAILURE TO SECURE WORKERS' COMPENSATION COVERAGE IS UNLAWFUL, AND SHALL SUBJECT AN EMPLOYER TO CRIMINAL PENALTIES AND CIVIL FINES UP TO ONE HUNDRED THOUSAND DOLLARS (\$100,000), IN ADDITION TO THE COST OF COMPENSATION, DAMAGES AS PROVIDED FOR IN SECTION 3706 OF THE LABOR CODE, INTEREST, AND ATTORNEY'S FEES.
I hereby affirm under penalty of perjury one of the following declarations:
I have and will maintain a certificate of consent to self-insure for workers' compensation, issued by the Director of Industrial Relations as provided for by Section 3700 of the Labor <b>Code</b> , for the performance of the work for which this permit is issued.
I have and will maintain worker's compensation insurance, as required by Section 3700 of the Labor Code, for performance of the work for which this permit is issued. My worker's compensation insurance carrier and policy number are:
Name of Agent Phone #:
Carrier STATE COMPENSATION INSURAN Policy No 9022086 Expiration Date: 08/15/2017
I certify that, in the performance of the work for which this permit is issued, I shall not employ any person in any manner so as to become subject to the workers' compensation laws of California, and agree that, if I should become subject to the workers' compensation provisions of Section 3700 of the Labor <b>Code</b> , I shall forthwith comply with those provisions.
 Signature of Applicant Wh. W.
DECLARATION REGARDING CONSTRUCTION LENDING AGENCY I hereby affirm under penalty of perjury that there (_) is (_) is not a construction lending agency for the performance of the work for which this permit is issued. (Sec 3097, Civ.C.)
Lender's Name Branch Lender's Address
Signature of Applicant  Mh. W.

į,



#### Application for Building Permit

## **CITY OF FONTANA**

**Department Of Building & Safety** 

8353 Sierra Avenue, Fontana, CA 92335-3528 (909) 350-76

Inspection Requests: (909) 350-7693

~COMPLETED

Job Address: 17001 UPLAND AV

Permit Number: BLD12-002184

APN: 019203126

Tract #:

Lot #:

Permit Type: COMBINATION

Issue Date: 05/07/2013

Description: PERMIT FOR CELL SITE MODIFICATIONS

- 1. REMOVE & REPLACE WITH 3NEW TMS
- 2. REMOVE 12 TMAS & REPLACE 3 NEW TMAS
- 3. INSTALL 1 NEW CABLE
- 4 LIPGRADE EXISTING CARINET

#### ALL MATERIALS SHALL BE INSTALLED PER MANUFACTURER SPECIFICATIONS FOR HIGH WIND AREA.

Left:

Code Year: 210

Occ Group(s):

Specific Plan:

Census Code: OS - OTHER STUFF

Const Type:

c Group(s).

Non-Res Floor Area: 0

Non-Res Canopy: 0

Fire Sprinkler:

**Property Faces:** 

# Stories: 0 Set Backs:

Front:

Rear:

Right:

Valuation: \$0.00

**Applicant (Issued To):** 

ANTHONY SERPA FOR RLS

Owner:

FONTANA PUBLIC FINANCING AUTHO 8353 SIERRA AVE FONTANA, CA 92335

**Contractor:** 

WIRELESS ACCESS MANAGEMENT 8821 ARABIAN FILLY AVE LAS VEGAS, 89143

**Architect:** 

899 Permit Final:

I DO HEREBY AGREE that all work in connection with this Department of Building & Safety permit shall comply with all the laws and requirements of the State of California, herein called the State, and the City of Fontana, herein called the City, and I hereby certify that in performance of said work, I shall not violate any State law, including provisions for workers' compensation insurance, licenses and other regulations of the State. I agree to hold the City harmless from any and all liability for personal injury and property damage caused by any work done by me, my employees, agents or representatives on the premise. I agree that this permit shall not make the City subject to any claim for liability arising from any work done thereunder and I agree to pay the amount of such claim against the City. (I certify that I have read this application and state that the information that I have provided and all information, on both front and back, is correct. I agree to comply with all City and County ordinances and State laws relating to building construction, and hereby authorize representatives of the City to enter upon the above-mentioned property for inspection purposes.)

	Fee Summary	•	
Fee Details	Amount	<u>Paid</u>	<u>Due</u>
BUILDING PERMIT FEES	\$346.00	\$346.00	\$0.00
OTHER FEES	\$44.55	\$44.55	\$0.00
PC ELECTRICAL	\$134.00	\$134.00	\$0.00
Fee Totals:	\$524.55	\$524.55	\$0.00

NOTE: Owner shall be responsible for the legal and actual physical setbacks from the property line as required by City ordinance. This permit will expire if work is not commenced within 180 days after the date of issuance, or if work is suspended for 180 days, or per City ordinance. The issuance of this permit and/or approval of plans, specifications and/or computations shall not be construed to permit, or approve, any violation of any provision of any State, County, or City code, ordinance or law. Permits presuming to give authority to violate or cancel the provisions of such codes, ordinances, or laws shall not be valid.

Inspector & M

Date 5/28/2013

LICEN	ISED CONTRACTOF. DE	CLARATION			
	r affirm under penalty of perjury to ons Code, and my license is in rul	hat I am licensed under provisions I force and effect.	of Chapter 3 commencing	with Section 7000) of Division	1 3 of the Business and
Licens	e Class: <u>B, C-7</u> Licence No	o.: <u>924089</u>		N / A	
Date:	05/07/2013 Contractor Sig	nature:	1 64	PB T	<del></del>
OWN	IER - BUILDER DECLARA	ATION	16		
I hereb and Pro also red License therefr	y affirm under penalty of perjofessions Code: Any city or co quires the applicant for the per Law (Chapter 9 (commencing	iury that I am exempt from the cunty that requires a permit to ermit to file a signed statement g with Section 7000) of Division ged exemption. Any violation of	construct, alter, improve, that he or she is licensed 3 of the Business and Pr	demolish, or repair any s pursuant to the provision ofessional Code) or that h	tructure, prior to issuance, ns of the Contractor's State e or she is exempt
	I, as owner of the propert not intended or offered f apply to an owner of prop	cy, or my employees with wa for sale (Sec. 7044, Business perty who builds or improve ided that such improvemen	and Professional Code s thereon, and who do	e: The Contractor's State es such work himself or	License Law does not herself or though his or
	and Professional Code: Th	ry, am exclusively contracting the Contractor's State Licensects for such projects with a contractory.	Law does not apply to	o an owner of property	who builds or improves
	e  Lam exempt from licerisur	e under the Contractors' Sta	fe License ⊱aw for ∰e:	ollowing «aason»	
	-		to Election of the	onowing roccorn.	
for my cannot that a c or at th	personal residence in wach legally sell a structure that I h copy of the applicable law, Se ne following Web site: http://	I am the property owner or au I must have resided for at least have built as an owner-builder it ction 7044 of the Business and www.leginfo.ca.gov/calaw.htm herty Owner or Authorized Ager	it one year gylor to bomp it has not been construct Professions Code, is avail.	pietion of the improvemented in its entirety by license	nts covered by this permit, I ed contractors. I understand
WOR	KER'S COMPENSATEON	N DECLARATION			-
PENAL	TIES AND CIVIL FINES UP TO C	VORKERS' COMPENSATION CO ONE HUNDRED THOUSAND DOL THE LABOR <b>CODE</b> , INTEREST, A	LARS (\$100,000), IN ADDI		
I hereb	oy affirm under penalty o်္ခြာerj	jury one of the following declar	ations:		
		ertificate of consent to self-insu O of the Labor <b>Code,</b> for the per			
Ø		ker's compensation insurance, My worker's compensation insu			performance of the work for
	Carrier STATE COMF IN	EATION INSURAL Policy No 1	949057	Expiration Date: 12/3	0/2013
	become subject to the work	ance of the work for which this ers' compensation laws of Cali Section 3700 of the Labor Code	ornia, and ag ee thar, if I	should become subject to	
Signati	ure of Applicant		Shop		· .
I hereb permit	by affirm under penalty of per is is issued. (Sec 3097, Civ.C.)	CONSTRUCTION LENDI jury that there ( _ ) is ( _ ) is not	a construction lending a		
			_ N Z ' A		
Signati	are ot Applicant				

## **Application for Building Permit** CITY OF FONTANA

8353 SIERRA AVE. FONTANA, CA 92335 (909) 350-7640 INSPECTION REQUEST'S (909) 350-7693

Job Address: 17001 UPLAND AVE

Owner: FONTANA PUBLIC FINANCING AUTHO 8353 SIERRA AVE FONTANA CA 92335

CONTRACTOR WILSON, PAUL D. INC 9349 SIERRA AVE.

909-355-6987 Lic Num: 664024

I DO HEREBY AGREE that all work in connection with it laws and requirements of the City of Fontana, hereinafter shall not violate any law of the State of California, including other regulations of the State. I agree to hold the City damage caused by any work done by me, my employees

Lic Class:

LICENSED CONTRACTORS DECLARATION
I hereby affirm under penalty of perjury that I am licensed under provisions of Chapter 9 (commencing with Section 7000) of Division 3 of the Business and Professions Code, and my license is in full force and effect.
License Class License No Contractor Signature Contr
OWNER - BUILDER DECLARATION  I hereby affirm under penalty of perjury that I am exempt from the Contractors License Law for the following reason (Soc. 7031.5, Business and Professions Code: Any city or county which requires a permit to construct, effer, improve, demolist, or repair any structure, prior to its issuance, also requires the applicant for such permit to file a signed statement that he or she is licensed prusuant to the provisions of the Contractors License Law (Chapter 9 (consinencing with Section 7000, of Division 3 of the Business and Professions Code) or that he or she is exempt therefrom and the basis for the elleged exemption. Any violation of Section 7031.5 by any applicant for a permit subjects the applicant to a civil penalty of not more than five hundred dollars (\$500).):
I, as owner of the property, or my employees with wages as their sole compensation, will do the work, and the structure is not intended or offered for sale (Sec. 7044, Business and Professions Code: The Contractors License Law does not apply to an owner of property who builds or improves thereon, and who does such work himself or herself or through his or her own employees, provided that such improvements are not intended or offered for sale; it, however, the building or improvement, as
sold within one year of completion, the owner-builder will have the burden of proving that he or she did not build or improve for the purpose of sale.).
I, as owner of the property, am exclusively contracting with licensed contractors to constuct the project (Sec. 7044, Business and Professions Code: The Contractors License Law does not apply to an owner of property who builds or improves thereon, and who contracts for such projects with a contractor(s) licensed prusuant to the Contractors License Law):
l am exempt under Sec
DateOwner's Signature
WORKERS' COMPENSATION DECLARATION
I hereby affirm under penalty of perjury one of the following declarations:  I have and will maintain a certificate of consent to self-insure for workers' compensation, as provided for by Section 3700 of the Labor Code, for the performance of the work for which this permit is issued.
I have land will maintain vorkers' compensation insurance, as required by Section 3700 of the Labor Code, for the performance of the work for which this permit is issued. My workers' compensation in unance carrier and policy number are
Carrier Policy No.
CERTIFICATE OF EXEMPTION FROM WORKERS' COMPENSATION INSURANCE
(This section need not be completed if the permit is for one hundred dollars (\$100) or less). I certify that in the performance of the work for which this permit is issued, I shall not employ any person in any mannier so as to become subject to the workers' compensation laws of California, and agree that if I should become subject to the workers' compensation provisions of Section 3700 of the Labor Code, I shall forthwith compty with those provisions.
Date: Applicant:
NOTICE TO APPLICANT: If, after making this Certificate of Exemption, you should become subject to the Workers' Compensation provisions of the Labor Code, you must forthwith comply with such provisions or this permit shall be deemed
revoked.  WARNING: Failure to secure workers' compensation coverage is unlawful, and shall subject an employer to criminal penalties and civil lines up to one hundred thousand dollars (\$100,000), in addition to the cost of compensation, damages as provided for in section 3706 of the labor code, interest and attorney's fees.
CONSTRUCTION LENDING AGENCY
I hereby affirm under penalty of perjury that there is a construction lending agency for the performance of the work for which this permit is issued (Sec. 3097, Civ. C.).
Lender's Name
Lender's Address
Signature of Applicant or Agent  HAZARDOUS MATERIAL DECLARATION
Will the applicant or future building occupant handle a hazardous material or a mixture containing a hazardous material equal to or greater than the amounts specified on the Hazardous Materials Information Guide?
Will the proposed building be within 1000 feet of the outer boundary of a school?  YES NO  If "YES" to any of the above, year must obtain proper permits from South Coast Air Quality Management. If air permits are NOT
required, provide a written statement from air quality agency.  If "YES" to any of the above, contact: San Bernardino County, Department of Environmental Health Services, 385 N. Arrowhead-First Floor public County, San Bernardino, CA 92419-9460-(909) 387-3044.
Owner or Authorized Agent
NOTE: OWNER SHALL BE RESPONSIBLE FOR THE LEGAL AND ACTUAL PHYSICAL SETBACKS FROM PROPERTY LINE AS REQUIRED BY ORDINANCE OF THE CITY OF FONTANA.

Permit Type: TENANT IMPROVEMENT -- COMMERCI

Permit Number: 01050800

Issue Date: 09/05/2001

Specific Plan: NONE

Type Of Const: V-NONRATED

Code Year: 1997

Occupancy Group(s): B

Use Class: COM # of Stories:

Tract #:

Lot #:

APN NO.: 0192031260000

Property Faces: NORTH

Set Backs:

Front: N/C

Rear: N/C

Left: N/C

Right: N/C

Valuation:

\$145410

Description: REMODEL CITY HALL EAST ANNEX BUILDING, PER

APPROVED PLANS.

Architects / Engineer	Lic.	
EE10162 REDLANDS ENGINEERIN 664024 WILSON, PAUL D. INC		4
Fee Sugary: Fee Group TOTAL	Paid	Due
B-BLDG ACCESSABILITY 140.00 49.47	140.00 48.47	0.00
B-ELEC PERMIT 411.26	1,273.35 411.26	0.00
B-NECH PERMIT 411.26 B-PLAN CHECK 1,079.97	411.26 1,079.97	0.00
B-PLIM PERMIT 314.32 B-SMI 30.66	314.32 30.66	0.00 0.00
*** FEE TOTALS *** 3,709.29	3,709.29	0.00



		JOB CARD	PERMIT NO.
10.	OPERATION	DATE INSPECTOR BUILDING APPROVALS	ADDITIONAL INFORMATION
)1	Set Backs		
	Spec. Inspection		
	Ftgs. & Forms		
	Slab Grade		
	Steel		
	Grout Blocks		
07 08	Bond Beams Roof Deck		
)9	Framing		
0	Insulation Walls		
1	Vents	1 1 1 1 1 1 1 1 1 1 1 1 1 1 1 1 1 1 1 1	
2	Gar. Firewall		
3	Fireplace PL		***
4	Ext. Lath		
15	Int. Lath		
6	Drywall		
7	Insul. Ceiling (Batts)		
8	Insul. Ceiling (Blown)		
9	Ext. Grading		
	Pool Pregunite		
	Pool Fence Gate		
22	Mobile Home Set-up		
23	OCC Insp.		
	Shear Panel		
	Hold Downs		
24	T-Bar FINAL		1950-Market are not return to the control of the co
24	FINAL	PLUMBING APPROVALS	
25	Grd. Plumbing	T EUMBING AT TROVALS	
<u>25                                    </u>	Water Piping		
27	Rough Plumbing		
28	Vents		
29	Sewage Disposal		
	Sewer		
31	Water Heater		
32	Water Softner		
33	Water Service		
34_	Gas Test		
35	Solar		
	Sewer C.O.		<u>.</u>
36	FINAL		
		ELECTRICAL APPROVALS	
37	Power Pole		
38	Conduit		
39	Service Entrance		
40_	Wiring		
41	Grounding Wire		
42	Bonding		
43	Fixtures		
<u>44</u>	Service		
45 16	OCC Sign FINAL		-
		MECHANICAL APPROVALS	SEWAGE SYSTEM SIZE & LOCATION
17	Ventilation System		Tank Pit Leach REAR OF PROPERTY LINE
18	Plenums & Ducts		DEAD OF PROFERIT LINE
19	Furnace Compart.		
50	Inlets - Outlets		
51_	Combustion Air		
52	Compressor		PONTABIL FEEDER
53	Appliance Clear		COMPLETED
54	Fire Damper		
55	Smoke Detec. Device		
56	Commercial Hood	<u> </u>	<del> </del>
	-mai	+ h11	
<u>57</u>	FINAL PERMIT FINAL	00015-00-11 la (015)	) P/L
<u>58</u>	PERMIT FINAL	coolsoff of for (Ol)	
<u>59</u>	APP / CORR		
60	CERT. OF OCC	FIRE SPRINKLER SYSTEM	
6-	ROUGH	I INE SPRINKLER STSTEW	<del></del>
61 62	FINAL		<del></del>
63	OTHER		
<u> </u>	FIF	RE DEPARTMENT APPROVALS	
-	ROUGH		
	FINAL		
	OTHER	,	

## Application for Building Permit

## CITY OF FONTANA

POST OFFICE BOX 518 FONTANA, CA 92335-3598 (909) 350-7640 AFTER HOURS INSPECTION REQUEST (909) 350-7693

1700 l

Job Address: 17005 UPLAND AVE

Owner: CITY OF FONTANA 8353 SIERRA AVE FONTANA CA

92335

Phone: CONTRACTOR ROBERT EDWARD DILLER

**ENERTECH MECHANICAL SERVICES** 

721 FLIGHT RD PALM SPRINGS, CA Phone: 619-322-3959 62264

License Number: 673416

Phone:

License Number:

LICENSED CONTRACTORS DECLARATION FE
I hereby affirm under penalty of perjury that I am licensed under provisions of Chapter 9 (commencing with Section 7000) of Division 3 of the Business and Professions Code, and my license is in full large and effect.  C - 20 License Class 416
Date 6/6/95 Contractor MANUNTINILI.
OWNER - BUILDER DECLARATION
I hereby affirm under penalty of perjury that I am exempt from the Contractors License Law of the following reason (Sec. 7031.5, Business and Professions Code: Any city or county which requires a permit to confidud, ager, improve, demois or

WORKERS' COMPEN

COME

## CERTIFICATE OF EXEMPTION PROM WORKERS' COMPENSATION INSURANCE

(This section need not be completed if the permit is for one hundred dollars (\$100) of the work for which this permit is issued, I shall not employ any person in any workers' compensation laws of California, and agree that if I should become subject of Section 3700 of the Labor Code, I shall forthwith comply with those provisions.

NOTICE TO APPLICANT: If, after making this Certificate of Exemption, you should become subject to the Compensation provisions of the Labor Code, you must forthwith comply with such provisions or this permit shall be

revolved.

WARNING: Failure to secure workers' compensation coverage is unlawful, and shall subject an employer to criminal penalties and civil fines up to one hundred thousand dollars (\$100,000), in addition to the cost of compensation, damages as provided for in section 3706 of the labor code, interest and attorney's fees.

### CONSTRUCTION LENDING AGENCY

I hereby affirm under penalty of perjury that there is a construction lending agency for the period this permit is issued (Sec. 3097, Civ. C.).

Lender's Name

Lender's Address Signature of Applicant or Agent

HAZARDOUS MATERIAL DECLARATION

∐ YES 」 YES

Mahuntums. Owner or Authorized Agent X

NOTE: OWNER SHALL BE RESPONSIBLE FOR THE LEGAL AND ACTUAL PHYSICAL SETBACKS FROM PROPERTY LINE AS REQUIRED BY ORDINANCE OF THE CITY OF FONTANA.
Building Permits are subject to expiration if work is and compared within 1

Milmound

OFFICE

Permit No.: B0001783

Issue Date: 06/06/1995 Permit Exp.Date: 12/03/1995

Codes: 1991

Permit Type: MECHANICAL PERMIT

Type of Construction: Occupancy Group(s):

Use Zone:

Project:

# of Stories:

Tract No.:

Lot Mo.:

APN No.: 0192-031-100000

YARDS: Property Faces:

Front:

Right:

FIRE SPRINKLERS:

By Ordinance:

For Area: For Occupancy:

**Building Area:** 

#### DESCRIPTION:

RAR EXISTING COOLING TOWER WITH NEW COOLING TOWER

#### SUMMARY:

Issuance Y Supplemental Furnace/Burner up to 100k BTU.: over 100k BTU.:

loor Formace including vent..:

repend/Wall/Floor-Nounted Htr: ppliance Vent....:

Repair Htg/Redrig/Cool Upit...: Ventilation Fan w/single duct.: Ventilation System.....

Exhaust Hood......

Eveporative Cooler...... Mir Handling Unit to 10,000cfm:

over 10,000cfm: iler/Compr to 3MP/ 100% BIU:

to 15897 500K BYHD

mestic (pty). Incinerator - D

Incinerator Nisc. Appliances/Equipm Other Nech Edu

64 Shamical Plantoc 72300-4458(6004):

Engineering PlanCht53300-4461(6007): .00 Mechanical Peralt.32400-4807 (2106): State Energy Revw., 52300-4825(6046): 29.00 .00 Micro-Film Sheets. ,52400-4495(6038): 1.50 .00 Addit 1 Inspects...52400-4901(2103): .00

> Total Fees....: 30.50 Total Payments: 30.50

.00

	The state of the s			
	<b>)</b>		JOB CARD	PERMIT NO.
NO.	OPERATION	DATE	INSPECTOR	ADDITIONAL INFORMATION
1	Set Backs	BUILDING A	PROVALS	
2	Spec. Inspection	<del> </del>		
3	Ftgs. & Forms			
4	Slab Grade	1		
5	Steel			· ·
6	Grout Blocks			
7	Bond Beams			
8	Roof Deck			
9	Framing		· · · · · · · · · · · · · · · · · · ·	
10	Insulation Walls	ļ		
11	Vents			
12	Gar. Firewall	<del></del>	<del> </del>	
13	Fireplace PL Ext. Lath	<del> </del>		· · · · · · · · · · · · · · · · · · ·
15	Int. Lath	<del> </del>		****
16	Drywall	<del> </del>		
17	Insul. Ceiling (Batts)	<del> </del>		
18	Insul. Celling (Blown)			
19	Ext. Grading			
20	Pool Pregunite			
21	Pool Fence Gate			
22	Mobile Home Set-up			
23	OCC Insp.			
<u> </u>	Shear Panel	<u> </u>		
$\vdash$	Hold Downs	<del></del>	<del></del>	· · · · · · · · · · · · · · · · · · ·
24	T-Bar FINAL			
1=-	TIVAL	PLUMBING A	PPROVALS	
25	Grd. Plumbing	LOMBINGA	THOTALS	<del></del>
26	Water Piping			
27	Rough Plumbing			
28	Vents			
29	Sewage Disposal			
30	Sewer			
31	Water Heater			
32	Water Softener			
33	Water Service Gas Test	<del> </del>	<del>                                     </del>	
35	Solar	<u> </u>	I was a second and the second and th	
36	FINAL	<del> </del>		
		ELECTRICAL A	PPROVALS	
37	Power Pole			
38	Conduit			
39	Service Entrance			
40	Wiring			
41	Grounding Wire			
42	Bonding	<u> </u>		
43	Fixtures	<del> </del>		
45	Service OCC Sign	<del></del>		<u> </u>
46	FINAL	<del>                                     </del>	· · · · · · · · · · · · · · · · · · ·	
<del>  ``</del>		MECHANICAL A	APPROVALS	<del> </del>
47	Ventilation System	- VINITOAL	THO TALO	
48	Plenums & Ducts			
49	Furnace Compart.			
50	Inlets - Outlets			
51	Combustion Air			*****
52	Compressor			
53	Appliance Clear			
54	Fire Damper	ļ		
55	Smoke Detec. Device	L		

		ETTY TOLL O TO TENT OIZE & LOCATIO	<u> </u>
	<u> </u>	Pit Pit	Leach Line
		REAR OF PROPERTY LINE	
		<del></del>	
ļ			

MICOO

55 56

Commercial Hood

FINAL 58 PERMIT FINAL 59 APP/CORR

# APPLICATION FOR PLUMBING PERMIT

Department of Building and Safety

City of Fontana

ADDRESS 1700 <b>J</b> OWNER City of	Tepe	Carp
OWNER City of	Fort	PHONE
Address		
CONTRACTOR Howa	rd d	Ameston.
Address 9573	herr	
Installa		
Water Closets	Shower	Pan
Sinks	Sewer (	house)
Lavatories	Septic 7	Fank and/or
Bath Tubs	Cess	ool
Wash Trays	Water	Piping and/or
Shower Baths	Trea	ing Equipment
Drink Fountains	Gas Mo	ters:
Sand Traps	Gas Ou	tlets
Floor Drains	White.	F-H-U
Dish Washer	Steam i	Boiler
Auto, Wash. Machine	Lawn S	prinkling
Urinals	Permit	
То	tal Fee—(	<b>,</b>
INSPECT: Waste Pipes		Vent Pipes
Gas Wate	r	Sewer
Septic Tank	FINAL	
Utility Co. Notified &	//7/7	18
Issued Permit No. 57/77/	Date /	12/22 19 77
I pertiso that in the perfor	ot employ	
SIGNATURE OF APPL	LICANT OR	OWNER 19

S.P. 3-59 500

## APPLICATION FOR PLUMBING PERMIT

Department of Building

CITY OF FONTANA

**JOB** ADDRESS OWNER Address CONTRACTOR Address INSTALLATIONS Water Closets ..... Sewer (curb to main) ..... Sinks ..... Sewer (house) ..... Lavatories..... Septic Tank and/or Bath Tubs ..... COMP Cesspool ..... Wash Trays ..... Water Piping and/or Shower Baths ..... Treating Equipment ..... Dental Units ..... Vacuum Breakers ...... Drinking Fountains ...... Gas Meters: Sand Traps ..... Gas Outlets ..... Floor Drains..... Gas Water Heaters ...... Slop Sink ..... Steam Boiler ..... Dish Washer..... Lawn Sprinkling Garbage Disposal ...... System Grease Trap ..... Urinals ..... Automatic Wash. Machine .... Checked by Issued Permit No. Fee-**Date Issued** 19 Signature of CONTRACTOR **INSPECT:** Waste Pipes Vent Pipes Gas Water Sewer Septic Tank Finish O. K. to Gas Co.

#### DECLARATION OF PROPERTY OWNER

ø

#### DECLARATION OF PROPERTY OWNER

I, the undersigned, hereby declare that I am the legal owner of the property located as stated on reverse side as the job address, and, that I, myself, will personally install all of the sanitary plumbing and/or equipment as listed on reverse side.

Date,	19
Signed	••••
"I certify that in the performance of the work	for which
this permit is issued I shall not employ any person	n in any

manner so as to become subject to the workmen's compensa-

tion laws of California.

Signature \_\_\_\_\_

REMARKS

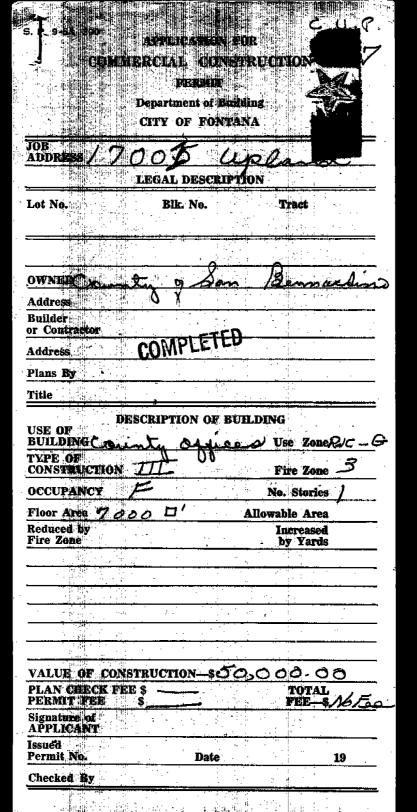
4

## APPLICATION FOR PLUMBING PERMIT

Department of Building and Safety

## City of Fontana

JOB ADDRESS 1700 4 UP				
OWNER Fontana P	olice Facility			
Address Schwe	•			
CONTRACTOR Empire	I and SCAPE INC.			
Address				
Water Closets	Shower Pan			
Sinks	Sewer (house)			
Lavatories	Septic Tank and/or			
Bath Tube COMPLET	Cesspool			
Wash Trays	Water Piping and/or			
Shower Baths	Treating Equipment			
Drink Fountains	Gas Meters:			
Sand Traps	Gas Outlets			
Floor Drains	Water Heaters			
Dish Washer	Steam Boiler			
Auto. Wash. Machine	Lawn Sprinkling 7.00			
Urinals	Lawn Sprinkling 7.00 book J.D. 10.00 Permit 10.00			
To	otal Fee—\$ \\ \7. ∞			
INSPECT: Waste Pipes	Vent Pipes			
Gas Water	Sewer			
Septic Tank	FINAL			
Utility Co. Notified				
Issued Permit No. 50068 Date 8-1 1988				
NOTE: All work authorized by this permit must conform to all applicable laws and Ordinances/of the City of Fontana, and/or the State of California. State law requires workman's compensation insurance for all employees.				
Date SIGNATURE OF APP	LICAST OR OWNER			



# 

神経の人

											A	T.							4 -				1	e L	1
					4	la je	1								100	1			a.			Ų.	,	<b>-</b> ];	1
10 to 10 ct	1 - 5 6 7	ا بازا					81 - 17 1. 17	5 18			1				Page Page Page Page Page Page Page Page				1						
11	1					7		781	113		1				W	1		4					<del>排</del>		200
		(1) (1) (1) (1) (1) (1) (1) (1) (1) (1)	in it Services				1	4			1	1		, j.	100		r.						-	3 (2)	
20.2		130	OCA	46 2 11	11 1				1 1 8					1	1967) 1967) 1988		11 F				4		4	4	1
	11 Pho 12								<b>S. AN</b>		3				î.			71	4		華		1		
16.		1.			reigu	KIN 2			1.1	И			\$11 1 T		10 A				1,1			1	-	<u></u>	. 1
1, 6,1	4-45	1	1271 1271 121		7		9 1 3 5 1 3				1			A		H	1	· -	•					<del>-</del> ; .	
WEIS-	eell.	<b>ane</b> (	) <b>US</b>		4,,,		100	·養き	1		1				_	<u>:                                     </u>	- ;	4	1	<u> </u>		81 ·		_	
		<u> </u>	40.1 14.1 14.1 14.1 14.1 14.1 14.1 14.1	<b>.</b>	1,1	7.	e j	100		161			<u>.</u>	-		1		<u></u> :-	1.	la la	S.		. 6	<del>-</del> '	
								jk.	. , , ,		1			· r,	- n-				-	ik.			-,	-:	-
	1	y Proba	3 (S) (40)					M.	AS	On.		*	4.	,	3.5		• 1	;			4		2	٠.	1
Wal	1 8	teel	- 1 ( ) - 1 ( )	(3) (A) (3) (A)	7 / 3 <del>7   1</del>	7	جند م ازواج	: 4 <sub>1 3</sub>	<del></del>		1	#			7 K	; !! <del>!   </del>		4		i ier		W. 7			
-	***			(* * 1		•		1	, 15 3 - 16 3 - 14		1				<u>.</u>						ž.	*	1.75		
Bou	d E	ean	<b>3</b> , 141		1,51	1	7	, in			1				100	1 13	į			4."		ide t digit		_	
Jeis	1	ies	17341. 1141.19	1									<u>.</u>  -		41	ij	ļ		1		a)		<del></del>	_	
47	1		- 124 - 124 - 125		4			40.			1		*		:	1 (1 1 (4)		- 1	+	1	fig.	i .	;	_	
- 1	  - <del> -</del>  -	<u> </u>	1	<u>.</u> 61	T* !		- ;	सा १ १८ १ वि			+		-			4	14 P		Η,			PIO.		_	
		1	- mill	त्य अन्य इन्दर्भ रूपम्				1			1			-	- /	#	-						ria.	_	
1 12. 1 14.	4 40°; 1 · . ( ·	e de la companya de l	1	81	RĮ	CI	U	RA!	L i		I.	PG	H	r s	T.	E.I	ţ.		í	1		<u>.</u>		:	
	14.5		udij.		di.				: :		3,7		1	4.		 24	ار ار اوج		4			4			. [
i e e e e	1 - 1 - 1	ş.			d ,	-		124년 1 12년 1									12.1				6 116 6 116 7 7 1	1	3	_ 	
Fin:	1 [	nspe	ectio	••	Da	te :		· 指: · 复3		3.1	. ä					į	ا	- j	F)	1				. 5	
CBI	TT	FIC	ATI CV		0F	F:D		4						,		4	١.	• ;			40		7.7	-:	
					<del>7</del>	4		4								<del>    </del>			· .	7 20	0.00		·		
INS	PE	oro	R				ri i	1			1		Ł.				- ' -   -   -   -	-	-	9 0				<u>-</u> .,	
ĝ.	15 41 15 41	- 1			:01	RRI	:C	ric	N		1		F)	MI.A	Œ.	K	1	. 1					1.	à.	, '
	ii ii	ne iz	1	100-100	ng si i	`		ا المائل	-		1			. ,1		1					Ý		•	., 16.	٠. •
. 175.	L,		1		100		ar , tr		1						$\overline{}$						連		- (- - (-)	<del>-</del> 4	
11		100	u See Es						E.ST	4		4		101		4414	N 76		<u>. ند</u> المارا				- 1	- ).	; ·
	2 b	1337	1.40	3 (1)	41.7										46	5 11	41 12	-		3.314.				<del>-</del> }-	١.
	E Sign	7 11 1				10.0	id thin				i				調整		1						131	-	
		60014Fi								Ħ	2			14	i de la		118		1				1		
		Łij.								Ž.				7, FI		9							1		1 1
											1	#				H			4		4			34년 4년(1년) 전화합	E over all
	THE COLUMN COLUMN COLUMN FORCES	Forms Column Heavy FRAMI S Column Bond I I Josef T CRAIT OCCUT SIgnoth I I VSPE	Treathes Forms Column P  Column P  Miscellane  Miscellane  Column St  Bond Bean  Joist Nies  Final Inspector  CERTIFIC  OCCUPAN  Signature  INSPECTO	Trendes Forms Colonia Footh Heavy Timber FRAME Miscellaneous Joist Ties Final Inspectic CERTIFICAT OCCUPANCY Signature of INSPECTOR	Trenshes Forms Column Feetings Heavy Timber F FRAME Miscellaneous  Wall Steel Column Steel Bond Beam Joist Ties  Final Inspection CRETTICATE OCCUPANCY 35 Signature of INSPECTOR	Trenthes Forms Column Footings Heavy Tunbou Pan FRAME Misochaneous Joist Ties STRI  STRI  Final Inspection Da CERTIFICATE OF OCCUPANCY ASSU Signature of INSPECTOR COI	Treatles Forms Column Footings Hesery Tumber Francing FRAME Miscellaneous  Wall Steel Column Steel Bond Beam Joist Ties  STRUCT  Final Inspection Date CERTIFICATE OF OCCUPANCY ESSUED SIgnature of INSPECTOR  CORRI	Treaties Forms Column Footings Heser Tomber Francing FRAME Misochaneous  Well Steel Column Steel Bond Beam Joist Ties  STRUCTU  Final Inspection Date CERTIFICATE OF OCCUPANCY ESSUED SIGNATURE OF INSPECTOR  CORREC	Trendes Forms Colonia Footnigs Colonia Footnigs Heavy Tipober Francing FRAME Miscellaneous  Wait Steel Colonia Steel Bond Beam Joist Yies  STRUCTURA  STRUCTURA  Final Inspection Date CERTIFICATE OF OCCUPANCY ESUED Signature of INSPECTOR  CORRECTIO	Trebles Forms Column Footings FRAME Miscellaneous  Wait Steel Column Steel Bond Beam Joist Yies  STRUCTURAL  Final Inspection Date CRAMICATE OF OCCUPANCY ASSUED SIgnature of INSPECTOR  CORRECTION	Trendes Forms Column Feetings FRAME Miscellaneous  Wall Steel Column Steel Bond Beam Joist Yies  STRUCTURAL or  Final Inspection Date CREATICATE OF OCCUPANCY ESSUED SIgnature of INSPECTOR  CORRECTIONS	Treathes Forms Column Foothigs FRAME Hesery Tunber Framing FRAME Miscellaneous  Wall Steel Column Steel Bond Beam Joist Vies  STRUCTURAL or  STRUCTURAL or  CERTIFICATE OF OGCUPANCY ESSUED SIGnature of INSPECTOR  CORRECTIONS &	Trendes Forms Column Footings FRAME Heavy Tunbor Framing FRAME Misochaneous  Wall Steel Column Steel Bond Beam Joist Vies  STRUCTURAL or LIC  Final Inspection Date CERTIFICATE OF OCCUPANCY ESSUED Signature of INSPECTOR  CORRECTIONS OR 1	Trendes  Forms  Cottons: Footness  Heart Tombor Framing  FRAME  Misocilaneous  Wall Steel  Column Steel  Bond Beam  Joist Ties  STRUCTURAL or LIGHT  Final Inspection Date  CERTIFICATE OF OCCUPANCY RESUED  SIgnature of INSPECTOR  CORRECTIONS OF RE	Trindes  Forms  Column Footings  FRAMENT  Heavy Tombor Framing  FRAME  Misocilaneous  Wall Steel  Column Steel  Bond Beam  Joist Nies  STRUCTURAL or LEGHT (  Final Inspection Date  CERTIFICATE OF  OCCUPANCY ESSUED  SIgnature of INSPECTOR  CORRECTIONS OF REMA	Treinfles  Forms  Column Foothigs  FRAMING  Heary Tumber Framing  FRAMIC  Miscellaneous  Wall Steel  Column Steel  Bond Beam  Joist Ties  STRUCTURAL or EPCHT ST.  Final Inspection Date  CERTIFICATE OF  OCCUPANCY ASSUED  SIGNATURE OF  INSPECTOR  CORRECTIONS OF SEMAR	Tripledes  Forms  Column Footness  FRAMENCE  Heavy Timber Framing  FRAME  Misocilaneous  Wall Steel  Column Steel  Bond Beam  Joist Nies  STRUCTURAL or EPGHT STEE  Final Inspection Date  CERTIFICATE OF  OCCUPANCY ASSUED  SIgnature of INSPECTOR  CORRECTIONS OR REMARK	Trindles Frank Cottens Footiles FRANKE Heart Timber Franks FRANK Miscellancous  Wall Steel Column Steel Bond Beam Joist Ties  STRUCTURAL or ENTIT STEEL  Final Inspection Date CERTIFICATE OF OCCUPANCY ASSUED SIgnature of INSPECTOR  CORRECTIONS OR ESMARKS	Trendles  Frank  Column Footings  FRANK  Heart Timber Franking  FRANK  Miscellaneous  Wall Steel  Column Steel  Bond Beam  Joist Ties  STRUCTURAL or LICHT STEEL  Final Inspection Date  CERTIFICATE OF OCCUPANCY SSUED  Signature of INSPECTOR  CORRECTIONS OF REMARKS	Trisishes France Forms Column Formits France Heigh Timber France Heigh Timber France Heigh Timber France  Wat Steel Column Steel Bond Beam Joint Ties  STRUCTURAL or ARCHT STEEL  Final Inspection Date CERTIFICATE OF OCCUPANCY ISSUED Signature of INSPECTOR  CORRECTIONS OF STEMARKS	Treighes Forms Cologna Poolings FRAMING Heirer Tomber Framing FRAMING Miscellaneous  Will Steel Column Steel Bond Beam Joint Ties  STRUCTURAL or ARCHT STEEL  Final Inspection Date CERTRECATE OF OCCUPANCY ESSUED SIgnature of INSPECTIONS OR REMARKS	Treathes  Forms  Colsege Footings  FRAMENC  Heavy Trinbert raping  FRAME  LATE  Miscellaneous  Wall Steel  Column Steel  Bond Seam  Joint Ties  STRUCTURAL or LEGHT STEEL  Final Inspection Date  CERTIFICATE OF  OCCUPANCY ASSUED  SIgnature of INSPECTOR  CORRECTIONS OF REMARKS	Tribbles  Frank Column Foolings  Column Foolings  FRAME  Heavy Thober Franking  FRAME  Miscellaneous  MASONEY  Wall Steel  Column Steel  Bond Seam  Joist Ties  Final Inspection Date  CERTIFICATE OF OCCUPANCY SSUED  Signature of INSPECTOR  CORRECTIONS OF SEMMARKS	Trial Inspection Date  CERTIFICATE OF OCCUPANCY ASSUED  SIgnature of INSPECTORS  CORRECTIONS OF SERSMARKS	Troubles  Forms  Column Feotings  FRANCE  Brance  Brance  Brance  LATE  Misoclaneous  Wate Steel  Column Steel  Bond Beam  Joint Ties  STRUCTURAL or EPGHT STEEL  Final Inspection Date  CERTIFICATE OF OCCUPANCY SSUED  Signature of INSPECTOR  CORRECTIONS OR SEMARKS

## **APPENDIX E**

Historical Research Documentation

17001 Upland Ave

17001 Upland Ave Fontana, CA 92335

Inquiry Number: 7053293.5

July 14, 2022

## **The EDR-City Directory Abstract**



#### **TABLE OF CONTENTS**

#### **SECTION**

**Executive Summary** 

**Findings** 

**City Directory Images** 

Thank you for your business.

Please contact EDR at 1-800-352-0050 with any questions or comments.

#### **Disclaimer - Copyright and Trademark Notice**

This Report contains certain information obtained from a variety of public and other sources reasonably available to Environmental Data Resources, Inc. It cannot be concluded from this Report that coverage information for the target and surrounding properties does not exist from other sources. NO WARRANTY EXPRESSED OR IMPLIED, IS MADE WHATSOEVER IN CONNECTION WITH THIS REPORT. ENVIRONMENTAL DATA RESOURCES, INC. SPECIFICALLY DISCLAIMS THE MAKING OF ANY SUCH WARRANTIES, INCLUDING WITHOUT LIMITATION, MERCHANTABILITY OR FITNESS FOR A PARTICULAR USE OR PURPOSE. ALL RISK IS ASSUMED BY THE USER. IN NO EVENT SHALL ENVIRONMENTAL DATA RESOURCES, INC. BE LIABLE TO ANYONE, WHETHER ARISING OUT OF ERRORS OR OMISSIONS, NEGLIGENCE, ACCIDENT OR ANY OTHER CAUSE, FOR ANY LOSS OR DAMAGE, INCLUDING, WITHOUT LIMITATION, SPECIAL, INCIDENTAL, CONSEQUENTIAL, OR EXEMPLARY DAMAGES. ANY LIABILITY ON THE PART OF ENVIRONMENTAL DATA RESOURCES, INC. IS STRICTLY LIMITED TO A REFUND OF THE AMOUNT PAID FOR THIS REPORT. Purchaser accepts this Report "AS IS". Any analyses, estimates, ratings, environmental risk levels or risk codes provided in this Report are provided for illustrative purposes only, and are not intended to provide, nor should they be interpreted as providing any facts regarding, or prediction orforecast of, any environmental risk for any property. Only a Phase I Environmental Site Assessment performed by an environmental professional can provide information regarding the environmental risk for any property. Additionally, the information provided in this Report is not to be construed as legal advice.

Copyright 2020 by Environmental Data Resources, Inc. All rights reserved. Reproduction in any media or format, in whole or in part, of any report or map of Environmental Data Resources, Inc. or its affiliates is prohibited without prior written permission.

EDR and its logos (including Sanborn and Sanborn Map) are trademarks of Environmental Data Resources, Inc. or its affiliates. All other trademarks used herein are the property of their respective owners.

#### **EXECUTIVE SUMMARY**

#### **DESCRIPTION**

Environmental Data Resources, Inc.'s (EDR) City Directory Abstract is a screening tool designed to assist environmental professionals in evaluating potential liability on a target property resulting from past activities. EDR's City Directory Abstract includes a search and abstract of available city directory data. For each address, the directory lists the name of the corresponding occupant at five year intervals.

Business directories including city, cross reference and telephone directories were reviewed, if available, at approximately five year intervals for the years spanning 1922 through 2017. This report compiles information gathered in this review by geocoding the latitude and longitude of properties identified and gathering information about properties within 660 feet of the target property.

As ummary of the information obtained is provided in the text of this report.

#### **RECORD SOURCES**

EDR's Digital Archive combines historical directory listings from sources such as Cole Information and Dun & Brad street. These standard sources of property information complement and enhance each other to provide a more comprehensive report.

EDR is licensed to reproduce certain City Directory works by the copyright holders of those works. The purchaser of this EDR City Directory Report may include it in report(s) delivered to a customer. Reproduction of City Directories without permission of the publisher or licensed vendor may be a violation of copyright.



#### RESEARCH SUMMARY

The following research sources were consulted in the preparation of this report. An "X" indicates where information was identified in the source and provided in this report.

<u>Year</u>	Source	<u>TP</u>	<u>Adjoining</u>	Text Abstract	Source Image
2017	Cole Information Services	-	Χ	X	-
2014	Cole Information Services	-	Χ	X	-
2009	Cole Information Services	-	Χ	X	-
2008	Haines Company, Inc.	-	Χ	X	-
2004	Cole Information Services	-	Χ	X	-
2003	Haines & Co Publishers	-	Χ	X	-
2002	SBC PACIFIC BELL	-	Χ	X	-
1999	Cole Information Services	-	Χ	X	-
1996	Pacific Bell	-	Χ	X	-
1995	GTE Directories	-	_	_	-

## **EXECUTIVE SUMMARY**

<u>Year</u>	Source	<u>TP</u>	<u>Adjoining</u>	Text Abstract	Source Image
1994	Cole Information Services	-	Χ	X	-
1991	GTE California Incorporated	-	Χ	X	-
1990	Pacific Bell	-	Χ	X	-
1985	GTE	-	-	-	-
1981	General Telephone Company of California	-	-	-	-
1980	GTE	-	-	-	-
1975	Pacific Telephone Co	-	Χ	X	-
1970	General Telephone Company of California	-	X	X	-
1965	Luskey Brothers & Co	-	Χ	X	-
1964	Luskey Brothers & Co	-	Χ	X	-
1961	Luskey Brothers& Co Publishers	-	-	-	-
1960	Luskey Brothers & Co Publishers	-	Χ	X	-
1956	General Telephone Company Publishers	-	-	-	-
1955	The Pacific Telephone and Telegraph Co	-	Χ	X	-
1951	Los Angeles Directory Co Publishers	-	-	-	-
1950	The Pacific Telephone and Telegraph Co	-	-	-	-
1949	San Bernardino Directory Co. Publishers	-	-	-	-
1946	Los Angeles Directory Company Publishers	-	-	-	-
1945	Southern Califronia Telephone Company	-	-	-	-
1942	San Bernardino Directory Co Publisher	-	-	-	-
1941	Associated Telephone Company Limited	-	-	-	-
1940	Los Angeles Directory Co.	-	-	-	-
1938	Los Angeles Directory Co.	-	-	-	-
1936	San Bernardino Directory Co Publisher	-	-	-	-
1934	Los Angeles Directory Co.	-	-	-	-
1931	Los Angeles Directory Co.	-	-	-	-
1930	San Bernardino Directory Co Publisher	-	-	-	-
1926	Los Angeles Directory Co.	-	-	-	-
1923	Los Angeles Directory Company	-	-	-	-
1922	R.L. Polk & Co Publishers	-	-	-	-

### TARGET PROPERTY INFORMATION

### **ADDRESS**

17001 Upland Ave Fontana, CA 92335

#### **FINDINGS DETAIL**

Target Property research detail.

#### ADJOINING PROPERTY DETAIL

The following Adjoining Property addresses were researched for this report. Detailed findings are provided for each address.

#### **8270 WHEELER AVE**

#### **12 8270 WHEELER AVE**

<u>Year</u>	<u>Uses</u>	<u>Source</u>
1965	Nelson George C Marie Sarco Variety Discou	Luskey Brothers & Co
	nt Store	Luskey Brothers & Co

#### **E MERALD AVE**

#### 8249 EMERALDAVE

<u>Year</u>	<u>Uses</u>	<u>Source</u>
1975	Maurer Chas W	Pacific Telephone Co

#### 8334 EMERALDAVE

<u>Year</u>	<u>Uses</u>	<u>Source</u>
1975	SAN BERNARDINO COUNTY OF GENERAL SERVICES AGENCY Fontana	Pacific Telephone Co

#### **EMERALD**

#### 8249 EMERALD

<u>Year</u>	<u>Uses</u>	<u>Source</u>
1955	Appleby John	The Pacific Telephone and Telegraph Co

#### 8254 EMERALD

<u>Year</u>	<u>Uses</u>	<u>Source</u>
1975	Keirns Albert R	Pacific Telephone Co
1955	Kuykendall G	The Pacific Telephone and Telegraph Co

#### 8256 EMERALD

<u>Year</u>	<u>Uses</u>	<u>Source</u>
1965	Trainor James D Margaret ret h	Luskey Brothers & Co
1955	Thomas Lois	The Pacific Telephone and Telegraph Co

#### 8257 EMERALD

<u>Year</u> <u>Uses</u> <u>Source</u>

1955 Davis W D The Pacific Telephone and Telegraph Co

8267 EMERALD

<u>Year</u> <u>Uses</u> <u>Source</u>

1975 Golden D Pacific Telephone Co

1970 Golden D General Telephone Company of California

1955 Heydenreich M H Dr The Pacific Telephone and Telegraph Co

8280 EMERALD

<u>Year</u> <u>Uses</u> <u>Source</u>

1955 Abelairas Andrew The Pacific Telephone and Telegraph Co

8281 EMERALD

<u>Year</u> <u>Uses</u> <u>Source</u>

1970 Hammond Jas W General Telephone Company of California

Hamnmond Plumbing General Telephone Company of California

8315 EMERALD

<u>Year</u> <u>Uses</u> <u>Source</u>

1955 Jans H G The Pacific Telephone and Telegraph Co

8323 EMERALD

<u>Year</u> <u>Uses</u> <u>Source</u>

1955 Cook Hugh D The Pacific Telephone and Telegraph Co

8333 EMERALD

<u>Year</u> <u>Uses</u> <u>Source</u>

1975 How ell R E Pacific Telephone Co

1955 How ell R E The Pacific Telephone and Telegraph Co

8334 EMERALD

<u>Year</u> <u>Uses</u> <u>Source</u>

1975 Fontana Library San Bernardino County Pacific Telephone Co

Branch

#### 8339 EMERALD

YearUsesSource1975Potts Jas CPacific Telephone Co1970Potts Jas CGeneral Telephone Company of California1955Potts Jas CThe Pacific Telephone and Telegraph Co

#### 8347 EMERALD

YearUsesSource1975Johnson O WPacific Telephone Co1955Johnson O WThe Pacific Telephone and Telegraph Co

#### 8355 EMERALD

YearUsesSource1965Haw kins Florence priv nurse hLuskey Brothers & Co

#### 8361 EMERALD

YearUsesSource1975Humphrey E P MrsPacific Telephone Co1955Humphrey E P MrsThe Pacific Telephone and Telegraph Co

#### 8362 EMERALD

YearUsesSource1975Gevas SPacific Telephone Co1970Thompson S KeithGeneral Telephone Company of California

#### 8369 EMERALD

YearUsesSource1970Cartw right J EGeneral Telephone Company of California1955Cartw right J EThe Pacific Telephone and Telegraph Co

#### 8370 EMERALD

YearUsesSource1955Whatley E AThe Pacific Telephone and Telegraph Co

#### 8383 EMERALD

<u>Year</u>	<u>Uses</u>	<u>Source</u>
1975	Poduska Joe	Pacific Telephone Co
1955	Poduska Joe	The Pacific Telephone and Telegraph Co

#### 8384 EMERALD

<u>Year</u> <u>Uses</u> <u>Source</u>

1955 Kupecz John The Pacific Telephone and Telegraph Co

#### **EMERALD AVE**

#### 8225 EMERALD AVE

<u>Year</u>	<u>Uses</u>	<u>Source</u>
2017	ALBERT KROHN	Cole Information Services
2014	ISABELLA MONTOYA	Cole Information Services
2009	ALBERT KROHN	Cole Information Services
2008	KROHN Albert	Haines Company, Inc.
2003	XXXX	Haines & Co Publishers
1999	SHERI MAZON	Cole Information Services
	ALBERT KROHN	Cole Information Services
1994	MCDOWELL, ETHEL M	Cole Information Services
1991	Mc Dow ell E M	GTE California Incorporated
1990	McDow ell E M	Pacific Bell

#### 8235 EMERALD AVE

<u>Year</u>	<u>Uses</u>	<u>Source</u>
2017	DAVID FRANCIS	Cole Information Services
2014	SHAWN BUFFUM	Cole Information Services
2009	SHAWN BUFFUM	Cole Information Services
2008	xxxx	Haines Company, Inc.
2003	ZAMORA Francisco A	Haines & Co Publishers
2002	Zamora Francisco A	SBC PACIFIC BELL
1999	OCCUPANT UNKNOWN	Cole Information Services
	SHAWN BUFFUM	Cole Information Services
1996	Gosney Thos E	Pacific Bell
1994	GOSNEY, THOMAS E	Cole Information Services
1991	Gosney Thos E	GTE California Incorporated
1990	Gosney Thos E	Pacific Bell

#### 8249 EMERALD AVE

<u>Year</u>	<u>Uses</u>	<u>Source</u>
2017	EDGAR GUZMAN	Cole Information Services
2014	EDGAR GUZMAN	Cole Information Services
2009	OCCUPANT UNKNOWN	Cole Information Services
2008	GARCIA Patrcia	Haines Company, Inc.
2004	LORRAINE GARCIA	Cole Information Services
2003	BROWN Luis	Haines & Co Publishers
2002	Brown Luis	SBC PACIFIC BELL
1991	Camel Camille	GTE California Incorporated
1990	Camet Camille	Pacific Bell
1965	Greenwell WT Eula ret h	Luskey Brothers & Co
1960	WT GREENWELL V	Luskey Brothers & Co Publishers

#### 8254 EMERALD AVE

<u>Year</u>	<u>Uses</u>	<u>Source</u>
2017	JOSE MELGOZA	Cole Information Services
2014	OCCUPANT UNKNOWN	Cole Information Services
2009	OCCUPANT UNKNOWN	Cole Information Services
2008	GOMEZ Richard	Haines Company, Inc.
2004	TOMASA PEREZ	Cole Information Services
2003	JAMISON John	Haines & Co Publishers
	PEREZ Tomasa	Haines & Co Publishers
2002	Perez Tomasa	SBC PACIFIC BELL
1999	OCCUPANT UNKNOWN	Cole Information Services
1996	Delgadillo Cesar	Pacific Bell
1960	J 3 TRAINOR	Luskey Brothers & Co Publishers

#### 8256 EMERALD AVE

<u>Year</u>	<u>Uses</u>	<u>Source</u>
2017	VICTORIA MCLGOZA	Cole Information Services
2014	OSCAR RODRIGUEZ	Cole Information Services
2008	xxxx	Haines Company, Inc.
2004	MARIO CORNEJO	Cole Information Services
2003	CORNEJO Mario J	Haines & Co Publishers

<u>Year</u>	<u>Uses</u>	<u>Source</u>
2002	Cornejo Mario J	SBC PACIFIC BELL
1965	Vargits Mary r	Luskey Brothers & Co
1960	MK VARGITS	Luskey Brothers & Co Publishers

#### 8257 EMERALD AVE

<u>Year</u>	<u>Uses</u>	<u>Source</u>
2017	MATA FLORES	Cole Information Services
2014	EMMA MADRID	Cole Information Services
2009	GUSTAVO FLORES	Cole Information Services
2008	MADRID Refugio	Haines Company, Inc.
2004	REFUGIO MADRID	Cole Information Services
2003	MADRID Refugio	Haines & Co Publishers
2002	Madrid Re	SBC PACIFIC BELL
	Flores Mata Jose Luis	SBC PACIFIC BELL
1999	GUSTAVO FLORES	Cole Information Services
	REFUGIO MADRID	Cole Information Services
1965	Evans Glen C Mary tr dr Reliable Delivery Sn B h	Luskey Brothers & Co
1960	JJ BONNER a V	Luskey Brothers & Co Publishers

#### 8267 EMERALD AVE

<u>Year</u>	<u>Uses</u>	<u>Source</u>
2017	ARMANDO RUBIO	Cole Information Services
2014	ARMANDO RUBIO	Cole Information Services
2009	NORMA BADILLO	Cole Information Services
2008	RUBIO Armando	Haines Company, Inc.
2004	HENRY DEHAAN	Cole Information Services
2003	DEHAAN Henry	Haines & Co Publishers
1999	NORMA BADILLO	Cole Information Services
1965	Golden Dan C Ann tchr Font Schools h	Luskey Brothers & Co
1960	MH HEYDENREICH 1 V	Luskey Brothers & Co Publishers

#### 8268 EMERALD AVE

<u>Year</u>	<u>Uses</u>	<u>Source</u>
2017	JOSE ZAMBRANO	Cole Information Services

<u>Year</u>	<u>Uses</u>	<u>Source</u>
2014	JOSE ZAMBRANO	Cole Information Services
2009	JOSE ZAMBRANO	Cole Information Services
2008	ZAMBRANO Maria	Haines Company, Inc.
2004	ELVIRA NAVARRO	Cole Information Services
2003	LARIOS Gilberto	Haines & Co Publishers
1999	JOSE ZAMBRANO	Cole Information Services
1991	Garcia Edward	GTE California Incorporated
1990	Garcia Edward	Pacific Bell
1965	Hart Gene L Norma emp Kaiser Steel h	Luskey Brothers & Co
	r	Luskey Brothers & Co
	Hart Michael J cook Ature Country Club Cltn	Luskey Brothers & Co
1960	GL HART 1 V	Luskey Brothers & Co Publishers

#### 8280 EMERALD AVE

<u>Year</u>	<u>Uses</u>	<u>Source</u>
2017	ARMANDO RIVERA	Cole Information Services
2014	ARMANDO RIVERA	Cole Information Services
2009	RAWA SAIF	Cole Information Services
2008	KHAMIS Mohamed	Haines Company, Inc.
2004	ARMANDO RUBIO	Cole Information Services
2003	RUBIO Armando	Haines & Co Publishers
2002	Badillo	SBC PACIFIC BELL
1999	RAWA SAIF	Cole Information Services
1994	EVANS, BOB	Cole Information Services
1965	Wolfe Patricia R Mrs bkpr h	Luskey Brothers & Co
	Enos Pearl C Mrs ret r	Luskey Brothers & Co
1960	R ADELSON V	Luskey Brothers & Co Publishers

#### 8281 EMERALD AVE

<u>Year</u>	<u>Uses</u>	<u>Source</u>
2017	CHRISTI GRAYSON	Cole Information Services
2014	CHRISTI GRAYSON	Cole Information Services
	DENNIS MONTLOUIS	Cole Information Services
	AMY DEARDS	Cole Information Services

<u>Year</u>	<u>Uses</u>	<u>Source</u>
2014	ROGELIO DONIS	Cole Information Services
2008	xxxx	Haines Company, Inc.
2003	QIDWAI Mubashir	Haines & Co Publishers
1996	Bonanno Larry	Pacific Bell
1994	BONANNO, LARRY	Cole Information Services
1991	Bonanno Larry	GTE California Incorporated
1990	Bonanno Larry	Pacific Bell
1965	Kirk Howard G medical student r	Luskey Brothers & Co
	Howard Sharon K ofc sec Aero Jet Geni Azu r	Luskey Brothers & Co
	Howard Gordon K Paulinechiro h	Luskey Brothers & Co
1960	GK HOWARD V	Luskey Brothers & Co Publishers

#### 8290 EMERALD AVE

<u>Year</u>	<u>Uses</u>	<u>Source</u>
2017	ANDRES GONZALEZ	Cole Information Services
2014	OCCUPANT UNKNOWN	Cole Information Services
2009	OCCUPANT UNKNOWN	Cole Information Services
2004	OCCUPANT LINKNOWN	Cole Information Services

#### 8292 EMERALD AVE

<u>Year</u>	<u>Uses</u>	<u>Source</u>
2014	OCCUPANT UNKNOWN	Cole Information Services
2009	MICHAEL JOHNSON	Cole Information Services
2008	XXXX	Haines Company, Inc.
2004	DEBORAH JOHNSON	Cole Information Services
2003	xxxx	Haines & Co Publishers
1999	MICHAEL JOHNSON	Cole Information Services

#### 8309 EMERALD AVE

<u>Year</u>	<u>Uses</u>	<u>Source</u>
2017	NICOLE BRAVO	Cole Information Services
2014	STEPHANIE MONTIJO	Cole Information Services
2009	DANIEL CABRERA	Cole Information Services
2004	TREVA DARRENGTON	Cole Information Services

<u>Year</u>	<u>Uses</u>	<u>Source</u>
2004	LY MONG	Cole Information Services
2003	MONG Ly	Haines & Co Publishers
2002	APARTMENTS	SBC PACIFIC BELL
	B Mong Ly	SBC PACIFIC BELL
1999	DANIEL CABRERA	Cole Information Services
1990	Soriano Wilfred P	Pacific Bell

#### 8315 EMERALD AVE

<u>Year</u>	<u>Uses</u>	<u>Source</u>
2014	MICHELLE PIEPER	Cole Information Services
2009	ANNA PIEPER	Cole Information Services
2008	WAGNON Marielle	Haines Company, Inc.
2004	OCCUPANT UNKNOWN	Cole Information Services
2003	WAGNON Marielle	Haines & Co Publishers
1999	ANNA PIEPER	Cole Information Services
1965	Alajoki Felix LHelen slsmn ⊟ectrolux Co h	Luskey Brothers & Co
1960	FL ALAJOKI V	Luskey Brothers & Co Publishers

#### 8320 EMERALD AVE

<u>Year</u>	<u>Uses</u>	<u>Source</u>
1999	OCCUPANT UNKNOWN	Cole Information Services

#### 8323 EMERALD AVE

<u>Year</u>	<u>Uses</u>	<u>Source</u>
2017	EDWARD QUIROZ	Cole Information Services
2014	EDWARD QUIROZ	Cole Information Services
2009	LUPE QUIROZ	Cole Information Services
2008	QUIROZ Edward J	Haines Company, Inc.
2004	EDWARD QUIROZ	Cole Information Services
2003	QUIROZ Edward J	Haines & Co Publishers
2002	Quiroz Edward J	SBC PACIFIC BELL
1999	LUPE QUIROZ	Cole Information Services
1965	Schuster John A Clara Schuster Rlty h	Luskey Brothers & Co
	Schuster Clara Mrs Schuster Rity r	Luskey Brothers & Co

<u>Year</u>	<u>Uses</u>	<u>Source</u>
1960	NO RETURN	Luskey Brothers & Co Publishers

#### 8333 EMERALD AVE

<u>Year</u>	<u>Uses</u>	<u>Source</u>
2017	LINDA WISE	Cole Information Services
2014	MICHAEL WISE	Cole Information Services
2009	MICHAEL WISE	Cole Information Services
2008	xxxx	Haines Company, Inc.
2004	MICHAEL WISE	Cole Information Services
2003	WISE Michael	Haines & Co Publishers
1999	MICHAEL WISE	Cole Information Services
1965	How ell Russell E Lenaret h	Luskey Brothers & Co
	How ell Judy L student r	Luskey Brothers & Co
1960	REHOWELL V	Luskey Brothers & Co Publishers

#### 8334 EMERALD AVE

<u>Year</u>	<u>Uses</u>	<u>Source</u>
2008	SANBDO CO LBRY	Haines Company, Inc.
2003	FONTANA LBRY SANBDO CO BRANCH	Haines & Co Publishers
	SANBDO CO LBRY	Haines & Co Publishers
2002	SAN BERNARDINO COUNTY OF	SBC PACIFIC BELL
1999	SAN BERNARDINO COUNTY OF LIBRARIES COUNTY BRANCHES	Cole Information Services
	FONTANA LIBRARY SAN BERNARDINO COUNTY BRANCH	Cole Information Services
1996	SAN BERNARDINO COUNTY OF	Pacific Bell
1994	FONTANA LIBRARY	Cole Information Services
1990	SAN BERNARDINO COUNTY OF	Pacific Bell

#### 8339 EMERALD AVE

<u>Year</u>	<u>Uses</u>	<u>Source</u>
2017	ERIKA ELLIS	Cole Information Services
2014	KEVIN ELLIS	Cole Information Services
2008	xxxx	Haines Company, Inc.
2004	WILLA POTTS	Cole Information Services

<u>Year</u>	<u>Uses</u>	<u>Source</u>
2003	POTTS Willa	Haines & Co Publishers
1999	OCCUPANT UNKNOWN	Cole Information Services
1994	POTTS, JAMES C	Cole Information Services
1991	Potts Jas C	GTE California Incorporated
1990	Potts Jas C	Pacific Bell
1965	Potts Jim W cik Thiifty Jan Jose r	Luskey Brothers & Co
	Potts Willa R Mrs bkpr Herald News r	Luskey Brothers & Co
	Potts James C Willa clk Tinleys Rexall Drugs h	Luskey Brothers & Co
1960	JC POTTS V	Luskey Brothers & Co Publishers
	UNITED SIGN CO :V	Luskey Brothers & Co Publishers

#### 8347 EMERALD AVE

<u>Year</u>	<u>Uses</u>	<u>Source</u>
2017	JUAN LARA	Cole Information Services
2014	JUAN LARA	Cole Information Services
2009	JUAN LARA	Cole Information Services
2008	LARA Juan	Haines Company, Inc.
2004	JUAN LARA	Cole Information Services
2003	JOHNSON John	Haines & Co Publishers
1999	JUAN LARA	Cole Information Services
	OCCUPANT UNKNOWN	Cole Information Services
1994	JOHNSON, OLOF W	Cole Information Services
1990	Johnson O W	Pacific Bell
1965	Co h	Luskey Brothers & Co
	Johnson	Luskey Brothers & Co
1960	OW JOHNSON a V	Luskey Brothers & Co Publishers

### 8355 EMERALD AVE

<u>Year</u>	<u>Uses</u>	<u>Source</u>
2017	JOSE CALDERON	Cole Information Services
2014	JOSE CALDERON	Cole Information Services
2009	SYLVIA AVALOS	Cole Information Services
2008	AVALOS Sylvia	Haines Company, Inc.

<u>Year</u>	<u>Uses</u>	<u>Source</u>
2004	SYLVIA AVALOS	Cole Information Services
2003	IBARRA Jose	Haines & Co Publishers
	AVALOS Sylvia	Haines & Co Publishers
1999	OCCUPANT UNKNOWN	Cole Information Services
	SYLVIA AVALOS	Cole Information Services
1996	Perez Alfredo	Pacific Bell
1994	PEREZ, ALFREDO	Cole Information Services
1960	FL HAWKINS	Luskey Brothers & Co Publishers

#### 8357 EMERALD AVE

<u> Year</u>	<u>Uses</u>	<u>Source</u>
1999	OCCUPANT UNKNOWN	Cole Information Services

#### 8361 EMERALD AVE

<u>Year</u>	<u>Uses</u>	<u>Source</u>
2017	JACQUELINE DAY	Cole Information Services
2014	JACQUELINE DAY	Cole Information Services
2009	JACQUELINE DAY	Cole Information Services
2008	xxxx	Haines Company, Inc.
2004	JACQUELINE DAY	Cole Information Services
2003	DAY Jacqueline	Haines & Co Publishers
1999	JACQUELINE DAY	Cole Information Services
1965	Humphrey Mary Eh	Luskey Brothers & Co
1960	EP HUMPHREY a 1 V	Luskey Brothers & Co Publishers

#### 8362 EMERALD AVE

<u>Year</u>	<u>Uses</u>	<u>Source</u>
2003	xxxx	Haines & Co Publishers
1965	Thompson Keith stud r	Luskey Brothers & Co
	Thompson Helen Mrs o Fc sec Sn B Water Dist r	Luskey Brothers & Co
1960	RJ CONTE V	Luskey Brothers & Co Publishers

#### 8369 EMERALD AVE

<u>Year</u>	<u>Uses</u>	<u>Source</u>
2017	THOMAS GONZALEZ	Cole Information Services
2014	DOORTHY CARTWRIGHT	Cole Information Services
2009	DOROTHY CARTWRIGHT	Cole Information Services
2008	CARTWRIGHT Dorothy	Haines Company, Inc.
2004	DOROTHY CARTWRIGHT	Cole Information Services
	DOROTHY	Cole Information Services
2003	CARTWRIGHT Dorothy	Haines & Co Publishers
2002	Cartw right Dorothy	SBC PACIFIC BELL
1999	DOROTHY CARTWRIGHT	Cole Information Services
1965	Cartw right James E Dorothyutility frmn Kaiser Steel h	Luskey Brothers & Co
1960	JE CARTWRIGHT V	Luskey Brothers & Co Publishers

#### 8370 EMERALD AVE

<u>Year</u>	<u>Uses</u>	<u>Source</u>
2003	XXXX	Haines & Co Publishers
1965	Zarmemba Theresa J Mrs h	Luskey Brothers & Co

#### 8383 EMERALD AVE

<u>Year</u>	<u>Uses</u>	<u>Source</u>
2017	EDGAR LIZARRAGA	Cole Information Services
2014	PODEUSKA JEROME	Cole Information Services
2009	JEROME PODUSKA	Cole Information Services
2008	PODUSKA Jerome	Haines Company, Inc.
2004	JEROME PODUSKA	Cole Information Services
2003	PODUSKA Marie	Haines & Co Publishers
1999	JEROME PODUSKA	Cole Information Services
1965	Poduska Joseph Marie i roller Kaiser Steel h	Luskey Brothers & Co
	Poduska Jerome M mgr Savings & Loan Rito r	Luskey Brothers & Co
1960	JS PODUSKA V	Luskey Brothers & Co Publishers

#### 8384 EMERALD AVE

 Year
 Uses
 Source

 2003
 XXXX
 Haines & Co Publishers

 1965
 Kupecz John Helen instrument mkr Naval Ordinance Crna h
 Luskey Brothers & Co

 Kupecz Vendell V student r
 Luskey Brothers & Co

 1960
 J KUPECZ o a e V
 Luskey Brothers & Co Publishers

#### **EMERLD**

#### **8249 EMERLD**

YearUsesSource1970Greenwell W TGeneral Telephone Company of California

#### 8268 **EMERLD**

YearUsesSource1970Mc Millan B AGeneral Telephone Company of California

#### 8315 EMERLD

YearUsesSource1970Alajoki F LGeneral Telephone Company of California

#### 8333 EMERLD

YearUsesSource1970How ell R EGeneral Telephone Company of California

#### 8347 EMERLD

YearUsesSource1970Johnson O WGeneral Telephone Company of California

#### 8361 EMERLD

YearUsesSource1970Humphrey E P MrsGeneral Telephone Company of California

#### 8362 EMERLD

YearUsesSource1970Bruce ⊟laGeneral Telephone Company of California

#### 8384 EMERLD

<u>Year</u> <u>Uses</u> <u>Source</u>

1970 Kupecz John General Telephone Company of California

**EMRLD** 

8268 EMRLD

<u>Year</u> <u>Uses</u> <u>Source</u>

1955 Colista Valerio B The Pacific Telephone and Telegraph Co

8355 EMRLD

<u>Year</u> <u>Uses</u> <u>Source</u>

1955 Reynolds Robt E The Pacific Telephone and Telegraph Co

**ER PRES 8269 WHEELER AVE** 

1 ER PRES 8269 WHEELER AVE

<u>Year</u> <u>Uses</u> <u>Source</u>

1965 Kiw anis Club Chas A Koeh Luskey Brothers & Co

<u>IVY</u>

17026 IVY

<u>Year</u> <u>Uses</u> <u>Source</u>

1975 Browning PC Pacific Telephone Co

17065 IVY

<u>Year</u> <u>Uses</u> <u>Source</u>

1975 Turnbull Emilie Mrs Pacific Telephone Co

**IVY AV FORN** 

17026 IVY AV FORN

<u>Year</u> <u>Uses</u> <u>Source</u>

1975 Mc Cann Tom Pacific Telephone Co

## **IVY AVE**

#### 17015 IVY AVE

<u>Year</u>	<u>Uses</u>	<u>Source</u>
2017	CHRISTINE ESTRADA	Cole Information Services
	JOHN GROSS	Cole Information Services
	CAMILLE MILTENBERGER	Cole Information Services
	FELIPE MARTINEZ	Cole Information Services
	JONATHAN AVENIDO	Cole Information Services
2014	TINA MARTINEZ	Cole Information Services
	ALBERT MANUELA	Cole Information Services
	CARLOS ALBERT	Cole Information Services
2009	MARIA LOPEZ	Cole Information Services
	JOHN GROSS	Cole Information Services
	FERNANDO REYNA	Cole Information Services
	MANUELA ALBERT	Cole Information Services
	ELLEN PERHAM	Cole Information Services
2008	ALBERT Manuela	Haines Company, Inc.
	GROSS John	Haines Company, Inc.
	PERHAM Ellen	Haines Company, Inc.
2004	MARK BROCKUS	Cole Information Services
	MARIA RAMOS	Cole Information Services
	ORLANDO URBINA	Cole Information Services
	KAREN MURPHY	Cole Information Services
	ELLEN PERHAM	Cole Information Services
2003	KORNICK Louis A	Haines & Co Publishers
	NORMAN Thomas	Haines & Co Publishers
1999	FERNANDO REYNA	Cole Information Services
	MANUELA ALBERT	Cole Information Services
	MARIA LOPEZ	Cole Information Services
	JOHN GROSS	Cole Information Services
	ELLEN PERHAM	Cole Information Services
1996	Bow man Dw ight	Pacific Bell
1994	MUSATTO, K	Cole Information Services

<u>Year</u>	<u>Uses</u>	<u>Source</u>
1994	BOWMAN, DWIGHT	Cole Information Services
1991	Musatto K	GTE California Incorporated
1990	Musatto K	Pacific Bell

## 17016 IVY AVE

<u>Year</u>	<u>Uses</u>	<u>Source</u>
2017	RICHARD FLORES	Cole Information Services
	ANDREA VIRGEN	Cole Information Services
	JESUS CUEVAS	Cole Information Services
	MANUELLA LOMELI	Cole Information Services
2014	VICTOR VARELA	Cole Information Services
	ANTONIO HERNANDEZ	Cole Information Services
	MARIA RODRIGUEZ	Cole Information Services
	DAVID PADILLA	Cole Information Services
2009	WENDY BARAJAS	Cole Information Services
	IRMA ZAPATA	Cole Information Services
2004	LOMELI FAMILY SERVICES	Cole Information Services
	WENDY BARAJAS	Cole Information Services
	EDWARD LOMELI	Cole Information Services
	ROBERT GOMES	Cole Information Services
	PAUL HERNANDEZ	Cole Information Services
2003	SMITH Donna	Haines & Co Publishers
	NORMAN Thomas	Haines & Co Publishers
	IVY AVENUE APARTMENTS	Haines & Co Publishers
1999	IRMA ZAPATA	Cole Information Services
	WENDY BARAJAS	Cole Information Services
	IVY AVENUE APARTMENTS	Cole Information Services
1996	IVY AVENUE APARTMENTS	Pacific Bell
	Ruckle ME	Pacific Bell
1994	RUCKLE, MYRTLE E	Cole Information Services
	IVY AVENUE APARTMENTS	Cole Information Services
1991	Rucdle ME	GTE California Incorporated
	ivy Avenue Apartments	GTE California Incorporated

<u>Year</u>	<u>Uses</u>	<u>Source</u>
1991	Ivory David	GTE California Incorporated
	Woods Charles	GTE California Incorporated
1990	IVY AVENUE APARTMENTS	Pacific Bell
	Woods Charles	Pacific Bell
	Ruckle ME	Pacific Bell

#### 17025 IVY AVE

<u>Year</u>	<u>Uses</u>	<u>Source</u>
2017	JOHN HAWES	Cole Information Services
	MARIBEL QUINONEZ	Cole Information Services
2014	MARIBEL QUINONEZ	Cole Information Services
	NICHOLE TORRES	Cole Information Services
	JOHN HAWES	Cole Information Services
2009	JOHN HAWES	Cole Information Services
2008	HAWES John K	Haines Company, Inc.
2004	JOSHUA KLOP	Cole Information Services
	JAMES LAFAYETTE	Cole Information Services
	JOHN HAWES	Cole Information Services
	JOSE QUINONES	Cole Information Services
	NEISHA HENDRICKS	Cole Information Services
2003	PINSAK Carl	Haines & Co Publishers
	KLOP Joshua David	Haines & Co Publishers
	HAWES John K	Haines & Co Publishers
1999	JOHN HAWES	Cole Information Services
1996	Haw es John K	Pacific Bell
	Pinsak Carl	Pacific Bell
1991	Rainwater Eric	GTE California Incorporated
1990	Rainwater Eric	Pacific Bell

## 17026 IVY AVE

<u>Year</u>	<u>Uses</u>	<u>Source</u>
2017	HECTOR NUNGUIA	Cole Information Services
	CUTBERTO MARTINEZ	Cole Information Services
2014	MIRIAM MARTINEZ	Cole Information Services

<u>Year</u>	<u>Uses</u>	<u>Source</u>
2009	GUENOLA RIVERA	Cole Information Services
	JEFFREY JOHNSON	Cole Information Services
2004	GLENDA CARDENAS	Cole Information Services
	RICHARD CARDENS	Cole Information Services
	VICTOR MUNOZ	Cole Information Services
2003	NORMAN Thomas	Haines & Co Publishers
1999	JEFFREY JOHNSON	Cole Information Services
	GUENOLA RIVERA	Cole Information Services
1994	MILTON, JOHN	Cole Information Services
1975	Boehck Wm A	Pacific Telephone Co
	Wilkins S	Pacific Telephone Co

## 17036 IVY AVE

<u>Year</u>	<u>Uses</u>	<u>Source</u>
2017	HELIER ARCOS	Cole Information Services
	RUBEN FLORES	Cole Information Services
	EVELYN RUIZ	Cole Information Services
2014	MOISES TORRES	Cole Information Services
	MARIA FLORES	Cole Information Services
2009	RUTH MARTINEZ	Cole Information Services
	ROBERTO RIVERA	Cole Information Services
	ALMA GARCIA	Cole Information Services
	RUTH NAVARRO	Cole Information Services
2008	ABURTO Aburto	Haines Company, Inc.
	MARTINEZ Ruth	Haines Company, Inc.
	NAVARRO Ruth	Haines Company, Inc.
2004	CYNTHIA CASTELLANOS	Cole Information Services
	SERGIO VILLASENOR	Cole Information Services
2003	COX Reanna	Haines & Co Publishers
	NORMAN Thomas	Haines & Co Publishers
1999	RUTH MARTINEZ	Cole Information Services
	ROBERTO RIVERA	Cole Information Services
	ALMA GARCIA	Cole Information Services

<u>Year</u>	<u>Uses</u>	<u>Source</u>
1999	RUTH NAVARRO	Cole Information Services
1975	Moscone Richard A	Pacific Telephone Co
	Zerilli J M	Pacific Telephone Co

#### 17046 IVY AVE

<u>Year</u>	<u>Uses</u>	<u>Source</u>
2017	ALMA GOMEZ	Cole Information Services
	YOLANDA TORRES	Cole Information Services
	ORBELINA GONZALEZ	Cole Information Services
2014	ALMA GOMEZ	Cole Information Services
	DAVID PADILLA	Cole Information Services
	ORBELINA GONZALEZ	Cole Information Services
2009	OFELIA PADILLA	Cole Information Services
	SUSANA JONES	Cole Information Services
	ALMA GOMEZ	Cole Information Services
2008	GOMEZ Alma	Haines Company, Inc.
	JONES Susana	Haines Company, Inc.
2004	ERLYNDA ANAYA	Cole Information Services
	SUSAN CIACCIA	Cole Information Services
	DIEGO BACA	Cole Information Services
	SHAVONA PARKER	Cole Information Services
2003	BACA Diego	Haines & Co Publishers
	FARNER Gale B	Haines & Co Publishers
	WISE Timothy	Haines & Co Publishers
1999	SUSANA JONES	Cole Information Services
	OFELIA PADILLA	Cole Information Services
	ALMA GOMEZ	Cole Information Services
1994	BENNETTS, DANA	Cole Information Services
1991	Bennetts Dana	GTE California Incorporated
1990	Bennetts Dana	Pacific Bell
1975	Francesco Vito	Pacific Telephone Co
	Herrera R Y	Pacific Telephone Co
	Melton R O	Pacific Telephone Co

#### 17047 IVY AVE

<u>Year</u>	<u>Uses</u>	<u>Source</u>
2014	SARA SAINZ	Cole Information Services
2008	XXXX	Haines Company, Inc.
2003	ROOHR Kenneth	Haines & Co Publishers

## 17049 IVY AVE

<u>Year</u>	<u>Uses</u>	<u>Source</u>
2017	JAMES GAVELL	Cole Information Services
2014	MICKIE SMALL	Cole Information Services
1999	OCCUPANT UNKNOWN	Cole Information Services

## 17053 IVY AVE

<u>Year</u>	<u>Uses</u>	<u>Source</u>
2017	MICHELLE WALKER	Cole Information Services
2014	JAMES WALKER	Cole Information Services
2009	JAMES WALKER	Cole Information Services
2008	xxxx	Haines Company, Inc.
2004	JAMES WALKER	Cole Information Services
2003	xxxx	Haines & Co Publishers
1999	OCCUPANT UNKNOWN	Cole Information Services
	JAMES WALKER	Cole Information Services

#### 17056 IVY AVE

<u>Year</u>	<u>Uses</u>	<u>Source</u>
2017	ROGELIO RODRIGUEZ	Cole Information Services
2014	SANDRA ESTRADA	Cole Information Services
2009	JOSE ESTRADA	Cole Information Services
2008	ROJAS Patricia	Haines Company, Inc.
2004	OCCUPANT UNKNOWN	Cole Information Services
	PATPERV SERVICES	Cole Information Services
2003	ENRIQUEZ Jose	Haines & Co Publishers
1999	JOSE ESTRADA	Cole Information Services
1990	Pendergrass Charles	Pacific Bell

#### 17065 IVY AVE

<u>Year</u>	<u>Uses</u>	<u>Source</u>
2014	PAUL TORRES	Cole Information Services
2009	OCCUPANT UNKNOWN	Cole Information Services
2008	AVILA Gloria	Haines Company, Inc.
	AVILA Raul	Haines Company, Inc.
2004	JOAN FLEISCHER	Cole Information Services
2003	TURNBULL Emilie Z	Haines & Co Publishers
1996	Turnbull Emilie Z	Pacific Bell
1990	Turnbull Emille Mrs	Pacific Bell

## 17066 IVY AVE

<u>Year</u>	<u>Uses</u>	<u>Source</u>
2017	DAVID FLORES	Cole Information Services
2014	DAVID FLORES	Cole Information Services
2009	OCCUPANT UNKNOWN	Cole Information Services
2008	FLORES David	Haines Company, Inc.
2003	FLORES David	Haines & Co Publishers
1990	Meredith Walter L	Pacific Bell

## 17067 IVY AVE

<u>Year</u>	<u>Uses</u>	<u>Source</u>
2017	LINDA WILLIAMS	Cole Information Services
2014	LINDA WILLIAMS	Cole Information Services
2009	MANNIE REYES	Cole Information Services
2008	xxxx	Haines Company, Inc.
2004	THEODORE BIGELOW	Cole Information Services
2003	xxxx	Haines & Co Publishers
1999	MANNIE REYES	Cole Information Services
1975	Wise Edw	Pacific Telephone Co

## 17069 IVY AVE

<u>Year</u>	<u>Uses</u>	<u>Source</u>
2017	CHRISTINA LOZANO	Cole Information Services
2014	OCCUPANT UNKNOWN	Cole Information Services

<u>Year</u>	<u>Uses</u>	<u>Source</u>
2009	DANIEL HERNANDEZ	Cole Information Services
2008	HERNANDEZ Daniel	Haines Company, Inc.
2004	EVELYN THOMPSON	Cole Information Services
2003	THOMPSON E A	Haines & Co Publishers
1999	DANIEL HERNANDEZ	Cole Information Services
1996	Thompson EA	Pacific Bell
1991	Freeburg Ejner J Sr	GTE California Incorporated
1990	Freeburg Ejner J Sr	Pacific Bell
1975	Fages Zoel	Pacific Telephone Co

## 17075 IVY AVE

<u>Year</u>	<u>Uses</u>	<u>Source</u>
2008	xxxx	Haines Company, Inc.
2003	ROOHR Kenneth	Haines & Co Publishers

#### 17077 IVY AVE

<u>Year</u>	<u>Uses</u>	<u>Source</u>
2008	XXXX	Haines Company, Inc.
2003	xxxx	Haines & Co Publishers
1991	Rabone J L	GTE California Incorporated
1990	Rabone J L	Pacific Bell

#### 17079 IVY AVE

<u>Year</u>	<u>Uses</u>	<u>Source</u>
2008	ROOHR Loma	Haines Company, Inc.
2003	VEDO R A	Haines & Co Publishers
1996	Vedo RA	Pacific Bell
1991	Vedo RA	GTE California Incorporated
1990	Vedo RA	Pacific Bell

## **IVY FONR**

#### 17036 IVY FONR

<u>Year</u>	<u>Uses</u>	<u>Source</u>
1975	Sudar Geo M	Pacific Telephone Co

## **MANGO**

#### 8256 MANGO

<u>Year</u>	<u>Uses</u>	<u>Source</u>
1970	Piccoli Nick	General Telephone Company of California

#### 8266 MANGO

<u>Year</u>	<u>Uses</u>	<u>Source</u>
1975	Gilday John G	Pacific Telephone Co
1970	Gilday John G	General Telephone Company of California
1965	Logue William B Helen Bill Logues Furn & App D h	Luskey Brothers & Co

## 8280 MANGO

<u>Year</u>	<u>Uses</u>	<u>Source</u>
1975	Lyons John J	Pacific Telephone Co
1970	Lyons John J	General Telephone Company of California

## 8296 MANGO

<u>Year</u>	<u>Uses</u>	<u>Source</u>
1970	Sprague Robt O Dr	General Telephone Company of California
1955	Jones Allan	The Pacific Telephone and Telegraph Co

#### 8314 MANGO

<u>Year</u>	<u>Uses</u>	<u>Source</u>
1970	Tanner John H	General Telephone Company of California
1955	Boyle R E Mrs	The Pacific Telephone and Telegraph Co

## 8322 MANGO

<u>Year</u>	<u>Uses</u>	<u>Source</u>
1975	Baum Wm G	Pacific Telephone Co
	Ficarra Pete	Pacific Telephone Co
1970	Hinkle CR	General Telephone Company of California
	Fox Richard N	General Telephone Company of California
	Ficarra Pete	General Telephone Company of California

#### 8336 MANGO

<u>Year</u> <u>Uses</u> <u>Source</u>

1955 Craw ford Harold F The Pacific Telephone and Telegraph Co

## 8338 MANGO

<u>Year</u> <u>Uses</u> <u>Source</u>

1970 Shidal Ruth M General Telephone Company of California

#### 8350 MANGO

<u>Year</u>	<u>Uses</u>	<u>Source</u>
1975	Barnett Gary	Pacific Telephone Co
	Moon Dale	Pacific Telephone Co
1970	Barnett Gary	General Telephone Company of California
	Moon Dale	General Telephone Company of California
1955	Lalande Aime	The Pacific Telephone and Telegraph Co

## 8360 MANGO

<u>Year</u>	<u>Uses</u>	<u>Source</u>
1970	Mc Gregor Bernice Mrs	General Telephone Company of California
1955	Mc Gregor J D Mrs	The Pacific Telephone and Telegraph Co

## **MANGO AVE**

## 8256 MANGO AVE

<u>Year</u>	<u>Uses</u>	<u>Source</u>
2017	JOSEPH PICCOLI	Cole Information Services
2014	JOSEPH PICCOLI	Cole Information Services
2009	GLORIA PICCOLI	Cole Information Services
2008	xxxx	Haines Company, Inc.
2004	FRANCINE PICCOLI	Cole Information Services
2003	PICCOLI Gloria	Haines & Co Publishers
1999	GLORIA PICCOLI	Cole Information Services
1965	Mustaller Joan C Mrs dental asst Rito h	Luskey Brothers & Co
	Mustaller Charles A Ferne carp J M Homes h	Luskey Brothers & Co

#### 8266 MANGO AVE

<u>Year</u>	<u>Uses</u>	<u>Source</u>
2014	JOSE CANTU	Cole Information Services
2009	JOSE CANTU	Cole Information Services
2008	CANTU Jose	Haines Company, Inc.
2004	JOSE CANTU	Cole Information Services
2003	CANTU Jose	Haines & Co Publishers
1999	JOSE CANTU	Cole Information Services
1991	Beveridge Leo	GTE California Incorporated

#### 8280 MANGO AVE

<u>Year</u>	<u>Uses</u>	<u>Source</u>
2017	JOSE CANTU	Cole Information Services
2014	OCCUPANT UNKNOWN	Cole Information Services
2009	CANTU TRUCKING	Cole Information Services
	ANTONIO CANTU	Cole Information Services
2008	CANTU Jose J	Haines Company, Inc.
2004	CANTU TRUCKING	Cole Information Services
	JOSE CANTU	Cole Information Services
2003	CANTU Jose J	Haines & Co Publishers
2002	Cantu Jose J	SBC PACIFIC BELL
1999	ANTONIO CANTU	Cole Information Services
1996	Cantu Jose J	Pacific Bell
1994	CANTU, JOSE	Cole Information Services

## 8291 MANGO AVE

<u>Year</u>	<u>Uses</u>	<u>Source</u>
2017	LUISA ESPINOZA	Cole Information Services
2014	DAVID VENTURA	Cole Information Services
2009	LUISA ESPINOZA	Cole Information Services
2004	LUISA ESPINOZA	Cole Information Services
1999	LUISA ESPINOZA	Cole Information Services
	OCCUPANT UNKNOWN	Cole Information Services

#### 8296 MANGO AVE

<u>Year</u>	<u>Uses</u>	<u>Source</u>
2017	FAIZ SHAH	Cole Information Services
2014	NISHATH SHAH	Cole Information Services
2009	SAUL GARCIA	Cole Information Services
2008	SHAH Faiz	Haines Company, Inc.
	GARCIA Saul	Haines Company, Inc.
2004	JOSE RAYO	Cole Information Services
	FAIZ SHAH	Cole Information Services
	MOHAMMAD AHMAD	Cole Information Services
	SUSANA MANCIA	Cole Information Services
2003	A HMA D Mohammad	Haines & Co Publishers
2002	Mancia Susana	SBC PACIFIC BELL
1999	OCCUPANT UNKNOWN	Cole Information Services
	SAUL GARCIA	Cole Information Services
1994	ANDES, ROSA	Cole Information Services
	TERRY, PAUL	Cole Information Services
1991	Andes Rosa	GTE California Incorporated
1990	Andes Rosa	Pacific Bell
1965	Jones Allan Dorothy ret h	Luskey Brothers & Co

#### 8314 MANGO AVE

<u>Year</u>	<u>Uses</u>	<u>Source</u>
2017	AMANDA DRAGNA	Cole Information Services
2014	BRENT TAYLOR	Cole Information Services
2009	OCCUPANT UNKNOWN	Cole Information Services
2008	RAMIREZ Jeannette	Haines Company, Inc.
2004	LOURDES RAMIREZ	Cole Information Services
2003	RAMIREZ Elvia	Haines & Co Publishers

#### 8322 MANGO AVE

<u>Year</u>	<u>Uses</u>	<u>Source</u>
2017	CARLOS GOMEZ	Cole Information Services
	MICHAEL WISE	Cole Information Services
	GUSTAVO LIMA	Cole Information Services

<u>Year</u>	<u>Uses</u>	<u>Source</u>
2014	MARY KOCSETT	Cole Information Services
	ADELAIDA GOMEZ	Cole Information Services
2009	SOPHIE MIRANDA	Cole Information Services
	JAMES HONEY	Cole Information Services
2008	HONEY James A	Haines Company, Inc.
2004	ARTHUR CORONA	Cole Information Services
	JUSTO TY	Cole Information Services
	JAMES HONEY	Cole Information Services
	EMMA FICARRA-CORONA	Cole Information Services
2003	FICARRA Corona	Haines & Co Publishers
	HONEY James A	Haines & Co Publishers
	CORONA E	Haines & Co Publishers
	CORONA Arthur	Haines & Co Publishers
2002	B Honey James A	SBC PACIFIC BELL
	APARTMENTS	SBC PACIFIC BELL
	Corona Arthur & E	SBC PACIFIC BELL
1999	JAMES HONEY	Cole Information Services
	SOPHIE MIRANDA	Cole Information Services
1996	Corona Arthur & E	Pacific Bell
1994	CORONA, ARTHUR	Cole Information Services
1990	Corona Arthur & E	Pacific Bell

## 8336 MANGO AVE

<u>Year</u>	<u>Uses</u>	Source
2017	GABRIEL LEFTWICH	Cole Information Services
2008	ALVA Susan	Haines Company, Inc.
2003	ALVA Susan	Haines & Co Publishers
1999	OCCUPANT UNKNOWN	Cole Information Services
1994	ALVA, SUSAN	Cole Information Services
1991	Alva Susan	GTE California Incorporated
1990	Alva Susan	Pacific Bell
1965	Haw es ⊟ Roy F Doris emp Norton AFB Sn B h	Luskey Brothers & Co

#### 8338 MANGO AVE

<u>Year</u>	<u>Uses</u>	<u>Source</u>
2017	FRANK MANSELL	Cole Information Services
2014	OCCUPANT UNKNOWN	Cole Information Services
2009	SHERRIE EVANS	Cole Information Services
2008	xxxx	Haines Company, Inc.
2004	SHERRIE HANSONEVANS	Cole Information Services
2003	xxxx	Haines & Co Publishers
2002	REAR Hanson Evans Sherri	SBC PACIFIC BELL
1999	SHERRIE EVANS	Cole Information Services
	OCCUPANT UNKNOWN	Cole Information Services

## 8339 MANGO AVE

<u>Year</u>	<u>Uses</u>	<u>Source</u>
2017	MARTIN MELENDEZ	Cole Information Services
2014	OCCUPANT UNKNOWN	Cole Information Services
2009	OCCUPANT UNKNOWN	Cole Information Services
1999	OCCUPANT UNKNOWN	Cole Information Services

## 8341 MANGO AVE

<u>Year</u>	<u>Uses</u>	<u>Source</u>
2017	NANCY GARCIA	Cole Information Services
2014	NANCY GARCIA	Cole Information Services
2009	NANCY GARCIA	Cole Information Services
2004	NANCY GARCIA	Cole Information Services
1999	NANCY GARCIA	Cole Information Services
	OCCUPANT UNKNOWN	Cole Information Services
1994	OLDS, B J	Cole Information Services

## 8343 MANGO AVE

<u>Year</u>	<u>Uses</u>	<u>Source</u>
2017	MARK BROCKUS	Cole Information Services
2014	OCCUPANT UNKNOWN	Cole Information Services
2009	RICARDO MIRANDA	Cole Information Services
1999	RICARDO MIRANDA	Cole Information Services

#### 8350 MANGO AVE

<u>Year</u>	<u>Uses</u>	<u>Source</u>
2017	VIRIDIANA ANGUIANO	Cole Information Services
2014	VIRIDIANA ANGUIANO	Cole Information Services
2009	AMALIA TOVAR	Cole Information Services
2008	HESTON Richard	Haines Company, Inc.
	MOON Dale	Haines Company, Inc.
2004	DALE MOON	Cole Information Services
2003	HESTON Richard	Haines & Co Publishers
	MOON Dale	Haines & Co Publishers
2002	Moon Dale	SBC PACIFIC BELL
1999	AMALIA TOVAR	Cole Information Services
1996	Moon Dale	Pacific Bell
	Moon Dale	Pacific Bell
1994	MOON, DALE	Cole Information Services
1990	Moon Dale	Pacific Bell
1965	Callister Erla tchr Font Jr High Sch h	Luskey Brothers & Co

#### 8360 MANGO AVE

<u>Year</u>	<u>Uses</u>	<u>Source</u>
2008	VODNIK Anthony	Haines Company, Inc.
	TONYS ROUTER SERVICE	Haines Company, Inc.
2003	VODNIK Anthony	Haines & Co Publishers
1996	Merritt A	Pacific Bell
	McGregor Bernice Mrs	Pacific Bell
1991	Fletcher John E	GTE California Incorporated
1990	McGregor Bernice Mrs	Pacific Bell
	Fletcher John E	Pacific Bell

## **MANGO DR**

#### 8360 MANGO DR

<u>Year</u>	<u>Uses</u>	<u>Source</u>
1965	Mc Gregor Bernice Mrs h	Luskey Brothers & Co

#### **MANGO ST**

#### 8280 MANGO ST

<u>Year</u> <u>Uses</u> <u>Source</u>

1991 Lyons John J GTE California Incorporated

8350 MANGO ST

<u>Year</u> <u>Uses</u> <u>Source</u>

1991 Moon Dale GTE California Incorporated

**MANGO WAY** 

8256 MANGO WAY

<u>Year</u> <u>Uses</u> <u>Source</u>

1960 CA MUSTALLER V Luskey Brothers & Co Publishers

8266 MANGO WAY

<u>Year</u> <u>Uses</u> <u>Source</u>

1960 WB LOGUE V Luskey Brothers & Co Publishers

8280 MANGO WAY

<u>Year</u> <u>Uses</u> <u>Source</u>

1960 RR DURANDETTO V Luskey Brothers & Co Publishers

8296 MANGO WAY

<u>Year</u> <u>Uses</u> <u>Source</u>

1960 A JONES V Luskey Brothers & Co Publishers

8314 MANGO WAY

<u>Year</u> <u>Uses</u> <u>Source</u>

1960 LM MEOMIE V Luskey Brothers & Co Publishers

8350 MANGO WAY

<u>Year</u> <u>Uses</u> <u>Source</u>

1960 VACANT Luskey Brothers & Co Publishers

8360 MANGO WAY

<u>Year</u> <u>Uses</u> <u>Source</u>

1960 D MACGREGOR Luskey Brothers & Co Publishers

<u>Year</u> <u>Uses</u> <u>Source</u>

1960 LL PARKER Luskey Brothers & Co Publishers

## **SEVILLE**

#### 17062 S EVILLE

<u>Year</u> <u>Uses</u> <u>Source</u>

1975 Weese Myrtle M Pacific Telephone Co

## **SEVILLE**

#### 16950 SEVILLE

<u>Year</u>	<u>Uses</u>	<u>Source</u>
1955	Fontana City of	The Pacific Telephone and Telegraph Co
	Building Dept	The Pacific Telephone and Telegraph Co
	Girl Scout Council of Fontana	The Pacific Telephone and Telegraph Co
	Planning Dept	The Pacific Telephone and Telegraph Co
	Fontana City of	The Pacific Telephone and Telegraph Co

## 17062 SEVILLE

<u>Year</u>	<u>Uses</u>	<u>Source</u>
1965	Weese Myrtle IM MVrs ret h	Luskey Brothers & Co
1955	Barne Myrtle	The Pacific Telephone and Telegraph Co

## **SEVILLE AVE**

## 17008 SEVILLE AVE

<u>Year</u>	<u>Uses</u>	<u>Source</u>
2003	XXXX	Haines & Co Publishers

## 17062 SEVILLE AVE

<u>Year</u>	<u>Uses</u>	<u>Source</u>
2017	EDUARDO MARTINEZ	Cole Information Services
2014	EDUARDO MARTINEZ	Cole Information Services
2009	EDUARDO MARTINEZ	Cole Information Services
2008	MARTINEZ Eduardo	Haines Company, Inc.
2004	FEDERICO LOPEZ	Cole Information Services
2003	BARNES James	Haines & Co Publishers

<u>Year</u> <u>Uses</u> <u>Source</u>

1999 EDUARDO MARTINEZ Cole Information Services

**SIERRA** 

8249 SIERRA

<u>Year Uses</u> <u>Source</u>

1955 Nichols Geo J The Pacific Telephone and Telegraph Co

8254 SIERRA

<u>Year</u> <u>Uses</u> <u>Source</u>

1975 Shakies Barber Shop Pacific Telephone Co

8256 SIERRA

<u>Year</u> <u>Uses</u> <u>Source</u>

1975 Zodiac Coiffures Beauty & Hair Fashions Pacific Telephone Co

Marlenes Beauty Salon Pacific Telephone Co

8260 SIERRA

<u>Year</u> <u>Uses</u> <u>Source</u>

1975 Sierra One Hour Cleaners Pacific Telephone Co

8262 SIERRA

<u>Year</u> <u>Uses</u> <u>Source</u>

1975 Maytag Washer Equipped Laundry Pacific Telephone Co

8270 SIERRA

<u>Year</u> <u>Uses</u> <u>Source</u>

1975 Fontana Br Pacific Telephone Co

GOODWILL INDUSTRIES Pacific Telephone Co

8275 SIERRA

<u>Year</u> <u>Uses</u> <u>Source</u>

1975 Brunka Jon D optometrist Pacific Telephone Co

Rife Robert E optmtrst Pacific Telephone Co

1955 Mraz Gerald L Mraz & Taylor MDs The Pacific Telephone and Telegraph Co

Mraz & Taylor MDs The Pacific Telephone and Telegraph Co

Taylor Robt G Mraz & Taylor MDs The Pacific Telephone and Telegraph Co

#### 8278 SIERRA

<u>Year</u> <u>Uses</u> <u>Source</u>

1955 New man High School The Pacific Telephone and Telegraph Co

Resurrection Fathers New man High School The Pacific Telephone and Telegraph Co

8282 SIERRA

<u>Year</u> <u>Uses</u> <u>Source</u>

1975 UNITED STATES GOVERNMENT POSTAL Pacific Telephone Co

SERVICE Fontana

8285 SIERRA

<u>Year</u> <u>Uses</u> <u>Source</u>

1975 United Steelw orkers Local 7600 Pacific Telephone Co

STATE FARM INS COMPANIES Contd Pacific Telephone Co

Fontana Agents

Scotty Scott Realty Pacific Telephone Co

SCOTT REALTY Pacific Telephone Co

PRIMP & PAMPER SALON Pacific Telephone Co

Of c Pacific Telephone Co

NELSON BERNARD ins Pacific Telephone Co

**SIERRA AC** 

8253 SIERRA AC

<u>Year</u> <u>Uses</u> <u>Source</u>

1991 MARCH MICHAEL INSURANCE AGENCY GTE California Incorporated

**SIERRA AVE** 

8249 SIERRA AVE

<u>Year</u> <u>Uses</u> <u>Source</u>

1960 F NICHOLAS V Luskey Brothers & Co Publishers

8252 SIERRA AVE

<u>Year</u> <u>Uses</u> <u>Source</u>

2014 DRIVETYME Cole Information Services

2008 XXXX Haines Company, Inc.

2003 XXXX Haines & Co Publishers

<u>Year</u>	<u>Uses</u>	<u>Source</u>
1994	MATA, PAUL	Cole Information Services
	PAUL MATA	Cole Information Services
1991	Mata Paul clthng w hsle	GTE California Incorporated
1990	MATA PAUL	Pacific Bell

#### 8253 SIERRA AVE

2017 STATE FARM INSURANCE LIONS SHARE BUSINESS SERVICES Cole Information Services ALWAYS CARE MEDICAL SERVICE GUZMAN BENNIE J MD CORP GUZMAN BENNIE J MD CORP INTERSTATE CHIROPRACTIC SIERRA FINANCIAL & INSURANCE AGENCY Cole Information Services COTHRAN INSURANCE AGENCY BRINKERHOFF RORY S INTERSTATE CHIROPRACTIC Cole Information Services COTHRAN STATE FARM INSURANCE AGENCY Cole Information Services SIERRA FINANCIAL & INSURANCE AGENCY Cole Information Services SIERRA FINANCIAL & INSURANCE AGENCY Cole Information Services SIERRA FINANCIAL & INSURANCE AGENCY Cole Information Services ALWAYS CARE MEDICAL SERVICE Cole Information Services COTHRAN INSURANCE STATE FARM INSURANCE AGENCY Cole Information Services COLE Information Services	<u>Year</u>	<u>Uses</u>	<u>Source</u>
ALWAYS CARE MEDICAL SERVICE GUZMAN BENNIE J MD CORP Cole Information Services INTERSTATE CHIROPRACTIC Cole Information Services SIERRA FINANCIAL & INSURANCE AGENCY Cole Information Services SIERRA FINANCIAL & INSURANCE AGENCY COLE Information Services COTHRAN INSURANCE AGENCY BRINKERHOFF RORY S INTERSTATE CHIROPRACTIC SIERRA FINANCIAL & INSURANCE AGENCY Cole Information Services PHIL COTHRAN STATE FARM INSURANCE ALWAYS CARE MEDICAL SERVICE COLE Information Services ALWAYS CARE MEDICAL SERVICE Haines Company, Inc. ALLARD ENGINEERING Haines Company, Inc. Cole Information Services	2017	STATE FARM INSURANCE	Cole Information Services
GUZMAN BENNIE J MD CORP  GUZMAN BENNIE J MD CORP  INTERSTATE CHIROPRACTIC  SIERRA FINANCIAL & INSURANCE AGENCY  Cole Information Services  COTHRAN INSURANCE AGENCY  BRINKERHOFF RORY S  INTERSTATE CHIROPRACTIC  SIERRA FINANCIAL & INSURANCE AGENCY  PHIL COTHRAN STATE FARM INSURANCE  ALWAYS CARE MEDICAL SERVICE  COLE Information Services  ALLARD BNGINEERING  SIERRA FINANCIAL & INSURANCE AGENCY  COLE Information Services		LIONS SHARE BUSINESS SERVICES	Cole Information Services
INTERSTATE CHIROPRACTIC  SIERRA FINANCIAL & INSURANCE AGENCY  Cole Information Services  COTHRAN INSURANCE AGENCY  Cole Information Services  COTHRAN INSURANCE AGENCY  Cole Information Services  COTHRAN INSURANCE AGENCY  BRINKERHOFF RORY S  INTERSTATE CHIROPRACTIC  Cole Information Services  INTERSTATE CHIROPRACTIC  SIERRA FINANCIAL & INSURANCE AGENCY  PHIL COTHRAN STATE FARM INSURANCE  ALWAYS CARE MEDICAL SERVICE  Cole Information Services  ALLARD ENGINEERING  STATE FARM INSURANCE  COLE Information Services  Cole Information Services  Cole Information Services  Cole Information Services  Cole Information Services  Cole Information Services  Cole Information Services  Cole Information Services  Cole Information Services  Cole Information Services  Cole Information Services  Cole Information Services  Cole Information Services  Cole Information Services  Cole Information Services  Cole Information Services  Cole Information Services  ALWAYS CARE MEDICAL SERVICE  Haines Company, Inc.  ALLARD ENGINEERING  Haines Company, Inc.  SIERRA FINANCIA & INSRNC AGNCY  Cole Information Services		ALWAYS CARE MEDICAL SERVICE	Cole Information Services
SIERRA FINANCIAL & INSURANCE AGENCY  Cole Information Services  COTHRAN INSURANCE AGENCY  BRINKERHOFF RORY S  INTERSTATE CHIROPRACTIC  SIERRA FINANCIAL & INSURANCE AGENCY  PHIL COTHRAN STATE FARM INSURANCE  ALWAYS CARE MEDICAL SERVICE  SIERRA FINANCIAL & INSURANCE AGENCY  Cole Information Services  ALWAYS CARE MEDICAL SERVICE  ALWAYS CARE MEDICAL SERVICE  ALLARD ENGINEERING  Haines Company, Inc.  ALLARD ENGINEERING  Cole Information Services  Cole Information Services  Cole Information Services  Cole Information Services  Cole Information Services  Cole Information Services  Cole Information Services  Cole Information Services  Cole Information Services  Cole Information Services  Cole Information Services		GUZMAN BENNIE J MD CORP	Cole Information Services
2014 HORACE MANN INSURANCE COTHRAN INSURANCE AGENCY COLE Information Services BRINKERHOFF RORY S INTERSTATE CHIROPRACTIC COLE Information Services INTERSTATE CHIROPRACTIC SIERRA FINANCIAL & INSURANCE AGENCY PHIL COTHRAN STATE FARM INSURANCE ALWAYS CARE MEDICAL SERVICE COLE Information Services ALWAYS CARE MEDICAL SERVICE COLE Information Services ALLARD ENGINEERING COLE Information Services COTHRAN INSURANCE STATE FARM INSURANCE COLE Information Services COTHRAN INSURANCE COLE Information Services COTHRAN INSURANCE COLE Information Services COTHRAN INSURANCE AGENCY INC COLE Information Services COTHRAN INSURANCE AGENCY INC COLE Information Services ALWAYS CARE MEDICAL SERVICE Haines Company, Inc. ALLARD ENGINEERING SIERRA FINANCIAL & INS AG Haines Company, Inc. ALLARD ENGINEERING COLE Information Services COLE Information Services COLE Information Services COLE Information Services COLE Information Services COLE Information Services COLE Information Services COLE Information Services COLE Information Services COLE Information Services COLE Information Services COLE Information Services COLE Information Services COLE Information Services COLE Information Services COLE Information Services		INTERSTATE CHIROPRACTIC	Cole Information Services
COTHRAN INSURANCE AGENCY  BRINKERHOFF RORY S  INTERSTATE CHIROPRACTIC  SIERRA FINANCIAL & INSURANCE AGENCY  PHIL COTHRAN STATE FARM INSURANCE  ALWAYS CARE MEDICAL SERVICE  Cole Information Services  ALLARD ENGINEERING  COLE Information Services  Cole Information Services  Cole Information Services  Cole Information Services  Cole Information Services  Cole Information Services  Cole Information Services  Cole Information Services  Cole Information Services  Cole Information Services  Cole Information Services  Cole Information Services  Cole Information Services  Cole Information Services  Cole Information Services  Cole Information Services  Cole Information Services  Cole Information Services  Cole Information Services  ALWAYS CARE MEDICAL SERVICE  Haines Company, Inc.  ALLARD ENGINEERING  Cole Information Services  Cole Information Services  Cole Information Services  Cole Information Services  Cole Information Services  Cole Information Services  Cole Information Services  Cole Information Services		SIERRA FINANCIAL & INSURANCE AGENCY	Cole Information Services
BRINKERHOFF RORY S  INTERSTATE CHIROPRACTIC  SIERRA FINANCIAL & INSURANCE AGENCY  PHIL COTHRAN STATE FARM INSURANCE  ALWAYS CARE MEDICAL SERVICE  Cole Information Services  ALLARD ENGINEERING  STATE FARM INSURANCE  COLE Information Services  Cole Information Services  Cole Information Services  Cole Information Services  Cole Information Services  Cole Information Services  Cole Information Services  Cole Information Services  Cothran Insurance Agency Inc  Cole Information Services  Cothran Insurance Agency Inc  Cole Information Services  ALWAYS CARE MEDICAL & INS AG  Haines Company, Inc.  ALLARD ENGINEERING  Haines Company, Inc.  Cole Information Services  Cole Information Services  Cole Information Services  Cole Information Services  Cole Information Services  Cole Information Services  Cole Information Services  Cole Information Services	2014	HORACE MANN INSURANCE	Cole Information Services
INTERSTATE CHIROPRACTIC Cole Information Services SIERRA FINANCIAL & INSURANCE AGENCY Cole Information Services PHIL COTHRAN STATE FARM INSURANCE Cole Information Services ALWAYS CARE MEDICAL SERVICE Cole Information Services ALLARD ENGINEERING Cole Information Services STATE FARM INSURANCE Cole Information Services COTHRAN INSURANCE Cole Information Services COTHRAN INSURANCE Cole Information Services COTHRAN INSURANCE AGENCY INC Cole Information Services  2008 SIERRA FINANCIAL & INS AG Haines Company, Inc. ALWAYS CARE MEDICAL SERVICE Haines Company, Inc. ALLARD ENGINEERING Haines Company, Inc. COLE Information Services COLE Information Services COLE Information Services COLE Information Services COLE Information Services COLE Information Services COLE Information Services COLE Information Services COLE Information Services COLE Information Services COLE Information Services COLE Information Services COLE Information Services COLE Information Services COLE Information Services COLE Information Services		COTHRAN INSURANCE AGENCY	Cole Information Services
SIERRA FINANCIAL & INSURANCE AGENCY  PHIL COTHRAN STATE FARM INSURANCE  ALWAYS CARE MEDICAL SERVICE  Cole Information Services  ALWAYS CARE MEDICAL SERVICE  Cole Information Services  Cole Information Services  ALLARD ENGINEERING  Cole Information Services  COTHRAN INSURANCE  COTHRAN INSURANCE  COTHRAN INSURANCE AGENCY INC  Cole Information Services  COTHRAN INSURANCE AGENCY INC  Cole Information Services  ALWAYS CARE MEDICAL SERVICE  Haines Company, Inc.  ALLARD ENGINEERING  Cole Information Services  Haines Company, Inc.  Cole Information Services  COTHRAN INSURANCIAL & INS AG  ALWAYS CARE MEDICAL SERVICE  ALLARD ENGINEERING  Cole Information Services  COLE Information Services  COLE Information Services  COLE Information Services		BRINKERHOFF RORY S	Cole Information Services
PHIL COTHRAN STATE FARM INSURANCE Cole Information Services ALWAYS CARE MEDICAL SERVICE Cole Information Services Cole Information Services ALLARD ENGINEERING Cole Information Services STATE FARM INSURANCE Cole Information Services COTHRAN INSURANCE Cole Information Services COTHRAN INSURANCE AGENCY INC Cole Information Services  2008 SIERRA FINANCIAL & INS AG Haines Company, Inc. ALWAYS CARE MEDICAL SERVICE Haines Company, Inc. ALLARD ENGINEERING Haines Company, Inc. 2004 SIERRA FINICL & INSRNC AGNCY Cole Information Services		INTERSTATE CHIROPRACTIC	Cole Information Services
ALWAYS CARE MEDICAL SERVICE  Cole Information Services  SIERRA FINANCIAL & INSURANCE AGENCY  Cole Information Services  ALLARD ENGINEERING  Cole Information Services  COTHRAN INSURANCE  COTHRAN INSURANCE AGENCY INC  Cole Information Services  COTHRAN INSURANCE AGENCY INC  Cole Information Services  ALWAYS CARE MEDICAL SERVICE  Haines Company, Inc.  ALLARD ENGINEERING  Haines Company, Inc.  Cole Information Services  Cole Information Services  Cole Information Services  Cole Information Services  Cole Information Services  Cole Information Services		SIERRA FINANCIAL & INSURANCE AGENCY	Cole Information Services
2009 SIERRA FINANCIAL & INSURANCE AGENCY Cole Information Services ALLARD ENGINEERING Cole Information Services STATE FARM INSURANCE Cole Information Services COTHRAN INSURANCE AGENCY INC Cole Information Services  2008 SIERRA FINANCIAL & INS AG Haines Company, Inc. ALWAYS CARE MEDICAL SERVICE Haines Company, Inc. ALLARD ENGINEERING Haines Company, Inc. 2004 SIERRA FINANCL & INSRNC AGNCY Cole Information Services		PHIL COTHRAN STATE FARM INSURANCE	Cole Information Services
ALLARD ENGINEERING  STATE FARM INSURANCE  COTHRAN INSURANCE AGENCY INC  COLE Information Services  COTHRAN INSURANCE AGENCY INC  COLE Information Services  Haines Company, Inc.  ALWAYS CARE MEDICAL SERVICE  ALLARD ENGINEERING  Haines Company, Inc.  Haines Company, Inc.  Cole Information Services  COLE Information Services  COLE Information Services		ALWAYS CARE MEDICAL SERVICE	Cole Information Services
STATE FARM INSURANCE COTHRAN INSURANCE AGENCY INC COLE Information Services  COTHRAN INSURANCE AGENCY INC COLE Information Services  Haines Company, Inc. ALWAYS CARE MEDICAL SERVICE Haines Company, Inc. ALLARD ENGINEERING Haines Company, Inc. COLE Information Services	2009	SIERRA FINANCIAL & INSURANCE AGENCY	Cole Information Services
COTHRAN INSURANCE AGENCY INC  SIERRA FINANCIAL & INS AG  ALWAYS CARE MEDICAL SERVICE  ALLARD ENGINEERING  SIERRA FINICL & INSRNC AGNCY  Cole Information Services  Haines Company, Inc.  Haines Company, Inc.  Cole Information Services		ALLARD ENGINEERING	Cole Information Services
2008 SIERRA FINANCIAL & INS AG Haines Company, Inc.  ALWAYS CARE MEDICAL SERVICE Haines Company, Inc.  ALLARD ENGINEERING Haines Company, Inc.  2004 SIERRA FNNCL & INSRNC AGNCY Cole Information Services		STATE FARM INSURANCE	Cole Information Services
ALWAYS CARE MEDICAL SERVICE  ALLARD ENGINEERING  ALLARD ENGINEERING  Haines Company, Inc.  Haines Company, Inc.  Cole Information Services		COTHRAN INSURANCE AGENCY INC	Cole Information Services
ALLARD ENGINEERING Haines Company, Inc.  2004 SIERRA FNNCL & INSRNC AGNCY Cole Information Services	2008	SIERRA FINANCIAL & INS AG	Haines Company, Inc.
2004 SIERRA FNNCL & INSRNC AGNCY Cole Information Services		ALWAYS CARE MEDICAL SERVICE	Haines Company, Inc.
		ALLARD ENGINEERING	Haines Company, Inc.
ALWAYS CARE MEDICAL SERVICE Cole Information Services	2004	SIERRA FNNCL & INSRNC AGNCY	Cole Information Services
		ALWAYS CARE MEDICAL SERVICE	Cole Information Services
PHILLIP W COTHRAN Cole Information Services		PHILLIP W COTHRAN	Cole Information Services
ALLARD ENGINEERING INC Cole Information Services		ALLARD ENGINEERING INC	Cole Information Services
2003 COTHRAN MANA GEMENT SERVICES Haines & Co Publishers	2003	COTHRAN MANA GEMENT SERVICES	Haines & Co Publishers
ALLARD Raymond Haines & Co Publishers		ALLARD Raymond	Haines & Co Publishers

<u>Year</u>	<u>Uses</u>	Source
2003	A & S ELECTRIC	Haines & Co Publishers
2002	A & S ELECTRIC	SBC PACIFIC BELL
	SERVICES	SBC PACIFIC BELL
	COTHRAN MAMAGEMENT	SBC PACIFIC BELL
	OFFICE	SBC PACIFIC BELL
	SERVICE	SBC PACIFIC BELL
	ALWAYS CARE MEDICAL	SBC PACIFIC BELL
	SIERRA FINANCIAL	SBC PACIFIC BELL
	SCHOOLS	SBC PACIFIC BELL
	ALLARD ENGINEERING	SBC PACIFIC BELL
	AMBASSADOR CHRISTIAN	SBC PACIFIC BELL
1999	COTHRAN MANAGEMENT SERVICES	Cole Information Services
	MORAN TRANSPORTATION NETWORK	Cole Information Services
	ARROW TRAVEL INCORPORATED CARLSON WAGONLIT TRAVEL	Cole Information Services
	CARLSON WAGONLIT TRAVEL	Cole Information Services
	A J & W INSURANCE SERVICES	Cole Information Services
	HOWELL ELECTRIC	Cole Information Services
	COTHRAN PHILLIP W INS	Cole Information Services
1996	LIONS SHARE BUSINESS SERVICES	Pacific Bell
	ARROW TRAVEL INC CARLSON WAGONLIT TRAVEL	Pacific Bell
	COTHRAN MANAGEMENT SERVICES	Pacific Bell
	COTHRAN PHILLIP W	Pacific Bell
	REHABILITATION ALCOHOL PROGRAM	Pacific Bell
	HOWELL ELECTRIC	Pacific Bell
1994	REHABILTN ALCOHOL	Cole Information Services
1991	Allstate Insurance Companies Sales Offices Colton	GTE California Incorporated
	Fontana	GTE California Incorporated
	Pro Select Inc	GTE California Incorporated
1990	ALLSTATE INSURANCE COMPANIES	Pacific Bell
	PRO SELECT INC	Pacific Bell
	MARCH MICHAEL INSURANCE AGENCY	Pacific Bell

#### 8254 SIERRA AVE

<u>Year</u>	<u>Uses</u>	<u>Source</u>
2017	SHAKIES BARBER & BEAUTY SHOP	Cole Information Services
2014	SHAKIES BARBER & BEAUTY SHOP	Cole Information Services
2009	SHAKIES BARBER & BEAUTY	Cole Information Services
	SHAKIES STYLE SHOP	Cole Information Services
2008	SHAKIES STYLE SHOP	Haines Company, Inc.
2004	RAM PROPERTIES	Cole Information Services
	BENITO RUIZ	Cole Information Services
2003	RAM PROPERTIES	Haines & Co Publishers
	SHAKIES STYLE SHOP	Haines & Co Publishers
2002	SHAKIES STYLE SHOP	SBC PACIFIC BELL
	RAM PROPERTIES	SBC PACIFIC BELL
1999	SHAKIES STYLE SHOP	Cole Information Services
1996	SHAKIES STYLE SHOP	Pacific Bell
1994	SHAKIES STYLE SHOP	Cole Information Services
1991	SHAKIES STYLE SHOP	GTE California Incorporated
1990	SHAKIES STYLE SHOP	Pacific Bell
1965	Shakies Barber Shop ⊟mo Schreckengost	Luskey Brothers & Co

## 8256 SIERRA AVE

<u>Year</u>	<u>Uses</u>	<u>Source</u>
2009	INDO WIRELESS	Cole Information Services
2008	MATA JEWELRY SALES & REPAIR	Haines Company, Inc.
	WATER AND ICECREAM	Haines Company, Inc.
2004	WESTERN MORTGAGE LENDER	Cole Information Services
	AQUA FRESH	Cole Information Services
2003	MATA JEWELRY SALES & REPAIR	Haines & Co Publishers
2002	REPAIR	SBC PACIFIC BELL
	MATA JEWELRY SALES	SBC PACIFIC BELL
1999	MATA PAUL CLTHNG WHSLE	Cole Information Services
1996	MATA PAUL	Pacific Bell
1994	MAGIC MIRROR HAIR FASHIONS	Cole Information Services
1991	STYL RITE	GTE California Incorporated

<u>Year</u>	<u>Uses</u>	<u>Source</u>
1990	STYL RITE	Pacific Bell

## 8260 SIERRA AVE

<u>Year</u>	<u>Uses</u>	<u>Source</u>
2017	SIERRA ONE HOUR CLEANERS	Cole Information Services
2014	SIERRA ONE HOUR CLEANERS	Cole Information Services
2009	SIERRA ONE HOUR CLEANERS	Cole Information Services
2008	SIERRA ONE HOUR CLEANERS	Haines Company, Inc.
2004	OCCUPANT UNKNOWN	Cole Information Services
	SIERRA ONE HOUR CLEANERS	Cole Information Services
2003	SIERRA ONE HOUR CLEANERS	Haines & Co Publishers
	RUG DOCTOR RENTS	Haines & Co Publishers
2002	RUG DOCTOR RENTS	SBC PACIFIC BELL
	SIERRA ONE HOUR CLEANERS	SBC PACIFIC BELL
1999	RUG DOCTOR RENTS STORES	Cole Information Services
	SIERRA ONE HOUR CLEANERS	Cole Information Services
1996	SIERRA ONE HOUR CLEANERS	Pacific Bell
	RUG DOCTOR RENTS	Pacific Bell
1994	SIERRA ONE HOUR CLEANERS	Cole Information Services
1991	Rug Doctor Rents r Conta Stores lContd Coiton Contd	GTE California Incorporated
	Fontana	GTE California Incorporated
1990	SIERRA ONE HOUR CLEANERS	Pacific Bell
	RUG DOCTOR RENTS	Pacific Bell

#### 8262 SIERRA AVE

<u>Year</u>	<u>Uses</u>	<u>Source</u>
2017	LAUNDROMAT VILLAGE	Cole Information Services
2008	VILLAGE LAUNDROMAT	Haines Company, Inc.
2004	VILLAGE LAUNDROMAT	Cole Information Services
2003	VILLAGE LAUNDROMAT	Haines & Co Publishers
2002	VILLAGE LAUNOROMAT	SBC PACIFIC BELL

#### 8266 SIERRA AVE

<u>Year</u>	<u>Uses</u>	<u>Source</u>
2017	ROK THE WOK	Cole Information Services
2014	ROK THE WOK	Cole Information Services
2009	ROK THE WOK	Cole Information Services
	CHINA BOWL	Cole Information Services
2008	CHINA BOWL	Haines Company, Inc.
2004	CHINA BOWL	Cole Information Services
	B CHINA	Cole Information Services
2003	CHINA BOWL	Haines & Co Publishers
2002	CHINA BOWL	SBC PACIFIC BELL
1999	BLUE RIBBON DONUTS NO 4	Cole Information Services
1996	MOMS DONUTS & ICE CREAM SANDWICHES	Pacific Bell
1994	MOMS DONUTS & ICE CREAM	Cole Information Services
1990	MOMS DONUTS & ICE CREAM SANDWICHES	Pacific Bell

#### 8270 SIERRA AVE

<u>Year</u>	<u>Uses</u>	<u>Source</u>
2017	GOODWILL	Cole Information Services
2014	FONTANA GOODWILL THRIFT & DONATION	Cole Information Services
2009	GOODWILL SOUTHERN CALIFORNIA	Cole Information Services
	GOODWILL INDUSTRIES INTERNATIONAL IN	Cole Information Services
2008	xxxx	Haines Company, Inc.
2004	GOODWILL INDSTRY OF THE INLND	Cole Information Services
2003	GOODWILL INDUSTRIES	Haines & Co Publishers
2002	INLAND COUNTIES	SBC PACIFIC BELL
	GOODWILL INDUSTRIES OF THE	SBC PACIFIC BELL
1996	GOODWILL INDUSTRIES OF THE INLAND COUNTIES	Pacific Bell
1994	GOODWILL INDUSTRIES	Cole Information Services
1991	GOODWILL INDUSTRIES	GTE California Incorporated
	Fontana	GTE California Incorporated
1990	GOODWILL INDUSTRIES	Pacific Bell

## 8274 SIERRA AVE

<u>Year</u> <u>Uses</u> <u>Source</u>

2003 XXXX Haines & Co Publishers

## 8275 SIERRA AVE

<u>Year</u>	<u>Uses</u>	<u>Source</u>
2017	GINGER SCOGGINS DDS	Cole Information Services
	JULIE A MCGHEE DDS	Cole Information Services
	DR SKINNER OPTOMETRY	Cole Information Services
	GINGER SCOGGINS	Cole Information Services
	AFFORDABLE CHIROPRACTIC	Cole Information Services
	HILLEMAN RICHARD DC	Cole Information Services
	MARK SKINNER OD	Cole Information Services
	LYZETS TAX SERVICE	Cole Information Services
2014	ROBERT RIFE	Cole Information Services
	W PHILLIP	Cole Information Services
	GINGER SCOGGINS	Cole Information Services
	SKINNER MARK OD	Cole Information Services
	DR SKINNER OPTOMETRY	Cole Information Services
	ACTION REAL ESTATE & DEVELOPMENT	Cole Information Services
	SCOGGINS GINGER DDS	Cole Information Services
	LYZETS TAX SERVICE	Cole Information Services
2009	PHILLIP PHILBRICK	Cole Information Services
	JULIE A MCGHEE DDS	Cole Information Services
	FAMILY VISION CARE OF FONTANA	Cole Information Services
	SPRINGBOARD NON PROFIT CONSUMER CRED	Cole Information Services
	LAW OFFICES OF BEVERLY A SPARROW	Cole Information Services
2008	CURTIS TAX	Haines Company, Inc.
	INLAND CMNTY COUNSLING SERV	Haines Company, Inc.
	PHILLIP W COTHRAN	Haines Company, Inc.
	SCOGGINS GINGER DDS	Haines Company, Inc.
	SKINNER MARK OD	Haines Company, Inc.
	SKINNER OPTOMETRY DR	Haines Company, Inc.

<u>Year</u>	<u>Uses</u>	<u>Source</u>
2008	SPARROW BEVERY A LAW OFC OF	Haines Company, Inc.
2004	DR MARK SKINNER	Cole Information Services
	CURTIS INCM TX SRVC FNCL PLG	Cole Information Services
	PHLP W CTHRN STATE FARM INSRNC	Cole Information Services
	DANTE IMMIGRATION SERVICE	Cole Information Services
	JULIE A MCGHEE DDS	Cole Information Services
	BEVERLY A SPARROW ATTY	Cole Information Services
	LUIS HUAPAYA	Cole Information Services
2003	CURTIS TAX	Haines & Co Publishers
	DANTE IMMIGRATION SERVICE	Haines & Co Publishers
	DANTE IMMIGRATION SERVICE	Haines & Co Publishers
	HUAPAYA LUIS	Haines & Co Publishers
	MCGHEE JULIE A DDS	Haines & Co Publishers
	NELSON Bernard	Haines & Co Publishers
2002	PHILLIP W COTHRAN	SBC PACIFIC BELL
	MCGHEEJULIE A DDS	SBC PACIFIC BELL
	OFFICE	SBC PACIFIC BELL
	CURTIS TAX	SBC PACIFIC BELL
	HUAPAYA LUIS	SBC PACIFIC BELL
1999	PHILLIP PHILBRICK	Cole Information Services
	FONTANA FAMILY OPTOMETRIC CENTER	Cole Information Services
	MCGHEE JULIE A DDS	Cole Information Services
	STATE FARM INSURANCE COMPANIES	Cole Information Services
	RIFE ROBERT E OD	Cole Information Services
	CURTIS TAX	Cole Information Services
	SKINNER MARK L OD	Cole Information Services
1996	MCGHEE JULIE A DDS	Pacific Bell
	FAMILY VISION CARE	Pacific Bell
	SKINNER MARK L OD	Pacific Bell
	ELECTRONIC FILING SERVICES	Pacific Bell
	CURTIS TAX & FINANCIAL SERVICES	Pacific Bell
1994	COTHRAN PHILLIP INS	Cole Information Services

<u>Year</u>	<u>Uses</u>	<u>Source</u>
1994	ELECTRIC FILING SVC	Cole Information Services
	STATE FARM INSURANCE	Cole Information Services
	NELSON, BERNARD	Cole Information Services
	COTHRAN, PHILLIP W	Cole Information Services
1991	Curtis Tax	GTE California Incorporated
	MC GHEE JULIE A DOS	GTE California Incorporated
	Nelson Bernard	GTE California Incorporated
	Rife Robert E o D	GTE California Incorporated
	Skinner Mark L OD	GTE California Incorporated
	State Farm Ins Companies Colton Agents	GTE California Incorporated
	Fontana Agents	GTE California Incorporated
1990	MCGHEE JULIE A DDS	Pacific Bell
	COTHRAN PHILLIP W	Pacific Bell
	SKINNER MARK L OD	Pacific Bell
	CURTIS TAX	Pacific Bell
	CURTIS FINANCIAL SERVICES	Pacific Bell
	KESSLER THOMAS REAL ESTATE	Pacific Bell
1965	Fontana Family Service Agency Dr Roy Miranda pres	Luskey Brothers & Co
	Furulund Johan B dentist	Luskey Brothers & Co
	Miranda M Roy phys	Luskey Brothers & Co
	Plaut Jules A phys	Luskey Brothers & Co
	Sierra Medical Building Fg Palmer	Luskey Brothers & Co
	Sierra Professional Pharmacy MJ Eddy	Luskey Brothers & Co
1960	MIRANDA M ROY PHYS a a 1 V	Luskey Brothers & Co Publishers
	SIERRA PROFESS IONAL PHARM V	Luskey Brothers & Co Publishers
	LA HERBERS 1 V	Luskey Brothers & Co Publishers
	GL MRAZ V	Luskey Brothers & Co Publishers
	JA PLAUT V	Luskey Brothers & Co Publishers

## 8278 SIERRA AVE

<u>Year</u>	<u>Uses</u>	<u>Source</u>
2003	XXXX	Haines & Co Publishers
1975	Engineering & Drafting	Pacific Telephone Co

<u>Year</u>	<u>Uses</u>	<u>Source</u>
1975	Great West Steel Industries Inc Administration & Plant	Pacific Telephone Co
1960	VACANT	Luskey Brothers & Co Publishers

#### 8282 SIERRA AVE

<u>Year</u>	<u>Uses</u>	<u>Source</u>
2017	UNITED STATES GOVERNMENT	Cole Information Services
2014	UNITED STATES GOVERNMENT	Cole Information Services
2009	NERUALS MAID AID	Cole Information Services
2008	XXXX	Haines Company, Inc.
2004	NAIL IMAGE 2	Cole Information Services
	NRLS MAID AID MNGMNT SRVC	Cole Information Services
	4 ANYTIME GIFTS	Cole Information Services
2003	BROWN Leslie	Haines & Co Publishers
1996	UNITED STATES GOVERNMENT	Pacific Bell
1994	US POST OFFICE	Cole Information Services
1990	UNITED STATES GOVERNMENT	Pacific Bell

## 8285 SIERRA AVE

<u>Year</u>	<u>Uses</u>	<u>Source</u>
2017	LYZETS TAX SERVICES	Cole Information Services
	RELIABLE RENTALS	Cole Information Services
	EDUARDO CARRIZO	Cole Information Services
	IVAN VIDAURRE	Cole Information Services
	FUNDACION DEPORTIVA UNIVERSAL	Cole Information Services
	CURTIS TAX SERVICE INC	Cole Information Services
	TRUCKERS ASSISTANT INC	Cole Information Services
	LAW ENFORCEMENT MEDICAL SERVICES INC	Cole Information Services
	MIAS HOMES FOSTER FAMILY AGENCY	Cole Information Services
	MARGARITO SEGOVIA TAX SERVICES	Cole Information Services
	LAW OFFICE OF SASHA TYMKOWICZ	Cole Information Services
	PROGRESSIVE STYLES	Cole Information Services
	ZAMORA REALTY	Cole Information Services
2014	EDUARDO CARRIZO	Cole Information Services

<u>Year</u>	<u>Uses</u>	<u>Source</u>
2014	ZAMORA REALTY	Cole Information Services
	PROGRESSIVE STYLES	Cole Information Services
	LAW OFFICES OF SASHA TYMKOWICS	Cole Information Services
	MARGARITO SEGOVIA TAX SERVICES	Cole Information Services
	LYZETS TAX SERVICES	Cole Information Services
	LAW ENFORCEMENT MEDICAL SERVICES INC	Cole Information Services
	MERIDIAN CABLE STRATEGIES LLC	Cole Information Services
	TRUCKERS ASSISTANT INC	Cole Information Services
	CURTIS TAX SERVICE INC	Cole Information Services
	FUNDACION DEPORTIVA UNIVERSAL	Cole Information Services
	MIAS HOMES FOSTER FAMILY AGENCY	Cole Information Services
2009	LYZETS TAX SERVICES	Cole Information Services
	LAW ENFORCEMENT MEDICAL SERVICES INC	Cole Information Services
	JASAL TAX SERVICE	Cole Information Services
	REALTY CASA ESTATES	Cole Information Services
	EDUARDO CARRIZO	Cole Information Services
	MARGARITO SEGOVIA TAX SERVICES	Cole Information Services
	LAS BRISAS REALTY	Cole Information Services
	HOWELL ELECTRIC	Cole Information Services
	PROGRESSIVE STYLES	Cole Information Services
	CALTROP ENGINEERING	Cole Information Services
2008	CALTROP ENGINEERING	Haines Company, Inc.
	CARRIZO Eduardo	Haines Company, Inc.
	FUNDACION DEPORTIVA UNIVERSAL	Haines Company, Inc.
	HOWELL ELECTRIC	Haines Company, Inc.
	LAW ENFORCEMENT MEDICAL SERVS	Haines Company, Inc.
	MARGARITO SEGOVIA TAX SERVICES	Haines Company, Inc.
	PROGRESSIVE STYLES	Haines Company, Inc.
	RELIABLE RENTALS	Haines Company, Inc.
	REMAX CASA & ESTATES	Haines Company, Inc.
	REMAX REAL ESTATES	Haines Company, Inc.

<u>Year</u>	<u>Uses</u>	<u>Source</u>
2008	TRUCKERS ASSISTANT INC	Haines Company, Inc.
2004	CALTROP ENGINEERING CORP	Cole Information Services
	EDUARDO CARRIZO	Cole Information Services
	LAW ENFORCEMENT MEDICL SRVC	Cole Information Services
	PROGRESSIVE STYLES	Cole Information Services
	LAS BRISAS REALTY	Cole Information Services
	REALTY CASA & ESTATES	Cole Information Services
	ADVANCED HEARING SYSTEMS	Cole Information Services
	SIERRA HOME LOANS	Cole Information Services
	MARLENE PENA	Cole Information Services
2003	ADVANCED HEARING SYSTEMS	Haines & Co Publishers
	LAW ENFORCEMENT MEDICAL SERVS	Haines & Co Publishers
	MORTGAGE FINANCIAL SOLUTIONS	Haines & Co Publishers
	PROGRESSIVE STYLES	Haines & Co Publishers
	TJNAILS	Haines & Co Publishers
2002	REMAX REAL ESTATES	SBC PACIFIC BELL
	Carrizo Eduardo	SBC PACIFIC BELL
	CALTOP ENGINEERING CORP	SBC PACIFIC BELL
	OFFICE	SBC PACIFIC BELL
	PROGRESSIVE STYLES	SBC PACIFIC BELL
	RELIABLE RENTALS	SBC PACIFIC BELL
	MORTGA GE FINANCIA L	SBC PACIFIC BELL
	SOLUTIONS	SBC PACIFIC BELL
	TJNAILS	SBC PACIFIC BELL
	LAW ENFORCEMENT MEDICAL	SBC PACIFIC BELL
	SERVICES INC	SBC PACIFIC BELL
	HOWELL ELECTRIC	SBC PACIFIC BELL
	STAR INTERNATIONAL	SBC PACIFIC BELL
	SUNTHE	SBC PACIFIC BELL
1999	EDUARDO CARRIZO	Cole Information Services
	SUN THE	Cole Information Services
	MIRACLE EAR CENTER	Cole Information Services

<u>Year</u>	<u>Uses</u>	<u>Source</u>
1999	FARMERS INSURANCE GROUP	Cole Information Services
	TJ NAILS & ASSOCIATES	Cole Information Services
	SENSENBACH ROBERT INS	Cole Information Services
	ADVANCED HEARING SYSTEMS	Cole Information Services
	PROGRESSIVE STYLES	Cole Information Services
	JASALS & TRS BUSINESS SERVICES	Cole Information Services
1996	SENSENBACH ROBERT	Pacific Bell
	PROGRESSIVE STYLES	Pacific Bell
	LATIN AMERICAN FINANCIAL	Pacific Bell
	ADVANCE SYSTEM	Pacific Bell
	MIRACLE EAR CENTER	Pacific Bell
	JASALS TAX SERVICE	Pacific Bell
	SUNTHE	Pacific Bell
	EMPIRE TROPHIES & AWARDS	Pacific Bell
1994	EMPIRE TROPHYS & AWARDS	Cole Information Services
	SENSENBACH, ROBERT	Cole Information Services
	FARMERS INSURANCE GROUP	Cole Information Services
	ROBERT SENSENBACH	Cole Information Services
	SUN CO	Cole Information Services
1991	FARMERS INSURANCE GROUP Contd Agents Contd Colton	GTE California Incorporated
	Fontana	GTE California Incorporated
	Miracle Ear Center	GTE California Incorporated
	V ID	GTE California Incorporated
	SENSENBACH ROBERT ins	GTE California Incorporated
1990	SENSENBACH ROBERT	Pacific Bell
	DESIGNERS PLATFORM	Pacific Bell
	EMPIRE TROPHY'S & AWARDS	Pacific Bell
	MIRACLE EAR CENTER	Pacific Bell
	SENSENBACH ROBERT	Pacific Bell
	SUN THE	Pacific Bell
1965	CREDIT BUREAU OF FONTANA Mary A Johnson mgr	Luskey Brothers & Co

<u>Year</u>	<u>Uses</u>	<u>Source</u>
1965	John & Harold Fine Haircuts John L Carlson &	Luskey Brothers & Co
	Harold Smith	Luskey Brothers & Co
	Manning James B pub acct	Luskey Brothers & Co
	NELSON INSURANCE AGENCY BLNelson	Luskey Brothers & Co
	SCOr T REALTY Ora Scott	Luskey Brothers & Co
	Southern California Edison Co OW Johnson mgr	Luskey Brothers & Co
	Taylor Grover W arch	Luskey Brothers & Co

## 8297 SIERRA AVE

<u>Year</u>	<u>Uses</u>	<u>Source</u>
2003	xxxx	Haines & Co Publishers

#### 8300 SIERRA AVE

<u>Year</u>	<u>Uses</u>	<u>Source</u>
1999	OCCUPANT UNKNOWN	Cole Information Services

## 8316 SIERRA AVE

<u>Year</u>	<u>Uses</u>	<u>Source</u>
2017	FONTANA COMMUNITY CHURCH	Cole Information Services
	WEEKDAY NURSERY SCHOOL	Cole Information Services
2014	FONTANA COMMUNITY CHURCH	Cole Information Services
	WEEKDAY NURSERY SCHOOL	Cole Information Services
2009	WEEKDAY NURSERY SCHOOL	Cole Information Services
	FONTANA COMMUNITY CHURCH	Cole Information Services
2004	BOY SCOUT TROPP	Cole Information Services
	FONTANA COMMUNITY CHURCH	Cole Information Services
1999	BOY SCOUT TROOP 501	Cole Information Services
	FONTANA COMMUNITY CHURCH	Cole Information Services
	WEEKDAY NURSERY SCHOOL	Cole Information Services
	COMMUNITY CHURCH WEEKDAY NURSERY SCHOOL	Cole Information Services
1994	FONTANA COMMUNITY CHURCH	Cole Information Services
	WEEKDAY NURSERY SCHOOL	Cole Information Services
	BOY SCOUT TROOP 501	Cole Information Services

## 8352 SIERRA AVE

<u>Year</u> <u>Uses</u> <u>Source</u>

2009 CITY OF FONTANA Cole Information Services

## 8353 SIERRA AVE

<u>Year</u>	<u>Uses</u>	<u>Source</u>
2017	CITY OF FONTANA	Cole Information Services
	STATE OF CALIFORNIA	Cole Information Services
	DISH NETWORK	Cole Information Services
	FONTANA GARAGE DOOR REPAIR	Cole Information Services
2014	DISH NETWORK	Cole Information Services
	STATE OF CALIFORNIA	Cole Information Services
	BROWN CHERYL ASSEMBLYWOMAN 47TH DIST	Cole Information Services
	DISH NETWORK BY DITIGAL TV	Cole Information Services
2009	CITY OF FONTANA	Cole Information Services
	FONTANA BUILDING & SAFETY DEPT	Cole Information Services
2004	CITY OF FONTANA CITY HALL	Cole Information Services
1999	FONTANA CITY OF CITY CLERK AND CITY TREASURER	Cole Information Services
	FONTANA CITY OF BUILDING & SAFETY	Cole Information Services
	FONTANA CITY OF HUMAN RESOURCES	Cole Information Services
	FONTANA CITY OF FOR DEPARTMENTS NOT LISTED ABOVE	Cole Information Services
1994	FONTANA RUBBISH & WASTE SVC	Cole Information Services
	FONTANA CITY CLERK	Cole Information Services
	FONTANA CTY	Cole Information Services
	FONTANA PUBLIC WORKS DEPT	Cole Information Services
	FONTANA COMMUNITY DEVELOPMENT	Cole Information Services
	FONTANA CITY COUNCIL	Cole Information Services
	FONTANA BUILDING & SAFETY DEPT	Cole Information Services
	FONTANA CITY MAYOR	Cole Information Services
	FONTANA CITY MANAGER	Cole Information Services
	FONTANA PERFORMING ARS CTR	Cole Information Services
	FONTANA CITY FINANCE DEPT	Cole Information Services

#### **SIERRA AVE S**

#### 8275 SIERRA AVES

**Year Uses** Source

2002 SBC PACIFIC BELL FAMILY VISION CARE

> SBC PACIFIC BELL FONTANA FAMILY

> SBC PACIFIC BELL **OPTOMETRIC**

#### **SIERRA WAY**

#### 8254 SIERRA WAY

<u>Year</u> **Source** <u>Uses</u>

1970 Shakies Barber Shop General Telephone Company of California

8256 SIERRA WAY

**Source** <u>Year</u> <u>Uses</u>

1970 General Telephone Company of California MARLENES BEAUTY SALONS

8270 SIERRA WAY

**Year** Uses **Source** 

1970 General Telephone Company of California GOODWILL INDUSTRIES

> General Telephone Company of California Fontana Br

8275 SIERRA WAY

<u>Year</u> <u>Uses</u> **Source** 

1970 Miranda M Roy MD General Telephone Company of California

8285 SIERRA WAY

Scott Realty

<u>Year</u> <u>Uses</u> **Source** 

1970 TAYLOR GROVER W archt General Telephone Company of California

> General Telephone Company of California Scotty Scott Realty General Telephone Company of California

> NELSON BERNARD ins General Telephone Company of California

> General Telephone Company of California FAMILY SERVICE AGCY OF FONTANA

CREDIT BUREAU REPORTS INC General Telephone Company of California

General Telephone Company of California Upland Ave Barber Shop

General Telephone Company of California CREDIT BUREAU OF FONTANA

> Page 52 7053293-5

## **UPLAND**

#### 16930 UPLAND

YearUsesSource1975FonrtanaPacific Telephone CoSOUTHERN CALIFORNIA GAS COMPANY<br/>For Service Billing Information &Pacific Telephone Co

#### 16989 UPLAND

<u>Year</u>	<u>Uses</u>	<u>Source</u>
1955	Fontana City of	The Pacific Telephone and Telegraph Co
	Administration Ofc	The Pacific Telephone and Telegraph Co
	Fontana City of	The Pacific Telephone and Telegraph Co
	Street Dept	The Pacific Telephone and Telegraph Co

## 17004 UPLAND

<u>Year</u>	<u>Uses</u>	<u>Source</u>
1975	Reich Dale W	Pacific Telephone Co
1955	Smith Robt C	The Pacific Telephone and Telegraph Co

#### 17016 UPLAND

<u>Year</u>	<u>Uses</u>	<u>Source</u>
1975	Hathew ay Kenneth A	Pacific Telephone Co
1955	Reeves Earl B	The Pacific Telephone and Telegraph Co

#### 17062 UPLAND

<u>Year</u>	<u>Uses</u>	<u>Source</u>
1965	h	Luskey Brothers & Co
	Henry Wm Denaemp Sheriff Dept	Luskey Brothers & Co
	Henry Dena Mrs emp Arrow Travel h	Luskey Brothers & Co
1955	Allen Charlyne R	The Pacific Telephone and Telegraph Co

#### 17072 UPLAND

<u>Year</u>	<u>Uses</u>	<u>Source</u>
1975	Roy Frederick Jr	Pacific Telephone Co
1955	Ackman Jas	The Pacific Telephone and Telegraph Co

## **UPLAND AV FORI**

#### 17005 UPLAND AV FORI

<u>Year</u>	<u>Uses</u>	<u>Source</u>
1975	REPEL Project	Pacific Telephone Co
	FONTANA CITY OF	Pacific Telephone Co
	SAFETY SERVICE POLICE	Pacific Telephone Co
	FONTANA CITY OF	Pacific Telephone Co

## **UPLAND AVE**

#### 16896 UPLAND AVE

<u>Year</u>	<u>Uses</u>	<u>Source</u>
1994	PEARSON, LEE E	Cole Information Services

## 16910 UPLAND AVE

<u>Year</u>	<u>Uses</u>	<u>Source</u>
2004	SIERRA HOME LOANS	Cole Information Services
2003	xxxx	Haines & Co Publishers

#### 16930 UPLAND AVE

<u>Year</u>	<u>Uses</u>	<u>Source</u>
2003	XXXX	Haines & Co Publishers
1990	NORTH & SOUTH MORTGAGE CORP	Pacific Bell
1965	Southern California Gas Co Arthur Waterman mgr	Luskey Brothers & Co

#### 16989 UPLAND AVE

<u>Year</u>	<u>Uses</u>	<u>Source</u>
1960	CITY HALL a V	Luskey Brothers & Co Publishers

## 17000 UPLAND AVE

<u>Year</u>	<u>Uses</u>	Source
2014	OCCUPANT UNKNOWN	Cole Information Services
2009	OCCUPANT UNKNOWN	Cole Information Services

#### 17004 UPLAND AVE

<u>Year</u>	<u>Uses</u>	<u>Source</u>
2017	DENISE LAVIERA	Cole Information Services
2014	JESUS GUZMAN	Cole Information Services
2009	ANGELICA MERCADO	Cole Information Services
2008	GUZMAN Jesus	Haines Company, Inc.
2004	JESUS GUZMAN	Cole Information Services
2003	GUZMAN Jesus	Haines & Co Publishers
1999	OCCUPANT UNKNOWN	Cole Information Services
	ANGELICA MERCADO	Cole Information Services
1965	Smith Dorothy C Mrs clk Font Fire Dept r	Luskey Brothers & Co
	Smith Robert C Dorothy ritr h	Luskey Brothers & Co
	Smith Robert C Realtors Robert C Smith	Luskey Brothers & Co
1960	RC SMITH V	Luskey Brothers & Co Publishers

## 17005 UPLAND AVE

<u>Year</u>	<u>Uses</u>	<u>Source</u>
2017	CITY OF FONTANA	Cole Information Services
	POLICE	Cole Information Services
2009	CITY OF FONTANA	Cole Information Services
	FONTANA POLICE DEPARTMENT	Cole Information Services
2008	FONTANA CTY HMN RSRC	Haines Company, Inc.
	FONTANA CTY POL ADMINISTRATION	Haines Company, Inc.
	FONTANA CTY POL BUSNS CALLS	Haines Company, Inc.
	FONTANA CTY POL CRIME PREVNTN	Haines Company, Inc.
	FONTANA CTY POL FIELD SERVICES	Haines Company, Inc.
	FONTANA CTY POL INVESTIGATIONS	Haines Company, Inc.
	POLICE DEPT BUSINESS & INFO	Haines Company, Inc.
2004	OCCUPANT UNKNOWN	Cole Information Services
2003	FONTANA CTY HMN RSRC	Haines & Co Publishers
	FONTANA CTY HMN RSRC JOB INFO	Haines & Co Publishers
	FONTANA CTY POL ADMINISTRATION	Haines & Co Publishers
	FONTANA CTY POL BUSNS CALLS	Haines & Co Publishers
	FONTANA CTY POL CRIME PREVENTN	Haines & Co Publishers

<u>Year</u>	<u>Uses</u>	<u>Source</u>
2003	FONTANA CTY POL INVESTIGATIONS	Haines & Co Publishers
	FONTANA CTY POL OPERATIONS	Haines & Co Publishers
	POLICE DEPT BUSINESS & INFO	Haines & Co Publishers
1999	FONTANA CITY OF GENERAL INFORMATION	Cole Information Services
	FONTANA CITY OF CITY COUNCIL	Cole Information Services
	FONTANA CITY OF POLICE DEPARTMENT	Cole Information Services
	FONTANA CITY OF BUILDING & SAFETY ADMINISTRATION	Cole Information Services
	FONTANA CITY OF HUMAN RESOURCES	Cole Information Services
	FONTANA CITY OF CITY MAYOR	Cole Information Services
	POLICE DEPARTMENTS FONTANA	Cole Information Services
1994	FONTANA CTY POL	Cole Information Services
	FONTANA POLICE DEPT	Cole Information Services
1975	Fontana	Pacific Telephone Co
	POLICE DEPARTMENTS For Areas Not Listed Below See Inside Front Cover Or Page 1 A	Pacific Telephone Co
1965	San Bernardino County Of County Offices	Luskey Brothers & Co
	San Bernardino County OfCounty Offices	Luskey Brothers & Co
	Assessor Deputy	Luskey Brothers & Co
	San Bernardino County Of County Offices	Luskey Brothers & Co
	Health Department	Luskey Brothers & Co
	Justice of the Peace Fo ntana Township	Luskey Brothers & Co

### 17016 UPLAND AVE

<u>Year</u>	<u>Uses</u>	Source
2017	DEBORAH JOHNSON	Cole Information Services
2014	DEBORAH JOHNSON	Cole Information Services
2009	DEBORAH JOHNSON	Cole Information Services
2003	SEGO Maria	Haines & Co Publishers
1999	DEBORAH JOHNSON	Cole Information Services
	OCCUPANT UNKNOWN	Cole Information Services
1965	Reeves Anna Mrs ret h	Luskey Brothers & Co
	Reeves Earl B h	Luskey Brothers & Co

<u>Year</u>	<u>Uses</u>	<u>Source</u>
1960	EB REEVES V	Luskey Brothers & Co Publishers

### 17058 UPLAND AVE

<u>Year</u>	<u>Uses</u>	<u>Source</u>
2017	EFRAIN FLORES	Cole Information Services
2014	TAMMY BARBER	Cole Information Services
2009	ARNULFO TOVAR	Cole Information Services
2008	xxxx	Haines Company, Inc.
2004	ARNULFO TOVAR	Cole Information Services
2003	xxxx	Haines & Co Publishers
1999	ARNULFO TOVAR	Cole Information Services
1994	HAWES, JOHN K	Cole Information Services
1991	Bush Patricia	GTE California Incorporated
1990	Bush Patricia	Pacific Bell
1965	Carr Marie Mrs r	Luskey Brothers & Co
1960	JR ROBET TSON V	Luskey Brothers & Co Publishers

### 17062 UPLAND AVE

<u>Year</u>	<u>Uses</u>	<u>Source</u>
2017	JOANNA CASTELLANI	Cole Information Services
2014	ARIANA CASTELLANOS	Cole Information Services
2009	GERARDO LOPEZ	Cole Information Services
2008	LOPEZ Gerardo	Haines Company, Inc.
2004	GERARDO LOPEZ	Cole Information Services
2002	Kyte Jacob	SBC PACIFIC BELL
1999	GERARDO LOPEZ	Cole Information Services
	OCCUPANT UNKNOWN	Cole Information Services
1960	POXLEY o 1 V	Luskey Brothers & Co Publishers

### 17064 UPLAND AVE

<u>Year</u>	<u>Uses</u>	<u>Source</u>
2014	SERGIO LOPEZ	Cole Information Services
2009	SERGIO LOPEZ	Cole Information Services
2008	xxxx	Haines Company, Inc.

<u>Year</u>	<u>Uses</u>	<u>Source</u>
2003	XXXX	Haines & Co Publishers
1999	SERGIO LOPEZ	Cole Information Services
1960	ME VOILES V	Luskey Brothers & Co Publishers

### 17072 UPLAND AVE

<u>Year</u>	<u>Uses</u>	<u>Source</u>
2017	EVETTE HANNERS	Cole Information Services
	LUIS SALAZAR	Cole Information Services
2014	LUIS SALAZAR	Cole Information Services
2009	J VILLA	Cole Information Services
	LUIS SALAZAR	Cole Information Services
	XOCHIL GUARDADO	Cole Information Services
2008	SALAZAR Luis	Haines Company, Inc.
2004	DENISE MA DERA	Cole Information Services
	SAUL GARCIA	Cole Information Services
2003	GARCIA Saul	Haines & Co Publishers
	LOPEZ Gerardo	Haines & Co Publishers
2002	Lopez Gerardo	SBC PACIFIC BELL
	APARTMENTS	SBC PACIFIC BELL
1999	J VILLA	Cole Information Services
	LUIS SALAZAR	Cole Information Services
	XOCHIL GUARDADO	Cole Information Services
1975	Warren J C	Pacific Telephone Co
1965	Long CF h	Luskey Brothers & Co
	Boyd Camilla Mrs h	Luskey Brothers & Co
1960	CB FULEM a 1 V	Luskey Brothers & Co Publishers

## **UPLAND WAY**

#### 17000 UPLAND WAY

<u>Year</u>	<u>Uses</u>	<u>Source</u>
1970	KINSEY JOHN Tins	General Telephone Company of California

17004 UPLAND WAY

<u>Year</u> <u>Uses</u> <u>Source</u>

1970 Smith Robt C General Telephone Company of California

17005 UPLAND WAY

<u>Year</u> <u>Uses</u> <u>Source</u>

1970 Constable Fontana Township General Telephone Company of California

17058 UPLAND WAY

<u>Year</u> <u>Uses</u> <u>Source</u>

1970 Flow er Russell S General Telephone Company of California

17062 UPLAND WAY

<u>Year</u> <u>Uses</u> <u>Source</u>

1970 Boul Bonnie F General Telephone Company of California

17072 UPLAND WAY

<u>Year</u> <u>Uses</u> <u>Source</u>

1970 Gibson Dennis General Telephone Company of California

**W 8347 EMERALD AVE** 

0 W 8347 EMERALD AVE

<u>Year Uses</u> <u>Source</u>

1991 Johnson GTE California Incorporated

**W HEELER AVE** 

8187 WHEELER AVE

<u>Year</u> <u>Uses</u> <u>Source</u>

1975 Don Pacific Telephone Co

8190 WHEELERAVE

<u>Year</u> <u>Uses</u> <u>Source</u>

1975 Ross John C Pacific Telephone Co

#### **WHEELER**

#### 8193 WHEELER

<u>Year</u> <u>Uses</u> <u>Source</u>

1960 CB MCALEER V Luskey Brothers & Co Publishers

8202 WHEELER

<u>Year</u> <u>Uses</u> <u>Source</u>

1960 GE MORONEY e V Luskey Brothers & Co Publishers

8203 WHEELER

<u>Year</u> <u>Uses</u> <u>Source</u>

1960 JR INGRAHAM V Luskey Brothers & Co Publishers

PH HOEFER V Luskey Brothers & Co Publishers

1955 Hoefer Paul The Pacific Telephone and Telegraph Co

8217 WHEELER

<u>Year</u> <u>Uses</u> <u>Source</u>

1960 M GOLDSTEIN V Luskey Brothers & Co Publishers

8218 WHEELER

<u>Year</u> <u>Uses</u> <u>Source</u>

1960 WM WACHTEL V Luskey Brothers & Co Publishers

8237 WHEELER

<u>Year</u> <u>Uses</u> <u>Source</u>

1960 CT FETTEL a V Luskey Brothers & Co Publishers

8238 WHEELER

<u>Year</u> <u>Uses</u> <u>Source</u>

1960 MW LETZOW e V Luskey Brothers & Co Publishers

8253 WHEELER

<u>Year</u> <u>Uses</u> <u>Source</u>

1960 SJ KWIECINSKI V Luskey Brothers & Co Publishers

8256 WHEELER

<u>Year</u> <u>Uses</u> <u>Source</u>

1960 EM ZINN V Luskey Brothers & Co Publishers

8269 WHEELER

<u>Year</u> <u>Uses</u> <u>Source</u>

1960 CA KOEHLER V Luskey Brothers & Co Publishers

8270 WHEELER

<u>Year</u> <u>Uses</u> <u>Source</u>

1960 J GLADYS Luskey Brothers & Co Publishers

8284 WHEELER

<u>Year</u> <u>Uses</u> <u>Source</u>

1960 JN HEYDENREICH V Luskey Brothers & Co Publishers

8285 WHEELER

<u>Year</u> <u>Uses</u> <u>Source</u>

1960 F LAVERGNE V Luskey Brothers & Co Publishers

8363 WHEELER

<u>Year</u> <u>Uses</u> <u>Source</u>

1960 HE CUNNINGHAM a a V Luskey Brothers & Co Publishers

8365 WHEELER

<u>Year</u> <u>Uses</u> <u>Source</u>

1960 DA MONACO V Luskey Brothers & Co Publishers

8367 WHEELER

<u>Year</u> <u>Uses</u> <u>Source</u>

1960 VACANT Luskey Brothers & Co Publishers

8381 WHEELER

<u>Year</u> <u>Uses</u> <u>Source</u>

1960 M BAKER V Luskey Brothers & Co Publishers

**WHEELER AV FORT** 

8177 WHEELER AV FORT

<u>Year</u> <u>Uses</u> <u>Source</u>

1965 Bosw ell Hugh D Eliz ret h Luskey Brothers & Co

### **WHEELER AVE**

#### 8160 WHEELER AVE

<u>Year</u>	<u>Uses</u>	<u>Source</u>
2017	FORD MAY	Cole Information Services
	THA CHAN	Cole Information Services
	TIM FARRELL	Cole Information Services
	CHERYL MOSES	Cole Information Services
	JESUS VELAZQUEZ	Cole Information Services
	MARIO HERNANDEZ	Cole Information Services
	BRETT CROSS	Cole Information Services
	JON YOUNG	Cole Information Services
	EDUARDO REYES	Cole Information Services
	ROBERTO RAMIREZ	Cole Information Services
	LOIS MONTANA	Cole Information Services
	JEANINE BAILEY	Cole Information Services
	CRISTIAN HERNANDEZ	Cole Information Services
2014	FRANCISCO DECASAS	Cole Information Services
	EDUARDO REYES	Cole Information Services
	JOSEPH FARRELL	Cole Information Services
	DONNIE HICKS	Cole Information Services
	FRANCISCO RUVALCABA	Cole Information Services
	BRETT CROSS	Cole Information Services
	FORD MAY	Cole Information Services
	JASMINE FELIX	Cole Information Services
	CHERYL MOSES	Cole Information Services
	JESUS VELAZQUEZ	Cole Information Services
	CHRISTIAN AVILA	Cole Information Services
	MICHELLE SANCHEZ	Cole Information Services
	SHEILA KAN	Cole Information Services
2009	MILLER MOSES	Cole Information Services
	SILAS JOHNSON	Cole Information Services
	AMADA SAUCEDO	Cole Information Services
	TIM FARRELL	Cole Information Services

<u>Year</u>	<u>Uses</u>	<u>Source</u>
2009	MARIA MEJIA	Cole Information Services
	SHEILA KAN	Cole Information Services
2004	DEMETRIUS MEY ERS	Cole Information Services
	YVONNE MASON	Cole Information Services
	ROBERT HURTADO	Cole Information Services
	DAVID ZAMORA	Cole Information Services
	AMADA SAUCEDO	Cole Information Services
	TRACY WARGO	Cole Information Services
	CORISA CRUMP	Cole Information Services
	TRINITY INVESTMENT REALTY	Cole Information Services
1999	MARIA MEJIA	Cole Information Services
	TIM FARRELL	Cole Information Services
	AMADA SAUCEDO	Cole Information Services
	SILAS JOHNSON	Cole Information Services
	MILLER MOSES	Cole Information Services
	SHEILA KAN	Cole Information Services
1994	SEDDON, PATTI	Cole Information Services

#### 8161 WHEELER AVE

<u>Year</u>	<u>Uses</u>	<u>Source</u>
2017	SERGIO PICHARDO	Cole Information Services
	MARY TORRES	Cole Information Services
2014	AMALIA TOVAR	Cole Information Services
	MARY TORRES	Cole Information Services
	AMALIA LOPEZ	Cole Information Services
2009	YADIRA HERNANDEZ	Cole Information Services
	MARY TORRES	Cole Information Services
	MANUEL RUIZ	Cole Information Services
	J ISTRATI	Cole Information Services
2004	S FLORES	Cole Information Services
	L ROMO	Cole Information Services
	MARY TORRES	Cole Information Services
	GISELA GARCIA	Cole Information Services

<u>Year</u>	<u>Uses</u>	<u>Source</u>
2004	MOHAMMAD AHMAD	Cole Information Services
	KATHRYN BENNALACK	Cole Information Services
1999	YADIRA HERNANDEZ	Cole Information Services
	MANUEL RUIZ	Cole Information Services
	MARY TORRES	Cole Information Services
	J ISTRATI	Cole Information Services
1994	PADFIELD, CYNTHIA	Cole Information Services

### 8171 WHEELER AVE

<u>Year</u>	<u>Uses</u>	<u>Source</u>
2017	CRYSTAL RUIZ	Cole Information Services
2014	A ILEEN DOMINGO	Cole Information Services
2009	FRANK CRISTOFANO	Cole Information Services
2008	xxxx	Haines Company, Inc.
2004	PAMELA REEVES	Cole Information Services
2003	REEVES Pamela M	Haines & Co Publishers
	CRISTOFANO Frank	Haines & Co Publishers
2002	Reeves Pamela M	SBC PACIFIC BELL
1999	FRANK CRISTOFANO	Cole Information Services
	OCCUPANT UNKNOWN	Cole Information Services

### 8173 WHEELER AVE

<u>Year</u>	<u>Uses</u>	<u>Source</u>
2014	OCCUPANT UNKNOWN	Cole Information Services
2009	CYNTHIA DIAZ	Cole Information Services
2008	ESCALANTE Jose	Haines Company, Inc.
2004	NICOLE JOHNSON	Cole Information Services
2003	MCCARTY Wayne J	Haines & Co Publishers
	ESCALANTE Jose	Haines & Co Publishers
2002	Mc Carty Wayne J	SBC PACIFIC BELL
1999	CYNTHIA DIAZ	Cole Information Services

#### 8175 WHEELER AVE

<u>Year</u>	<u>Uses</u>	<u>Source</u>
2017	JULIANA HURLEY	Cole Information Services
2014	ALEJANDRA OCEGUERA	Cole Information Services
2008	xxxx	Haines Company, Inc.
2004	OCCUPANT UNKNOWN	Cole Information Services
2003	SWIFT John	Haines & Co Publishers
2002	Sw ift John	SBC PACIFIC BELL
1965	Bartlett Marie A h	Luskey Brothers & Co

#### 8177 WHEELER AVE

<u>Year</u>	<u>Uses</u>	<u>Source</u>
2017	DALE DIXON	Cole Information Services
2014	OCCUPANT UNKNOWN	Cole Information Services
2008	xxxx	Haines Company, Inc.
2004	RENEE ACEVEDO	Cole Information Services
2003	xxxx	Haines & Co Publishers
1999	OCCUPANT UNKNOWN	Cole Information Services
1991	Peterson Richard V	GTE California Incorporated
1990	Peterson Richard V	Pacific Bell

### 8180 WHEELER AVE

<u>Year</u>	<u>Uses</u>	<u>Source</u>
1999	OCCUPANT UNKNOWN	Cole Information Services

### 8181 WHEELER AVE

<u>Year</u>	<u>Uses</u>	<u>Source</u>
2017	BIEXA MOLINA	Cole Information Services
2014	FRANK CRISTOFANO	Cole Information Services
2009	OCCUPANT UNKNOWN	Cole Information Services
2008	CRISTOFANO Frank B Sr	Haines Company, Inc.
2004	MARK SPRAGUE	Cole Information Services
2003	xxxx	Haines & Co Publishers
1999	OCCUPANT UNKNOWN	Cole Information Services
1965	Wheeler Court Apartments Mike Chudich mgr	Luskey Brothers & Co

<u>Year</u>	<u>Uses</u>	<u>Source</u>
1965	h	Luskey Brothers & Co
	Christy L R Delores tech Electronic Corp Sn	Luskey Brothers & Co

#### 8183 WHEELER AVE

<u>Year</u>	<u>Uses</u>	<u>Source</u>
2014	DENNIS SANDERS	Cole Information Services
2009	FRANK CRISTOFANO	Cole Information Services
2008	XXXX	Haines Company, Inc.
2004	FRANK CRISTOFANO	Cole Information Services
2003	CRISTOFANO Frank B Sr	Haines & Co Publishers
2002	Cristofano Frank B Sr	SBC PACIFIC BELL
1999	FRANK CRISTOFANO	Cole Information Services

### 8185 WHEELER AVE

<u>Year</u>	<u>Uses</u>	<u>Source</u>
2014	DARRELL MABRY	Cole Information Services
2009	DONNA KNIGHT	Cole Information Services
2008	xxxx	Haines Company, Inc.
2004	DONNA KNIGHT	Cole Information Services
2003	xxxx	Haines & Co Publishers
1999	DONNA KNIGHT	Cole Information Services

### 8187 WHEELER AVE

<u>Year</u>	<u>Uses</u>	<u>Source</u>
2008	XXXX	Haines Company, Inc.
2004	S MONTGOMERY	Cole Information Services
2003	MONTGOMERY S	Haines & Co Publishers
2002	Montgomery S	SBC PACIFIC BELL

### 8190 WHEELER AVE

<u>Year</u>	<u>Uses</u>	<u>Source</u>
2017	DAVID RIVERA	Cole Information Services
	VICTOR VARELA	Cole Information Services
	LUZMARINA PEDROZA	Cole Information Services
	CHRISTINE MORA	Cole Information Services

<u>Year</u>	<u>Uses</u>	<u>Source</u>
2017	AMELIA NELSON	Cole Information Services
	ORA LEEHUFF	Cole Information Services
	AROLDO VALENCIA	Cole Information Services
	DAMIAN FIGUEROA	Cole Information Services
	WALTER STEVENSON	Cole Information Services
2014	ORA LEEHUFF	Cole Information Services
	ESPERANZA ZAVALA	Cole Information Services
	DAVID GARZA	Cole Information Services
	DAVID RIVERA	Cole Information Services
	ALVARO MEDRANO	Cole Information Services
	AROLDO VALENCIA	Cole Information Services
2009	TONY CADENA	Cole Information Services
	AROLDO VALENCIA	Cole Information Services
	NANCY BLACIDO	Cole Information Services
	A ESCOBEDO	Cole Information Services
	JOSEPH REYES	Cole Information Services
	FERNANDO MONTENEGRO	Cole Information Services
	WALTER STEVENSON	Cole Information Services
	ABBEY JOHNSON	Cole Information Services
	ALVARO MEDRANO	Cole Information Services
2008	ESCOBEVO A	Haines Company, Inc.
	MONTENEGRO Fernando	Haines Company, Inc.
	REYES Joseph	Haines Company, Inc.
	REYES Rosa	Haines Company, Inc.
2004	EDDI ALVAREZ	Cole Information Services
	CAROLYN LEWIS	Cole Information Services
	TONY CADENA	Cole Information Services
	RINALDO YANES	Cole Information Services
	MARC ANTHONY	Cole Information Services
	JOSEPH REYES	Cole Information Services
	CHISTOPHER SCHROEDER	Cole Information Services
	ROBERT MOSES	Cole Information Services

<u>Year</u>	<u>Uses</u>	<u>Source</u>
2003	ANTHONY Marc	Haines & Co Publishers
	MIKKELSON Emer A	Haines & Co Publishers
2002	APARTMENTS	SBC PACIFIC BELL
	A Mikkelson Elmer A	SBC PACIFIC BELL
	F Reyes Joseph	SBC PACIFIC BELL
	J Anthony Marc	SBC PACIFIC BELL
1999	ABBEY JOHNSON	Cole Information Services
	FERNANDO MONTENEGRO	Cole Information Services
	ALVARO MEDRANO	Cole Information Services
	WALTER STEVENSON	Cole Information Services
	TONY CADENA	Cole Information Services
	AROLDO VALENCIA	Cole Information Services
	NANCY BLACIDO	Cole Information Services
	A ESCOBEDO	Cole Information Services
	JOSEPH REYES	Cole Information Services
1996	Mikkelson ⊟mer A	Pacific Bell
	Otterman S	Pacific Bell
	Honey James A	Pacific Bell
	Wright Harmon	Pacific Bell
1994	OTTERMAN, S	Cole Information Services
	HONEY, JAMES A	Cole Information Services
	MIKKELSON, ELMER A	Cole Information Services
	WRIGHT, HARMON	Cole Information Services
1991	Honey James A	GTE California Incorporated
	Shoemaker Robert	GTE California Incorporated
	Wright Harmon	GTE California Incorporated
1990	Mikkelson ⊟mer A	Pacific Bell
	Honey James A	Pacific Bell
	Wright Harmon	Pacific Bell
	Shoemaker Robert	Pacific Bell
1965	Bernard Frank Jan h	Luskey Brothers & Co
	Covelli James Josephine brklyr h	Luskey Brothers & Co

<u>Year</u>	<u>Uses</u>	<u>Source</u>
1965	Simon Nathan June Nati Hdw & Bldg Supply Co h	Luskey Brothers & Co
	Younge Henry A Mary police chief Font h	Luskey Brothers & Co

#### 8193 WHEELER AVE

<u>Year</u>	<u>Uses</u>	<u>Source</u>
2017	ANTONIO LIZARRAGA	Cole Information Services
2014	OCCUPANT UNKNOWN	Cole Information Services
2009	OCCUPANT UNKNOWN	Cole Information Services
2008	LUCIANI Audrey	Haines Company, Inc.
2004	OCCUPANT UNKNOWN	Cole Information Services
2003	LUCIANI Audrey	Haines & Co Publishers
1965	Mc Aleer Clyde B Grace ret h	Luskey Brothers & Co

### 8202 WHEELER AVE

<u>Year</u>	<u>Uses</u>	<u>Source</u>
2017	LAUREN TREVIZO	Cole Information Services
2014	ANDREA PACHECO	Cole Information Services
2009	NORMA DELEON	Cole Information Services
2008	HERNANDEZ Salvador	Haines Company, Inc.
2004	NORMA DELEON	Cole Information Services
2003	HERNANDEZ Salvador	Haines & Co Publishers
1999	NORMA DELEON	Cole Information Services
1991	Moroney G E	GTE California Incorporated
1990	Moroney G E	Pacific Bell
1965	Moroney Geraldine E ofc sec Kaiser Steel h	Luskey Brothers & Co

### 8203 WHEELER AVE

<u>Year</u>	<u>Uses</u>	<u>Source</u>
2017	HERMELINDA MEJIA	Cole Information Services
2014	SERGIO PULIDO	Cole Information Services
2009	ARCELL BULLOCK	Cole Information Services
2008	BULLOCK Arcell	Haines Company, Inc.
2004	OCCUPANT UNKNOWN	Cole Information Services
2003	CRAWFORD Charles	Haines & Co Publishers

<u>Year</u>	<u>Uses</u>	<u>Source</u>
1999	OCCUPANT UNKNOWN	Cole Information Services
	ARCELL BULLOCK	Cole Information Services
1965	Craw ford Alke M stud r	Luskey Brothers & Co
	Crawford Harold F Jr v pres Crawford Drug Co r	Luskey Brothers & Co
	Crawford Charles T Crawfords Richfield Serv r	Luskey Brothers & Co
	Crawford Mildred Mrs ret h	Luskey Brothers & Co

### 8217 WHEELER AVE

<u>Year</u>	<u>Uses</u>	<u>Source</u>
2014	MAXWE GOLDSTEIN	Cole Information Services
2009	MAXWELL GOLDSTEIN	Cole Information Services
2008	GOLDSTEIN MAXWELL MD	Haines Company, Inc.
2004	MAXWELL GOLDSTEIN	Cole Information Services
2003	GOLDSTEIN MAXWELL MD	Haines & Co Publishers
2002	Goldstein Maxwell MD	SBC PACIFIC BELL
1999	MAXWELL GOLDSTEIN	Cole Information Services
1996	Goldstein Maxwell MD	Pacific Bell
1990	Goldstein Maxwell MD	Pacific Bell
1965	Goldstein Maxwell Helen phys h	Luskey Brothers & Co

### 8218 WHEELER AVE

<u>Year</u>	<u>Uses</u>	<u>Source</u>
2017	IRMA RODRIGUEZ	Cole Information Services
2014	JEFFREY DELACRUZ	Cole Information Services
2009	MARCELINO HERNANDEZ	Cole Information Services
2008	HERNANDEZ Marcelino	Haines Company, Inc.
2004	WILLOW DECKER	Cole Information Services
2003	DECKER W I	Haines & Co Publishers
	DECKER W I	Haines & Co Publishers
2002	Decker W I	SBC PACIFIC BELL
	Decker W I	SBC PACIFIC BELL
1999	MARCELINO HERNANDEZ	Cole Information Services
1996	Decker W I	Pacific Bell

<u>Year</u>	<u>Uses</u>	<u>Source</u>
1991	Decker W I	GTE California Incorporated
1990	Decker W I	Pacific Bell
1965	Sunny Mead h	Luskey Brothers & Co
	Watchel Walter M Williow emp Vly Nat I Bank	Luskey Brothers & Co

#### 8237 WHEELER AVE

<u>Year</u>	<u>Uses</u>	<u>Source</u>
2017	OLIVER RAMIREZ	Cole Information Services
2014	OLIVER RAMIREZ	Cole Information Services
2009	3DXIT INC	Cole Information Services
	RUBEN RAMIREZ	Cole Information Services
2008	RAMIREZ Oliver	Haines Company, Inc.
2004	STEVE RONNEBURG	Cole Information Services
2003	BROWN Theresa	Haines & Co Publishers
	RONNEBURG Steve	Haines & Co Publishers
2002	Ronneburg Steve	SBC PACIFIC BELL
1999	RUBEN RAMIREZ	Cole Information Services
1965	Fettel I Chas T Loyceemp Kaiser Steel I h	Luskey Brothers & Co

### 8238 WHEELER AVE

<u>Year</u>	<u>Uses</u>	<u>Source</u>
2014	MARIELA GASTELUM	Cole Information Services
2009	ARURELIANO PEREZ	Cole Information Services
2008	PEREZ Rosa	Haines Company, Inc.
2004	AURELIANO MARTINEZ	Cole Information Services
	MAGGIES BOOKKEEPING	Cole Information Services
2003	PEREZ Auraliano	Haines & Co Publishers
	MAGGIES BOOKKEEPING	Haines & Co Publishers
2002	MAGGIES BOOKKEEPING	SBC PACIFIC BELL
1999	MOSHE MARSHALL	Cole Information Services
	ARURELIANO PEREZ	Cole Information Services
1965	Wilt Verne D Patricia dntst h	Luskey Brothers & Co

#### 8239 WHEELER AVE

<u>Year</u>	<u>Uses</u>	<u>Source</u>
2017	SARA RAMIREZ	Cole Information Services
2014	SARA RAMIREZ	Cole Information Services
2009	SARA RAMIREZ	Cole Information Services
2008	RAMIREZ Sara Israel	Haines Company, Inc.
1999	SARA RAMIREZ	Cole Information Services

#### 8253 WHEELER AVE

<u>Year</u>	<u>Uses</u>	<u>Source</u>
2014	ZOILO BARRAZA	Cole Information Services
2009	OCCUPANT UNKNOWN	Cole Information Services
2008	BARRAZA Zoilo	Haines Company, Inc.
2004	ZOILE BARRAZA	Cole Information Services
2003	BARRAZA Zoila	Haines & Co Publishers
1999	OCCUPANT UNKNOWN	Cole Information Services
1965	Enright Robert D Peggy Bobs Carpet Serv h	Luskey Brothers & Co
	Enright Peggy P Mrs Village Beauty Salon r	Luskey Brothers & Co

### 8256 WHEELER AVE

<u>Year</u>	<u>Uses</u>	Source
2017	ROBERT GREEN	Cole Information Services
2014	ROBERT GREEN	Cole Information Services
2009	ROBERT GREEN	Cole Information Services
2008	GREEN Robert	Haines Company, Inc.
2004	OCCUPANT UNKNOWN	Cole Information Services
2003	GREEN Robert	Haines & Co Publishers
1999	ROBERT GREEN	Cole Information Services
	OCCUPANT UNKNOWN	Cole Information Services

### 8269 WHEELER AVE

<u>Year</u>	<u>Uses</u>	<u>Source</u>
2017	ANABEL VALENZUELA	Cole Information Services
2014	ANABEL HIGUERA	Cole Information Services
2008	HIGUERA Anabel	Haines Company, Inc.

<u>Year</u>	<u>Uses</u>	<u>Source</u>
2004	ANABEL HIGUERA	Cole Information Services
2003	HIGUERA Anabel	Haines & Co Publishers
1999	OCCUPANT UNKNOWN	Cole Information Services

#### 8270 WHEELER AVE

<u>Year</u>	<u>Uses</u>	<u>Source</u>
2017	PABLO CARRILLO	Cole Information Services
2009	JASON BRAVO	Cole Information Services
	POP WARNER LITTLE SCHOLARSHIP	Cole Information Services
2008	MORIN Eshter	Haines Company, Inc.
2004	JASON BRAVO	Cole Information Services
	POP WARNER LITTLE SCHOLARS	Cole Information Services
2003	MORIN Esther	Haines & Co Publishers
1999	JASON BRAVO	Cole Information Services
1996	Ybarra Jesse	Pacific Bell
1994	NELSON, GEORGE C	Cole Information Services
1990	Nelson Geo C	Pacific Bell

### 8284 WHEELER AVE

<u>Year</u>	<u>Uses</u>	<u>Source</u>
2017	KEITH RICKER	Cole Information Services
2014	KEITH RICKER	Cole Information Services
2009	KEITH RICKER	Cole Information Services
2008	RICKER Keith	Haines Company, Inc.
2004	KEITH RICKER	Cole Information Services
2003	BAIN Vernon	Haines & Co Publishers
1999	KEITH RICKER	Cole Information Services
1965	Sprague Robert O Kristi admn Font Sch Dist	Luskey Brothers & Co

### 8285 WHEELER AVE

<u>Year</u>	<u>Uses</u>	<u>Source</u>
2017	MA URICIO CORONA	Cole Information Services
2014	BENJAMIN SANCHEZ	Cole Information Services
2009	MARIO TAN	Cole Information Services

<u>Year</u>	<u>Uses</u>	<u>Source</u>
2008	RELYEA Steven	Haines Company, Inc.
2004	STEVEN RELYEA	Cole Information Services
2003	RELYEA Steven	Haines & Co Publishers
1999	OCCUPANT UNKNOWN	Cole Information Services
	MARIO TAN	Cole Information Services
1965	Mc Iver Oliver Virginiaret h	Luskey Brothers & Co

#### 8362 WHEELER AVE

<u>Year</u> <u>Uses</u> <u>Source</u>

1965 Rogers Robert emp Kaiser Steel h Luskey Brothers & Co

8363 WHEELER AVE

<u>Year</u> <u>Uses</u> <u>Source</u>

1965 Gillins Lofthouse ret h Luskey Brothers & Co

8365 WHEELER AVE

Year Uses Source
2003 XXXX Haines & Co Publishers

1965 Briner Eugene W Betty emp Kaiser Steel h Luskey Brothers & Co

8381 WHEELER AVE

<u>Year</u> <u>Uses</u> <u>Source</u>

1965 Fitch Kenneth chem Kaiser Steel h Luskey Brothers & Co

Baker George A h Luskey Brothers & Co

**WHEELER CT** 

8270 WHEELER CT

<u>Year</u> <u>Uses</u> <u>Source</u>

1991 Nelson Geo C GTE California Incorporated

**WHEELER ST** 

8173 WHEELER ST

<u>Year Uses</u> <u>Source</u>

1970 Montes ⊟ General Telephone Company of California

#### 8177 WHEELER ST

<u>Year</u> <u>Uses</u> <u>Source</u>

1970 Chudich Robt General Telephone Company of California

8185 WHEELER ST

<u>Year</u> <u>Uses</u> <u>Source</u>

1970 Na II Lottie L General Telephone Company of California

8270 WHEELER ST

<u>Year</u> <u>Uses</u> <u>Source</u>

1964 Simon June Mrs Luskey Brothers & Co

8365 WHEELER ST

<u>Year</u> <u>Uses</u> <u>Source</u>

1970 Von Allmen Ray G General Telephone Company of California

von Asche O L General Telephone Company of California

**WHEELR** 

8173 WHEELR

<u>Year</u> <u>Uses</u> <u>Source</u>

1975 Montes EI Pacific Telephone Co

8190 WHEELR

<u>Year</u> <u>Uses</u> <u>Source</u>

1975 Mead Russell Jr Pacific Telephone Co

Allen Marie Pacific Telephone Co

Devereaux Dennis Pacific Telephone Co

Gladding R D Pacific Telephone Co

Pedersen D Kent Pacific Telephone Co

Zimmerman Paul L Pacific Telephone Co

Allen Jerry Pacific Telephone Co

8193 WHEELR

<u>Year</u> <u>Uses</u> <u>Source</u>

1955 Mc Aleer Clyde B The Pacific Telephone and Telegraph Co

#### 8202 WHEELR

<u>Year</u> <u>Uses</u> <u>Source</u>

1975 Moroney G E Pacific Telephone Co

1955 Moroney G E The Pacific Telephone and Telegraph Co

**8203 WHEELR** 

<u>Year</u> <u>Uses</u> <u>Source</u>

1975 Craw ford Harold F Mrs Pacific Telephone Co

Craw ford Roger Pacific Telephone Co

**8217 WHEELR** 

<u>Year</u> <u>Uses</u> <u>Source</u>

1975 Goldstein Maxw ell MD Pacific Telephone Co

Res Pacific Telephone Co

1955 Goldstein Maxwell MD The Pacific Telephone and Telegraph Co

Res The Pacific Telephone and Telegraph Co

**8218 WHEELR** 

<u>Year</u> <u>Uses</u> <u>Source</u>

1975 Decker Thos M Pacific Telephone Co

1955 Wachtel Walter M The Pacific Telephone and Telegraph Co

8237 WHEELR

<u>Year</u> <u>Uses</u> <u>Source</u>

1955 Mc Clure G Roscoe The Pacific Telephone and Telegraph Co

8238 WHEELR

<u>Year</u> <u>Uses</u> <u>Source</u>

1975 Wilt Verne D Dr Pacific Telephone Co

Res Pacific Telephone Co

1955 Leetzow MW The Pacific Telephone and Telegraph Co

**8253 WHEELR** 

<u>Year</u> <u>Uses</u> <u>Source</u>

1955 Carpenter How ard S The Pacific Telephone and Telegraph Co

#### 8256 WHEELR

<u>Year</u> <u>Uses</u> <u>Source</u>

1955 Zinn Emanuel The Pacific Telephone and Telegraph Co

**8269 WHEELR** 

<u>Year</u> <u>Uses</u> <u>Source</u>

1955 Headrick Mae The Pacific Telephone and Telegraph Co

8270 WHEELR

<u>Year Uses</u> <u>Source</u>

1975 Nelson Geo C Pacific Telephone Co

1955 Gladysz Julian The Pacific Telephone and Telegraph Co

8284 WHEELR

<u>Year</u> <u>Uses</u> <u>Source</u>

1955 Heydenreich J H Dr The Pacific Telephone and Telegraph Co

8285 WHEELR

<u>Year</u> <u>Uses</u> <u>Source</u>

1955 La Vergne R J Bob The Pacific Telephone and Telegraph Co

8365 WHEELR

<u>Year</u> <u>Uses</u> <u>Source</u>

1975 Smith Madeline Pacific Telephone Co

8381 WHEELR

<u>Year</u> <u>Uses</u> <u>Source</u>

1955 Baker Geo A The Pacific Telephone and Telegraph Co

Azusa The Pacific Telephone and Telegraph Co

## ADJOINING PROPERTY: ADDRESSES NOT IDENTIFIED IN RESEARCH SOURCE

The following Adjoining Property addresses were researched for this report, and the addresses were not identified in research source.

Address Researched	Address Not Identified in Research Source
0 W 8347 EMERALD AVE	2017, 2014, 2009, 2008, 2004, 2003, 2002, 1999, 1996, 1995, 1994, 1990, 1985, 1981, 1980, 1975, 1970, 1965, 1964, 1961, 1960, 1956, 1955, 1951, 1950, 1949, 1946, 1945, 1942, 1941, 1940, 1938, 1936, 1934, 1931, 1930, 1926, 1923, 1922
1 ER PRES 8269 WHEELER AVE	2017, 2014, 2009, 2008, 2004, 2003, 2002, 1999, 1996, 1995, 1994, 1991, 1990, 1985, 1981, 1980, 1975, 1970, 1964, 1961, 1960, 1956, 1955, 1951, 1950, 1949, 1946, 1945, 1942, 1941, 1940, 1938, 1936, 1934, 1931, 1930, 1926, 1923, 1922
12 8270 WHEELER AVE	2017, 2014, 2009, 2008, 2004, 2003, 2002, 1999, 1996, 1995, 1994, 1991, 1990, 1985, 1981, 1980, 1975, 1970, 1964, 1961, 1960, 1956, 1955, 1951, 1950, 1949, 1946, 1945, 1942, 1941, 1940, 1938, 1936, 1934, 1931, 1930, 1926, 1923, 1922
16896 UPLAND AVE	2017, 2014, 2009, 2008, 2004, 2003, 2002, 1999, 1996, 1995, 1991, 1990, 1985, 1981, 1980, 1975, 1970, 1965, 1964, 1961, 1960, 1956, 1955, 1951, 1950, 1949, 1946, 1945, 1942, 1941, 1940, 1938, 1936, 1934, 1931, 1930, 1926, 1923, 1922
16910 UPLAND AVE	2017, 2014, 2009, 2008, 2003, 2002, 1999, 1996, 1995, 1994, 1991, 1990, 1985, 1981, 1980, 1975, 1970, 1965, 1964, 1961, 1960, 1956, 1955, 1951, 1950, 1949, 1946, 1945, 1942, 1941, 1940, 1938, 1936, 1934, 1931, 1930, 1926, 1923, 1922
16910 UPLAND AVE	2017, 2014, 2009, 2008, 2004, 2002, 1999, 1996, 1995, 1994, 1991, 1990, 1985, 1981, 1980, 1975, 1970, 1965, 1964, 1961, 1960, 1956, 1955, 1951, 1950, 1949, 1946, 1945, 1942, 1941, 1940, 1938, 1936, 1934, 1931, 1930, 1926, 1923, 1922
16930 UPLAND	2017, 2014, 2009, 2008, 2004, 2003, 2002, 1999, 1996, 1995, 1994, 1991, 1990, 1985, 1981, 1980, 1970, 1965, 1964, 1961, 1960, 1956, 1955, 1951, 1950, 1949, 1946, 1945, 1942, 1941, 1940, 1938, 1936, 1934, 1931, 1930, 1926, 1923, 1922
16930 UPLAND AVE	2017, 2014, 2009, 2008, 2004, 2002, 1999, 1996, 1995, 1994, 1991, 1985, 1981, 1980, 1975, 1970, 1964, 1961, 1960, 1956, 1955, 1951, 1950, 1949, 1946, 1945, 1942, 1941, 1940, 1938, 1936, 1934, 1931, 1930, 1926, 1923, 1922
16950 SEVILLE	2017, 2014, 2009, 2008, 2004, 2003, 2002, 1999, 1996, 1995, 1994, 1991, 1990, 1985, 1981, 1980, 1975, 1970, 1965, 1964, 1961, 1960, 1956, 1951, 1950, 1949, 1946, 1945, 1942, 1941, 1940, 1938, 1936, 1934, 1931, 1930, 1926, 1923, 1922
16989 UPLAND	2017, 2014, 2009, 2008, 2004, 2003, 2002, 1999, 1996, 1995, 1994, 1991, 1990, 1985, 1981, 1980, 1975, 1970, 1965, 1964, 1961, 1960, 1956, 1951, 1950, 1949, 1946, 1945, 1942, 1941, 1940, 1938, 1936, 1934, 1931, 1930, 1926, 1923, 1922
16989 UPLAND AVE	2017, 2014, 2009, 2008, 2004, 2003, 2002, 1999, 1996, 1995, 1994, 1991, 1990, 1985, 1981, 1980, 1975, 1970, 1965, 1964, 1961, 1956, 1955, 1951, 1950, 1949, 1946, 1945, 1942, 1941, 1940, 1938, 1936, 1934, 1931, 1930, 1926, 1923, 1922
17000 UPLAND AVE	2017, 2008, 2004, 2003, 2002, 1999, 1996, 1995, 1994, 1991, 1990, 1985, 1981, 1980, 1975, 1970, 1965, 1964, 1961, 1960, 1956, 1955, 1951, 1950, 1949, 1946, 1945, 1942, 1941, 1940, 1938, 1936, 1934, 1931, 1930, 1926, 1923, 1922
17000 UPLAND WAY	2017, 2014, 2009, 2008, 2004, 2003, 2002, 1999, 1996, 1995, 1994, 1991, 1990, 1985, 1981, 1980, 1975, 1965, 1964, 1961, 1960, 1956, 1955, 1951, 1950, 1949, 1946, 1945, 1942, 1941, 1940, 1938, 1936, 1934, 1931, 1930, 1926, 1923, 1922
17004 UPLAND	2017, 2014, 2009, 2008, 2004, 2003, 2002, 1999, 1996, 1995, 1994, 1991, 1990, 1985, 1981, 1980, 1970, 1965, 1964, 1961, 1960, 1956, 1951, 1950, 1949, 1946, 1945, 1942, 1941, 1940, 1938, 1936, 1934, 1931, 1930, 1926, 1923, 1922

Address Researched	Address Not Identified in Research Source
17004 UPLAND AVE	2017, 2014, 2009, 2004, 2002, 1999, 1996, 1995, 1994, 1991, 1990, 1985, 1981, 1980, 1975, 1970, 1964, 1961, 1956, 1955, 1951, 1950, 1949, 1946, 1945, 1942, 1941, 1940, 1938, 1936, 1934, 1931, 1930, 1926, 1923, 1922
17004 UPLAND AVE	2008, 2003, 2002, 1996, 1995, 1994, 1991, 1990, 1985, 1981, 1980, 1975, 1970, 1965, 1964, 1961, 1960, 1956, 1955, 1951, 1950, 1949, 1946, 1945, 1942, 1941, 1940, 1938, 1936, 1934, 1931, 1930, 1926, 1923, 1922
17004 UPLAND WAY	2017, 2014, 2009, 2008, 2004, 2003, 2002, 1999, 1996, 1995, 1994, 1991, 1990, 1985, 1981, 1980, 1975, 1965, 1964, 1961, 1960, 1956, 1955, 1951, 1950, 1949, 1946, 1945, 1942, 1941, 1940, 1938, 1936, 1934, 1931, 1930, 1926, 1923, 1922
17005 UPLAND AV FORI	2017, 2014, 2009, 2008, 2004, 2003, 2002, 1999, 1996, 1995, 1994, 1991, 1990, 1985, 1981, 1980, 1970, 1965, 1964, 1961, 1960, 1956, 1955, 1951, 1950, 1949, 1946, 1945, 1942, 1941, 1940, 1938, 1936, 1934, 1931, 1930, 1926, 1923, 1922
17005 UPLAND AVE	2017, 2014, 2009, 2004, 2002, 1999, 1996, 1995, 1994, 1991, 1990, 1985, 1981, 1980, 1970, 1964, 1961, 1960, 1956, 1955, 1951, 1950, 1949, 1946, 1945, 1942, 1941, 1940, 1938, 1936, 1934, 1931, 1930, 1926, 1923, 1922
17005 UPLAND AVE	2014, 2008, 2003, 2002, 1996, 1995, 1991, 1990, 1985, 1981, 1980, 1975, 1970, 1965, 1964, 1961, 1960, 1956, 1955, 1951, 1950, 1949, 1946, 1945, 1942, 1941, 1940, 1938, 1936, 1934, 1931, 1930, 1926, 1923, 1922
17005 UPLAND WAY	2017, 2014, 2009, 2008, 2004, 2003, 2002, 1999, 1996, 1995, 1994, 1991, 1990, 1985, 1981, 1980, 1975, 1965, 1964, 1961, 1960, 1956, 1955, 1951, 1950, 1949, 1946, 1945, 1942, 1941, 1940, 1938, 1936, 1934, 1931, 1930, 1926, 1923, 1922
17008 SEVILLE AVE	2017, 2014, 2009, 2008, 2004, 2002, 1999, 1996, 1995, 1994, 1991, 1990, 1985, 1981, 1980, 1975, 1970, 1965, 1964, 1961, 1960, 1956, 1955, 1951, 1950, 1949, 1946, 1945, 1942, 1941, 1940, 1938, 1936, 1934, 1931, 1930, 1926, 1923, 1922
17015 IVY AVE	2017, 2014, 2009, 2004, 2002, 1999, 1995, 1994, 1985, 1981, 1980, 1975, 1970, 1965, 1964, 1961, 1960, 1956, 1955, 1951, 1950, 1949, 1946, 1945, 1942, 1941, 1940, 1938, 1936, 1934, 1931, 1930, 1926, 1923, 1922
17015 IVY AVE	2008, 2003, 2002, 1996, 1995, 1991, 1990, 1985, 1981, 1980, 1975, 1970, 1965, 1964, 1961, 1960, 1956, 1955, 1951, 1950, 1949, 1946, 1945, 1942, 1941, 1940, 1938, 1936, 1934, 1931, 1930, 1926, 1923, 1922
17016 IVY AVE	2008, 2003, 2002, 1996, 1995, 1991, 1990, 1985, 1981, 1980, 1975, 1970, 1965, 1964, 1961, 1960, 1956, 1955, 1951, 1950, 1949, 1946, 1945, 1942, 1941, 1940, 1938, 1936, 1934, 1931, 1930, 1926, 1923, 1922
17016 IVY AVE	2017, 2014, 2009, 2008, 2004, 2002, 1999, 1995, 1994, 1985, 1981, 1980, 1975, 1970, 1965, 1964, 1961, 1960, 1956, 1955, 1951, 1950, 1949, 1946, 1945, 1942, 1941, 1940, 1938, 1936, 1934, 1931, 1930, 1926, 1923, 1922
17016 UPLAND	2017, 2014, 2009, 2008, 2004, 2003, 2002, 1999, 1996, 1995, 1994, 1991, 1990, 1985, 1981, 1980, 1970, 1965, 1964, 1961, 1960, 1956, 1951, 1950, 1949, 1946, 1945, 1942, 1941, 1940, 1938, 1936, 1934, 1931, 1930, 1926, 1923, 1922
17016 UPLAND AVE	2017, 2014, 2009, 2008, 2004, 2002, 1999, 1996, 1995, 1994, 1991, 1990, 1985, 1981, 1980, 1975, 1970, 1964, 1961, 1956, 1955, 1951, 1950, 1949, 1946, 1945, 1942, 1941, 1940, 1938, 1936, 1934, 1931, 1930, 1926, 1923, 1922
17016 UPLAND AVE	2008, 2004, 2003, 2002, 1996, 1995, 1994, 1991, 1990, 1985, 1981, 1980, 1975, 1970, 1965, 1964, 1961, 1960, 1956, 1955, 1951, 1950, 1949, 1946, 1945, 1942, 1941, 1940, 1938, 1936, 1934, 1931, 1930, 1926, 1923, 1922
17025 IVY AVE	2017, 2014, 2009, 2004, 2002, 1999, 1995, 1994, 1985, 1981, 1980, 1975, 1970, 1965, 1964, 1961, 1960, 1956, 1955, 1951, 1950, 1949, 1946, 1945, 1942, 1941, 1940, 1938, 1936, 1934, 1931, 1930, 1926, 1923, 1922

Address Researched	Address Not Identified in Research Source
17025 IVY AVE	2008, 2003, 2002, 1996, 1995, 1994, 1991, 1990, 1985, 1981, 1980, 1975, 1970, 1965, 1964, 1961, 1960, 1956, 1955, 1951, 1950, 1949, 1946, 1945, 1942, 1941, 1940, 1938, 1936, 1934, 1931, 1930, 1926, 1923, 1922
17026 IVY	2017, 2014, 2009, 2008, 2004, 2003, 2002, 1999, 1996, 1995, 1994, 1991, 1990, 1985, 1981, 1980, 1970, 1965, 1964, 1961, 1960, 1956, 1955, 1951, 1950, 1949, 1946, 1945, 1942, 1941, 1940, 1938, 1936, 1934, 1931, 1930, 1926, 1923, 1922
17026 IVY AV FORN	2017, 2014, 2009, 2008, 2004, 2003, 2002, 1999, 1996, 1995, 1994, 1991, 1990, 1985, 1981, 1980, 1970, 1965, 1964, 1961, 1960, 1956, 1955, 1951, 1950, 1949, 1946, 1945, 1942, 1941, 1940, 1938, 1936, 1934, 1931, 1930, 1926, 1923, 1922
17026 IVY AVE	2017, 2014, 2009, 2008, 2004, 2002, 1999, 1996, 1995, 1994, 1991, 1990, 1985, 1981, 1980, 1970, 1965, 1964, 1961, 1960, 1956, 1955, 1951, 1950, 1949, 1946, 1945, 1942, 1941, 1940, 1938, 1936, 1934, 1931, 1930, 1926, 1923, 1922
17026 IVY AVE	2008, 2003, 2002, 1996, 1995, 1991, 1990, 1985, 1981, 1980, 1975, 1970, 1965, 1964, 1961, 1960, 1956, 1955, 1951, 1950, 1949, 1946, 1945, 1942, 1941, 1940, 1938, 1936, 1934, 1931, 1930, 1926, 1923, 1922
17036 IVY AVE	2008, 2003, 2002, 1996, 1995, 1994, 1991, 1990, 1985, 1981, 1980, 1975, 1970, 1965, 1964, 1961, 1960, 1956, 1955, 1951, 1950, 1949, 1946, 1945, 1942, 1941, 1940, 1938, 1936, 1934, 1931, 1930, 1926, 1923, 1922
17036 IVY AVE	2017, 2014, 2009, 2004, 2002, 1999, 1996, 1995, 1994, 1991, 1990, 1985, 1981, 1980, 1970, 1965, 1964, 1961, 1960, 1956, 1955, 1951, 1950, 1949, 1946, 1945, 1942, 1941, 1940, 1938, 1936, 1934, 1931, 1930, 1926, 1923, 1922
17036 IVY FONR	2017, 2014, 2009, 2008, 2004, 2003, 2002, 1999, 1996, 1995, 1994, 1991, 1990, 1985, 1981, 1980, 1970, 1965, 1964, 1961, 1960, 1956, 1955, 1951, 1950, 1949, 1946, 1945, 1942, 1941, 1940, 1938, 1936, 1934, 1931, 1930, 1926, 1923, 1922
17046 IVY AVE	2017, 2014, 2009, 2004, 2002, 1999, 1996, 1995, 1994, 1985, 1981, 1980, 1970, 1965, 1964, 1961, 1960, 1956, 1955, 1951, 1950, 1949, 1946, 1945, 1942, 1941, 1940, 1938, 1936, 1934, 1931, 1930, 1926, 1923, 1922
17046 IVY AVE	2008, 2003, 2002, 1996, 1995, 1991, 1990, 1985, 1981, 1980, 1975, 1970, 1965, 1964, 1961, 1960, 1956, 1955, 1951, 1950, 1949, 1946, 1945, 1942, 1941, 1940, 1938, 1936, 1934, 1931, 1930, 1926, 1923, 1922
17047 IVY AVE	2017, 2009, 2008, 2004, 2003, 2002, 1999, 1996, 1995, 1994, 1991, 1990, 1985, 1981, 1980, 1975, 1970, 1965, 1964, 1961, 1960, 1956, 1955, 1951, 1950, 1949, 1946, 1945, 1942, 1941, 1940, 1938, 1936, 1934, 1931, 1930, 1926, 1923, 1922
17047 IVY AVE	2017, 2014, 2009, 2004, 2002, 1999, 1996, 1995, 1994, 1991, 1990, 1985, 1981, 1980, 1975, 1970, 1965, 1964, 1961, 1960, 1956, 1955, 1951, 1950, 1949, 1946, 1945, 1942, 1941, 1940, 1938, 1936, 1934, 1931, 1930, 1926, 1923, 1922
17049 IVY AVE	2009, 2008, 2004, 2003, 2002, 1996, 1995, 1994, 1991, 1990, 1985, 1981, 1980, 1975, 1970, 1965, 1964, 1961, 1960, 1956, 1955, 1951, 1950, 1949, 1946, 1945, 1942, 1941, 1940, 1938, 1936, 1934, 1931, 1930, 1926, 1923, 1922
17053 IVY AVE	2008, 2003, 2002, 1996, 1995, 1994, 1991, 1990, 1985, 1981, 1980, 1975, 1970, 1965, 1964, 1961, 1960, 1956, 1955, 1951, 1950, 1949, 1946, 1945, 1942, 1941, 1940, 1938, 1936, 1934, 1931, 1930, 1926, 1923, 1922
17053 IVY AVE	2017, 2014, 2009, 2004, 2002, 1999, 1996, 1995, 1994, 1991, 1990, 1985, 1981, 1980, 1975, 1970, 1965, 1964, 1961, 1960, 1956, 1955, 1951, 1950, 1949, 1946, 1945, 1942, 1941, 1940, 1938, 1936, 1934, 1931, 1930, 1926, 1923, 1922
17056 IVY AVE	2017, 2014, 2009, 2004, 2002, 1999, 1996, 1995, 1994, 1991, 1985, 1981, 1980, 1975, 1970, 1965, 1964, 1961, 1960, 1956, 1955, 1951, 1950, 1949, 1946, 1945, 1942, 1941, 1940, 1938, 1936, 1934, 1931, 1930, 1926, 1923, 1922

Address Researched	Address Not Identified in Research Source
17056 IVY AVE	2008, 2003, 2002, 1996, 1995, 1994, 1991, 1990, 1985, 1981, 1980, 1975, 1970, 1965, 1964, 1961, 1960, 1956, 1955, 1951, 1950, 1949, 1946, 1945, 1942, 1941, 1940, 1938, 1936, 1934, 1931, 1930, 1926, 1923, 1922
17058 UPLAND AVE	2017, 2014, 2009, 2004, 2002, 1999, 1996, 1995, 1994, 1985, 1981, 1980, 1975, 1970, 1964, 1961, 1956, 1955, 1951, 1950, 1949, 1946, 1945, 1942, 1941, 1940, 1938, 1936, 1934, 1931, 1930, 1926, 1923, 1922
17058 UPLAND AVE	2008, 2003, 2002, 1996, 1995, 1991, 1990, 1985, 1981, 1980, 1975, 1970, 1965, 1964, 1961, 1960, 1956, 1955, 1951, 1950, 1949, 1946, 1945, 1942, 1941, 1940, 1938, 1936, 1934, 1931, 1930, 1926, 1923, 1922
17058 UPLAND WAY	2017, 2014, 2009, 2008, 2004, 2003, 2002, 1999, 1996, 1995, 1994, 1991, 1990, 1985, 1981, 1980, 1975, 1965, 1964, 1961, 1960, 1956, 1955, 1951, 1950, 1949, 1946, 1945, 1942, 1941, 1940, 1938, 1936, 1934, 1931, 1930, 1926, 1923, 1922
17062 S EVILLE	2017, 2014, 2009, 2008, 2004, 2003, 2002, 1999, 1996, 1995, 1994, 1991, 1990, 1985, 1981, 1980, 1970, 1965, 1964, 1961, 1960, 1956, 1955, 1951, 1950, 1949, 1946, 1945, 1942, 1941, 1940, 1938, 1936, 1934, 1931, 1930, 1926, 1923, 1922
17062 SEVILLE	2017, 2014, 2009, 2008, 2004, 2003, 2002, 1999, 1996, 1995, 1994, 1991, 1990, 1985, 1981, 1980, 1975, 1970, 1964, 1961, 1960, 1956, 1951, 1950, 1949, 1946, 1945, 1942, 1941, 1940, 1938, 1936, 1934, 1931, 1930, 1926, 1923, 1922
17062 SEVILLE AVE	2017, 2014, 2009, 2004, 2002, 1999, 1996, 1995, 1994, 1991, 1990, 1985, 1981, 1980, 1975, 1970, 1965, 1964, 1961, 1960, 1956, 1955, 1951, 1950, 1949, 1946, 1945, 1942, 1941, 1940, 1938, 1936, 1934, 1931, 1930, 1926, 1923, 1922
17062 SEVILLE AVE	2008, 2003, 2002, 1996, 1995, 1994, 1991, 1990, 1985, 1981, 1980, 1975, 1970, 1965, 1964, 1961, 1960, 1956, 1955, 1951, 1950, 1949, 1946, 1945, 1942, 1941, 1940, 1938, 1936, 1934, 1931, 1930, 1926, 1923, 1922
17062 UPLAND	2017, 2014, 2009, 2008, 2004, 2003, 2002, 1999, 1996, 1995, 1994, 1991, 1990, 1985, 1981, 1980, 1975, 1970, 1964, 1961, 1960, 1956, 1951, 1950, 1949, 1946, 1945, 1942, 1941, 1940, 1938, 1936, 1934, 1931, 1930, 1926, 1923, 1922
17062 UPLAND AVE	2017, 2014, 2009, 2004, 2003, 1999, 1996, 1995, 1994, 1991, 1990, 1985, 1981, 1980, 1975, 1970, 1965, 1964, 1961, 1956, 1955, 1951, 1950, 1949, 1946, 1945, 1942, 1941, 1940, 1938, 1936, 1934, 1931, 1930, 1926, 1923, 1922
17062 UPLAND AVE	2008, 2003, 2002, 1996, 1995, 1994, 1991, 1990, 1985, 1981, 1980, 1975, 1970, 1965, 1964, 1961, 1960, 1956, 1955, 1951, 1950, 1949, 1946, 1945, 1942, 1941, 1940, 1938, 1936, 1934, 1931, 1930, 1926, 1923, 1922
17062 UPLAND WAY	2017, 2014, 2009, 2008, 2004, 2003, 2002, 1999, 1996, 1995, 1994, 1991, 1990, 1985, 1981, 1980, 1975, 1965, 1964, 1961, 1960, 1956, 1955, 1951, 1950, 1949, 1946, 1945, 1942, 1941, 1940, 1938, 1936, 1934, 1931, 1930, 1926, 1923, 1922
17064 UPLAND AVE	2017, 2014, 2009, 2004, 2002, 1999, 1996, 1995, 1994, 1991, 1990, 1985, 1981, 1980, 1975, 1970, 1965, 1964, 1961, 1956, 1955, 1951, 1950, 1949, 1946, 1945, 1942, 1941, 1940, 1938, 1936, 1934, 1931, 1930, 1926, 1923, 1922
17064 UPLAND AVE	2017, 2008, 2004, 2003, 2002, 1996, 1995, 1994, 1991, 1990, 1985, 1981, 1980, 1975, 1970, 1965, 1964, 1961, 1960, 1956, 1955, 1951, 1950, 1949, 1946, 1945, 1942, 1941, 1940, 1938, 1936, 1934, 1931, 1930, 1926, 1923, 1922
17065 IVY	2017, 2014, 2009, 2008, 2004, 2003, 2002, 1999, 1996, 1995, 1994, 1991, 1990, 1985, 1981, 1980, 1970, 1965, 1964, 1961, 1960, 1956, 1955, 1951, 1950, 1949, 1946, 1945, 1942, 1941, 1940, 1938, 1936, 1934, 1931, 1930, 1926, 1923, 1922
17065 IVY AVE	2017, 2014, 2009, 2004, 2002, 1999, 1995, 1994, 1991, 1985, 1981, 1980, 1975, 1970, 1965, 1964, 1961, 1960, 1956, 1955, 1951, 1950, 1949, 1946, 1945, 1942, 1941, 1940, 1938, 1936, 1934, 1931, 1930, 1926, 1923, 1922

Address Researched	Address Not Identified in Research Source
17065 IVY AVE	2017, 2008, 2003, 2002, 1999, 1996, 1995, 1994, 1991, 1990, 1985, 1981, 1980, 1975, 1970, 1965, 1964, 1961, 1960, 1956, 1955, 1951, 1950, 1949, 1946, 1945, 1942, 1941, 1940, 1938, 1936, 1934, 1931, 1930, 1926, 1923, 1922
17066 IVY AVE	2008, 2004, 2003, 2002, 1999, 1996, 1995, 1994, 1991, 1990, 1985, 1981, 1980, 1975, 1970, 1965, 1964, 1961, 1960, 1956, 1955, 1951, 1950, 1949, 1946, 1945, 1942, 1941, 1940, 1938, 1936, 1934, 1931, 1930, 1926, 1923, 1922
17066 IVY AVE	2017, 2014, 2009, 2004, 2002, 1999, 1996, 1995, 1994, 1991, 1985, 1981, 1980, 1975, 1970, 1965, 1964, 1961, 1960, 1956, 1955, 1951, 1950, 1949, 1946, 1945, 1942, 1941, 1940, 1938, 1936, 1934, 1931, 1930, 1926, 1923, 1922
17067 IVY AVE	2017, 2014, 2009, 2004, 2002, 1999, 1996, 1995, 1994, 1991, 1990, 1985, 1981, 1980, 1970, 1965, 1964, 1961, 1960, 1956, 1955, 1951, 1950, 1949, 1946, 1945, 1942, 1941, 1940, 1938, 1936, 1934, 1931, 1930, 1926, 1923, 1922
17067 IVY AVE	2008, 2003, 2002, 1996, 1995, 1994, 1991, 1990, 1985, 1981, 1980, 1975, 1970, 1965, 1964, 1961, 1960, 1956, 1955, 1951, 1950, 1949, 1946, 1945, 1942, 1941, 1940, 1938, 1936, 1934, 1931, 1930, 1926, 1923, 1922
17069 IVY AVE	2008, 2003, 2002, 1996, 1995, 1994, 1991, 1990, 1985, 1981, 1980, 1975, 1970, 1965, 1964, 1961, 1960, 1956, 1955, 1951, 1950, 1949, 1946, 1945, 1942, 1941, 1940, 1938, 1936, 1934, 1931, 1930, 1926, 1923, 1922
17069 IVY AVE	2017, 2014, 2009, 2004, 2002, 1999, 1995, 1994, 1985, 1981, 1980, 1970, 1965, 1964, 1961, 1960, 1956, 1955, 1951, 1950, 1949, 1946, 1945, 1942, 1941, 1940, 1938, 1936, 1934, 1931, 1930, 1926, 1923, 1922
17072 UPLAND	2017, 2014, 2009, 2008, 2004, 2003, 2002, 1999, 1996, 1995, 1994, 1991, 1990, 1985, 1981, 1980, 1970, 1965, 1964, 1961, 1960, 1956, 1951, 1950, 1949, 1946, 1945, 1942, 1941, 1940, 1938, 1936, 1934, 1931, 1930, 1926, 1923, 1922
17072 UPLAND AVE	2017, 2014, 2009, 2004, 1999, 1996, 1995, 1994, 1991, 1990, 1985, 1981, 1980, 1970, 1964, 1961, 1956, 1955, 1951, 1950, 1949, 1946, 1945, 1942, 1941, 1940, 1938, 1936, 1934, 1931, 1930, 1926, 1923, 1922
17072 UPLAND AVE	2008, 2003, 2002, 1996, 1995, 1994, 1991, 1990, 1985, 1981, 1980, 1975, 1970, 1965, 1964, 1961, 1960, 1956, 1955, 1951, 1950, 1949, 1946, 1945, 1942, 1941, 1940, 1938, 1936, 1934, 1931, 1930, 1926, 1923, 1922
17072 UPLAND WAY	2017, 2014, 2009, 2008, 2004, 2003, 2002, 1999, 1996, 1995, 1994, 1991, 1990, 1985, 1981, 1980, 1975, 1965, 1964, 1961, 1960, 1956, 1955, 1951, 1950, 1949, 1946, 1945, 1942, 1941, 1940, 1938, 1936, 1934, 1931, 1930, 1926, 1923, 1922
17075 IVY AVE	2017, 2014, 2009, 2004, 2002, 1999, 1996, 1995, 1994, 1991, 1990, 1985, 1981, 1980, 1975, 1970, 1965, 1964, 1961, 1960, 1956, 1955, 1951, 1950, 1949, 1946, 1945, 1942, 1941, 1940, 1938, 1936, 1934, 1931, 1930, 1926, 1923, 1922
17077 IVY AVE	2017, 2014, 2009, 2004, 2002, 1999, 1996, 1995, 1994, 1985, 1981, 1980, 1975, 1970, 1965, 1964, 1961, 1960, 1956, 1955, 1951, 1950, 1949, 1946, 1945, 1942, 1941, 1940, 1938, 1936, 1934, 1931, 1930, 1926, 1923, 1922
17079 IVY AVE	2017, 2014, 2009, 2004, 2002, 1999, 1995, 1994, 1985, 1981, 1980, 1975, 1970, 1965, 1964, 1961, 1960, 1956, 1955, 1951, 1950, 1949, 1946, 1945, 1942, 1941, 1940, 1938, 1936, 1934, 1931, 1930, 1926, 1923, 1922
8160 WHEELER AVE	2008, 2003, 2002, 1996, 1995, 1991, 1990, 1985, 1981, 1980, 1975, 1970, 1965, 1964, 1961, 1960, 1956, 1955, 1951, 1950, 1949, 1946, 1945, 1942, 1941, 1940, 1938, 1936, 1934, 1931, 1930, 1926, 1923, 1922
8161 WHEELER AVE	2008, 2003, 2002, 1996, 1995, 1991, 1990, 1985, 1981, 1980, 1975, 1970, 1965, 1964, 1961, 1960, 1956, 1955, 1951, 1950, 1949, 1946, 1945, 1942, 1941, 1940, 1938, 1936, 1934, 1931, 1930, 1926, 1923, 1922

Address Researched	Address Not Identified in Research Source
8171 WHEELER AVE	2008, 2003, 2002, 1996, 1995, 1994, 1991, 1990, 1985, 1981, 1980, 1975, 1970, 1965, 1964, 1961, 1960, 1956, 1955, 1951, 1950, 1949, 1946, 1945, 1942, 1941, 1940, 1938, 1936, 1934, 1931, 1930, 1926, 1923, 1922
8171 WHEELER AVE	2017, 2014, 2009, 2004, 1999, 1996, 1995, 1994, 1991, 1990, 1985, 1981, 1980, 1975, 1970, 1965, 1964, 1961, 1960, 1956, 1955, 1951, 1950, 1949, 1946, 1945, 1942, 1941, 1940, 1938, 1936, 1934, 1931, 1930, 1926, 1923, 1922
8173 WHEELER AVE	2017, 2014, 2009, 2004, 1999, 1996, 1995, 1994, 1991, 1990, 1985, 1981, 1980, 1975, 1970, 1965, 1964, 1961, 1960, 1956, 1955, 1951, 1950, 1949, 1946, 1945, 1942, 1941, 1940, 1938, 1936, 1934, 1931, 1930, 1926, 1923, 1922
8173 WHEELER AVE	2017, 2008, 2003, 2002, 1996, 1995, 1994, 1991, 1990, 1985, 1981, 1980, 1975, 1970, 1965, 1964, 1961, 1960, 1956, 1955, 1951, 1950, 1949, 1946, 1945, 1942, 1941, 1940, 1938, 1936, 1934, 1931, 1930, 1926, 1923, 1922
8173 WHEELER ST	2017, 2014, 2009, 2008, 2004, 2003, 2002, 1999, 1996, 1995, 1994, 1991, 1990, 1985, 1981, 1980, 1975, 1965, 1964, 1961, 1960, 1956, 1955, 1951, 1950, 1949, 1946, 1945, 1942, 1941, 1940, 1938, 1936, 1934, 1931, 1930, 1926, 1923, 1922
8173 WHEELR	2017, 2014, 2009, 2008, 2004, 2003, 2002, 1999, 1996, 1995, 1994, 1991, 1990, 1985, 1981, 1980, 1970, 1965, 1964, 1961, 1960, 1956, 1955, 1951, 1950, 1949, 1946, 1945, 1942, 1941, 1940, 1938, 1936, 1934, 1931, 1930, 1926, 1923, 1922
8175 WHEELER AVE	2017, 2014, 2009, 2004, 1999, 1996, 1995, 1994, 1991, 1990, 1985, 1981, 1980, 1975, 1970, 1964, 1961, 1960, 1956, 1955, 1951, 1950, 1949, 1946, 1945, 1942, 1941, 1940, 1938, 1936, 1934, 1931, 1930, 1926, 1923, 1922
8175 WHEELER AVE	2009, 2008, 2003, 2002, 1999, 1996, 1995, 1994, 1991, 1990, 1985, 1981, 1980, 1975, 1970, 1965, 1964, 1961, 1960, 1956, 1955, 1951, 1950, 1949, 1946, 1945, 1942, 1941, 1940, 1938, 1936, 1934, 1931, 1930, 1926, 1923, 1922
8177 WHEELER AV FORT	2017, 2014, 2009, 2008, 2004, 2003, 2002, 1999, 1996, 1995, 1994, 1991, 1990, 1985, 1981, 1980, 1975, 1970, 1964, 1961, 1960, 1956, 1955, 1951, 1950, 1949, 1946, 1945, 1942, 1941, 1940, 1938, 1936, 1934, 1931, 1930, 1926, 1923, 1922
8177 WHEELER AVE	2017, 2014, 2009, 2004, 2002, 1999, 1996, 1995, 1994, 1985, 1981, 1980, 1975, 1970, 1965, 1964, 1961, 1960, 1956, 1955, 1951, 1950, 1949, 1946, 1945, 1942, 1941, 1940, 1938, 1936, 1934, 1931, 1930, 1926, 1923, 1922
8177 WHEELER AVE	2009, 2008, 2003, 2002, 1996, 1995, 1994, 1991, 1990, 1985, 1981, 1980, 1975, 1970, 1965, 1964, 1961, 1960, 1956, 1955, 1951, 1950, 1949, 1946, 1945, 1942, 1941, 1940, 1938, 1936, 1934, 1931, 1930, 1926, 1923, 1922
8177 WHEELER ST	2017, 2014, 2009, 2008, 2004, 2003, 2002, 1999, 1996, 1995, 1994, 1991, 1990, 1985, 1981, 1980, 1975, 1965, 1964, 1961, 1960, 1956, 1955, 1951, 1950, 1949, 1946, 1945, 1942, 1941, 1940, 1938, 1936, 1934, 1931, 1930, 1926, 1923, 1922
8180 WHEELER AVE	2017, 2014, 2009, 2008, 2004, 2003, 2002, 1996, 1995, 1994, 1991, 1990, 1985, 1981, 1980, 1975, 1970, 1965, 1964, 1961, 1960, 1956, 1955, 1951, 1950, 1949, 1946, 1945, 1942, 1941, 1940, 1938, 1936, 1934, 1931, 1930, 1926, 1923, 1922
8181 WHEELER AVE	2008, 2003, 2002, 1996, 1995, 1994, 1991, 1990, 1985, 1981, 1980, 1975, 1970, 1965, 1964, 1961, 1960, 1956, 1955, 1951, 1950, 1949, 1946, 1945, 1942, 1941, 1940, 1938, 1936, 1934, 1931, 1930, 1926, 1923, 1922
8181 WHEELER AVE	2017, 2014, 2009, 2004, 2002, 1999, 1996, 1995, 1994, 1991, 1990, 1985, 1981, 1980, 1975, 1970, 1964, 1961, 1960, 1956, 1955, 1951, 1950, 1949, 1946, 1945, 1942, 1941, 1940, 1938, 1936, 1934, 1931, 1930, 1926, 1923, 1922
8183 WHEELER AVE	2017, 2014, 2009, 2004, 1999, 1996, 1995, 1994, 1991, 1990, 1985, 1981, 1980, 1975, 1970, 1965, 1964, 1961, 1960, 1956, 1955, 1951, 1950, 1949, 1946, 1945, 1942, 1941, 1940, 1938, 1936, 1934, 1931, 1930, 1926, 1923, 1922

Address Researched	Address Not Identified in Research Source
8183 WHEELER AVE	2017, 2008, 2003, 2002, 1996, 1995, 1994, 1991, 1990, 1985, 1981, 1980, 1975, 1970, 1965, 1964, 1961, 1960, 1956, 1955, 1951, 1950, 1949, 1946, 1945, 1942, 1941, 1940, 1938, 1936, 1934, 1931, 1930, 1926, 1923, 1922
8185 WHEELER AVE	2017, 2008, 2003, 2002, 1996, 1995, 1994, 1991, 1990, 1985, 1981, 1980, 1975, 1970, 1965, 1964, 1961, 1960, 1956, 1955, 1951, 1950, 1949, 1946, 1945, 1942, 1941, 1940, 1938, 1936, 1934, 1931, 1930, 1926, 1923, 1922
8185 WHEELER AVE	2017, 2014, 2009, 2004, 2002, 1999, 1996, 1995, 1994, 1991, 1990, 1985, 1981, 1980, 1975, 1970, 1965, 1964, 1961, 1960, 1956, 1955, 1951, 1950, 1949, 1946, 1945, 1942, 1941, 1940, 1938, 1936, 1934, 1931, 1930, 1926, 1923, 1922
8185 WHEELER ST	2017, 2014, 2009, 2008, 2004, 2003, 2002, 1999, 1996, 1995, 1994, 1991, 1990, 1985, 1981, 1980, 1975, 1965, 1964, 1961, 1960, 1956, 1955, 1951, 1950, 1949, 1946, 1945, 1942, 1941, 1940, 1938, 1936, 1934, 1931, 1930, 1926, 1923, 1922
8187 W HEELER AVE	2017, 2014, 2009, 2008, 2004, 2003, 2002, 1999, 1996, 1995, 1994, 1991, 1990, 1985, 1981, 1980, 1970, 1965, 1964, 1961, 1960, 1956, 1955, 1951, 1950, 1949, 1946, 1945, 1942, 1941, 1940, 1938, 1936, 1934, 1931, 1930, 1926, 1923, 1922
8187 WHEELER AVE	2017, 2014, 2009, 2004, 1999, 1996, 1995, 1994, 1991, 1990, 1985, 1981, 1980, 1975, 1970, 1965, 1964, 1961, 1960, 1956, 1955, 1951, 1950, 1949, 1946, 1945, 1942, 1941, 1940, 1938, 1936, 1934, 1931, 1930, 1926, 1923, 1922
8187 WHEELER AVE	2017, 2014, 2009, 2008, 2003, 2002, 1999, 1996, 1995, 1994, 1991, 1990, 1985, 1981, 1980, 1975, 1970, 1965, 1964, 1961, 1960, 1956, 1955, 1951, 1950, 1949, 1946, 1945, 1942, 1941, 1940, 1938, 1936, 1934, 1931, 1930, 1926, 1923, 1922
8190 W HEELER AVE	2017, 2014, 2009, 2008, 2004, 2003, 2002, 1999, 1996, 1995, 1994, 1991, 1990, 1985, 1981, 1980, 1970, 1965, 1964, 1961, 1960, 1956, 1955, 1951, 1950, 1949, 1946, 1945, 1942, 1941, 1940, 1938, 1936, 1934, 1931, 1930, 1926, 1923, 1922
8190 WHEELER AVE	2017, 2014, 2009, 2004, 1999, 1995, 1994, 1985, 1981, 1980, 1975, 1970, 1964, 1961, 1960, 1956, 1955, 1951, 1950, 1949, 1946, 1945, 1942, 1941, 1940, 1938, 1936, 1934, 1931, 1930, 1926, 1923, 1922
8190 WHEELER AVE	2008, 2003, 2002, 1996, 1995, 1991, 1990, 1985, 1981, 1980, 1975, 1970, 1965, 1964, 1961, 1960, 1956, 1955, 1951, 1950, 1949, 1946, 1945, 1942, 1941, 1940, 1938, 1936, 1934, 1931, 1930, 1926, 1923, 1922
8190 WHEELR	2017, 2014, 2009, 2008, 2004, 2003, 2002, 1999, 1996, 1995, 1994, 1991, 1990, 1985, 1981, 1980, 1970, 1965, 1964, 1961, 1960, 1956, 1955, 1951, 1950, 1949, 1946, 1945, 1942, 1941, 1940, 1938, 1936, 1934, 1931, 1930, 1926, 1923, 1922
8193 WHEELER	2017, 2014, 2009, 2008, 2004, 2003, 2002, 1999, 1996, 1995, 1994, 1991, 1990, 1985, 1981, 1980, 1975, 1970, 1965, 1964, 1961, 1956, 1955, 1951, 1950, 1949, 1946, 1945, 1942, 1941, 1940, 1938, 1936, 1934, 1931, 1930, 1926, 1923, 1922
8193 WHEELER AVE	2017, 2014, 2009, 2004, 2002, 1999, 1996, 1995, 1994, 1991, 1990, 1985, 1981, 1980, 1975, 1970, 1964, 1961, 1960, 1956, 1955, 1951, 1950, 1949, 1946, 1945, 1942, 1941, 1940, 1938, 1936, 1934, 1931, 1930, 1926, 1923, 1922
8193 WHEELER AVE	2008, 2003, 2002, 1999, 1996, 1995, 1994, 1991, 1990, 1985, 1981, 1980, 1975, 1970, 1965, 1964, 1961, 1960, 1956, 1955, 1951, 1950, 1949, 1946, 1945, 1942, 1941, 1940, 1938, 1936, 1934, 1931, 1930, 1926, 1923, 1922
8193 WHEELR	2017, 2014, 2009, 2008, 2004, 2003, 2002, 1999, 1996, 1995, 1994, 1991, 1990, 1985, 1981, 1980, 1975, 1970, 1965, 1964, 1961, 1960, 1956, 1951, 1950, 1949, 1946, 1945, 1942, 1941, 1940, 1938, 1936, 1934, 1931, 1930, 1926, 1923, 1922
8202 WHEELER	2017, 2014, 2009, 2008, 2004, 2003, 2002, 1999, 1996, 1995, 1994, 1991, 1990, 1985, 1981, 1980, 1975, 1970, 1965, 1964, 1961, 1956, 1955, 1951, 1950, 1949, 1946, 1945, 1942, 1941, 1940, 1938, 1936, 1934, 1931, 1930, 1926, 1923, 1922

Address Researched	Address Not Identified in Research Source
8202 WHEELER AVE	2017, 2014, 2009, 2004, 2002, 1999, 1996, 1995, 1994, 1985, 1981, 1980, 1975, 1970, 1964, 1961, 1960, 1956, 1955, 1951, 1950, 1949, 1946, 1945, 1942, 1941, 1940, 1938, 1936, 1934, 1931, 1930, 1926, 1923, 1922
8202 WHEELER AVE	2008, 2003, 2002, 1996, 1995, 1994, 1991, 1990, 1985, 1981, 1980, 1975, 1970, 1965, 1964, 1961, 1960, 1956, 1955, 1951, 1950, 1949, 1946, 1945, 1942, 1941, 1940, 1938, 1936, 1934, 1931, 1930, 1926, 1923, 1922
8202 WHEELR	2017, 2014, 2009, 2008, 2004, 2003, 2002, 1999, 1996, 1995, 1994, 1991, 1990, 1985, 1981, 1980, 1970, 1965, 1964, 1961, 1960, 1956, 1951, 1950, 1949, 1946, 1945, 1942, 1941, 1940, 1938, 1936, 1934, 1931, 1930, 1926, 1923, 1922
8203 WHEELER	2017, 2014, 2009, 2008, 2004, 2003, 2002, 1999, 1996, 1995, 1994, 1991, 1990, 1985, 1981, 1980, 1975, 1970, 1965, 1964, 1961, 1956, 1951, 1950, 1949, 1946, 1945, 1942, 1941, 1940, 1938, 1936, 1934, 1931, 1930, 1926, 1923, 1922
8203 WHEELER AVE	2017, 2014, 2009, 2004, 2002, 1999, 1996, 1995, 1994, 1991, 1990, 1985, 1981, 1980, 1975, 1970, 1964, 1961, 1960, 1956, 1955, 1951, 1950, 1949, 1946, 1945, 1942, 1941, 1940, 1938, 1936, 1934, 1931, 1930, 1926, 1923, 1922
8203 WHEELER AVE	2008, 2003, 2002, 1996, 1995, 1994, 1991, 1990, 1985, 1981, 1980, 1975, 1970, 1965, 1964, 1961, 1960, 1956, 1955, 1951, 1950, 1949, 1946, 1945, 1942, 1941, 1940, 1938, 1936, 1934, 1931, 1930, 1926, 1923, 1922
8203 WHEELR	2017, 2014, 2009, 2008, 2004, 2003, 2002, 1999, 1996, 1995, 1994, 1991, 1990, 1985, 1981, 1980, 1970, 1965, 1964, 1961, 1960, 1956, 1955, 1951, 1950, 1949, 1946, 1945, 1942, 1941, 1940, 1938, 1936, 1934, 1931, 1930, 1926, 1923, 1922
8217 WHEELER	2017, 2014, 2009, 2008, 2004, 2003, 2002, 1999, 1996, 1995, 1994, 1991, 1990, 1985, 1981, 1980, 1975, 1970, 1965, 1964, 1961, 1956, 1955, 1951, 1950, 1949, 1946, 1945, 1942, 1941, 1940, 1938, 1936, 1934, 1931, 1930, 1926, 1923, 1922
8217 WHEELER AVE	2017, 2014, 2009, 2004, 1999, 1995, 1994, 1991, 1985, 1981, 1980, 1975, 1970, 1964, 1961, 1960, 1956, 1955, 1951, 1950, 1949, 1946, 1945, 1942, 1941, 1940, 1938, 1936, 1934, 1931, 1930, 1926, 1923, 1922
8217 WHEELER AVE	2017, 2008, 2003, 2002, 1996, 1995, 1994, 1991, 1990, 1985, 1981, 1980, 1975, 1970, 1965, 1964, 1961, 1960, 1956, 1955, 1951, 1950, 1949, 1946, 1945, 1942, 1941, 1940, 1938, 1936, 1934, 1931, 1930, 1926, 1923, 1922
8217 WHEELR	2017, 2014, 2009, 2008, 2004, 2003, 2002, 1999, 1996, 1995, 1994, 1991, 1990, 1985, 1981, 1980, 1970, 1965, 1964, 1961, 1960, 1956, 1951, 1950, 1949, 1946, 1945, 1942, 1941, 1940, 1938, 1936, 1934, 1931, 1930, 1926, 1923, 1922
8218 WHEELER	2017, 2014, 2009, 2008, 2004, 2003, 2002, 1999, 1996, 1995, 1994, 1991, 1990, 1985, 1981, 1980, 1975, 1970, 1965, 1964, 1961, 1956, 1955, 1951, 1950, 1949, 1946, 1945, 1942, 1941, 1940, 1938, 1936, 1934, 1931, 1930, 1926, 1923, 1922
8218 WHEELER AVE	2017, 2014, 2009, 2004, 1999, 1995, 1994, 1985, 1981, 1980, 1975, 1970, 1964, 1961, 1960, 1956, 1955, 1951, 1950, 1949, 1946, 1945, 1942, 1941, 1940, 1938, 1936, 1934, 1931, 1930, 1926, 1923, 1922
8218 WHEELER AVE	2008, 2003, 2002, 1996, 1995, 1994, 1991, 1990, 1985, 1981, 1980, 1975, 1970, 1965, 1964, 1961, 1960, 1956, 1955, 1951, 1950, 1949, 1946, 1945, 1942, 1941, 1940, 1938, 1936, 1934, 1931, 1930, 1926, 1923, 1922
8218 WHEELR	2017, 2014, 2009, 2008, 2004, 2003, 2002, 1999, 1996, 1995, 1994, 1991, 1990, 1985, 1981, 1980, 1970, 1965, 1964, 1961, 1960, 1956, 1951, 1950, 1949, 1946, 1945, 1942, 1941, 1940, 1938, 1936, 1934, 1931, 1930, 1926, 1923, 1922
8225 EMERALD AVE	2017, 2014, 2009, 2004, 2002, 1999, 1996, 1995, 1994, 1985, 1981, 1980, 1975, 1970, 1965, 1964, 1961, 1960, 1956, 1955, 1951, 1950, 1949, 1946, 1945, 1942, 1941, 1940, 1938, 1936, 1934, 1931, 1930, 1926, 1923, 1922

Address Researched	Address Not Identified in Research Source
8225 EMERALD AVE	2008, 2004, 2003, 2002, 1996, 1995, 1991, 1990, 1985, 1981, 1980, 1975, 1970, 1965, 1964, 1961, 1960, 1956, 1955, 1951, 1950, 1949, 1946, 1945, 1942, 1941, 1940, 1938, 1936, 1934, 1931, 1930, 1926, 1923, 1922
8235 EMERALD AVE	2008, 2004, 2003, 2002, 1996, 1995, 1991, 1990, 1985, 1981, 1980, 1975, 1970, 1965, 1964, 1961, 1960, 1956, 1955, 1951, 1950, 1949, 1946, 1945, 1942, 1941, 1940, 1938, 1936, 1934, 1931, 1930, 1926, 1923, 1922
8235 EMERALD AVE	2017, 2014, 2009, 2004, 1999, 1995, 1994, 1985, 1981, 1980, 1975, 1970, 1965, 1964, 1961, 1960, 1956, 1955, 1951, 1950, 1949, 1946, 1945, 1942, 1941, 1940, 1938, 1936, 1934, 1931, 1930, 1926, 1923, 1922
8237 WHEELER	2017, 2014, 2009, 2008, 2004, 2003, 2002, 1999, 1996, 1995, 1994, 1991, 1990, 1985, 1981, 1980, 1975, 1970, 1965, 1964, 1961, 1956, 1955, 1951, 1950, 1949, 1946, 1945, 1942, 1941, 1940, 1938, 1936, 1934, 1931, 1930, 1926, 1923, 1922
8237 WHEELER AVE	2017, 2014, 2009, 2004, 1999, 1996, 1995, 1994, 1991, 1990, 1985, 1981, 1980, 1975, 1970, 1964, 1961, 1960, 1956, 1955, 1951, 1950, 1949, 1946, 1945, 1942, 1941, 1940, 1938, 1936, 1934, 1931, 1930, 1926, 1923, 1922
8237 WHEELER AVE	2008, 2003, 2002, 1996, 1995, 1994, 1991, 1990, 1985, 1981, 1980, 1975, 1970, 1965, 1964, 1961, 1960, 1956, 1955, 1951, 1950, 1949, 1946, 1945, 1942, 1941, 1940, 1938, 1936, 1934, 1931, 1930, 1926, 1923, 1922
8237 WHEELR	2017, 2014, 2009, 2008, 2004, 2003, 2002, 1999, 1996, 1995, 1994, 1991, 1990, 1985, 1981, 1980, 1975, 1970, 1965, 1964, 1961, 1960, 1956, 1951, 1950, 1949, 1946, 1945, 1942, 1941, 1940, 1938, 1936, 1934, 1931, 1930, 1926, 1923, 1922
8238 WHEELER	2017, 2014, 2009, 2008, 2004, 2003, 2002, 1999, 1996, 1995, 1994, 1991, 1990, 1985, 1981, 1980, 1975, 1970, 1965, 1964, 1961, 1956, 1955, 1951, 1950, 1949, 1946, 1945, 1942, 1941, 1940, 1938, 1936, 1934, 1931, 1930, 1926, 1923, 1922
8238 WHEELER AVE	2017, 2014, 2009, 2004, 1999, 1996, 1995, 1994, 1991, 1990, 1985, 1981, 1980, 1975, 1970, 1964, 1961, 1960, 1956, 1955, 1951, 1950, 1949, 1946, 1945, 1942, 1941, 1940, 1938, 1936, 1934, 1931, 1930, 1926, 1923, 1922
8238 WHEELER AVE	2017, 2008, 2003, 2002, 1996, 1995, 1994, 1991, 1990, 1985, 1981, 1980, 1975, 1970, 1965, 1964, 1961, 1960, 1956, 1955, 1951, 1950, 1949, 1946, 1945, 1942, 1941, 1940, 1938, 1936, 1934, 1931, 1930, 1926, 1923, 1922
8238 WHEELR	2017, 2014, 2009, 2008, 2004, 2003, 2002, 1999, 1996, 1995, 1994, 1991, 1990, 1985, 1981, 1980, 1970, 1965, 1964, 1961, 1960, 1956, 1951, 1950, 1949, 1946, 1945, 1942, 1941, 1940, 1938, 1936, 1934, 1931, 1930, 1926, 1923, 1922
8239 WHEELER AVE	2017, 2014, 2009, 2004, 2003, 2002, 1999, 1996, 1995, 1994, 1991, 1990, 1985, 1981, 1980, 1975, 1970, 1965, 1964, 1961, 1960, 1956, 1955, 1951, 1950, 1949, 1946, 1945, 1942, 1941, 1940, 1938, 1936, 1934, 1931, 1930, 1926, 1923, 1922
8239 WHEELER AVE	2008, 2004, 2003, 2002, 1996, 1995, 1994, 1991, 1990, 1985, 1981, 1980, 1975, 1970, 1965, 1964, 1961, 1960, 1956, 1955, 1951, 1950, 1949, 1946, 1945, 1942, 1941, 1940, 1938, 1936, 1934, 1931, 1930, 1926, 1923, 1922
8249 E MERALD AVE	2017, 2014, 2009, 2008, 2004, 2003, 2002, 1999, 1996, 1995, 1994, 1991, 1990, 1985, 1981, 1980, 1970, 1965, 1964, 1961, 1960, 1956, 1955, 1951, 1950, 1949, 1946, 1945, 1942, 1941, 1940, 1938, 1936, 1934, 1931, 1930, 1926, 1923, 1922
8249 EMERALD	2017, 2014, 2009, 2008, 2004, 2003, 2002, 1999, 1996, 1995, 1994, 1991, 1990, 1985, 1981, 1980, 1975, 1970, 1965, 1964, 1961, 1960, 1956, 1951, 1950, 1949, 1946, 1945, 1942, 1941, 1940, 1938, 1936, 1934, 1931, 1930, 1926, 1923, 1922
8249 EMERALD AVE	2017, 2014, 2009, 2004, 1999, 1996, 1995, 1994, 1985, 1981, 1980, 1975, 1970, 1964, 1961, 1956, 1955, 1951, 1950, 1949, 1946, 1945, 1942, 1941, 1940, 1938, 1936, 1934, 1931, 1930, 1926, 1923, 1922

Address Researched	Address Not Identified in Research Source
8249 EMERALD AVE	2008, 2003, 2002, 1999, 1996, 1995, 1994, 1991, 1990, 1985, 1981, 1980, 1975, 1970, 1965, 1964, 1961, 1960, 1956, 1955, 1951, 1950, 1949, 1946, 1945, 1942, 1941, 1940, 1938, 1936, 1934, 1931, 1930, 1926, 1923, 1922
8249 EMERLD	2017, 2014, 2009, 2008, 2004, 2003, 2002, 1999, 1996, 1995, 1994, 1991, 1990, 1985, 1981, 1980, 1975, 1965, 1964, 1961, 1960, 1956, 1955, 1951, 1950, 1949, 1946, 1945, 1942, 1941, 1940, 1938, 1936, 1934, 1931, 1930, 1926, 1923, 1922
8249 SIERRA	2017, 2014, 2009, 2008, 2004, 2003, 2002, 1999, 1996, 1995, 1994, 1991, 1990, 1985, 1981, 1980, 1975, 1970, 1965, 1964, 1961, 1960, 1956, 1951, 1950, 1949, 1946, 1945, 1942, 1941, 1940, 1938, 1936, 1934, 1931, 1930, 1926, 1923, 1922
8249 SIERRAAVE	2017, 2014, 2009, 2008, 2004, 2003, 2002, 1999, 1996, 1995, 1994, 1991, 1990, 1985, 1981, 1980, 1975, 1970, 1965, 1964, 1961, 1956, 1955, 1951, 1950, 1949, 1946, 1945, 1942, 1941, 1940, 1938, 1936, 1934, 1931, 1930, 1926, 1923, 1922
8252 SIERRAAVE	2017, 2014, 2009, 2004, 2002, 1999, 1996, 1995, 1994, 1985, 1981, 1980, 1975, 1970, 1965, 1964, 1961, 1960, 1956, 1955, 1951, 1950, 1949, 1946, 1945, 1942, 1941, 1940, 1938, 1936, 1934, 1931, 1930, 1926, 1923, 1922
8252 SIERRAAVE	2017, 2009, 2008, 2004, 2003, 2002, 1999, 1996, 1995, 1991, 1990, 1985, 1981, 1980, 1975, 1970, 1965, 1964, 1961, 1960, 1956, 1955, 1951, 1950, 1949, 1946, 1945, 1942, 1941, 1940, 1938, 1936, 1934, 1931, 1930, 1926, 1923, 1922
8253 SIERRAAC	2017, 2014, 2009, 2008, 2004, 2003, 2002, 1999, 1996, 1995, 1994, 1990, 1985, 1981, 1980, 1975, 1970, 1965, 1964, 1961, 1960, 1956, 1955, 1951, 1950, 1949, 1946, 1945, 1942, 1941, 1940, 1938, 1936, 1934, 1931, 1930, 1926, 1923, 1922
8253 SIERRAAVE	2017, 2014, 2009, 2004, 1999, 1995, 1994, 1985, 1981, 1980, 1975, 1970, 1965, 1964, 1961, 1960, 1956, 1955, 1951, 1950, 1949, 1946, 1945, 1942, 1941, 1940, 1938, 1936, 1934, 1931, 1930, 1926, 1923, 1922
8253 SIERRAAVE	2008, 2003, 2002, 1996, 1995, 1991, 1990, 1985, 1981, 1980, 1975, 1970, 1965, 1964, 1961, 1960, 1956, 1955, 1951, 1950, 1949, 1946, 1945, 1942, 1941, 1940, 1938, 1936, 1934, 1931, 1930, 1926, 1923, 1922
8253 WHEELER	2017, 2014, 2009, 2008, 2004, 2003, 2002, 1999, 1996, 1995, 1994, 1991, 1990, 1985, 1981, 1980, 1975, 1970, 1965, 1964, 1961, 1956, 1955, 1951, 1950, 1949, 1946, 1945, 1942, 1941, 1940, 1938, 1936, 1934, 1931, 1930, 1926, 1923, 1922
8253 WHEELER AVE	2017, 2014, 2009, 2004, 2002, 1999, 1996, 1995, 1994, 1991, 1990, 1985, 1981, 1980, 1975, 1970, 1964, 1961, 1960, 1956, 1955, 1951, 1950, 1949, 1946, 1945, 1942, 1941, 1940, 1938, 1936, 1934, 1931, 1930, 1926, 1923, 1922
8253 WHEELER AVE	2017, 2008, 2003, 2002, 1996, 1995, 1994, 1991, 1990, 1985, 1981, 1980, 1975, 1970, 1965, 1964, 1961, 1960, 1956, 1955, 1951, 1950, 1949, 1946, 1945, 1942, 1941, 1940, 1938, 1936, 1934, 1931, 1930, 1926, 1923, 1922
8253 WHEELR	2017, 2014, 2009, 2008, 2004, 2003, 2002, 1999, 1996, 1995, 1994, 1991, 1990, 1985, 1981, 1980, 1975, 1970, 1965, 1964, 1961, 1960, 1956, 1951, 1950, 1949, 1946, 1945, 1942, 1941, 1940, 1938, 1936, 1934, 1931, 1930, 1926, 1923, 1922
8254 EMERALD	2017, 2014, 2009, 2008, 2004, 2003, 2002, 1999, 1996, 1995, 1994, 1991, 1990, 1985, 1981, 1980, 1970, 1965, 1964, 1961, 1960, 1956, 1951, 1950, 1949, 1946, 1945, 1942, 1941, 1940, 1938, 1936, 1934, 1931, 1930, 1926, 1923, 1922
8254 EMERALD AVE	2017, 2014, 2009, 2004, 1999, 1995, 1994, 1991, 1990, 1985, 1981, 1980, 1975, 1970, 1965, 1964, 1961, 1956, 1955, 1951, 1950, 1949, 1946, 1945, 1942, 1941, 1940, 1938, 1936, 1934, 1931, 1930, 1926, 1923, 1922
8254 EMERALD AVE	2008, 2003, 2002, 1996, 1995, 1994, 1991, 1990, 1985, 1981, 1980, 1975, 1970, 1965, 1964, 1961, 1960, 1956, 1955, 1951, 1950, 1949, 1946, 1945, 1942, 1941, 1940, 1938, 1936, 1934, 1931, 1930, 1926, 1923, 1922

Address Researched	Address Not Identified in Research Source
8254 SIERRA	2017, 2014, 2009, 2008, 2004, 2003, 2002, 1999, 1996, 1995, 1994, 1991, 1990, 1985, 1981, 1980, 1970, 1965, 1964, 1961, 1960, 1956, 1955, 1951, 1950, 1949, 1946, 1945, 1942, 1941, 1940, 1938, 1936, 1934, 1931, 1930, 1926, 1923, 1922
8254 SIERRAAVE	2017, 2014, 2009, 2004, 1999, 1995, 1994, 1985, 1981, 1980, 1975, 1970, 1964, 1961, 1960, 1956, 1955, 1951, 1950, 1949, 1946, 1945, 1942, 1941, 1940, 1938, 1936, 1934, 1931, 1930, 1926, 1923, 1922
8254 SIERRAAVE	2008, 2003, 2002, 1996, 1995, 1991, 1990, 1985, 1981, 1980, 1975, 1970, 1965, 1964, 1961, 1960, 1956, 1955, 1951, 1950, 1949, 1946, 1945, 1942, 1941, 1940, 1938, 1936, 1934, 1931, 1930, 1926, 1923, 1922
8254 SIERRA WAY	2017, 2014, 2009, 2008, 2004, 2003, 2002, 1999, 1996, 1995, 1994, 1991, 1990, 1985, 1981, 1980, 1975, 1965, 1964, 1961, 1960, 1956, 1955, 1951, 1950, 1949, 1946, 1945, 1942, 1941, 1940, 1938, 1936, 1934, 1931, 1930, 1926, 1923, 1922
8256 EMERALD	2017, 2014, 2009, 2008, 2004, 2003, 2002, 1999, 1996, 1995, 1994, 1991, 1990, 1985, 1981, 1980, 1975, 1970, 1964, 1961, 1960, 1956, 1951, 1950, 1949, 1946, 1945, 1942, 1941, 1940, 1938, 1936, 1934, 1931, 1930, 1926, 1923, 1922
8256 EMERALD AVE	2017, 2014, 2009, 2004, 1999, 1996, 1995, 1994, 1991, 1990, 1985, 1981, 1980, 1975, 1970, 1964, 1961, 1956, 1955, 1951, 1950, 1949, 1946, 1945, 1942, 1941, 1940, 1938, 1936, 1934, 1931, 1930, 1926, 1923, 1922
8256 EMERALD AVE	2009, 2008, 2003, 2002, 1999, 1996, 1995, 1994, 1991, 1990, 1985, 1981, 1980, 1975, 1970, 1965, 1964, 1961, 1960, 1956, 1955, 1951, 1950, 1949, 1946, 1945, 1942, 1941, 1940, 1938, 1936, 1934, 1931, 1930, 1926, 1923, 1922
8256 MANGO	2017, 2014, 2009, 2008, 2004, 2003, 2002, 1999, 1996, 1995, 1994, 1991, 1990, 1985, 1981, 1980, 1975, 1965, 1964, 1961, 1960, 1956, 1955, 1951, 1950, 1949, 1946, 1945, 1942, 1941, 1940, 1938, 1936, 1934, 1931, 1930, 1926, 1923, 1922
8256 MANGO AVE	2017, 2014, 2009, 2004, 2002, 1999, 1996, 1995, 1994, 1991, 1990, 1985, 1981, 1980, 1975, 1970, 1964, 1961, 1960, 1956, 1955, 1951, 1950, 1949, 1946, 1945, 1942, 1941, 1940, 1938, 1936, 1934, 1931, 1930, 1926, 1923, 1922
8256 MANGO AVE	2008, 2003, 2002, 1996, 1995, 1994, 1991, 1990, 1985, 1981, 1980, 1975, 1970, 1965, 1964, 1961, 1960, 1956, 1955, 1951, 1950, 1949, 1946, 1945, 1942, 1941, 1940, 1938, 1936, 1934, 1931, 1930, 1926, 1923, 1922
8256 MANGO WAY	2017, 2014, 2009, 2008, 2004, 2003, 2002, 1999, 1996, 1995, 1994, 1991, 1990, 1985, 1981, 1980, 1975, 1970, 1965, 1964, 1961, 1956, 1955, 1951, 1950, 1949, 1946, 1945, 1942, 1941, 1940, 1938, 1936, 1934, 1931, 1930, 1926, 1923, 1922
8256 SIERRA	2017, 2014, 2009, 2008, 2004, 2003, 2002, 1999, 1996, 1995, 1994, 1991, 1990, 1985, 1981, 1980, 1970, 1965, 1964, 1961, 1960, 1956, 1955, 1951, 1950, 1949, 1946, 1945, 1942, 1941, 1940, 1938, 1936, 1934, 1931, 1930, 1926, 1923, 1922
8256 SIERRAAVE	2017, 2014, 2009, 2004, 1999, 1995, 1994, 1985, 1981, 1980, 1975, 1970, 1965, 1964, 1961, 1960, 1956, 1955, 1951, 1950, 1949, 1946, 1945, 1942, 1941, 1940, 1938, 1936, 1934, 1931, 1930, 1926, 1923, 1922
8256 SIERRAAVE	2017, 2014, 2008, 2003, 2002, 1996, 1995, 1991, 1990, 1985, 1981, 1980, 1975, 1970, 1965, 1964, 1961, 1960, 1956, 1955, 1951, 1950, 1949, 1946, 1945, 1942, 1941, 1940, 1938, 1936, 1934, 1931, 1930, 1926, 1923, 1922
8256 SIERRA WAY	2017, 2014, 2009, 2008, 2004, 2003, 2002, 1999, 1996, 1995, 1994, 1991, 1990, 1985, 1981, 1980, 1975, 1965, 1964, 1961, 1960, 1956, 1955, 1951, 1950, 1949, 1946, 1945, 1942, 1941, 1940, 1938, 1936, 1934, 1931, 1930, 1926, 1923, 1922
8256 WHEELER	2017, 2014, 2009, 2008, 2004, 2003, 2002, 1999, 1996, 1995, 1994, 1991, 1990, 1985, 1981, 1980, 1975, 1970, 1965, 1964, 1961, 1956, 1955, 1951, 1950, 1949, 1946, 1945, 1942, 1941, 1940, 1938, 1936, 1934, 1931, 1930, 1926, 1923, 1922

Address Researched	Address Not Identified in Research Source
8256 WHEELER AVE	2017, 2014, 2009, 2004, 2002, 1999, 1996, 1995, 1994, 1991, 1990, 1985, 1981, 1980, 1975, 1970, 1965, 1964, 1961, 1960, 1956, 1955, 1951, 1950, 1949, 1946, 1945, 1942, 1941, 1940, 1938, 1936, 1934, 1931, 1930, 1926, 1923, 1922
8256 WHEELER AVE	2008, 2003, 2002, 1996, 1995, 1994, 1991, 1990, 1985, 1981, 1980, 1975, 1970, 1965, 1964, 1961, 1960, 1956, 1955, 1951, 1950, 1949, 1946, 1945, 1942, 1941, 1940, 1938, 1936, 1934, 1931, 1930, 1926, 1923, 1922
8256 WHEELR	2017, 2014, 2009, 2008, 2004, 2003, 2002, 1999, 1996, 1995, 1994, 1991, 1990, 1985, 1981, 1980, 1975, 1970, 1965, 1964, 1961, 1960, 1956, 1951, 1950, 1949, 1946, 1945, 1942, 1941, 1940, 1938, 1936, 1934, 1931, 1930, 1926, 1923, 1922
8257 EMERALD	2017, 2014, 2009, 2008, 2004, 2003, 2002, 1999, 1996, 1995, 1994, 1991, 1990, 1985, 1981, 1980, 1975, 1970, 1965, 1964, 1961, 1960, 1956, 1951, 1950, 1949, 1946, 1945, 1942, 1941, 1940, 1938, 1936, 1934, 1931, 1930, 1926, 1923, 1922
8257 EMERALD AVE	2017, 2014, 2009, 2004, 1999, 1996, 1995, 1994, 1991, 1990, 1985, 1981, 1980, 1975, 1970, 1964, 1961, 1956, 1955, 1951, 1950, 1949, 1946, 1945, 1942, 1941, 1940, 1938, 1936, 1934, 1931, 1930, 1926, 1923, 1922
8257 EMERALD AVE	2008, 2003, 2002, 1996, 1995, 1994, 1991, 1990, 1985, 1981, 1980, 1975, 1970, 1965, 1964, 1961, 1960, 1956, 1955, 1951, 1950, 1949, 1946, 1945, 1942, 1941, 1940, 1938, 1936, 1934, 1931, 1930, 1926, 1923, 1922
8260 SIERRA	2017, 2014, 2009, 2008, 2004, 2003, 2002, 1999, 1996, 1995, 1994, 1991, 1990, 1985, 1981, 1980, 1970, 1965, 1964, 1961, 1960, 1956, 1955, 1951, 1950, 1949, 1946, 1945, 1942, 1941, 1940, 1938, 1936, 1934, 1931, 1930, 1926, 1923, 1922
8260 SIERRAAVE	2017, 2014, 2009, 2004, 1999, 1995, 1994, 1985, 1981, 1980, 1975, 1970, 1965, 1964, 1961, 1960, 1956, 1955, 1951, 1950, 1949, 1946, 1945, 1942, 1941, 1940, 1938, 1936, 1934, 1931, 1930, 1926, 1923, 1922
8260 SIERRAAVE	2008, 2003, 2002, 1996, 1995, 1991, 1990, 1985, 1981, 1980, 1975, 1970, 1965, 1964, 1961, 1960, 1956, 1955, 1951, 1950, 1949, 1946, 1945, 1942, 1941, 1940, 1938, 1936, 1934, 1931, 1930, 1926, 1923, 1922
8262 SIERRA	2017, 2014, 2009, 2008, 2004, 2003, 2002, 1999, 1996, 1995, 1994, 1991, 1990, 1985, 1981, 1980, 1970, 1965, 1964, 1961, 1960, 1956, 1955, 1951, 1950, 1949, 1946, 1945, 1942, 1941, 1940, 1938, 1936, 1934, 1931, 1930, 1926, 1923, 1922
8262 SIERRAAVE	2017, 2014, 2009, 2004, 1999, 1996, 1995, 1994, 1991, 1990, 1985, 1981, 1980, 1975, 1970, 1965, 1964, 1961, 1960, 1956, 1955, 1951, 1950, 1949, 1946, 1945, 1942, 1941, 1940, 1938, 1936, 1934, 1931, 1930, 1926, 1923, 1922
8262 SIERRAAVE	2014, 2009, 2008, 2003, 2002, 1999, 1996, 1995, 1994, 1991, 1990, 1985, 1981, 1980, 1975, 1970, 1965, 1964, 1961, 1960, 1956, 1955, 1951, 1950, 1949, 1946, 1945, 1942, 1941, 1940, 1938, 1936, 1934, 1931, 1930, 1926, 1923, 1922
8266 MANGO	2017, 2014, 2009, 2008, 2004, 2003, 2002, 1999, 1996, 1995, 1994, 1991, 1990, 1985, 1981, 1980, 1964, 1961, 1960, 1956, 1955, 1951, 1950, 1949, 1946, 1945, 1942, 1941, 1940, 1938, 1936, 1934, 1931, 1930, 1926, 1923, 1922
8266 MANGO AVE	2017, 2014, 2009, 2004, 2002, 1999, 1996, 1995, 1994, 1990, 1985, 1981, 1980, 1975, 1970, 1965, 1964, 1961, 1960, 1956, 1955, 1951, 1950, 1949, 1946, 1945, 1942, 1941, 1940, 1938, 1936, 1934, 1931, 1930, 1926, 1923, 1922
8266 MANGO AVE	2017, 2008, 2003, 2002, 1996, 1995, 1994, 1991, 1990, 1985, 1981, 1980, 1975, 1970, 1965, 1964, 1961, 1960, 1956, 1955, 1951, 1950, 1949, 1946, 1945, 1942, 1941, 1940, 1938, 1936, 1934, 1931, 1930, 1926, 1923, 1922
8266 MANGO WAY	2017, 2014, 2009, 2008, 2004, 2003, 2002, 1999, 1996, 1995, 1994, 1991, 1990, 1985, 1981, 1980, 1975, 1970, 1965, 1964, 1961, 1956, 1955, 1951, 1950, 1949, 1946, 1945, 1942, 1941, 1940, 1938, 1936, 1934, 1931, 1930, 1926, 1923, 1922

Address Researched	Address Not Identified in Research Source
8266 SIERRAAVE	2017, 2014, 2009, 2004, 1999, 1995, 1994, 1991, 1985, 1981, 1980, 1975, 1970, 1965, 1964, 1961, 1960, 1956, 1955, 1951, 1950, 1949, 1946, 1945, 1942, 1941, 1940, 1938, 1936, 1934, 1931, 1930, 1926, 1923, 1922
8266 SIERRAAVE	2008, 2003, 2002, 1996, 1995, 1991, 1990, 1985, 1981, 1980, 1975, 1970, 1965, 1964, 1961, 1960, 1956, 1955, 1951, 1950, 1949, 1946, 1945, 1942, 1941, 1940, 1938, 1936, 1934, 1931, 1930, 1926, 1923, 1922
8267 EMERALD	2017, 2014, 2009, 2008, 2004, 2003, 2002, 1999, 1996, 1995, 1994, 1991, 1990, 1985, 1981, 1980, 1965, 1964, 1961, 1960, 1956, 1951, 1950, 1949, 1946, 1945, 1942, 1941, 1940, 1938, 1936, 1934, 1931, 1930, 1926, 1923, 1922
8267 EMERALD AVE	2017, 2014, 2009, 2004, 2002, 1999, 1996, 1995, 1994, 1991, 1990, 1985, 1981, 1980, 1975, 1970, 1964, 1961, 1956, 1955, 1951, 1950, 1949, 1946, 1945, 1942, 1941, 1940, 1938, 1936, 1934, 1931, 1930, 1926, 1923, 1922
8267 EMERALD AVE	2008, 2003, 2002, 1996, 1995, 1994, 1991, 1990, 1985, 1981, 1980, 1975, 1970, 1965, 1964, 1961, 1960, 1956, 1955, 1951, 1950, 1949, 1946, 1945, 1942, 1941, 1940, 1938, 1936, 1934, 1931, 1930, 1926, 1923, 1922
8268 EMERALD AVE	2008, 2003, 2002, 1996, 1995, 1994, 1991, 1990, 1985, 1981, 1980, 1975, 1970, 1965, 1964, 1961, 1960, 1956, 1955, 1951, 1950, 1949, 1946, 1945, 1942, 1941, 1940, 1938, 1936, 1934, 1931, 1930, 1926, 1923, 1922
8268 EMERALD AVE	2017, 2014, 2009, 2004, 2002, 1999, 1996, 1995, 1994, 1985, 1981, 1980, 1975, 1970, 1964, 1961, 1956, 1955, 1951, 1950, 1949, 1946, 1945, 1942, 1941, 1940, 1938, 1936, 1934, 1931, 1930, 1926, 1923, 1922
8268 EMERLD	2017, 2014, 2009, 2008, 2004, 2003, 2002, 1999, 1996, 1995, 1994, 1991, 1990, 1985, 1981, 1980, 1975, 1965, 1964, 1961, 1960, 1956, 1955, 1951, 1950, 1949, 1946, 1945, 1942, 1941, 1940, 1938, 1936, 1934, 1931, 1930, 1926, 1923, 1922
8268 EMRLD	2017, 2014, 2009, 2008, 2004, 2003, 2002, 1999, 1996, 1995, 1994, 1991, 1990, 1985, 1981, 1980, 1975, 1970, 1965, 1964, 1961, 1960, 1956, 1951, 1950, 1949, 1946, 1945, 1942, 1941, 1940, 1938, 1936, 1934, 1931, 1930, 1926, 1923, 1922
8269 WHEELER	2017, 2014, 2009, 2008, 2004, 2003, 2002, 1999, 1996, 1995, 1994, 1991, 1990, 1985, 1981, 1980, 1975, 1970, 1965, 1964, 1961, 1956, 1955, 1951, 1950, 1949, 1946, 1945, 1942, 1941, 1940, 1938, 1936, 1934, 1931, 1930, 1926, 1923, 1922
8269 WHEELER AVE	2017, 2014, 2009, 2004, 2002, 1999, 1996, 1995, 1994, 1991, 1990, 1985, 1981, 1980, 1975, 1970, 1965, 1964, 1961, 1960, 1956, 1955, 1951, 1950, 1949, 1946, 1945, 1942, 1941, 1940, 1938, 1936, 1934, 1931, 1930, 1926, 1923, 1922
8269 WHEELER AVE	2009, 2008, 2003, 2002, 1996, 1995, 1994, 1991, 1990, 1985, 1981, 1980, 1975, 1970, 1965, 1964, 1961, 1960, 1956, 1955, 1951, 1950, 1949, 1946, 1945, 1942, 1941, 1940, 1938, 1936, 1934, 1931, 1930, 1926, 1923, 1922
8269 WHEELR	2017, 2014, 2009, 2008, 2004, 2003, 2002, 1999, 1996, 1995, 1994, 1991, 1990, 1985, 1981, 1980, 1975, 1970, 1965, 1964, 1961, 1960, 1956, 1951, 1950, 1949, 1946, 1945, 1942, 1941, 1940, 1938, 1936, 1934, 1931, 1930, 1926, 1923, 1922
8270 SIERRA	2017, 2014, 2009, 2008, 2004, 2003, 2002, 1999, 1996, 1995, 1994, 1991, 1990, 1985, 1981, 1980, 1970, 1965, 1964, 1961, 1960, 1956, 1955, 1951, 1950, 1949, 1946, 1945, 1942, 1941, 1940, 1938, 1936, 1934, 1931, 1930, 1926, 1923, 1922
8270 SIERRAAVE	2017, 2014, 2009, 2004, 1999, 1995, 1994, 1985, 1981, 1980, 1975, 1970, 1965, 1964, 1961, 1960, 1956, 1955, 1951, 1950, 1949, 1946, 1945, 1942, 1941, 1940, 1938, 1936, 1934, 1931, 1930, 1926, 1923, 1922
8270 SIERRAAVE	2008, 2003, 2002, 1999, 1996, 1995, 1991, 1990, 1985, 1981, 1980, 1975, 1970, 1965, 1964, 1961, 1960, 1956, 1955, 1951, 1950, 1949, 1946, 1945, 1942, 1941, 1940, 1938, 1936, 1934, 1931, 1930, 1926, 1923, 1922

Address Researched	Address Not Identified in Research Source
8270 SIERRA WAY	2017, 2014, 2009, 2008, 2004, 2003, 2002, 1999, 1996, 1995, 1994, 1991, 1990, 1985, 1981, 1980, 1975, 1965, 1964, 1961, 1960, 1956, 1955, 1951, 1950, 1949, 1946, 1945, 1942, 1941, 1940, 1938, 1936, 1934, 1931, 1930, 1926, 1923, 1922
8270 WHEELER	2017, 2014, 2009, 2008, 2004, 2003, 2002, 1999, 1996, 1995, 1994, 1991, 1990, 1985, 1981, 1980, 1975, 1970, 1965, 1964, 1961, 1956, 1955, 1951, 1950, 1949, 1946, 1945, 1942, 1941, 1940, 1938, 1936, 1934, 1931, 1930, 1926, 1923, 1922
8270 WHEELER AVE	2017, 2014, 2009, 2004, 2002, 1999, 1995, 1994, 1991, 1985, 1981, 1980, 1975, 1970, 1965, 1964, 1961, 1960, 1956, 1955, 1951, 1950, 1949, 1946, 1945, 1942, 1941, 1940, 1938, 1936, 1934, 1931, 1930, 1926, 1923, 1922
8270 WHEELER AVE	2014, 2008, 2003, 2002, 1996, 1995, 1991, 1990, 1985, 1981, 1980, 1975, 1970, 1965, 1964, 1961, 1960, 1956, 1955, 1951, 1950, 1949, 1946, 1945, 1942, 1941, 1940, 1938, 1936, 1934, 1931, 1930, 1926, 1923, 1922
8270 WHEELER CT	2017, 2014, 2009, 2008, 2004, 2003, 2002, 1999, 1996, 1995, 1994, 1990, 1985, 1981, 1980, 1975, 1970, 1965, 1964, 1961, 1960, 1956, 1955, 1951, 1950, 1949, 1946, 1945, 1942, 1941, 1940, 1938, 1936, 1934, 1931, 1930, 1926, 1923, 1922
8270 WHEELER ST	2017, 2014, 2009, 2008, 2004, 2003, 2002, 1999, 1996, 1995, 1994, 1991, 1990, 1985, 1981, 1980, 1975, 1970, 1965, 1961, 1960, 1956, 1955, 1951, 1950, 1949, 1946, 1945, 1942, 1941, 1940, 1938, 1936, 1934, 1931, 1930, 1926, 1923, 1922
8270 WHEELR	2017, 2014, 2009, 2008, 2004, 2003, 2002, 1999, 1996, 1995, 1994, 1991, 1990, 1985, 1981, 1980, 1970, 1965, 1964, 1961, 1960, 1956, 1951, 1950, 1949, 1946, 1945, 1942, 1941, 1940, 1938, 1936, 1934, 1931, 1930, 1926, 1923, 1922
8274 SIERRAAVE	2017, 2014, 2009, 2008, 2004, 2002, 1999, 1996, 1995, 1994, 1991, 1990, 1985, 1981, 1980, 1975, 1970, 1965, 1964, 1961, 1960, 1956, 1955, 1951, 1950, 1949, 1946, 1945, 1942, 1941, 1940, 1938, 1936, 1934, 1931, 1930, 1926, 1923, 1922
8275 SIERRA	2017, 2014, 2009, 2008, 2004, 2003, 2002, 1999, 1996, 1995, 1994, 1991, 1990, 1985, 1981, 1980, 1970, 1965, 1964, 1961, 1960, 1956, 1951, 1950, 1949, 1946, 1945, 1942, 1941, 1940, 1938, 1936, 1934, 1931, 1930, 1926, 1923, 1922
8275 SIERRAAVE	2017, 2014, 2009, 2004, 1999, 1995, 1994, 1985, 1981, 1980, 1975, 1970, 1964, 1961, 1956, 1955, 1951, 1950, 1949, 1946, 1945, 1942, 1941, 1940, 1938, 1936, 1934, 1931, 1930, 1926, 1923, 1922
8275 SIERRAAVE	2008, 2003, 2002, 1996, 1995, 1991, 1990, 1985, 1981, 1980, 1975, 1970, 1965, 1964, 1961, 1960, 1956, 1955, 1951, 1950, 1949, 1946, 1945, 1942, 1941, 1940, 1938, 1936, 1934, 1931, 1930, 1926, 1923, 1922
8275 SIERRAAVE S	2017, 2014, 2009, 2008, 2004, 2003, 1999, 1996, 1995, 1994, 1991, 1990, 1985, 1981, 1980, 1975, 1970, 1965, 1964, 1961, 1960, 1956, 1955, 1951, 1950, 1949, 1946, 1945, 1942, 1941, 1940, 1938, 1936, 1934, 1931, 1930, 1926, 1923, 1922
8275 SIERRA WAY	2017, 2014, 2009, 2008, 2004, 2003, 2002, 1999, 1996, 1995, 1994, 1991, 1990, 1985, 1981, 1980, 1975, 1965, 1964, 1961, 1960, 1956, 1955, 1951, 1950, 1949, 1946, 1945, 1942, 1941, 1940, 1938, 1936, 1934, 1931, 1930, 1926, 1923, 1922
8278 SIERRA	2017, 2014, 2009, 2008, 2004, 2003, 2002, 1999, 1996, 1995, 1994, 1991, 1990, 1985, 1981, 1980, 1975, 1970, 1965, 1964, 1961, 1960, 1956, 1951, 1950, 1949, 1946, 1945, 1942, 1941, 1940, 1938, 1936, 1934, 1931, 1930, 1926, 1923, 1922
8278 SIERRAAVE	2017, 2014, 2009, 2008, 2004, 2002, 1999, 1996, 1995, 1994, 1991, 1990, 1985, 1981, 1980, 1970, 1965, 1964, 1961, 1956, 1955, 1951, 1950, 1949, 1946, 1945, 1942, 1941, 1940, 1938, 1936, 1934, 1931, 1930, 1926, 1923, 1922
8280 EMERALD	2017, 2014, 2009, 2008, 2004, 2003, 2002, 1999, 1996, 1995, 1994, 1991, 1990, 1985, 1981, 1980, 1975, 1970, 1965, 1964, 1961, 1960, 1956, 1951, 1950, 1949, 1946, 1945, 1942, 1941, 1940, 1938, 1936, 1934, 1931, 1930, 1926, 1923, 1922

Address Researched	Address Not Identified in Research Source
8280 EMERALD AVE	2017, 2014, 2009, 2004, 1999, 1996, 1995, 1994, 1991, 1990, 1985, 1981, 1980, 1975, 1970, 1964, 1961, 1956, 1955, 1951, 1950, 1949, 1946, 1945, 1942, 1941, 1940, 1938, 1936, 1934, 1931, 1930, 1926, 1923, 1922
8280 EMERALD AVE	2008, 2003, 2002, 1996, 1995, 1991, 1990, 1985, 1981, 1980, 1975, 1970, 1965, 1964, 1961, 1960, 1956, 1955, 1951, 1950, 1949, 1946, 1945, 1942, 1941, 1940, 1938, 1936, 1934, 1931, 1930, 1926, 1923, 1922
8280 MANGO	2017, 2014, 2009, 2008, 2004, 2003, 2002, 1999, 1996, 1995, 1994, 1991, 1990, 1985, 1981, 1980, 1965, 1964, 1961, 1960, 1956, 1955, 1951, 1950, 1949, 1946, 1945, 1942, 1941, 1940, 1938, 1936, 1934, 1931, 1930, 1926, 1923, 1922
8280 MANGO AVE	2017, 2014, 2009, 2004, 1999, 1995, 1994, 1991, 1990, 1985, 1981, 1980, 1975, 1970, 1965, 1964, 1961, 1960, 1956, 1955, 1951, 1950, 1949, 1946, 1945, 1942, 1941, 1940, 1938, 1936, 1934, 1931, 1930, 1926, 1923, 1922
8280 MANGO AVE	2008, 2003, 2002, 1996, 1995, 1991, 1990, 1985, 1981, 1980, 1975, 1970, 1965, 1964, 1961, 1960, 1956, 1955, 1951, 1950, 1949, 1946, 1945, 1942, 1941, 1940, 1938, 1936, 1934, 1931, 1930, 1926, 1923, 1922
8280 MANGO ST	2017, 2014, 2009, 2008, 2004, 2003, 2002, 1999, 1996, 1995, 1994, 1990, 1985, 1981, 1980, 1975, 1970, 1965, 1964, 1961, 1960, 1956, 1955, 1951, 1950, 1949, 1946, 1945, 1942, 1941, 1940, 1938, 1936, 1934, 1931, 1930, 1926, 1923, 1922
8280 MANGO WAY	2017, 2014, 2009, 2008, 2004, 2003, 2002, 1999, 1996, 1995, 1994, 1991, 1990, 1985, 1981, 1980, 1975, 1970, 1965, 1964, 1961, 1956, 1955, 1951, 1950, 1949, 1946, 1945, 1942, 1941, 1940, 1938, 1936, 1934, 1931, 1930, 1926, 1923, 1922
8281 EMERALD	2017, 2014, 2009, 2008, 2004, 2003, 2002, 1999, 1996, 1995, 1994, 1991, 1990, 1985, 1981, 1980, 1975, 1965, 1964, 1961, 1960, 1956, 1955, 1951, 1950, 1949, 1946, 1945, 1942, 1941, 1940, 1938, 1936, 1934, 1931, 1930, 1926, 1923, 1922
8281 EMERALD AVE	2017, 2014, 2009, 2004, 2002, 1999, 1995, 1994, 1985, 1981, 1980, 1975, 1970, 1964, 1961, 1956, 1955, 1951, 1950, 1949, 1946, 1945, 1942, 1941, 1940, 1938, 1936, 1934, 1931, 1930, 1926, 1923, 1922
8281 EMERALD AVE	2009, 2008, 2004, 2003, 2002, 1999, 1996, 1995, 1991, 1990, 1985, 1981, 1980, 1975, 1970, 1965, 1964, 1961, 1960, 1956, 1955, 1951, 1950, 1949, 1946, 1945, 1942, 1941, 1940, 1938, 1936, 1934, 1931, 1930, 1926, 1923, 1922
8282 SIERRA	2017, 2014, 2009, 2008, 2004, 2003, 2002, 1999, 1996, 1995, 1994, 1991, 1990, 1985, 1981, 1980, 1970, 1965, 1964, 1961, 1960, 1956, 1955, 1951, 1950, 1949, 1946, 1945, 1942, 1941, 1940, 1938, 1936, 1934, 1931, 1930, 1926, 1923, 1922
8282 SIERRAAVE	2017, 2014, 2009, 2004, 2002, 1999, 1995, 1994, 1991, 1985, 1981, 1980, 1975, 1970, 1965, 1964, 1961, 1960, 1956, 1955, 1951, 1950, 1949, 1946, 1945, 1942, 1941, 1940, 1938, 1936, 1934, 1931, 1930, 1926, 1923, 1922
8282 SIERRAAVE	2008, 2003, 2002, 1999, 1996, 1995, 1991, 1990, 1985, 1981, 1980, 1975, 1970, 1965, 1964, 1961, 1960, 1956, 1955, 1951, 1950, 1949, 1946, 1945, 1942, 1941, 1940, 1938, 1936, 1934, 1931, 1930, 1926, 1923, 1922
8284 WHEELER	2017, 2014, 2009, 2008, 2004, 2003, 2002, 1999, 1996, 1995, 1994, 1991, 1990, 1985, 1981, 1980, 1975, 1970, 1965, 1964, 1961, 1956, 1955, 1951, 1950, 1949, 1946, 1945, 1942, 1941, 1940, 1938, 1936, 1934, 1931, 1930, 1926, 1923, 1922
8284 WHEELER AVE	2017, 2014, 2009, 2004, 2002, 1999, 1996, 1995, 1994, 1991, 1990, 1985, 1981, 1980, 1975, 1970, 1964, 1961, 1960, 1956, 1955, 1951, 1950, 1949, 1946, 1945, 1942, 1941, 1940, 1938, 1936, 1934, 1931, 1930, 1926, 1923, 1922
8284 WHEELER AVE	2008, 2003, 2002, 1996, 1995, 1994, 1991, 1990, 1985, 1981, 1980, 1975, 1970, 1965, 1964, 1961, 1960, 1956, 1955, 1951, 1950, 1949, 1946, 1945, 1942, 1941, 1940, 1938, 1936, 1934, 1931, 1930, 1926, 1923, 1922

Address Researched	Address Not Identified in Research Source
8284 WHEELR	2017, 2014, 2009, 2008, 2004, 2003, 2002, 1999, 1996, 1995, 1994, 1991, 1990, 1985, 1981, 1980, 1975, 1970, 1965, 1964, 1961, 1960, 1956, 1951, 1950, 1949, 1946, 1945, 1942, 1941, 1940, 1938, 1936, 1934, 1931, 1930, 1926, 1923, 1922
8285 SIERRA	2017, 2014, 2009, 2008, 2004, 2003, 2002, 1999, 1996, 1995, 1994, 1991, 1990, 1985, 1981, 1980, 1970, 1965, 1964, 1961, 1960, 1956, 1955, 1951, 1950, 1949, 1946, 1945, 1942, 1941, 1940, 1938, 1936, 1934, 1931, 1930, 1926, 1923, 1922
8285 SIERRAAVE	2017, 2014, 2009, 2004, 1999, 1995, 1994, 1985, 1981, 1980, 1975, 1970, 1964, 1961, 1960, 1956, 1955, 1951, 1950, 1949, 1946, 1945, 1942, 1941, 1940, 1938, 1936, 1934, 1931, 1930, 1926, 1923, 1922
8285 SIERRAAVE	2008, 2003, 2002, 1996, 1995, 1991, 1990, 1985, 1981, 1980, 1975, 1970, 1965, 1964, 1961, 1960, 1956, 1955, 1951, 1950, 1949, 1946, 1945, 1942, 1941, 1940, 1938, 1936, 1934, 1931, 1930, 1926, 1923, 1922
8285 SIERRA WAY	2017, 2014, 2009, 2008, 2004, 2003, 2002, 1999, 1996, 1995, 1994, 1991, 1990, 1985, 1981, 1980, 1975, 1965, 1964, 1961, 1960, 1956, 1955, 1951, 1950, 1949, 1946, 1945, 1942, 1941, 1940, 1938, 1936, 1934, 1931, 1930, 1926, 1923, 1922
8285 WHEELER	2017, 2014, 2009, 2008, 2004, 2003, 2002, 1999, 1996, 1995, 1994, 1991, 1990, 1985, 1981, 1980, 1975, 1970, 1965, 1964, 1961, 1956, 1955, 1951, 1950, 1949, 1946, 1945, 1942, 1941, 1940, 1938, 1936, 1934, 1931, 1930, 1926, 1923, 1922
8285 WHEELER AVE	2017, 2014, 2009, 2004, 2002, 1999, 1996, 1995, 1994, 1991, 1990, 1985, 1981, 1980, 1975, 1970, 1964, 1961, 1960, 1956, 1955, 1951, 1950, 1949, 1946, 1945, 1942, 1941, 1940, 1938, 1936, 1934, 1931, 1930, 1926, 1923, 1922
8285 WHEELER AVE	2008, 2003, 2002, 1996, 1995, 1994, 1991, 1990, 1985, 1981, 1980, 1975, 1970, 1965, 1964, 1961, 1960, 1956, 1955, 1951, 1950, 1949, 1946, 1945, 1942, 1941, 1940, 1938, 1936, 1934, 1931, 1930, 1926, 1923, 1922
8285 WHEELR	2017, 2014, 2009, 2008, 2004, 2003, 2002, 1999, 1996, 1995, 1994, 1991, 1990, 1985, 1981, 1980, 1975, 1970, 1965, 1964, 1961, 1960, 1956, 1951, 1950, 1949, 1946, 1945, 1942, 1941, 1940, 1938, 1936, 1934, 1931, 1930, 1926, 1923, 1922
8290 EMERALD AVE	2008, 2003, 2002, 1999, 1996, 1995, 1994, 1991, 1990, 1985, 1981, 1980, 1975, 1970, 1965, 1964, 1961, 1960, 1956, 1955, 1951, 1950, 1949, 1946, 1945, 1942, 1941, 1940, 1938, 1936, 1934, 1931, 1930, 1926, 1923, 1922
8291 MANGO AVE	2008, 2003, 2002, 1996, 1995, 1994, 1991, 1990, 1985, 1981, 1980, 1975, 1970, 1965, 1964, 1961, 1960, 1956, 1955, 1951, 1950, 1949, 1946, 1945, 1942, 1941, 1940, 1938, 1936, 1934, 1931, 1930, 1926, 1923, 1922
8292 EMERALD AVE	2017, 2008, 2003, 2002, 1996, 1995, 1994, 1991, 1990, 1985, 1981, 1980, 1975, 1970, 1965, 1964, 1961, 1960, 1956, 1955, 1951, 1950, 1949, 1946, 1945, 1942, 1941, 1940, 1938, 1936, 1934, 1931, 1930, 1926, 1923, 1922
8292 EMERALD AVE	2017, 2014, 2009, 2004, 2002, 1999, 1996, 1995, 1994, 1991, 1990, 1985, 1981, 1980, 1975, 1970, 1965, 1964, 1961, 1960, 1956, 1955, 1951, 1950, 1949, 1946, 1945, 1942, 1941, 1940, 1938, 1936, 1934, 1931, 1930, 1926, 1923, 1922
8296 MANGO	2017, 2014, 2009, 2008, 2004, 2003, 2002, 1999, 1996, 1995, 1994, 1991, 1990, 1985, 1981, 1980, 1975, 1965, 1964, 1961, 1960, 1956, 1951, 1950, 1949, 1946, 1945, 1942, 1941, 1940, 1938, 1936, 1934, 1931, 1930, 1926, 1923, 1922
8296 MANGO AVE	2017, 2014, 2009, 2004, 1999, 1996, 1995, 1994, 1985, 1981, 1980, 1975, 1970, 1964, 1961, 1960, 1956, 1955, 1951, 1950, 1949, 1946, 1945, 1942, 1941, 1940, 1938, 1936, 1934, 1931, 1930, 1926, 1923, 1922
8296 MANGO AVE	2008, 2003, 2002, 1996, 1995, 1991, 1990, 1985, 1981, 1980, 1975, 1970, 1965, 1964, 1961, 1960, 1956, 1955, 1951, 1950, 1949, 1946, 1945, 1942, 1941, 1940, 1938, 1936, 1934, 1931, 1930, 1926, 1923, 1922

Address Researched	Address Not Identified in Research Source
8296 MANGO WAY	2017, 2014, 2009, 2008, 2004, 2003, 2002, 1999, 1996, 1995, 1994, 1991, 1990, 1985, 1981, 1980, 1975, 1970, 1965, 1964, 1961, 1956, 1955, 1951, 1950, 1949, 1946, 1945, 1942, 1941, 1940, 1938, 1936, 1934, 1931, 1930, 1926, 1923, 1922
8297 SIERRAAVE	2017, 2014, 2009, 2008, 2004, 2002, 1999, 1996, 1995, 1994, 1991, 1990, 1985, 1981, 1980, 1975, 1970, 1965, 1964, 1961, 1960, 1956, 1955, 1951, 1950, 1949, 1946, 1945, 1942, 1941, 1940, 1938, 1936, 1934, 1931, 1930, 1926, 1923, 1922
8300 SIERRAAVE	2017, 2014, 2009, 2008, 2004, 2003, 2002, 1996, 1995, 1994, 1991, 1990, 1985, 1981, 1980, 1975, 1970, 1965, 1964, 1961, 1960, 1956, 1955, 1951, 1950, 1949, 1946, 1945, 1942, 1941, 1940, 1938, 1936, 1934, 1931, 1930, 1926, 1923, 1922
8309 EMERALD AVE	2017, 2014, 2009, 2008, 2004, 1999, 1996, 1995, 1994, 1991, 1985, 1981, 1980, 1975, 1970, 1965, 1964, 1961, 1960, 1956, 1955, 1951, 1950, 1949, 1946, 1945, 1942, 1941, 1940, 1938, 1936, 1934, 1931, 1930, 1926, 1923, 1922
8309 EMERALD AVE	2008, 2003, 2002, 1996, 1995, 1994, 1991, 1990, 1985, 1981, 1980, 1975, 1970, 1965, 1964, 1961, 1960, 1956, 1955, 1951, 1950, 1949, 1946, 1945, 1942, 1941, 1940, 1938, 1936, 1934, 1931, 1930, 1926, 1923, 1922
8314 MANGO	2017, 2014, 2009, 2008, 2004, 2003, 2002, 1999, 1996, 1995, 1994, 1991, 1990, 1985, 1981, 1980, 1975, 1965, 1964, 1961, 1960, 1956, 1951, 1950, 1949, 1946, 1945, 1942, 1941, 1940, 1938, 1936, 1934, 1931, 1930, 1926, 1923, 1922
8314 MANGO AVE	2017, 2014, 2009, 2004, 2002, 1999, 1996, 1995, 1994, 1991, 1990, 1985, 1981, 1980, 1975, 1970, 1965, 1964, 1961, 1960, 1956, 1955, 1951, 1950, 1949, 1946, 1945, 1942, 1941, 1940, 1938, 1936, 1934, 1931, 1930, 1926, 1923, 1922
8314 MANGO AVE	2008, 2003, 2002, 1999, 1996, 1995, 1994, 1991, 1990, 1985, 1981, 1980, 1975, 1970, 1965, 1964, 1961, 1960, 1956, 1955, 1951, 1950, 1949, 1946, 1945, 1942, 1941, 1940, 1938, 1936, 1934, 1931, 1930, 1926, 1923, 1922
8314 MANGO WAY	2017, 2014, 2009, 2008, 2004, 2003, 2002, 1999, 1996, 1995, 1994, 1991, 1990, 1985, 1981, 1980, 1975, 1970, 1965, 1964, 1961, 1956, 1955, 1951, 1950, 1949, 1946, 1945, 1942, 1941, 1940, 1938, 1936, 1934, 1931, 1930, 1926, 1923, 1922
8315 EMERALD	2017, 2014, 2009, 2008, 2004, 2003, 2002, 1999, 1996, 1995, 1994, 1991, 1990, 1985, 1981, 1980, 1975, 1970, 1965, 1964, 1961, 1960, 1956, 1951, 1950, 1949, 1946, 1945, 1942, 1941, 1940, 1938, 1936, 1934, 1931, 1930, 1926, 1923, 1922
8315 EMERALD AVE	2017, 2014, 2009, 2004, 2002, 1999, 1996, 1995, 1994, 1991, 1990, 1985, 1981, 1980, 1975, 1970, 1964, 1961, 1956, 1955, 1951, 1950, 1949, 1946, 1945, 1942, 1941, 1940, 1938, 1936, 1934, 1931, 1930, 1926, 1923, 1922
8315 EMERALD AVE	2017, 2008, 2003, 2002, 1996, 1995, 1994, 1991, 1990, 1985, 1981, 1980, 1975, 1970, 1965, 1964, 1961, 1960, 1956, 1955, 1951, 1950, 1949, 1946, 1945, 1942, 1941, 1940, 1938, 1936, 1934, 1931, 1930, 1926, 1923, 1922
8315 EMERLD	2017, 2014, 2009, 2008, 2004, 2003, 2002, 1999, 1996, 1995, 1994, 1991, 1990, 1985, 1981, 1980, 1975, 1965, 1964, 1961, 1960, 1956, 1955, 1951, 1950, 1949, 1946, 1945, 1942, 1941, 1940, 1938, 1936, 1934, 1931, 1930, 1926, 1923, 1922
8316 SIERRAAVE	2008, 2003, 2002, 1996, 1995, 1991, 1990, 1985, 1981, 1980, 1975, 1970, 1965, 1964, 1961, 1960, 1956, 1955, 1951, 1950, 1949, 1946, 1945, 1942, 1941, 1940, 1938, 1936, 1934, 1931, 1930, 1926, 1923, 1922
8320 EMERALD AVE	2017, 2014, 2009, 2008, 2004, 2003, 2002, 1996, 1995, 1994, 1991, 1990, 1985, 1981, 1980, 1975, 1970, 1965, 1964, 1961, 1960, 1956, 1955, 1951, 1950, 1949, 1946, 1945, 1942, 1941, 1940, 1938, 1936, 1934, 1931, 1930, 1926, 1923, 1922
8322 MANGO	2017, 2014, 2009, 2008, 2004, 2003, 2002, 1999, 1996, 1995, 1994, 1991, 1990, 1985, 1981, 1980, 1965, 1964, 1961, 1960, 1956, 1955, 1951, 1950, 1949, 1946, 1945, 1942, 1941, 1940, 1938, 1936, 1934, 1931, 1930, 1926, 1923, 1922

Address Researched	Address Not Identified in Research Source
8322 MANGO AVE	2017, 2014, 2009, 2004, 1999, 1995, 1994, 1991, 1985, 1981, 1980, 1975, 1970, 1965, 1964, 1961, 1960, 1956, 1955, 1951, 1950, 1949, 1946, 1945, 1942, 1941, 1940, 1938, 1936, 1934, 1931, 1930, 1926, 1923, 1922
8322 MANGO AVE	2008, 2003, 2002, 1996, 1995, 1991, 1990, 1985, 1981, 1980, 1975, 1970, 1965, 1964, 1961, 1960, 1956, 1955, 1951, 1950, 1949, 1946, 1945, 1942, 1941, 1940, 1938, 1936, 1934, 1931, 1930, 1926, 1923, 1922
8323 EMERALD	2017, 2014, 2009, 2008, 2004, 2003, 2002, 1999, 1996, 1995, 1994, 1991, 1990, 1985, 1981, 1980, 1975, 1970, 1965, 1964, 1961, 1960, 1956, 1951, 1950, 1949, 1946, 1945, 1942, 1941, 1940, 1938, 1936, 1934, 1931, 1930, 1926, 1923, 1922
8323 EMERALD AVE	2017, 2014, 2009, 2004, 1999, 1996, 1995, 1994, 1991, 1990, 1985, 1981, 1980, 1975, 1970, 1964, 1961, 1956, 1955, 1951, 1950, 1949, 1946, 1945, 1942, 1941, 1940, 1938, 1936, 1934, 1931, 1930, 1926, 1923, 1922
8323 EMERALD AVE	2008, 2003, 2002, 1996, 1995, 1994, 1991, 1990, 1985, 1981, 1980, 1975, 1970, 1965, 1964, 1961, 1960, 1956, 1955, 1951, 1950, 1949, 1946, 1945, 1942, 1941, 1940, 1938, 1936, 1934, 1931, 1930, 1926, 1923, 1922
8333 EMERALD	2017, 2014, 2009, 2008, 2004, 2003, 2002, 1999, 1996, 1995, 1994, 1991, 1990, 1985, 1981, 1980, 1970, 1965, 1964, 1961, 1960, 1956, 1951, 1950, 1949, 1946, 1945, 1942, 1941, 1940, 1938, 1936, 1934, 1931, 1930, 1926, 1923, 1922
8333 EMERALD AVE	2017, 2014, 2009, 2004, 2002, 1999, 1996, 1995, 1994, 1991, 1990, 1985, 1981, 1980, 1975, 1970, 1964, 1961, 1956, 1955, 1951, 1950, 1949, 1946, 1945, 1942, 1941, 1940, 1938, 1936, 1934, 1931, 1930, 1926, 1923, 1922
8333 EMERALD AVE	2008, 2003, 2002, 1996, 1995, 1994, 1991, 1990, 1985, 1981, 1980, 1975, 1970, 1965, 1964, 1961, 1960, 1956, 1955, 1951, 1950, 1949, 1946, 1945, 1942, 1941, 1940, 1938, 1936, 1934, 1931, 1930, 1926, 1923, 1922
8333 EMERLD	2017, 2014, 2009, 2008, 2004, 2003, 2002, 1999, 1996, 1995, 1994, 1991, 1990, 1985, 1981, 1980, 1975, 1965, 1964, 1961, 1960, 1956, 1955, 1951, 1950, 1949, 1946, 1945, 1942, 1941, 1940, 1938, 1936, 1934, 1931, 1930, 1926, 1923, 1922
8334 E MERALD AVE	2017, 2014, 2009, 2008, 2004, 2003, 2002, 1999, 1996, 1995, 1994, 1991, 1990, 1985, 1981, 1980, 1970, 1965, 1964, 1961, 1960, 1956, 1955, 1951, 1950, 1949, 1946, 1945, 1942, 1941, 1940, 1938, 1936, 1934, 1931, 1930, 1926, 1923, 1922
8334 EMERALD	2017, 2014, 2009, 2008, 2004, 2003, 2002, 1999, 1996, 1995, 1994, 1991, 1990, 1985, 1981, 1980, 1970, 1965, 1964, 1961, 1960, 1956, 1955, 1951, 1950, 1949, 1946, 1945, 1942, 1941, 1940, 1938, 1936, 1934, 1931, 1930, 1926, 1923, 1922
8334 EMERALD AVE	2017, 2014, 2009, 2008, 2004, 2003, 2002, 1996, 1995, 1991, 1990, 1985, 1981, 1980, 1975, 1970, 1965, 1964, 1961, 1960, 1956, 1955, 1951, 1950, 1949, 1946, 1945, 1942, 1941, 1940, 1938, 1936, 1934, 1931, 1930, 1926, 1923, 1922
8334 EMERALD AVE	2017, 2014, 2009, 2004, 1999, 1995, 1994, 1991, 1985, 1981, 1980, 1975, 1970, 1965, 1964, 1961, 1960, 1956, 1955, 1951, 1950, 1949, 1946, 1945, 1942, 1941, 1940, 1938, 1936, 1934, 1931, 1930, 1926, 1923, 1922
8336 MANGO	2017, 2014, 2009, 2008, 2004, 2003, 2002, 1999, 1996, 1995, 1994, 1991, 1990, 1985, 1981, 1980, 1975, 1970, 1965, 1964, 1961, 1960, 1956, 1951, 1950, 1949, 1946, 1945, 1942, 1941, 1940, 1938, 1936, 1934, 1931, 1930, 1926, 1923, 1922
8336 MANGO AVE	2017, 2014, 2009, 2004, 2002, 1999, 1996, 1995, 1994, 1985, 1981, 1980, 1975, 1970, 1964, 1961, 1960, 1956, 1955, 1951, 1950, 1949, 1946, 1945, 1942, 1941, 1940, 1938, 1936, 1934, 1931, 1930, 1926, 1923, 1922
8336 MANGO AVE	2014, 2009, 2008, 2004, 2003, 2002, 1996, 1995, 1991, 1990, 1985, 1981, 1980, 1975, 1970, 1965, 1964, 1961, 1960, 1956, 1955, 1951, 1950, 1949, 1946, 1945, 1942, 1941, 1940, 1938, 1936, 1934, 1931, 1930, 1926, 1923, 1922

Address Researched	Address Not Identified in Research Source
8338 MANGO	2017, 2014, 2009, 2008, 2004, 2003, 2002, 1999, 1996, 1995, 1994, 1991, 1990, 1985, 1981, 1980, 1975, 1965, 1964, 1961, 1960, 1956, 1955, 1951, 1950, 1949, 1946, 1945, 1942, 1941, 1940, 1938, 1936, 1934, 1931, 1930, 1926, 1923, 1922
8338 MANGO AVE	2017, 2014, 2009, 2004, 1999, 1996, 1995, 1994, 1991, 1990, 1985, 1981, 1980, 1975, 1970, 1965, 1964, 1961, 1960, 1956, 1955, 1951, 1950, 1949, 1946, 1945, 1942, 1941, 1940, 1938, 1936, 1934, 1931, 1930, 1926, 1923, 1922
8338 MANGO AVE	2008, 2003, 2002, 1996, 1995, 1994, 1991, 1990, 1985, 1981, 1980, 1975, 1970, 1965, 1964, 1961, 1960, 1956, 1955, 1951, 1950, 1949, 1946, 1945, 1942, 1941, 1940, 1938, 1936, 1934, 1931, 1930, 1926, 1923, 1922
8339 EMERALD	2017, 2014, 2009, 2008, 2004, 2003, 2002, 1999, 1996, 1995, 1994, 1991, 1990, 1985, 1981, 1980, 1965, 1964, 1961, 1960, 1956, 1951, 1950, 1949, 1946, 1945, 1942, 1941, 1940, 1938, 1936, 1934, 1931, 1930, 1926, 1923, 1922
8339 EMERALD AVE	2017, 2014, 2009, 2004, 2002, 1999, 1996, 1995, 1994, 1985, 1981, 1980, 1975, 1970, 1964, 1961, 1956, 1955, 1951, 1950, 1949, 1946, 1945, 1942, 1941, 1940, 1938, 1936, 1934, 1931, 1930, 1926, 1923, 1922
8339 EMERALD AVE	2009, 2008, 2003, 2002, 1996, 1995, 1991, 1990, 1985, 1981, 1980, 1975, 1970, 1965, 1964, 1961, 1960, 1956, 1955, 1951, 1950, 1949, 1946, 1945, 1942, 1941, 1940, 1938, 1936, 1934, 1931, 1930, 1926, 1923, 1922
8339 MANGO AVE	2008, 2004, 2003, 2002, 1996, 1995, 1994, 1991, 1990, 1985, 1981, 1980, 1975, 1970, 1965, 1964, 1961, 1960, 1956, 1955, 1951, 1950, 1949, 1946, 1945, 1942, 1941, 1940, 1938, 1936, 1934, 1931, 1930, 1926, 1923, 1922
8341 MANGO AVE	2008, 2003, 2002, 1996, 1995, 1991, 1990, 1985, 1981, 1980, 1975, 1970, 1965, 1964, 1961, 1960, 1956, 1955, 1951, 1950, 1949, 1946, 1945, 1942, 1941, 1940, 1938, 1936, 1934, 1931, 1930, 1926, 1923, 1922
8343 MANGO AVE	2008, 2004, 2003, 2002, 1996, 1995, 1994, 1991, 1990, 1985, 1981, 1980, 1975, 1970, 1965, 1964, 1961, 1960, 1956, 1955, 1951, 1950, 1949, 1946, 1945, 1942, 1941, 1940, 1938, 1936, 1934, 1931, 1930, 1926, 1923, 1922
8347 EMERALD	2017, 2014, 2009, 2008, 2004, 2003, 2002, 1999, 1996, 1995, 1994, 1991, 1990, 1985, 1981, 1980, 1970, 1965, 1964, 1961, 1960, 1956, 1951, 1950, 1949, 1946, 1945, 1942, 1941, 1940, 1938, 1936, 1934, 1931, 1930, 1926, 1923, 1922
8347 EMERALD AVE	2017, 2014, 2009, 2004, 2002, 1999, 1996, 1995, 1994, 1991, 1985, 1981, 1980, 1975, 1970, 1964, 1961, 1956, 1955, 1951, 1950, 1949, 1946, 1945, 1942, 1941, 1940, 1938, 1936, 1934, 1931, 1930, 1926, 1923, 1922
8347 EMERALD AVE	2008, 2003, 2002, 1996, 1995, 1991, 1990, 1985, 1981, 1980, 1975, 1970, 1965, 1964, 1961, 1960, 1956, 1955, 1951, 1950, 1949, 1946, 1945, 1942, 1941, 1940, 1938, 1936, 1934, 1931, 1930, 1926, 1923, 1922
8347 EMERLD	2017, 2014, 2009, 2008, 2004, 2003, 2002, 1999, 1996, 1995, 1994, 1991, 1990, 1985, 1981, 1980, 1975, 1965, 1964, 1961, 1960, 1956, 1955, 1951, 1950, 1949, 1946, 1945, 1942, 1941, 1940, 1938, 1936, 1934, 1931, 1930, 1926, 1923, 1922
8350 MANGO	2017, 2014, 2009, 2008, 2004, 2003, 2002, 1999, 1996, 1995, 1994, 1991, 1990, 1985, 1981, 1980, 1965, 1964, 1961, 1960, 1956, 1951, 1950, 1949, 1946, 1945, 1942, 1941, 1940, 1938, 1936, 1934, 1931, 1930, 1926, 1923, 1922
8350 MANGO AVE	2017, 2014, 2009, 2004, 1999, 1995, 1994, 1991, 1985, 1981, 1980, 1975, 1970, 1964, 1961, 1960, 1956, 1955, 1951, 1950, 1949, 1946, 1945, 1942, 1941, 1940, 1938, 1936, 1934, 1931, 1930, 1926, 1923, 1922
8350 MANGO AVE	2008, 2003, 2002, 1996, 1995, 1991, 1990, 1985, 1981, 1980, 1975, 1970, 1965, 1964, 1961, 1960, 1956, 1955, 1951, 1950, 1949, 1946, 1945, 1942, 1941, 1940, 1938, 1936, 1934, 1931, 1930, 1926, 1923, 1922

Address Researched	Address Not Identified in Research Source
8350 MANGO ST	2017, 2014, 2009, 2008, 2004, 2003, 2002, 1999, 1996, 1995, 1994, 1990, 1985, 1981, 1980, 1975, 1970, 1965, 1964, 1961, 1960, 1956, 1955, 1951, 1950, 1949, 1946, 1945, 1942, 1941, 1940, 1938, 1936, 1934, 1931, 1930, 1926, 1923, 1922
8350 MANGO WAY	2017, 2014, 2009, 2008, 2004, 2003, 2002, 1999, 1996, 1995, 1994, 1991, 1990, 1985, 1981, 1980, 1975, 1970, 1965, 1964, 1961, 1956, 1955, 1951, 1950, 1949, 1946, 1945, 1942, 1941, 1940, 1938, 1936, 1934, 1931, 1930, 1926, 1923, 1922
8352 SIERRAAVE	2017, 2014, 2008, 2004, 2003, 2002, 1999, 1996, 1995, 1994, 1991, 1990, 1985, 1981, 1980, 1975, 1970, 1965, 1964, 1961, 1960, 1956, 1955, 1951, 1950, 1949, 1946, 1945, 1942, 1941, 1940, 1938, 1936, 1934, 1931, 1930, 1926, 1923, 1922
8353 SIERRAAVE	2008, 2003, 2002, 1996, 1995, 1991, 1990, 1985, 1981, 1980, 1975, 1970, 1965, 1964, 1961, 1960, 1956, 1955, 1951, 1950, 1949, 1946, 1945, 1942, 1941, 1940, 1938, 1936, 1934, 1931, 1930, 1926, 1923, 1922
8355 EMERALD	2017, 2014, 2009, 2008, 2004, 2003, 2002, 1999, 1996, 1995, 1994, 1991, 1990, 1985, 1981, 1980, 1975, 1970, 1964, 1961, 1960, 1956, 1955, 1951, 1950, 1949, 1946, 1945, 1942, 1941, 1940, 1938, 1936, 1934, 1931, 1930, 1926, 1923, 1922
8355 EMERALD AVE	2017, 2014, 2009, 2004, 2002, 1999, 1995, 1994, 1991, 1990, 1985, 1981, 1980, 1975, 1970, 1965, 1964, 1961, 1956, 1955, 1951, 1950, 1949, 1946, 1945, 1942, 1941, 1940, 1938, 1936, 1934, 1931, 1930, 1926, 1923, 1922
8355 EMERALD AVE	2008, 2003, 2002, 1996, 1995, 1991, 1990, 1985, 1981, 1980, 1975, 1970, 1965, 1964, 1961, 1960, 1956, 1955, 1951, 1950, 1949, 1946, 1945, 1942, 1941, 1940, 1938, 1936, 1934, 1931, 1930, 1926, 1923, 1922
8355 EMRLD	2017, 2014, 2009, 2008, 2004, 2003, 2002, 1999, 1996, 1995, 1994, 1991, 1990, 1985, 1981, 1980, 1975, 1970, 1965, 1964, 1961, 1960, 1956, 1951, 1950, 1949, 1946, 1945, 1942, 1941, 1940, 1938, 1936, 1934, 1931, 1930, 1926, 1923, 1922
8357 EMERALD AVE	2017, 2014, 2009, 2008, 2004, 2003, 2002, 1996, 1995, 1994, 1991, 1990, 1985, 1981, 1980, 1975, 1970, 1965, 1964, 1961, 1960, 1956, 1955, 1951, 1950, 1949, 1946, 1945, 1942, 1941, 1940, 1938, 1936, 1934, 1931, 1930, 1926, 1923, 1922
8360 MANGO	2017, 2014, 2009, 2008, 2004, 2003, 2002, 1999, 1996, 1995, 1994, 1991, 1990, 1985, 1981, 1980, 1975, 1965, 1964, 1961, 1960, 1956, 1951, 1950, 1949, 1946, 1945, 1942, 1941, 1940, 1938, 1936, 1934, 1931, 1930, 1926, 1923, 1922
8360 MANGO AVE	2017, 2014, 2009, 2004, 2002, 1999, 1995, 1994, 1985, 1981, 1980, 1975, 1970, 1965, 1964, 1961, 1960, 1956, 1955, 1951, 1950, 1949, 1946, 1945, 1942, 1941, 1940, 1938, 1936, 1934, 1931, 1930, 1926, 1923, 1922
8360 MANGO DR	2017, 2014, 2009, 2008, 2004, 2003, 2002, 1999, 1996, 1995, 1994, 1991, 1990, 1985, 1981, 1980, 1975, 1970, 1964, 1961, 1960, 1956, 1955, 1951, 1950, 1949, 1946, 1945, 1942, 1941, 1940, 1938, 1936, 1934, 1931, 1930, 1926, 1923, 1922
8360 MANGO WAY	2017, 2014, 2009, 2008, 2004, 2003, 2002, 1999, 1996, 1995, 1994, 1991, 1990, 1985, 1981, 1980, 1975, 1970, 1965, 1964, 1961, 1956, 1955, 1951, 1950, 1949, 1946, 1945, 1942, 1941, 1940, 1938, 1936, 1934, 1931, 1930, 1926, 1923, 1922
8361 EMERALD	2017, 2014, 2009, 2008, 2004, 2003, 2002, 1999, 1996, 1995, 1994, 1991, 1990, 1985, 1981, 1980, 1970, 1965, 1964, 1961, 1960, 1956, 1951, 1950, 1949, 1946, 1945, 1942, 1941, 1940, 1938, 1936, 1934, 1931, 1930, 1926, 1923, 1922
8361 EMERALD AVE	2017, 2014, 2009, 2004, 2002, 1999, 1996, 1995, 1994, 1991, 1990, 1985, 1981, 1980, 1975, 1970, 1964, 1961, 1956, 1955, 1951, 1950, 1949, 1946, 1945, 1942, 1941, 1940, 1938, 1936, 1934, 1931, 1930, 1926, 1923, 1922
8361 EMERALD AVE	2008, 2003, 2002, 1996, 1995, 1994, 1991, 1990, 1985, 1981, 1980, 1975, 1970, 1965, 1964, 1961, 1960, 1956, 1955, 1951, 1950, 1949, 1946, 1945, 1942, 1941, 1940, 1938, 1936, 1934, 1931, 1930, 1926, 1923, 1922

Address Researched	Address Not Identified in Research Source
8361 EMERLD	2017, 2014, 2009, 2008, 2004, 2003, 2002, 1999, 1996, 1995, 1994, 1991, 1990, 1985, 1981, 1980, 1975, 1965, 1964, 1961, 1960, 1956, 1955, 1951, 1950, 1949, 1946, 1945, 1942, 1941, 1940, 1938, 1936, 1934, 1931, 1930, 1926, 1923, 1922
8362 EMERALD	2017, 2014, 2009, 2008, 2004, 2003, 2002, 1999, 1996, 1995, 1994, 1991, 1990, 1985, 1981, 1980, 1965, 1964, 1961, 1960, 1956, 1955, 1951, 1950, 1949, 1946, 1945, 1942, 1941, 1940, 1938, 1936, 1934, 1931, 1930, 1926, 1923, 1922
8362 EMERALD AVE	2017, 2014, 2009, 2008, 2004, 2002, 1999, 1996, 1995, 1994, 1991, 1990, 1985, 1981, 1980, 1975, 1970, 1964, 1961, 1956, 1955, 1951, 1950, 1949, 1946, 1945, 1942, 1941, 1940, 1938, 1936, 1934, 1931, 1930, 1926, 1923, 1922
8362 EMERLD	2017, 2014, 2009, 2008, 2004, 2003, 2002, 1999, 1996, 1995, 1994, 1991, 1990, 1985, 1981, 1980, 1975, 1965, 1964, 1961, 1960, 1956, 1955, 1951, 1950, 1949, 1946, 1945, 1942, 1941, 1940, 1938, 1936, 1934, 1931, 1930, 1926, 1923, 1922
8362 WHEELER AVE	2017, 2014, 2009, 2008, 2004, 2003, 2002, 1999, 1996, 1995, 1994, 1991, 1990, 1985, 1981, 1980, 1975, 1970, 1964, 1961, 1960, 1956, 1955, 1951, 1950, 1949, 1946, 1945, 1942, 1941, 1940, 1938, 1936, 1934, 1931, 1930, 1926, 1923, 1922
8363 WHEELER	2017, 2014, 2009, 2008, 2004, 2003, 2002, 1999, 1996, 1995, 1994, 1991, 1990, 1985, 1981, 1980, 1975, 1970, 1965, 1964, 1961, 1956, 1955, 1951, 1950, 1949, 1946, 1945, 1942, 1941, 1940, 1938, 1936, 1934, 1931, 1930, 1926, 1923, 1922
8363 WHEELER AVE	2017, 2014, 2009, 2008, 2004, 2003, 2002, 1999, 1996, 1995, 1994, 1991, 1990, 1985, 1981, 1980, 1975, 1970, 1964, 1961, 1960, 1956, 1955, 1951, 1950, 1949, 1946, 1945, 1942, 1941, 1940, 1938, 1936, 1934, 1931, 1930, 1926, 1923, 1922
8365 WHEELER	2017, 2014, 2009, 2008, 2004, 2003, 2002, 1999, 1996, 1995, 1994, 1991, 1990, 1985, 1981, 1980, 1975, 1970, 1965, 1964, 1961, 1956, 1955, 1951, 1950, 1949, 1946, 1945, 1942, 1941, 1940, 1938, 1936, 1934, 1931, 1930, 1926, 1923, 1922
8365 WHEELER AVE	2017, 2014, 2009, 2008, 2004, 2002, 1999, 1996, 1995, 1994, 1991, 1990, 1985, 1981, 1980, 1975, 1970, 1964, 1961, 1960, 1956, 1955, 1951, 1950, 1949, 1946, 1945, 1942, 1941, 1940, 1938, 1936, 1934, 1931, 1930, 1926, 1923, 1922
8365 WHEELER ST	2017, 2014, 2009, 2008, 2004, 2003, 2002, 1999, 1996, 1995, 1994, 1991, 1990, 1985, 1981, 1980, 1975, 1965, 1964, 1961, 1960, 1956, 1955, 1951, 1950, 1949, 1946, 1945, 1942, 1941, 1940, 1938, 1936, 1934, 1931, 1930, 1926, 1923, 1922
8365 WHEELR	2017, 2014, 2009, 2008, 2004, 2003, 2002, 1999, 1996, 1995, 1994, 1991, 1990, 1985, 1981, 1980, 1970, 1965, 1964, 1961, 1960, 1956, 1955, 1951, 1950, 1949, 1946, 1945, 1942, 1941, 1940, 1938, 1936, 1934, 1931, 1930, 1926, 1923, 1922
8367 WHEELER	2017, 2014, 2009, 2008, 2004, 2003, 2002, 1999, 1996, 1995, 1994, 1991, 1990, 1985, 1981, 1980, 1975, 1970, 1965, 1964, 1961, 1956, 1955, 1951, 1950, 1949, 1946, 1945, 1942, 1941, 1940, 1938, 1936, 1934, 1931, 1930, 1926, 1923, 1922
8369 EMERALD	2017, 2014, 2009, 2008, 2004, 2003, 2002, 1999, 1996, 1995, 1994, 1991, 1990, 1985, 1981, 1980, 1975, 1965, 1964, 1961, 1960, 1956, 1951, 1950, 1949, 1946, 1945, 1942, 1941, 1940, 1938, 1936, 1934, 1931, 1930, 1926, 1923, 1922
8369 EMERALD AVE	2017, 2014, 2009, 2004, 1999, 1996, 1995, 1994, 1991, 1990, 1985, 1981, 1980, 1975, 1970, 1964, 1961, 1956, 1955, 1951, 1950, 1949, 1946, 1945, 1942, 1941, 1940, 1938, 1936, 1934, 1931, 1930, 1926, 1923, 1922
8369 EMERALD AVE	2008, 2003, 2002, 1996, 1995, 1994, 1991, 1990, 1985, 1981, 1980, 1975, 1970, 1965, 1964, 1961, 1960, 1956, 1955, 1951, 1950, 1949, 1946, 1945, 1942, 1941, 1940, 1938, 1936, 1934, 1931, 1930, 1926, 1923, 1922
8370 EMERALD	2017, 2014, 2009, 2008, 2004, 2003, 2002, 1999, 1996, 1995, 1994, 1991, 1990, 1985, 1981, 1980, 1975, 1970, 1965, 1964, 1961, 1960, 1956, 1951, 1950, 1949, 1946, 1945, 1942, 1941, 1940, 1938, 1936, 1934, 1931, 1930, 1926, 1923, 1922

Address Researched	Address Not Identified in Research Source
8370 EMERALD AVE	2017, 2014, 2009, 2008, 2004, 2002, 1999, 1996, 1995, 1994, 1991, 1990, 1985, 1981, 1980, 1975, 1970, 1964, 1961, 1960, 1956, 1955, 1951, 1950, 1949, 1946, 1945, 1942, 1941, 1940, 1938, 1936, 1934, 1931, 1930, 1926, 1923, 1922
8381 WHEELER	2017, 2014, 2009, 2008, 2004, 2003, 2002, 1999, 1996, 1995, 1994, 1991, 1990, 1985, 1981, 1980, 1975, 1970, 1965, 1964, 1961, 1956, 1955, 1951, 1950, 1949, 1946, 1945, 1942, 1941, 1940, 1938, 1936, 1934, 1931, 1930, 1926, 1923, 1922
8381 WHEELER AVE	2017, 2014, 2009, 2008, 2004, 2003, 2002, 1999, 1996, 1995, 1994, 1991, 1990, 1985, 1981, 1980, 1975, 1970, 1964, 1961, 1960, 1956, 1955, 1951, 1950, 1949, 1946, 1945, 1942, 1941, 1940, 1938, 1936, 1934, 1931, 1930, 1926, 1923, 1922
8381 WHEELR	2017, 2014, 2009, 2008, 2004, 2003, 2002, 1999, 1996, 1995, 1994, 1991, 1990, 1985, 1981, 1980, 1975, 1970, 1965, 1964, 1961, 1960, 1956, 1951, 1950, 1949, 1946, 1945, 1942, 1941, 1940, 1938, 1936, 1934, 1931, 1930, 1926, 1923, 1922
8383 EMERALD	2017, 2014, 2009, 2008, 2004, 2003, 2002, 1999, 1996, 1995, 1994, 1991, 1990, 1985, 1981, 1980, 1970, 1965, 1964, 1961, 1960, 1956, 1951, 1950, 1949, 1946, 1945, 1942, 1941, 1940, 1938, 1936, 1934, 1931, 1930, 1926, 1923, 1922
8383 EMERALD AVE	2017, 2014, 2009, 2004, 2002, 1999, 1996, 1995, 1994, 1991, 1990, 1985, 1981, 1980, 1975, 1970, 1964, 1961, 1956, 1955, 1951, 1950, 1949, 1946, 1945, 1942, 1941, 1940, 1938, 1936, 1934, 1931, 1930, 1926, 1923, 1922
8383 EMERALD AVE	2008, 2003, 2002, 1996, 1995, 1994, 1991, 1990, 1985, 1981, 1980, 1975, 1970, 1965, 1964, 1961, 1960, 1956, 1955, 1951, 1950, 1949, 1946, 1945, 1942, 1941, 1940, 1938, 1936, 1934, 1931, 1930, 1926, 1923, 1922
8384 EMERALD	2017, 2014, 2009, 2008, 2004, 2003, 2002, 1999, 1996, 1995, 1994, 1991, 1990, 1985, 1981, 1980, 1975, 1970, 1965, 1964, 1961, 1960, 1956, 1951, 1950, 1949, 1946, 1945, 1942, 1941, 1940, 1938, 1936, 1934, 1931, 1930, 1926, 1923, 1922
8384 EMERALD AVE	2017, 2014, 2009, 2008, 2004, 2002, 1999, 1996, 1995, 1994, 1991, 1990, 1985, 1981, 1980, 1975, 1970, 1964, 1961, 1956, 1955, 1951, 1950, 1949, 1946, 1945, 1942, 1941, 1940, 1938, 1936, 1934, 1931, 1930, 1926, 1923, 1922
8384 EMERLD	2017, 2014, 2009, 2008, 2004, 2003, 2002, 1999, 1996, 1995, 1994, 1991, 1990, 1985, 1981, 1980, 1975, 1965, 1964, 1961, 1960, 1956, 1955, 1951, 1950, 1949, 1946, 1945, 1942, 1941, 1940, 1938, 1936, 1934, 1931, 1930, 1926, 1923, 1922

# TARGET PROPERTY: ADDRESS NOT IDENTIFIED IN RESEARCH SOURCE

The following Target Property addresses were researched for this report, and the addresses were not identified in the research source.

### **Address Researched**

### **Address Not Identified in Research Source**

17001 Upland Ave

2017, 2014, 2009, 2008, 2004, 2003, 2002, 1999, 1996, 1995, 1994, 1991, 1990, 1985, 1981, 1980, 1975, 1970, 1965, 1964, 1961, 1960, 1956, 1955, 1951, 1950, 1949, 1946, 1945, 1942, 1941, 1940, 1938, 1936, 1934, 1931, 1930, 1926, 1923, 1922

17001 Upland Ave 17001 Upland Ave Fontana, CA 92335

Inquiry Number: 7053293.3

July 14, 2022

# **Certified Sanborn® Map Report**



6 Armstrong Road, 4th floor Shelton, CT 06484 Toll Free: 800.352.0050 www.edrnet.com

# **Certified Sanborn® Map Report**

07/14/22

Site Name: Client Name:

17001 Upland Ave Ninyo & Moore
17001 Upland Ave 475 Goddard
Fontana, CA 92335 Irvine, CA 92618

EDR Inquiry # 7053293.3 Contact: Aileen Chea



The Sanborn Library has been searched by EDR and maps covering the target property location as provided by Ninyo & Moore were identified for the years listed below. The Sanborn Library is the largest, most complete collection of fire insurance maps. The collection includes maps from Sanborn, Bromley, Perris & Browne, Hopkins, Barlow, and others. Only Environmental Data Resources Inc. (EDR) is authorized to grant rights for commercial reproduction of maps by the Sanborn Library LLC, the copyright holder for the collection. Results can be authenticated by visiting www.edrnet.com/sanborn.

The Sanborn Library is continually enhanced with newly identified map archives. This report accesses all maps in the collection as of the day this report was generated.

#### Certified Sanborn Results:

Certification # 55B0-437A-85D5

**PO#** 212043001

Project COF/17001 Upland Ave

#### **Maps Provided:**

1938

1929

1926



Sanborn® Library search results

Certification #: 55B0-437A-85D5

The Sanborn Library includes more than 1.2 million fire insurance maps from Sanborn, Bromley, Perris & Browne, Hopkins, Barlow and others which track historical property usage in approximately 12,000 American cities and towns. Collections searched:

Library of Congress

University Publications of America

▼ EDR Private Collection

The Sanborn Library LLC Since 1866™

#### **Limited Permission To Make Copies**

Ninyo & Moore (the client) is permitted to make up to FIVE photocopies of this Sanborn Map transmittal and each fire insurance map accompanying this report solely for the limited use of its customer. No one other than the client is authorized to make copies. Upon request made directly to an EDR Account Executive, the client may be permitted to make a limited number of additional photocopies. This permission is conditioned upon compliance by the client, its customer and their agents with EDR's copyright policy; a copy of which is available upon request.

### **Disclaimer - Copyright and Trademark Notice**

This Report contains certain information obtained from a variety of public and other sources reasonably available to Environmental Data Resources, Inc. It cannot be concluded from this Report that coverage information for the target and surrounding properties does not exist from other sources. NO WARRANTY EXPRESSED OR IMPLIED, IS MADE WHATSOEVER IN CONNECTION WITH THIS REPORT. ENVIRONMENTAL DATA RESOURCES, INC. SPECIFICALLY DISCLAIMS THE MAKING OF ANY SUCH WARRANTIES, INCLUDING WITHOUT LIMITATION, MERCHANTABILITY OR FITNESS FOR A PARTICULAR USE OR PURPOSE. ALL RISK IS ASSUMED BY THE USER. IN NO EVENT SHALL ENVIRONMENTAL DATA RESOURCES, INC. BE LIABLE TO ANYONE, WHETHER ARISING OUT OF ERRORS OR OMISSIONS, NEGLIGENCE, ACCIDENT OR ANY OTHER CAUSE, FOR ANY LOSS OF DAMAGE, INCLUDING, WITHOUT LIMITATION, SPECIAL, INCIDENTAL, CONSEQUENTIAL, OR EXEMPLARY DAMAGES. ANY LIABILITY ON THE PART OF ENVIRONMENTAL DATA RESOURCES, INC. IS STRICTLY LIMITED TO A REFUND OF THE AMOUNT PAID FOR THIS REPORT. Purchaser accepts this Report "AS IS". Any analyses, estimates, ratings, environmental risk levels or risk codes provided in this Report are provided for illustrative purposes only, and are not intended to provide, nor should they be interpreted as providing any facts regarding, or prediction or forecast of, any environmental risk for any property. Only a Phase I Environmental Site Assessment performed by an environmental professional can provide information regarding the environmental risk for any property. Additionally, the information provided in this Report is not to be construed as legal advice.

Copyright 2022 by Environmental Data Resources, Inc. All rights reserved. Reproduction in any media or format, in whole or in part, of any report or map of Environmental Data Resources, Inc., or its affiliates, is prohibited without prior written permission.

EDR and its logos (including Sanborn and Sanborn Map) are trademarks of Environmental Data Resources, Inc. or its affiliates. All other trademarks used herein are the property of their respective owners.

page 2

# Sanborn Sheet Key

This Certified Sanborn Map Report is based upon the following Sanborn Fire Insurance map sheets.




# 1938 Source Sheets



Volume 1, Sheet 3 1938



Volume 1, Sheet 7 1938



Volume 1, Sheet 8 1938


# 1929 Source Sheets




Volume 1, Sheet 3 1929



Volume 1, Sheet 7 1929



Volume 1, Sheet 8 1929



Volume 1, Sheet 2 1926

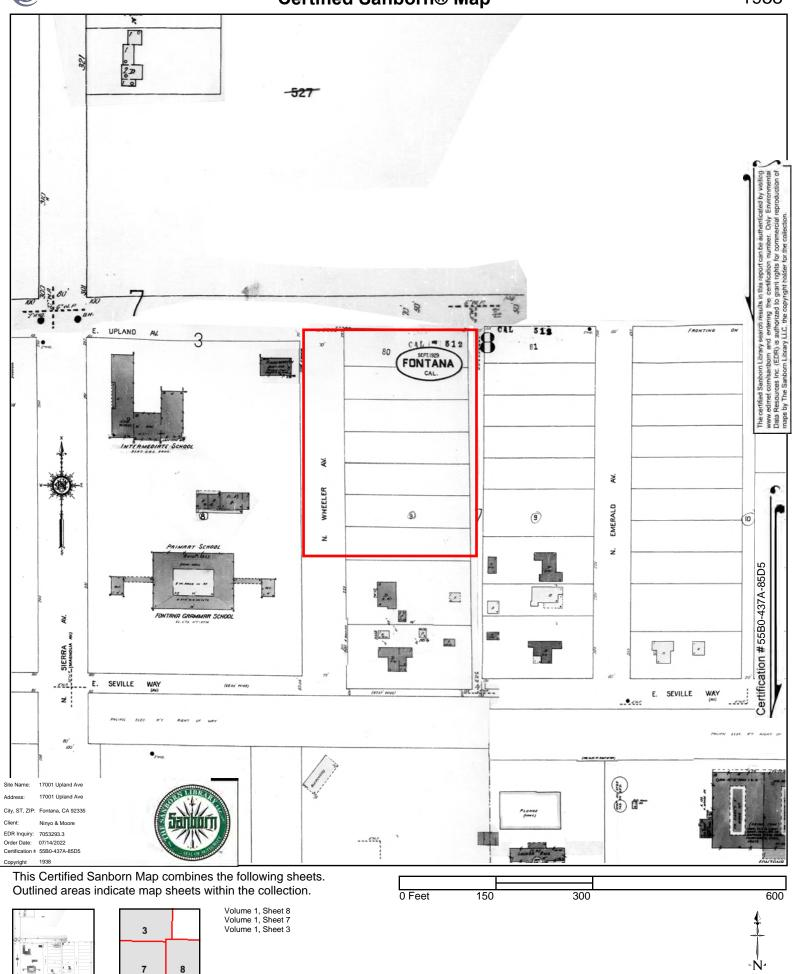


Volume 1, Sheet 3 1926

7053293 - 3

page 4

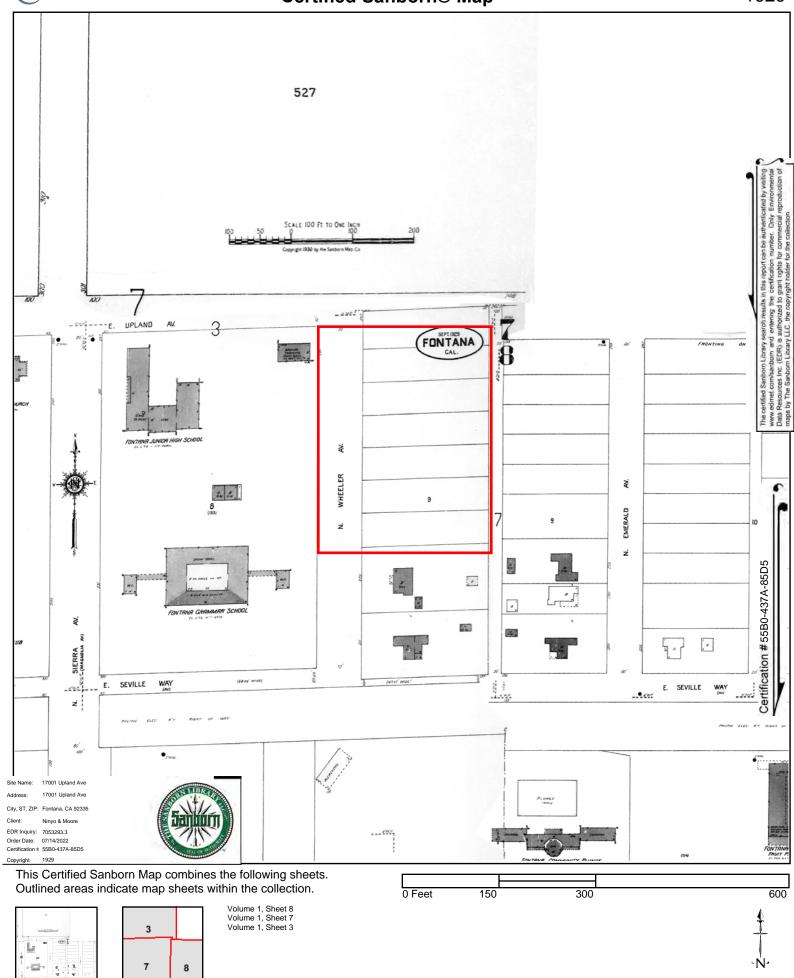




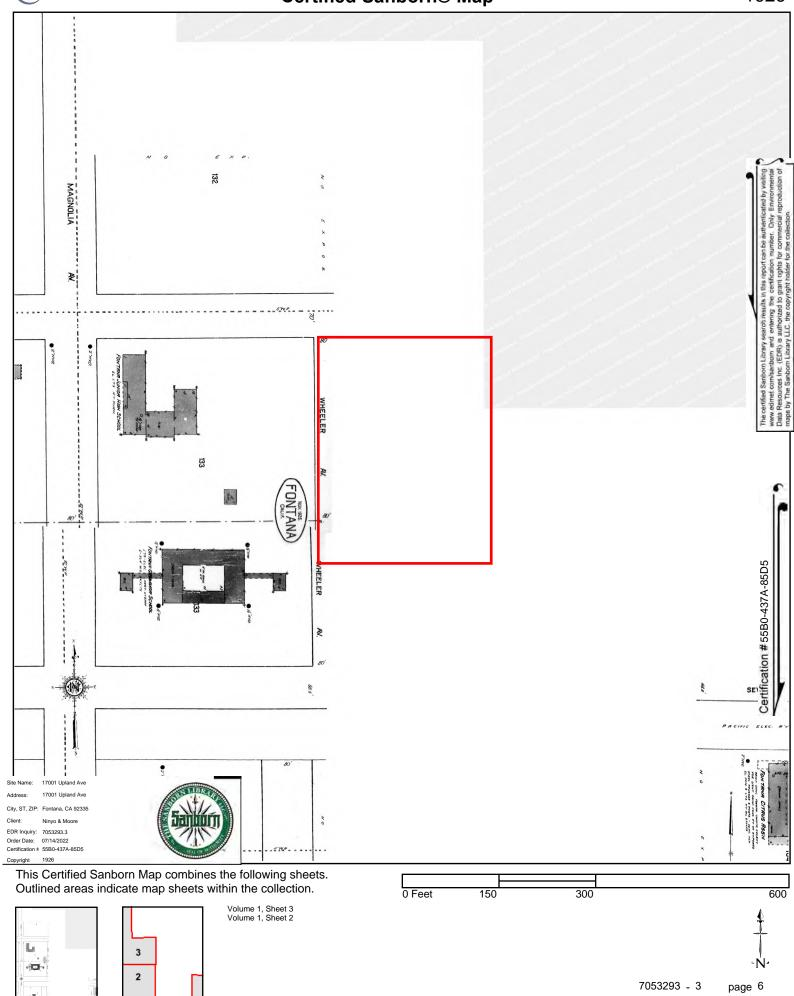
7053293 - 3

page 5









# 17001 Upland Ave

17001 Upland Ave Fontana, CA 92335

Inquiry Number: 7053293.8

July 15, 2022

# The EDR Aerial Photo Decade Package



# **EDR Aerial Photo Decade Package**

07/15/22

Site Name: Client Name:

17001 Upland Ave Ninyo & Moore
17001 Upland Ave 475 Goddard
Fontana, CA 92335 Irvine, CA 92618
EDR Inquiry # 7053293.8 Contact: Aileen Chea



Environmental Data Resources, Inc. (EDR) Aerial Photo Decade Package is a screening tool designed to assist environmental professionals in evaluating potential liability on a target property resulting from past activities. EDR's professional researchers provide digitally reproduced historical aerial photographs, and when available, provide one photo per decade.

#### Search Results:

<u>Year</u>	<u>Scale</u>	<u>Details</u>	Source
2016	1"=500'	Flight Year: 2016	USDA/NAIP
2012	1"=500'	Flight Year: 2012	USDA/NAIP
2009	1"=500'	Flight Year: 2009	USDA/NAIP
2005	1"=500'	Flight Year: 2005	USDA/NAIP
2002	1"=500'	Acquisition Date: January 01, 2002	USGS/DOQQ
1994	1"=500'	Acquisition Date: June 01, 1994	USGS/DOQQ
1990	1"=500'	Flight Date: August 29, 1990	USDA
1985	1"=500'	Flight Date: September 13, 1985	USDA
1966	1"=500'	Flight Date: April 16, 1966	USGS
1959	1"=500'	Flight Date: October 15, 1959	USDA
1953	1"=500'	Flight Date: January 31, 1953	USDA
1949	1"=500'	Flight Date: May 21, 1949	USDA
1938	1"=500'	Flight Date: May 27, 1938	USDA

When delivered electronically by EDR, the aerial photo images included with this report are for ONE TIME USE ONLY. Further reproduction of these aerial photo images is prohibited without permission from EDR. For more information contact your EDR Account Executive.

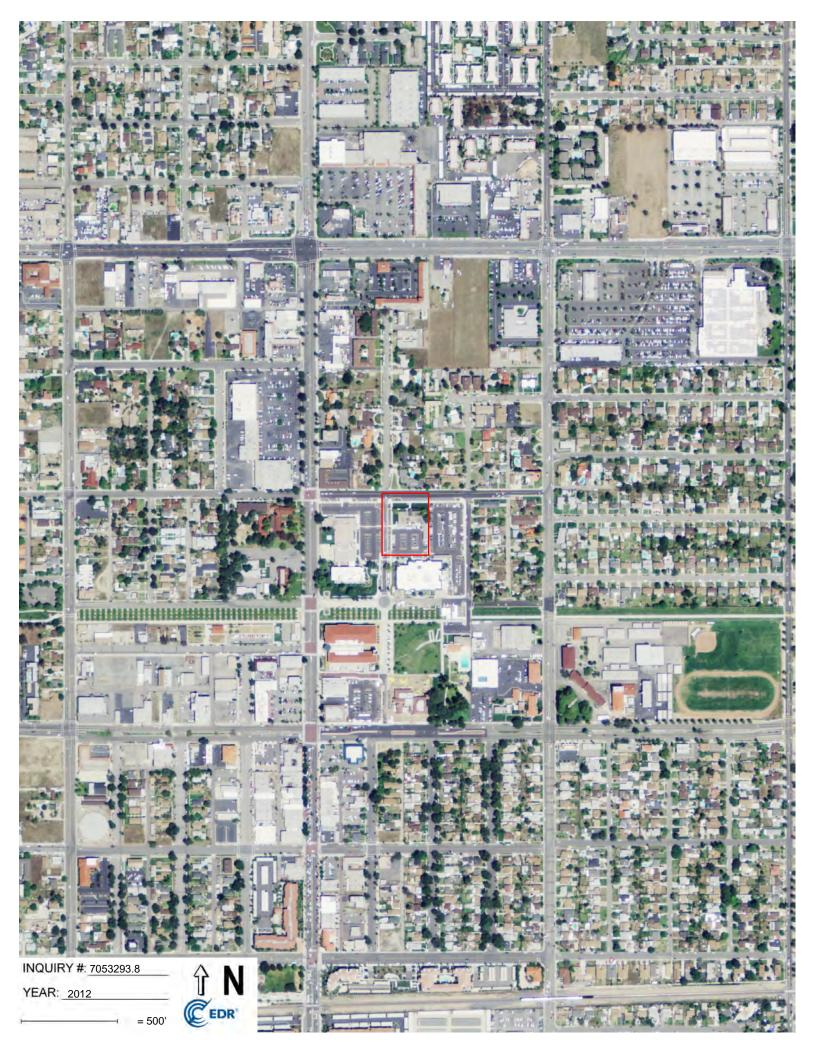
#### **Disclaimer - Copyright and Trademark Notice**

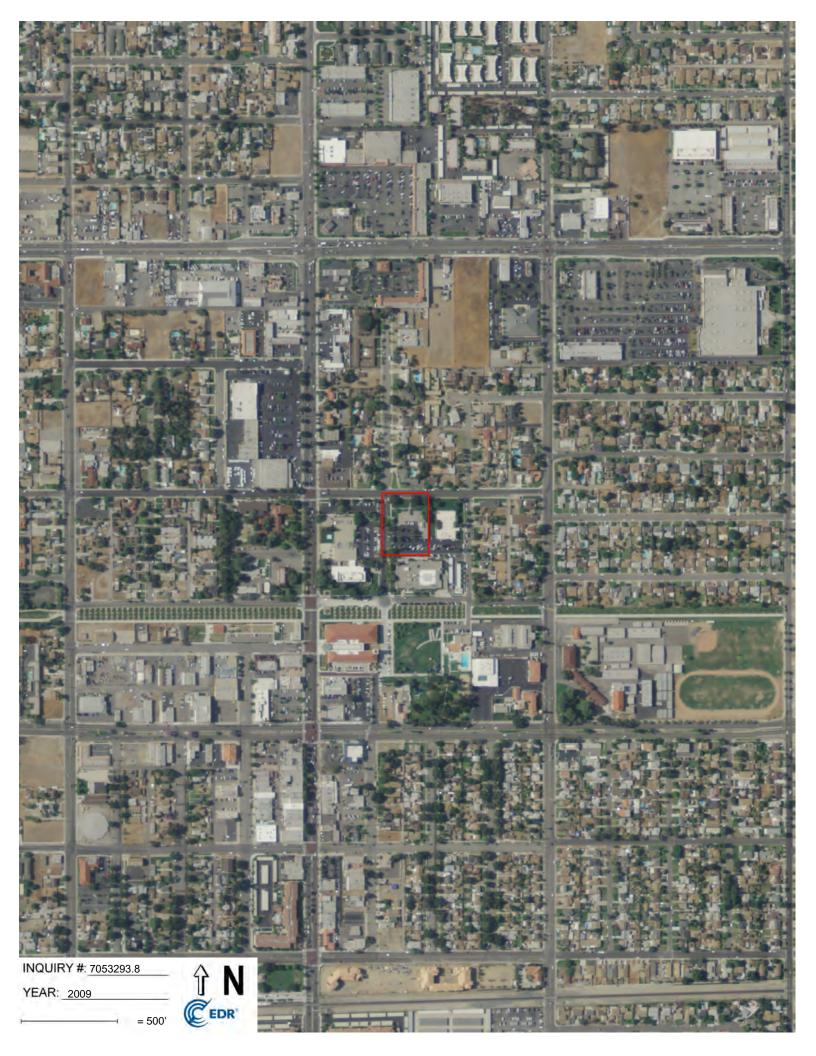
This Report contains certain information obtained from a variety of public and other sources reasonably available to Environmental Data Resources, Inc. It cannot be concluded from this Report that coverage information for the target and surrounding properties does not exist from other sources. NO WARRANTY EXPRESSED OR IMPLIED, IS MADE WHATSOEVER IN CONNECTION WITH THIS REPORT. ENVIRONMENTAL DATA RESOURCES, INC. SPECIFICALLY DISCLAIMS THE MAKING OF ANY SUCH WARRANTIES, INCLUDING WITHOUT LIMITATION, MERCHANTABILITY OR FITNESS FOR A PARTICULAR USE OR PURPOSE. ALL RISK IS ASSUMED BY THE USER. IN NO EVENT SHALL ENVIRONMENTAL DATA RESOURCES, INC. BE LIABLE TO ANYONE, WHETHER ARISING OUT OF ERRORS OR OMISSIONS, NEGLIGENCE, ACCIDENT OR ANY OTHER CAUSE, FOR ANY LOSS OF DAMAGE, INCLUDING, WITHOUT LIMITATION, SPECIAL, INCIDENTAL, CONSEQUENTIAL, OR EXEMPLARY DAMAGES. ANY LIABILITY ON THE PART OF ENVIRONMENTAL DATA RESOURCES, INC. IS STRICTLY LIMITED TO A REFUND OF THE AMOUNT PAID FOR THIS REPORT. Purchaser accepts this Report "AS IS". Any analyses, estimates, ratings, environmental risk levels or risk codes provided in this Report are provided for illustrative purposes only, and are not intended to provide, nor should they be interpreted as providing any facts regarding, or prediction or forecast of, any environmental risk for any property. Only a Phase I Environmental Site Assessment performed by an environmental professional can provide information regarding the environmental risk for any property. Additionally, the information provided in this Report is not to be construed as legal advice.


Copyright 2022 by Environmental Data Resources, Inc. All rights reserved. Reproduction in any media or format, in whole or in part, of any report or map of Environmental Data Resources, Inc., or its affiliates, is prohibited without prior written permission.

EDR and its logos (including Sanborn and Sanborn Map) are trademarks of Environmental Data Resources, Inc. or its affiliates. All other trademarks used herein are the property of their respective owners.





























17001 Upland Ave 17001 Upland Ave Fontana, CA 92335

Inquiry Number: 7053293.4

July 14, 2022

# **EDR Historical Topo Map Report**

with QuadMatch™



# **EDR Historical Topo Map Report**

07/14/22

Site Name: Client Name:

17001 Upland Ave Ninyo & Moore
17001 Upland Ave 475 Goddard
Fontana, CA 92335 Irvine, CA 92618
EDR Inquiry # 7053293.4 Contact: Aileen Chea



EDR Topographic Map Library has been searched by EDR and maps covering the target property location as provided by Ninyo & Moore were identified for the years listed below. EDR's Historical Topo Map Report is designed to assist professionals in evaluating potential liability on a target property resulting from past activities. EDRs Historical Topo Map Report includes a search of a collection of public and private color historical topographic maps, dating back to the late 1800s.

Search Results:		Coordinates:	Coordinates:	
P.O.#	212043001	Latitude:	34.102359 34° 6' 8" North	
Project:	COF/17001 Upland Ave	Longitude:	-117.434004 -117° 26' 2" West	
•	·	UTM Zone:	Zone 11 North	
		<b>UTM X Meters:</b>	459968.67	
		<b>UTM Y Meters:</b>	3773590.44	
		Elevation:	1295.40' above sea level	
Maps Provid	led:			

2018	1953
2015	1943
2012	1942
1980	1901
1975	1898
1973	1896
1967	
1954	

#### **Disclaimer - Copyright and Trademark Notice**

This Report contains certain information obtained from a variety of public and other sources reasonably available to Environmental Data Resources, Inc. It cannot be concluded from this Report that coverage information for the target and surrounding properties does not exist from other sources. NO WARRANTY EXPRESSED OR IMPLIED, IS MADE WHATSOEVER IN CONNECTION WITH THIS REPORT. ENVIRONMENTAL DATA RESOURCES, INC. SPECIFICALLY DISCLAIMS THE MAKING OF ANY SUCH WARRANTIES, INCLUDING WITHOUT LIMITATION, MERCHANTABILITY OR FITNESS FOR A PARTICULAR USE OR PURPOSE. ALL RISK IS ASSUMED BY THE USER. IN NO EVENT SHALL ENVIRONMENTAL DATA RESOURCES, INC. BE LIABLE TO ANYONE, WHETHER ARISING OUT OF ERRORS OR OMISSIONS, NEGLIGENCE, ACCIDENT OR ANY OTHER CAUSE, FOR ANY LOSS OF DAMAGE, INCLUDING, WITHOUT LIMITATION, SPECIAL, INCIDENTAL, CONSEQUENTIAL, OR EXEMPLARY DAMAGES. ANY LIABILITY ON THE PART OF ENVIRONMENTAL DATA RESOURCES, INC. IS STRICTLY LIMITED TO A REFUND OF THE AMOUNT PAID FOR THIS REPORT. Purchaser accepts this Report "AS IS". Any analyses, estimates, ratings, environmental risk levels or risk codes provided in this Report are provided for illustrative purposes only, and are not intended to provide, nor should they be interpreted as providing any facts regarding, or prediction or forecast of, any environmental risk for any property. Only a Phase I Environmental Stephen Provided in this Report is not to be construed as legal advice.

Copyright 2022 by Environmental Data Resources, Inc. All rights reserved. Reproduction in any media or format, in whole or in part, of any report or map of Environmental Data Resources, Inc., or its affiliates, is prohibited without prior written permission.

EDR and its logos (including Sanborn and Sanborn Map) are trademarks of Environmental Data Resources, Inc. or its affiliates. All other trademarks used herein are the property of their respective owners.

This EDR Topo Map Report is based upon the following USGS topographic map sheets.

# 2018 Source Sheets



Fontana 2018 7.5-minute, 24000



Devore 2018 7.5-minute, 24000

# 2015 Source Sheets



Fontana 2015 7.5-minute, 24000



Devore 2015 7.5-minute, 24000

# 2012 Source Sheets



Fontana 2012 7.5-minute, 24000



Devore 2012 7.5-minute, 24000



Fontana 1980 7.5-minute, 24000 Aerial Photo Revised 1978



Devore 1980 7.5-minute, 24000 Aerial Photo Revised 1978


This EDR Topo Map Report is based upon the following USGS topographic map sheets.

# 1975 Source Sheets



SAN BERNARDINO 1975 15-minute, 50000

# 1973 Source Sheets



Fontana 1973 7.5-minute, 24000 Aerial Photo Revised 1973

# 1967 Source Sheets



Fontana 1967 7.5-minute, 24000 Aerial Photo Revised 1966



San Bernardino 1954 15-minute, 62500 Aerial Photo Revised 1952

This EDR Topo Map Report is based upon the following USGS topographic map sheets.

# 1953 Source Sheets



Fontana 1953 7.5-minute, 24000 Aerial Photo Revised 1952

# 1943 Source Sheets



Fontana 1943 7.5-minute, 31680

# 1942 Source Sheets



SAN BERNARDINO 1942 15-minute, 50000



San Bernardino 1901 15-minute, 62500

This EDR Topo Map Report is based upon the following USGS topographic map sheets.


# 1898 Source Sheets



San Bernardino 1898 15-minute, 62500



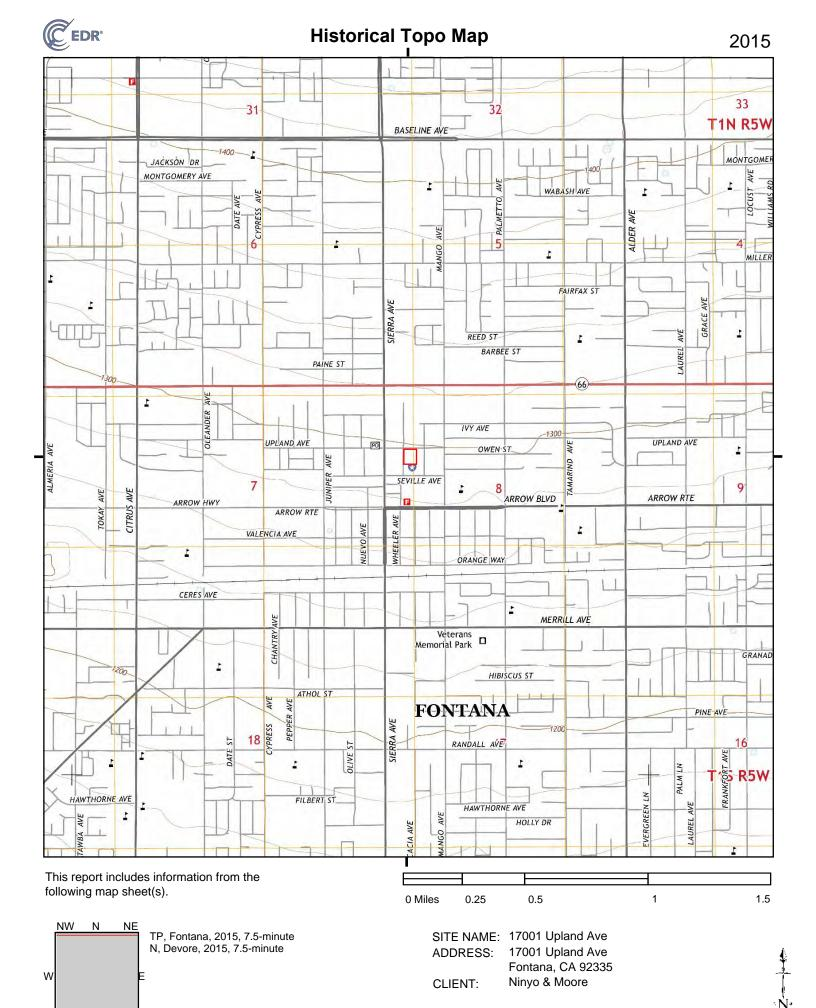
San Bernardino 1896 15-minute, 62500



SITE NAME: 17001 Upland Ave ADDRESS:

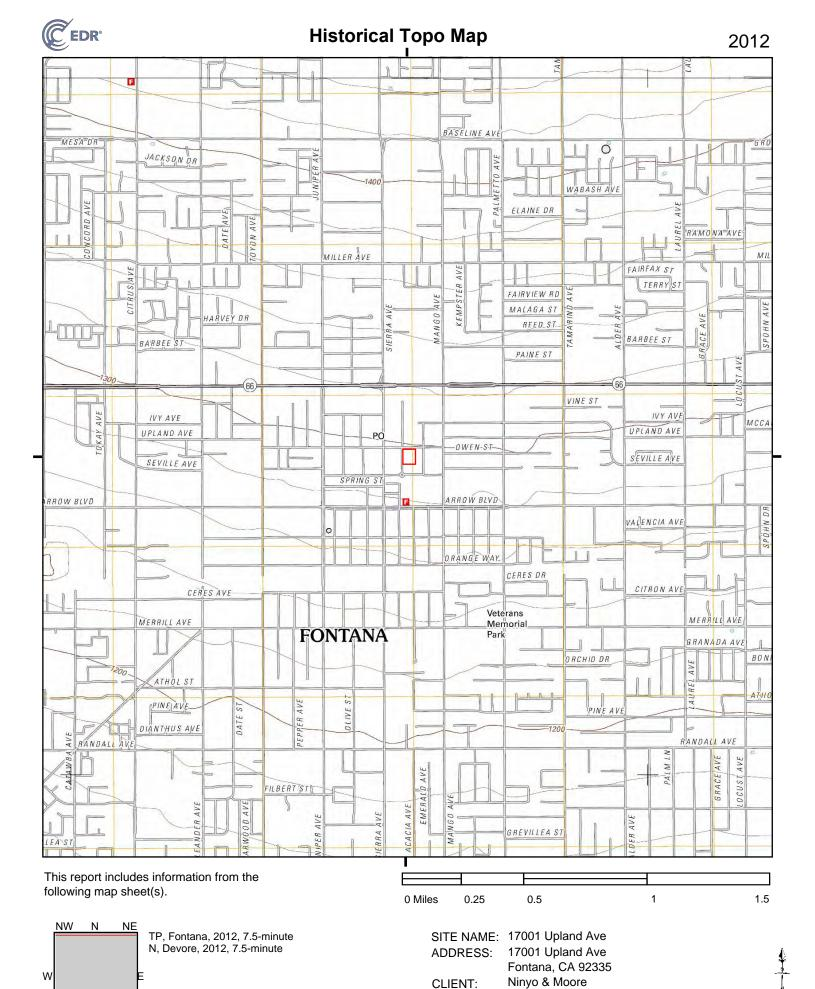
17001 Upland Ave Fontana, CA 92335

Ninyo & Moore CLIENT:



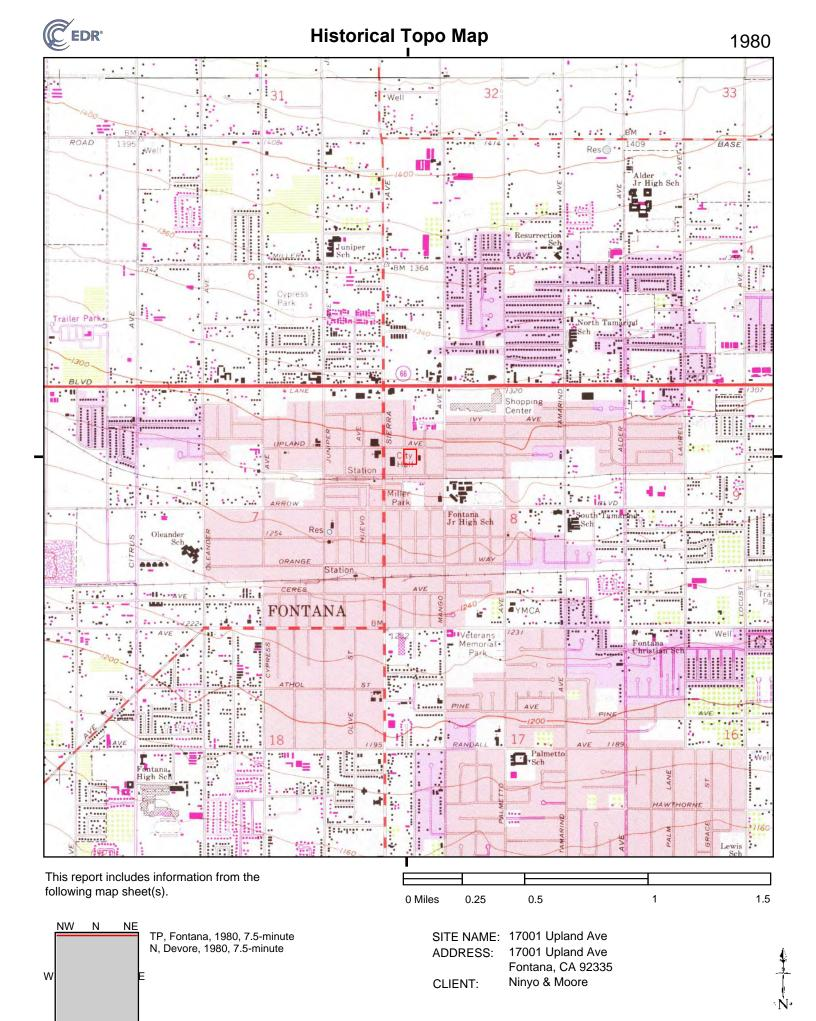
S

SE



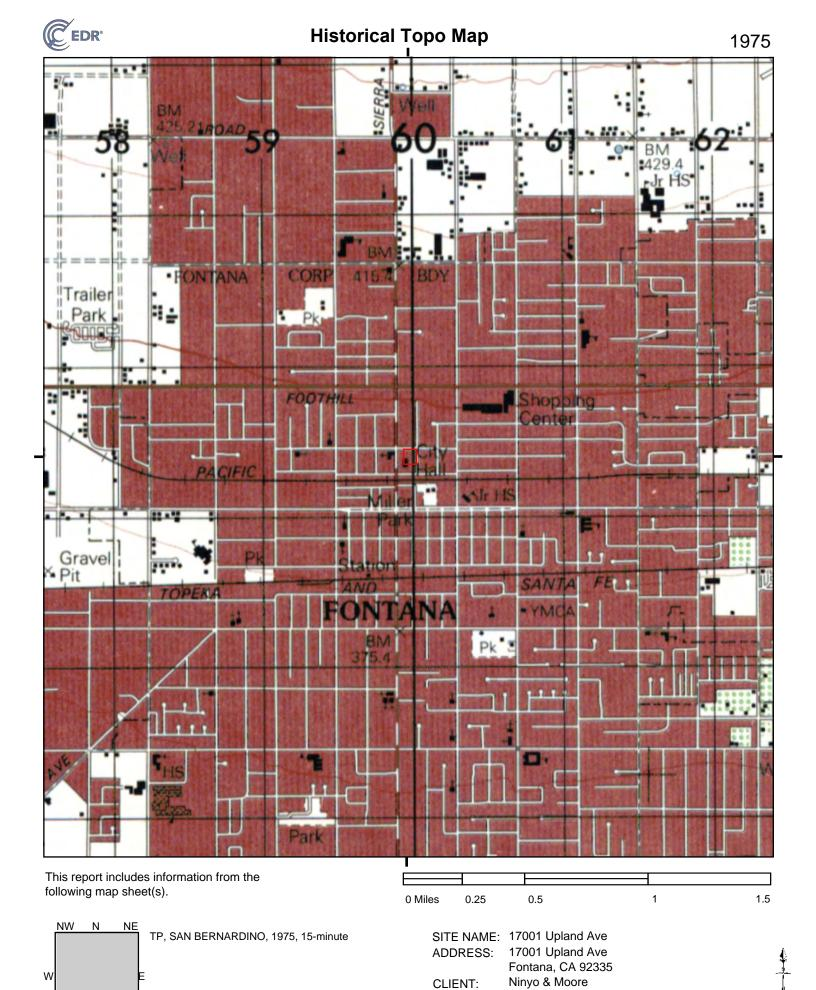
S

SE



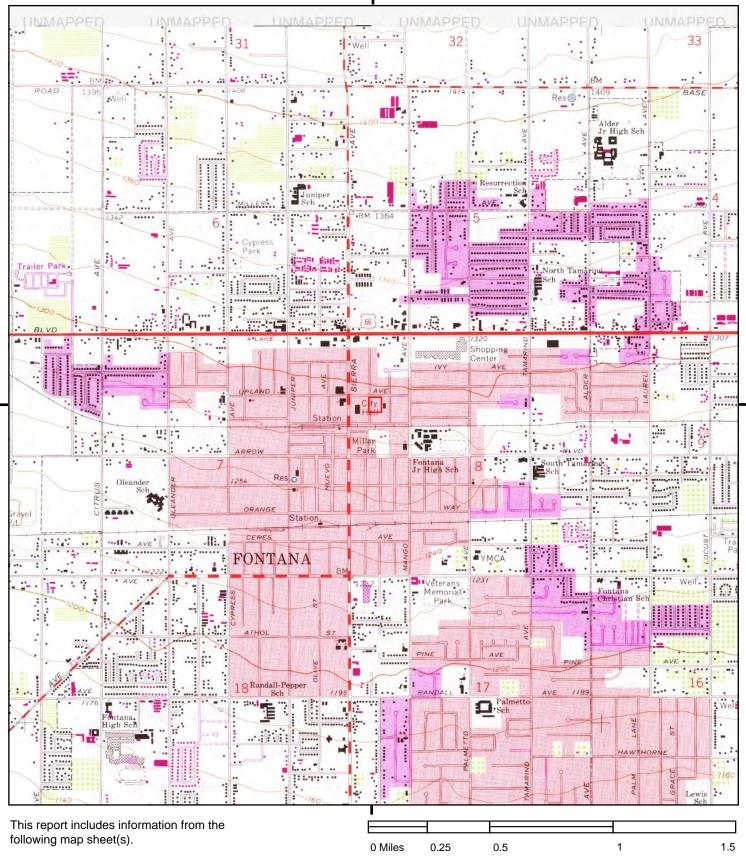
S

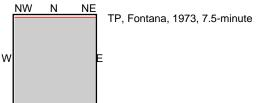
SE



S







S

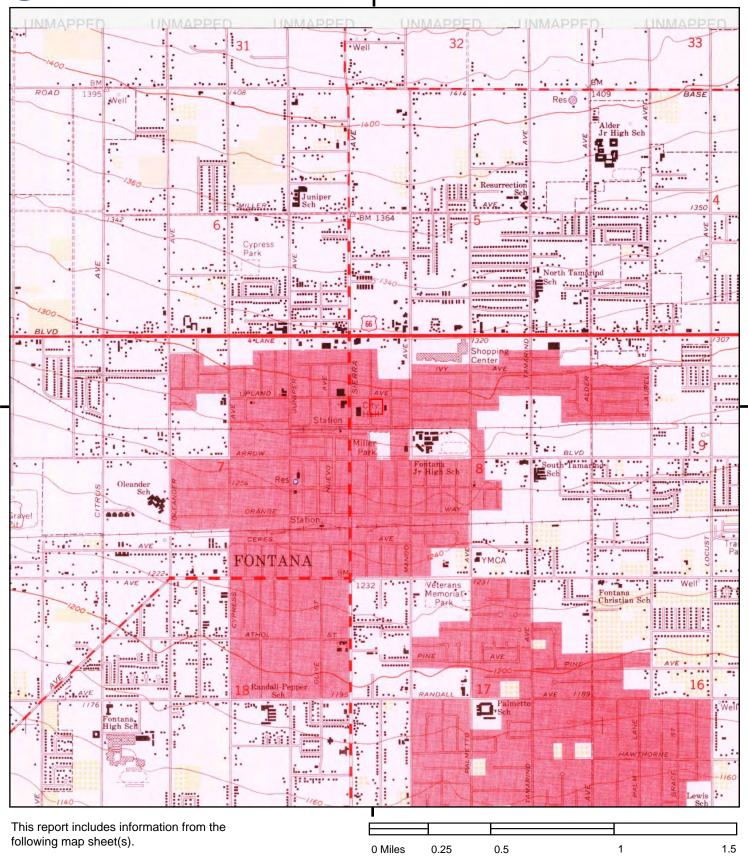
SITE NAME: 17001 Upland Ave 17001 Upland Ave ADDRESS:

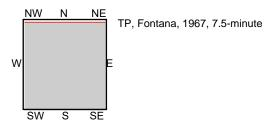
Fontana, CA 92335

Ninyo & Moore CLIENT:







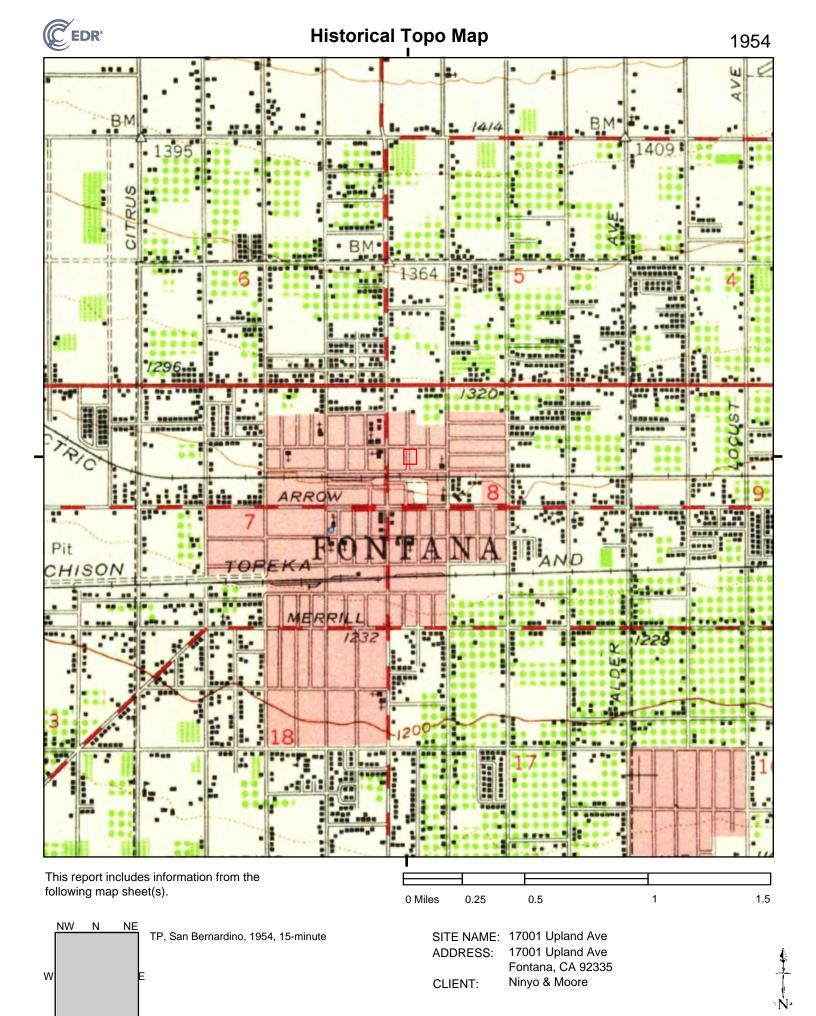


SITE NAME: 17001 Upland Ave ADDRESS: 17001 Upland Ave

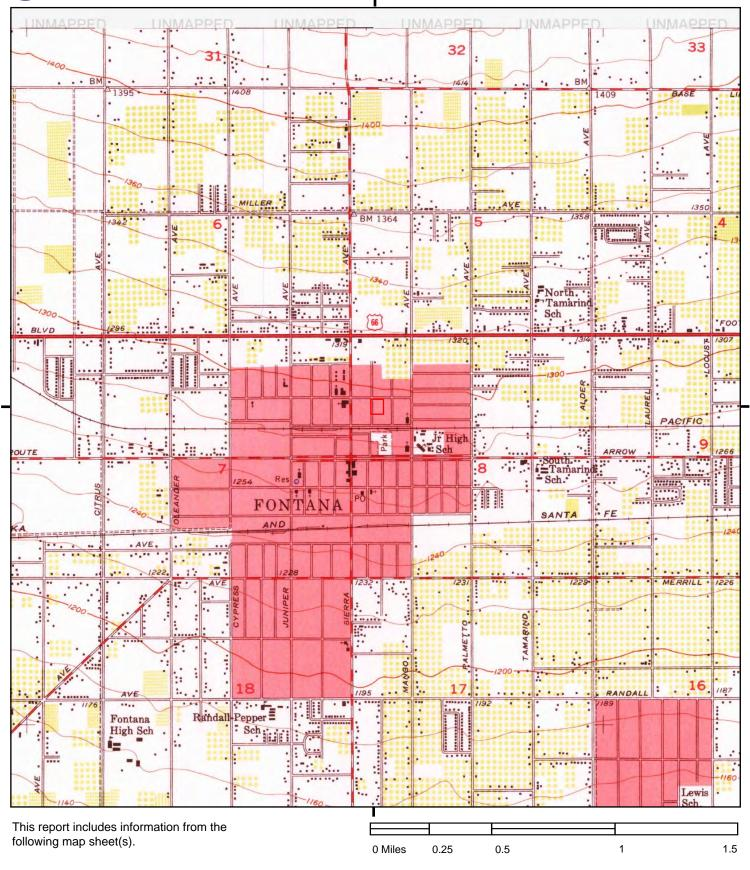
17001 Upland Ave Fontana, CA 92335

CLIENT: Ninyo & Moore









TP, Fontana, 1953, 7.5-minute W

SW

S

SITE NAME: 17001 Upland Ave ADDRESS:

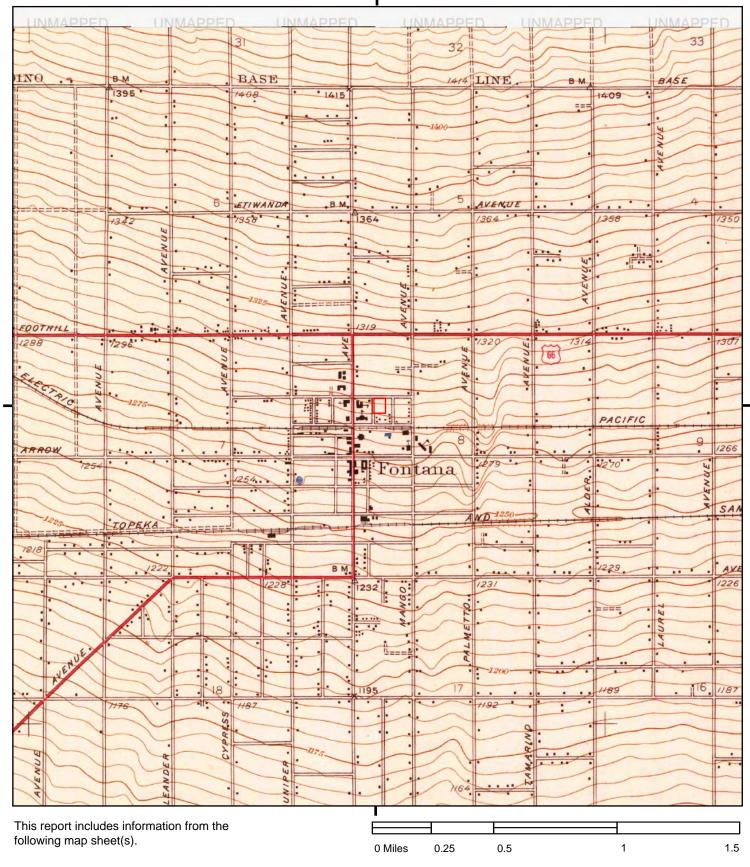
17001 Upland Ave Fontana, CA 92335

Ninyo & Moore CLIENT:



page 15





NW N NE TP, Fontana, 1943, 7.5-minute

SW

S

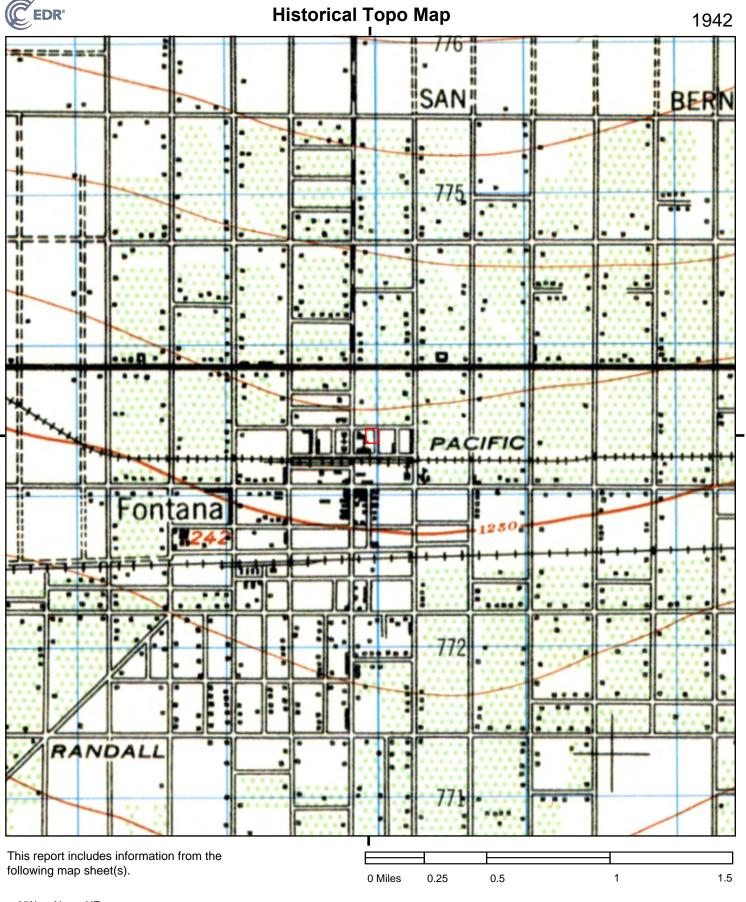
SE

SITE NAME: 17001 Upland Ave ADDRESS: 17001 Upland Ave

Fontana, CA 92335

CLIENT: Ninyo & Moore





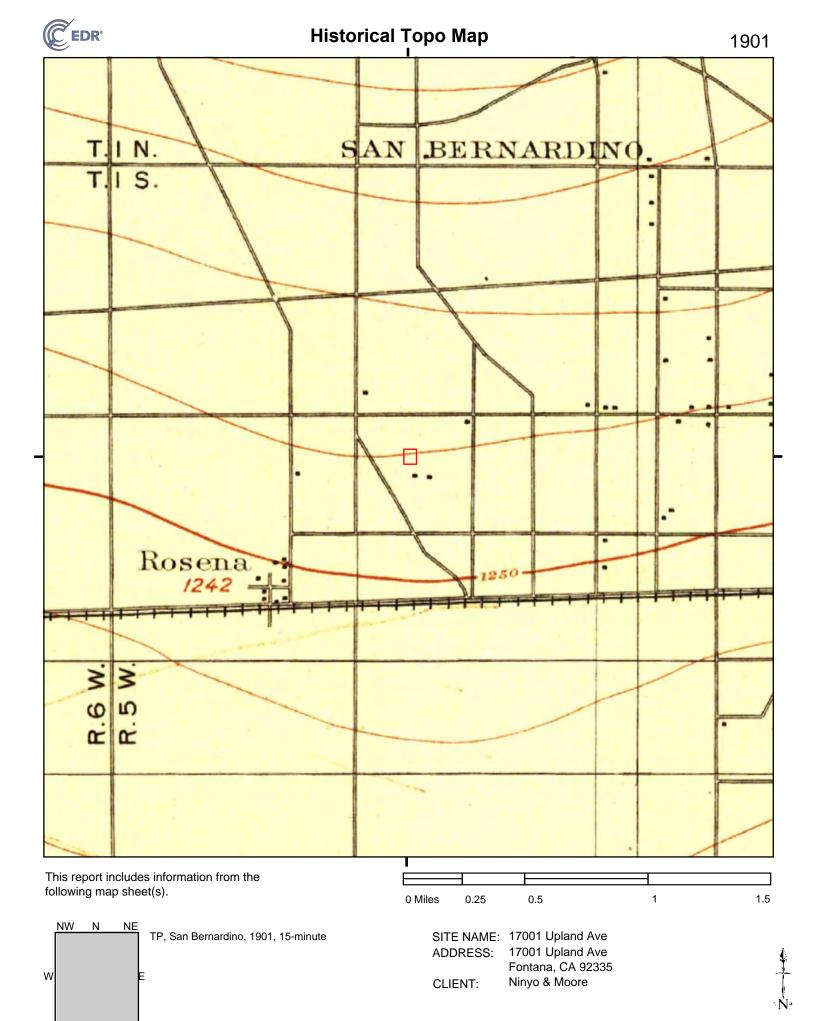
W N NE

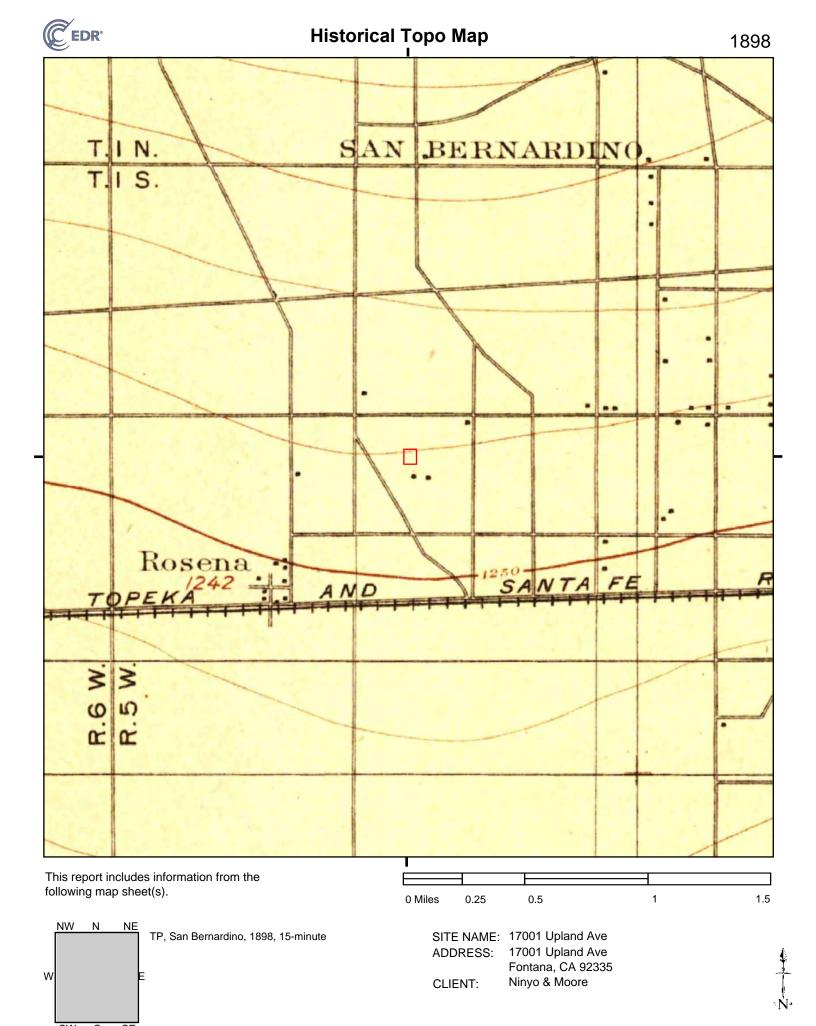
TP, SAN BERNARDINO, 1942, 15-minute

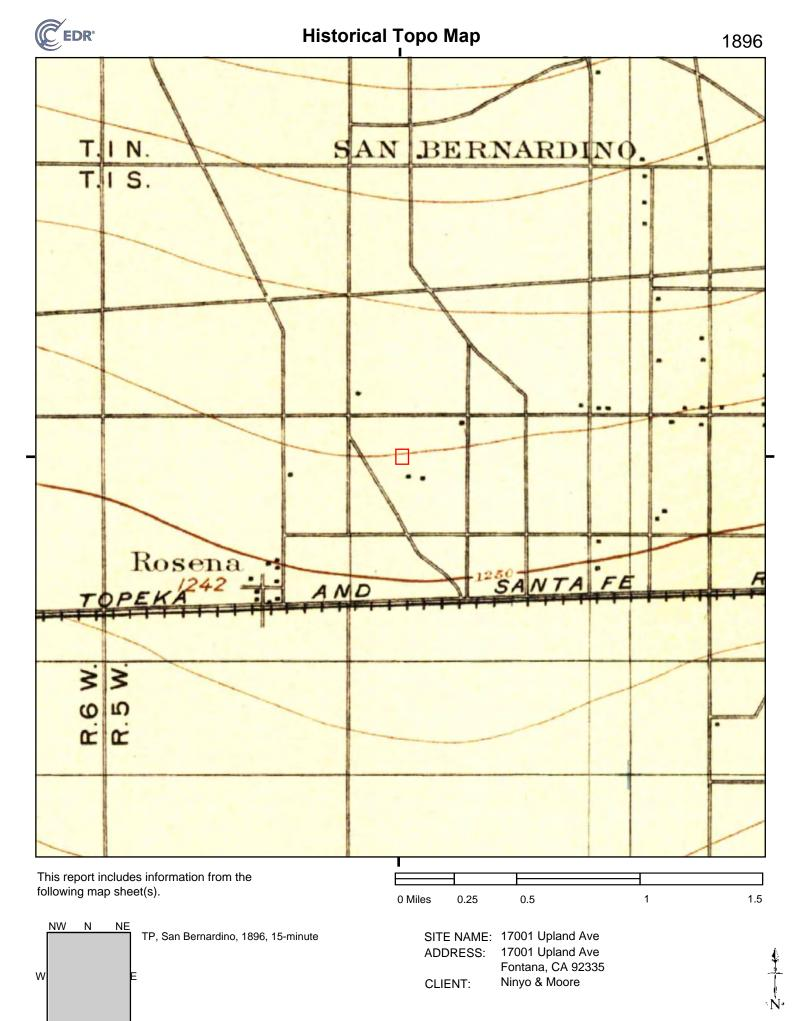
SITE NAME: 17001 Upland Ave ADDRESS: 17001 Upland Ave

17001 Upland Ave Fontana, CA 92335

CLIENT: Ninyo & Moore







### **APPENDIX F**

Qualification of the Environmental Professionals

# PATRICK CULLIP, ENV SP, EIT PROJECT ENVIRONMENTAL ENGINEER

#### **EDUCATION**

B.S. Mechanical Engineering, Loyola Marymount University, Los Angeles

# REGISTRATIONS AND CERTIFICATIONS

Loss Prevention System (LPS)
OSHA HAZWOPER with annual 8-hour
refreshers

OSHA HAZWOPER Site Supervisor Training

OSHA Excavation Competent Person Certification

First Aid and CPR Training

BNSF Contractor Orientation Safety certified

Transportation Worker Identification Credential (TWIC)

Los Angeles World Airports (LAWA) badge Institute for Sustainable Infrastructure (ISI) Envision Sustainability Professional (ENV SP)

#### **EXPERIENCE HIGHLIGHTS**

Phase I Environmental Site Assessments Phase I Hazardous Materials Assessments Phase I Initial Site Assessments

Hazardous Building Materials Surveys Sampling Surveys

1166 Soil Monitoring

Preliminary Environmental Assessment Removal Action Implementation

Removal Action Completion Reports

Mr. Patrick Cullip has over seven years' experience performing environmental remediation, operations and maintenance (O&M), remediation system installation, groundwater/soil vapor sampling, well installation, underground storage tank (UST) removal, soil contamination removal, dual-phase extractions, aerially-deposited lead (ADL) sampling, geological and geotechnical logging, quarterly groundwater monitoring reports, pilot test reports, design, and oversight projects; conducting environmental site assessments (ESAs), hazardous materials assessments (HMAs), and initial site assessments (ISAs) and feasibility testing; and evaluating regulatory compliance.

#### REPRESENTATIVE PROJECT EXPERIENCE

Phase I ESAs, HMAs, and ISAs – Various Sites, Southern California: Field Manager/Project Engineer, performed numerous Phase I ESAs, HMAs, and ISAs of commercial, industrial, and residential properties throughout Southern California for various financial institutions, land developers, and government agencies. The Phase I ESAs, HMAs, and ISAs included reviewing regulatory files of various government agencies to evaluate the extent and type of impacts at sites, conducting site walks and owner/operator interviews, preparing reports, and project oversight. Mr. Cullip managed the Phase II ESAs performed at several of these properties which included soil gas, soil, and groundwater evaluations.

**Port of Los Angeles, Wilmington, California:** Senior Staff Environmental Engineer, conducted groundwater monitoring on numerous existing monitoring wells, using hand bailers.

AltaMed Health Services Corporation, Los Angeles, California: Field Manager/Project Manager, oversaw 16 simultaneous Phase I and Phase II ESAs for AltaMed properties in Southern California over a short time period as part of AltaMed's bank requirements. The Phase II ESAs included soil, soil gas, groundwater, asbestoscontaining material, lead-based paint, and mold evaluations.

HMA, Harbor UCLA Medical Center, Torrance, California: Field Manager/Project Manager, provided an HMA for the Harbor-UCLA Medical Center Master Plan Environmental Impact Report. The site is an approximately 72-acre parcel occupied with the Harbor UCLA Medical Center (hospital), office buildings, medical research buildings, hazardous waste storage area, helipad, power plant, parking structure, parking lots, and several roads. Areas of potential environmental concern identified during the course of the HMA included asbestos and lead-based paint in on-site building materials, underground storage tanks (USTs) associated with the site power plant, four former leaking underground storage tank (LUST) areas on the site, and three adjacent off-site LUST cases. Ninyo & Moore proposed mitigation measures to render these environmental concerns and impacts to the site less than significant for the identified CEQA thresholds. Mitigation measures to be implemented included following abatement measures outlined in a separate hazardous building materials survey report (performed by Ninyo & Moore), additional site investigation of on-site USTs and on- and off-site LUST cases, and the preparation and implementation of a Soil Management Plan during excavation and grading activities in areas of potential soil contamination.



#### **REPRESENTATIVE PROJECT EXPERIENCE (continued)**

Los Angeles World Airports (LAWA), Landside Access Modernization Program (LAMP), LAX Airport, Los Angeles, California: Project Engineer, conducted an HMA covering approximately 2,000 acres for properties within the footprint of LAMP project, which consisted of modernizing LAX by relieving traffic congestion within the airport and on surrounding street network; improve access options and the travel experience for passengers; and provide connection to the rail system. The scope included site visits and agency data base reviews to identify RECs. The results were incorporated into the environmental documentation for the LAMP program. Provided LAWA with recommendations regarding the limits of construction and locations of future treatment wells. This information was critical in the planning for the LAMP.

Long Beach Unified School District, Long Beach, California: Field Manager, collected soil samples using hand-auger and direct-push methods to assess lead and pesticide contamination from lead-based paint and termiticides along the edges of classroom and administrative buildings at Jordan High School, and prepared reports for government agencies. Sample results were used to determine the extent of contamination and potential associated health risks to field personnel participating in planned remodeling/demolition activities. Prepared the preliminary environmental assessment (PEA) report for sampling and associated remedial action work plan (RAW) for required soil remediation. Oversaw the excavation and removal of contaminated soil, performed confirmation soil sampling and dust monitoring during the removal action, and prepared the removal action completion report (RACR).

Los Angeles World Airports, 2014 Sustainability Report, LAX Airport, Los Angeles, California: Project Engineer, worked with LAWA's Environmental and Land Use Planning Division staff and LAWA's leadership team to prepare the 2014 sustainability report. Supported data collection, evaluated trends, developed graphics, interviewed stakeholders, provided design and layout, and ultimately told a compelling story about LAWA's sustainability efforts. Also supported the redevelopment of LAWA's sustainability program to develop a roadmap and management strategy.

**Caltrans, Various Locations, Southern California:** Senior Staff Environmental Engineer, collected soil samples, using hand-auger methods, of roadside soils to assess aerially deposited lead (ADL) impacts of soil from years of contamination from leaded gasoline. Sample results were used to determine the waste classification for proper disposal and handling of road and highways improvements.

Hazardous Building Materials Surveys (HBMS), Various Sites, Southern California: Lead Sampling Technician, performed field testing and sampling with an X-ray fluorescent (XRF) analyzer for lead in building materials on structures planned for demolition or renovation on commercial, industrial, and residential properties throughout Southern California. Prepared HBMS reports for owner/developer use in hazardous materials abatement and worker safety.

City of Brea, Remedial Action, Tracks at Brea, Segment 3, Brea, California: Senior Staff Environmental Engineer for the Removal Action (RA) of soil contaminated with arsenic and other chemicals of concern along an approximate 0.8 mile length of former railroad tracks planned to be converted to a walking trail and bicycle path. RA activities included dust monitoring, overseeing excavation activities, confirmation soil sampling, clean import soil sampling, communicating with Orange County Health Care Agency representatives, and preparing the RACR.

Riverside County Transportation Commission, On-Call Environmental Services, Riverside County, California: Senior Staff Environmental Engineer providing on-call environmental services under RCTC agreements. Since 1997, Ninyo & Moore has provided Riverside County Transportation Commission (RCTC) responsive and efficient on-call services on a variety of environmental, geotechnical, and materials testing and inspection services to support various transportation design and construction projects throughout Riverside County. A recent task included site investigation of an approximately 6-acre industrial property intended for acquisition for a freeway right-of-way. Based on the investigation results, Ninyo & Moore prepared cost estimates for remediation of metal and hydrocarbon contaminated soil. The remediation cost estimates were defended in court during trial and RCTC was awarded a judgment for two times the amount of the remediation cost estimate.

Alameda Corridor Transportation Authority (ACTA) On-Call Environmental Remediation Services, Los Angeles County, California: The Alameda Corridor is a 20-mile long, \$2.6 billion high-speed rail corridor connecting downtown Los Angeles with the Ports of Los Angeles and Long Beach. The Corridor is being excavated through some of the most historically-used industrial properties in the Los Angeles Basin. Work performed for ACTA included due diligence assessments for acquisition and redevelopment of land, and Phase I and II ESAs.



## Jeff Aguilar, PG Principal Geologist



**EDUCATION** 

BS, Geology, 1986, University of Nebraska

#### REGISTRATIONS/ CERTIFICATIONS

PG 8178 (California)
OSHA 40-hour HAZWOPER with
8-hour refreshers
OSHA 8-hour HAZWOPER Site
Supervisor Training
First Aid and CPR Training

### PROFESSIONAL AFFILIATIONS

South Coast Geological Society

As a Principal Geologist, Mr. Jeff Aguilar has extensive experience as an environmental geologist and project manager and is skilled in portfolio and project management, regulatory and client interactions, technical report writing and data analysis. His areas of expertise include developing investigative scopes of work, cost proposals; permitting; feasibility studies; remedial design and implementation; subcontractor management; operation of treatment systems; compliance monitoring; reporting and regulatory negotiations. He is knowledgeable in the regulatory process of federal, state, and local agencies including the United States Environmental Protection Agency (USEPA), California Regional Water Quality Control Board (RWQCB) Cal-EPA Department of Toxic Substances Control (DTSC), South Coast Air Quality Management District (SCAQMD) and Orange County Health Care Agency (OCHCA).

#### RELEVANT PROJECT EXPERIENCE

Exide Lead Smelter, Vernon, California: Lead geologist retained to investigate and characterize contaminants associated with 100 years' worth of industrial use on a former lead smelter property. Ensured regulatory compliance during the demolition of the property and provided technical review and approval of all reports and regulatory required documents. Calculated and managed the total cleanup cost of the site which was expected to exceed 100 million. Was responsible for tracking and maintaining the budget and management of all subcontractors. Oversaw all fieldwork associated with the project and managed all subcontractor budgets and invoicing. Was involved in all regulatory and legal interactions and worked to ensure that all regulatory deadlines for state and federal agencies were met. Challenges included negotiating with multiple regulatory agencies and interactions with community activists and environmental groups.

**ExxonMobil Portfolio Management, Orange and San Diego Counties, California:** Managed a portfolio of 52 sites across Orange and San Diego County for ExxonMobil. The portfolio was budgeted at 2 million annually and consisted of sites that ranged from needing closure requests to those that needed complete characterization and remediation. Implemented multiple types of remediation at the sites to expedite case closure. Managed a team that closed half of the sites within the first two years. The rapid closure schedule was completed on budget and allowed the client to sell the properties sooner than planned and with limited liability. Challenges included limited budget, a challenging regulatory environment and expedited closure schedules.

**Department of Defense Contractor, Hawthorne, California:** Conducted an expedited due diligence environmental investigation of an oilfield located on an Aerospace company for the Department of Defense. Challenges included limited historical research documents and a limited budget. Phase I and Phase II investigations were completed on time and on budget and the abandoned oilfield wells were successfully located allowing for proposed construction work to proceed without any delay to schedule.

**Aervoe Paint, Compton, California:** As Lead Geologist, I managed the investigation and remediation of a former paint manufacturer. The investigation involved installing multiple wells into the local drinking aquifer which required specialized drilling techniques and well construction to prevent contaminant migration. A specialized

# Jeff Aguilar Principal Geologist

remediation system was designed and constructed to remediate the large contaminant plume which underlay several city blocks. Challenges included limited access on neighboring properties and difficult drilling conditions. The investigation was completed on time and on budget and a site-specific remediation system is currently operating.

Ammunition and Explosives Manufacturer, Hercules, California: Oversaw the investigation of a property with a history of ammunition and explosives manufacturing. The property was to be graded to allow construction of new homes. Expedited Phase II investigations were completed using multiple types of drilling technology and contaminant impacts were located, characterized and remediated. Challenges included multiple types of contaminants and a short timeframe for project completion. Multiple drilling companies were used simultaneously to expedite the investigation and remediation. The project was finished on time allowing the construction of homes to proceed without delay.

Chevron Bulk Terminal Project, El Segundo, California: As Lead Geologist on this project, I oversaw the excavation of ½ mile of pipeline located in a major thoroughfare leading to a bulk terminal in El Segundo. The pipeline was exposed and replaced in sections over a six-month period. During excavation, air monitoring was performed and soil was continually inspected for impacts. Impacted soil was characterized, delineated, excavated and segregated. The characterization and excavation of the soil had to be performed quickly so as not to delay the replacement of the pipeline and to minimize the impact on traffic in the thoroughfare. Negotiations were conducted to reuse the excavated soil at a different construction site therefore saving the client on transportation and disposal costs. Challenges included working in the public right of way and safety of personnel due to traffic and heavy machinery. The project was completed safely, on time and on budget.

**ExxonMobil Groundwater Remediation System Installation, Dana Point, California:** As Lead Geologist, I oversaw the installation of a groundwater extraction system at an operating service station impacted by a historical release. Due to the time lapse between the release and discovery dates, impacted groundwater had traveled a significant distance under nearby streets with high traffic volume. A site-specific remediation system was designed but reaching the downgradient edge of the plume with the remediation system presented a challenge. A specialized drilling subcontractor was utilized to horizontally drill beneath the streets to install remedial piping without disrupting traffic. The vacuum on the remediation system was increased to accommodate the long distances that the impacted groundwater had to be pulled. The system was installed safely and on budget and after three years of operating the system, it had cleaned the site to a level where a No Further Action letter was issued.

Lennar Home Builders, Yorba Linda, California: Oversaw the investigation, characterization and remediation of a 35-acre parcel that was redeveloped for single family residences. The site had multiple impacts to soil from multiple contaminants and had five oil pumping wells that required abandonment prior to site redevelopment. Challenges included multiple stakeholders, challenging terrain and a challenging regulatory environment. A comprehensive remedial action plan was created, approved and implemented. The Orange County Health Care Agency agreed that the site was remediated to their standards and construction was allowed to proceed with no delay. All work was completed safely with little to no impact to the surrounding neighborhood.



475 Goddard, Ste. 200 | Irvine, California 92618 | p. 949.753.7070

ARIZONA | CALIFORNIA | COLORADO | NEVADA | TEXAS | UTAH

ninyoandmoore.com



# APPENDIX F2 HAZARDOUS BUILDING MATERIAL SURVEY



# Hazardous Building Material Survey Fontana Fire District Administration 17001 Upland Avenue Fontana, California 92335

City of Fontana

8353 Sierra Avenue | Fontana, California 92335

September 11, 2023 | Project No. 212385001



Geotechnical | Environmental | Construction Inspection & Testing | Forensic Engineering & Expert Witness

Geophysics | Engineering Geology | Laboratory Testing | Industrial Hygiene | Occupational Safety | Air Quality | GIS







# Hazardous Building Material Survey Fontana Fire District Administration 17001 Upland Avenue Fontana, California 92335

Mr. Christopher Smethurst Senior Engineer City of Fontana 8353 Sierra Avenue | Fontana, California 92335

September 11, 2023 | Project No. 212385001

**Lucas Waide** 

Staff Environmental Scientist Asbestos Building Inspector David M. Kelly, CAC, CRIE, LRC Senior Project Environmental Scientist Certified Asbestos Consultant #23-7217

Stephen J. Waide, CIH, CSP, CIEC, CMC

Principal Environmental Scientist

LGW/DMK/SJW/mlc

## **CONTENTS**

1	INTRO	ODUCTION	1			
2	PURPOSE AND SCOPE OF SERVICES					
3	SITE	BUILDING DESCRIPTION	2			
4	FIELD	LIMITATIONS	2			
5	ASBE	STOS SURVEY	2			
5.1	Asbes	stos Inspection, Sampling, and Quantification	2			
	5.1.1	Visual Inspection	3			
	5.1.2	Sampling Procedures	4			
	5.1.3	Quantification	5			
5.2	Asbes	stos Laboratory Analysis Procedures	5			
6	LCS S	SURVEY	6			
7	INVE	NTORY OF UNIVERSAL WASTES	6			
8	SURV	YEY RESULTS	7			
8.1	Asbes	stos Survey	7			
8.2	Asbes	Asbestos Results Summary				
8.3	Lead-	Containing Surfaces Summary	8			
8.4	Unive	rsal Wastes Inventory	9			
9	RECO	OMMENDATIONS	9			
9.1	Asbes	stos	9			
9.2	Lead		10			
9.3	Unive	rsal Wastes	10			
10	LIMIT	ATIONS	10			
TABL	ES					
1 – Pc	sitive Asb	estos Survey Results	7			
2 – No	n-Asbesto	os Containing Materials Sampled	8			
3 – Ur	niversal Wa	aste Inventory	9			
FIGU	RE					
1 – Sit	te Location	า				
2 – Sit	te Plan					

#### **APPENDICES**

- A Consultant Certificates
- B California Department of Public Health Form 8552
- C Analytical Results and Chain-of-Custody Records
- D Photographs
- E Field Drawings
- F XRF Readings Summary

#### 1 INTRODUCTION

In accordance with the City of Fontana's authorization, Ninyo & Moore has performed a hazardous building material survey in support of upcoming demolition activities of the Fontana Fire District Administration Building located at 17001 Upland Avenue in Fontana, California (the site; Figures 1 and 2). This report has been prepared in accordance with generally accepted environmental science and engineering practices. This report is based on conditions at the site at the time of the sampling activities and provides documentation of our findings and recommendations.

#### 2 PURPOSE AND SCOPE OF SERVICES

The objective of the survey is to provide information about current conditions within the site building regarding the potential presence of asbestos-containing materials (ACM) and lead containing surfaces (LCS) within the building which will require removal prior to the planned demolition activities. For the purposes of this assessment, LCS refers to lead-based paint (LBP), as defined by the California Department of Public Health (CDPH) and United States Department of Housing and Urban Development (HUD).

The scope of services we performed is summarized below:

- Performed a visual reconnaissance of the building to evaluate the possible presence of ACM and LCS.
- Collected 88 bulk samples and submitted these samples to an independent laboratory for analysis of asbestos content. Samples were analyzed in accordance with the United States Environmental Protection Agency (EPA) recommended method of Polarized Light Microscopy (PLM) in accordance with EPA Test Method 600/R-93/116 July 93.
- Collected 161 X-Ray fluorescence (XRF) readings (including calibrations) of potential LCS.
- Performed a visual assessment and quantification of miscellaneous hazardous materials including, but not limited to, fluorescent light bulbs (possible mercury); fluorescent light ballasts (possible polychlorinated biphenyls [PCB]-containing oils); high intensity light bulbs (possible mercury); thermostat switches (possible liquid mercury and/or batteries); emergency lighting and exit signs (possible lead acid or other metal containing batteries or tritium); HVAC and refrigeration systems (possible chlorofluorocarbon [CFC] gas); and other possible hazardous materials that may be impacted during renovation activities.
- Prepared a field drawing showing suspect ACM and positive XRF sampling locations.
- Prepared this report, which presents our data and summarizes field activities, evaluated
  materials, and locations. This report includes a field drawn sample location map, a general
  area building description, laboratory testing information, laboratory test results, and conclusions
  and recommendations.

#### 3 SITE BUILDING DESCRIPTION

The scope of work for this project is limited to one building (Figure 2).

Fontana Fire District Administration is a one-story building with a basement and comprises an approximate 17,000 square foot (SF) area that includes offices, a breakroom, restrooms, storage rooms, janitor closets and a gun range. The ceilings are finished with either laid in ceiling tiles, drywall or glued on ceiling tiles. The interior walls are primarily finished with drywall and some areas are finished with concrete masonry units. The floor is finished with carpet tile, vinyl floor tile or unfinished concrete. The roofing system is finished with rolled on asphalt, gravel and some asphalt shingles. The exterior walls are finished with stucco and some areas are finished with brick and mortar.

#### 4 FIELD LIMITATIONS

Survey activities were limited to the aboveground building of the subject site within our scope. Underground utilities, such as suspect cementitious water lines or suspect insulated/coated gas or electrical lines, were not assessed during survey activities.

Physical limitations, such as inaccessible rooms or spaces, were generally not encountered during survey activities. Since non-destructive sampling techniques were used, there is a possibility that additional suspect materials and/or surfaces may be encountered in inaccessible areas (e.g., interstitial wall and ceiling spaces and canopy soffits) during building renovation and/or demolition activities. For instance, untested thermal system insulation may be present within wall and ceiling cavities and/or behind plumbing and heating fixtures (e.g., sinks, boilers, and radiators). Suspect materials and/or surfaces encountered during building renovation and/or demolition activities that have not been assessed either may be assumed to be asbestos- and/or lead-containing and handled accordingly, or may be sampled and analyzed to assess whether they are asbestos- and/or lead-containing.

#### 5 ASBESTOS SURVEY

The asbestos survey was performed on July 26, 2023, by Mr. Lucas Waide, an EPA Asbestos Building Inspector, under the supervision of Mr. David Kelly, a Division of Occupational Safety and Health (DOSH) Certified Asbestos Consultant (#23-7217). Consultant certificates are presented in Appendix A.

#### 5.1 Asbestos Inspection, Sampling, and Quantification

The survey inspection and sampling procedures were performed in accordance with the guidelines published by the EPA in 40 Code of Federal Regulations (CFR) Part 763 Subpart E,

October 30, 1987 (Asbestos Hazard Emergency Response Act [AHERA]); the EPA guidance document "Asbestos in Buildings: Simplified Sampling Scheme for Friable Surfacing Materials (EPA 560/5-85-030a, October 1985); the National Emission Standards for Hazardous Air Pollutants (NESHAP; 40 CFR Part 61, subpart M); and the South Coast Air Quality Management District (SCAQMD) Rule 1403.

The survey consisted of three parts including: visual inspection, sampling, and quantification of the building materials.

#### 5.1.1 Visual Inspection

Initial observations were made throughout the building to evaluate the presence and condition of accessible suspect materials. Materials which were similar in general appearance were grouped into homogeneous sampling areas (areas in which the materials are uniform in color, texture, construction, or application date), as recommended by the EPA. Each homogeneous area was observed for material type, location, condition, and friability.

The definition of friability is any material containing more than one percent asbestos that, when dry, can be crumbled, pulverized, or reduced to powder by hand pressure. The EPA's NESHAP regulation lists different material categories for ACMs. These categories are used when demolition or renovation projects are being conducted. Each identified suspect homogeneous material was placed in one of the following EPA categories:

- Category I Non-friable NESHAP defines a Category I non-friable ACM as packing, gaskets, resilient floor covering (except sheet flooring products which are considered friable), and asphalt roofing products which contain more than one percent asbestos.
- Category II Non-friable NESHAP defines a Category II non-friable ACM as any material, except for Category I non-friable ACM, which contains more than one percent asbestos and cannot be reduced to a powder by hand pressure when dry.
- Regulated Asbestos Containing Material (RACM) is (a) friable asbestos material, (b)
  Category I nonfriable ACM that has become friable, (c) Category I nonfriable ACM that
  will be or has been subjected to sanding, grinding, cutting or abrading, or (d) Category II
  nonfriable ACM that has a high probability of becoming or has become crumbled,
  pulverized, or reduced to powder by the forces expected to act on the material in the
  course of demolition or renovation operations.

In accordance with the EPA and AHERA, suspect materials were also placed in one of three classifications:

- Surfacing Materials materials generally applied via sprayed or trowel methods,
- Thermal Systems Insulation (TSI) materials generally applied to various mechanical systems, or

Miscellaneous Materials - any materials which do not fit in the Surfacing or TSI classifications.

Since the site is within SCAQMD jurisdiction, all Rule 1403 requirements shall be followed. The SCAQMD Rule 1403 requirements for asbestos emissions from demolition/renovation activities requires a facility survey. The affected facility or facility components shall be thoroughly surveyed for the presence of asbestos prior to any demolition or renovation activity. The survey shall include the inspection, identification, and quantification of all friable, and Class I and Class II nonfriable ACM, and any physical sampling of materials. SCAQMD definitions for asbestos are as follows:

- Asbestos-containing material (ACM) is both friable asbestos-containing material or Class I nonfriable asbestos-containing material.
- Asbestos-containing waste material (ACWM) is any waste that contains commercial asbestos and that is generated by a source subject to the provisions of this rule. ACWM includes, but is not limited to, ACM which is friable, has become friable, or has a high probability of becoming friable, or has been subjected to sanding, grinding, cutting, or abrading, and the waste generated from its disturbance, such as asbestos waste from control devices, particulate asbestos material, asbestos slurries, bags or containers that previously contained asbestos, used asbestos-contaminated plastic sheeting and clothing, and clean-up equipment waste, such as cloth rags or mop heads.
- Class I nonfriable asbestos-containing material is material containing more than one percent (1%) asbestos, and that, when dry, can be broken, crumbled, pulverized, or reduced to powder in the course of demolition or renovation activities. Actions which may cause material to be broken, crumbled, pulverized, or reduced to powder include physical wear and disturbance by mechanical force, such as, but not limited to, sanding, sandblasting, cutting or abrading, improper handling or removal or leaching of matrix binders. Class I nonfriable asbestos-containing material includes, but is not limited to, fractured or crushed asbestos cement products, transite materials, mastic, roofing felts, roofing tiles, cement water pipes and resilient floor covering.
- Class II nonfriable asbestos-containing material is all other material containing more than one percent (1%) asbestos, that is neither friable nor Class I nonfriable.

**Friable asbestos-containing material** - is material containing more than one percent (1%) asbestos, and that, when dry, can be crumbled, pulverized, or reduced to powder by hand pressure.

If asbestos is identified in a sample from a homogeneous area, the entire homogeneous area is considered to contain asbestos. Representative samples were collected from each homogeneous area within the survey area, except areas that were inaccessible, or areas of assumed ACM, within the limitations of the survey.

#### 5.1.2 Sampling Procedures

Following an initial walkthrough, the inspector collected selected samples of accessible materials identified as suspect ACM. EPA, AHERA, NESHAP, and SCAQMD guidelines were used to determine the sampling protocol. Sampling locations were chosen to be

representative of the homogeneous material. Samples of surfacing material were collected in general accordance with the EPA sampling protocol outlined in EPA 560/5-85-030a, October 1985. Representative samples were collected from already damaged areas or areas which were the least visible. Samples of miscellaneous materials were collected as randomly as possible, while attempting to sample already damaged areas so as to minimize disturbance of the material. Generally, one to three samples of each homogeneous material were collected of miscellaneous materials and TSI, if present.

#### 5.1.3 Quantification

Quantities of accessible and/or exposed building materials that were suspected of containing asbestos were estimated by taking approximate measurements in the field. Quantities are presented in SF or linear feet to be used as a guide for contractor estimates on bidding for abatement activities. It is the abatement contractor's responsibility to confirm quantities prior to bidding and removal.

#### 5.2 Asbestos Laboratory Analysis Procedures

Analysis was performed by Eurofins Built Environment Testing (Eurofins), located at 2841 Dow Avenue, Suite 300 in Tustin, California (phone number 866-888-6653). Eurofins is a National Volunteer Laboratory Accreditation Program (NVLAP) accredited laboratory (NVLAP No. 200757-0). A chain-of-custody, documenting the possession of the samples from the time they were collected until analyzed and stored, was submitted with the bulk samples. The original chain-of-custody accompanied the materials at all times. Custody documentation began at the time samples were collected and each transferor retained a copy of the chain-of-custody record.

Analysis was performed by using the bulk sample for visual observation and slide preparation(s) for microscopic examination and identification. The samples were mounted on slides and then analyzed for asbestos (chrysotile, amosite, crocidolite, anthophyllite, and actinolite/tremolite), fibrous non-asbestos constituents (mineral wool, paper, etc.), and non-fibrous constituents. Refractive indices, morphology, color, pleochroism, birefringence, extinction characteristics, and signs of elongation identified asbestos. The same characteristics were used to identify the non-asbestos constituents.

The microscopist visually estimated relative amounts of each constituent by determining the volume of each constituent in proportion to the total volume of the sample, using a stereoscope. The bulk samples were analyzed by PLM with dispersion staining as described by the method of the determination of asbestos in bulk insulation, EPA/600/R-93/116, July 1993. This is a standard method of analysis in optical mineralogy and the currently accepted method for the determination

of asbestos in bulk samples. A suspect material is immersed in a solution of known refractive index and subjected to illumination by polarized light. The characteristic color displays which result enable mineral identification.

#### **6 LCS SURVEY**

The LCS survey was performed on July 26, 2023, by Mr. Edilberto Quintero, a CDPH Lead-Related Construction (LRC) Sampling Technician (#0274). The survey was performed under the supervision of Mr. David Kelly, a CDPH LRC Sampling Technician (#2285) and Mr. William Larkin, a CDPH LRC Inspector/Assessor (#1285). Consultant certificates are presented in Appendix A.

The survey was conducted using a portable Sci-Aps 550 XRF analyzer in accordance with accepted environmental science and engineering practices. The protocol used for selecting components and sampling locations was that contained in the federal HUD "Guidelines for the Evaluation and Control of Lead-Based Paint Hazards in Housing" (Chapter 7 "Lead-Based Paint Inspection"), except the inspection was limited to accessible materials and, once a pattern was recognized for the component results, fewer readings for each component were collected.

The XRF analyzer used for the testing is a direct-reading instrument that determines the concentration of lead in painted surfaces by subjecting the surfaces to energy from a small radioactive source. When the instrument is placed against a surface, the energy from the XRF causes the surface to emit X-Rays that are indicative of the chemical make-up of the surface coating(s), which the XRF then analyzes. The instrument was calibrated to the manufacturer's specifications and the calibration was checked, at least every four hours and at the beginning and completion of each set of readings, against known lead sample standards produced by the National Institute of Standards and Testing. The XRF instrument measures lead in units of milligrams per square centimeter (mg/cm²). A total of 161 XRF readings were collected (including calibration checks) over the course of the survey activities.

The CDPH requires that, after a lead evaluation is performed, a copy of CDPH form 8552 "Lead Hazard Evaluation Report" should be submitted. Ninyo & Moore has faxed this form to the CDPH and a copy is included in Appendix B.

#### 7 INVENTORY OF UNIVERSAL WASTES

A visual evaluation of the building was performed to quantify miscellaneous hazardous building materials. This included, but was not limited to, potential mercury-containing thermostats, switches, and fluorescent light tubes; items potentially containing PCBs; potential tritium or

6

battery-containing exit signs; and potential CFC-containing refrigeration systems within HVAC units.

#### 8 SURVEY RESULTS

The following sections describe the survey and inventory results.

#### 8.1 Asbestos Survey

A total of 88 samples of suspect ACM were collected and transferred under chain of custody procedures to Eurofins for analysis. The lower limit of reliable detection for asbestos using the PLM method is approximately 1 percent by volume. In the state of California, DOSH regulations define asbestos containing construction materials if one sample from a homogeneous area contains asbestos content of greater than one tenth of 1 percent (>0.1 percent) which is confirmed by PLM point count analysis (PLM 400- or 1000-point count analysis). Materials in which no asbestos was detected are defined in the laboratory report as "None detected." Inaccessible suspect ACM that are suspect of being ACM are noted to be assumed asbestos containing.

#### 8.2 Asbestos Results Summary

Based on observations and the analytical results of bulk samples collected during the survey, ACM was detected within the building. The building materials which were sampled and found to be ACM are summarized in Table 1. The building materials which were sampled and found to be non-asbestos containing are summarized in Table 2. A copy of the laboratory analytical report and chain-of-custody records are presented in Appendix C. General photographic documentation of the building and areas sampled is presented in Appendix D. The sample locations of the suspected ACM are shown on the field drawing presented in Appendix E.

Table 1 – Positive Asbestos Survey Results								
Sample No. from COC	HA No.	Material	Location	Friable	Condition	Approximate Quantity/ Asbestos Content	Photograph No.	
34 – 36	12	Stucco with Barrier Paper	Exterior walls	Yes	Intact	900 SF White stucco: ND Gray stucco: ND Black barrier paper: 2% CH	2	
65 – 67	21	12"x12" Tan VFT with Mastic	Room 124 and gun range floors	No	Intact	925 SF Tan floor tile: ND Brown mastic: 3% CH	3	

#### Notes:

CH - chrysotile

COC - chain of custody

HA - homogeneous

ND – non detect

No. - number

SF – square feet

VFT - vinyl floor tile

" – inches

Please note that quantities of ACM are approximate. It is the abatement contractor's responsibility to confirm quantities prior to bidding and removal activities.

Table 2 – Non-Asbestos Containing Materials Sampled					
Sample No. from COC HA No.		Sample Material Descriptions	Material Location		
01 – 03	1	Core (gravel)	Roof		
04 – 06	2	Core (asphalt shingles)	Roof		
07 – 09	3	Parapet Wall	Roof		
10 – 12	4	Penetration Mastic	Roof		
13 – 15	5	Flashing mastic	Roof		
16 – 18	6	Mastic behind TPO wall	Roof		
19 – 21	7	HVAC ducting mastic	Roof		
22 – 24	8	White caulking on flashing	Roof		
25 – 27	9	Core (rolled on roof)	Roof		
28 – 30	10	Door and window caulking	Exterior doors and windows		
31 – 33	11	Brick and mortar	Exterior walls		
37 – 39	13	Concrete	Mechanical and electrical room walls		
40 – 42	14	Drywall with joint compound	Mechanical room walls		
43 – 49	15	2'x4' Laid-in ceiling tile	Hallway, room 115, kitchen (129) and Office (126) ceilings		
50 – 52	16	HVAC ducting mastic	Mechanical room		
53 – 55	17	Grout and thin set	Lobby, unisex restroom (gun range), and Men's restroom		
56 – 58	18	Black carpet with glue	Rooms 109, 122 and 123 floors		
59 – 61	19	12"x12" Teal VFT with glue	Room 115		
62 – 64	20	White caulking (sinks, toilets)	Men's restroom, women's restroom, unisex restroom		
68 – 70			Hallway, room 133 and room 136 walls		
71 – 75	23	12"x12" Carpet tile with glue	Hallway and room 142 floors		
76 – 82	24	Drywall with joint compound	Interior walls		
83 – 85	25	12"x12" Ceiling tile with mastic	Gun range ceiling		
86 – 88	26	CMU with mortar	Gun range walls		

Notes:

CMU – concrete masonry unit

COC – chain of custody

HA - homogeneous

HVAC - heating, ventilation, and air-conditioning

No. - number

TPO – thermoplastic polyolefin

VFT - vinyl floor tile

' - foot " – inches

#### 8.3 Lead-Containing Surfaces Summary

Federal efforts to regulate LBP began with the LBP Poison Prevention Act in 1971. In 1973, the Consumer Product Safety Commission (CPSC) defined LBP as paint having lead content equal to or greater than 0.5 percent by weight (1.0 mg/cm² by XRF) in a dry film of newly applied paint. In 1978, the CPSC lowered the allowable lead levels in new paint to 0.06 percent which is considered lead containing paint (LCP). HUD developed guidelines relating to HUD facilities that specified lead content of 0.5 percent as an action level in determining the need for corrective action. In Los Angeles County a more stringent action level is established for LBP at 0.7 mg/cm²

(Los Angeles County Code, Title 11, Chapter 11.28, Section 11.28.010 C) and is utilized for this survey. Federal and State DOSH do not define the amount of lead in paint to a regulatory requirement, rather the activities, or task, define when the regulation is in effect. Both Federal and State standards use the term "trigger task" activities. In the work place, employers must make certain assumptions of the exposure levels and comply with regulations based on the level of disturbance rather than the lead level.

A total of 161 XRF readings were collected from the representative testing combinations (e.g., unique combination of room equivalent, building component, substrate, and color) within the building. LBP was not detected within building components with lead content greater than 0.7 mg/cm². However, some building components were reported to have detectable amounts of lead and are subject to DOSH Lead in Construction Standard, Title 8 California Code of Regulations (CCR) 1532.1. When disturbed for construction and/or maintenance purposes, these surfaces are subject to California OSHA exposure assessment requirements and require exposure monitoring to evaluate worker exposure during worker tasks that disturb materials with detectable levels of lead. General photographic documentation is presented in Appendix D. A summary of the XRF analysis data (including the building components with the detectable amounts of lead) that will be impacted by this project is presented in Appendix F.

#### 8.4 Universal Wastes Inventory

Universal wastes were found within the building. The descriptions and locations of universal wastes found to be present are summarized in Table 3.

Table 3 – Universal Waste Inventory						
Hazardous Material Location	Hazardous Material Description	Estimated Quantity				
Fontana Fire District Administration Building						
Throughout interior & basement	4' Fluorescent Light Ballasts	152				
Throughout interior & basement	4' Fluorescent Light Bulbs	304				
Janitor & copy room	Halogen bulbs	12				
Throughout interior	Fire extinguisher	10				
Roof	HVAC Unit	2				
Basement	Paint cans	30				
Notes: & - and ' - foot						

#### 9 RECOMMENDATIONS

The following recommendations are provided.

#### 9.1 Asbestos

 The identified ACM in Table 1 should not be disturbed by unauthorized personnel. Prior to demolition activities which would disturb identified ACM, a licensed abatement removal contractor should remove the ACM. The licensed abatement contractor must maintain current licenses as required by applicable state or local jurisdictions for the removal, transporting, disposal, or other regulated activities.

- Applicable laws and regulations should be followed, including those provisions requiring notification to regulatory agencies, building occupants, demolition contractors, and workers of the presence of asbestos.
- Asbestos abatement monitoring consulting services should be performed by a third-party environmental consultant, to include oversight of abatement contractor activities to be performed in accordance with the abatement specifications, daily air monitoring, clearances, verification of complete removal of hazardous materials, and preparation of a closeout report summarizing the abatement activities.

#### 9.2 Lead

- Based on the survey and sampling activities, no LBP was detected. However, the indetified LCS should not be disturbed by unauthorized personnel. All disturbances and removal activities should be performed by a licensed abatement contractor with certified lead personnel. All lead related removal activities should be performed in accordance with the DOSH Lead in Construction Standard, Title 8 CCR 1532.1.
- Proper LCS waste stream categorization is required for lead components which will be removed. Prior to disposal, a composite sample of the representative LCS material should be analyzed for total lead for comparison with the Total Threshold Limit Concentration in accordance with EPA reference method SW-846. If the concentration of total lead is greater than or equal to 1,000 milligrams per kilogram (mg/kg), the LCS waste material must be disposed at a landfill which can receive such wastes. If the concentration is less than 50 mg/kg the sample may be disposed as construction debris, if it is to remain in California. If the total lead result is greater than or equal to 50 mg/kg and less than 1,000 mg/kg, the sample must be further analyzed for soluble lead by the Waste Extraction Test for comparison with the Soluble Threshold Limit Concentration as described in Title 22 CCR 66261.24a. Additionally, if the result is greater than or equal to 100 mg/kg the sample must be further analyzed for leachable lead by the Toxicity Characteristic Leaching Procedure for comparison with the Resource Conservation and Recovery Act (RCRA) limits. Based on the results of the soluble and leachable analysis the waste material may require disposal as a RCRA-Hazardous waste or non-RCRA- (California-) Hazardous waste.

#### 9.3 Universal Wastes

Universal wastes discussed in this report (Table 3), should be removed and properly recycled or disposed by the contractor during demolition activities. Contractor should provide proper manifesting for all hazardous materials removed and recycled to prove the disposal of all materials was completed in accordance with local, state, and federal requirements.

#### **10 LIMITATIONS**

Ninyo & Moore's opinions and recommendations regarding environmental conditions, as presented in this report, are based on limited sampling and chemical analysis. Further assessment of potential adverse environmental impacts may be accomplished by a more


comprehensive assessment. The samples collected and used for testing, and the observations made, are believed to be representative of the area(s) evaluated. However, if additional suspect ACMs or LCS are encountered during renovation activities, these materials should be sampled by qualified personnel, and analyzed for content prior to further disturbance. In addition, please note that quantities of ACMs are approximate. These numbers should be confirmed prior to removal or repair activities.

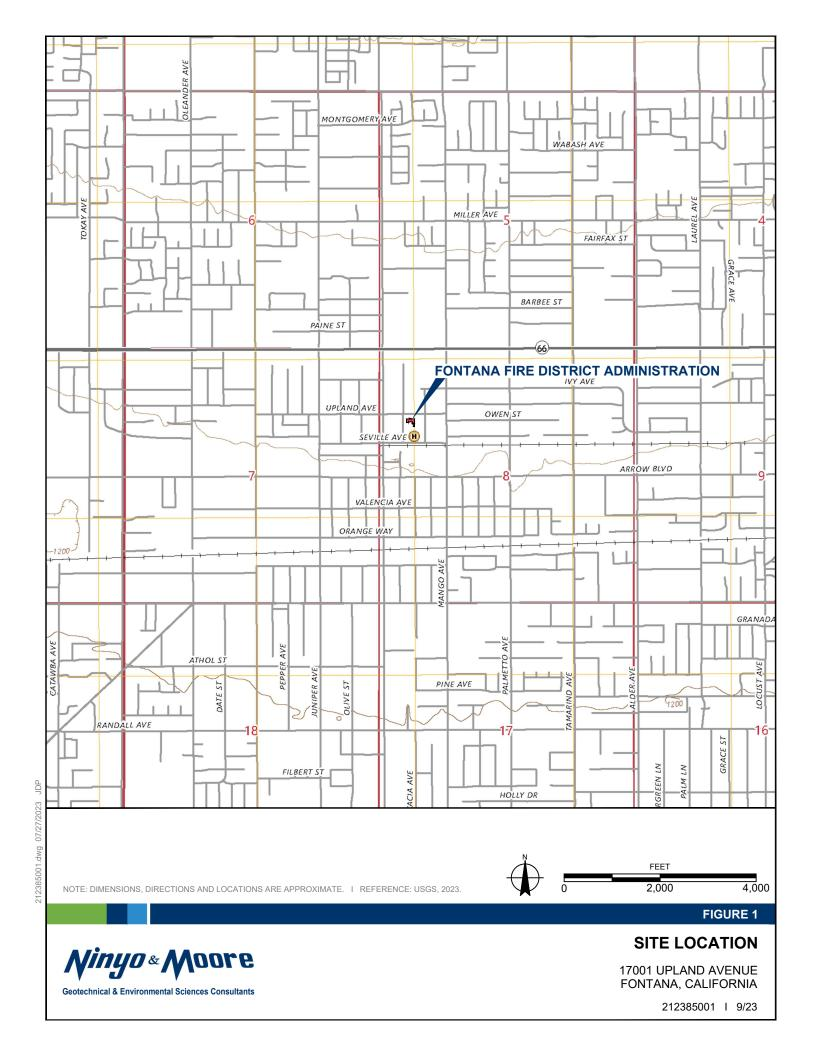
The environmental services described in this report have been conducted in general accordance with current regulatory guidelines and the standard-of-care exercised by environmental consultants performing similar work in the project area. No warranty, expressed or implied, is made regarding the professional opinions presented in this report. Variations in site conditions may exist and conditions not observed or described in this report may be encountered during subsequent activities.

This document is intended to be used only in its entirety. No portion of the document, by itself, is designed to completely represent any aspect of the project described herein. Ninyo & Moore should be contacted if the reader requires any additional information, or has questions regarding content, interpretations presented, or completeness of this document.

The environmental interpretations and opinions contained in this report are based on the results of laboratory tests and analyses intended to detect the presence and concentration of specific chemical or physical constituents in samples collected from the subject site. The testing and analyses have been conducted by an independent laboratory which is certified by the State of California to conduct such tests. Ninyo & Moore has no involvement in, or control over, such testing and analysis. Ninyo & Moore, therefore, disclaims responsibility for any inaccuracy in such laboratory results.

Our conclusions, recommendations, and opinions are based on an analysis of the observed site conditions. It should be understood that the conditions of a site can change with time as a result of natural processes or the activities of man at the subject site or nearby sites. In addition, changes to the applicable laws, regulations, codes, and standards of practice may occur due to government action or the broadening of knowledge. The findings of this report may, therefore, be invalidated over time, in part or in whole, by changes over which Ninyo & Moore has no control.







LEGEND.

SITE BOUNDARY

NOTE: DIMENSIONS, DIRECTIONS AND LOCATIONS ARE APPROXIMATE. I REFERENCE: GOOGLE EARTH, 2023.



## FIGURE 2

### **SITE PLAN**

17001 UPLAND AVENUE FONTANA, CALIFORNIA

212385001 I 9/23

Winyo & Moore

Geotechnical & Environmental Sciences Consultants

# **APPENDIX A**

**Consultant Certificates** 

# Certificate Of Completion

**Asbestos Building Inspector Initial Course** 

DOSH #:CA-015-05

**Lucas Waide** 

ABII0612230011N35193

Edwin Velasco

**Principal Instructor** 

6/12/2023

**Course Start Date** 

6/14/2023

Course End Date

1,1.0.14

Michael W. Horner
Training Director

6/14/2023

6/14/2024

Exam Date

**Expiration Date** 

This course satisfies the education requirements for Asbestos accreditation under the Toxic Substances Control Act, Title II. This course has been approved by the Department of Industrial Relations, Division of Occupational Safety and Health of the State of California



NATEC International, Inc.

National Association of Training and Environmental Consulting



NTERNATIONAL 1100 Technology Circle, Suite A, Anaheim, CA 92805 · www.natecintl.com · 800-969-3228



# STATE OF CALIFORNIA DEPARTMENT OF PUBLIC HEALTH



# LEAD-RELATED CONSTRUCTION CERTIFICATE

INDIVIDUAL:

**CERTIFICATE TYPE:** 

**NUMBER:** 

**EXPIRATION DATE:** 

G I

Lead Sampling Technician

LRC-00000274

4/10/2024

**Edilberto Quintero** 

Disclaimer: This document alone should not be relied upon to confirm certification status. Compare the individual's photo and name to another valid form of government issued photo identification. Verify the individual's certification status by searching for Lead-Related Construction Professionals at www.cdph.ca.gov/programs/clppb or calling (800) 597-LEAD

DEPARTMENT OF INDUSTRIAL RELATIONS

Division of Occupational Safety and Health

Asbestos Certification & Training Unit

1750 Howe Avenue, Suite 460

Sacramento, CA 95815

(916) 574-2993 Grade That Depart dir ca.gov/dostreatbestos bed actu@dir.ca.gov

208297217C

473

477

March 28, 2023

David M Kelly 26015 Okuma Road Manifee CA 92584

Dear Certified Asbestos Consultant or Technician:

Congratulations, you have passed your certification examination!

Enclosed is your certification card. To maintain your certification, please abide by the rules printed on the back of the certification card.

Your certification is valid for a period of one year. If you wish to renew your certification, you must apply for renewal at least 60 days <u>before</u> the expiration date shown on your card in accordance with Title 8, California Code of Regulations, Division 1, Chapter 3.2, Article 2.6, Section 341.15(h) (1).

Please keep and do not send copies of your required AHERA refresher renewal certificates to the Division until you apply for renewal of your certification.

Please submit via U.S. Postal Service or other carrier, of any changes in your mailing or work address within 15 days of the change.

Sincerely,

Kevin Graulich

Principal Safety Engineer

Attachment: Certification Card

cc: File





# STATE OF CALIFORNIA DEPARTMENT OF PUBLIC HEALTH



# LEAD-RELATED CONSTRUCTION CERTIFICATE

INDIVIDUAL: C

**CERTIFICATE TYPE:** 

**NUMBER:** 

**EXPIRATION DATE:** 

Lead Sampling Technician

LRC-00002285

10/22/2023

**David Kelly** 

Disclaimer: This document alone should not be relied upon to confirm certification status. Compare the individual's photo and name to another valid form of government issued photo identification. Verify the individual's certification status by searching for Lead-Related Construction Professionals at www.cdph.ca.gov/programs/clppb or calling (800) 597-LEAD



# STATE OF CALIFORNIA DEPARTMENT OF PUBLIC HEALTH



## LEAD-RELATED CONSTRUCTION CERTIFICATE

INDIVIDUAL:

**CERTIFICATE TYPE:** 

NUMBER:

**EXPIRATION DATE:** 



Lead Inspector/Assessor

LRC-00001285

7/3/2023

Lead Project Monitor

LRC-00001284

7/3/2023

William Larkin

Disclaimer: This document alone should not be relied upon to confirm certification status. Compare the individual's photo and name to another valid form of government issued photo identification. Verify the individual's certification status by searching for Lead-Related Construction Professionals at <a href="https://www.cdph.ca.gov/programs/clppb">www.cdph.ca.gov/programs/clppb</a> or calling (800) 597-LEAD

# **APPENDIX B** California Department of Public Health Form 8552

### **LEAD HAZARD EVALUATION REPORT**

Section 1 — Date of Lead Hazard Evaluation 07/26/2022					
Section 2 — Type of Lead Hazard Evaluation (Check one box only)					
✓ Lead Inspection Risk assessment	Cle	arance Inspection (	Othe	er (specify)	
Section 3 — Structure Where Lead Hazard Eval	luation	Was Conducted			_
Address [number, street, apartment (if applicable)]		City		County	Zip Code
17001 Upland Avenue		Fontana		San Bernardino	92335
Construction date (year) of structure  Multi-unit building School or daycare Single family dwelling  Other Administration Building		ilding	Children living in structure?  Yes Vo  Don't Know		
Section 4 — Owner of Structure (if business/ag	ency, li	st contact person)			
Name			Tele	phone number	
City of Fontana - Christopher Smethurst					
Address [number, street, apartment (if applicable)]		City		State	Zip Code
8353 Sierra Avenue		Fontana		CA	92335
Section 5 — Results of Lead Hazard Evaluation	(check	c all that apply)			
✓ No lead-based paint detected Intac  No lead hazards detected Lead-contamina		ased paint detected t found Lead-contar	ninat	Deteriorated lead-base ted soil found Other	
Section 6 — Individual Conducting Lead Hazard	d Evalu	ation			
Name			Telephone number		
Edilberto Quintero			94	9-753-7070	
Address [number, street, apartment (if applicable)]		City		State	Zip Code
475 Goddard, Ste 200		Irvine		Califronia	92618
CDPH certification number	Sigr	nature	_		Date
#0274		( quin	ce	ro	7/26/2022
Name and CDPH certification number of any other individ	duals cor	nducting sampling or testing	(if ap	pplicable)	
Section 7 — Attachments					
<ul> <li>A. A foundation diagram or sketch of the structure indicating the specifc locations of each lead hazard or presence of lead-based paint;</li> <li>B. Each testing method, device, and sampling procedure used;</li> <li>C. All data collected, including quality control data, laboratory results, including laboratory name, address, and phone number.</li> </ul>					
First copy and attachments retained by inspector  Third copy only (no attachments) mailed or faxed to:					
Childhood L 850 Marina Richmond, (			oning way,	g Prevention Branch Report Building P, Third Floor	s

# **APPENDIX C** Analytical Results and Chain-of-Custody Records



Report for:

**David Kelly** Ninyo & Moore - Irvine 475 Goddard Suite 200 Irvine, CA 92618

Eurofins EPK Built Environment Testing, LLC Project: 212385001; 8353 Sierra Ave

Regarding:

EML ID: 3332501

Approved by:

Dates of Analysis:

Asbestos PLM: 07-31-2023 and 08-01-2023

EMLab ID: 3332501, Page 1 of 25

Approved Signatory Danny Li

Service SOPs: Asbestos PLM (EPA 40CFR App E to Sub E of Part 763 & EPA METHOD 600/R-93-116, SOP EM-AS-S-1267) NVLAP Lab Code 200757-0

All samples were received in acceptable condition unless noted in the Report Comments portion in the body of the report. The results relate only to the samples as received and tested. The results include an inherent uncertainty of measurement associated with estimating percentages by polarized light microscopy. Measurement uncertainty data for sample results with >1% asbestos concentration can be provided when requested.

Eurofins EPK Built Environment Testing, LLC ("the Company"), a member of the Eurofins Built Environment Testing group of companies, shall have no liability to the client or the client's customer with respect to decisions or recommendations made, actions taken or courses of conduct implemented by either the client or the client's customer as a result of or based upon the Test Results. In no event shall the Company be liable to the client with respect to the Test Results except for the Company's own willful misconduct or gross negligence nor shall the Company be liable for incidental or consequential damages or lost profits or revenues to the fullest extent such liability may be disclaimed by law, even if the Company has been advised of the possibility of such damages, lost profits or lost revenues. In no event shall the Company's liability with respect to the Test Results exceed the amount paid to the Company by the client therefor.

2841 Dow Avenue, Suite 300, Tustin, CA 92780 (800) 651-4802 www.eurofinsus.com/Built

Client: Ninyo & Moore - Irvine

C/O: David Kelly

Re: 212385001; 8353 Sierra Ave

Date of Sampling: 07-26-2023 Date of Receipt: 07-27-2023 Date of Report: 08-01-2023

### ASBESTOS PLM REPORT

**Total Samples Submitted:** 

**Total Samples Analyzed:** 88

88

Lab ID-Version 1: 16195824-1

Lab ID-Version 1: 16195825-1

Lab ID-Version 1: 16195826-1

EMLab ID: 3332501, Page 2 of 25

**Total Samples with Layer Asbestos Content > 1%:** 6

### Location: 01, Roof, Core(Gravel)

0 17		
Sample Layers	Asbestos Content	
White Roofing Material	ND	
Black Roofing Material	ND	
Composite Non-Asbestos Content: 20% Glass Fibers		
-	10% Synthetic Fibers	
Sample Composite Homogeneity:	Poor	

### Location: 02, Roof, Core(Gravel)

Sample Layers	Asbestos Content
White Roofing Material	ND
Black Roofing Material	ND
Composite Non-Asbestos Content:	20% Glass Fibers 10% Synthetic Fibers
Sample Composite Homogeneity:	Poor

### Location: 03, Roof, Core(Gravel)

Sample Layers	Asbestos Content	
White Roofing Material	ND	
Black Roofing Material	ND	
Composite Non-Asbestos Content: 20% Glass Fibers 10% Synthetic Fibers		
Sample Composite Homogeneity:	Poor	

The test report shall not be reproduced except in full, without written approval of the laboratory. The report must not be used by the client to claim product certification, approval, or endorsement by NVLAP, NIST, or any agency of the federal government. The Company reserves the right to dispose of all samples after a period of thirty (30) days, according to all state and federal guidelines, unless otherwise specified.

Inhomogeneous samples are separated into homogeneous subsamples and analyzed individually. ND means no fibers were detected. When detected, the minimum detection and reporting limit is less than 1% unless point counting is performed. Floor tile samples may contain large amounts of interference material and it is recommended that the sample be analyzed by gravimetric point count analysis to lower the detection limit and to aid in asbestos identification.

2841 Dow Avenue, Suite 300, Tustin, CA 92780 (800) 651-4802 www.eurofinsus.com/Built

Lab ID-Version‡: 16195827-1

EMLab ID: 3332501, Page 3 of 25

Client: Ninyo & Moore - Irvine

C/O: David Kelly

Re: 212385001; 8353 Sierra Ave

Date of Sampling: 07-26-2023

Date of Receipt: 07-27-2023

Date of Report: 08-01-2023

ASBESTOS PLM REPORT

Location: 04, Roof, Core(Shingles Asphalt)

Sample Layers	Asbestos Content	
Black Roofing Shingle with Pebbles 1	ND	
Black Roofing Shingle with Pebbles 2	ND	
Black Roofing Shingle with Pebbles 3	ND	
Black Roofing Felt 1	ND	
Black Roofing Felt 2	ND	
Composite Non-Asbestos Content: 30% Glass Fibers		
Sample Composite Homogeneity:	Good	

The test report shall not be reproduced except in full, without written approval of the laboratory. The report must not be used by the client to claim product certification, approval, or endorsement by NVLAP, NIST, or any agency of the federal government. The Company reserves the right to dispose of all samples after a period of thirty (30) days, according to all state and federal guidelines, unless otherwise specified.

Inhomogeneous samples are separated into homogeneous subsamples and analyzed individually. ND means no fibers were detected. When detected, the minimum detection and reporting limit is less than 1% unless point counting is performed. Floor tile samples may contain large amounts of interference material and it is recommended that the sample be analyzed by gravimetric point count analysis to lower the detection limit and to aid in asbestos identification.

2841 Dow Avenue, Suite 300, Tustin, CA 92780 (800) 651-4802 www.eurofinsus.com/Built

Lab ID-Version‡: 16195828-1

Lab ID-Version 1: 16195829-1

Lab ID-Version†: 16195830-1

EMLab ID: 3332501, Page 4 of 25

Client: Ninyo & Moore - Irvine

C/O: David Kelly

Re: 212385001; 8353 Sierra Ave

Date of Sampling: 07-26-2023 Date of Receipt: 07-27-2023 Date of Report: 08-01-2023

### ASBESTOS PLM REPORT

**Location: 05, Roof, Core(Shingles Asphalt)** 

Sample Layers	Asbestos Content
Black Roofing Shingle with Pebbles 1	ND
Black Roofing Shingle with Pebbles 2	ND
Black Roofing Shingle with Pebbles 3	ND
Black Roofing Felt 1	ND
Black Roofing Felt 2	ND
Composite Non-Asbestos Content:	30% Glass Fibers
Sample Composite Homogeneity:	Good

Location: 06, Roof, Core(Shingles Asphalt)

Sample Layers	Asbestos Content	
Black Roofing Shingle with Pebbles 1	ND	
Black Roofing Shingle with Pebbles 2	ND	
Black Roofing Shingle with Pebbles 3	ND	
Black Roofing Felt 1	ND	
Black Roofing Felt 2	ND	
Composite Non-Asbestos Content: 30% Glass Fibers		
Sample Composite Homogeneity:	Good	

Location: 07, Roof, Perapet Wall

Location: 07, Root, 1 crapet Wan	Eas ID Version, Totalogo 1
Sample Layers	Asbestos Content
White Roofing Material	ND
Black Roofing Material	ND
Brown Fibrous Material	ND
Composite Non-Asbestos Content:	20% Glass Fibers 10% Cellulose 10% Synthetic Fibers
Sample Composite Homogeneity:	Good

The test report shall not be reproduced except in full, without written approval of the laboratory. The report must not be used by the client to claim product certification, approval, or endorsement by NVLAP, NIST, or any agency of the federal government. The Company reserves the right to dispose of all samples after a period of thirty (30) days, according to all state and federal guidelines, unless otherwise specified.

Inhomogeneous samples are separated into homogeneous subsamples and analyzed individually. ND means no fibers were detected. When detected, the minimum detection and reporting limit is less than 1% unless point counting is performed. Floor tile samples may contain large amounts of interference material and it is recommended that the sample be analyzed by gravimetric point count analysis to lower the detection limit and to aid in asbestos identification.

2841 Dow Avenue, Suite 300, Tustin, CA 92780 (800) 651-4802 www.eurofinsus.com/Built

EMLab ID: 3332501, Page 5 of 25

Client: Ninyo & Moore - Irvine C/O: David Kelly

Re: 212385001; 8353 Sierra Ave

Date of Sampling: 07-26-2023 Date of Receipt: 07-27-2023 Date of Report: 08-01-2023

### ASBESTOS PLM REPORT

Lab ID-Version‡: 16195831-1

Sample Layers	Asbestos Content
White Roofing Material	ND
Black Roofing Material	ND
Brown Fibrous Material	ND
Composite Non-Asbestos Content:	20% Glass Fibers 10% Cellulose 10% Synthetic Fibers
Sample Composite Homogeneity:	Good

The test report shall not be reproduced except in full, without written approval of the laboratory. The report must not be used by the client to claim product certification, approval, or endorsement by NVLAP, NIST, or any agency of the federal government. The Company reserves the right to dispose of all samples after a period of thirty (30) days, according to all state and federal guidelines, unless otherwise specified.

Inhomogeneous samples are separated into homogeneous subsamples and analyzed individually. ND means no fibers were detected. When detected, the minimum detection and reporting limit is less than 1% unless point counting is performed. Floor tile samples may contain large amounts of interference material and it is recommended that the sample be analyzed by gravimetric point count analysis to lower the detection limit and to aid in asbestos identification.

2841 Dow Avenue, Suite 300, Tustin, CA 92780 (800) 651-4802 www.eurofinsus.com/Built

Lab ID-Version‡: 16195832-1

Lab ID-Version 1: 16195833-1

EMLab ID: 3332501, Page 6 of 25

Client: Ninyo & Moore - Irvine

C/O: David Kelly

Re: 212385001; 8353 Sierra Ave

Date of Sampling: 07-26-2023 Date of Receipt: 07-27-2023 Date of Report: 08-01-2023

### ASBESTOS PLM REPORT

Location: 09, Roof, Perapet Wall

Sample Layers	Asbestos Content
White Roofing Material	ND
Black Roofing Material	ND
Brown Fibrous Material	ND
Composite Non-Asbestos Content:	20% Glass Fibers 10% Cellulose 10% Synthetic Fibers
Sample Composite Homogeneity:	Good

### Location: 10, Roof, Penetration Mastic

Sample Layers **Asbestos Content** White Roofing Material ND **Black Roofing Mastic** ND **Composite Non-Asbestos Content:** 5% Cellulose **Sample Composite Homogeneity:** Good

### Location: 11, Roof, Penetration Mastic

Location: 11, Roof, Penetration Mastic	Lab ID-Version‡: 16195834-1
Sample Layers	Asbestos Content
White Roofing Material	ND
Black Roofing Mastic	ND
Composite Non-Asbestos Content:	5% Cellulose
Sample Composite Homogeneity:	Good

### Location: 12. Roof. Penetration Mastic

<b>Location: 12, Roof, Penetration Mastic</b>	Lab ID-Version‡: 16195835-1
Sample Layers	Asbestos Content
White Roofing Material	ND
Black Roofing Mastic	ND
Composite Non-Asbestos Content:	5% Cellulose
Sample Composite Homogeneity:	Good

The test report shall not be reproduced except in full, without written approval of the laboratory. The report must not be used by the client to claim product certification, approval, or endorsement by NVLAP, NIST, or any agency of the federal government. The Company reserves the right to dispose of all samples after a period of thirty (30) days, according to all state and federal guidelines, unless otherwise specified.

Inhomogeneous samples are separated into homogeneous subsamples and analyzed individually. ND means no fibers were detected. When detected, the minimum detection and reporting limit is less than 1% unless point counting is performed. Floor tile samples may contain large amounts of interference material and it is recommended that the sample be analyzed by gravimetric point count analysis to lower the detection limit and to aid in asbestos identification.

2841 Dow Avenue, Suite 300, Tustin, CA 92780 (800) 651-4802 www.eurofinsus.com/Built

Lab ID-Version : 16195836-1

Lab ID-Version 1: 16195837-1

Lab ID-Version 1: 16195838-1

Lab ID-Version 1: 16195839-1

EMLab ID: 3332501, Page 7 of 25

Client: Ninyo & Moore - Irvine

C/O: David Kelly

Re: 212385001; 8353 Sierra Ave

Date of Sampling: 07-26-2023 Date of Receipt: 07-27-2023 Date of Report: 08-01-2023

### ASBESTOS PLM REPORT

**Location: 13, Roof, Flashing Mastic** 

Sample Layers	Asbestos Content
Black Mastic	ND
Sample Composite Homogeneity:	Good

**Location: 14. Roof. Flashing Mastic** 

Sample Layers	Asbestos Content
Black Mastic	ND
Sample Composite Homogeneity:	Good

Location: 15, Roof, Flashing Mastic

Sample Layers	Asbestos Content
Black Mastic	ND
Sample Composite Homogeneity:	Good

Location: 16. Roof, Mastic Behind TPO Wall

	•
Sample Layers	Asbestos Content
Black Mastic	ND
Sample Composite Homogeneity:	Good

The test report shall not be reproduced except in full, without written approval of the laboratory. The report must not be used by the client to claim product certification, approval, or endorsement by NVLAP, NIST, or any agency of the federal government. The Company reserves the right to dispose of all samples after a period of thirty (30) days, according to all state and federal guidelines, unless otherwise specified.

Inhomogeneous samples are separated into homogeneous subsamples and analyzed individually. ND means no fibers were detected. When detected, the minimum detection and reporting limit is less than 1% unless point counting is performed. Floor tile samples may contain large amounts of interference material and it is recommended that the sample be analyzed by gravimetric point count analysis to lower the detection limit and to aid in asbestos identification.

2841 Dow Avenue, Suite 300, Tustin, CA 92780 (800) 651-4802 www.eurofinsus.com/Built

Lab ID-Version : 16195840-1

Lab ID-Version 1: 16195841-1

Lab ID-Version 1: 16195842-1

Lab ID-Version\*: 16195843-1

EMLab ID: 3332501, Page 8 of 25

Client: Ninyo & Moore - Irvine

C/O: David Kelly

Re: 212385001; 8353 Sierra Ave

Date of Sampling: 07-26-2023 Date of Receipt: 07-27-2023 Date of Report: 08-01-2023

### ASBESTOS PLM REPORT

Location: 17, Roof, Mastic Behind TPO Wall

Sample Layers	Asbestos Content
Black Mastic	ND
Sample Composite Homogeneity:	Good

### Location: 18. Roof, Mastic Behind TPO Wall

	·
Sample Layers	Asbestos Content
Black Mastic	ND
Sample Composite Homogeneity:	Good

### Location: 19, Roof, HVAC Ducting Mastic

Sample Layers	Asbestos Content
Gray Mastic	ND
Sample Composite Homogeneity:	Good

### Location: 20, Roof, HVAC Ducting Mastic

Location: 20, Root, II The Ducting Music	240 12 (015104, 101500 15 1
Sample Layers	Asbestos Content
Gray Mastic	ND
Sample Composite Homogeneity:	Good

The test report shall not be reproduced except in full, without written approval of the laboratory. The report must not be used by the client to claim product certification, approval, or endorsement by NVLAP, NIST, or any agency of the federal government. The Company reserves the right to dispose of all samples after a period of thirty (30) days, according to all state and federal guidelines, unless otherwise specified.

Inhomogeneous samples are separated into homogeneous subsamples and analyzed individually. ND means no fibers were detected. When detected, the minimum detection and reporting limit is less than 1% unless point counting is performed. Floor tile samples may contain large amounts of interference material and it is recommended that the sample be analyzed by gravimetric point count analysis to lower the detection limit and to aid in asbestos identification.

2841 Dow Avenue, Suite 300, Tustin, CA 92780 (800) 651-4802 www.eurofinsus.com/Built

Lab ID-Version : 16195844-1

Lab ID-Version 1: 16195845-1

Lab ID-Version 1: 16195846-1

Lab ID-Version\*: 16195847-1

EMLab ID: 3332501, Page 9 of 25

Client: Ninyo & Moore - Irvine

C/O: David Kelly

Re: 212385001; 8353 Sierra Ave

Date of Sampling: 07-26-2023 Date of Receipt: 07-27-2023 Date of Report: 08-01-2023

### ASBESTOS PLM REPORT

**Location: 21, Roof, HVAC Ducting Mastic** 

Sample Layers	Asbestos Content
Gray Mastic	ND
Sample Composite Homogeneity:	Good

Location: 22, Roof, White Caulking on Fletching

Zocarioni 22, 1001, 11 mic cauming on 1 levening	
Sample Layers	Asbestos Content
White Caulk	ND
Sample Composite Homogeneity:	Good

Location: 23, Roof, White Caulking on Fletching

Sample Layers	Asbestos Content
White Caulk	ND
Sample Composite Homogeneity:	Good

Location: 24, Roof, White Caulking on Fletching

Location: 24, Root, White Catalking on Fletching	Zuo IZ Versioną. Terzee IV I
Sample Layers	Asbestos Content
White Caulk	ND
Sample Composite Homogeneity:	Good

The test report shall not be reproduced except in full, without written approval of the laboratory. The report must not be used by the client to claim product certification, approval, or endorsement by NVLAP, NIST, or any agency of the federal government. The Company reserves the right to dispose of all samples after a period of thirty (30) days, according to all state and federal guidelines, unless otherwise specified.

Inhomogeneous samples are separated into homogeneous subsamples and analyzed individually. ND means no fibers were detected. When detected, the minimum detection and reporting limit is less than 1% unless point counting is performed. Floor tile samples may contain large amounts of interference material and it is recommended that the sample be analyzed by gravimetric point count analysis to lower the detection limit and to aid in asbestos identification.

2841 Dow Avenue, Suite 300, Tustin, CA 92780 (800) 651-4802 www.eurofinsus.com/Built

Client: Ninyo & Moore - Irvine

C/O: David Kelly

Re: 212385001; 8353 Sierra Ave

Date of Sampling: 07-26-2023 Date of Receipt: 07-27-2023 Date of Report: 08-01-2023

### ASBESTOS PLM REPORT

Location: 25, Roof, Core(Roll-on Roof)

Sample Layers	Asbestos Content	
Black Roofing Tar and Felt	ND	
Black Roofing Mastic with Silver Paint	ND	
Composite Non-Asbestos Content: 20% Glass Fibers		
Sample Composite Homogeneity:	Moderate	

**Comments:** Sample layers inseparable without cross contamination.

### Location: 26, Roof, Core(Roll-on Roof)

Lab ID-Version‡: 16195849-1

Lab ID-Version‡: 16195848-1

Sample Layers	Asbestos Content	
Black Roofing Tar and Felt 1	ND	
Black Roofing Tar and Felt 2	ND	
Black Roofing Mastic with Silver Paint	ND	
Composite Non-Asbestos Content: 20% Glass Fibers		
Sample Composite Homogeneity: Moderate		

**Comments:** Sample layers inseparable without cross contamination.

### Location: 27, Roof, Core(Roll-on Roof)

Lab IL	-Version‡:	16195850-1	

Sample Layers	Asbestos Content	
Black Roofing Tar and Felt 1	ND	
Black Roofing Tar and Felt 2	ND	
Black Roofing Mastic with Silver Paint	ND	
Composite Non-Asbestos Content: 20% Glass Fibers		
Sample Composite Homogeneity: Moderate		

**Comments:** Sample layers inseparable without cross contamination.

### Location: 28, Exterior(N), Door and Window Caulking

Location: 28, Exterior(N), Door and Window Caulking	Lab ID-Version‡: 16195851-1
Sample Layers	Asbestos Content
Black/White Caulk	ND
Sample Composite Homogeneity:	Good

The test report shall not be reproduced except in full, without written approval of the laboratory. The report must not be used by the client to claim product certification, approval, or endorsement by NVLAP, NIST, or any agency of the federal government. The Company reserves the right to dispose of all samples after a period of thirty (30) days, according to all state and federal guidelines, unless otherwise specified.

Inhomogeneous samples are separated into homogeneous subsamples and analyzed individually. ND means no fibers were detected. When detected, the minimum detection and reporting limit is less than 1% unless point counting is performed. Floor tile samples may contain large amounts of interference material and it is recommended that the sample be analyzed by gravimetric point count analysis to lower the detection limit and to aid in asbestos identification.

2841 Dow Avenue, Suite 300, Tustin, CA 92780 (800) 651-4802 www.eurofinsus.com/Built

Lab ID-Version 1: 16195853-1

Lab ID-Version 1: 16195854-1

Client: Ninyo & Moore - Irvine

C/O: David Kelly

Re: 212385001; 8353 Sierra Ave

Date of Sampling: 07-26-2023 Date of Receipt: 07-27-2023 Date of Report: 08-01-2023

### ASBESTOS PLM REPORT

Location: 29, Exterior(E), Door and Window Caulking

Location: 29, Exterior(E), Door and Window Caulking	Lab ID-Version‡: 16195852-1
Sample Layers	Asbestos Content
Black/White Caulk	ND
Sample Composite Homogeneity:	Good

### Location: 30, Exterior(S), Door and Window Caulking

Sample Layers	Asbestos Content
Black/White Caulk	ND
Sample Composite Homogeneity:	Good

### Location: 31, Exterior(N), Brick and Mortar

Sample Layers	Asbestos Content
Tan Brick	ND
Gray Mortar	ND
Sample Composite Homogeneity: Good	

### Location: 32, Exterior(E), Brick and Mortar

Location: 32, Exterior(E), Brick and Mortar	Lab ID-Version‡: 16195855-1
Sample Layers	Asbestos Content
Tan Brick	ND
Gray Mortar	ND
Sample Composite Homogeneity:	Good

The test report shall not be reproduced except in full, without written approval of the laboratory. The report must not be used by the client to claim product certification, approval, or endorsement by NVLAP, NIST, or any agency of the federal government. The Company reserves the right to dispose of all samples after a period of thirty (30) days, according to all state and federal guidelines, unless otherwise specified.

Inhomogeneous samples are separated into homogeneous subsamples and analyzed individually. ND means no fibers were detected. When detected, the minimum detection and reporting limit is less than 1% unless point counting is performed. Floor tile samples may contain large amounts of interference material and it is recommended that the sample be analyzed by gravimetric point count analysis to lower the detection limit and to aid in asbestos identification.

2841 Dow Avenue, Suite 300, Tustin, CA 92780 (800) 651-4802 www.eurofinsus.com/Built

Lab ID-Version : 16195856-1

Lab ID-Version 1: 16195859-1

Client: Ninyo & Moore - Irvine

C/O: David Kelly

Re: 212385001; 8353 Sierra Ave

Date of Sampling: 07-26-2023 Date of Receipt: 07-27-2023 Date of Report: 08-01-2023

### ASBESTOS PLM REPORT

Location: 33, Exterior(W), Brick and Mortar

Sample Layers	Asbestos Content
Tan Brick	ND
Gray Mortar	ND
Sample Composite Homogeneity:	Good

Location: 34. Exterior(N), Stucco

Location: 34, Exterior(N), Stucco	Lab ID-Version‡: 16195857-1	
Sample Layers	Asbestos Content	
White Stucco	ND	
Gray Stucco	ND	
Black Vapor Barrier	2% Chrysotile	
Composite Non-Asbestos Content: 5% Cellulose		
Sample Composite Homogeneity:	Moderate	

Location: 35, Exterior(S), Stucco	Lab ID-Version‡: 16195858-1
Sample Layers	Asbestos Content
White Stucco	ND
Gray Stucco	ND
Black Vapor Barrier	2% Chrysotile
Composite Non-Asbestos Content:	5% Cellulose
Sample Composite Homogeneity:	Moderate

Location: 36, Exterior(W), Stucco

Sample Layers	Asbestos Content
White Stucco	ND
Gray Stucco	ND
Black Vapor Barrier	2% Chrysotile
Composite Non-Asbestos Content:	5% Cellulose
Sample Composite Homogeneity:	Moderate

The test report shall not be reproduced except in full, without written approval of the laboratory. The report must not be used by the client to claim product certification, approval, or endorsement by NVLAP, NIST, or any agency of the federal government. The Company reserves the right to dispose of all samples after a period of thirty (30) days, according to all state and federal guidelines, unless otherwise specified.

Inhomogeneous samples are separated into homogeneous subsamples and analyzed individually. ND means no fibers were detected. When detected, the minimum detection and reporting limit is less than 1% unless point counting is performed. Floor tile samples may contain large amounts of interference material and it is recommended that the sample be analyzed by gravimetric point count analysis to lower the detection limit and to aid in asbestos identification.

2841 Dow Avenue, Suite 300, Tustin, CA 92780 (800) 651-4802 www.eurofinsus.com/Built

Lab ID-Version‡: 16195860-1

Lab ID-Version 1: 16195861-1

Lab ID-Version 1: 16195862-1

Lab ID-Version 1: 16195863-1

Client: Ninyo & Moore - Irvine

C/O: David Kelly

Re: 212385001; 8353 Sierra Ave

Date of Sampling: 07-26-2023 Date of Receipt: 07-27-2023 Date of Report: 08-01-2023

### ASBESTOS PLM REPORT

Location: 37, Interior(Mechanical Room), Concrete

Sample Layers	Asbestos Content
Gray Concrete	ND
Sample Composite Homogeneity:	Good

### Location: 38, Interior(Electrical Room), Concrete

Sample Layers	Asbestos Content
Gray Concrete	ND
Sample Composite Homogeneity:	Good

### Location: 39, Interior(Electrical Room), Concrete

Sample Layers	Asbestos Content
Gray Concrete	ND
Sample Composite Homogeneity:	Good

### Location: 40, Mechanical Room, Yellow Drywall w/JC

Zocationi 10, internament Room, 1 enow 21, wan wite	•
Sample Layers	Asbestos Content
White Drywall	ND
Composite Non-Asbestos Content:	
	2% Glass Fibers
Sample Composite Homogeneity:	Good

Comments: Joint Compound not detected.

The test report shall not be reproduced except in full, without written approval of the laboratory. The report must not be used by the client to claim product certification, approval, or endorsement by NVLAP, NIST, or any agency of the federal government. The Company reserves the right to dispose of all samples after a period of thirty (30) days, according to all state and federal guidelines, unless otherwise specified.

Inhomogeneous samples are separated into homogeneous subsamples and analyzed individually. ND means no fibers were detected. When detected, the minimum detection and reporting limit is less than 1% unless point counting is performed. Floor tile samples may contain large amounts of interference material and it is recommended that the sample be analyzed by gravimetric point count analysis to lower the detection limit and to aid in asbestos identification.

2841 Dow Avenue, Suite 300, Tustin, CA 92780 (800) 651-4802 www.eurofinsus.com/Built

Lab ID-Version : 16195864-1

Lab ID-Version 1: 16195865-1

Lab ID-Version : 16195866-1

Lab ID-Version‡: 16195867-1

Client: Ninyo & Moore - Irvine

C/O: David Kelly

Re: 212385001; 8353 Sierra Ave

Date of Sampling: 07-26-2023 Date of Receipt: 07-27-2023 Date of Report: 08-01-2023

### ASBESTOS PLM REPORT

Location: 41, Mechanical Room, Yellow Drywall w/JC

Sample Layers	Asbestos Content
White Drywall	ND
Composite Non-Asbestos Content:	
	2% Glass Fibers
Sample Composite Homogeneity:	Good

Comments: Joint Compound not detected.

Location: 42, Mechanical Room, Yellow Drywall w/JC

Sample Layers	Asbestos Content
White Drywall	ND
White Skim Coat	ND
White Plaster	ND
Composite Non-Asbestos Content:	3% Cellulose 2% Glass Fibers
Sample Composite Homogeneity:	Good

**Comments:** Joint Compound not detected.

Location: 43, Hallway(N), Laid-in Ceiling Tile

Sample Layers	Asbestos Content
White Ceiling Tile	ND
Composite Non-Asbestos Content:	35% Cellulose 25% Glass Fibers
Sample Composite Homogeneity:	Good

### Location: 44, Hallway(E), Laid-in Ceiling Tile

Sample Layers	Asbestos Content
White Ceiling Tile	ND
Composite Non-Asbestos Content:	35% Cellulose 25% Glass Fibers
Sample Composite Homogeneity:	Good

The test report shall not be reproduced except in full, without written approval of the laboratory. The report must not be used by the client to claim product certification, approval, or endorsement by NVLAP, NIST, or any agency of the federal government. The Company reserves the right to dispose of all samples after a period of thirty (30) days, according to all state and federal guidelines, unless otherwise specified.

Inhomogeneous samples are separated into homogeneous subsamples and analyzed individually. ND means no fibers were detected. When detected, the minimum detection and reporting limit is less than 1% unless point counting is performed. Floor tile samples may contain large amounts of interference material and it is recommended that the sample be analyzed by gravimetric point count analysis to lower the detection limit and to aid in asbestos identification.

2841 Dow Avenue, Suite 300, Tustin, CA 92780 (800) 651-4802 www.eurofinsus.com/Built

Lab ID-Version : 16195868-1

Lab ID-Version‡: 16195869-1

Lab ID-Version : 16195870-1

Lab ID-Version : 16195871-1

Client: Ninyo & Moore - Irvine

C/O: David Kelly

Re: 212385001; 8353 Sierra Ave

Date of Sampling: 07-26-2023 Date of Receipt: 07-27-2023 Date of Report: 08-01-2023

### ASBESTOS PLM REPORT

Location: 45, Hallway(S), Laid-in Ceiling Tile

Sample Layers	Asbestos Content
White Ceiling Tile	ND
Composite Non-Asbestos Content:	35% Cellulose
_	25% Glass Fibers
Sample Composite Homogeneity:	Good

### Location: 46, Hallway(W), Laid-in Ceiling Tile

	·
Sample Layers	Asbestos Content
White Ceiling Tile	ND
Composite Non-Asbestos Content:	35% Cellulose
_	25% Glass Fibers
Sample Composite Homogeneity:	Good

### Location: 47, Room 115, Laid-in Ceiling Tile

	•
Sample Layers	Asbestos Content
White Ceiling Tile	ND
Composite Non-Asbestos Content:	35% Cellulose
-	25% Glass Fibers
Sample Composite Homogeneity:	Good

### Location: 48, Kitchen(Room 129), Laid-in Ceiling Tile

Sample Layers	Asbestos Content
White Ceiling Tile	ND
Composite Non-Asbestos Content:	35% Cellulose
_	25% Glass Fibers
Sample Composite Homogeneity:	Good

The test report shall not be reproduced except in full, without written approval of the laboratory. The report must not be used by the client to claim product certification, approval, or endorsement by NVLAP, NIST, or any agency of the federal government. The Company reserves the right to dispose of all samples after a period of thirty (30) days, according to all state and federal guidelines, unless otherwise specified.

Inhomogeneous samples are separated into homogeneous subsamples and analyzed individually. ND means no fibers were detected. When detected, the minimum detection and reporting limit is less than 1% unless point counting is performed. Floor tile samples may contain large amounts of interference material and it is recommended that the sample be analyzed by gravimetric point count analysis to lower the detection limit and to aid in asbestos identification.

2841 Dow Avenue, Suite 300, Tustin, CA 92780 (800) 651-4802 www.eurofinsus.com/Built

Lab ID-Version‡: 16195872-1

Lab ID-Version : 16195873-1

Lab ID-Version 1: 16195874-1

Lab ID-Version 1: 16195875-1

Client: Ninyo & Moore - Irvine

C/O: David Kelly

Re: 212385001; 8353 Sierra Ave

Date of Sampling: 07-26-2023 Date of Receipt: 07-27-2023 Date of Report: 08-01-2023

### ASBESTOS PLM REPORT

### Location: 49, Office(Room 126), Laid-in Ceiling Tile

Sample Layers	Asbestos Content
White Ceiling Tile	ND
Composite Non-Asbestos Content:	35% Cellulose
_	25% Glass Fibers
Sample Composite Homogeneity:	Good

### Location: 50, Mechanical Room, HVAC Ducting Mastic

Sample Layers	Asbestos Content
Silver Foil	ND
Gray Mastic	ND
Sample Composite Homogeneity:	Good

### Location: 51, Mechanical Room, HVAC Ducting Mastic

Sample Layers	Asbestos Content
Silver Foil	ND
Gray Mastic	ND
Sample Composite Homogeneity:	Good

### Location: 52, Mechanical Room, HVAC Ducting Mastic

Sample Layers	Asbestos Content
Silver Foil	ND
Gray Mastic	ND
Sample Composite Homogeneity:	Good

The test report shall not be reproduced except in full, without written approval of the laboratory. The report must not be used by the client to claim product certification, approval, or endorsement by NVLAP, NIST, or any agency of the federal government. The Company reserves the right to dispose of all samples after a period of thirty (30) days, according to all state and federal guidelines, unless otherwise specified.

Inhomogeneous samples are separated into homogeneous subsamples and analyzed individually. ND means no fibers were detected. When detected, the minimum detection and reporting limit is less than 1% unless point counting is performed. Floor tile samples may contain large amounts of interference material and it is recommended that the sample be analyzed by gravimetric point count analysis to lower the detection limit and to aid in asbestos identification.

2841 Dow Avenue, Suite 300, Tustin, CA 92780 (800) 651-4802 www.eurofinsus.com/Built

Lab ID-Version : 16195876-1

Lab ID-Version 1: 16195878-1

Client: Ninyo & Moore - Irvine

C/O: David Kelly

Re: 212385001; 8353 Sierra Ave

Date of Sampling: 07-26-2023 Date of Receipt: 07-27-2023 Date of Report: 08-01-2023

### ASBESTOS PLM REPORT

Location: 53, Lobby, Grout and Thinset

Sample Layers	Asbestos Content
Brown Grout	ND
White Thinset	ND
Sample Composite Homogeneity: Moderate	

Location: 54, Unisex R.R.(Bun Range), Grout and Thins	<b>Set</b> Lab ID-Version‡: 16195877-1
Sample Layers	Asbestos Content
Brown Grout	ND
White Thinset	ND
Sample Composite Homogeneity:	Moderate

### Location: 55, Mens R.R. Grout and Thinset

Sample Layers	Asbestos Content
Brown Grout	ND
White Thinset	ND
Sample Composite Homogeneity: Moderate	

### Location: 56, Room 109, Blue Carpet w/Glue

Location: 56, Room 109, Blue Carpet w/Glue	Lab ID-Version‡: 16195879-1
Sample Layers	Asbestos Content
Black Carpet	ND
Brown Glue	ND
Composite Non-Asbestos Content:	20% Synthetic Fibers
Sample Composite Homogeneity:	Moderate

The test report shall not be reproduced except in full, without written approval of the laboratory. The report must not be used by the client to claim product certification, approval, or endorsement by NVLAP, NIST, or any agency of the federal government. The Company reserves the right to dispose of all samples after a period of thirty (30) days, according to all state and federal guidelines, unless otherwise specified.

Inhomogeneous samples are separated into homogeneous subsamples and analyzed individually. ND means no fibers were detected. When detected, the minimum detection and reporting limit is less than 1% unless point counting is performed. Floor tile samples may contain large amounts of interference material and it is recommended that the sample be analyzed by gravimetric point count analysis to lower the detection limit and to aid in asbestos identification.

2841 Dow Avenue, Suite 300, Tustin, CA 92780 (800) 651-4802 www.eurofinsus.com/Built

Lab ID-Version‡: 16195880-1

Lab ID-Version 1: 16195881-1

Client: Ninyo & Moore - Irvine

C/O: David Kelly

Re: 212385001; 8353 Sierra Ave

Date of Sampling: 07-26-2023 Date of Receipt: 07-27-2023 Date of Report: 08-01-2023

### ASBESTOS PLM REPORT

Location: 57, Room 123, Blue Carpet w/Glue

Sample Layers	Asbestos Content
Black Carpet	ND
Brown Glue	ND
Composite Non-Asbestos Content: 20% Synthetic Fibers	
Sample Composite Homogeneity:	Moderate

Location: 58, Room 122, Blue Carpet w/Glue

Sample Layers	Asbestos Content	
Black Carpet	ND	
Brown Glue	ND	
Composite Non-Asbestos Content: 20% Synthetic Fibers		
Sample Composite Homogeneity:	Moderate	

Location: 59, Room 115(N), 12"x12" Teal VFT w/Glue	Lab ID-Version‡: 16195882-1
Sample Layers	Asbestos Content
Blue Floor Tile	ND
Yellow Mastic	ND
White Compound	ND
Sample Composite Homogeneity:	Poor

Location: 60, Room 115(E), 12"x12" Teal VFT w/Glue

Location: 60, Room 115(E), 12"x12" Teal VFT w/Glue	Lab ID-Version‡: 16195883-1
Sample Layers	Asbestos Content
Blue Floor Tile	ND
Yellow Mastic	ND
White Compound	ND
Sample Composite Homogeneity: Poor	

The test report shall not be reproduced except in full, without written approval of the laboratory. The report must not be used by the client to claim product certification, approval, or endorsement by NVLAP, NIST, or any agency of the federal government. The Company reserves the right to dispose of all samples after a period of thirty (30) days, according to all state and federal guidelines, unless otherwise specified.

Inhomogeneous samples are separated into homogeneous subsamples and analyzed individually. ND means no fibers were detected. When detected, the minimum detection and reporting limit is less than 1% unless point counting is performed. Floor tile samples may contain large amounts of interference material and it is recommended that the sample be analyzed by gravimetric point count analysis to lower the detection limit and to aid in asbestos identification.

2841 Dow Avenue, Suite 300, Tustin, CA 92780 (800) 651-4802 www.eurofinsus.com/Built

Lab ID-Version‡: 16195884-1

Lab ID-Version 1: 16195885-1

Lab ID-Version 1: 16195886-1

Client: Ninyo & Moore - Irvine C/O: David Kelly

Re: 212385001; 8353 Sierra Ave

Date of Sampling: 07-26-2023 Date of Receipt: 07-27-2023 Date of Report: 08-01-2023

### ASBESTOS PLM REPORT

Location: 61, Room 115(S), 12"x12" Teal VFT w/Glue

Sample Layers	Asbestos Content
Blue Floor Tile	ND
Yellow Mastic	ND
White Compound	ND
Sample Composite Homogeneity:	Poor

### Location: 62, Men's Restroom(Sink Toilet), White Caulking

Sample Layers	Asbestos Content
White Caulk	ND
Sample Composite Homogeneity:	Good

### Location: 63, Women's Restroom(Sink Toilet), White Caulking

Sample Layers	Asbestos Content
White Caulk	ND
Sample Composite Homogeneity:	Good

### Location: 64. Unisex Restroom(Sink Toilet). White Caulking

Location: 64, Unisex Restroom(Sink Toilet), White Cau	lking Lab ID-Version‡: 16195887-1
Sample Layers	Asbestos Content
White Caulk	ND
Sample Composite Homogeneity:	Good

The test report shall not be reproduced except in full, without written approval of the laboratory. The report must not be used by the client to claim product certification, approval, or endorsement by NVLAP, NIST, or any agency of the federal government. The Company reserves the right to dispose of all samples after a period of thirty (30) days, according to all state and federal guidelines, unless otherwise specified.

Inhomogeneous samples are separated into homogeneous subsamples and analyzed individually. ND means no fibers were detected. When detected, the minimum detection and reporting limit is less than 1% unless point counting is performed. Floor tile samples may contain large amounts of interference material and it is recommended that the sample be analyzed by gravimetric point count analysis to lower the detection limit and to aid in asbestos identification.

2841 Dow Avenue, Suite 300, Tustin, CA 92780 (800) 651-4802 www.eurofinsus.com/Built

Lab ID-Version : 16195888-1

Lab ID-Version 1: 16195890-1

Client: Ninyo & Moore - Irvine

C/O: David Kelly

Re: 212385001; 8353 Sierra Ave

Date of Sampling: 07-26-2023 Date of Receipt: 07-27-2023 Date of Report: 08-01-2023

### ASBESTOS PLM REPORT

### Location: 65, Room 124, 12"x12" Tan VFT w/Glue

Sample Layers	Asbestos Content
Tan Floor Tile	ND
Brown Mastic	3% Chrysotile
Sample Composite Homogeneity: Moderate	

### Location: 66, Room 124, 12"x12" Tan VFT w/Glue

Location: 66, Room 124, 12"x12" Tan VFT w/Glue	Lab ID-Version‡: 16195889-1
Sample Layers	Asbestos Content
Tan Floor Tile	ND
Brown Mastic	3% Chrysotile
Sample Composite Homogeneity	Moderate

### Location: 67, Gun Range, 12"x12" Tan VFT w/Glue

Sample Layers	Asbestos Content
Tan Floor Tile	ND
Brown Mastic	3% Chrysotile
Sample Composite Homogeneity: Moderate	

### Location: 68 Hallway Cove Base Clue

Location: 68, Hallway, Cove Base Glue	Lab ID-Version‡: 16195891-1
Sample Layers	Asbestos Content
Tan Baseboard Glue	ND
Sample Composite Homogeneity:	Good

The test report shall not be reproduced except in full, without written approval of the laboratory. The report must not be used by the client to claim product certification, approval, or endorsement by NVLAP, NIST, or any agency of the federal government. The Company reserves the right to dispose of all samples after a period of thirty (30) days, according to all state and federal guidelines, unless otherwise specified.

Inhomogeneous samples are separated into homogeneous subsamples and analyzed individually. ND means no fibers were detected. When detected, the minimum detection and reporting limit is less than 1% unless point counting is performed. Floor tile samples may contain large amounts of interference material and it is recommended that the sample be analyzed by gravimetric point count analysis to lower the detection limit and to aid in asbestos identification.

2841 Dow Avenue, Suite 300, Tustin, CA 92780 (800) 651-4802 www.eurofinsus.com/Built

Lab ID-Version‡: 16195892-1

Lab ID-Version 1: 16195893-1

Lab ID-Version 1: 16195894-1

Lab ID-Version\*: 16195895-1

Client: Ninyo & Moore - Irvine

C/O: David Kelly

Re: 212385001; 8353 Sierra Ave

Date of Sampling: 07-26-2023 Date of Receipt: 07-27-2023 Date of Report: 08-01-2023

### ASBESTOS PLM REPORT

Location: 69, Room 136, Cove Base Glue

Sample Layers	Asbestos Content
Tan Baseboard Glue	ND
Sample Composite Homogeneity:	Good

Location: 70, Room 133, Cove Base Glue

Estation 7 9, 1100m 100, Cove Buse Glac	
Sample Layers	Asbestos Content
Tan Baseboard Glue	ND
Sample Composite Homogeneity	v: Good

Location: 71, Hallway(N), 12"x12" Carpet Tile w/Glue

Sample Layers	Asbestos Content
Yellow Carpet Glue	ND
Sample Composite Homogeneity:	Good

Location: 72, Hallway(E), 12"x12" Carpet Tile w/Glue

Location: 72, Hanway (E), 12 X12 Carpet The w/Glue	240 12 (010014, 1010000 1
Sample Layers	Asbestos Content
Yellow Carpet Glue	ND
Sample Composite Homogeneity:	Good

The test report shall not be reproduced except in full, without written approval of the laboratory. The report must not be used by the client to claim product certification, approval, or endorsement by NVLAP, NIST, or any agency of the federal government. The Company reserves the right to dispose of all samples after a period of thirty (30) days, according to all state and federal guidelines, unless otherwise specified.

Inhomogeneous samples are separated into homogeneous subsamples and analyzed individually. ND means no fibers were detected. When detected, the minimum detection and reporting limit is less than 1% unless point counting is performed. Floor tile samples may contain large amounts of interference material and it is recommended that the sample be analyzed by gravimetric point count analysis to lower the detection limit and to aid in asbestos identification.

2841 Dow Avenue, Suite 300, Tustin, CA 92780 (800) 651-4802 www.eurofinsus.com/Built

Lab ID-Version : 16195896-1

Lab ID-Version 1: 16195898-1

Lab ID-Version 1: 16195899-1

Client: Ninyo & Moore - Irvine

C/O: David Kelly

Re: 212385001; 8353 Sierra Ave

Date of Sampling: 07-26-2023 Date of Receipt: 07-27-2023 Date of Report: 08-01-2023

### ASBESTOS PLM REPORT

Location: 73, Hallway(S), 12"x12" Carpet Tile w/Glue

Sample Layers	Asbestos Content
Yellow Carpet Glue	ND
White Leveling Compound	ND
Sample Composite Homogeneity: Moderate	

### Location: 74. Hallway(W), 12"x12" Carnet Tile w/Glue

Location: 74, Hallway(W), 12"x12" Carpet Tile w/Glue	Lab ID-Version‡: 16195897-1
Sample Layers	Asbestos Content
Yellow Carpet Glue	ND
White Leveling Compound	ND
Sample Composite Homogeneity:	Moderate

### Location: 75, Room 142, 12"x12" Carpet Tile w/Glue

Sample Layers	Asbestos Content
Yellow Carpet Glue	ND
Sample Composite Homogeneity:	Good

### Location: 76, Hallway(N), Drywall w/Joint Compound

Sample Layers	Asbestos Content
White Joint Compound With Paint	ND
Off-White Joint Compound	ND
White Drywall with Brown Paper	ND
Composite Non-Asbestos Content:	10% Cellulose
Sample Composite Homogeneity:	Poor

The test report shall not be reproduced except in full, without written approval of the laboratory. The report must not be used by the client to claim product certification, approval, or endorsement by NVLAP, NIST, or any agency of the federal government. The Company reserves the right to dispose of all samples after a period of thirty (30) days, according to all state and federal guidelines, unless otherwise specified.

Inhomogeneous samples are separated into homogeneous subsamples and analyzed individually. ND means no fibers were detected. When detected, the minimum detection and reporting limit is less than 1% unless point counting is performed. Floor tile samples may contain large amounts of interference material and it is recommended that the sample be analyzed by gravimetric point count analysis to lower the detection limit and to aid in asbestos identification.

2841 Dow Avenue, Suite 300, Tustin, CA 92780 (800) 651-4802 www.eurofinsus.com/Built

Lab ID-Version‡: 16195900-1

Lab ID-Version 1: 16195901-1

Lab ID-Version 1: 16195902-1

Client: Ninyo & Moore - Irvine

C/O: David Kelly

Re: 212385001; 8353 Sierra Ave

Date of Sampling: 07-26-2023 Date of Receipt: 07-27-2023 Date of Report: 08-01-2023

### ASBESTOS PLM REPORT

Location: 77, Hallway(E), Drywall w/Joint Compound

Sample Layers	Asbestos Content
White Joint Compound With Paint	ND
Off-White Joint Compound	ND
White Drywall with Brown Paper	ND
Composite Non-Asbestos Content:	10% Cellulose
Sample Composite Homogeneity:	Poor

### Location: 78, Hallway(S), Drywall w/Joint Compound

Sample Layers	Asbestos Content
White Joint Compound With Paint	ND
Off-White Joint Compound	ND
White Drywall with Brown Paper	ND
Composite Non-Asbestos Content:	10% Cellulose
Sample Composite Homogeneity:	Poor

### Location: 79, Hallway(W), Drywall w/Joint Compound

<u> </u>	·
Sample Layers	Asbestos Content
Off-White Joint Compound	ND
White Drywall	ND
Sample Composite Homogeneity:	Moderate

### Location: 80, Room 137, Drywall w/Joint Compound

Location: 80, Room 137, Drywall w/Joint Compound	Lab ID-Version‡: 16195903-1
Sample Layers	Asbestos Content
Off-White Joint Compound	ND
White Drywall with Brown Paper	ND
Composite Non-Asbestos Content:	10% Cellulose
Sample Composite Homogeneity:	Moderate

The test report shall not be reproduced except in full, without written approval of the laboratory. The report must not be used by the client to claim product certification, approval, or endorsement by NVLAP, NIST, or any agency of the federal government. The Company reserves the right to dispose of all samples after a period of thirty (30) days, according to all state and federal guidelines, unless otherwise specified.

Inhomogeneous samples are separated into homogeneous subsamples and analyzed individually. ND means no fibers were detected. When detected, the minimum detection and reporting limit is less than 1% unless point counting is performed. Floor tile samples may contain large amounts of interference material and it is recommended that the sample be analyzed by gravimetric point count analysis to lower the detection limit and to aid in asbestos identification.

2841 Dow Avenue, Suite 300, Tustin, CA 92780 (800) 651-4802 www.eurofinsus.com/Built

Lab ID-Version : 16195904-1

Lab ID-Version 1: 16195905-1

Lab ID-Version 1: 16195906-1

Lab ID-Version‡: 16195907-1

Client: Ninyo & Moore - Irvine

C/O: David Kelly

Re: 212385001; 8353 Sierra Ave

Date of Sampling: 07-26-2023 Date of Receipt: 07-27-2023 Date of Report: 08-01-2023

### ASBESTOS PLM REPORT

Location: 81, Room 139, Drywall w/Joint Compound

Sample Layers	Asbestos Content
Off-White Joint Compound	ND
White Drywall	ND
Sample Composite Homogeneity: Moderate	

### Location: 82, Room 122, Drywall w/Joint Compound

Sample Layers	Asbestos Content
Off-White Joint Compound	ND
White Drywall with Brown Paper	ND
Composite Non-Asbestos Content:	10% Cellulose
Sample Composite Homogeneity:	Moderate

### Location: 83, Gun Range(Ceiling), 12"x12" Ceiling Tile w/Mastic

, 8 , 8,,	·
Sample Layers	Asbestos Content
Beige Ceiling Tile	ND
Brown Mastic	ND
Composite Non-Asbestos Content:	
	15% Cellulose
Sample Composite Homogeneity:	Moderate

### Location: 84, Gun Range(Ceiling), 12"x12" Ceiling Tile w/Mastic

Sample Layers	Asbestos Content
Beige Ceiling Tile	ND
Brown Mastic	ND
Composite Non-Asbestos Content:	80% Glass Fibers
_	15% Cellulose
Sample Composite Homogeneity:	Moderate

The test report shall not be reproduced except in full, without written approval of the laboratory. The report must not be used by the client to claim product certification, approval, or endorsement by NVLAP, NIST, or any agency of the federal government. The Company reserves the right to dispose of all samples after a period of thirty (30) days, according to all state and federal guidelines, unless otherwise specified.

Inhomogeneous samples are separated into homogeneous subsamples and analyzed individually. ND means no fibers were detected. When detected, the minimum detection and reporting limit is less than 1% unless point counting is performed. Floor tile samples may contain large amounts of interference material and it is recommended that the sample be analyzed by gravimetric point count analysis to lower the detection limit and to aid in asbestos identification.

### **Eurofins EPK Built Environment Testing, LLC**

2841 Dow Avenue, Suite 300, Tustin, CA 92780 (800) 651-4802 www.eurofinsus.com/Built

Lab ID-Version‡: 16195908-1

Lab ID-Version : 16195910-1

Client: Ninyo & Moore - Irvine

C/O: David Kelly

Re: 212385001; 8353 Sierra Ave

Date of Sampling: 07-26-2023 Date of Receipt: 07-27-2023 Date of Report: 08-01-2023

#### ASBESTOS PLM REPORT

Location: 85, Gun Range(Ceiling), 12"x12" Ceiling Tile w/Mastic

Sample Layers	Asbestos Content			
Beige Ceiling Tile	ND			
Brown Mastic	ND			
Composite Non-Asbestos Content:	80% Glass Fibers			
-	15% Cellulose			
Sample Composite Homogeneity:	Moderate			

#### Location: 86, Gun Range(Walls), CMU w/Mortar

Location: 86, Gun Range(Walls), CMU w/Mortar	Lab ID-Version‡: 16195				
Sample Layers	Asbestos Content				
Gray Mortar	ND				
Sample Composite Homogeneity:	Good				

#### Location: 87, Gun Range(Walls), CMU w/Mortar

Sample Layers	Asbestos Content
Gray Mortar	ND
Sample Composite Homogeneity:	Good

# Location: 88. Gun Range(Walls), CMU w/Mortar

Location: 88, Gun Range(Walls), CMU w/Mortar	Lab ID-Version‡: 16195911				
Sample Layers	Asbestos Content				
Gray Mortar	ND				
Sample Composite Homogeneity:	Good				

The test report shall not be reproduced except in full, without written approval of the laboratory. The report must not be used by the client to claim product certification, approval, or endorsement by NVLAP, NIST, or any agency of the federal government. The Company reserves the right to dispose of all samples after a period of thirty (30) days, according to all state and federal guidelines, unless otherwise specified.

Inhomogeneous samples are separated into homogeneous subsamples and analyzed individually. ND means no fibers were detected. When detected, the minimum detection and reporting limit is less than 1% unless point counting is performed. Floor tile samples may contain large amounts of interference material and it is recommended that the sample be analyzed by gravimetric point count analysis to lower the detection limit and to aid in asbestos identification.

‡ A "Version" indicated by -"x" after the Lab ID# with a value greater than 1 indicates a sample with amended data. The revision number is reflected by the value of "x".

Project Name : Fontana City Hall Demo Ninyo & Moore Date Sampled 7/26/23 Laboratory: Eurofins Built Address: 8353 Siema Ave. Sampled By: Lucas Waide 475 Goddard, Suite 200 Irvine, CA 92618 Sampled By: Project No: 212 38 5001 Date Sampled: Tel: (949) 753-7070

			nager: David K							
CHAIN OF CUSTODY INFORMATION: Email: dkelly@ninyoandmoore.com; Lwaide@ Analysis: PLM EPA 600/R-93/116 TAT: 5 to 14/1					ide@pinyoandmo	ore.com				
	uished By: (sign/print)		Company	Date	Time(24 fr.)		Housed by (rigorpost)		Lat	boratory .
1	/ Lucas Waide		Ninyo & Moore	7/27	0700		9 501	intang	7/2	7/23
	(4)					7	,			
Samp	le ID	Building Number	Sa	mple Locati	an	HA No.	Sample Description	Quantity (SF/LF/EA)	Friable (Y/N)	Condition
0	l	Forther Fire District Admin	Ro	oF.	Marie V	l	Core (gravel)	700 SF	N	Intact
07	2					1			1	
Ď:	3					4	7	+	7	4
0	4					2	Core (Shingles asphatt)	150SF	N	Intect
0	5					)	1	1	1	)
0	6					1	1	7	+	1
0	7					3	Perapet Wall	30 SF	N	Intact
0	ğ						1			
6	9					1	<b>.</b>	7	4	1
\	0					4	Penetration mastic	155F	2	Intact
\	1							1	1	1
17	2					1	7	7	1	7
1	3	4	1	/ 100	na nen an an an an an an	5	Floshing mostic	5 SF	2	Intact

Ninyo & Moore	Project Name : Fortame City Hell Demo	Date Sampled: 7/26/2023	Laboratory:
475 Goddard, Suite 200	Address: 8553 Sierra Ave	Sampled By: Lucas Waide	Eurofies Built
Irvine, CA 92618	2000	Sampled By:	Emarias 120111
Tel: (949) 753-7070	Project No: 212385001	Date Sampled:	Tet.
Fax: (949) 753-7071	Project Manager: David Kelly	1 1 1 1 1 1 1 1 1 1 1 1 1 1 1 1 1 1 1	Fax

Relinquished By: (sign/print)		Company	Date Time(24 hc)		Received By: (sign(print)				poratory	
A. Ucas	Waide	Ninyo & Moore	7/27	0700	-	1 tohn	tang	7/27/23		
1					1		/			
Sample ID	Building Number	Sai	mple Location	on	HA No.	Sample Description	Quantity (SF/LF/EA)	Friable (Y/N)	Condition	
14	Forter Rive District Admin	Ro	of.		5	Flashing Mastic	155	N	Intoct	
15	1	1			1	Ţ	1	1	1	
16					6	Mastic behird TAD ma	1240SF	N	Intact	
17					-	1_			1	
18					1	<b>→</b>	1	1	4	
19					7	HVAC Ducting mostic	ZSF	N	Intact	
20						1				
21					1	7	<b>V</b>	1	1	
22					8	white coulding on flowing	255F	N	Intact	
23					1		1			
24					7	1	7	1	*	
25					9	(one (noll-on roof)	500 SF	N	Intact	
26	1	1	/ (10)		1.	7	1	1	1	

Project Nan	ne: Funtary C	Hy Holl	Demo	Date Sampled: 7/26/23 Laboratory:						
Address: 5	353 Siema	Ave.					- 6	10.0		
,				Sampled By:		EU	anns	15W #		
Project No:	212385001	U.		74	Transport and tr	Tel:				
Project Mar	nager: David Ko	lly		73,130,00 KW 1841.00		Fax:				
Email: dkelly	@ninyoandmoon	e.com; Lwai		moore.com	003332501					
)/R-93/116		TAT: Stan	dard							
1	Company	Date	Time(24 hr.)		Received By (algr/print)		Lai	boratory		
	Ninyo & Moore	7/27	0700		1 Sohal	ang	7/27	1/23 8ap		
					7	~	and brown			
Building Number	Sar	nple Locatio	on	HA No.	Sample Description	Quantity (SF/LF/EA)	Friable (Y/N)	Condition		
Fortra Fire District Admin				9	Core (roll-on roof)	500 SF	2	Intect		
	ROBER	Exterio	(N) 70	10	Door & Widow Coulking	5 SF	N	Intact		
			(E)							
			(5)	7	1	<b>V</b>	1	4		
			(N)	()	Brick & Mortar	15005F	N	Intact		
			(E)		\	)				
			(W)	7	7	1	4	4		
			(N)	12	Stucio	900SF	N	Intact		
			(5)	1				1		
	10		(W)	1	<b>\</b>	4	1	4		
	Interior (	Mechanical	Roun)	13	Concrete Concrete	500SF	N	Intact		
	1 4	Electrical	from)			\		1		
1	4 (	Electrical	Room)	1	1	<b>\</b>	4	*		
	Project No: Project Mar Email: dkelly 0/R-93/116	Address: 83 53 Siema Project No: Z12 38 500 ) Project Manager: David Ke Email: dkelly@ninyoandmoon I/R-93/116    Company   Ninyo & Moore    Building   Sar   Fontes Fire   Profice Alim   Profice Alim   Reside (	Address: 8353 Siema Ave.  Project No: 212385001 Project Manager: Danid Kelly  Email: dkelly@ninyoandmoore.com; Lwai  DR-93/116  TAT: Stam  Ninyo & Moore  Ninyo & Moore  T/27  Building Number  Sample Location  Forting Fire project Manager: Danid Kelly  Extension  Interior (Medralical  Celectrical	Project No: Z12 38 500 ) Project Manager: David Kelly  Email: dkelly@ninyoandmoore.com; Lwaide@ninyoand  MR-93/116  TAT: Standard  Ninyo & Moore 7/27 0700  Building Number  Forther Fire Signification  Roof  CS)  CN)  CE)  CN)  CS)  CN)  CS)  CN)	Address: § 3 53 Serra Ave.  Project No: Z12 38 500) Project Manager: David Kelly  Email: dkelly@ninyoandmoore.com; Lwaide@ninyoandmoore.com  I/R-93/116  TAT: Standad  Ninyo & Moore 7/27 0700  Building Number  Sample Location  HA No.  Fortage Fire British Roof  (N) 10  (E)  (N) 11  (E)  (N) 12  (S)  Interior (Medrakil Rem)  I Tamepa nr.:  (N) 17  (S)  (N) 17  (S)  (N) 17  (S)  (N) 17  (S)  (N) 17  (E)  (N) 17	Address: \$3.53 Serra Ave.  Project No: 212.38 500) Project Manager: David Kelly  Email: dkelly@ninyoandmoore.com  IR-93/116  TAT: Standard  Ninyo & Moore 7/27 0.700  Building Number  Sample Location  HA No. Sample Description  Prover Six Ninyo & Moore 7/27 0.700  Building Number  Forth Six Roof  CON (101-0n 100f)  C	Address: \$3.53 Serve Ave.  Project No: 212.38 500) Project Manager: David Kelly  Email: dkelly@ninyoandmoore com: Lwaide@ninyoandmoore.com  O33332501  TAT: Standad  Ninyo & Moore 7/27 0700  Building Number  Proper Received By observed  Ninyo & Moore 7/27 0700  Building Number  Frie Roof  Quantity  Frie Roof  Quantity  Frie Roof  Quantity  Soo SF  CE)  CS)  CN)  I Brick & Morter  I 500SF  CN)  I Brick & Morter  I 500SF  CN)  I Brick & Morter  I 500SF  CN)  I Brick & Morter  I 500SF  CN)  I Brick & Morter  I 500SF  CN)  I Brick & Morter  I 500SF  CN)  I Brick & Morter  I 500SF  CRIectrical Room)  I Meterior (Medralical Room)	Address: 93 53 Sterre Ave.  Project No. 212 38 500) Project Manager: Double Kelly  Email: diselly@ninyoandmoore.com Lawide@ninyoandmoore.com  Ninyo & Moore 7/27 0700  Building Number  Sample Location  HA No.  Sample Description  Guantity (SFALF/EA) (V/N)  Feature Fire Shirt Fire Fire Fire Fire Fire Fire Fire Fire		

Ninyo & Moore Project Name : Fontana City Hall Date Sampled: 7/26/23

475 Goddard, Suite 200 Address: 8353 Sierra Avenue Sampled By: Edilberto Quintero Lives Weick Pontana, CA Sampled By: Live Sampled By: Live Sampled By: Live Sampled By: Live Sampled By: Live Sampled: 07/26/2023

Laboratory:
Eurofins Built

Tel

Fax: (949) 753-7071 Project Manager: David Kelly Fax: CHAIN OF CUSTODY INFORMATION Email: dkelly@ninyoandmoore.com, equintero@ninyoandmoore.com PLM EPA 600/R-93/116 TAT: Standard Analysis: Relinquished By: (sign/print) Company Date Time(24 hr.) Received By (sign/print) Laboratory 7/27 Ninyo & Moore 0700 Building Quantity Friable Sample ID Sample Location HA No. Sample Description Condition Number SF/LF/EA) (Y/N) conton Fire Mechanical 40 ROOM 14 Yellow drywaltw/ 50 Instact 300SF District Admin 41 47 Egid-in ceiling tile 43 13,000 SF intect 44 45 46 Room 115 47 Kitchen (Room 12a) 48 Office (Room 126) 49 Mechanical Room HUAC duting mostic ZSF N (WAC) 50 16 51 57



Project Name : Fontana City Hall Date Sampled: 7/26/23 Ninyo & Moore Laboratory: Sampled By: Editberta Quintero-Lucas, Cutick Sampled By: 475 Goddard, Suite 200 Address: 8353 Sierra Avenue Irvine, CA 92618 Fontana, CA **Eurofins Built** Date Sampled: 07/26/2023 Project No: 212385001 Tel: (949) 753-7070 Tel: Project Manager: David Kelly Fax: (949) 753-7071 Fax

CHAIN OF CUS	STODY INFORMATION:		@ninyoandmoor		uintero@ninyoa	ndmoore.c	om	Fax		
Analysis:	PLM EPA 60	0/R-93/116		TAT: Stand	tard					
	Relinquished By: (sign/prin	0	Company	Date	Time(24 hr.)		Flacewood By (sign/print)		Lat	oratory
14	/Edilberto-Du	interole watch	Ninyo & Moore	7/27	0700		9	Sohnlang	7/27	1/23
	1						/			
	Sample ID	Building Number		mple Locati	on	HA No.	Sample Description	Quantity (SF/LF/EA)	Friable (Y/N)	Conditio
	53	Pontare Pire District Admin	roppia			17	Grout & Thinset	700SF	N	Intac
	54	1	Unisex	R.R.	(bun renge)	1				1
	55		Mens	2.12.		1	1	1	4	1
	96		Room	109		18	Blue carpet w/ glue	1800SF	N	Intact
	57		Room	123	3	1			1	1
	58		Room	155	-	1	1	1	1	1
	59		Room	115	CNS	19	12 1/x 12" Teal Viffice	6505F	N	Inter
	0)				CE)				1	1
	61		1		(S)	4	1	4	4	7
	67		Mens !	205400	m to lety	20	White caulking	55F	N	Intact
	63		Womens	Restro	om	1	,		1	1
32501	C34		Univex	Restroo	m I	1	1	4	1	4
32301	65	1	Room	124		121	12"x12" Tan UFTglice	7255E	N	Intact

Ninyo & Moore 475 Goddard, Suite 200 Irvine, CA 92618 Tet. (949) 763-7070 Project Name : Fontana City Hall

Address: 8353 Sierra Avenue Fontana, CA

Project No: 212385001 Project Manager: David Kelly Date Sampled: 7/26/2023

Sampled By: Edilberto Quintero Lucas Weide

Sampled By. U2

Date Sampled: 07/26/2023

Laboratory:

**Eurofins Built** 

Tel: Fax:

Fax: (949) 753-7071 Email: dkelly@ninyoandmoore.com, equintero@ninyoandmoore.com CHAIN OF CUSTODY INFORMATION: PLM EPA 600/R-93/116 TAT: Standard Analysis: Relinquished By: (sign/print) Laboratory Company Time(24 hr) Date Received By: (sign/print) 7/27 0700 Lucas warde Ninyo & Moore somiang Building Quantity Friable Sample ID Condition Sample Location HA No. Sample Description Number (SF/LF/EA) (Y/N) Fontane Fire 12x12" Tan UFT give N Room 124 925F Intact 66 District Allmin 67 & Gun range Carebase glue 68 955F Hallway 22 Intact 69 W 70 Room 133 121412" carpet tile uglike 9,000 SF Hallway (N ntact 23 71 72 E 73 5 74 75 200m 14 (Wast Drywell w/ Sontcomposed 7,000 SF 24



Ninyo & Moore 475 Goddard, Suite 200 Irvine, CA 92618 Tel: (949) 753-7070

Fax: (949) 753-7071

Project Name : Fontana City Hall

Address: 8353 Sierra Avenue Fontana, CA

Project No: 212385001 Project Manager: David Kelly Date Sampled: 7/26/2023

Sampled By Edilberto Quinteroluces Unde

Sampled By: UC Date Sampled: 07/26/2023 Laboratory:

**Eurofins Built** 

Tel: Fax:

CHAIN OF CUSTODY INFORMATION: Email: dkelly@ninyoandmoore.com, equintero@ninyoandmoore.com

Analysis:	PLM EPA 600	/R-93/116		TAT: Stand	dard					
	Relinquished By: (sign/print)			Company Date Time(4 fr)			- Yeceived By: (seprentin)	tat	ocratory	
2	/Ecilborto Octi	Vaide	Ninya & Moore	7/27	0700		1 Silyan	ang	7/27/238aN	
	1					2	/			
	Sample ID	Building Number	Sa	mple Locati	on	HA No.	Sample Description	Quantity (SF/LF/EA)	Friable (Y/N)	Condition
	79		Hallu	avy 1	(w)	24	Drywall w/ joint corporal	7,000\$	4/11	Intect
	80		Room	4		1	1	1	+	ſ
	81		1	13	9	24				
	82		1	12	22	1	-	1	1	1
	83		Gu	n ranc	of Cally	25	12"x12"ceiling filend	2505F	N	Intact
	84								-1-	f
	85			-		1	¥	4	¥	1
	86		G	in Rai	zelvalls)	26	CMU W MUTHER	2,00042	N	1 which
	87			1		1			1	1
	88			7		V	<b>+</b>	1	V	4
							LW 7/26			
					7		7.00			
			-		ALIZA PER PER PER PER PER PER PER PER PER PER			+		



# **APPENDIX D**

Photographs



Photograph 1: View of the Fontana Fire District Administration Building.



Photograph 2: Representative view of the exterior stucco associated with the asbestos containing barrier paper located throughout the exterior walls of the building.

FIGURE D-1

# **PHOTOGRAPHS**

17001 UPLAND AVENUE FONTANA, CALIFORNIA

212385001 | 9/23





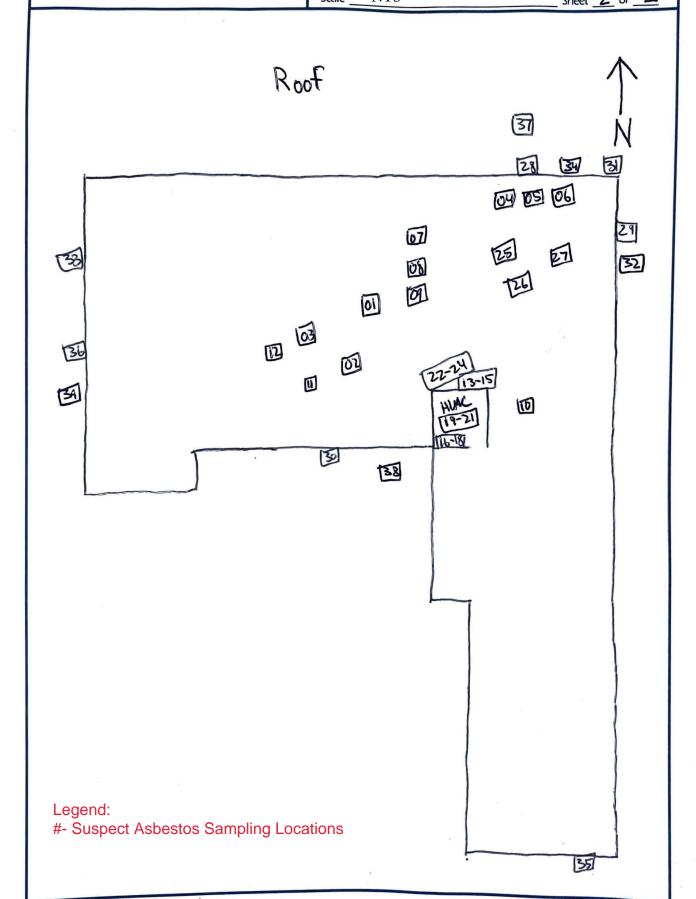
Photograph 3: Representative view of the asbestos containing mastic associated with the 12"x12" tan vinyl floor tile located in room 124 and gun range floors.

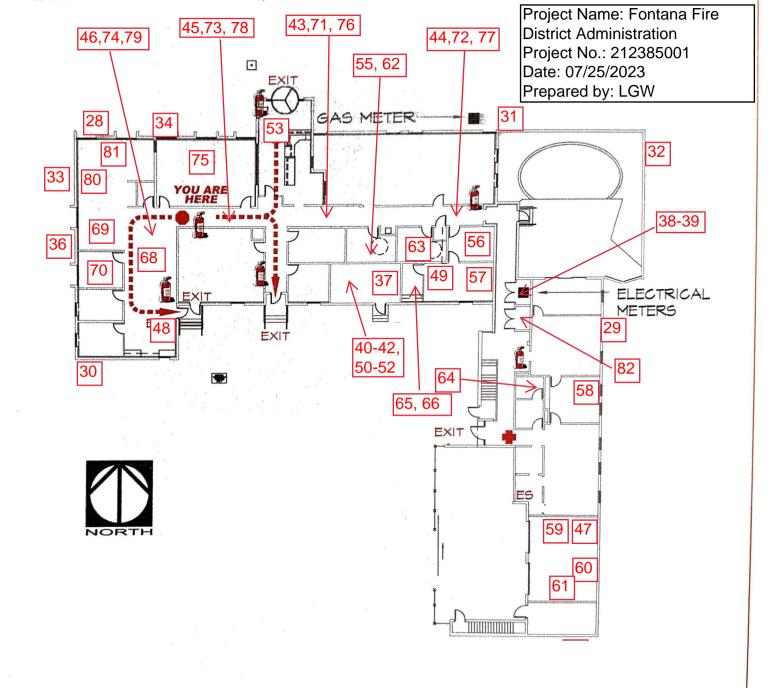


# APPENDIX E Field Drawings



Project Name Fontana Fire Distri	ct Administration
Project Number 212385001	
Calculated By LGW	Date 7/25/23
Checked By	Date
Scale NTS	Short of 7





Legend:

#- Suspect Asbestos Sampling Locations



Project Name Fontana Fire District	Administration			
Project Number 212385001				
Calculated By LGW	Date 7/25/23			
Checked By Scale NTS	Date			
Scale NTS	Sheet 1 of 2			

B	pasement (shooting Range)
Cobby (1)	Open Room
	83 BH 85
G.P.	Gun Range
(	

Legend:

#- Suspect Asbestos Sampling Locations

# **APPENDIX F**

XRF Readings

Reading No.	Room	Floor	Side	Component	Substrate	Condition	Color	Action Level (mg/cm²)	Results	Approximate Quantity	Lead Reading (mg/cm²)
1				Standard Calibration Check	1.04 +/- 0.06	mg/cm <sup>2</sup>		1.0	Positive	N/A	1.0
2	Start			Standard Calibration Check	1.04 +/- 0.06	mg/cm <sup>2</sup>		1.0	Positive	N/A	1.0
3				Standard Calibration Check	1.04 +/- 0.06	ma/cm²		1.0	Positive	N/A	1.0
				Fontana Fire District Administration Building						•	
4	Room 129	1	Α	Wall	Drywall	Intact	White	1.0	Negative	N/A	0.0
5	Room 129	1	В	Wall	Drywall	Intact	White	1.0	Negative	N/A	0.0
6	Room 129	1	Α	Covebase	Vinyl	Intact	Brown	1.0	Negative	N/A	0.0
7	Room 129	1	D	Doorframe	Metal	Intact	White	1.0	Negative	N/A	0.0
8	Room 129	1	D	Door	Metal	Intact	White	1.0	Negative	N/A	0.0
9	Room 130	1	D	Wall	Drywall	Intact	White	1.0	Negative	N/A	0.0
10	Room 130	1	С	Wall	Drywall	Intact	Brown	1.0	Negative	N/A	0.0
11	Room 130	1	D	Covebase	Vinyl	Intact	Brown	1.0	Negative	N/A	0.0
12	Room 130	1	В	Window frame	Metal	Intact	Black	1.0	Negative	N/A	0.1
13	Room 131	1	С	Wall	Drywall	Intact	Brown	1.0	Negative	N/A	0.0
14	Room 131	1	D	Wall	Drywall	Intact	White	1.0	Negative	N/A	0.0
15	Room 131	1	D	Covebase	Vinyl	Intact	Brown	1.0	Negative	N/A	0.0
16	Room 131	1	D	Door	Wood	Intact	Dark Brown	1.0	Negative	N/A	0.0
17	Room 131	1	D	Door frame	Metal	Intact	Dark Brown	1.0	Negative	N/A	0.0
18	Room 132	1	D	Wall	Drywall	Intact	White	1.0	Negative	N/A	0.0
19	Room 132	1	С	Wall	Drywall	Intact	Brown	1.0	Negative	N/A	0.0
20	Room 132	1	D	Covebase	Vinyl	Intact	Brown	1.0	Negative	N/A	0.0
21	Room 132	1	В	Window frame	Metal	Intact	Black	1.0	Negative	N/A	0.0
22	Room 133	1	С	Wall	Drywall	Intact	Brown	1.0	Negative	N/A	0.0
23	Room 133	1	D	Wall	Drywall	Intact	White	1.0	Negative	N/A	0.0
24	Room 133	1	D	Covebase	Vinyl	Intact	Brown	1.0	Negative	N/A	0.1
25	Room 133	1	D	Door	Wood	Intact	Dark Brown	1.0	Negative	N/A	0.0
26	Room 133	1	D	Door frame	Metal	Intact	Dark Brown	1.0	Negative	N/A	0.0
27	Room 134	1	D	Wall	Drywall	Intact	White	1.0	Negative	N/A	0.0
28	Room 134	1	С	Wall	Drywall	Intact	Brown	1.0	Negative	N/A	0.0
29	Room 134	1	D	Covebase	Vinyl	Intact	Brown	1.0	Negative	N/A	0.0
30	Room 134	1	В	Window frame	Metal	Intact	Black	1.0	Negative	N/A	0.0
31	Room 135	1	D	Wall	Drywall	Intact	White	1.0	Negative	N/A	0.0
32	Room 135	1	С	Wall	Drywall	Intact	Brown	1.0	Negative	N/A	0.0
33	Room 135	1	D	Covebase	Vinyl	Intact	Brown	1.0	Negative	N/A	0.0
34	Room 135	1	В	Window frame	Metal	Intact	Black	1.0	Negative	N/A	0.0

Dooding								Action Level		Ammuniment	Lead Reading	
Reading No.	Room	Floor	Side	Component	Substrate	Condition	Color	(mg/cm <sup>2</sup> )	Results	Approximate Quantity	(mg/cm <sup>2</sup> )	
35	Room 128	1	С	Wall	Drywall	Intact	White	1.0	Negative	N/A	0.0	
36	Room 128	1	D	Wall	Drywall	Intact	White	1.0	Negative	N/A	0.0	
37	Room 128	1	D	Covebase	Vinyl	Intact	Brown	1.0	Negative	N/A	0.0	
38	Room 128	1	D	Door	Wood	Intact	Dark Brown	1.0	Negative	N/A	0.0	
39	Room 128	1	D	Door frame	Metal	Intact	Dark Brown	1.0	Negative	N/A	0.0	
40	Room 137	1	С	Wall	Drywall	Intact	Brown	1.0	Negative	N/A	0.0	
41	Room 137	1	D	Wall	Drywall	Intact	White	1.0	Negative	N/A	0.0	
42	Room 137	1	D	Covebase	Vinyl	Intact	Brown	1.0	Negative	N/A	0.0	
43	Room 137	1	D	Door	Wood	Intact	Dark Brown	1.0	Negative	N/A	0.0	
44	Room 137	1	D	Door frame	Metal	Intact	Dark Brown	1.0	Negative	N/A	0.0	
45	Room 139	1	С	Wall	Drywall	Intact	Brown	1.0	Negative	N/A	0.0	
46	Room 139	1	D	Wall	Drywall	Intact	White	1.0	Negative	N/A	0.0	
47	Room 139	1	D	Covebase	Vinyl	Intact	Brown	1.0	Negative	N/A	0.0	
48	Room 139	1	С	Door	Wood	Intact	Dark Brown	1.0	Negative	N/A	0.0	
49	Room 139	1	С	Door frame	Metal	Intact	Dark Brown	1.0	Negative	N/A	0.0	
50	Room 144	1	С	Wall	Drywall	Intact	Brown	1.0	Negative	N/A	0.0	
51	Room 144	1	D	Wall	Drywall	Intact	White	1.0	Negative	N/A	0.0	
52	Room 144	1	D	Covebase	Vinyl	Intact	Brown	1.0	Negative	N/A	0.0	
53	Room 144	1	С	Door	Wood	Intact	Dark Brown	1.0	Negative	N/A	0.0	
54	Room 144	1	С	Door frame	Metal	Intact	Dark Brown	1.0	Negative	N/A	0.0	
55	Room 143	1	Α	Wall	Drywall	Intact	White	1.0	Negative	N/A	0.0	
56	Room 143	1	С	Wall	Drywall	Intact	White	1.0	Negative	N/A	0.0	
57	Room 142	1	С	Wall	Drywall	Intact	Beige	1.0	Negative	N/A	0.1	
58	Room 142	1	D	Wall	Drywall	Intact	Beige	1.0	Negative	N/A	0.0	
59	Room 142	1	D	Covebase	Vinyl	Intact	Brown	1.0	Negative	N/A	0.0	
60	Room 142	1	С	Door	Wood	Intact	Dark Brown	1.0	Negative	N/A	0.0	
61	Room 142	1	С	Door frame	Metal	Intact	Dark Brown	1.0	Negative	N/A	0.0	
62	Room 136	1	С	Wall	Drywall	Intact	Brown	1.0	Negative	N/A	0.0	
63	Room 136	1	D	Wall	Drywall	Intact	White	1.0	Negative	N/A	0.0	
64	Room 136	1	D	Covebase	Vinyl	Intact	Brown	1.0	Negative	N/A	0.0	
65	Room 136	1	D	Door	Wood	Intact	Dark Brown	1.0	Negative	N/A	0.0	
66	Room 136	1	D	Door frame	Metal	Intact	Dark Brown	1.0	Negative	N/A	0.0	
67	Room 101	1	D	Door frame	Metal	Intact	Dark Brown	1.0	Negative	N/A	0.0	
68	Room 101	1	В	Wall	Drywall	Intact	Beige	1.0	Negative	N/A	0.0	

Reading Room Floor Side			Condition Color	Action Level	Poculto	Approximate	Lead Reading				
No.	Room	Floor	Side	Component	Substrate	Condition	Color	(mg/cm²)	Results	Quantity	(mg/cm²)
69	Room 101	1	D	Wall	Drywall	Intact	Beige	1.0	Negative	N/A	0.0
70	Room 101	1	D	Covebase	Vinyl	Intact	Brown	1.0	Negative	N/A	0.0
71	Room 101	1	D	Revolving door frame	Metal	Intact	Dark Brown	1.0	Negative	N/A	0.0
72	Room 102	1	В	Wall	Drywall	Intact	Beige	1.0	Negative	N/A	0.0
73	Room 102	1	D	Wall	Drywall	Intact	White	1.0	Negative	N/A	0.0
74	Room 102	1	D	Covebase	Vinyl	Intact	Brown	1.0	Negative	N/A	0.1
75	Room 102	1	Α	Door	Wood	Intact	Dark Brown	1.0	Negative	N/A	0.0
76	Room 102	1	Α	Door frame	Metal	Intact	Dark Brown	1.0	Negative	N/A	0.0
77	Room 106	1	Α	Wall	Drywall	Intact	White	1.0	Negative	N/A	0.0
78	Room 106	1	В	Wall	Drywall	Intact	White	1.0	Negative	N/A	0.0
79	Room 106	1	D	Covebase	Vinyl	Intact	Brown	1.0	Negative	N/A	0.0
80	Room 106	1	С	Door	Wood	Intact	Dark Brown	1.0	Negative	N/A	0.0
81	Room 106	1	С	Door frame	Metal	Intact	Dark Brown	1.0	Negative	N/A	0.0
82	Room 106	1	С	Window frame	Metal	Intact	Black	1.0	Negative	N/A	0.0
83	Room 126	1	В	Wall	Drywall	Intact	Beige	1.0	Negative	N/A	0.0
84	Room 126	1	Α	Wall	Drywall	Intact	White	1.0	Negative	N/A	0.0
85	Room 126	1	D	Covebase	Vinyl	Intact	Brown	1.0	Negative	N/A	0.0
86	Room 126	1	D	Door	Wood	Intact	Dark Brown	1.0	Negative	N/A	0.0
87	Room 126	1	D	Door frame	Metal	Intact	Dark Brown	1.0	Negative	N/A	0.0
88	Room 106	1	В	Wall	Drywall	Intact	Beige	1.0	Negative	N/A	0.0
89	Room 106	1	Α	Wall	Drywall	Intact	White	1.0	Negative	N/A	0.0
90	Room 106	1	D	Covebase	Vinyl	Intact	Brown	1.0	Negative	N/A	0.0
91	Room 106	1	D	Door	Wood	Intact	Dark Brown	1.0	Negative	N/A	0.0
92	Room 106	1	D	Door frame	Metal	Intact	Dark Brown	1.0	Negative	N/A	0.0
93	Room 104	1	Α	Wall	Drywall	Intact	Beige	1.0	Negative	N/A	0.0
94	Room 104	1	Α	Wall	Ceramic	Intact	White	1.0	Negative	N/A	0.1
95	Room 104	1	Α	Wall	Ceramic	Intact	Gray	1.0	Negative	N/A	0.0
96	Room 104	1	В	Bathroom Stall	Metal	Intact	Brown	1.0	Negative	N/A	0.0
97	Room 104	1	С	Toilet	Porcelain	Intact	White	1.0	Negative	N/A	0.0
98	Room 104	1	В	Sink	Porcelain	Intact	White	1.0	Negative	N/A	0.0
99	Room 105	1	Α	Wall	Drywall	Intact	Beige	1.0	Negative	N/A	0.0
100	Room 105	1	Α	Wall	Ceramic	Intact	White	1.0	Negative	N/A	0.0
101	Room 105	1	Α	Wall	Ceramic	Intact	Gray	1.0	Negative	N/A	0.0
102	Room 105	1	В	Bathroom Stall	Metal	Intact	Brown	1.0	Negative	N/A	0.0

XRF Read	dings Summary										
Reading No.	Room			Component	Substrate	Condition	Color	Action Level (mg/cm²)	Results	Approximate Quantity	Lead Reading (mg/cm²)
103	Room 105	1	В	Toilet	Porcelain	Intact	White	1.0	Negative	N/A	0.0
104	Room 105	1	С	Sink	Porcelain	Intact	White	1.0	Negative	N/A	0.0
105	Room 109	1	В	Wall	Drywall	Intact	Beige	1.0	Negative	N/A	0.0
106	Room 109	1	D	Wall	Drywall	Intact	White	1.0	Negative	N/A	0.0
107	Room 109	1	D	Covebase	Vinyl	Intact	Brown	1.0	Negative	N/A	0.0
108	Room 109	1	Α	Door	Wood	Intact	Dark Brown	1.0	Negative	N/A	0.0
109	Room 109	1	Α	Door frame	Metal	Intact	Dark Brown	1.0	Negative	N/A	0.0
110	Room 108	1	В	Wall	Drywall	Intact	White	1.0	Negative	N/A	0.0
111	Room 108	1	С	Wall	Drywall	Intact	White	1.0	Negative	N/A	0.0
112	Room 108	1	D	Covebase	Vinyl	Intact	Brown	1.0	Negative	N/A	0.0
113	Room 108	1	В	Door	Wood	Intact	Dark Brown	1.0	Negative	N/A	0.0
114	Room 108	1	В	Door frame	Metal	Intact	Dark Brown	1.0	Negative	N/A	0.0
115	Room 112	1	Α	Wall	Drywall	Intact	White	1.0	Negative	N/A	0.0
116	Room 112	1	В	Wall	Drywall	Intact	White	1.0	Negative	N/A	0.0
117	Room 112	1	В	Door	Wood	Intact	White	1.0	Negative	N/A	0.0
118	Room 112	1	В	Door frame	Wood	Intact	White	1.0	Negative	N/A	0.0
119	Room 111	1	Α	Wall	Drywall	Intact	White	1.0	Negative	N/A	0.0
120	Room 111	1	В	Wall	Drywall	Intact	White	1.0	Negative	N/A	0.0
121	Room 111	1	Α	Door	Wood	Intact	White	1.0	Negative	N/A	0.0
122	Room 111	1	Α	Door frame	Wood	Intact	White	1.0	Negative	N/A	0.0
123	Room 111	1	В	Window frame	Metal	Intact	White	1.0	Negative	N/A	0.0
124	Room 113	1	Α	Wall	Drywall	Intact	White	1.0	Negative	N/A	0.0
125	Room 113	1	С	Wall	Drywall	Intact	White	1.0	Negative	N/A	0.0
126	Room 113	1	С	Door	Wood	Intact	White	1.0	Negative	N/A	0.0
127	Room 113	1	С	Door frame	Wood	Intact	White	1.0	Negative	N/A	0.0
128	Room 113	1	D	Covebase	Vinyl	Intact	Brown	1.0	Negative	N/A	0.1
129	Room 120	1	D	Toilet	Porcelain	Intact	White	1.0	Negative	N/A	0.0
130	Room 120	1	D	Sink	Porcelain	Intact	White	1.0	Negative	N/A	0.0
131	Room 120	1	В	Wall	Drywall	Intact	Beige	1.0	Negative	N/A	0.0
132	Room 120	1	D	Wall	Drywall	Intact	White	1.0	Negative	N/A	0.0
133	Room 121	1	A	Wall	Drywall	Intact	White	1.0	Negative	N/A	0.0
134	Room 121	1	В	Wall	Drywall	Intact	White	1.0	Negative	N/A	0.0
135	Room 121	1	С	Door	Wood	Intact	White	1.0	Negative	N/A	0.0
136	Room 121	1	С	Door frame	Wood	Intact	White	1.0	Negative	N/A	0.0

#### **XRF Readings Summary** Lead Reading Reading **Action Level Approximate** Room Floor Side Component Substrate Condition Color Results (mg/cm<sup>2</sup>) No. Quantity (mg/cm<sup>2</sup>) 137 Room 114 1 С Wall Drywall Intact Beige 1.0 Negative N/A 0.0 138 Room 114 В 0.0 Wall Drywall 1.0 Negative N/A Intact Beige 139 0.0 Room 118 1 Α Wall Drywall Intact Beige 1.0 Negative N/A 1.0 0.0 140 Room 118 С Wall Drywall Beige N/A Intact Negative Room 117 0.0 141 1 D Wall Drywall Intact Beige 1.0 Negative N/A 142 Room 117 1 С Wall Drywall Intact Beige 1.0 Negative N/A 0.0 143 Room 115 D Wall 1.0 N/A 0.0 Drywall Intact Beige Negative 144 Room 115 С Wall Drywall Beige 1.0 N/A 0.0 Intact Negative В N/A 0.0 145 Room 115 1 Garage Door Metal Intact Gray 1.0 Negative 146 Exterior 1 Α Wall Stucco Off-white 1.0 N/A 0.0 Intact Negative 147 Exterior 1 В Wall Stucco Intact Off-white 1.0 Negative N/A 0.0 148 Exterior С Wall Stucco Off-white 1.0 N/A 0.0 Intact Negative 149 Exterior D Wall Stucco Off-white 1.0 N/A 0.0 1 Intact Negative С N/A 0.0 150 Roof 2 Wall Off-white 1.0 Stucco Intact Negative 151 Roof 2 С 1.0 N/A 0.0 Flashing Metal Intact Gray Negative 152 **Basement** 0 В Wall CMU Intact White 1.0 **Negative** N/A 0.3 153 D Wall CMU Intact White N/A 0.2 **Basement** 0 1.0 Negative 154 **Basement** 0 N/A Floor Concrete Intact White 1.0 Negative N/A 0.5 **Basement** В Door frame White 1.0 N/A 0.0 155 0 Intact Negative 0.0 156 0 В Off-white 1.0 N/A Basement Door frame Intact Negative 157 Basement 0 Α Wall CMU Intact White 1.0 Negative N/A 0.0 0 С Wall 0.0 158 CMU White 1.0 N/A Basement Intact Negative N/A 159 Standard Calibration Check 1.04 +/- 0.06 mg/cm<sup>2</sup> 1.0 **Positive** 1.0 Standard Calibration Check 1.04 +/- 0.06 mg/cm<sup>2</sup> 160 End 1.0 **Positive** N/A 1.1 161 1.0 **Positive** N/A 1.0 Standard Calibration Check 1.04 +/- 0.06 mg/cm<sup>2</sup>

#### Notes:


CMU - Concrete Masonry Unit

mg/cm<sup>2</sup> - milligrams per cubic centimeter

No. - number

N/A - not applicable

XRF - X-Ray fluorescence



475 Goddard, Suite 200 | Irvine, California 92618 | p. 949.753.7070

ARIZONA | CALIFORNIA | COLORADO | NEVADA | TEXAS | UTAH

ninyoandmoore.com



# APPENDIX G AMBIENT NOISE MEASUREMENT DATA





16431 Scientific Way Irvine, CA 92618 949.788.4900

Noise Measurement Report Form - Part A
Date: 1/-3-93 Day of Week: Friday Time Project Number: 7330
Monitoring Segment / Area: Monitoring Site Address: 8316 Sierra Aue.
Measurement Taken By: Modrago Scrabo of UltraSystems Environmental
Average Wind Speed: 28 mph [km/hr] Compass Heading (meter \( \) to source) \( \frac{75}{5} \)
Temp: 68 °F Relative Humidity: 21 % Compass Heading (into wind) 195° 5
Cloud Cover Class (1 = heavy overcast, 2 = lightly overcast, 3 = sunny)
Approximate distance of sound level meter from receptor location: 37 ++
Approximate distance of sound level meter from construction site:(Leave Blank for Baseline Ambient)
Receptor Land Use (Check One): Residential Institutional Comm./Ind. Recreational Treligious
Sound Level Meter: Make and Model: Quest SoundPro DL-1-1/3 Serial Number: BLH080004
Meter Setting: A-Weighted Sound Level (SLOW)   A-Weighted Sound Level (FAST)
Measurement Start Time: 427 Measurement End Time: 427
Total Measurement Time: 15 mins Session File Name (e.g., S012): 5006
Check the measurement purpose:
Baseline condition
Measurement Results
$\begin{array}{c ccccccccccccccccccccccccccccccccccc$
Field Notes:  1. Traffic noise along siern five not optavel Auc 2. 3.

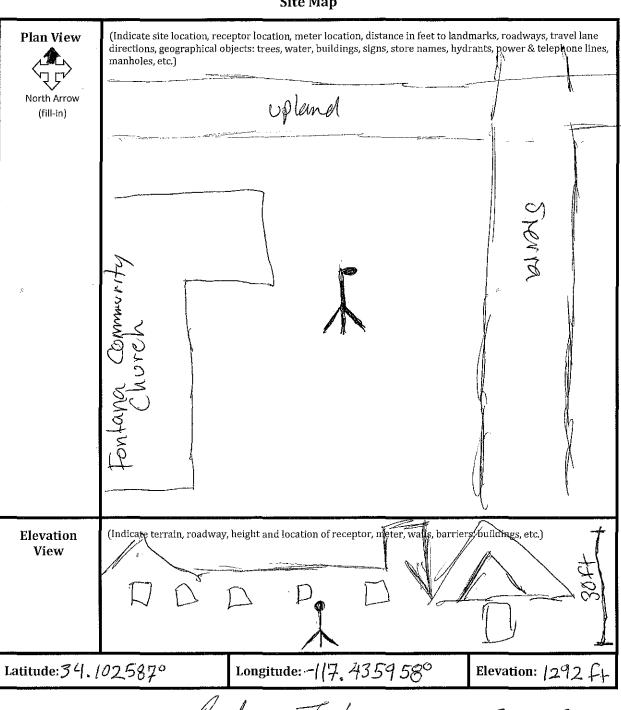


16431 Scientific Way Irvine, CA 92618 949.788.4900

# Noise Measurement Report Form - Part B

\_\_ Day of Week: Friday Time: 0232 Project Number: 7330 Monitoring Segment / Area: 1 Monitoring Site Address: 83/6 Sterra Ave

# Site Map



Noise Monitor's Signature: MUCKINGO Jucobo

Date: 11-3-22

# **Session Report**

11/7/2023

# **Information Panel**

Name S006\_BLH080004\_07112023\_113250

 Start Time
 11/3/2023 2:20:59 PM

 Stop Time
 11/3/2023 2:35:59 PM

Device Name BLH080004

Model Type SoundPro DL

Device Firmware Rev R.13J

Comments

# **Summary Data Panel**

<b>Description</b>	<u>Meter</u>	<u>Value</u>	<b>Description</b>	<u>Meter</u>	<u>Value</u>
Leq	1	65.1 dB	L90	1	51.5 dB
Lmax	1	79.8 dB	Lmin	1	47 dB
Exchange Rate	1	3 dB	Weighting	1	Α
Response	1	SLOW	Bandwidth	1	OFF
Exchange Rate	2	3 dB	Weighting	2	С
Response	2	FAST			

# **Statistics Table**

dB:	0.0	0.1	0.2	0.3	0.4	0.5	0.6	0.7	0.8	0.9	%
47:	0.03	0.06	0.03	0.06	0.03	0.03	0.03	0.08	0.10	0.17	0.63
48:	0.14	0.23	0.08	0.11	0.09	0.07	0.06	0.10	0.28	0.26	1.42
49:	0.42	0.40	0.46	0.26	0.34	0.30	0.24	0.25	0.41	0.28	3.37
50:	0.34	0.31	0.29	0.25	0.25	0.27	0.26	0.38	0.20	0.38	2.93
51:	0.29	0.25	0.15	0.23	0.25	0.28	0.35	0.30	0.48	0.50	3.08
52:	0.31	0.32	0.32	0.38	0.38	0.24	0.41	0.37	0.47	0.42	3.62
53:	0.44	0.79	0.59	0.53	0.40	0.41	0.36	0.31	0.46	0.39	4.68
54:	0.34	0.43	0.46	0.58	0.55	0.81	0.81	0.56	0.55	0.44	5.54
55:	0.41	0.47	0.43	0.45	0.40	0.43	0.50	0.40	0.43	0.37	4.29
56:	0.48	0.45	0.38	0.37	0.38	0.37	0.38	0.43	0.44	0.48	4.16
57:	0.48	0.59	0.34	0.38	0.39	0.35	0.37	0.34	0.39	0.41	4.05
58:	0.36	0.28	0.25	0.28	0.28	0.40	0.31	0.36	0.39	0.34	3.24
59:	0.32	0.30	0.32	0.34	0.37	0.47	0.35	0.33	0.28	0.39	3.47



60:	0.34	0.35	0.25	0.35	0.48	0.48	0.53	0.48	0.49	0.39	4.15
61:	0.41	0.35	0.32	0.37	0.38	0.43	0.45	0.48	0.46	0.41	4.07
62:	0.35	0.35	0.40	0.52	0.47	0.40	0.44	0.44	0.38	0.44	4.19
63:	0.47	0.66	0.49	0.56	0.65	0.45	0.42	0.47	0.46	0.46	5.10
64:	0.44	0.55	0.54	0.44	0.58	0.55	0.61	0.62	0.58	0.61	5.53
65:	0.50	0.52	0.59	0.62	0.66	0.60	0.66	0.59	0.54	0.61	5.90
66:	0.61	0.52	0.36	0.39	0.54	0.59	0.79	0.67	0.70	0.57	5.75
67:	0.59	0.51	0.50	0.46	0.49	0.53	0.52	0.55	0.37	0.44	4.95
68:	0.50	0.61	0.47	0.54	0.83	0.54	0.53	0.53	0.42	0.47	5.45
69:	0.46	0.45	0.31	0.50	0.46	0.46	0.43	0.34	0.32	0.28	4.01
70:	0.28	0.23	0.25	0.29	0.36	0.29	0.26	0.17	0.19	0.24	2.55
71:	0.23	0.17	0.10	0.10	0.12	0.14	0.16	0.20	0.17	0.22	1.62
72:	0.12	0.10	0.06	0.03	0.07	0.07	0.06	0.05	0.07	0.07	0.70
73:	0.10	0.08	0.07	0.04	0.03	0.03	0.03	0.03	0.04	0.03	0.49
74:	0.04	0.03	0.03	0.03	0.04	0.04	0.04	0.04	0.04	0.04	0.37
75:	0.05	0.07	0.03	0.02	0.02	0.02	0.02	0.02	0.02	0.02	0.29
76:	0.03	0.02	0.03	0.01	0.01	0.01	0.01	0.01	0.01	0.02	0.17
77:	0.02	0.00	0.00	0.01	0.01	0.01	0.01	0.01	0.01	0.01	0.07
78:	0.01	0.01	0.01	0.01	0.01	0.01	0.01	0.01	0.01	0.01	0.07
79:	0.01	0.02	0.01	0.02	0.01	0.01	0.01	0.01	0.01	0.00	0.10

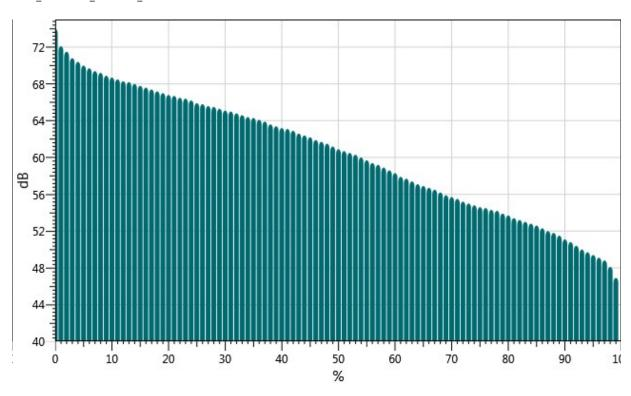
# **Exceedance Table**

	0%	1%	2%	3%	4%	5%	6%	%7	%8	<b>%9</b>
0%:		74.0	72.1	71.5	70.8	70.4	70.0	69.7	69.4	69.2
10%:	68.9	68.7	68.5	68.3	68.2	68.0	67.8	67.6	67.4	67.2
20%:	67.0	66.8	66.7	66.5	66.4	66.2	65.9	65.8	65.6	65.5
30%:	65.3	65.1	65.0	64.8	64.6	64.4	64.3	64.1	63.9	63.6
40%:	63.4	63.2	63.1	62.9	62.6	62.4	62.2	61.9	61.7	61.5
50%:	61.2	60.9	60.7	60.5	60.3	60.0	59.7	59.4	59.2	58.9
60%:	58.6	58.3	57.9	57.7	57.4	57.1	56.9	56.7	56.5	56.2
70%:	55.9	55.7	55.5	55.2	55.0	54.8	54.6	54.5	54.3	54.2
80%:	53.9	53.7	53.4	53.2	53.0	52.8	52.6	52.3	52.0	51.8
90%:	51.5	51.1	50.8	50.4	50.0	49.7	49.4	49.1	48.8	48.1
100%:	46.9									



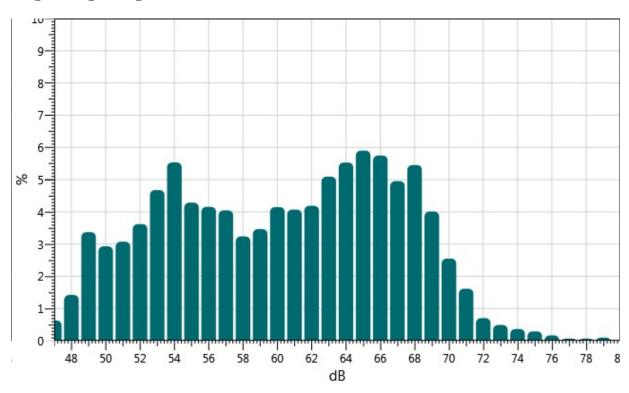
# **Exceedance Chart**

S006\_BLH080004\_07112023\_113250: Exceedance Chart



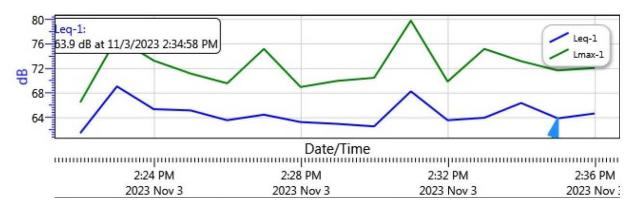
# **Statistics Chart**

 ${\tt S006\_BLH080004\_07112023\_113250: Statistics\ Chart}$ 



# **Logged Data Chart**

S006\_BLH080004\_07112023\_113250: Logged Data Chart







16431 Scientific Way Irvine, CA 92618 949.788.4900

Noise Measurement Report Form – Part A
Date: <u>1/-3-33</u> Day of Week: <u>Friday</u> Time: <u>1/:10</u> Project Number: <u>7330</u> Monitoring Segment / Area: Monitoring Site Address: <u>8437 Stessa Ave Fonfaco</u> , Co
Monitoring Segment / Area: Monitoring Site Address: \$\frac{\gamma 437 \text{Stessa Ave Fontagen, Company of the Address}}{2000 \text{Total Ave Fontagen, Company of the Address}}
Measurement Taken By: <u>Rodrigo Jacobo</u> of UltraSystems Environmental
Average Wind Speed: 0.8 mph [km/hr] Compass Heading (meter ± to source) 347° N
Temp: $\frac{16.4}{}$ °F Relative Humidity: $\frac{34}{}$ % Compass Heading (into wind) $\frac{294}{}$ °N W
Cloud Cover Class (1 = heavy overcast, 2 = lightly overcast, 3 = sunny)
Approximate distance of sound level meter from receptor location:
Approximate distance of sound level meter from construction site:  (Leave Blank for Baseline Ambient)
Receptor Land Use (Check One): 🔲 Residential 🖳 Institutional 🔲 Comm./Ind. 🔲 Recreational
Sound Level Meter: Make and Model: Quest SoundPro DL-1-1/3 Serial Number: BLH080004
Meter Setting: 🗖 A-Weighted Sound Level (SLOW) 🔲 A-Weighted Sound Level (FAST)
Measurement Start Time: // 10 Measurement End Time: // 25
Total Measurement Time: 15 mins Session File Name (e.g., S012): SOO J
Check the measurement purpose:
Baseline condition   Ongoing construction   Caltrans   Complaint response
Measurement Results
Measurement Type Measured Levels (dB)
Calibration Pre: 114.0 Post: //4.1
Leq(h) Slow: Sq. 1 Fast:
Imax Slow: @\ C Fast:

FIG	eld Notes:
1.	Ambulance siven, at 11:18 AM for about 5 seconds
2.	Traffic noise along Sperrer Ave Scontinous
3.	Traffic noise from Seville Ave at 11: 24
	Noise Monitor's Signature Date: 11-3-93

 $L_{90}$ 

Fast:



16431 Scientific Way Irvine, CA 92618 949.788.4900

# Noise Measurement Report Form - Part B

Date: 1/- 3 - 93 Day o	f Week: <u></u>	Frday T	'ime: <u>// : 10</u>	Project Numl	ber: <del>72.</del>	<u>30</u>	
Monitoring Segment / Area: _	<u>Z</u>	onitoring Site A	Address: <u>8437</u>	Sterra	Aue, 1	Fortana	OA

	Site Map
Plan View North Arrow (fill-in)	(Indicate site location, receptor location, meter location, distance in feet to landmarks, roadways, travel lane directions, geographical objects: trees, water, buildings, signs, store names, hydrants, power & telephone lines, manholes, etc.)  Forhered Coty Hall  Seville Ave
	Steelworkers Audoforvum
Elevation View	(Indicate terrain, roadway, height and location of receptor, meter, walls, barriers, buildings, etc.)
Latitude: 34.	100953° Longitude: -/17, 434999° Elevation: /2849f or's Signature: Date: 1/-3-23

# **Session Report**

11/7/2023

# **Information Panel**

Name S002\_BLH080004\_07112023\_113218

 Start Time
 11/3/2023 11:09:08 AM

 Stop Time
 11/3/2023 11:31:03 AM

Device Name BLH080004

Model Type SoundPro DL

Device Firmware Rev R.13J

Comments

# **Summary Data Panel**

<b>Description</b>	<u>Meter</u>	<u>Value</u>	<b>Description</b>	<u>Meter</u>	<u>Value</u>
Leq	1	59.1 dB	L90	1	47.4 dB
Lmax	1	82.5 dB	Lmin	1	44.8 dB
Exchange Rate	1	3 dB	Weighting	1	А
Response	1	SLOW	Bandwidth	1	OFF
Exchange Rate	2	3 dB	Weighting	2	С
Response	2	FAST			

# **Statistics Table**

dB:	0.0	0.1	0.2	0.3	0.4	0.5	0.6	0.7	0.8	0.9	%
44:	0.00	0.00	0.00	0.00	0.00	0.00	0.00	0.00	0.03	0.14	0.17
45:	0.17	0.19	0.19	0.36	0.38	0.23	0.16	0.18	0.20	0.24	2.31
46:	0.23	0.22	0.25	0.27	0.25	0.41	0.81	0.52	0.35	0.50	3.81
47:	0.55	0.40	0.45	0.77	0.87	1.09	0.99	0.84	0.81	0.69	7.47
48:	0.84	0.67	0.51	0.91	0.88	0.76	1.04	0.98	0.78	0.68	8.06
49:	0.86	0.96	0.87	0.80	0.90	0.88	0.87	0.74	0.98	0.99	8.85
50:	1.10	0.94	0.90	0.92	1.19	1.15	1.25	1.30	1.08	1.26	11.10
51:	1.12	1.37	0.90	1.38	1.30	1.24	1.17	1.29	1.32	1.17	12.28
52:	1.49	1.59	1.50	1.43	1.27	1.48	1.39	1.11	1.26	1.33	13.85
53:	1.23	1.21	1.11	1.10	0.86	0.91	0.92	0.77	0.75	0.89	9.74
54:	1.20	1.14	0.53	0.74	0.84	0.86	0.84	0.83	0.58	0.55	8.12
55:	0.57	0.50	0.50	0.52	0.39	0.46	0.40	0.43	0.53	0.36	4.68
56:	0.35	0.32	0.32	0.26	0.32	0.26	0.27	0.24	0.30	0.30	2.93



57:	0.23	0.16	0.11	0.17	0.13	0.16	0.13	0.12	0.18	0.18	1.57
58:	0.13	0.16	0.12	0.12	0.08	0.09	0.10	0.09	0.06	0.05	0.99
59:	0.04	0.05	0.09	0.06	0.06	0.06	0.05	0.04	0.05	0.05	0.55
60:	0.05	0.08	0.04	0.06	0.05	0.05	0.05	0.06	0.06	0.06	0.55
61:	0.04	0.04	0.07	0.05	0.04	0.03	0.06	0.01	0.02	0.01	0.37
62:	0.01	0.02	0.02	0.02	0.02	0.02	0.01	0.03	0.02	0.01	0.18
63:	0.02	0.01	0.01	0.02	0.02	0.02	0.04	0.03	0.03	0.03	0.21
64:	0.08	0.03	0.05	0.05	0.02	0.03	0.10	0.11	0.02	0.03	0.52
65:	0.03	0.02	0.02	0.02	0.02	0.01	0.03	0.05	0.09	0.05	0.34
66:	0.02	0.02	0.01	0.02	0.02	0.02	0.02	0.02	0.03	0.02	0.19
67:	0.02	0.02	0.00	0.01	0.02	0.02	0.01	0.00	0.00	0.01	0.12
68:	0.00	0.00	0.00	0.00	0.00	0.02	0.02	0.02	0.03	0.02	0.12
69:	0.01	0.02	0.00	0.00	0.01	0.00	0.00	0.01	0.00	0.01	0.05
70:	0.01	0.00	0.01	0.00	0.00	0.00	0.01	0.00	0.00	0.00	0.04
71:	0.00	0.00	0.00	0.00	0.01	0.00	0.00	0.00	0.00	0.00	0.03
72:	0.00	0.00	0.00	0.00	0.01	0.00	0.00	0.00	0.01	0.01	0.04
73:	0.01	0.00	0.00	0.00	0.00	0.00	0.01	0.01	0.00	0.00	0.04
74:	0.01	0.01	0.03	0.04	0.01	0.01	0.02	0.03	0.00	0.01	0.15
75:	0.00	0.01	0.00	0.00	0.01	0.00	0.00	0.01	0.00	0.01	0.04
76:	0.00	0.01	0.01	0.01	0.02	0.01	0.00	0.01	0.00	0.00	0.07
77:	0.00	0.00	0.00	0.00	0.01	0.00	0.01	0.01	0.01	0.01	0.05
78:	0.01	0.02	0.02	0.01	0.01	0.01	0.01	0.02	0.02	0.02	0.15
79:	0.01	0.00	0.01	0.01	0.00	0.00	0.01	0.01	0.00	0.00	0.05
80:	0.00	0.00	0.00	0.01	0.01	0.01	0.00	0.01	0.01	0.01	0.05
81:	0.01	0.01	0.01	0.01	0.01	0.02	0.01	0.01	0.01	0.01	0.09
82:	0.02	0.01	0.01	0.01	0.02	0.01	0.00	0.00	0.00	0.00	0.07

# **Exceedance Table**

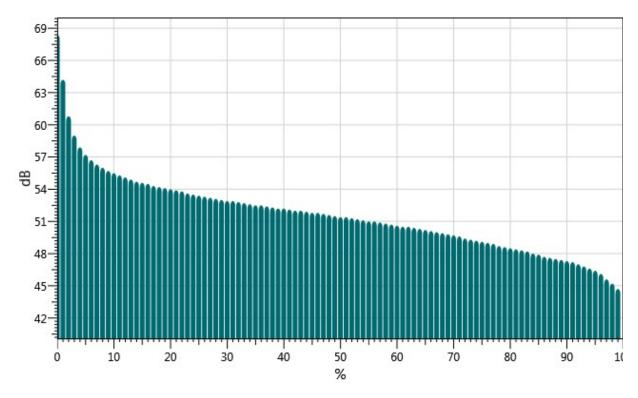
	0%	1%	2%	3%	4%	5%	6%	%7	%8	<b>%9</b>
0%:		68.4	64.2	60.8	59.0	57.9	57.2	56.7	56.3	56.0
10%:	55.7	55.5	55.3	55.1	54.9	54.7	54.6	54.5	54.3	54.2
20%:	54.1	54.0	53.9	53.8	53.6	53.5	53.4	53.3	53.2	53.1
30%:	53.0	52.9	52.9	52.8	52.7	52.6	52.5	52.5	52.4	52.3
40%:	52.2	52.2	52.1	52.0	52.0	51.9	51.8	51.8	51.7	51.6
50%:	51.5	51.4	51.4	51.3	51.2	51.1	51.0	51.0	50.9	50.8
60%:	50.7	50.6	50.5	50.5	50.4	50.3	50.2	50.1	50.0	49.9
70%:	49.8	49.7	49.6	49.4	49.3	49.2	49.1	49.0	48.9	48.7



80%:	48.6	48.5	48.4	48.3	48.2	48.0	47.9	47.7	47.6	47.5
90%:	47.4	47.3	47.2	47.0	46.8	46.6	46.4	46.1	45.6	45.2
100%:	44.7									

# **Exceedance Chart**

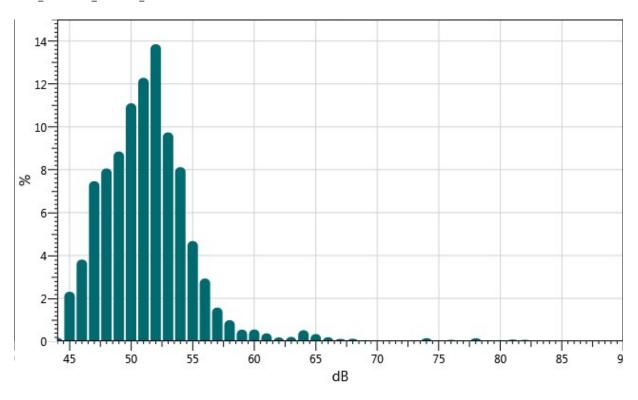
S002\_BLH080004\_07112023\_113218: Exceedance Chart





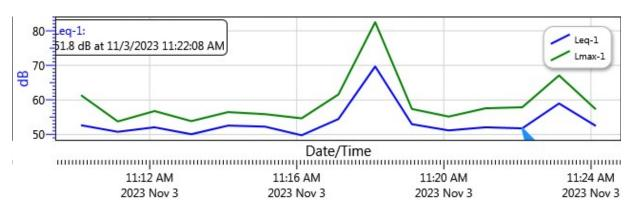
# **Statistics Chart**

S002\_BLH080004\_07112023\_113218: Statistics Chart



# **Logged Data Chart**

S002\_BLH080004\_07112023\_113218: Logged Data Chart





16431 Scientific Way Irvine, CA 92618 949.788.4900

# Noise Measurement Report Form - Part A

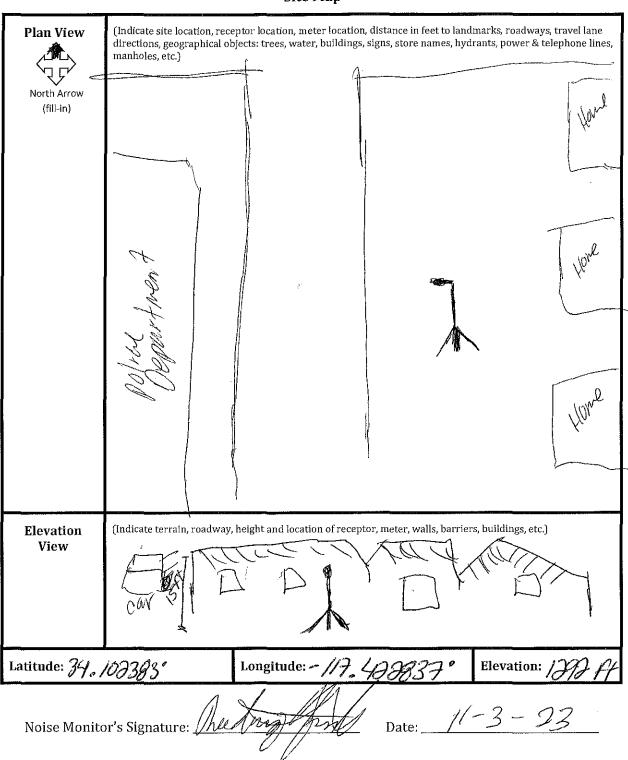
Date: 11-3-33 Day of Week: Friday Time: 12 33 Project Number: 7230 Monitoring Segment / Area: 3 Monitoring Site Address: 8333 Ewerald Ave For	٠,
Monitoring Segment / Area: 3 Monitoring Site Address: 8333 Ewerald Ave, to	Hauc
Measurement Taken By: Rodreyo Sucobo of UltraSystems Environmental	
Average Wind Speed: $1-7$ mph [km/hr] Compass Heading (meter $\bot$ to source) $250  \omega$	
Temp: $83.8$ ° F Relative Humidity: $25$ % Compass Heading (into wind) $330$ WW	
Cloud Cover Class (1 = heavy overcast, 2 = lightly overcast, 3 = sunny)	
Approximate distance of sound level meter from receptor location: 3/ Feet	
Approximate distance of sound level meter from construction site: (Leave Blank for Baseline Ambient)	
Receptor Land Use (Check One): Residential Institutional Comm./Ind. Recreational	
Sound Level Meter: Make and Model: Quest SoundPro DL-1-1/3 Serial Number: BLH080004	
Meter Setting:  A-Weighted Sound Level (SLOW)  A-Weighted Sound Level (FAST)	
Measurement Start Time: 1252 Measurement End Time: 0107	
Total Measurement Time: 15 mms Session File Name (e.g., S012): S004	
Check the measurement purpose:	
Baseline condition	
Measurement Results	
Measurement Type Measured Levels (dB)	
Calibration Pre: 1/4.0 Post: 1/4.0	
Leq (h) Slow: 48.9 Fast:	
L <sub>max</sub> Slow: 63-9 Fast:	
L <sub>90</sub> Slow: Fast:	
Field Notes:	
1. Traffic noise along emerald	
2. Dig Banking for boot 10 seconds	
3.	
Noise Monitor's Signature: Mutty for Date: 11-3-23	



# Noise Measurement Report Form - Part B

Date: $1/-3-23$ Day of Week:	Frolay	Time: 1252	Project Number:	773	₫	
Monitoring Segment / Area: 3	Monitoring Site	e Address: <u>8333</u>	Enerald.	Auc	tontana	CH

#### Site Map



# **Session Report**

11/7/2023

#### **Information Panel**

Name S004\_BLH080004\_07112023\_113234

 Start Time
 11/3/2023 12:50:45 PM

 Stop Time
 11/3/2023 1:05:45 PM

Device Name BLH080004

Model Type SoundPro DL

Device Firmware Rev R.13J

Comments

# **Summary Data Panel**

<b>Description</b>	<u>Meter</u>	<u>Value</u>	<b>Description</b>	<u>Meter</u>	<u>Value</u>
Leq	1	48.2 dB	L90	1	41.1 dB
Lmax	1	63.9 dB	Lmin	1	40 dB
Exchange Rate	1	3 dB	Weighting	1	Α
Response	1	SLOW	Bandwidth	1	OFF
Exchange Rate	2	3 dB	Weighting	2	С
Response	2	FAST			

#### **Statistics Table**

d	B:	0.0	0.1	0.2	0.3	0.4	0.5	0.6	0.7	0.8	0.9	%
40	0:	0.09	0.18	0.20	0.19	0.25	0.30	0.60	0.93	1.18	1.47	5.39
4:	1:	1.65	1.88	1.76	2.04	2.09	2.25	2.30	1.86	1.81	2.28	19.93
42	2:	2.17	1.56	1.58	1.77	2.15	2.03	1.65	1.43	1.90	1.60	17.85
43	3:	1.44	1.03	0.93	0.96	1.25	0.98	0.90	0.93	0.88	0.92	10.22
44	4:	0.83	0.75	0.89	0.85	1.02	1.10	0.85	0.93	1.01	0.88	9.10
45	5:	0.72	0.82	0.59	0.73	0.69	0.61	0.66	0.55	0.52	0.58	6.46
46	6:	0.51	0.61	0.55	0.48	0.52	0.54	0.52	0.51	0.40	0.40	5.02
47	7:	0.40	0.40	0.47	0.45	0.39	0.38	0.39	0.52	0.53	0.54	4.45
48	8:	0.70	0.64	0.45	0.63	0.60	0.57	0.71	0.61	0.60	0.51	6.01
49	9:	0.48	0.59	0.41	0.45	0.36	0.32	0.33	0.32	0.32	0.30	3.89
50	0:	0.28	0.30	0.26	0.30	0.25	0.26	0.25	0.24	0.23	0.30	2.66
5:	1:	0.26	0.25	0.15	0.19	0.21	0.22	0.16	0.16	0.14	0.18	1.93
52	2:	0.13	0.11	0.11	0.12	0.14	0.11	0.10	0.12	0.09	0.10	1.14



53:	0.09	0.12	0.12	0.08	0.09	0.08	0.09	0.08	0.08	0.14	0.97
54:	0.13	0.10	0.07	0.11	0.10	0.11	0.10	0.10	0.08	0.09	0.98
55:	0.08	0.08	0.09	0.08	0.10	0.10	0.08	0.07	0.06	0.05	0.79
56:	0.05	0.05	0.09	0.08	0.10	0.09	0.07	0.08	0.07	0.08	0.75
57:	0.09	0.09	0.06	0.07	0.07	0.07	0.09	0.08	0.08	0.09	0.78
58:	0.09	0.08	0.07	0.06	0.05	0.04	0.04	0.03	0.03	0.03	0.53
59:	0.03	0.05	0.04	0.04	0.04	0.06	0.06	0.05	0.04	0.05	0.44
60:	0.05	0.06	0.04	0.06	0.03	0.02	0.03	0.05	0.01	0.02	0.37
61:	0.01	0.02	0.02	0.02	0.02	0.01	0.01	0.01	0.01	0.01	0.15
62:	0.02	0.01	0.01	0.01	0.01	0.01	0.01	0.01	0.01	0.01	0.11
63:	0.01	0.02	0.01	0.02	0.00	0.01	0.01	0.01	0.01	0.01	0.10

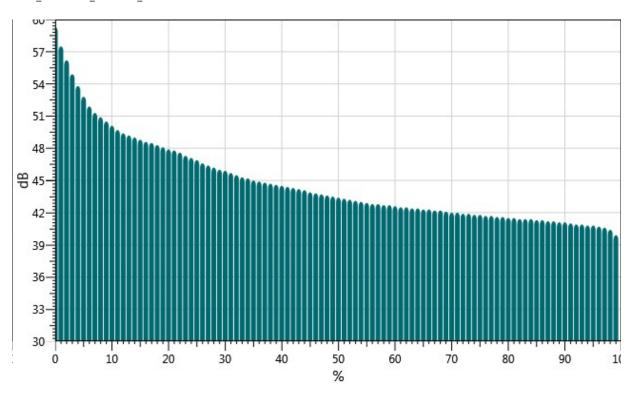
# **Exceedance Table**

	0%	1%	2%	3%	4%	5%	6%	%7	%8	<b>%9</b>
0%:		59.3	57.5	56.2	54.9	53.8	52.8	51.9	51.3	50.9
10%:	50.5	50.1	49.7	49.4	49.2	49.0	48.8	48.6	48.5	48.3
20%:	48.1	47.9	47.8	47.6	47.3	47.1	46.9	46.6	46.4	46.2
30%:	46.0	45.9	45.7	45.5	45.3	45.2	45.0	44.9	44.8	44.7
40%:	44.6	44.5	44.4	44.3	44.2	44.1	43.9	43.8	43.7	43.6
50%:	43.5	43.4	43.3	43.2	43.1	43.0	42.9	42.8	42.8	42.7
60%:	42.7	42.6	42.5	42.5	42.4	42.4	42.3	42.3	42.2	42.2
70%:	42.1	42.0	42.0	41.9	41.9	41.8	41.8	41.7	41.7	41.6
80%:	41.6	41.5	41.5	41.4	41.4	41.4	41.3	41.3	41.2	41.2
90%:	41.1	41.1	41.0	40.9	40.9	40.8	40.8	40.7	40.6	40.4
100%:	39.9									



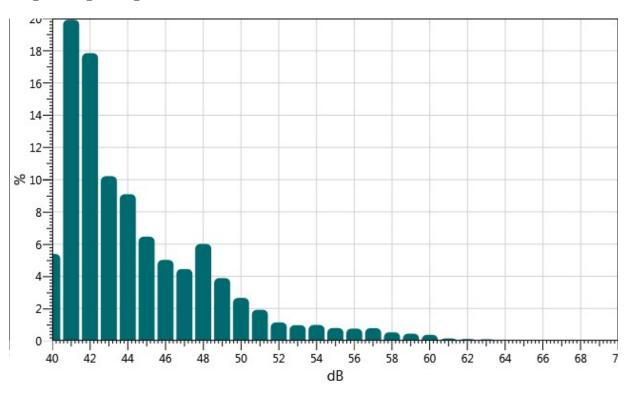
#### **Exceedance Chart**

S004\_BLH080004\_07112023\_113234: Exceedance Chart



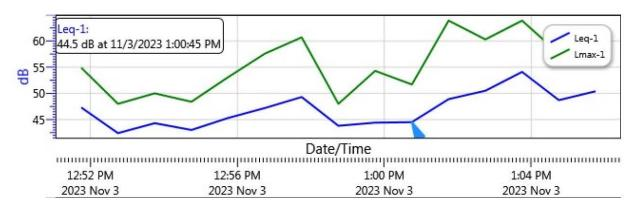
#### **Statistics Chart**

 ${\tt S004\_BLH080004\_07112023\_113234: Statistics\ Chart}$ 



# **Logged Data Chart**

S004\_BLH080004\_07112023\_113234: Logged Data Chart







# Noise Measurement Report Form - Part A

Date: 1-3-23 Day of Week: Frelay Time: 1209 Project Number: 1230
Monitoring Segment / Area: Monitoring Site Address: 17080 Arrow Blvd Fontana, C
Measurement Taken By: Rodrigo Jacko of UltraSystems Environmental
Average Wind Speed: 1.1 mph [km/hr] Compass Heading (meter $\perp$ to source) 86° 6
Temp: 80.6° F Relative Humidity: 70 % Compass Heading (into wind) 35° NE
Cloud Cover Class (1 = heavy overcast, 2 = lightly overcast, 3 = sunny)
Approximate distance of sound level meter from receptor location:
Approximate distance of sound level meter from construction site:
(Leave Blank for Baseline Ambient)
Receptor Land Use (Check One): Residential Institutional Comm./Ind. Recreational to religio
Sound Level Meter: Make and Model: Quest SoundPro DL-1-1/3 Serial Number: BLH080004
Meter Setting: A-Weighted Sound Level (SLOW)   A-Weighted Sound Level (FAST)
Measurement Start Time: 1209 Measurement End Time: 1204
Total Measurement Time: 15 mins Session File Name (e.g., S012): S003
Check the measurement purpose:
Baseline condition
Measurement Results
Measurement Type Measured Levels (dB)
Calibration Pre://4. O Post: 1/4.3
Leq(h) Slow: 56.9 Fast:
L <sub>max</sub> Slow: 72.3 Fast:
L <sub>90</sub> Slow: 50 <sub>2</sub> 3 Fast:
Field Notes:
1 1209 Train Dassines by
2. Traffic noise along mango Ave
3.
Noise Monitor's Signature: Much Date: 1-3-23



Date: 11-3-6	Noise Meas	urement Report Form - Pa : Friday Time: 1909 Monitoring Site Address: 1702	949.788.4900 <b>art B</b> Project Number: 7930	<i>F</i> 1
Monitoring Segn	nent / Area: <u> </u>	_ Monitoring Site Address: <u>1700</u> <b>Site Map</b>	00 H110W VIVE (,	tontaro, Of
Plan View North Arrow (fill-in)	directions, geographical of manholes, etc.)  St. J.  Carthe	eptor location, meter location, distance in feet to bjects: trees, water, buildings, signs, store names, school school location.	hydrants, power & telephone lines,	
Elevation View	(Indicate terrain, roadway	, height and location of receptor, meter, walls, ba	rriers, buildings, etc.)	
Latitude: 34	0999510	Longitude: -/17-43/839.	Elevation: 1283°	
Noise Monito	or's Signature:	Date:/	11-3-23	

# **Session Report**

11/7/2023

#### **Information Panel**

Name S003\_BLH080004\_07112023\_113226

 Start Time
 11/3/2023 12:08:34 PM

 Stop Time
 11/3/2023 12:23:34 PM

Device Name BLH080004

Model Type SoundPro DL

Device Firmware Rev R.13J

Comments

# **Summary Data Panel**

<b>Description</b>	<u>Meter</u>	<u>Value</u>	<b>Description</b>	<u>Meter</u>	<u>Value</u>
Leq	1	56.9 dB	L90	1	50.3 dB
Lmax	1	72.3 dB	Lmin	1	45.9 dB
Exchange Rate	1	3 dB	Weighting	1	Α
Response	1	SLOW	Bandwidth	1	OFF
Exchange Rate	2	3 dB	Weighting	2	С
Response	2	FAST			

#### **Statistics Table**

dB:	0.0	0.1	0.2	0.3	0.4	0.5	0.6	0.7	0.8	0.9	%
45:	0.00	0.00	0.00	0.00	0.00	0.00	0.00	0.00	0.00	0.00	0.00
46:	0.01	0.02	0.01	0.02	0.03	0.02	0.03	0.03	0.02	0.03	0.24
47:	0.02	0.03	0.03	0.03	0.03	0.06	0.07	0.10	0.11	0.15	0.64
48:	0.26	0.22	0.15	0.17	0.21	0.16	0.17	0.16	0.22	0.22	1.94
49:	0.28	0.27	0.34	0.44	0.68	0.59	0.36	0.44	0.40	0.46	4.26
50:	0.49	0.69	0.71	0.68	0.82	0.79	0.86	0.68	0.71	0.79	7.22
51:	1.05	1.16	0.74	0.81	0.79	0.82	0.81	0.81	0.85	1.02	8.86
52:	0.98	1.01	0.98	0.99	0.97	1.13	1.15	1.14	1.26	1.16	10.77
53:	1.28	1.20	1.10	1.02	1.39	1.61	1.32	1.28	1.16	1.22	12.58
54:	1.18	1.31	0.73	1.05	1.21	1.36	1.16	1.15	1.02	0.98	11.15
55:	0.95	1.04	1.01	0.86	0.79	0.82	0.68	0.72	0.73	0.75	8.35
56:	0.78	0.78	0.92	0.81	0.69	0.75	0.84	0.84	0.86	0.96	8.23
57:	1.17	0.94	0.48	0.76	0.79	1.02	0.78	0.82	0.75	0.80	8.32



58:	0.77	0.77	0.64	0.58	0.67	0.59	0.42	0.45	0.40	0.49	5.78
59:	0.41	0.41	0.38	0.24	0.25	0.34	0.41	0.39	0.28	0.32	3.43
60:	0.34	0.31	0.16	0.28	0.28	0.28	0.21	0.16	0.20	0.20	2.44
61:	0.30	0.17	0.19	0.23	0.14	0.15	0.13	0.13	0.15	0.13	1.73
62:	0.16	0.16	0.14	0.11	0.11	0.09	0.13	0.09	0.08	0.08	1.16
63:	0.08	0.09	0.07	0.08	0.10	0.11	0.09	0.08	0.11	0.14	0.93
64:	0.07	0.04	0.05	0.05	0.04	0.04	0.04	0.04	0.06	0.06	0.48
65:	0.04	0.05	0.04	0.03	0.04	0.03	0.03	0.04	0.05	0.05	0.40
66:	0.07	0.03	0.02	0.03	0.03	0.03	0.03	0.02	0.03	0.02	0.30
67:	0.02	0.02	0.02	0.01	0.01	0.01	0.01	0.01	0.01	0.02	0.15
68:	0.02	0.01	0.03	0.02	0.05	0.02	0.02	0.03	0.03	0.02	0.23
69:	0.02	0.05	0.01	0.01	0.01	0.00	0.01	0.01	0.01	0.00	0.13
70:	0.01	0.01	0.01	0.01	0.01	0.01	0.01	0.01	0.01	0.01	0.07
71:	0.01	0.01	0.01	0.01	0.01	0.01	0.02	0.01	0.02	0.02	0.12
72:	0.02	0.04	0.03	0.00	0.00	0.00	0.00	0.00	0.00	0.00	0.09

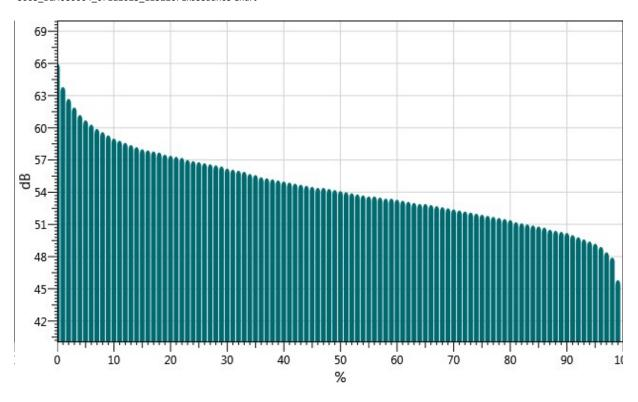
# **Exceedance Table**

	0%	1%	2%	3%	4%	5%	6%	%7	%8	<b>%9</b>
0%:		66.0	63.8	62.7	61.9	61.2	60.7	60.3	59.9	59.6
10%:	59.3	59.0	58.8	58.6	58.4	58.2	58.0	57.9	57.8	57.7
20%:	57.5	57.4	57.3	57.2	57.0	56.9	56.8	56.7	56.6	56.5
30%:	56.4	56.2	56.1	56.0	55.9	55.7	55.6	55.4	55.3	55.2
40%:	55.1	55.0	54.9	54.8	54.7	54.6	54.5	54.4	54.4	54.3
50%:	54.2	54.1	54.0	53.9	53.8	53.7	53.6	53.6	53.5	53.4
60%:	53.4	53.3	53.2	53.1	53.0	52.9	52.9	52.8	52.7	52.6
70%:	52.5	52.4	52.3	52.2	52.1	52.0	51.9	51.8	51.7	51.6
80%:	51.5	51.4	51.2	51.1	51.0	50.9	50.8	50.7	50.5	50.4
90%:	50.3	50.2	50.0	49.8	49.6	49.4	49.2	48.9	48.4	47.9
100%:	45.8									



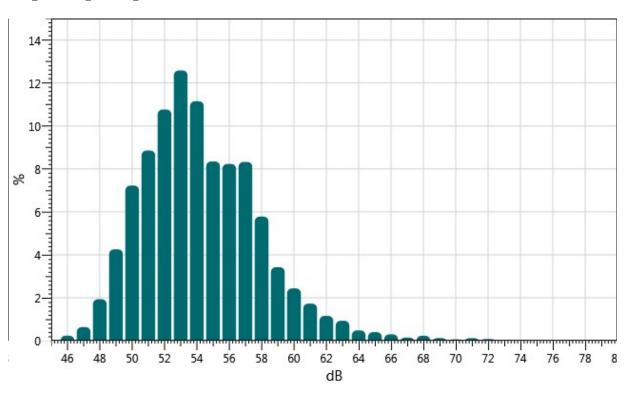
#### **Exceedance Chart**

S003\_BLH080004\_07112023\_113226: Exceedance Chart



#### **Statistics Chart**

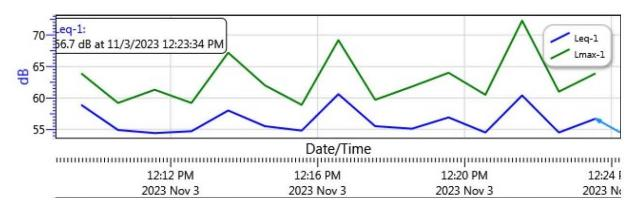
 ${\tt S003\_BLH080004\_07112023\_113226: Statistics\ Chart}$ 





# **Logged Data Chart**

S003\_BLH080004\_07112023\_113226: Logged Data Chart







Noise Measurement Report Form - Part A

Noise Measurement Report Form - Part A
Date: 11-3-23 Day of Week: Friday Time: Project Number: 7230
Monitoring Segment / Area: Monitoring Site Address: Monitoring Site Address:
Measurement Taken By: Rodrogo Sucobo of UltraSystems Environmental Ave
Average Wind Speed: 100 mph [km/hr] Compass Heading (meter 1 to source) / 60° 50°
Temp: 10 -6° F Relative Humidity: 17 % Compass Heading (into wind)
Cloud Cover Class (1 = heavy overcast, 2 = lightly overcast, 3 = sunny)
Approximate distance of sound level meter from receptor location:
Approximate distance of sound level meter from construction site:(Leave Blank for Baseline Ambient)
Receptor Land Use (Check One): Residential Institutional Comm./Ind. Recreational
Sound Level Meter: Make and Model: Quest SoundPro DL-1-1/3 Serial Number: BLH080004
Meter Setting: A-Weighted Sound Level (SLOW)   A-Weighted Sound Level (FAST)
Measurement Start Time: 445 1345 Measurement End Time: 6760 1400
Total Measurement Time: 15 MINS Session File Name (e.g., S012): 5
Check the measurement purpose:
Baseline condition
Measurement Results
Measurement Type Measured Levels (dB)
Calibration Pre: 114.0 Post: 114.8
Leq (h) Slow: 60.4 Fast:
L <sub>max</sub> Slow: 73.8 Fast:
L <sub>90</sub> Slow: 44 Fast:
Field Notes:
1. Traffic noise on Upland Ave
2
ADA
Noise Monitor's Signature Date: 11-3-23

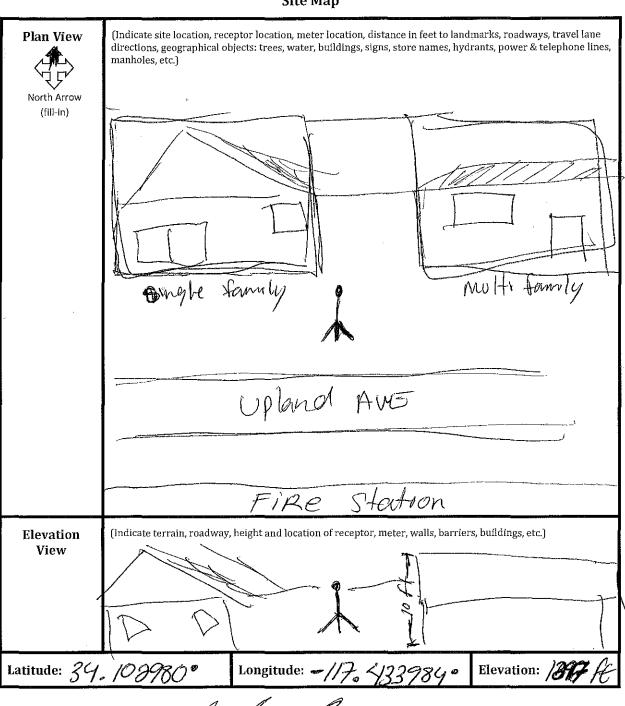


1345 Noise Measurement Report Form – Part B

Date: 1-3-23 Day of Week: Friday Time: 0145 Project Number: 4030

Monitoring Segment / Area: 5 Monitoring Site Address: 1200 Opland HVE

#### Site Map



Noise Monitor's Signature

Date: 1/-3-23

# **Session Report**

11/7/2023

#### **Information Panel**

Name S005\_BLH080004\_07112023\_113241

 Start Time
 11/3/2023 1:44:34 PM

 Stop Time
 11/3/2023 1:59:34 PM

Device Name BLH080004

Model Type SoundPro DL

Device Firmware Rev R.13J

Comments

# **Summary Data Panel**

<b>Description</b>	<u>Meter</u>	<u>Value</u>	<b>Description</b>	<u>Meter</u>	<u>Value</u>
Leq	1	60.4 dB	L90	1	44 dB
Lmax	1	73.8 dB	Lmin	1	41.4 dB
Exchange Rate	1	3 dB	Weighting	1	Α
Response	1	SLOW	Bandwidth	1	OFF
Exchange Rate	2	3 dB	Weighting	2	С
Response	2	FAST			

#### **Statistics Table**

dB:	0.0	0.1	0.2	0.3	0.4	0.5	0.6	0.7	8.0	0.9	%
41:	0.00	0.00	0.00	0.00	0.01	0.08	0.11	0.22	0.13	0.22	0.76
42:	0.28	0.19	0.17	0.23	0.29	0.35	0.42	0.63	0.43	0.54	3.53
43:	0.60	0.49	0.49	0.43	0.49	0.59	0.50	0.39	0.47	0.53	4.99
44:	0.55	0.62	0.65	0.78	0.71	0.68	0.57	0.54	0.62	0.51	6.25
45:	0.61	0.55	0.43	0.43	0.51	0.61	0.67	0.62	0.44	0.46	5.34
46:	0.39	0.39	0.42	0.40	0.36	0.36	0.36	0.30	0.35	0.36	3.69
47:	0.38	0.40	0.49	0.51	0.53	0.47	0.48	0.51	0.52	0.60	4.90
48:	0.64	0.46	0.32	0.43	0.46	0.40	0.40	0.44	0.47	0.52	4.54
49:	0.47	0.38	0.39	0.55	0.47	0.39	0.35	0.36	0.41	0.47	4.24
50:	0.39	0.34	0.36	0.40	0.34	0.38	0.41	0.44	0.49	0.46	4.00
51:	0.44	0.40	0.28	0.47	0.47	0.43	0.41	0.39	0.46	0.38	4.12
52:	0.43	0.37	0.35	0.35	0.37	0.38	0.36	0.32	0.38	0.40	3.69
53:	0.36	0.44	0.36	0.36	0.48	0.48	0.41	0.55	0.50	0.48	4.41



54:	0.52	0.55	0.32	0.48	0.49	0.37	0.39	0.36	0.34	0.37	4.18
55:	0.32	0.32	0.32	0.36	0.34	0.33	0.29	0.30	0.28	0.28	3.14
56:	0.31	0.33	0.32	0.36	0.39	0.39	0.35	0.33	0.28	0.31	3.36
57:	0.33	0.32	0.20	0.30	0.29	0.27	0.26	0.28	0.30	0.33	2.87
58:	0.36	0.36	0.35	0.35	0.32	0.33	0.31	0.31	0.32	0.28	3.31
59:	0.35	0.30	0.29	0.29	0.29	0.29	0.29	0.31	0.41	0.36	3.17
60:	0.37	0.33	0.20	0.27	0.26	0.29	0.34	0.31	0.30	0.34	3.01
61:	0.27	0.29	0.28	0.26	0.26	0.24	0.28	0.26	0.27	0.31	2.71
62:	0.28	0.32	0.39	0.34	0.29	0.28	0.31	0.32	0.31	0.35	3.19
63:	0.36	0.36	0.30	0.32	0.31	0.31	0.35	0.35	0.24	0.26	3.15
64:	0.27	0.23	0.24	0.24	0.26	0.25	0.31	0.24	0.33	0.22	2.60
65:	0.28	0.32	0.28	0.27	0.24	0.26	0.27	0.27	0.30	0.28	2.76
66:	0.28	0.32	0.17	0.24	0.31	0.26	0.27	0.20	0.20	0.18	2.44
67:	0.17	0.21	0.19	0.24	0.21	0.18	0.13	0.15	0.14	0.13	1.75
68:	0.14	0.15	0.16	0.15	0.14	0.10	0.09	0.11	0.11	0.13	1.29
69:	0.15	0.10	0.09	0.09	0.07	0.08	0.08	0.10	0.09	0.13	0.99
70:	0.11	0.11	0.14	0.09	0.09	0.06	0.04	0.04	0.05	0.05	0.79
71:	0.06	0.07	0.06	0.07	0.04	0.04	0.05	0.05	0.05	0.02	0.51
72:	0.02	0.03	0.02	0.01	0.02	0.03	0.08	0.03	0.01	0.00	0.26
73:	0.01	0.01	0.01	0.01	0.01	0.01	0.01	0.02	0.02	0.00	0.09

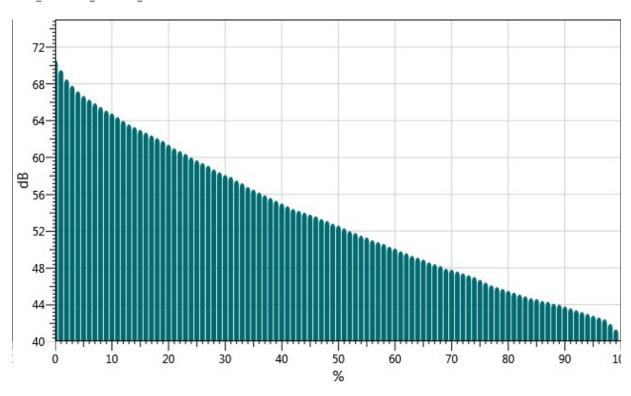
# **Exceedance Table**

	0%	1%	2%	3%	4%	5%	6%	%7	%8	<b>%9</b>
0%:		70.6	69.5	68.5	67.8	67.2	66.7	66.3	65.9	65.5
10%:	65.1	64.8	64.4	64.0	63.6	63.3	63.0	62.7	62.4	62.1
20%:	61.8	61.4	61.0	60.7	60.4	60.0	59.7	59.4	59.1	58.7
30%:	58.4	58.1	57.9	57.5	57.2	56.8	56.5	56.2	55.9	55.6
40%:	55.3	55.0	54.7	54.4	54.2	54.0	53.8	53.6	53.3	53.1
50%:	52.8	52.6	52.3	52.0	51.8	51.5	51.3	51.0	50.8	50.6
60%:	50.3	50.1	49.8	49.6	49.3	49.1	48.9	48.6	48.4	48.2
70%:	47.9	47.8	47.6	47.4	47.2	47.0	46.7	46.4	46.1	45.9
80%:	45.7	45.5	45.3	45.1	44.9	44.7	44.6	44.4	44.3	44.1
90%:	44.0	43.8	43.6	43.4	43.2	43.0	42.8	42.6	42.4	41.9
100%:	41.3									



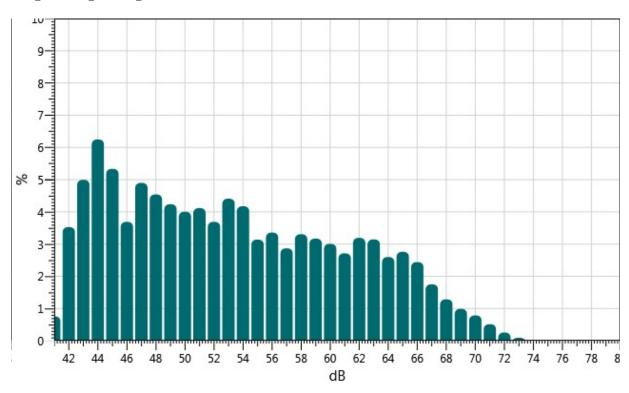
#### **Exceedance Chart**

S005\_BLH080004\_07112023\_113241: Exceedance Chart



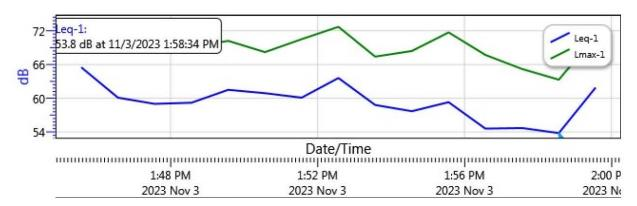
#### **Statistics Chart**

 ${\tt S005\_BLH080004\_07112023\_113241: Statistics\ Chart}$ 



# **Logged Data Chart**

S005\_BLH080004\_07112023\_113241: Logged Data Chart







Noise Measurement Report Form - Part A
Date: 11/3/2023 Day of Week: Friday Time: 1020 Project Number: 7230
Monitoring Segment / Area: 6 Monitoring Site Address: 17004 Arrow Blvd
Measurement Taken By: Arniv Ayoti of UltraSystems Environmental
Average Wind Speed: mph [km/hr] Compass Heading (meter \(\perp \) to source) 351° \(\psi\)
Temp: 79. 6 ° F Relative Humidity: 32.2 % Compass Heading (into wind)
Cloud Cover Class (1 = heavy overcast, 2 = lightly overcast, 3 = sunny)
Approximate distance of sound level meter from receptor location: 77 Feet
Approximate distance of sound level meter from construction site:
Receptor Land Use (Check One): Residential Institutional Comm./Ind. Recreational
Sound Level Meter: Make and Model: Quest SoundPro DL-1-1/3 Serial Number: BLH080004
Meter Setting: A-Weighted Sound Level (SLOW)   A-Weighted Sound Level (FAST)
Measurement Start Time: 1020
Total Measurement Time: 15 min Session File Name (e.g., S012): 5001
Check the measurement purpose:
Baseline condition
Measurement Results
Measurement Type Measured Levels (dB)
Calibration Pre: 14.0 Post: 13.9
Leq (h) Slow: 49,9 Fast:
L <sub>max</sub> Slow: 61. 2 Fast:
L <sub>90</sub> Slow:44.7 Fast:
Field Notes:
•
1. Siren at 1025 for about 10 seconds. 2. Traffic noise along Wheeler Avenue.
3
Noise Monitor's Signature: Date: Date:



	Noise Measurement Report Form - Part B
Date: 11/3/2	Day of Week: Friday Time: 1020 Project Number: 7230
Monitoring Segn	nent / Area: 6 Monitoring Site Address: 17004 Arrow Blvd
	Site Map
Plan View North Arrow	(Indicate site location, receptor location, meter location, distance in feet to landmarks, roadways, travel lane directions, geographical objects: trees, water, buildings, signs, store names, hydrants, power & telephone lines, manholes, etc.)  Seville Ave
(fill-in)	
	Pacific Electric Trail
	Miller Ampitheater
Elevation View	[Indicate terrain/roadway, height and location of receptor, meter, walls, barriers, buildings, etc.]
Latitude: 34	100900 Longitude: -17, 433664 Elevation: 12874
Noise Monito	or's Signature:

# **Session Report**

11/7/2023

#### **Information Panel**

Name S001\_BLH080004\_07112023\_113205

 Start Time
 11/3/2023 10:18:45 AM

 Stop Time
 11/3/2023 10:33:45 AM

Device Name BLH080004

Model Type SoundPro DL

Device Firmware Rev R.13J

Comments

# **Summary Data Panel**

<b>Description</b>	<u>Meter</u>	<u>Value</u>	<b>Description</b>	<u>Meter</u>	<u>Value</u>
Leq	1	49.9 dB	L90	1	44.7 dB
Lmax	1	69.2 dB	Lmin	1	43.7 dB
Exchange Rate	1	3 dB	Weighting	1	А
Response	1	SLOW	Bandwidth	1	OFF
Exchange Rate	2	3 dB	Weighting	2	С
Response	2	FAST			

#### **Statistics Table**

dB:	0.0	0.1	0.2	0.3	0.4	0.5	0.6	0.7	0.8	0.9	%
43:	0.00	0.00	0.00	0.00	0.00	0.00	0.00	0.00	0.04	0.08	0.13
44:	0.18	0.36	0.79	1.29	1.08	1.22	1.91	2.05	2.11	2.74	13.73
45:	2.75	3.20	3.02	4.26	3.71	4.10	3.93	3.10	3.38	2.67	34.13
46:	2.82	2.44	2.36	2.13	1.91	2.05	1.65	1.52	1.34	1.45	19.66
47:	1.63	1.15	1.35	1.45	1.15	1.17	1.01	1.06	1.11	1.14	12.22
48:	1.14	0.83	0.49	0.62	0.48	0.50	0.46	0.34	0.40	0.36	5.61
49:	0.39	0.39	0.45	0.32	0.34	0.36	0.38	0.28	0.25	0.32	3.46
50:	0.31	0.31	0.29	0.20	0.10	0.15	0.12	0.12	0.19	0.33	2.12
51:	0.23	0.31	0.18	0.29	0.23	0.29	0.19	0.14	0.13	0.14	2.13
52:	0.15	0.17	0.15	0.21	0.15	0.11	0.07	0.06	0.05	0.11	1.23
53:	0.18	0.14	0.24	0.21	0.26	0.13	0.18	0.17	0.16	0.25	1.93
54:	0.18	0.14	0.08	0.10	0.07	0.05	0.04	0.12	0.06	0.04	0.88
55:	0.05	0.05	0.06	0.09	0.07	0.06	0.09	0.08	0.07	0.05	0.65



56:	0.03	0.03	0.02	0.02	0.02	0.01	0.02	0.03	0.02	0.01	0.22
57:	0.01	0.02	0.02	0.05	0.03	0.02	0.01	0.01	0.03	0.04	0.24
58:	0.02	0.01	0.02	0.02	0.01	0.03	0.02	0.01	0.02	0.01	0.16
59:	0.01	0.01	0.01	0.02	0.01	0.03	0.05	0.05	0.06	0.05	0.29
60:	0.06	0.06	0.01	0.01	0.01	0.01	0.01	0.01	0.01	0.01	0.18
61:	0.01	0.02	0.01	0.01	0.02	0.01	0.02	0.00	0.01	0.01	0.12
62:	0.02	0.01	0.02	0.01	0.02	0.01	0.01	0.03	0.02	0.03	0.18
63:	0.03	0.03	0.02	0.01	0.01	0.01	0.01	0.01	0.01	0.01	0.15
64:	0.01	0.01	0.01	0.01	0.01	0.03	0.01	0.01	0.00	0.01	0.10
65:	0.01	0.02	0.01	0.01	0.00	0.01	0.00	0.00	0.01	0.00	0.08
66:	0.01	0.01	0.00	0.01	0.01	0.01	0.02	0.02	0.02	0.01	0.11
67:	0.01	0.01	0.02	0.02	0.02	0.02	0.01	0.01	0.01	0.00	0.13
68:	0.01	0.03	0.03	0.01	0.01	0.01	0.01	0.01	0.01	0.01	0.12
69:	0.01	0.01	0.02	0.00	0.00	0.00	0.00	0.00	0.00	0.00	0.03

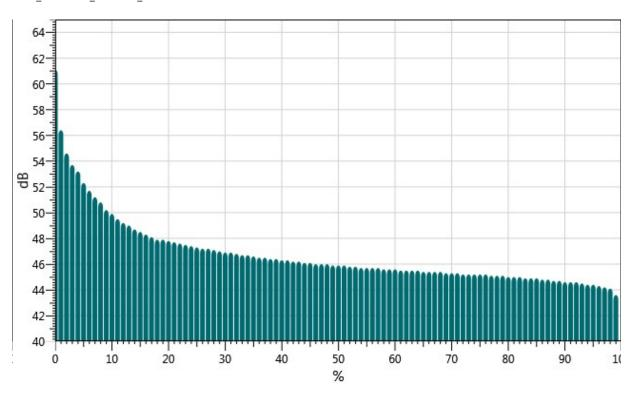
# **Exceedance Table**

	0%	1%	2%	3%	4%	5%	6%	%7	%8	<b>%9</b>
0%:		61.1	56.4	54.6	53.7	53.2	52.3	51.7	51.2	50.8
10%:	50.2	49.9	49.5	49.2	49.0	48.7	48.5	48.3	48.1	47.9
20%:	47.9	47.8	47.7	47.6	47.5	47.4	47.3	47.2	47.2	47.1
30%:	47.0	46.9	46.9	46.8	46.7	46.7	46.6	46.5	46.5	46.4
40%:	46.4	46.3	46.3	46.2	46.2	46.1	46.1	46.0	46.0	46.0
50%:	45.9	45.9	45.9	45.8	45.8	45.7	45.7	45.7	45.7	45.6
60%:	45.6	45.6	45.5	45.5	45.5	45.5	45.4	45.4	45.4	45.4
70%:	45.3	45.3	45.3	45.2	45.2	45.2	45.2	45.2	45.1	45.1
80%:	45.1	45.0	45.0	45.0	44.9	44.9	44.9	44.8	44.8	44.7
90%:	44.7	44.6	44.6	44.6	44.5	44.4	44.4	44.3	44.2	44.1
100%:	43.6									



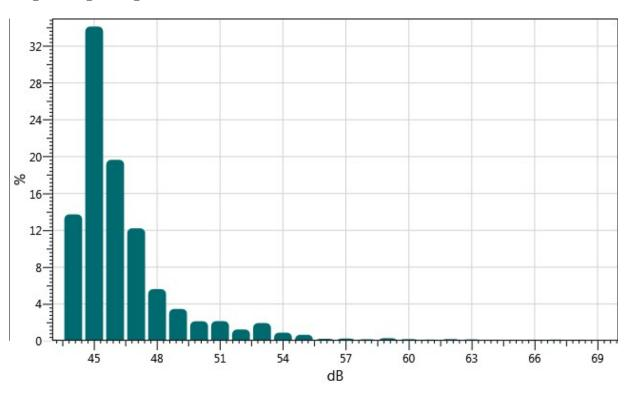
#### **Exceedance Chart**

S001\_BLH080004\_07112023\_113205: Exceedance Chart



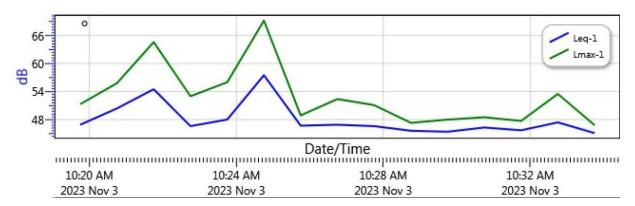
#### **Statistics Chart**

 ${\tt S001\_BLH080004\_07112023\_113205: Statistics\ Chart}$ 



# **Logged Data Chart**

S001\_BLH080004\_07112023\_113205: Logged Data Chart





# APPENDIX H TRIP GENERATION AND VMT SCREENING ANALYSIS





December 13, 2023

Ms. Betsy Lindsay ULTRASYSTEMS ENVIRONMENTAL 16431 Scientific Way Irvine, CA 92618

Subject: Fontana Civic Center Renovation Project <u>Revised</u> Trip Generation & Vehicle Miles Traveled (VMT) Screening Analysis, City of Fontana

Dear Ms. Lindsay:

#### <u>Introduction</u>

RK ENGINEERING GROUP, INC. (RK) is pleased to provide this Trip Generation and Vehicle Miles Traveled (VMT) Screening Analysis for the proposed Fontana Civic Center Renovation Project.

The purpose of this study is to utilize the *City of Fontana Traffic Impact Analysis (TIA) Guidelines For Vehicles Miles Traveled (VMT) and Level of Service Assessment*, dated October 2020, which establishes uniform analysis methodologies and thresholds of significance for determining LOS as well as VMT impacts under the California Environmental Quality Act (CEQA), to determine if the project will require a detailed level of service (LOS) analysis and/or a detailed VMT modeling analysis.

#### **Project Description**

The proposed Fontana Civic Center Renovation Project (hereinafter referred to as "project") is located at 8353 Sierra Avenue, 17001 & 17013 Upland Avenue, in the City of Fontana.

The existing Civic Center is comprised of four buildings (City Hall, Administration, Annex, and Police). The proposed Fontana Civic Center Renovation project consists of razing the existing 13,500 SF annex building and 31,500 square-foot (SF) City Hall, and constructing the following:

• <u>New Annex Building</u>: Two-story municipal building with the first floor providing a parking garage to accommodate 56 parking spaces and the second story to provide approximately 30,000 square feet of office space.

New City Hall Building: Two-story municipal building with the first floor providing a
parking garage to accommodate 65 parking spaces and the second story to provide
approximately 25,000 to 30,000 square feet of office space. Conservatively, this
traffic memo assumes the maximum floor area of 30,000 square feet. It should be
noted that the City Council Chambers will be access via the ground floor (i.e.
parking garage level) and will have a vaulted ceiling three stories in height.

The existing 15,000 SF administration building and 41,500 SF police building are proposed to remain.

The project includes a parking structure on the first floor of both buildings that can accommodate a total of 121 parking spaces (i.e., 56 spaces in the Annex Building and 65 spaces in the City Hall Building) along with a reconfiguration of the parking area to accommodate the new footprint of the two buildings. There will be minor landscaping improvements and may add/remove driveway approaches to work with proposed parking garage. Solar panel canopies are to remain in place.

Exhibit A shows the location map of the proposed project. Exhibit B shows the proposed site plan.

# **Project Trip Generation**

Trip generation represents the amount of traffic that is attracted and produced by a development.

Trip generation is typically estimated based on the trip generation rates from the latest Institute of Transportation Engineers (ITE) Trip Generation Manual. The latest and most recent version (11th Edition, 2021) of the ITE Manual has been utilized for this trip generation analysis. This publication provides a comprehensive evaluation of trip generation rates for a variety of land uses.

The proposed project primarily consists of razing the existing 31,500 square-foot (SF) City Hall and 13,500 SF annex buildings and constructing a new 30,000 SF City Hall building and a new 30,000 SF annex building. As such, the ITE Land Use Code 730: Government Office Building trip rates are the most appropriate for both the project and the existing land use



The top portion of Table 1 shows the project trip generation rates utilized based on the ITE Trip Generation Manual (11th Edition).

As shown in the middle portion of Table 1, the existing site currently generates approximately 1,017 daily trips with 150 trips in the AM peak hour and 77 trips in the PM peak hour. As also shown in middle portion of Table 1, the proposed project is forecast to generate approximately 1,356 daily trips with 200 trips in the AM peak hour and 102 trips in the PM peak hour. As shown at the bottom of Table 1, comparison of the trips generated by the existing site to the trips generated by the proposed Project shows that the proposed Project will generate 339 greater net daily trips, 50 greater net AM peak hour trips and 25 greater net PM peak hour trips.

Table 1
Project Trip Generation Rates & Forecast
Fontana Civic Center Renovation Project - Fontana, CA

Landling	ITE Code	0	11!4?	AM	Peak I	Hour	PM	Peak I	lour	D. II.
Land Use	ITE Code	Quantity	Units <sup>2</sup>	In	Out	Total	In	Out	Total	Daily
	ITE '	Trip Genera	tion Rat	:es¹						
Government Office Building	730		STU	75%	25%	3.34	25%	75%	1.71	22.59
	Existing S	ite Trip Ger	neration	Foreca	ast					
City Hall	730	31.500	TSF	79	26	105	14	40	54	712
East Annex Building	730	13.500	TSF	34	11	45	6	17	23	305
Existing	Site Trip Ger	neration Sub	total [A]	113	37	150	20	57	77	1,017
	Proposed Pr	oject Trip (	Seneratio	on For	ecast					
City Hall	730	30.000	TSF	75	25	100	13	38	51	678
East Annex Building	730	30.000	TSF	75	25	100	13	38	51	678
Proposed Pr	oject Trip Ge	neration Sub	total [B]	150	50	200	26	76	102	1,356
Total Net Tri	o Generatio	n Forecast [	B] - [A]	37	13	50	6	19	25	339

<sup>&</sup>lt;sup>1</sup> Source: ITE Trip Generation Manual (11th Edition, 2021).



<sup>&</sup>lt;sup>2</sup> TSF = Thousand Square Feet.

As specified in the City of Fontana Traffic Impact Analysis (TIA) Guidelines For Vehicles Miles Traveled (VMT) and Level of Service Assessment, dated October 2020, a detailed traffic impact analysis will be required if a project is forecast to generate 50 or more peak hour trips to any intersection. If a project is expected to generate less than 50 peak hour trips, a traffic analysis shall not be required, and a trip generation memorandum will be considered sufficient for traffic analysis purposes.

Review of the project trip generation indicates that the project is forecast to generate 50 greater net AM peak hour trips and 25 greater net PM peak hour trips. Although the project generates 1 greater trip than the City's threshold during the AM peak hour, this extra trip can be considered nominal. Furthermore, after the project traffic is assigned to the roadway network, no single project driveway and/or adjacent intersection is expected to generate 50 or greater trips during any peak hour. As such, the proposed project is not required to prepare a traffic impact analysis and is not expected to result in any significant adverse impacts on the operations of the roadway network and intersections.

#### **VMT Screening Assessment**

A key element of SB 743, signed in 2013, is the elimination of automobile delay and LOS as the sole basis for determining California Environmental Quality Act (CEQA) impacts. Pursuant to CEQA Guidelines, Section 15064.3, VMT is the most appropriate measure of transportation impacts.

The City of Fontana Traffic Impact Analysis (TIA) Guidelines For Vehicles Miles Traveled (VMT) and Level of Service Assessment, dated October 2020, provides recommendations in the form of thresholds of significance and methodology for identifying VMT-related impacts. The proposed project is subject to a VMT analysis and will adhere to the recommendations and practices described in the City's guidelines.

The City of Fontana has developed four types of screening criteria that can be applied to effectively screen projects from project-level assessment. The screening steps are identified below:

- Step 1: Transit Priority Area (TPA) Screening
- Step 2: Low VMT Area Screening
- Step 3: Low Project Type Screening
- Step 4: Project Net Daily Trips Less Than 500 ADT



#### Step 1: Transit Priority Area (TPA) Screening

Based on the City of Fontana Traffic Impact Analysis (TIA) Guidelines For Vehicles Miles Traveled (VMT) and Level of Service Assessment, dated October 2020, "Projects located within a TPA may be presumed to have a less than significant impact absent substantial evidence to the contrary." However, this presumption may not be appropriate if the project:

- 1. Has a Floor Area Ratio (FAR) of less than 0.75;
- 2. Includes more parking for than required by City requirements;
- 3. Is inconsistent with the applicable Sustainable Communities Strategy (as determined by the lead agency, with input from the Metropolitan Planning Organization); or
- 4. Replaces affordable residential units with a smaller number of moderate or high-income residential units.

A transit priority area is defined as a half mile area around an existing major transit stop or a high-quality transit corridor. A major transit stop refers to a site containing an existing rail transit station, a ferry terminal served by either a bus or rail transit service, or the intersection of two or more major bus routes with a frequency service interval of 15 minutes or less during the morning and afternoon peak commute periods. A high-quality transit corridor refers to a corridor with fixed route bus service intervals no longer than 15 minutes during peak commute hours.

It should be noted that the Fontana Metrolink Station is located approximately 0.5 miles from the project site. As such, the project is determined to be situated within a transit priority area.

Table 2 evaluates the appropriateness for utilization of the Transit Priority Screening Criteria.



Table 2
Step 1: Transit Priority Area Screening Check for Appropriateness

TPA Screening Criteria	Project's Eligibility	Satisfied?
Has a Floor Area Ratio (FAR) greater than or equal to 0.75	The proposed project is expected to have a FAR of <u>less</u> than 0.75.	No
Includes less than or equal to parking for use by residents, customers, or employees of the project than required by the City	the project is not expected to provide more parking than what the City Development Code mandates.	Yes
Is consistent with the applicable Sustainable Communities Strategy (SCS)	The proposed project is consistent with the City of Fontana General Plan land use designation and is expected to be consistent with the SCS.	Yes
Does not replace affordable residential units with a smaller number of moderate- or high-income residential units	The project is not replacing any existing affordable housing units.	Yes

As shown in Table 2, the proposed project has a FAR of less than 0.75. As such, it would not be appropriate to presume that the project has a less than significant impact on VMT based on the TPA screening criteria.

#### Step 2: Low VMT Area Screening

Per the City of Fontana Guidelines, residential and office projects located within a low VMT-generating area are presumed to have a less than significant impact absent substantial evidence to the contrary. To identify if the project is in a low VMT-generating area, the San Bernardino County Transportation Authority (SBCTA) online VMT screening tool was utilized to compare the appropriate baseline project TAZ VMT to the City's adopted threshold of significance of 28.4 VMT/service population (i.e., 15% below the baseline County of San Bernadino VMT per service population).

The results of the VMT screening analysis are summarized in Table 3. The SBCTA VMT Screening Tool Printouts are provided in Appendix A.



Table 3
VMT Screening Analysis<sup>1</sup>

Project TAZ	Baseline Year	VMT/Service Population
53729101	2023	33.1
City of Fontana VMT Threshold of Significance		28.4
Potentially Significant Impact? (Yes/No)		No

<sup>&</sup>lt;sup>1.</sup> San Bernadino Council Transportation Authority (SBCTA) VMT Screening Tool.

Based on the results of the SBCTA online VMT screening tool, the proposed project's TAZ VMT was calculated to be 33.1 VMT/service population. Because the project's TAZ VMT exceeds the City of Fontana VMT threshold of significance of 28.4 VMT/service population, the proposed project does not satisfy Step 2: Low VMT Area Screening Criteria.

#### **Step 3: Low Project Type Screening**

Accessed: December 2023.

The City of Fontana Traffic Impact Analysis (TIA) Guidelines For Vehicles Miles Traveled (VMT) and Level of Service Assessment, dated October 2020, specify that certain project types are eligible to screen from a project-level VMT assessment because they can be presumed to have a less than significant impact absent substantial evidence to the contrary as their uses are local serving in nature. These types of projects include:

- Local Serving Retail Less than 50,000 square feet
- Local-Serving K-12 schools
- Local parks
- Day Care Centers
- Local-serving gas stations
- Local-Serving banks
- Local-serving hotels (e.g., non-destination hotels)
- Student housing projects on or adjacent to college campuses
- Local-serving assembly uses (places of worship, community organizations)
- Community institutions (Public libraries, fire stations, local government)
- Local serving community colleges
- Affordable or supportive housing
- Assisted Living Facilities
- Senior Housing



Website: https://sbctagis.sanbag.ca.gov/gisportal/apps/webappviewer/index.html?id=3cd02c669e3442e79f732be92d26d320

Because the project is a community institution, the proposed project meets the screening criteria based on Step 3: Low Type Project Type Screening. As such, the project may be presumed to have a less than significant impact on VMT under CEQA and no further VMT analysis is required.

#### Step 4: Project Net Daily Trips Less Than 500 ADT

Based on the City of Fontana Traffic Impact Analysis (TIA) Guidelines For Vehicles Miles Traveled (VMT) and Level of Service Assessment, dated October 2020, "Projects that generate fewer than 500 average daily trips (ADT) would not cause a substantial increase in the total citywide or regional VMT and are therefore presumed to have a less than significant impact on VMT."

As shown in Table 1, based on the ITE trip generation rates, the proposed project is forecast to generate approximately 339 greater net daily trips. As a result, the proposed project is screened out based on Step 4: Project net daily trips less than 500 ADT screening and may be presumed to have a less than significant impact on VMT under CEQA. Therefore, no further VMT analysis is required.

#### Conclusions

RK Engineering Group, Inc. has completed this Trip Generation and Vehicle Miles Traveled (VMT) Screening Assessment for the proposed Fontana Civic Center Renovation Project.

As specified in the City of Fontana Traffic Impact Analysis (TIA) Guidelines For Vehicles Miles Traveled (VMT) and Level of Service Assessment, dated October 2020, a detailed traffic impact analysis will be required if a project is forecast to generate 50 or more peak hour trips to any intersection. If a project is expected to generate less than 50 peak hour trips, a traffic analysis shall not be required, and a trip generation memorandum will be considered sufficient for traffic analysis purposes. Review of the project trip generation indicates that the project is forecast to generate 50 greater net AM peak hour trips and 25 greater net PM peak hour trips. Although the project generates 1 greater trip than the City's threshold during the AM peak hour, this extra trip can be considered nominal. Furthermore, after the project traffic is assigned to the roadway network, no single project driveway and/or adjacent intersection is expected to generate 50 or greater trips during any peak hour. As such, the proposed project is not required to prepare a traffic impact analysis and is not expected to result in any significant adverse impacts on the operations of the roadway network and intersections.



Furthermore, consistent with the *City of Fontana Traffic Impact Analysis (TIA) Guidelines For Vehicles Miles Traveled (VMT) and Level of Service Assessment*, dated October 2020, the proposed project is screened out from a full VMT analysis based on Step 3: Low Project Type Screening and Step 4: Project Net Daily Trips less Than 500 ADT screening criteria and may be presumed to have a less than significant impact on VMT under CEQA.

RK Engineering Group, Inc. appreciates this opportunity to assist ULTRASYSTEMS ENVIRONMENTAL with this project. If you have any questions regarding this study, please do not hesitate to contact us at (949) 474-0809.

C 92866

EXP. 12/31/25

Sincerely,

RK ENGINEERING GROUP, INC.

Justin Tucker, P.E. Associate Principal Nhi Ly, E.I.T.

Engineer II

# **Exhibits**



# Legend:

=== = Project Site Boundary (City of Fontana Civic Center)





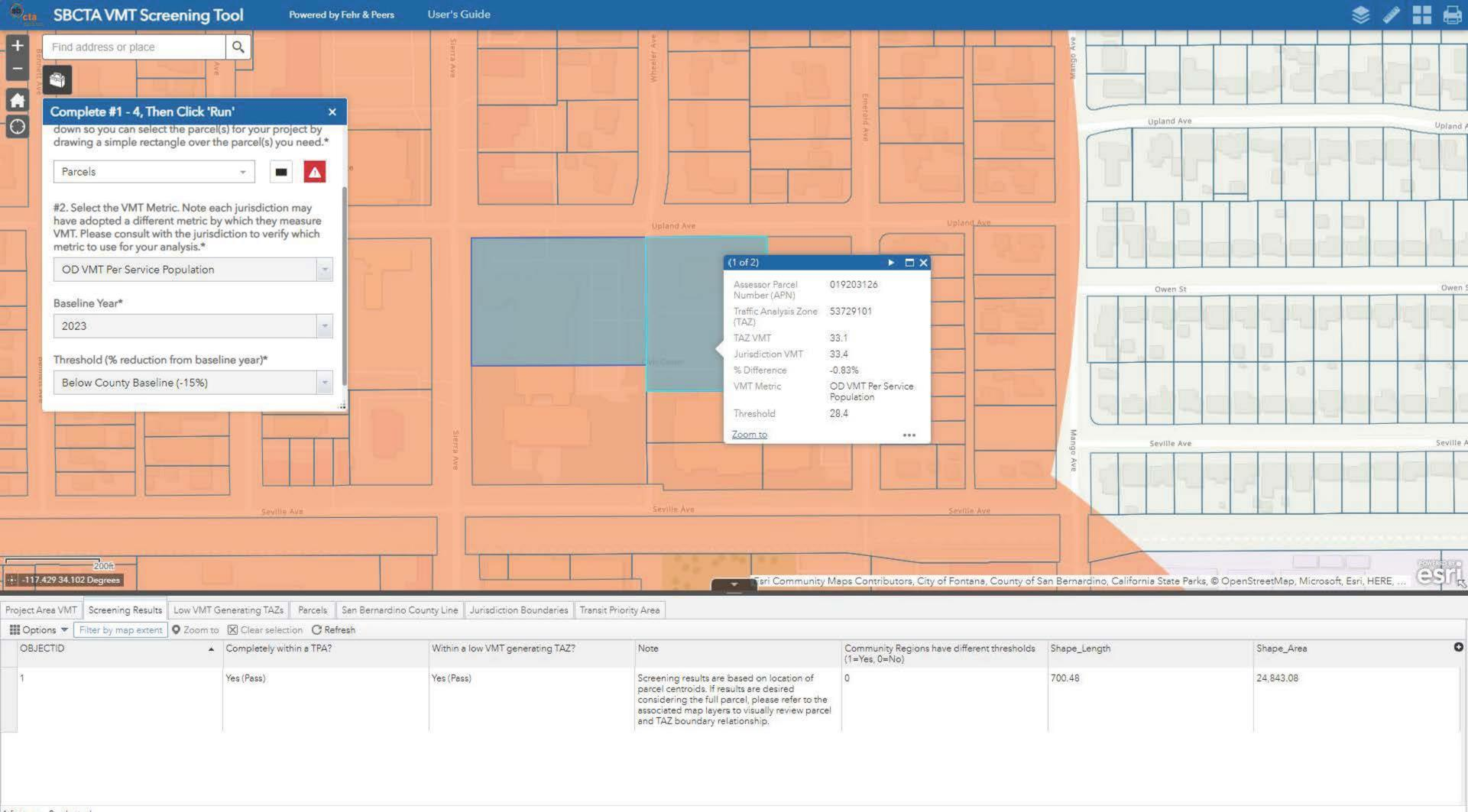


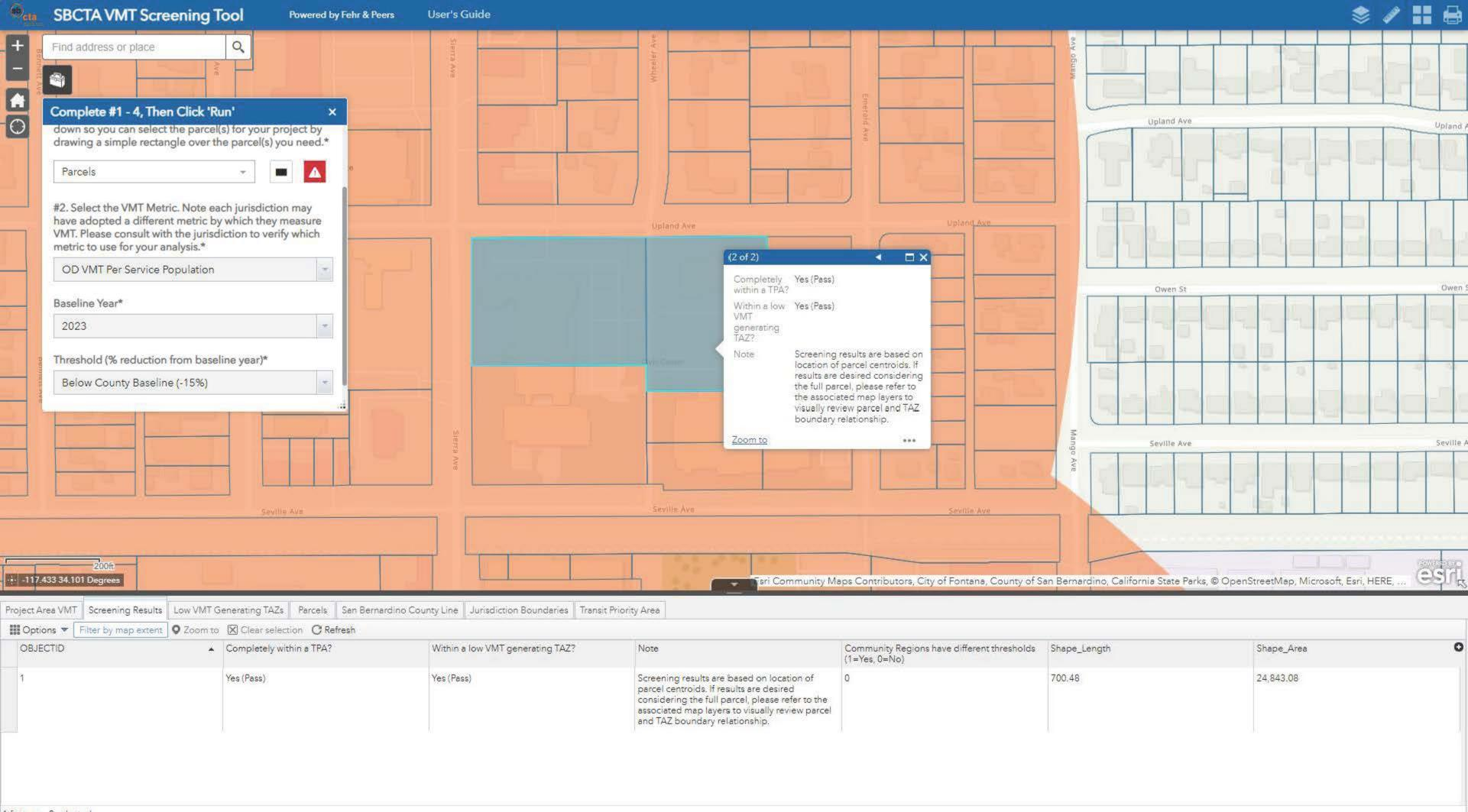


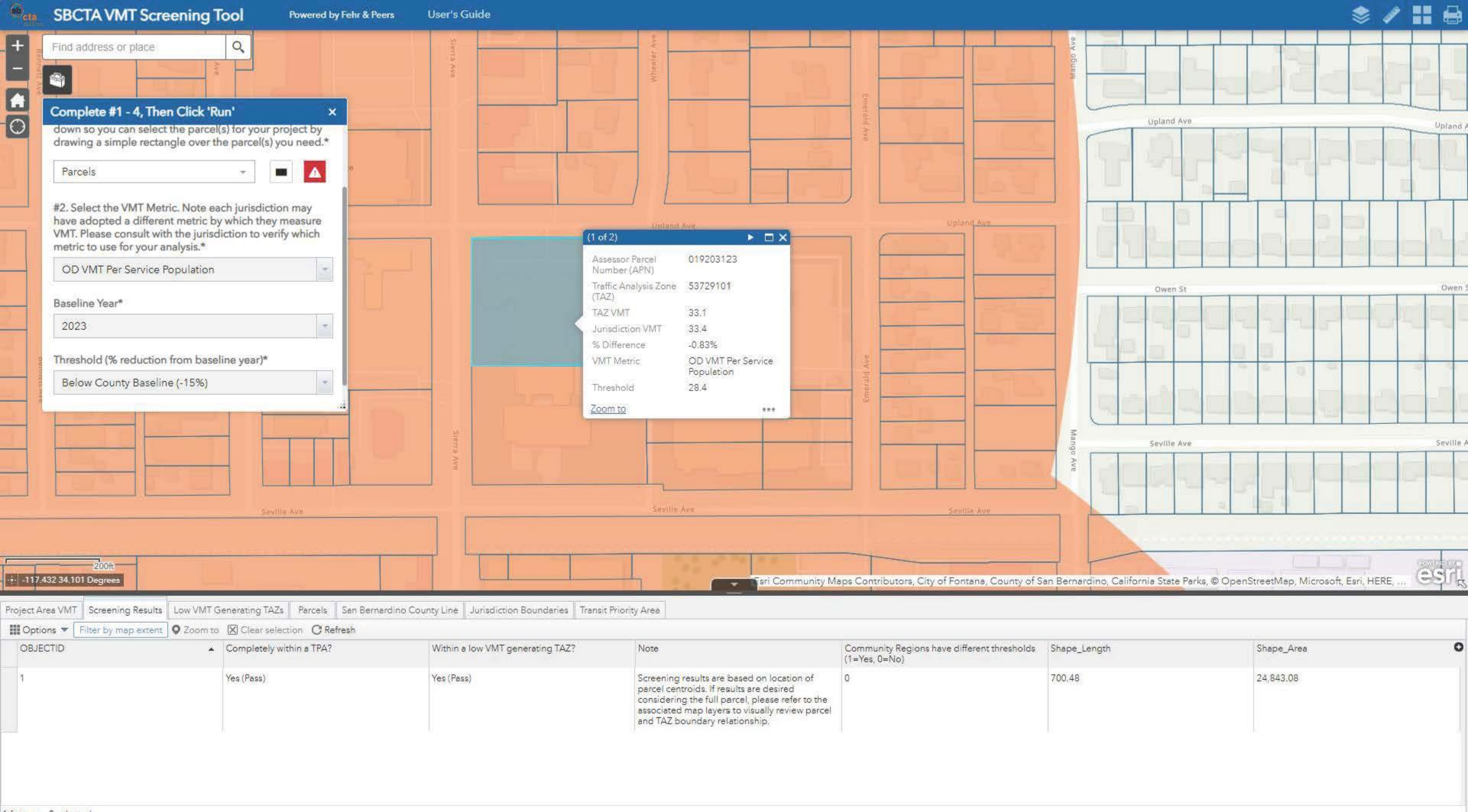
Appendices
Appendices

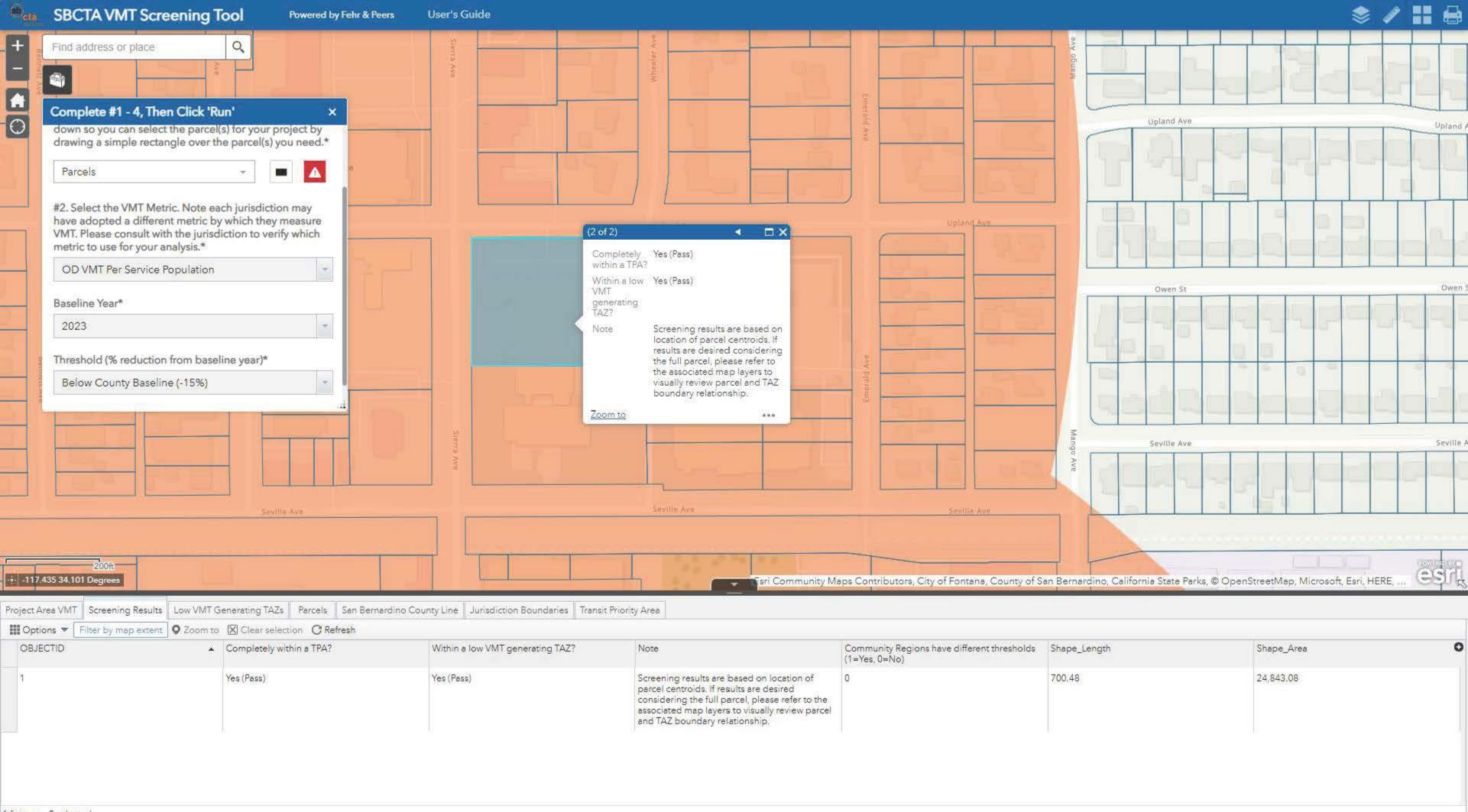
# Appendix A

SBCTA VMT Screening Tool Printouts









# APPENDIX I ORDINANCE NO. 1906



#### ORDINANCE NO. 1906

AN ORDINANCE OF THE CITY COUNCIL OF THE CITY OF FONTANA, CALIFORNIA, APPROVING MASTER CASE NO. 22-110 AND MUNICIPAL CODE AMENDMENT (MCA) NO. 22-007 AMENDING SECTIONS OF CHAPTERS 2, 25, 26, AND 30 TO ELIMINATE THE DEVELOPMENT ADVISORY BOARD (DAB); AMENDING CHAPTER 9 TO REVISE THE **DEFINITION OF "SENSITIVE RECEPTORS"; AMENDING** CHAPTER 30 TO EXEMPT THE CITY FROM CERTAIN REGULATIONS FOR CITY CONTROLLED, OR LEASED PROPERTIES OR FACILITIES; AMENDING CHAPTER 30 TO ALLOW DEVELOPMENT PROJECTS OVER TWO ACRES TO DEVELOP COMMON SPACE: ADDING ARTICLE XV TO CHAPTER 30 CREATING A NO NET LESS DENSITY BONUS/REPLACEMENT PROGRAM: AND AMENDING SECTION 30-489 AND TABLE NOS. 30-489 AND 30-453 TO RENAME COMMERCIAL CANNABIS TO CANNABIS RETAIL STORES REFERENCE SPECIAL REGULATIONS FOR SAME, AND MINOR CLARIFYING **MODIFICATIONS** MAKING TO CHAPTER 33 **RELATED** TO **PHASING** AND **AUTHORIZATION LETTERS FOR PERMIT APPLICATIONS.** 

# THE CITY COUNCIL OF THE CITY OF FONTANA, CALIFORNIA, DOES HEREBY ORDAIN AS FOLLOWS:

<u>Section 1.</u> City staff initiated Master Case No. 22-110 and Municipal Code Amendment No. 22-007 – Update to the Fontana Municipal Code for amendments to: Chapter 2, 25, 26, and 30 to remove the Development Advisory Board (DAB) process; Chapter 9 to revise the definition of sensitive receptors; Chapter 30 to modify park/open space requirements within the Form Based Code, add language for density bonus/replacement units to address Senate Bill 330, and provide exemptions for City initiated projects, amend Chapter 30 Section 30-489 and Table No. 30-489 and 30-453; and Chapter 33 to include minor text modification to the Cannabis Business regulations.

<u>Section 2.</u> On September 20, 2022, the Planning Commission received public testimony and evidence presented by the applicant, City staff, and other interested parties, at the Public Hearing held with respect hereto on Master Case No. 22-110 and Municipal Code Amendment No. 22-007 as it relates to a request to amendment to Chapter 2, 25, 26, and 30 to remove the Development Advisory Board (DAB) process; Chapter 9 to revise the definition of sensitive receptors; Chapter 30 to modify park/open space requirements within the Form Based Code, amend Section 30-489 and Table No. 30-489 and 30-453, add language for density bonus/replacement units to address Senate Bill 330, and provide exemptions for City initiated projects; and Chapter 33 to include minor text modification to the Cannabis Business regulations. During this hearing, the

Planning Commission approved Resolution PC No. 2022-040 to recommend approval to City Council of Municipal Code Amendment No. 22-007.

<u>Section 3.</u> On October 11, 2022, the City Council held a duly noticed public hearing for Municipal Code Amendment No. 22-007, received testimony, and the supporting documents in evidence, the City Council found that the Municipal Code Amendment is in conformance with the goals and policies of the General Plan to plan Fontana as a complete community, promote a diversified economy, and promote diverse economic and social opportunities for our citizens and those who wish to invest here.

<u>Section 4.</u> The City of Fontana City Council hereby makes the following findings for Municipal Code Amendment No. 22-007 accordance with Section 30-40 "Purpose" of the Fontana Zoning and Development Code:

Finding No. 1:

A Zoning and Development Code may be amended by changing the development standards (text) or zoning designation map boundaries of any zone whenever such an amendment is deemed necessary to protect or promote the public's health, safety or general welfare or when modification is viewed as appropriate in the context of generally accepted planning principles, surrounding land uses, and the General Plan.

Findings of Fact:

The city initiated the proposed Municipal Code Amendment (Master Case No. 22-110 and Municipal Code Amendment No. 22-007) to amend: Chapter 2, 25, 26, and 30 to remove the Development Advisory Board (DAB) process; Chapter 9 to revise the definition of sensitive receptors; Chapter 30 to modify park/open space requirements within the Form Based Code, amend Section 30-489 and Tables No. 30-489 and 30-453 to clarify cannabis business titles special and regulations. add language bonus/replacement units to address Senate Bill 330, and provide exemptions for City initiated projects; and Chapter 33 to include minor text modification to the Cannabis Business regulations. These amendments would provide clarity, eliminate inconsistencies, and streamline City processes, and will improve implementation of the Municipal Code which will be beneficial to the community to promote public welfare and furthers good planning principals.

Below are the Amendments to Chapters 2, 9, 25, 26, 30, and 33 of the Municipal Code.

<u>Section 5.</u> Chapter 2, Article VIII. – Boards, Commissions and Committees, Footnote 6 of the Code is hereby restated and amended as follows:

Footnotes:

--- (6) ---

Cross reference— Historic preservation commission, § 5-353 et seq.; fly abatement and appeals board, § 13-98; parks and community services commission, § 19-31 et seq.; planning commission, § 21-51 et seq.; development advisory board, § 30-1072.

<u>Section 6.</u> Amendments to Chapters 9 (Environmental Protection and Resource Extraction), Article V of the Municipal Code, as follows:

# Sec. 9-71. - Buffering and screening/adjacent uses.

- (a) For any warehouse building larger than 50,000 square feet in size, a tenfoot-wide landscaping buffer shall be required, measured from the property line of all adjacent sensitive receptors. For any warehouse building larger than 400,000 square feet in size, a 20-foot-wide landscaping buffer shall be required, measured from the property line of all adjacent sensitive receptors. The buffer area(s) shall include, at a minimum, a solid decorative wall(s) of at least ten feet in height, natural ground landscaping, and d solid screen buffering trees, as described below, unless there is an existing solid block wall. For any warehouse building equal to or less than 50,000 square feet in size, a solid decorative wall(s) of at least ten feet in height shall be required when adjacent to any sensitive receptors. Sensitive receptor shall be defined as schools, preschools, daycare centers, in-home daycares, health facilities such as hospitals, long term care facilities, retirement and nursing homes, community centers, places of worship, parks (excluding trails), prisons, dormitories, and any residence including; private homes, condominiums, apartments, and living quarters, where such residence is that are not located on a parcel with an existing industrial, commercial, or unpermitted or non-conforming use as determined by the Director of Planning.
- (b) Trees shall be used as part of the solid screen buffering treatment. Trees used for this purpose shall be evergreen, drought tolerant, minimum 36inch box, and shall be spaced at no greater than 40-feet on center. The property owner and any successors in interest shall maintain these trees for the duration of ownership, ensuring any unhealthy or dead trees are replaced timely as needed.
- (c) All landscaping shall be drought tolerant, and to the extent feasible, species with low biogenic emissions. Palm trees shall not be utilized.
- (d) All landscaping areas shall be properly irrigated for the life of the facility to allow for plants and trees to maintain growth
- (e) Trees shall be installed in automobile parking areas to provide at least 35 percent shade cover of parking areas within 15 years. Trees shall be planted that are capable of meeting this requirement.

- (f) Unless physically impossible, loading docks and truck entries shall be oriented away from abutting sensitive receptors. To the greatest extent feasible, loading docks, truck entries, and truck drive aisles shall be located away from nearby sensitive receptors. In making feasibility decisions, the city must comply with existing laws and regulations and balance public safety and the site development's potential impacts to nearby sensitive receptors. Therefore, loading docks, truck entries, and drive aisles may be located nearby sensitive receptors at the discretion of the planning director, but any such site design shall include measures designed to minimize overall impacts to nearby sensitive receptors.
- (g) For any warehouse building larger than 400,000 square feet in size, the building's loading docks shall be located a minimum of 300 feet away, measured from the property line of the sensitive receptor to the nearest dock door which does not exclusively serve electric trucks using a direct straight-line method.

<u>Section 7.</u> Amendments to the Municipal Code, Chapters 25 (Street, Sidewalks and other Public Ways), Article VII (Wireless Facilities in the Public Right-of-way) is hereby amended as followings:

# Sec. 25-252. Applications.

- (a) Preapplication (PAM) application and wireless facilities in the public right-of-way application are required for all new wireless facilities in the public right-of-way (collocation, small cell facility, and all other types of wireless facilities that are not modifications or eligible facilities requests). An applicant proposing to install a new wireless facility on either an existing or new pole/infrastructure shall submit a PAM in conjunction with an application for wireless facilities in the public right-of-way (collocation, small cell facility, and all other types of wireless facilities that are not considered modifications or eligible facilities requests) and any required supplemental information to the planning division, at 8353 Sierra Avenue, Fontana Ca. 92335. Pre-applications will be reviewed by the Planning Department.—at a development advisory board conference meeting to discuss the proposed facility, the requirements of this article, and any potential impacts of the proposed facility.
- (b) Wireless facilities in the public right-of-way application is required for modifications/replacement of existing wireless facilities in the public right-of-way (including eligible facilities requests). Applications to modify/replace existing wireless facilities on an existing pole/infrastructure in the public right-of-way and for projects qualifying as eligible facilities requests shall be filed with the engineering department, at 8353 Sierra Avenue, Fontana Ca. 92335. City staff will review the proposal along with the requirements of this article, and any potential impacts of the proposed facility.
- (c) Additional applicable permits. In addition to the applications mentioned in subsections 25-252(a) and 25-252(b) above, the applicant is required to file

applications for and obtain all applicable permits, such as, but not limited to, the following: Building permits, electrical permits, excavation permit and traffic control permit, landscaping plan check, certificate of appropriateness, and annual blanket permit for wireless facilities in the public right-of-way.

- (d) Fees. Application fee(s) shall be submitted with any applications.
- (e) Incompleteness. For personal wireless facilities and eligible facilities requests, applications will be processed, and notices of incompleteness provided, in conformity with state, local, and federal law. If such an application is incomplete, the city may notify the applicant in writing, and specifying the material omitted from the application.

(Ord. No. 1862, § 5(Exh. A), 1-26-21)

<u>Section 8.</u> Amendments to the Municipal Code, Chapter 26, Subdivisions, Article II. - Tract Maps - Division 1 is hereby restated and amended as follows:

#### Section 26-26. – Definitions.

"The following words, terms and phrases, when used in this article, shall have the meanings ascribed to them in this section, except where the context clearly indicates a different meaning:

Board of building commissioners means the five-member board appointed by the mayor with the approval of the city council which hears matters pertaining to buildings and structures relative to the Uniform Building Code.

Circulation master plan means the plan for streets and thoroughfares which has been adopted and approved by the city council, together with any approved revisions or modifications thereof.

City attorney means the city attorney, acting either directly or through properly authorized agents acting within the scope of the particular duties entrusted to them.

City engineer means the city engineer, acting either directly or through properly authorized agents acting within the scope of the particular duties entrusted to them.

County means the County of San Bernardino, and when used to modify an officer, office or department shall mean that officer, office or department of the county and shall include properly authorized agents of that officer, office or department acting within the scope of the particular duties entrusted to them.

Development advisory board means a board composed of various city departments, county agencies and other autonomous agencies which reviews projects for consistency with adopted codes and standards and makes recommendations to the planning commission."

General plan means the general plan of the city providing goals, objectives and policies for the long-term orderly development of the city.

Notice of official filing means a written notice issued by the planning department indicating that a project has received environmental clearance and is now considered as officially filed providing that all submittal requirements have been met.

Owner means the person having sufficient proprietary interest in the land to be subdivided to commence and maintain proceedings to subdivide the land under this article.

*Public improvements* includes streets, roads, highways, freeways, bridges, overcrossings, street interchanges, flood control or storm drain facilities, sewer facilities, water facilities, lighting facilities and traffic controls, including traffic control devices and traffic control signals.

Specific plan means a detailed plan which reviews economic, environmental and design impacts of development within a specific area and sets forth goals, objectives, policies and regulations for the development of that specific area.

Subdivider means any person commencing proceedings under this article to effect a subdivision of land under this article for himself or for another.

Subdivision means the division, by any subdivider, of any unit of improved or unimproved land, or any portion thereof, shown on the latest equalized county assessment roll as a unit or as contiguous units, for the purpose of sale, lease or financing, whether immediate or future, except for leases of agricultural land for agricultural purposes. Property shall be considered as contiguous units even if it is separated by roads, streets, utility easements or railroad rights-of-way. The word "subdivision" includes a condominium project as defined in Civil Code § 1350, a community apartment project as defined in Business and Professions Code § 11004, or the conversion of five or more existing dwelling units to a stock cooperative as defined in Business and Professions Code § 11003.2.

Vesting tentative tract or parcel map means a tentative tract or parcel map which, if approved, allows development in substantial compliance with the ordinances, policies and standards in effect at the time a notice of official filing is issued by the planning department in conformance with the state Subdivision Act.

<u>Section 9.</u> Amendments to the Municipal Code, Chapter 26, Article II – Tract Maps - Division 2. – Tentative Tract Map Requirements, Section 26-52 – Application is hereby restated and amended as follows:

# Sec. 26-52. - Application.

- (a) All subdividers requesting approval of tentative tract maps shall file with the planning department a tentative tract map application in form, format and content as established by ordinance and resolution of the city council. The application shall be subject to the provisions of chapter 30, article XVI.
- (b) At least one copy of the map shall be forwarded to each of the following agencies and departments, which shall have 21 calendar days after receipt thereof to comment or make recommendations with respect to the subdivision:
- (1) Each government agency entitled by law to review and recommend thereon.
- (2) The district engineer of the division of highways of the state, as provided by Business and Professions Code § 11528.1.
- (3) The affected school districts which are not members of the development advisory board.
  - (4) Publicly and privately owned utilities serving the area.
- (c) At least one copy of the map shall be forwarded to each of the following entities members of the development advisory board:
  - (1) The building and safety department.
  - (2) The Central Valley Fire District.
  - (3) The Fontana Unified School District.
  - (4) The parks and recreation department.
  - (5) The police department.
  - (6) The public works and engineering department.

The development advisory board shall review the map and forward a recommendation with appropriate conditions to the planning commission within the processing time limits prescribed by section 30-1365.

<u>Section 10.</u> Amendments to the Municipal Code, Chapter 30, Zoning and Development Code, Article I. – Provisions and Definitions is hereby restated and amended as follows:

# Sec. 30-1. Purpose.

This article establishes official land use zoning regulations and design guidelines. The zoning districts and regulations set forth in this article are consistent with the goals and policies of the general plan and are designed to:

- (1) Encourage the most appropriate use of land and ensure compatibility between uses:
- (2) Provide open space for light, air, and the preservation of resources;
- (3) Facilitate the timely provision of adequate infrastructure and community facilities;
- (4) Promote excellent architectural design; and
- (5) Promote health, safety, and general welfare of the residents and visitors of the City.

# Sec. 30-2. Minimum requirements.

The interpretation and application of the provisions of this article shall be the minimum requirements for the promotion of public health, safety, and welfare. It is not the intent of this article to limit standards to minimums.

# Sec. 30-3. Greater or conflicting provisions.

Where any provision of this article imposes more stringent requirements, regulations, restrictions, or limitations than are imposed or required by any other provisions of the Municipal Code, law, ordinance, restrictive covenant, or easement, this article shall govern.

# Sec. 30-3.1 Public Projects.

Notwithstanding any other lawful exemptions to zoning regulations, the provisions of this title, shall not apply to any development standards or entitlement processes any buildings, improvements, lots, or premises, owned, leased, operated or controlled by the City or any City Project for public purpose by the City of Fontana. Such projects would still require discretionary review by the City.

<u>Section 11.</u> Amendments to the Municipal Code, Chapter 30, Article II. - Division 4. - Hearing Bodies and Notification is hereby restated and amended as follows:

# Section 30-22. – Hearing bodies.

The following three hearing bodies shall make decisions on the various procedures provided for in this Development Code. All hearing bodies shall be responsible for the hearings indicated in Table No. 30-22.

Decisions of any "reviewing body" may be appealed to the City Council, except where State law limits such appeal to the City Engineer. If the Planning Commission is listed above as the "appeal body," the Commission must first review an appeal before it may be forwarded to the City Council for consideration.

DAB—Development Advisory Board—Recommending body

DCD—Director of Community Development—Approval body

PC—Planning Commission—Approval body

CC—City Council—Approval body

PR—Parks, Community, and Human Services Commission—Recommending body

X- Indicates the reviewing and/or the approval body

a—Indicates that the reviewing body is to provide a recommendation to the City Council

b—Indicates that the reviewing body is to provide a recommendation to the Planning Commission

Table No. 30-22									
	Reviewing Bodies					Appeal Body			
Project Type	DAB	DCD	PR	PC	СС	РС	СС		
Administrative Site Plan, Amendment	X	X				X			
Administrative Site Plan, Major	×	X				Х			
Administrative Site Plan, Minor	×	Х				Х			
Administrative Site Plan, Modification	×	X				X			

Area Plan	X		Xa	X		
Certificate of Appropriateness				X		
Conditional Use Permit	×		X			X
Conditional Use Permit Amendment	X		X			X
Conditional Use Permit Modification	X		X			X
Density Bonus	X		Xa	X		
Design Review	X		X			Х
Design Review, Amendment	×		Х			Х
Design Review, Modification	×		X			X
Design Review, Signs		X			Х	
Director's Determination		X			Х	
Development Agreements			Xa	Х		
Development Agreements, Amendment			Xa	Х		
General Plan Amendments	X		Xa	X		
Home Occupation Permit		X			Х	

Lot Line Adjustment		X				Х	
,		X				X	
Minor Use Permit	X	^				^	
Minor Use Permit, Amendment	X	X				X	
Minor Use Permit, Modification	X	Х				X	
Parcel Maps, Tentative	X	X				X	
Parcel Maps, Final		X				X	
Park Review	X		Xb	Х			Х
Specific Plan, Amendment	X			Xa	Х		
Temporary Use		Х		Х			
Tract Maps, Tentative	X			Х	Х		
Tract Maps, Final					Х		
Variances	X			Х	Х		
Variances, Administrative	X	X				X	
Time Extension, Parcel Map						Х	
Time Extension, Tract Map				X			Х
Time Extension, Projects	X	X				Х	

	X		Xa	Χ	
Development Code and Zoning District					
Map, Amendment					

<u>Section 12.</u> Amendments to the Municipal Code, Chapter 30, Article II. Division 4. – Hearing Bodies and Notification is hereby restated and amended as follows:

# Section 30-24. – Posting.

- (a) City initiated projects. If a notice of public hearing for a City initiated general plan amendment, specific plan, zone change, design review, and tentative tract or any other application affecting a specific property or properties exceeding 20 acres and/or would result in the mailing or delivering of more than 1,000 notices, the notice of public hearing shall also either be:
- (1) Published in at least one newspaper of general circulation in the City no less than one time and no less than ten days prior to the date of the hearing; or
- (2) Posted at least ten days prior to the hearing in at least three public places in the City, including one public place in the area directly affected by the proceeding.
- (b) Applicant initiated projects. Notice of public hearing for applicant-initiated projects affecting a specific property shall also be made by a posting on the site (by the applicant) in a conspicuous location no longer than ten days after the initial Development Advisory Board (DAB) review.
  - (1) A four-foot by eight-foot sign or signs shall be required to be posted at the project site. Daycare notification may be a two by two banner visible from the right-of-way. The purpose of the sign notice requirement is to notify the community and the neighbors in the affected area early in the review process, allowing the applicant and the City the benefit of citizens' comments during the initial stage of project review. A cash deposit to the City is required to ensure compliance with the notification requirements including removal of the notification sign. The project application shall not be deemed complete until the large sign is installed.
  - (2) Sign criteria. In order to implement the signs as an effective form of public notification, the following rules and standards shall apply.
    - a. Sign size and specification. All sign(s) shall be four feet by eight feet in size and be constructed to the specifications determined by the Planning Division. The specific project

information text on the sign shall be provided by the Planning Division.

- b. Location and installation standards. All sign(s) shall be installed according to the specifications determined by the Planning Division. The signs shall be posted on each street frontage. Additional signs may be required as determined by the Planning Division.
- c. Sign removal and maintenance. All sign(s) shall be maintained and remain in place until the final decision on the application has been made or the application has been withdrawn. All sign(s) shall be removed by the applicant after 15 days of the final decision or date of withdrawal. Failure to remove the sign(s) within the prescribed period may result in forfeiture of the cash deposit.

Section 13. Amendments to the Municipal Code, Chapter 30, Article II. Division 6 – General Plan Amendment is hereby restated and amended as follows:

# Section 30-33 – Pre-application meeting.

Prior to the filing of an application for a general plan amendment, the applicant or the applicant's representative shall apply for a pre-application review by City staff. meeting application. The pre-application meeting is presented to the Development Advisory Board for recommendation for the project. The Staff recommendations should be incorporated into the project prior to filing the formal application.

<u>Section 14.</u> Amendments to the Municipal Code, Chapter 30, Article II. – Administrative Procedures - Division 4. – Hearing Bodies and Notification, Section 30-35 "Development Advisory Board (DAB) review is hereby deleted and amended to read as follows:

#### Section 30-35 – Reserved.

<u>Section 15.</u> Amendments to the Municipal Code, Chapter 30, Article II. Division 8. - Area Plan and Area Plan Amendment, Subdivision I. Area Plan is hereby restated, amended, and renumbered as follows:

#### Sec. 30-49. - Submission requirements.

A proposal for an area plan shall be processed upon the application of the property owner(s), subject to the following provisions:

(1) Submission of a preliminary application and area plan for review by the Development Advisory Board.

- (1) Submission of a formal area plan and related material as required on the application form for review and recommendation by the Planning Commission and final decision by the City Council.
- (2) Submission of a conditional use permit and design review applications.

<u>Section 16.</u> Amendments to the Municipal Code, Chapter 30, Article II. Division 8. - Area Plan and Area Plan Amendment, Subdivision I. – Area Plan, Section 30-51 is hereby deleted in entirety and amended to read as follows:

# Section 30-51. – Pre-application meeting for area plan.

Prior to the filing of an application for an area plan, the applicant or the applicant's representative shall hold apply for a pre-application review by City staff. meeting application. The pre-application meeting is presented to the Development Advisory Board for recommendation for the project. The recommendation should be incorporated into the project prior to filing the formal application.

<u>Section 17.</u> Amendments to the Municipal Code, Chapter 30, Article II. – Division 8. - Area Plan and Area Plan Amendment, Subdivision I. – Area, Section 30-54 "Development Advisory Board (DAB) Review" is hereby deleted and amended to read as follows:

#### Section 30-54 – Reserved.

<u>Section 18.</u> Amendments to the Municipal Code, Chapter 30, Article II. Division 8. - Area Plan and Area Plan Amendment, Subdivision II. – Area Plan Amendments, Section 30-60 – Pre-application meeting for area plan is hereby restated and amended as follows:

# Section 30-60 – Pre-application meeting for area plan.

- (a) Prior to the filing of an application for an area plan amendment, the applicant or the applicant's representative shall apply for a pre-application review by City staff. meeting application. The pre-application meeting is presented to the Development Advisory Board for recommendation for the project. The recommendation should be incorporated into the project prior to filing the formal application.
- (b) Following the preliminary consultation of the applicant and City staff, The Director of Community Development Planning will determine when the conceptual project will be submitted to the Planning Commission for a workshop. The presentation to the Planning Commission shall be an informal presentation for informative purposes only and is only intended to obtain Planning Commission comments on the proposed project. The

applicant shall not receive any rights or entitlements pursuant to this informal review procedure and the Planning Commission shall not be bound by their comments. The Planning Commission or City Council may request changes to the project when it is formally presented for their consideration even if those changes differ from the Planning Commission comments and requests made during the informal review procedure.

<u>Section 19.</u> Amendments to the Municipal Code, Chapter 30, Article II. – Administrative Procedures – Division 8. - Area Plan and Area Plan Amendment, Subdivision II. – Area Plan Amendments, Section 30-62 – Development Advisory Board (DAB) is hereby deleted and amended to read as follows:

#### Section 30-62 – Reserved.

<u>Section 20.</u> Amendments to the Municipal Code, Chapter 30, Article II. Division 9. – Specific Plan Amendment, Section 30-68. – Pre-application meeting is hereby restated and amended as follows:

# Sec. 30-68. - Pre-application meeting.

Prior to the filing of an application for an amendment to a specific plan, the applicant or the applicant's representative shall apply for a pre-application review by City staff. meeting application. The pre-application meeting is presented to the Development Advisory Board for recommendation for the project. The recommendation should be incorporated into the project prior to filing the formal application.

<u>Section 21.</u> Amendments to the Municipal Code, Chapter 30, Article II. Division 9. – Specific Plan Amendment, Section 30-70. – Development Advisory Board (DAB) review is hereby deleted and amended to read as follows:

# Sec. 30-70. – Reserved.

<u>Section 22.</u> Amendments to the Municipal Code, Chapter 30, Article II, Division 10. – Administrative Site Plan, Major, Minor, Amendment, and Modification, Subdivision I. – Administrative Site Plan – Major, Section 30-76 – Authority is hereby restated and amended as follows:

# Sec. 30-76. - Authority.

The Director of Community Development Planning or designee is authorized to approve or deny administrative site plan, major, minor, modifications and amendment review applications, upon review of the Development Advisory Board comments, and to impose reasonable conditions upon such approval. Conditions may include, but shall not be

limited to, requirements for special yards, open spaces, buffers, fences, walls, and screening; requirements for installation and maintenance of landscaping and erosion control measures; requirements for street improvements and dedications, regulation of vehicular ingress, egress, and traffic circulation; regulation of signs; regulation of hours or other characteristics of operation; requirements for maintenance of landscaping and other improvements; establishment of development schedules or time limits for performance or completion.

<u>Section 23.</u> Amendments to the Municipal Code, Chapter 30, Article II. Division 10. – Administrative Site Plan, Major, Minor, Amendment, and Modification, Subdivision I. – Administrative Site Plan – Major, Section 30-78 is hereby restated and amended to read as follows:

# Sec. 30-78. – Pre-application meeting.

Prior to the filing of an application for an administrative site plan, major, the applicant or the applicant's representative shall apply for a pre-application review by City staff. meeting application. The pre-application meeting is presented to the Development Advisory Board for recommendation for the project. The recommendation should be incorporated into the project prior to filing the formal application.

<u>Section 24.</u> Amendments to the Municipal Code, Chapter 30, Article II. Division 10. – Administrative Site Plan, Major, Minor, Amendment, and Modification, Subdivision II. – Administrative Site Plan – Minor, Section 30-88. – Pre-application meeting is hereby restated and amended as follows:

# Sec. 30-88. - Pre-application meeting.

Prior to the filing of an application for an administrative site plan, minor, the applicant or the applicant's representative shall apply for a pre-application review by City staff. meeting application. The pre-application meeting is presented to the Development Advisory Board for recommendation for the project. The recommendation should be incorporated into the project prior to filing the formal application.

<u>Section 25.</u> Amendments to the Municipal Code, Chapter 30, Article II. Division 10. – Administrative Site Plan, Major, Minor, Amendment, and Modification, Subdivision II. – Administrative Site Plan – Minor, Section 30-90. – Development Advisory Board (DAB) review is hereby deleted and amended to read as follows:

#### Sec. 30-90. – Reserved.

<u>Section 26.</u> Amendments to the Municipal Code, Chapter 30, Article II. Division 10. – Administrative Site Plan, Major, Minor, Amendment, and Modification, Subdivision III. – Administrative Site Plan – Amendment, Section 30-97 is hereby restated and amended as follows:

# Sec. 30-97. - Authority.

The Director of Community Development Planning or designee is authorized to approve or deny administrative site plan, amendment review applications, upon review of the Development Advisory Board comments, and to impose reasonable conditions upon such approval. Conditions may include, but shall not be limited to, requirements for special yards, open spaces, buffers, fences, walls, and screening; requirements for installation and maintenance of landscaping and erosion control measures; requirements for street improvements and dedications, regulation of vehicular ingress, egress, and traffic circulation; regulation of signs; regulation of hours or other characteristics of operation; requirements for maintenance of landscaping and other improvements; establishment of development schedules or time limits for performance or completion."

<u>Section 27.</u> Amendments to the Municipal Code, Chapter 30, Article II. Division 10, Subdivision III. Administrative Site Plan Amendment, Section 30-98 "Pre-application meeting" is hereby restated and amended as follows:

# Sec. 30-98. - Pre-application meeting.

Prior to the filing of an application for an administrative site plan, amendment, the applicant or the applicant's representative shall apply for a pre-application review by City staff. meeting application. The pre-application meeting is presented to the Development Advisory Board for recommendation for the project. The recommendation should be incorporated into the project prior to filing the formal application. Projects determined minor in nature may be waived of this process by the Director of Community Development.

<u>Section 28.</u> Amendments to the Municipal Code, Chapter 30, Article II. Division 10. Subdivision III., Administrative Site Plan Amendment, 30-100. – "Development Advisory Board (DAB) review" is hereby deleted and amended to read as follows:

#### Sec. 30-100 – Reserved.

<u>Section 29.</u> Amendments to the Municipal Code, Chapter 30, Article II. Division 10. Subdivision IV., Administrative Site Plan Modification, Section 30-107 "Authority", is hereby restated and amended as follows

# Sec. 30-107. - Authority.

The Director of Community Development Planning or designee is authorized to approve or deny administrative site plan, modification review applications, upon review of the Development Advisory Board comments, and to impose reasonable conditions upon such approval. Conditions may include, but shall not be limited to, requirements for special yards, open spaces, buffers, fences, walls, and screening; requirements for installation

and maintenance of landscaping and erosion control measures; requirements for street improvements and dedications, regulation of vehicular ingress, egress, and traffic circulation; regulation of signs; regulation of hours or other characteristics of operation; requirements for maintenance of landscaping and other improvements; establishment of development schedules or time limits for performance or completion."

<u>Section 30.</u> Amendments to the Municipal Code, Chapter 30, Article II. Division 10. Subdivision IV. Administrative Site Plan Modification, Section 30-108 "Pre-application meeting" is hereby restated and amended as follows:

# Sec. 30-108. - Pre-application meeting.

Prior to the filing of an application for an administrative site plan, modification, the applicant or the applicant's representative shall apply for a pre-application review by City staff. meeting application. The pre-application meeting is presented to the Development Advisory Board for recommendation for the project. The recommendation should be incorporated into the project prior to filing the formal application. Projects determined minor in nature may be waived of this process by the Director of Community Development.

<u>Section 31.</u> Amendments to the Municipal Code, Chapter 30, Article II. Division 10. Subdivision IV. Administrative Site Plan Modification, Section 30-110. "Development Advisory Board (DAB) review" is hereby deleted and amended to read as follows:

# Sec. 30-110 - Reserved.

<u>Section 32.</u> Amendments to the Municipal Code, Chapter 30, Article II. Division 11. – Design, Review, Amendment, and Modification, Subdivision I. Design Review, Section 30-117 – Pre-application meeting is hereby restated and amended as follows:

# Sec. 30-117. - Pre-application meeting.

Prior to the filing of an application for a design review, the applicant or the applicant's representative shall apply for a pre-application review by City staff. meeting application. The pre-application meeting is presented to the Development Advisory Board for recommendation for the project. The recommendation should be incorporated into the project prior to filing the formal application.

<u>Section 33.</u> Amendments to the Municipal Code, Chapter 30, Article II. Division 11, Subdivision I. Design Review, Section 30-119. "Development Advisory Board (DAB) review" is hereby deleted and amended to read as follows:

#### Sec. 30-119 – Reserved.

<u>Section 34.</u> Amendments to the Municipal Code, Chapter 30, Article II. Division 11, Subdivision II. Design Review Amendment, Section 30-126 is hereby restated and amended as follows:

# Sec. 30-126. - Pre-application meeting.

Prior to the filing of an application for a design review, amendment, the applicant or the applicant's representative shall apply for a pre-application review by City staff. meeting application. The pre-application meeting is presented to the Development Advisory Board for recommendation for the project. The recommendation should be incorporated into the project prior to filing the formal application.

<u>Section 35.</u> Amendments to the Municipal Code, Chapter 30, Article II. Division 11. Subdivision II. Design Review Amendment, Pre-application meeting Section 30-128, "Development Advisory Board (DAB) review" is hereby deleted and amended to read as follows:

#### Sec. 30-128 - Reserved.

<u>Section 36.</u> Amendments to the Municipal Code, Chapter 30, Article II. – Division 11. Subdivision II. – Design Review - Modification, Section 30-137. "Pre-application meeting" is hereby restated and amended as follows:

# Sec. 30-137. - Pre-application meeting.

Prior to the filing of an application for a design review, modification, the applicant or the applicant's representative shall apply for pre-application review by City staff. meeting application. The pre-application meeting is presented to the Development Advisory Board for recommendation for the project. The recommendation should be incorporated into the project prior to filing the formal application. Projects determined minor in nature may be waived of this process by the Director of Community Development.

<u>Section 37.</u> Amendments to the Municipal Code, Chapter 30, Article II. – Division 11. Subdivision II. – Design Review - Modification, 30-139. – "Development Advisory Board (DAB)" review are hereby deleted in their entirety is hereby deleted and amended to read as follows:

#### Sec. 30-139 – Reserved.

<u>Section 38.</u> Amendments to the Municipal Code, Chapter 30, Article II. Division 12. – Conditional Use Permit, Amendment, and Modification, Subdivision I. – Conditional Use Permit, Section 30-146 is hereby restated and amended as follows:

# Sec. 30-146. - Authority.

The Planning Commission is authorized to approve or deny applications for conditional use permit, upon review of the Development Advisory Board comments, and to impose conditions upon such approval.

<u>Section 39.</u> Amendments to the Municipal Code, Chapter 30, Article II. Division 12. Subdivision I. Conditional Use Permit, Section 30-147. "Pre-application meeting" is hereby restated and amended as follows:

# Sec. 30-147. - Pre-application meeting.

Prior to the filing of an application for a conditional use permit, the applicant or the applicant's representative shall apply for a pre-application review by City staff. meeting application. The pre-application meeting is presented to the Development Advisory Board for recommendation for the project. The recommendation should be incorporated into the project prior to filing the formal application. Projects determined minor in nature may be waived of this process by the Director of Community Development.

<u>Section 40.</u> Amendments to the Municipal Code, Chapter 30, Article II. Division 12. Subdivision I. – Conditional Use Permit, Section 30-149. "Development Advisory Board (DAB) review" is hereby deleted and amended to read as follows:

#### Sec. 30-149 - Reserved.

<u>Section 41.</u> Amendments to the Municipal Code, Chapter 30, Article II. Division 12, Subdivision II. Conditional Use Permit - Amendment, Section 30-157 "Pre-application meeting" is hereby restated and amended as follows:

# Sec. 30-157 – Pre-application meeting.

Prior to the filing of an application for a conditional use permit amendment, the applicant or the applicant's representative shall apply for a pre-application review by City staff. meeting application. The pre-application meeting is presented to the Development Advisory Board for recommendation for the project. The Staff recommendations should be incorporated into the project prior to filing the formal application. Projects determined minor in nature may be waived of this process by the Director of Community Development Planning.

<u>Section 42.</u> Amendments to the Municipal Code, Chapter 30, Article II, Division 12, Subdivision II. Conditional Use Permit Amendment, Section 30-159, "Development Advisory Board (DAB) review" is hereby deleted and amended to read as follows:

#### Sec. 30-159 – Reserved.

<u>Section 43.</u> Amendments to the Municipal Code, Chapter 30, Article II, Division 12, Subdivision III, Conditional Use Permit Modification, Section 30-166 "Pre-application meeting" is hereby restated and amended as follows:

# Sec. 30-166 – Pre-application meeting.

Prior to the filing of an application for a conditional use permit modification, the applicant or the applicant's representative shall apply for a pre-application review by City staff. meeting application. The pre-application meeting is presented to the Development Advisory Board for recommendation for the project. The recommendation should be incorporated into the project prior to filing the formal application. Projects determined minor in nature may be waived of this process by the Director of Community Development.

<u>Section 44.</u> Amendments to the Municipal Code, Chapter 30, Article II, Division 12, Conditional Use Permit, Amendment, and Modification, Subdivision III, Conditional Use Permit, Section 30--168. "Development Advisory Board (DAB) review" is hereby deleted and amended to read as follows:

#### Sec. 30-168 - Reserved.

<u>Section 45.</u> Amendments to the Municipal Code, Chapter 30, Article II, Division 13, Minor Use Permit, Section 30-175. "Pre-application meeting" is hereby restated and amended as follows:

# Sec. 30-175 – Pre-application meeting.

Prior to the filing of an application for a minor use permit, the applicant or the applicant's representative shall hold apply for a pre-application conference with the Development Advisory Board review by City staff. Projects determined minor in nature may be waived of this process by the Director of Community Development.

<u>Section 46.</u> Amendments to the Municipal Code, Chapter 30, Article II, Division 13 Minor Use Permit, Section 30-177, "Development Advisory Board (DAB) review" is hereby deleted and amended to read as follows:

# Sec. 30-177 - Reserved.

<u>Section 47.</u> Amendments to the Municipal Code, Chapter 30, Article II, Division 13, Subdivision II, Minor Use Permits Amendment, Section 30-186 "Pre-application meeting" is hereby restated and amended as follows:

# Sec. 30-186 – Pre-application meeting.

Prior to the filing of an application for a minor use permit amendment, the applicant or the applicant's representative shall hold apply for a preapplication conference with the Development Advisory Board review by City staff. Projects determined minor in nature may be waived of this process by the Director of Community Development.

<u>Section 48.</u> Amendments to the Municipal Code, Chapter 30, Article II, Division 13, Subdivision II, Minor Use Permits Amendment, Section 30-188 "Development Advisory Board (DAB) review" is hereby deleted and amended to read as follows:

#### Sec. 30-188 - Reserved.

<u>Section 49.</u> Amendments to the Municipal Code, Chapter 30, Article II. Division 13. – Minor Use Permits, Amendment, and Modification, Subdivision III. – Minor Use Permits Modification, Section 30-194 "Pre-application meeting" is hereby restated and amended as follows:

# Sec. 30-194. - Pre-application meeting.

Prior to the filing of an application for a minor use permit modification, the applicant or the applicant's representative shall—hold apply for a preapplication conference with the Development Advisory Board review by City staff. Projects determined minor in nature may be waived of this process by the Director of Community Development.

<u>Section 50.</u> Amendments to the Municipal Code, Chapter 30, Article II, Division 13, Subdivision III. Minor Use Permits Modification, Section 30-196 "Development Advisory Board (DAB) review" is hereby deleted and amended to read as follows:

#### Sec. 30-196 – Reserved.

<u>Section 51.</u> Amendments to the Municipal Code, 30, Article II, Division 14, Subdivision I. Administrative Variance, Section 30-204 "Pre-application meeting" is hereby restated and amended as follows:

# Sec. 30-204. - Pre-application meeting.

Prior to the filing of an application for an administrative variance, the applicant or the applicant's representative shall hold apply for a preapplication conference with the Development Advisory Board City staff. Projects determined minor in nature may be waived of this process by the Director of Community Development.

<u>Section 52.</u> Amendments to the Municipal Code, Chapter 30, Article II. Division 14, Variance, Subdivision I. Administrative Variance, Section 30-207. "Development Advisory Board (DAB) review" is hereby deleted and amended to read as follows:

#### Sec. 30-207 – Reserved.

<u>Section 53.</u> Amendments to the Municipal Code, Chapter 30, Article II. Division 14, Subdivision II. Variance, Major, Section 30-214 "Authority" is hereby restated and amended as follows:

# Sec. 30-214. - Authority.

The Planning Commission is authorized to approve or deny applications for variance, major, upon review of the Development Advisory Board comments, and to impose conditions upon such approval.

<u>Section 54.</u> Amendments to the Municipal Code, Chapter 30, Article II. Division 16. – Park Review, Section 30-231 – Authority, is hereby restated and amended as follows:

# Sec. 30-231. - Authority.

The Parks, Community, and Human Services Commission (PCHSC) is authorized to review and provide comments for parks. The park review shall be presented to the PCHSC <u>at a regular meeting</u>. <del>during the Development Advisory Board review</del>.

The Planning Commission is authorized to approve or deny applications for park review upon review of the <del>Development Advisory Board and PCHSC</del>, and to impose conditions upon such approval.

<u>Section 55.</u> Amendments to the Municipal Code, Chapter 30, Article II, Division 16. Park Review, Section 30-232 "Pre-application meeting" is hereby restated and amended as follows:

# Sec. 30-232. - Pre-application meeting.

Prior to the filing of an application for a park review, the applicant or the applicant's representative shall—file apply for a pre-application review meeting application in order to meet with the Director of Planning Community Development and the Development Advisory Board—prior to submitted the formal application.

<u>Section 56.</u> Amendments to the Municipal Code, Chapter 30, Article II. Division 16. – Park Review, Section 30-234. – Development Advisory Board (DAB) review is hereby deleted and amended to read as follows:

#### Sec. 30-234 - Reserved.

<u>Section 57.</u> Amendments to the Municipal Code, Chapter 30, Article II. Division 17. - California Redemption Value (CRV) Recycling Collection Facility, Section 30-241. – Authority, is hereby restated and amended as follows:

# Sec. 30-241. - Authority.

The Director of Community Development Planning or designee is authorized to approve or deny California Redemption Value (CRV) Recycling Collection Facility through the process of minor use permit review applications, upon review of the Development Advisory Board comments, and to impose reasonable conditions upon such approval. Conditions may include, but shall not be limited to, requirements for installation and maintenance of landscaping and erosion control measures; requirements for vehicular ingress, egress, and traffic circulation; regulation of signs; regulation of hours or other characteristics of operation; requirements for maintenance of landscaping and other improvements; establishment of development schedules or time limits for performance or completion.

<u>Section 58.</u> Amendments to the Municipal Code, Chapter 30, Article II. Division 17. - California Redemption Value (CRV) Recycling Collection Facility, Section 30-246. – Development Advisory Board (DAB) review is hereby deleted and amended to read as follows:

#### Sec. 30-246 - Reserved.

<u>Section 59.</u> Amendments to the Municipal Code, Chapter 30, Article II. – Administrative Procedures – Division 18. – Temporary Use, Section 30-354. – Authority, is hereby restated and amended as follows:

# Sec. 30-254. - Authority.

The Director of Community Development Planning or designee is authorized to approve or deny temporary use applications, upon review of the Development Advisory Board comments, and to impose reasonable conditions upon such approval. Conditions may include, but shall not be limited to, requirements for buffers and/or barriers; requirements for vehicular ingress, egress, and on-site traffic circulation; regulation of hours or other characteristics of operation; establishment of development schedules or time limits for performance or completion.

<u>Section 60.</u> Amendments to the Municipal Code, Chapter 30, Article II. Division 21. – Mapping, Tentative Parcel Map, Tentative Tract Map, and Lot Line Adjustment, Subdivision I – Tentative Parcel Map, Section 3-280 "Authority" is hereby restated and amended as follows:

# Sec. 30-280. - Authority.

The Director of Community Development Planning or designee is authorized to approve or deny tentative parcel map applications, upon review of the Development Advisory Board comments, and to impose reasonable conditions upon such approval.

<u>Section 61.</u> Amendments to the Municipal Code, Chapter 30, Article II, Division 21, Subdivision I – Tentative Parcel Map, Section 30-281 "Pre-application meeting" is hereby restated and amended as follows:

# Sec. 30-281. - Pre-application meeting.

Prior to the filing of an application for a tentative parcel map application the applicant or the applicant's representative shall apply for a pre-application meeting application review with City Staff. The pre-application meeting is presented to the Development Advisory Board for recommendation for the project. The recommendation should be incorporated into the project prior to filing the formal application.

<u>Section 62.</u> Amendments to the Municipal Code, Chapter 30, Article II, Division 21, Subdivision I – Tentative Parcel Map, Section 30-283 "Development Advisory Board (DAB) review" is hereby deleted and amended to read as follows:

Sec. 30-283 – Reserved.

<u>Section 63.</u> Amendments to the Municipal Code, Chapter 30, Article II, Division 21. Subdivision II – Tentative Tract Map, Section 3-290. "Authority" is hereby restated and amended as follows:

# Sec. 30-290. - Authority.

The Planning Commission is authorized to approve or deny applications for design review, upon review of the Development Advisory Board comments, and to impose conditions upon such approval. Conditions may include, but shall not be limited to, requirements for special yards, open spaces, buffers, fences, walls, and screening; requirements for installation and maintenance of landscaping and erosion control measures; requirements for street improvements and dedications, regulation of vehicular ingress, egress, and traffic circulation; regulation of signs; regulation of hours or other characteristics of operation; requirements for maintenance of landscaping and other improvements; establishment of development schedules or time limits for performance or completion.

<u>Section 64.</u> Amendments to the Municipal Code, Chapter 30, Article II. Division 212. Subdivision II – Tentative Tract Map, Section 3-292, "Development Advisory Board (DAB) review" is hereby deleted and amended to read as follows:

Sec. 30-292 - Reserved.

<u>Section 65.</u> Amendments to the Municipal Code, Chapter 30, Article II. Division 22. – Time Extension, Mapping and Project, Subdivision II – Time Extension - Tentative Tract Maps, Section 3-310. "Authority", is hereby restated and amended as follows:

Sec. 30-310. - Authority.

The Planning Commission is authorized to approve or deny applications for time extension for tentative tract maps upon review of the Development Advisory Board comments, and to impose conditions upon such approval.

<u>Section 66.</u> Amendments to the Municipal Code, Chapter 30, Article II, Division 24 Planned Unit Development (PUD), Section 30-328 "Pre-application meeting" is hereby restated and amended as follows:

Sec. 30-328. - Pre-application meeting.

Prior to the filing of an application for a planned unit development, the applicant or the applicant's representative shall apply for a pre-application review with City staff. meeting application. The pre-application meeting is presented to the Development Advisory Board for recommendation for the project. The recommendation should be incorporated into the project prior to filing the formal application

<u>Section 67.</u> Amendments to the Municipal Code, Chapter 30, Article II. Division 24. – Planned Unit Development (PUD), Section 30-330. – Development Advisory Board (DAB) review is hereby deleted and amended to read as follows:

Sec. 30-330 – Reserved.

<u>Section 68.</u> Amendments to the Municipal Code, Chapter 30, Article II. Division 25. – Density Bonus, Section 30-343, Development Advisory Board (DAB) review is hereby deleted and amended to read as follows:

Sec. 30-343 – Reserved.

<u>Section 69.</u> Amendments to the Municipal Code, Chapter 30, Article II, Division 27 Non-Conforming Structures, Section 30-353, "Special exemption to permit incremental improvements to nonconforming buildings, structures, and sites with administrative site plan approval" is hereby restated, renumbered, and amended as follows:

Sec. 30-353. - Special exemption to permit incremental improvements to nonconforming buildings, structures, and sites with administrative site plan approval.

(a) Notwithstanding any other provisions of Division 10 of this article herein to the contrary, the Director of Community Development Planning may permit the following limited improvements to be made to an existing nonconforming building, structure or site without the requirement that the building, structure and/or site be improved to current Development Code standards:

- (1) Additions to existing commercial and/or industrial buildings or structures that do not exceed ten percent of the total square footage of the existing building or structure, provided said additions meet the fire protection requirements of Chapter 11 of the City Code;
- (2) Paving, repaving or realignment of parking lots and areas, provided that the number of parking spaces is not reduced to less than currently existing and provided that all applicable drainage, storm water (NPDES), and similar requirements are met;
- (3) Alteration of the exterior of an existing building or structure;
- (4) Installation of new landscaping or alteration of existing landscaping, provided that the amount of landscaping is not reduced to less than currently existing unless the Director of Community Development Planning further finds that other improvements approved under this section require a reduction in the landscaping. Any allowed reduction in landscaping shall be the minimum required to permit the improvements to be constructed.
- (b) Any person seeking a special exemption under this section shall submit a completed administrative site plan application to the Community Development Planning Department in a manner prescribed by the Director of Community Development Planning and shall pay any applicable fees.
- (c) Applications under this section shall be processed as prescribed in Division 3 of Article III of Chapter 30 of this Code (administrative site plan review), except for the following:
  - (1) At the option of the Director of Community Development, the application may (but is not required to) be reviewed by the Development Advisory Board prior to a decision by the Director of Community Development;
  - (2) Notice required by Division 4 of this article shall be provided, however, it shall be sent ten calendar days prior to the decision by the Director of Community Development.
- (c) Notwithstanding Division 10 of this article herein, the Director of Community Development Planning shall make the following findings before granting approval of the exemption and the administrative site plan application:
  - (1) All of the existing building(s), structures(s) and uses on the site are preexisting and legal nonconforming, and are not illegal or unpermitted;
  - (2) The improvement(s) subject to the exemption support(s) a pre-existing legal nonconforming building, structure and/or use already on the site;

- (3) The exemption will provide an incremental improvement to the building, structure or use on the site in furtherance of the requirements of Chapter 30 of this Code;
- (4) The improvement(s) subject to the exemption will not, physically, legally, or otherwise, preclude the building(s), structure(s) or the site to come into compliance with current Development Code standards at a future date;
- (5) Granting the exemption will not substantially expand or intensify the existing or anticipated use of the building(s) and/or the site;
- (6) Granting the exemption will not be contrary to the goals of the City's general plan or any applicable specific plan; and
- (7) Granting the exemption will not otherwise be deleterious to the public health, safety and welfare.
- (d) The Director of Community Development Planning is authorized to impose such reasonable conditions upon an exemption in order to protect the health, safety and welfare of the surrounding area.
- (e) Except as expressly set forth herein, the benefits of this section shall not abrogate, extend, expand or otherwise alter the provisions of this Division 22 and shall not eliminate or extend pre-existing legal nonconforming rights, or create them where they do not otherwise exist.
- (f) The benefits of this section shall apply only to complete applications, as provided for in subsection (b), which have been submitted to the Community Development Planning Department within a period of two years following the effective date of this section. Any exemptions requested after said two-year period must be sought pursuant to Section 30-85.

<u>Section 70.</u> Amendments to the Municipal Code, Chapter 30, Article IX. Division 5. – Auto Center Overlay District, Section 30-643. – Minimum development standards, is hereby restated, renumbered, and amended as follows:

# Sec. 30-643. - Minimum development standards.

The minimum site development standards listed in this section shall only apply to the specific planning area within the overlay district.

- (1) Planning area 1—Auto center development standards.
  - a. Building and parking setbacks.
    - 1. All buildings and parking, except for vehicle display pads and allowed monument signs, shall be setback from all street property lines as follows:

Sierra Avenue: 25 Feet

Citrus Avenue: 20 Feet

South Highland Avenue: 15 Feet

Secondary Streets: 10 Feet

Collector Streets: 10 Feet

Local Streets: 10 Feet

2. Vehicle display pads shall have no required setback and shall be allowed to encroach into the landscape setback. Adequate site distance must be demonstrated at street intersections and driveway entrances for each vehicle display pad. Display pads shall not exceed 14 inches in height as measured from the sidewalk grade.

3. Monument signs are required to be set back a minimum of five feet from the street property line.

# b. Building height.

1.Buildings and other structures shall not exceed a maximum of 60 feet in height as measured from the top of curb located adjacent to the street property line to the highest building ridge.

# c. Lot coverage.

- 1.No more than 50 percent of the net lot area may be covered with buildings or other structures.
- d. Off-street parking and circulation.
  - 1.Required off-street parking spaces for vehicle dealerships shall be provided at the following ratios:

Show Room: One space per 300 square feet.

Service Area: One space per 300 square feet.

Outdoor Display: One space per 2,500 square feet.

*Employees:* One space per employee on the maximum shift.

*Note:* Service department parking/stacking is counted and included as required parking spaces.

2. Except for vehicle display pads, all parking spaces shall be a minimum of nine feet wide and 19 feet deep.

- 3. Drive aisle widths are required to be 26 feet wide, unless otherwise required by the San Bernardino County Fire Department.
- 4.Driveway approaches on South Highland Avenue are required to be 55 feet deep to allow for adequate stacking distance if entry gates are closed. Driveways must demonstrate adequate turning movement widths for car carrier trucks, per the City of Fontana Traffic Engineer.

#### e. Landscaping.

- 1. All vehicle dealerships shall have a minimum of 15 percent landscaping of the net project site (minus the dealership building footprint). A maximum of seven percent of the required landscape area can be provided as decorative hardscape, including vehicle display pads and driveway approaches.
- 2.Required setback areas shall be landscaped with trees, shrubs, plants, grasses and hardscape as set forth within the overlay district landscape design guidelines plant palette.
- 3. There shall be a five-foot landscape setback between abutting auto dealership display areas.

### f. Lighting.

- 1.On-site lighting plans shall be submitted showing the design, intensity, layout and exact fixture mounting. Lighting plans shall be reviewed and approved through the required Development Advisory Board (DAB) process.
- 2. Lighting plans shall be consistent with the lighting design criteria and guidelines set forth within this overlay district.
- 3. Shielded fixtures shall direct all lighting downward, and shall illuminate areas used for parking and driveways.
- 4.All exterior areas shall have light standards no taller than 20 feet in height.
- 5.All lighting fixtures shall be properly shielded to prevent offsite glare. Spot fixtures shall only be downward directed, except at strategic areas such as monument signs and other landscape locations along the project's perimeter.

- 6.Strings of incandescent fixtures are not allowed in any exterior commercial area.
- 7.Strings of incandescent fixtures are not allowed in any exterior dealership area.
- g. Walls, fences and screening. Walls and fences constructed on an interior lot line, at the rear of the required landscape setback area, or along the 210 Freeway right-of-way shall comply with the development standards set forth herein.
  - 1. Walls shall not exceed eight feet in height, except that within the required building and parking landscaped setback, vehicle pad display areas, walls may not exceed three feet in height.
  - 2.All perimeter walls and fences shall be designed to be consistent with the design guidelines set forth herein.
  - 3. Chain link fencing and all types of barbed wire are prohibited, except that chain link fencing is allowed during construction for security purposes.
  - 4. The Freeway edge treatment shall consist of eight-foot tall pilasters at 30 feet on center with tubular or wrought iron fencing between pilasters. These pilasters shall be consistent with the design as set forth within the auto center design guidelines.
  - 5.Pilasters located within 90 feet of South Highland Avenue shall also be eight-foot tall at 30 feet on center with tubular or wrought iron fencing between pilasters. These pilasters will also be covered with flagstone that matches the monument sign flagstone required along South Highland Avenue, consistent with the design as set forth within the auto center design guidelines.
  - 6. Solid eight-foot tall block walls located within the interior of auto dealerships are permitted, provided they are not visible from the public rights-of-way. Security walls that are visible from public rights-of-way shall consist of solid walls limited to three feet in height with pilasters on top that are limited to five feet in height (eight feet total height) and tubular or wrought iron fencing between pilasters.
  - 7. All service, trash and employee parking areas shall be screened from view from all public streets by walls and approved fencing. No storage areas shall be visible from any public right-of-way, including the 210 Freeway.

- 8. Roof mounted mechanical equipment shall be screened and not be visible from any public rights-of-way, including the 210 Freeway. Roof mounted equipment screening techniques shall involve an integrated architectural design element which is compatible with the architectural design of the dealership building.
- 9. Solid block walls eight feet tall are required on the property line adjacent to A.B. Miller High School and Warren Ruble Middle School.
- h. Sound attenuation.
- 1. All air compressor exhaust stacks shall contain noise-muffling devices.
- 2. Exterior loudspeakers shall not be mounted higher that ten feet above finished grade, and shall be oriented toward the interior of each dealership.
- (2) Planning area 2—Auto center supporting uses.
  - a. Building setbacks.
    - 1. All buildings and parking areas, except for allowed monument signs, shall be setback from all street property lines as follows:

Sierra Avenue: 25 Feet

South Highland Avenue: 20 Feet

Mango Avenue: 15 Feet

210 Freeway Right-of-way: 5 Feet

2. Monument signs are required to be set back a minimum of five feet from the street property line, and must comply with site distance traffic standards at all street corners and driveway entrances.

#### b. Building height.

1.Buildings and other structures shall not exceed a maximum of 60 feet as measured from the top of curb located adjacent to the street property line to the highest building ridge.

#### c. Lot coverage:

- 1. No more than 50 percent of the net lot area may be covered with buildings or other structures.
- d. Off-street parking and circulation.
  - 1. Required off-street parking spaces for retail shall be provided at the ratio set forth in Chapter 30 of the Fontana Municipal Code.
  - 2. All parking spaces shall be a minimum of nine feet wide and 19 feet deep.
  - 3. Drive aisle widths are required to be 26 feet wide unless otherwise required by the San Bernardino County Fire Department.

#### e. Landscaping.

- 1. All retail commercial uses shall have a minimum of 15 percent landscaping of the net project site (minus the building footprint).
- 2. Required setback areas shall be landscaped with trees, shrubs, plants, grasses and hardscape as set forth within the overlay district landscape design guidelines plant palette.
- 3. For projects that are adjacent to the 210 Freeway right-ofway, there shall be a minimum five-foot wide landscape strip planted with trees and shrubs.
- 4. Solid block walls adjacent to the 210 Freeway right-of-way are prohibited. The Freeway edge treatment shall consist of eight-foot tall pilasters at 30 feet on center with tubular or wrought iron fencing between pilasters. These pilasters shall be consistent with the design as set forth within the auto center design guidelines.

#### f. Lighting.

- 1. On-site lighting plans shall be submitted showing the design, intensity, layout and exact fixture mounting. Lighting plans shall be reviewed and approved through the required Development Advisory Board (DAB) review process.
- 2. Lighting plans shall be consistent with the lighting design criteria and guidelines set forth within this overlay district.

- 3. Shielded fixtures shall direct all lighting downward, and shall illuminate areas used for parking and driveways.
- 4. All exterior areas shall have light standards no taller than 20 feet in height.
- 5. All lighting fixtures shall be properly shielded to prevent offsite glare. Spot fixtures shall only be downward directed, except at strategic areas such as monument signs and other landscape locations along the project's perimeter.
- 6. Strings of incandescent fixtures are not allowed in any exterior commercial area.
- g. Walls, fences and screening. Walls and fences constructed on an interior lot line, at the rear of the required landscape setback area, or along the 210 Freeway right-of-way shall be in keeping with the development standards set forth herein.
  - 1. Walls shall not exceed eight feet in height, except that within the required building and parking landscaped setback, walls may not exceed three feet in height.
  - 2.All walls shall be constructed of split face or masonry material that is compatible with the building design.
  - 3. Chain link fencing and all types of barbed wire are prohibited, except that chain link fencing is allowed during construction for security purposes.
  - 4. All service and trash enclosure areas shall be screened from view from all public streets by walls and approved fencing, wherever feasible. No storage areas shall be visible from any public right-of-way, including the 210 Freeway.
  - 5. Solid block walls are prohibited. Wall edge treatments shall consist of eight-foot tall pilasters at 30 feet on center with tubular or wrought iron fencing between pilasters. These pilasters shall be consistent with the design as set forth within the auto center design guidelines.
  - 6. Roof mounted mechanical equipment shall be screened and not be visible from any public rights-of-way, including the 210 Freeway. Roof mounted equipment screening techniques shall involve an integrated architectural design element which is compatible with the architectural design of the commercial building.

- h. Sound attenuation.
  - 1. A drive-through lane is not permitted adjacent to any parcel of land that is zoned for residential use.
- (3) Planning areas 3 and 4.
  - a. All minimum site development standards listed in planning areas 1 and 2 apply to planning areas 3 and 4.
- <u>Section 71.</u> Amendments to the Municipal Code, Chapter 30, Article XII. Division 12. Administration and Enforcement, Section 30-781. Sign variances, is hereby restated, renumbered, and amended as follows:

## Sec. 30-781. - Sign variances.

- (a) Purpose. The purpose of a sign variance is to provide for deviations from the literal provisions of this article in instances where their strict enforcement would cause practical difficulties because of circumstances unique to the individual sign under consideration, and to grant such variances only when it is demonstrated that such actions align with the applicability and the findings of this section.
- (b) Authority. The Planning Commission is authorized to approve or deny sign variance applications.
- (c) Application.
  - (1) Applications for a sign variance shall be filed with the Planning Division on forms, and accompanied by data, information, and fees as required by the Community Development Planning Department. No application shall be considered by the Planning Commission until the application is determined to be complete and all required fees have been paid to the City.
  - (2) At a minimum, the application shall include:
    - a. A statement that the applicant is the owner of the subject property or an agent thereof;
    - b. The legal description of the property involved, the proposed use, and site plans;
    - c. A reference to the specific provisions of this article that are applicable to the requested sign variance; and
    - d. The specific use and standard for which the sign variance is being requested shall be described in detail.
- (d) Development Advisory Board Review. All applications for sign variances shall be reviewed by the Development Advisory Board to provide recommendations for the sign. The recommendations should be incorporated into the sign prior to moving forward to the Planning Commission.

- (d) Limitation on variances. In no case shall any sign variance be granted that would result in a sign that exceeds the height, size, or setback provisions of this article by 25 percent or that would increase the number of signs permitted by this article by more than 25 percent.
- (e) Findings. The following findings are required to be made by the Planning Commission for approval of a sign variance application, with or without conditions:
  - (1) Variances from the terms of this article shall be granted only when, because of special circumstances applicable to the property, including size, shape, topography, location or surroundings, the strict application of the article deprives such property of privileges enjoyed by other property in the vicinity and under identical zoning classification. Any variance granted shall be subject to such conditions as will assure that the adjustment thereby authorized shall not constitute a grant of special privileges inconsistent with the limitations upon other properties in the vicinity and zone in which such property is situated. A variance shall not be granted for a parcel of property which authorizes a use or activity which is not otherwise expressly authorized by the zone regulation governing the parcel of property. The provisions of this section shall not apply to conditional use permits.
  - (2) The characteristics that make compliance with the requirements of this article difficult must be related to the premises for which the sign variance is sought, not some other location;
  - (3) The characteristics that make compliance with the requirements of this article difficult must not have been created by the owner of the premises, a previous owner, or the applicant; and
  - (4) The proposed sign variance will not be harmful or alter the essential character of the area in which the property is located, will not impair an adequate supply of light and air to adjacent property, or unreasonably increase congestion in public streets, or increase the danger of fire or endanger public safety, or unreasonably diminish or impair established property values within the surrounding area, or in any other respect impair the public health, safety, comfort, morals, or welfare of the inhabitants of the City.
- (f) Consistency. Any sign variance granted shall be subject to such conditions as will ensure that the adjustment thereby authorized shall not constitute a grant of a special privilege inconsistent with the limitations upon other properties.
- (g) Noticing. Notice of hearings for sign variances shall be as set forth in Chapter 30, Article II, Division 4.
- (h) Hearing. Upon receipt of a complete application for a sign variance, a time and place for the hearing before the Planning Commission shall be set.
- (i) Appeal. The decision of the Planning Commission shall be final unless an appeal is filed. An appeal could be made as set forth in Chapter 30, Article II, Division 5.

- (j) *Time limitations*. Each sign variance granted under the provisions of this article shall become null and void two years after the date of the action approving the sign variance unless:
  - (1) The construction authorized by the sign variance or permit has been commenced within two years after the granting of the sign variance and diligently advanced to completion;
  - (2) The decision approving a sign variance contains in its findings and conditions specific authority for extending the time limit defined; or
  - (3) The Director of Community Development Planning finds that circumstances beyond the control of the applicant have caused delays which do not permit compliance with the time limits established.

<u>Section 72.</u> Amendments to the Municipal Code, Chapter 30, Article XIII. Division 2. – Permit and Application Procedures, Section 30-941 "Processing and hearing procedure", is hereby restated, renumbered, and amended as follows:

#### Sec. 30-941. - Processing and hearing procedure.

Upon submittal of a complete application for resource extraction permit and/or resource reclamation plan and filing of all environmental documents and all documents required by the Planning Manager, consideration of the resource extraction permit or resource reclamation plan for the proposed surface mining operation or exempt activity shall be completed pursuant to the following:

- (1) The Planning Division shall, within 30 days of receipt of such applications, certify the application requests with regard to completeness in accordance with California Government Code § 65920 et seq. (Permit Streamlining Act). The Planning Division shall process the application(s) in accordance with all requirements of the California Environmental Quality Act (Public Resources Code § 21000 et seq.) and the City's environmental review guidelines.
- (2) Within 30 days of acceptance of an application for resource extraction permit and/or resource reclamation plan as complete, the Planning Division shall notify the State Department of Conservation of the filing of the application(s). Whenever mining operations are proposed in the 100-year flood plain of any stream, as shown in Zone A of the flood insurance rate maps issued by the Federal Emergency Management Agency, and within one mile, upstream or downstream, of any state highway bridge, the Planning Division shall also notify the State Department of Transportation that the application(s) have been received.
- (3) Development Advisory Board. Upon deeming the application complete and completing the environmental review procedures, the Planning Division shall forward the application(s) to the Development Advisory Board (DAB). The DAB shall review the plot plan, landscape plans, elevations and any environmental review documents for the intended

operation. Upon completion of the review, the DAB shall forward its recommendation and recommended approval conditions to the Planning Commission.

- (3) Planning Commission review. The Planning Commission shall hold at least one noticed public hearing on the application for resource extraction permit and/or resource reclamation plan. The Planning Division shall prepare a staff report with recommendations for consideration by the Planning Commission. The staff report shall include, but not be limited to, recommendations concerning the following:
  - a. A statement of the recommended intensity of use;
  - b. Acceptable accessory uses;
  - c. The suitability of the extraction and reclamation proposals; and
  - d. Suggested conditions for approval to ensure that the resource extraction use and related accessory uses may be conducted and reclaimed without creating a public nuisance or otherwise adversely affecting the public welfare.

The staff report may recommend denial of the resource extraction permit and/or resource reclamation plan applications if it is determined that the intent of this article cannot be met by the proposed applications.

- (4) Planning Commission approvals.
  - a. The Planning Commission shall take action approving, conditionally approving or denying the resource extraction permit. If a resource extraction permit is being processed concurrently with the resource reclamation plan, the Planning Commission may simultaneously also conceptually approve the resource extraction permit. However, the Planning Commission may defer action on the resource extraction permit until taking final action on the resource reclamation plan and financial assurances.
  - b. Prior to final approval of a resource reclamation plan, approval of financial assurances (as provided in this article), or any amendments to a resource reclamation plan or existing financial assurances, the Planning Commission shall:
    - Certify to the State Department of Conservation that the resource reclamation plan and/or financial assurances comply with the applicable requirements of state law, and submit the plan, assurance, or amendments to the State Department of Conservation for review. The Planning Commission may conceptually approve the resource reclamation plan and any financial assurances before submittal to the State Department of Conservation.

- 2. If necessary to comply with permit processing deadlines, the Planning Commission may conditionally approve the resource extraction permit with a condition that the planning division shall not issue any required subsidiary permits for mining operations, including grading and/or building permits, until cost estimates for financial assurances have been reviewed by the State Department of Conservation and final action has been taken on the reclamation plan and financial assurances.
- 3. Pursuant to Public Resources Code § 2774(d), the State Department of Conservation shall be given 30 days to review and comment on the reclamation plan and 45 days to review and comment on the financial assurances. The Planning Commission shall evaluate written comments received, if any, from the State Department of Conservation during the comment periods. Staff shall prepare a written response describing the disposition of the major issues raised by the state for the Planning Commission's approval. In particular, when the Planning Commission's position is at variance with the recommendations and objections raised in the state's comments, the written response shall address, in detail, why specific comments and suggestions were not accepted. Copies of any written comments received and responses prepared by the Planning Commission shall be promptly forwarded to the operator/applicant.
- c. Once comments are received by the Department of Conservation, and within 30 days of receipt of such comments, the Planning Commission shall then take action to approve, conditionally approve, or deny the resource extraction permit and/or reclamation plan, and to approve the financial assurances pursuant to Public Resources Code § 2770(d).
- d. The decisions of the Planning Commission shall become final unless appealed to the City Council within the time period indicated in Article II, Division 5 of the Fontana Municipal Code.
- e. The Planning Division shall forward a copy of each approved Resource extraction permit and/or approved reclamation plan, and a copy of the approved financial assurance to the State Department of Conservation. By July 1<sup>st</sup> of each year, the Planning Division shall submit to the State Department of Conservation for each active or idle mining operation a copy of any resource extraction permit or reclamation plan amendments, as applicable, or a statement that there have been no changes or amendments during the previous year.

<u>Section 73.</u> Amendments to the Municipal Code, Chapter 30, Article III, Division 10. – Public Open Spaces Standards, Sections 30.399 to 30.404 are hereby restated, renumbered, and amended as follows:

#### DIVISION 10. COMMON AND PUBLIC OPEN SPACE STANDARDS

## Sec. 30-399. Purpose.

The purpose of this section is to provide <u>common open spaces and</u> a catalog of pre-approved public open space types that are appropriate to use within walkable urban environments.

### Sec. 30-400. Applicability.

- (a) This section describes the guidelines for <u>the</u> development of <u>common</u> and public open spaces throughout the Form-Based Code areas.
- (b) The standards in this section shall apply to all proposed development within the Form-Based Code districts and shall be considered in combination with the standards for the applicable district.
- (c) Additional public open spaces can be integrated into this section as they are approved by the City of Fontana.

#### Sec. 30-401. Design objectives.

Common open spaces and public open spaces play an important role in place-making. Their standards must be considered alongside building form, building types, frontage types, and thoroughfares in creating urban environments. The diverse palette of common open spaces, parks and other publicly accessible open spaces are assigned to one or more downtown zones.

#### Sec. 30-402. Common open space and public open space required.

Each application that involves at least two acres shall be required to provide a minimum of five percent of the project area as <u>either common open space or public</u> open space. The required open space shall be designed in compliance with the applicable requirements from Exhibit 678404.A.—Public Open Space Types.

For development projects that are two acres or more in size that propose only commercial development (no residential uses) or civic development, the Planning Commission shall have the authority to reduce or eliminate the requirements for open space size, type, and location if the following findings are made:

- (1) The proposed commercial use(s) is incompatible with a large open space area.
- (2) The Police Department recommends the elimination or reduction of the open space requirement.
- (3) Eliminating or reducing the open space requirement promotes public health and safety.

Subdividing or phasing the project to separate commercial and residential uses or to reduce lot size to less than two acres shall not eliminate the open space requirement.

### Sec. 30-403. Regulation.

- (a) Common open spaces shall be designed within private development projects for patrons of commercial development and residential communities with amenities as required in 30-404 below.
- (ab) Public open spaces shall be designed as one of the public open space types defined in Exhibit 30-404.A.
- (bc) Public open spaces shall include amenities such as seating, lighting, and landscaping.
- (ed) Public open spaces shall be built within the development area by developers as development occurs.
- (de) At the discretion of the Community Development Planning Director, required open space may be constructed off-site and/or as part of a larger public open space that will be provided by the City or other private developments. Sec. 30-404. General requirements.
- (f) Common open spaces shall include an amenity such as a tot lot, outdoor sports recreation area, bar-b-que with picnic tables, or equivalent. This requirement can include paseos connecting the amenity to the rest of the site.
- (fg) All public open spaces shall abut public right-of-way or be otherwise connected to public sidewalks and shall be open to the public 24 hours per day. At the discretion of the Community Development Planning Director, public access to a public open space may be restricted after dark.
- (gh) All public open spaces shall be visible from surrounding streets and masses of shrubs around edges shall be avoided.

#### Sec. 30-404. General requirements.

(a) All public open spaces shall abut public right-of-way or be otherwise connected to public sidewalks and shall be open to the public 24 hours per day. At the discretion of the Community Development Director, public access to a public open space may be restricted after dark.

(b) All public open spaces shall be visible from surrounding streets and masses of shrubs around edges shall be avoided.

## Exhibit 404.A.—Public Open Space Types

Plaza I	Pocket Park	Playground	Community Garden
0000 0 0 0 0 0 0 0 0 0 0	<b>8</b> 8	33-E	
Plazas are open spaces available for civic purposes and commercial activities. Building frontages should define these spaces. Plazas are typically hardscaped.	An open space available for informal activities in close proximity to neighborhood residences.  4,000 sf to ½ acre  1 street  Passive	An open space designed for the recreation of children and interspersed in residential areas. May be included in other open spaces.  No min. or max. size	grouping of plots for nearby residents for small-scale cultivation.
2 streets  Passive recreation, accessory structure, drinking fountains, and paths.	recreation, accessory structure, drinking fountains, and paths.	1 street  Accessory structures, drinking fountains, and paths.	

<u>Section 74.</u> Amendments to the Municipal Code, Chapter 30, Article V, Division 4, Section 30-453 is hereby amended to replace "Medical marijuana dispensaries in Table No. 30-453 as follows:

Table No. 30-453 Uses Permitted Within Mixed Use Development Projects		
C. Business and Professional Offices	R-4	R-5
Medical marijuana dispensaries Commercial Retail Cannabis	_	_
Businesses		

<u>Section 75.</u> Amendments to the Municipal Code, Chapter 30, Article VI, Division 3, Section 30-489 "Uses Permitted" is hereby amended to restate and amend Sec. 30-489.-Uses Permitted, part (b), and Table No. 30-489 as follows:

(b) Uses subject to specific requirements. Permitted uses marked with an asterisk "\*" indicate that the use is subject to special use regulations in Chapter 33, Section 30-491 and Chapter 15 of the Municipal Code. Conditional uses are subject to the provisions in Section 30-492.

Table No. 30-489			
Allowed Uses within Commercial Zoning Districts			
Use	C-1	C-2	RMU
Retail Sales			
Adult Businesses	P*	P*	_
Antique Shop	Р	Р	Р
Automobile Sales Agency with or without Incidental Repair and Sales Display Area		С	С
Automobile Supply Store (no machine shop)	Р	Р	Р
Bakery Goods Store	Р	Р	Р
Bar, Cocktail Lounge	С	С	С
Bicycle Shop	Р	Р	Р
Boat Sales with Incidental Repair and Sales Display Area	_	С	С
Book Store	Р	Р	Р
Building Materials, Retail Sale of (if contained within a completely enclosed building)	_	Р	Р
Building Materials with Outdoor Storage	_	P*	P*
Blueprinting Establishment		Р	Р
Commercial Cannabis Retailer, Storefront Business (with City Permit)	P*	P*	_
Caterer	Р	Р	Р
Clothing Store	Р	Р	Р
Computer Store	Р	Р	Р

Convenience Store	Р	Р	Р
	C	C	C
Cyber Cafés  Department Store		Р	P
Department Store Discount Store	P	P	P
	P	P	P
Drugstore	P	P	P
Electrical Supply Store		-	P
Feed Store	С	M	
Florist Shop	Р	P P	Р
Furniture Store	P.	P*	P*
Garden Furniture and Supplies Store	P*	<u> </u>	•
Glass or Mirror Store	Р	Р	Р
Grocery, Fruit, Vegetable, Meat, Fish, Poultry, or Delicatessen	Р	Р	С
Store,	D+	D*	D*
Hardware Store	P*	P*	P*
Hobby Supplies Store	Р	Р	Р
Home Furnishing Store	<u>P</u>	P	P
Household Appliance Store	Р	Р	Р
Ice Cream Store	Р	Р	Р
Ice Storage Locker (if not more than five-ton capacity)	Р	Р	Р
Interior Decorating Shop	Р	Р	Р
Jewelry and Coin Store	Р	Р	Р
Liquor Store	С	С	С
Micro-Brewery		С	С
Newsstand	Р	Р	Р
Novelties Store	Р	Р	Р
Nursery, Plant (includes statuary sales)	P*	P*	P*
Paint and Wallpaper Shop	Р	Р	Р
Pawn Shop		С	С
Pet Boarding		М	_
Pet Shop	Р	Р	Р
Plumbing Supply Store		Р	Р
Radio, Television, and Small Electrical Appliance Shop (including	Р	Р	Р
repair when incidental to retail sales)			
Restaurant and Café, Excluding Those Having Dancing and/or	P*	P*	P*
Floorshows. Alcoholic Beverages are not Permitted.			
Restaurant and Café with Entertainment and/or Dancing. Alcoholic	C*	C*	C*
Beverages Permitted.			
Restaurant and Café Without Entertainment and/or Dancing.	С	С	С
Alcoholic Beverages Permitted. (See Section 30-492 For Alcoholic			
Beverage Sales)			
Restaurant, Drive-Thru and Take Out	P*	P*	P*
Secondhand Store		Р	Р
Shoe Store	Р	Р	Р

L SHIOKETTODACCO SHOD AND MADE SOOO	С	С	$\sim$
Smoke/Tobacco Shop and Vape Shop	P	P	C P
Sporting Goods Store		-	Р
Swap Meet (Indoor/outdoor) Tattoo Establishments	P*	P*	 P*
Trailer and Mobile Home Sales and Rental		P*	•
		C	С
Wholesale Auto Sales (requires one stall)	C	P*	<u> </u>
Warehousing Sales, Retail		C	P*
Warehousing Sales, Wholesale			•
Business and Professional Offices	<b>C-1</b>	<b>C-2</b>	RMU P
Administrative and Professional Offices Involving no Retail Trade	-	<u> </u>	-
Art Gallery	Р	P	Р
Financial Institution	Р	Р	Р
Clinic, Medical or Dental, Acupuncture	Р	Р	Р
Convention Centers		<del> </del>	Р
Government Offices	Р	Р	Р
Medical Laboratory		Р	Р
Optician	P	Р	Р
Pharmacy	Р	Р	Р
Radio/Television Studio (with transmitter)		C	C
Studio (without transmitter)	<u>P</u>	P	P
Studios for Professional Work or Teaching of Any Form Of Fine Art	P	P	Р
Service Establishments		C-2	RMU
Ambulance Service	Р	Р	Р
Animal Hospital	М	Р	С
Animal Hospital (w/ Boarding)		М	
priminal mospital (w/ boarding)		1	
Assembly/Meeting Hall For, Private Clubs, Religious Services, or	С	C	С
	С	1	С
Assembly/Meeting Hall For, Private Clubs, Religious Services, or	C C	C	С
Assembly/Meeting Hall For, Private Clubs, Religious Services, or Similar Uses		С	
Assembly/Meeting Hall For, Private Clubs, Religious Services, or Similar Uses Automobile Fueling Station		C	С
Assembly/Meeting Hall For, Private Clubs, Religious Services, or Similar Uses Automobile Fueling Station Automobile and Truck Rental, Two-Ton, Single Unit Maximum		C C	C C
Assembly/Meeting Hall For, Private Clubs, Religious Services, or Similar Uses Automobile Fueling Station Automobile and Truck Rental, Two-Ton, Single Unit Maximum Automobile/Vehicle Body and Fender Repair Shop	C —	C C C	C C C
Assembly/Meeting Hall For, Private Clubs, Religious Services, or Similar Uses  Automobile Fueling Station  Automobile and Truck Rental, Two-Ton, Single Unit Maximum Automobile/Vehicle Body and Fender Repair Shop  Automobile/Vehicle Repair	C — — C	C C C	C C C
Assembly/Meeting Hall For, Private Clubs, Religious Services, or Similar Uses  Automobile Fueling Station  Automobile and Truck Rental, Two-Ton, Single Unit Maximum  Automobile/Vehicle Body and Fender Repair Shop  Automobile/Vehicle Repair  Automotive Custom Repair (includes lowering and lifting)	C — — C C	C C C C	C C C C
Assembly/Meeting Hall For, Private Clubs, Religious Services, or Similar Uses  Automobile Fueling Station  Automobile and Truck Rental, Two-Ton, Single Unit Maximum Automobile/Vehicle Body and Fender Repair Shop  Automobile/Vehicle Repair  Automotive Custom Repair (includes lowering and lifting)  Automotive Stereo, Alarm and Upholstery Installation	C — — C C	C C C C C	C C C C M
Assembly/Meeting Hall For, Private Clubs, Religious Services, or Similar Uses  Automobile Fueling Station  Automobile and Truck Rental, Two-Ton, Single Unit Maximum Automobile/Vehicle Body and Fender Repair Shop Automobile/Vehicle Repair  Automotive Custom Repair (includes lowering and lifting)  Automotive Stereo, Alarm and Upholstery Installation Automobile Wash,	C — — — — — — — — — — — — — — — — — — —	C C C C M M	C C C M M
Assembly/Meeting Hall For, Private Clubs, Religious Services, or Similar Uses  Automobile Fueling Station  Automobile and Truck Rental, Two-Ton, Single Unit Maximum Automobile/Vehicle Body and Fender Repair Shop  Automobile/Vehicle Repair  Automotive Custom Repair (includes lowering and lifting)  Automotive Stereo, Alarm and Upholstery Installation  Automobile Wash,  Barber Shop or Beauty Parlor	C — C C C — P	C C C C M M P	C C C M M P
Assembly/Meeting Hall For, Private Clubs, Religious Services, or Similar Uses  Automobile Fueling Station  Automobile and Truck Rental, Two-Ton, Single Unit Maximum Automobile/Vehicle Body and Fender Repair Shop  Automobile/Vehicle Repair  Automotive Custom Repair (includes lowering and lifting)  Automotive Stereo, Alarm and Upholstery Installation  Automobile Wash,  Barber Shop or Beauty Parlor  Chemical substance abuse facility  Cleaners	C	C C C C M M P C	C C C M M P C
Assembly/Meeting Hall For, Private Clubs, Religious Services, or Similar Uses  Automobile Fueling Station  Automobile and Truck Rental, Two-Ton, Single Unit Maximum Automobile/Vehicle Body and Fender Repair Shop  Automobile/Vehicle Repair  Automotive Custom Repair (includes lowering and lifting)  Automotive Stereo, Alarm and Upholstery Installation  Automobile Wash,  Barber Shop or Beauty Parlor  Chemical substance abuse facility	C — C C — P C P*	C C C C C M M P C	C C C C M M P C
Assembly/Meeting Hall For, Private Clubs, Religious Services, or Similar Uses  Automobile Fueling Station  Automobile and Truck Rental, Two-Ton, Single Unit Maximum Automobile/Vehicle Body and Fender Repair Shop  Automobile/Vehicle Repair  Automotive Custom Repair (includes lowering and lifting)  Automotive Stereo, Alarm and Upholstery Installation  Automobile Wash,  Barber Shop or Beauty Parlor  Chemical substance abuse facility  Cleaners  Clothing and Costume Rental Establishment	C — C C C — P C P* P	C C C C M M P C P*	C C C M M P C P*
Assembly/Meeting Hall For, Private Clubs, Religious Services, or Similar Uses  Automobile Fueling Station  Automobile and Truck Rental, Two-Ton, Single Unit Maximum  Automobile/Vehicle Body and Fender Repair Shop  Automobile/Vehicle Repair  Automotive Custom Repair (includes lowering and lifting)  Automotive Stereo, Alarm and Upholstery Installation  Automobile Wash,  Barber Shop or Beauty Parlor  Chemical substance abuse facility  Cleaners  Clothing and Costume Rental Establishment  Community Care Facility	C — C C — P C P* P C	C C C C M M P C P*	C C C C M M P C P* P C

Copying, Packing and Mailing Services	Р	Р	Р
Day Care—Commercial	М	M	М
Day Care—Commercial (24 hour)		C	C
Depot—Bus		P*	P*
Depot—Railway, Park-and-Ride		P	P
Dressmaker or Millinery Shop	Р	P	P
Equipment Rental	_	P*	P*
Fortune-Telling	Р	P	P
Hospitals	_	М	М
Hotels	_	C	С
Laundromat, Self Service	Р	P	Р
Locksmith	P	P	Р
Machine Shop	_	C	C
Masseur or Masseuse, Day Spa, Acupressure	_	C	C
Self-Storage Facility	_	Ċ	Ċ
Mortuaries		C	C
Library	Р	Р	Р
Museums	Р	Р	Р
Motel	_	С	С
Music and Vocal Instruction	Р	Р	Р
Nightclub	_	С	С
Nursing Home	М	М	С
Parks	Р	Р	Р
Photographer	Р	Р	Р
Pick-Up Truck Rated Over One Ton (carrying weight), Commercial	_	С	С
Truck or Van, or Trailer Rental			
Picture Framing Store	Р	Р	Р
Post office	М	М	М
Printer, Blueprint Shop	_	Р	Р
Private Schools	С	С	С
Public Utility Structures and Facilities	М	М	М
Publishing Establishments	_	Р	Р
Repair Shop for Household Appliances	Р	Р	Р
Schools Such as Business Colleges, Music Conservatories,	Р	Р	Р
Dancing Schools, and Other Schools That Offer Training In Non-			
Industrial Professions			
Stenographic Services	Р	Р	Р
Swimming Pool, Commercial	Р	Р	Р
Sign Shop in Enclosed Structure		Р	Р
Tailor	Р	Р	Р
Telephone Answering Service or Exchange	Р	Р	Р
Ticket Agency, Travel Bureau	Р	Р	Р
Tire Shop	_	С	С

Truck Repair Service Truck Storage Yard Upholstery Shop	_		_
	<del> </del>	<b>—</b>	
Lunnoistery Shon		<del>                                     </del>	
	+=-	P	Р
Wedding Chapel	P	Р	P
Amusement Establishments	C-1	C-2	RMU
Amusement Enterprise for Children Including Pony Rides (No		P	P
Stables), Merry-Go-Round, and The Like When Incidental To A			
Permitted Use	<del> </del>		
Amusement Park	+	C	C
Arcades—Pinball, Video, and the Like	<del> </del>	_	_
Archery Range	<del> </del>	C	С
Baseball; Batting Range	<del>  -</del>	С	С
Bowling Alley	С	С	С
Boxing Arena	<del> </del>	С	С
Dance Hall	<u> </u>	С	С
Entertainment Centers	С	С	С
Golf, Driving Range, Miniature, Pitch and Putt	<del>↓_</del>	С	С
Gymnasiums, Health Spas, or Physical Culture Establishments	P	Р	P
Under 4,000 Square Feet in Floor Area	<u> </u>		
Gymnasiums, Health Spas, or Physical Culture Establishments	С	С	С
Over 4,000 Square Feet in Floor Area	С	_	
Pool Hall, Billiard Center		С	С
Skating Rink, Roller or Ice		С	С
Smoking Lounge, Hookah Lounge, Vapor Lounge, E-Lounge	С	С	С
(allowed only as a secondary use to a full-service restaurant)		<del>                                     </del>	
Theater, Indoor	C	C	C
Indoor Playground/Recreation	P	P	Р
Residential Uses	C-1	C-2	RMU
Senior Housing	M	M	M
Multiple-Family Dwellings with an Area Plan	104		C
Other Uses	C-1	C-2	RMU
Animal Kennel	P*	C	C
Animals, Small—Keeping and Raising	+	P*	P*
Antenna, Transmitting	С	C	C
Cemetery and Related Uses		M	C
Construction Trailer		P*	P*
Home Occupation		P*	P*
Homeless Shelters	<del>  </del>	<u> </u>	<u> </u>
Emergency Shelter Subject to the activation of an Emergency Operation Center	P	P	P
	P*	P*	P*
Metal Storage Containers (temporary storage only with a temporary use permit)	-	-	-
Museum and Art Galleries	1_	М	М

Parking Lots (not related to use on same property)	_	Р	Р
Parking Structures	_	Р	Р
Research and Development		Р	Р

**Section 76.** Amendments to the Municipal Code, Chapter 30 is hereby amended to add Article XV "No Net Loss Program" as follows:

#### **ARTICLE XV - NO NET LOSS PROGRAM**

#### Sec. 30-965 - Purpose and authority

The City desires to ensure its compliance with Senate Bill 330 (SB330) and establish a no Net Loss Density Bonus Program for certain residential projects. This Chapter provides, concurrent with the approval of any change in zone from a residential use to a less intensive or non-residential use, a density bonus will become available to project applicants subsequently seeking to develop property for residential use within the City. In doing so, the proposed Section will ensure that there is no net loss of residential capacity within the City as required by SB330.

On October 9, 2019, the California Legislature adopted SB330 which, among other things, adopted Government Code Section 66300, declared a housing crisis in the State of California and imposed certain requirements designed to streamline the construction of new housing, and prevent the loss of existing housing and land available for future residential use, unless the city concurrently changes the development standards, policies, and conditions applicable to other areas of the affected jurisdiction to ensure no net loss in residential capacity. SB330 became effective on January 1, 2020.

#### Sec. 30-966 - Definitions.

Except as otherwise expressly set forth herein, the following words and terms as used in this Chapter shall have the following meanings:

<u>Density Bonus.</u> A density increase of up to those percentages above the otherwise maximum residential density as specified in this Chapter.

<u>Density Bonus/Transfer Agreement.</u> A legally binding agreement between a developer of a Housing Development and the City containing such terms and conditions as determined by the City Attorney, which ensures that the requirements of this Chapter are satisfied.

<u>Density Bonus Units</u>. Those residential units granted pursuant to the provisions of this Chapter, that exceed the maximum residential density for the development site and that are available in the Unit Bank.

Housing Development. Construction projects consisting of five or more residential units or Lots, including single-family and multifamily, that are proposed to be constructed pursuant to this Chapter.

Lot. (1) a Lot when shown as a delineated Lot of land with a number or other designation on a parcel map or tract map and not to be used for the common benefit of other Lots recorded in the Office of the County Recorder of San Bernardino County and legally created under the Subdivision Map Act; (2) a Lot of land held under separate ownership from adjacent property that constitutes a legal lot under applicable Law.

Maximum Residential Density. The maximum number of residential units permitted by the City's General Plan Land Use Element and Zoning and Development Code, applicable to the subject property at the time an application for the construction of a Housing Development is deemed complete by the City, excluding the additional units permitted by this Chapter.

Director of Planning. The Director of Planning of the City of Fontana.

<u>Unit Bank</u>. The number of units available to the No Net Loss Program as a result of a change of zone from a residential use to a less intensive residential use or a non-residential use. The Director of Planning, or his or her designee, shall have the sole authority to administer and maintain the Unit Bank balances, credits and availability as he or she determines, which determination shall be final.

## Sec. 30-967 - Requirements.

The City shall grant a density bonus through the No Net Loss Program to projects which meet the following criteria:

- A. The project is on a parcel of at least one acre, or the applicant is processing an application concurrently with a parcel merger of two or more Lots or more which will create a Lot of not less than one-acre.
- B. The project takes place in one of the following residential zones in the City:
  - a. Residential Estate (R-E)
  - b. Single-Family Residential (R-1)
  - c. Medium-Density Residential (R-2)
  - d. High-Density Residential (R-3)

- e. Multi-Family/Medium-High Residential (R-4)
- f. Multi-Family/High Residential (R-5
- g. Residential Planned Community (R-PC)
- C. In determining the number of Density Bonus Units to be granted (transferred) pursuant to this Section, the maximum allowable residential density for the site shall be calculated as follows:
  - a. Multiplying the maximum density allowed under the applicable zoning designation and multiplying the result by 1.2 for a 20 percent density bonus. If the result, including the density bonus, contains a fraction of a unit, the number of allowable units shall be determined by rounding down to the nearest whole number if the fraction is below 0.5. Calculations containing fractions of 0.5 or above shall be rounded up.
  - b. Density bonuses in the No Net Loss Program can be combined with other density bonus programs as established in Article II, Division 25 Density Bonus of the Fontana Municipal Code.
    - i. In no case shall the number of No Net Loss/Density
      Bonus Units awarded under the No Net Loss Program
      exceed the number of units in the Unit Bank.
    - ii. In no case shall the number of No Net Loss/Density
      Bonus Units available in the Unit Bank exceed 2,200
      units.
- D. A Density Bonus/Transfer Agreement shall be required for any project seeking a density bonus as part of the No Net Loss Density Bonus Program.
- E. The Planning Department shall publish the available number of units available in the Unit Bank on the Planning Department's page on the City's website. The number of units available is expected to change periodically and, as such, any information contained on the City's website or any other published source shall be considered draft for informational purposes only. Confirmation of the number of units available shall be made upon submittal of a development application, including the payment of appropriate fees

#### Sec. 30-968 - Types of Bonuses Allowed.

A. Density Bonus. The density bonus allowed by this Chapter shall consist of those density increases specified in Section 30-967 above the maximum

residential density applicable to the site as of the date of the project land use permit application.

B. Mixed use zoning allows the Housing Development to include nonresidential uses. Approval of mixed-use activities in conjunction with the No Net Loss program is permissible if authorized elsewhere under the Fontana Municipal Code and subject to those requirements. A density bonus will be granted only for the residential portion of a mixed use development.

## Sec. 30-969 - Development Standards.

All development standards for the base zone and/or overlay district shall be met. Granting of a density bonus does not constitute approval of or grounds for modification or waiver of any development standard or other requirement of the Fontana Municipal Code.

#### Sec. 30-970 - Processing of No Net Loss Program Requests.

An Application which proposes to change a land use designation or zoning ordinance to a less intensive use may request concurrent approval by the City Council to transfer the unit reduction to a No Net Loss Density Bonus Bank for the purpose of complying with SB330.

An Application which proposes to utilize units available in the No Net Loss Density Bonus Bank shall submit a density bonus transfer application in conjunction with the permit and entitlement application submittal package required for the project. A density bonus transfer application pursuant to this Chapter shall be processed along with the application for development. The process for obtaining preliminary approval of the Density Bonus Transfer Agreement, shall be as follows:

- a. Filing. An applicant proposing a Housing Development pursuant to this chapter shall submit a concurrent application for a Density Bonus Transfer Agreement as part of the submittal of any formal request for approval of a Housing Development. The application, whether a pre-application or a formal application, shall include:
  - b. A general description of the proposed project, general plan description, applicable zoning, maximum possible density permitted under the current zoning and general plan description and such other information as is necessary.
  - c. <u>A calculation of the density bonus allowed pursuant to</u> this division.

- d. A statement detailing the number of density bonus units being proposed over and above the number of units normally permitted by the applicable zoning and general plan description.
- e. City review of and action on the applicant's proposal for a density bonus shall occur concurrently with the processing of any other required entitlements, if any. The fact that another required entitlement might be subject to discretionary approval does not subject the application for a density bonus/transfer under this section to discretionary approval; they will merely be processed at the same time.

#### Sec. 30-971 - No Net Loss Program Density Bonus Agreement.

A. The terms of the draft density bonus/transfer agreement (Agreement) shall be reviewed and revised as appropriate by the Director of Planning and the City Attorney for final approval.

- B. At a minimum, the Agreement shall include the following:
  - 1. The total number of units, both permitted and available through the density bonus/transfer, proposed within the Housing Development;
  - 2. A schedule for completion and occupancy of the units; and
- 3. A description of remedies for breach of the Agreement by either party.

#### Sec. 30-972 - Implementation.

- A. The provisions of this Chapter shall be administered by the Planning Department.
- B. Projects requesting density bonus/transfer through this No Net Loss Program are subject to processing through the requirements in this Chapter.
- <u>Section 77.</u> Amendments to the Municipal Code, Chapter 33, Section 30-7 "Maximum Number of Commercial Cannabis Businesses Authorized and Designated Locations; Application Process", is hereby restated and amended as follows:
  - Sec. 33.-7— Maximum Number of Commercial Cannabis Businesses Authorized and Designated Locations; Application Process.

- 1. The maximum number of Commercial Cannabis Permits that may be issued in the City is three (3). One may be issued for the North Area, one may be issued for the Central Area and one may be issued for the South Area based on the boundaries of the Commercial Cannabis Map approved by the City Council concurrently with the adoption of this Chapter. An Applicant will be approved for no more than one (1) Commercial Cannabis Permit within the City.
- The process for issuing Commercial Cannabis Permits to qualified cannabis businesses is meant to result in qualified businesses that will operate in accordance with state and local law, be successful, contribute positively to the community and local economy, and avoid secondary adverse impacts. Toward that objective, the application process includes these five-four phases:
  - (1) PHASE ONE: Application submittal. This includes submitted complete information, completed Livescan and background check information (state and federal database) of all Responsible Persons, processing fees, conceptual renderings and location identification.
  - (2) PHASE TWO: Initial scoring of application by a qualified third party.
  - (3) PHASE THREE: Interview process.
  - (4) PHASE FOUR: Final scoring, and, if permits available, permit issuance.

<u>Section 78.</u> Amendments to the Municipal Code, Chapter 33, Section 30-8 "Initial Commercial Cannabis Permit Application and Scoring", is hereby restated and amended as follows:

# Sec. 33.-8– Initial Commercial Cannabis Permit Application and Scoring

- (a) The City Manager may establish additional submittal requirements for an application for a Commercial Cannabis Permit. The intent of this Chapter is to create a merit-based, competitive evaluation system. Applications submitted by legal representatives, consultants, partners or investors will not be accepted. The following information shall be included in any application for a Commercial Cannabis Permit:
  - (1.) Name of Applicant

- (2). Business Trade Name (if applicable) of the applicant
- (3.) Identification of Owner(s) (full name, primary phone number, social security number or individual taxpayer identification number, date and place of birth, email address, and mailing address for the primary owner submitting the Application)
- (4.) For each person that is an "owner" of the Applicant,
  - (i.) Percentage of interest held in the Applicant entity by each owner;
  - (ii.) Whether the owner has an ownership or financial interest, as defined in section 5003 of the Regulations, in any other Commercial Cannabis Business licensed under the AUMA or MAUCRSA:
  - (iii.) A copy of each Responsible Person's government-issued identification, acceptable forms are a document issued by a federal, state, county, or municipal government that includes the name, date of birth, physical description, and picture of the owner, such as a driver's license;
  - (iv.) A detailed description of the owner's criminal convictions, if applicable. A conviction for this purpose means a plea or guilty verdict of guilty or a conviction following a plea of nolo contendere. Convictions dismissed under Penal Code section 1203.4 or equivalent non-California law must be disclosed. Convictions dismissed under Health & Safety Code section 11361.8 or equivalent non-California law must be disclosed. Juvenile Adjudications and traffic infractions under \$300 that did not involve alcohol. dangerous drugs, or controlled substances do not need to be included. For each conviction, provide: (1) the date of conviction; (2) dates of incarceration, if applicable; (3) dates of probation, if applicable; (4) dates of parole, if applicable; (5) a detailed description of the offense for which the owner was convicted; and (6) a statement of rehabilitation for each conviction written by the

- owner that demonstrates the owner's fitness for consideration;
- (v.) If applicable, a detailed description of a commercial cannabis license, revocation of a commercial cannabis license, or sanctions for unlicensed Commercial Cannabis Activity by a licensing authority or local agency against the Applicant or a business entity in which the Applicant was an owner or officer within the three (3) years immediately preceding the date of the application;
- (vi.) If applicable, a detailed description if the City issued the Applicant a notice or citation for unlicensed Commercial Cannabis Activity, or if the Applicant was a defendant in a civil or criminal proceeding filed by the City or the People of the State of California, for allowing, causing, or permitting unlicensed commercial cannabis activities within the City's jurisdiction;
- (vii.) An attestation of each owner as follows: "Under penalty of perjury, I hereby declare that the information contained within and submitted with the application is complete, true, and accurate. I understand that a misrepresentation of fact or omission may be cause for rejection or denial of this application, or revocation of any Commercial Cannabis Permit or any permit, license or approval issued in reliance thereon."
- (viii.) Authorization letter. "Authorization Letter" is

  Proof of ownership, lease agreement, or a
  "Letter of Intent" to lease premises proposed by

  Applicant for operation of a Commercial
  Cannabis Business, executed with notarial
  acknowledgement, by owner of premises. If a
  "Letter of Intent" is furnished, no more than one
  (1) Applicant may have a Letter of Intent
  agreement with the landlord per address.
- (5) Primary Contact: The contact information for the Applicant's designated primary contact person, including the name, title, phone number, and email address of said individual.

- (6) Qualifications and Experience of Applicants and Owners: The application shall include information concerning any special business or professional qualifications or licenses of the applicants and owners, and the years of relevant and related experience, that would add to the number or quality of services that facility would provide, or otherwise demonstrates the Applicants' and owners' capacity to operate a successful commercial cannabis facility in compliance with applicable laws and regulations.
- (7) Disclosure of Lobbying Activity: If Applicant contracted, employed or in any manner paid or will pay any person for influencing or attempting to influence an elected official, appointed official or any employee of the City, shall fully disclose the name of individuals and organization(s) performing lobbying services.
- (8) Description of Operating Procedures: Applications shall include a detailed description of the Applicant's proposed operating procedures for each commercial cannabis activity, including an explanation for how the business will comply with the operating regulations of this Code and state law. The application must include copies of any applicable policies or manuals of the Applicant and address each of the following, if applicable:
  - (i.) Transportation Procedures: A description of the procedure for transporting cannabis and cannabis products, including whether or not the Applicant will be transporting cannabis or cannabis products or contracting for transportation services.
  - (ii.) Inventory Procedures:
    - 1. A description of the Applicant's procedure for receiving shipments of inventory;
    - 2. Where the Applicant's inventory will be stored on the premises and how records of the inventory will be maintained; and

- 3. Procedure for performing inventory reconciliation and for ensuring that inventory records are accurate.
- (iii.) Quality Control Procedures:
  - 1. Procedures for preventing the deterioration of cannabis or cannabis products held by the Applicant;
  - 2. Procedures for ensuring that cannabis and cannabis products are properly packaged and labeled; and
  - 3. Procedure for ensuring that an independent licensed testing laboratory samples and analyzes cannabis and cannabis products held by the Applicant.
- (iv.) Security Procedures: All Applicants shall propose sufficient security measures to deter and prevent the unauthorized access or entrance into areas containing cannabis or cannabis products, and to deter and prevent the theft of cannabis or cannabis products at the Commercial Cannabis Business (together a "Security Plan"). The proposed Security Plan will remain confidential and shall include, but shall not be limited to, all of the following:
  - 1. Preventing individuals from remaining on the premises of the Commercial Cannabis Business if they are not engaging in an activity directly related to the permitted operations of the Commercial Cannabis Business.
  - 2. Establishing limited access areas accessible only to authorized Commercial Cannabis Business personnel.
  - 3. How and where all cannabis and cannabis products will be stored in a secured and locked room, safe, or vault. How all cannabis and cannabis products,

- will be kept in a manner as to prevent diversion, theft, and loss.
- 4. Procedures for installing 24-hour security surveillance cameras (CCTV) of at least HD-quality video with audio to monitor all entrances and exits to and from the premises, all interior spaces within the Commercial Cannabis Business which are open and accessible to the public, all interior spaces where cannabis, cash or currency, is being stored for any period of time on a regular basis and all interior spaces where diversion of cannabis could reasonably occur. Procedures for how the Applicant will ensure that the security surveillance camera's footage is remotely accessible to law enforcement, and that it is compatible with the City's software and hardware. In addition. procedures on how remote and real-time, live access to the video footage from the cameras will be provided to law enforcement. Procedures for ensuring video recordings are maintained for a minimum of sixty (60) calendar days, and procedures to make them available to law enforcement upon request. Procedures to ensure video shall be of sufficient quality for effective prosecution of any crime found to have occurred on the site of the Commercial Cannabis Business.
- 5. A description of where sensors will be installed to detect entry and exit from all secure areas.
- 6. A description of procedures of installing panic buttons in the premises.
- 7. Description of having a professionally installed, maintained, and monitored alarm system, with the required City alarm permit as required by this Fontana City Code Section 14-391, et seq.

- 8. A description of the physical security features and improvements that will be installed on the exterior and within the interior of the building, in full compliance with all applicable Building and Safety and Fire Code requirements and any applicable zoning requirements. Use of wrought iron on any exterior door, window or opening is prohibited.
- 9. Procedures on establishing a plan to have security personnel on-site 24 hours a day, or alternative security authorized by the City. Description or documentation showing that proposed security personnel are licensed by the State of California Bureau of Security and Investigative Services personnel. Procedure to submit to the City and the City's law enforcement agency the names and information of security personnel, with copies of state-issued licenses and permits. government-issued identification form, and photographs of uniforms and badges. Acknowledgement from Applicant indicating that it shall be responsible for providing this confirming information to law enforcement, with updating information within seven (7) calendar days of a change in security personnel, agents, or representatives.
- 10. Procedures on how each Applicant shall have the capability to remain secure during a power outage and ensure that all access doors are not solely controlled by an electronic access panel to ensure that locks are not released during a power outage.
- 11. Identification of a designated security representative/liaison to the City, who shall be reasonably available to meet with City staff, as well as law

- enforcement regarding any security related measures or operational issues.
- 12. A storage and transportation plan, describing in detail the procedures for safely and securely receiving, storing and transporting all cannabis, cannabis products, including the use of child-safe cannabis containers, and any currency.
- 13. An affirmative commitment that the Applicant will cooperate with the City whenever the City Manager, or his or her designee, makes a request, upon reasonable notice, to inspect or audit the effectiveness of any Security Plan or of any other requirement of this subsection.
- 14. A description and plan of how the Applicant will notify law enforcement within 24 hours after discovering any of the following:
  - a. Significant discrepancies identified during inventory. The level of significance shall be determined by the regulations promulgated by law enforcement.
  - Diversion, theft, loss, or any criminal activity involving the Commercial Cannabis Business or any agent or employee of the Commercial Cannabis Business.
  - c. The loss or unauthorized alteration of records related to cannabis, registering qualifying patients, primary caregivers, or employees or agents of the Commercial Cannabis Business.
  - d. Any other breach of security.
- (9) All applicants shall submit a workforce plan that may include, but is neither limited to, nor required to include, a (1) commitment for local hires; (2) commitment to

- offer apprenticeships and/or compensation for continuing education in the field; (3) pay a living wage to its employees, and (4) draft collective bargaining agreement with labor organization that currently represents cannabis workers in the United States.
- (10) Seller's Permit: The Applicant shall provide a valid seller's permit number issued by the California Department of Tax and Fee Administration, if applicable. If the Applicant has not yet received a seller's permit, the applicant shall attest that the Applicant is or will before commencing operations, apply for a seller's permit.
- (11)Indemnification Agreement: To the fullest extent permitted by local, state and federal law, the City shall not assume any liability whatsoever with respect to having issued a Commercial Cannabis Permit or otherwise approving the operation of any Commercial Cannabis Business. As a condition to the approval of any Commercial Cannabis Permit, the Applicant is to execute a separate Indemnification Agreement prepared by the City that fully indemnifies the City for all liabilities associated with the Commercial Cannabis Permit. the Commercial Cannabis Permittee's Commercial Cannabis Activities, and any action taken by the Cannabis Permittee. The Indemnification Agreement shall include the defense of the City and reimbursement of all fees, costs and expenses incurred by the City related to any action arising from the Agreement.
- (12) Payment of Application Fee: Each Applicant shall pay the applicable fee(s) pursuant to this Chapter.
- (13) Each Applicant shall provide the City a Security deposit or bond for code compliance costs. The Security deposit or bond shall be in an amount established by the City Council and shall be provided with the application.
- (14) Site identification and conceptual renderings of the interior and exterior of the proposed premises, which shall not be less than 4,000 square feet. Site identification shall include, but not be limited to:

- (i.) A complete and detailed site plan of the premises, interior and exterior elevations of the premises, and a map showing the premises' location within the City. The site plan and must comply with the following:
  - 1. Shows the boundaries of the property the proposed and premises to be utilized, showing boundaries. dimensions. entrances and exits. interior partitions. walls, rooms, bathrooms, windows, doorways, and common or common shared entryways, and a brief statement of the principal activity to be conducted therein:
  - 2. Map identifying any instruction in kindergarten or any grades 1 through 12, day care, park, Youth and Recreation Center facilities, Citv boundaries and Commercial Cannabis Business located within 600 feet of the property lines of the proposed location. If the proposed location is not within 600 feet of any such uses, identify on the map the closest such use, and the distance in feet between that use and the property line of the proposed location:
  - Identifies all commercial cannabis activities that will take place in each area of the premises, and identification of limited access areas:
  - 4. The location of all proposed security cameras with a number assigned to each for identification purposes:

- 5. The diagram shall be clear, legible, and to scale, and shall not include any highlighting; and
- 6. If the proposed premises include only a portion of a property, the diagram must be labeled indicating which part of the property is the proposed premises and what the remainder will be used for.
- (ii) The Commercial Cannabis Permit Application Evaluator may conduct a site inspection as part of the review.
- Background Check. Pursuant to California Penal Code (b) 11105(b)(11) and 13300(b)(11), which authorizes City authorities to access state and local summary criminal history information for employment, licensing, or certification purposes; and authorizes access to federal level criminal history information by transmitting fingerprint images and related information to the Department of Justice to be transmitted to the Federal Bureau of Investigation, every Applicant and Responsible Person of the Commercial Cannabis Business must submit fingerprints and other information deemed necessary by the Fontana Police Department, or the City's law enforcement agency, for a background check. No person shall be issued a permit to operate a Commercial Cannabis Business unless they have first cleared the background check, as determined by the City, Fontana Police Department, or the City's law enforcement agency as required by this section.
- (c) The City Manager may adopt any procedure(s) to supplement the initial application process. The City Manager is authorized to prepare the necessary applications, forms, adopt any necessary rules to the application, regulations and processes, and solicit applications.
- (d) Any Applicant whose 'ownership' includes a person with a past plea or verdict of guilty or a conviction following a plea of nolo contendere for operating a non-licensed cannabis business shall be disqualified from receiving a Commercial Cannabis Permit.

Ruben Duran

Section 79. Based on the foregoing, the City Council determines that this Ordinance qualifies for a categorical exemption pursuant to the California Environmental Quality Act (CEQA) Guidelines Sections 15060(c), 15061(B)(3) (the common-sense exemption), and 15378 and Sections No. 3.01, 3.22, and 10.59 of the 2019 Local Guidelines for Implementing CEQA, that this Ordinance is nonetheless exempt from the requirements of CEQA in that the activity is covered by the general rule that CEQA applies only to projects which have the potential for causing a significant effect on the environment. Where it can be with certainty that there is no possibility that the activity in question may have a significant effect on the environment, the activity is not subject to CEQA.; therefore, a Notice of Exemption has been prepared.

<u>Section 80.</u> Based on the foregoing, the City Council of the City of Fontana hereby approves Municipal Code Amendment No. 22-007.

<u>Section 81.</u> This Ordinance shall take effect thirty (30) days after the date of the adoption and prior to the expiration of fifteen (15) days from the passage thereof, shall be published by the City Clerk at least once in the Herald News, a local newspaper of the general circulation, published and circulation in the City of Fontana, and henceforth and thereafter the same shall be in full force and effect.

**APPROVED AND ADOPTED** this 25<sup>th</sup> day of October, 2022.

#### **READ AND APPROVED AS TO LEGAL FORM:**

City Attorney
I, Germaine McClellan Key, City Clerk of the City of Fontana, and Ex-Officio Clerk of the City Council, do hereby certify that the foregoing Ordinance is the actual Ordinance adopted by the City Council and was introduced at a regular meeting on the 11 <sup>th</sup> day of October, 2022, and was finally passed and adopted not less than five days thereafter on the 25 <sup>th</sup> day of October 2022, by the following vote to wit:
AYES: Mayor Warren, Mayor Pro Tem Garcia, Council Members Cothran and Roberts NOES: Council Member Sandoval ABSENT: None ABSTAIN: None
Germaine Mellellan key
City Clerk of the City of Fontana
Acquanetta Warren
Mayor of the City of Fontana

ATTEST:

Germaine Mellellan key

City Clerk

#### **Certificate Of Completion**

Envelope Id: FDA9B4B694274D8B8B10EFA9D0B56985

Subject: Please DocuSign: Ordinance 1906

Source Envelope:

Document Pages: 65 Signatures: 4

Certificate Pages: 5 Initials: 0

AutoNav: Enabled

Envelopeld Stamping: Enabled

Time Zone: (UTC-08:00) Pacific Time (US & Canada)

Envelope Originator:

Status: Completed

8353 Sierra Avenue

City Clerk

Fontana, CA 92335 clerks@fontana.org

IP Address: 192.146.186.96

#### **Record Tracking**

Status: Original Holder: City Clerk

> 11/1/2022 | 12:17 PM clerks@fontana.org

Location: DocuSign

#### Signer Events

Signature Ruben Duran

ruben.duran@bbklaw.com

Security Level: Email. Account Authentication

(None)

Ruben Duran

Signature Adoption: Pre-selected Style Using IP Address: 74.116.243.2

Sent: 11/1/2022 | 12:17 PM

**Timestamp** 

Resent: 11/7/2022 | 05:19 PM Viewed: 11/9/2022 | 02:20 PM Signed: 11/9/2022 | 02:21 PM

**Electronic Record and Signature Disclosure:** 

Accepted: 11/9/2022 | 02:20 PM ID: 802e37bd-db12-41c4-924e-59547a4a4fda

Acquanetta Warren

awarren@fontana.org Security Level: Email, Account Authentication

(None)

acquaretta Warren

Signature Adoption: Pre-selected Style

Signed using mobile

Sent: 11/9/2022 | 02:21 PM Viewed: 11/9/2022 | 04:37 PM Signed: 11/9/2022 | 04:39 PM

Using IP Address: 174.195.202.25

**Electronic Record and Signature Disclosure:** 

Accepted: 11/9/2022 | 04:37 PM

ID: 2a58567a-77af-400d-966e-4238f34c52df

Germaine McClellan Key

gkey@fontana.org Security Level: Email, Account Authentication

(None)

Germaine McClellan key

Sent: 11/9/2022 | 04:40 PM Viewed: 11/9/2022 | 06:15 PM Signed: 11/9/2022 | 06:16 PM

Signature Adoption: Pre-selected Style Using IP Address: 192.146.186.96

**Electronic Record and Signature Disclosure:** 

Accepted: 11/9/2022 | 06:15 PM

ID: c2f8b92e-babe-4d9a-b987-841b2c7cb53a

In Person Signer Events Signature **Timestamp** 

**Editor Delivery Events Status Timestamp** 

**Agent Delivery Events Status Timestamp** 

**Intermediary Delivery Events Status Timestamp** 

**Certified Delivery Events** Status **Timestamp**  **Carbon Copy Events** 

Kathy Kasinger kkasinger@fontana.org Records Coordinator

Witness Events

**Notary Events** 

Security Level: Email, Account Authentication

(None)

Electronic Record and Signature Disclosure: Accepted: 11/15/2022 | 08:51 AM

ID: 25d70683-4733-4da2-811e-f800df530e5a

**Status** 

COPIED

**Timestamp** 

Sent: 11/9/2022 | 06:16 PM Viewed: 11/16/2022 | 09:14 AM

**Signature Timestamp** 

**Signature Timestamp** 

**Envelope Summary Events** Status **Timestamps** 

**Envelope Sent** Hashed/Encrypted 11/1/2022 | 12:17 PM Certified Delivered Security Checked 11/9/2022 | 06:15 PM 11/9/2022 | 06:16 PM Signing Complete Security Checked 11/9/2022 | 06:16 PM Completed Security Checked

**Payment Events** Status **Timestamps** 

**Electronic Record and Signature Disclosure** 

#### ELECTRONIC RECORD AND SIGNATURE DISCLOSURE

From time to time, City of Fontana (we, us or Company) may be required by law to provide to you certain written notices or disclosures. Described below are the terms and conditions for providing to you such notices and disclosures electronically through your DocuSign, Inc. (DocuSign) Express user account. Please read the information below carefully and thoroughly, and if you can access this information electronically to your satisfaction and agree to these terms and conditions, please confirm your agreement by clicking the 'I agree' button at the bottom of this document.

## **Getting paper copies**

At any time, you may request from us a paper copy of any record provided or made available electronically to you by us. For such copies, as long as you are an authorized user of the DocuSign system you will have the ability to download and print any documents we send to you through your DocuSign user account for a limited period of time (usually 30 days) after such documents are first sent to you. After such time, if you wish for us to send you paper copies of any such documents from our office to you, you will be charged a \$0.00 per-page fee. You may request delivery of such paper copies from us by following the procedure described below.

#### Withdrawing your consent

If you decide to receive notices and disclosures from us electronically, you may at any time change your mind and tell us that thereafter you want to receive required notices and disclosures only in paper format. How you must inform us of your decision to receive future notices and disclosure in paper format and withdraw your consent to receive notices and disclosures electronically is described below.

## Consequences of changing your mind

If you elect to receive required notices and disclosures only in paper format, it will slow the speed at which we can complete certain steps in transactions with you and delivering services to you because we will need first to send the required notices or disclosures to you in paper format, and then wait until we receive back from you your acknowledgment of your receipt of such paper notices or disclosures. To indicate to us that you are changing your mind, you must withdraw your consent using the DocuSign 'Withdraw Consent' form on the signing page of your DocuSign account. This will indicate to us that you have withdrawn your consent to receive required notices and disclosures electronically from us and you will no longer be able to use your DocuSign Express user account to receive required notices and consents electronically from us or to sign electronically documents from us.

#### All notices and disclosures will be sent to you electronically

Unless you tell us otherwise in accordance with the procedures described herein, we will provide electronically to you through your DocuSign user account all required notices, disclosures, authorizations, acknowledgements, and other documents that are required to be provided or made available to you during the course of our relationship with you. To reduce the chance of you inadvertently not receiving any notice or disclosure, we prefer to provide all of the required notices and disclosures to you by the same method and to the same address that you have given us. Thus, you can receive all the disclosures and notices electronically or in paper format through the paper mail delivery system. If you do not agree with this process, please let us know as described below. Please also see the paragraph immediately above that describes the consequences of your electing not to receive delivery of the notices and disclosures electronically from us.

#### **How to contact City of Fontana:**

You may contact us to let us know of your changes as to how we may contact you electronically, to request paper copies of certain information from us, and to withdraw your prior consent to receive notices and disclosures electronically as follows:

To contact us by email send messages to: ctejeda@fontana.org

#### To advise City of Fontana of your new e-mail address

To let us know of a change in your e-mail address where we should send notices and disclosures electronically to you, you must send an email message to us at ctejeda@fontana.org and in the body of such request you must state: your previous e-mail address, your new e-mail address. We do not require any other information from you to change your email address..

In addition, you must notify DocuSign, Inc to arrange for your new email address to be reflected in your DocuSign account by following the process for changing e-mail in DocuSign.

## To request paper copies from City of Fontana

To request delivery from us of paper copies of the notices and disclosures previously provided by us to you electronically, you must send us an e-mail to ctejeda@fontana.org and in the body of such request you must state your e-mail address, full name, US Postal address, and telephone number. We will bill you for any fees at that time, if any.

## To withdraw your consent with City of Fontana

To inform us that you no longer want to receive future notices and disclosures in electronic format you may:

i. decline to sign a document from within your DocuSign account, and on the subsequent page, select the check-box indicating you wish to withdraw your consent, or you may; ii. send us an e-mail to ctejeda@fontana.org and in the body of such request you must state your e-mail, full name, IS Postal Address, telephone number, and account number. We do not need any other information from you to withdraw consent.. The consequences of your withdrawing consent for online documents will be that transactions may take a longer time to process..

#### Required hardware and software

Operating Systems:	Windows2000? or WindowsXP?
Browsers (for SENDERS):	Internet Explorer 6.0? or above
Browsers (for SIGNERS):	Internet Explorer 6.0?, Mozilla FireFox 1.0,
	NetScape 7.2 (or above)
Email:	Access to a valid email account
Screen Resolution:	800 x 600 minimum
Enabled Security Settings:	
	•Allow per session cookies
	•Users accessing the internet behind a Proxy Server must enable HTTP 1.1 settings via proxy connection

<sup>\*\*</sup> These minimum requirements are subject to change. If these requirements change, we will provide you with an email message at the email address we have on file for you at that time providing you with the revised hardware and software requirements, at which time you will have the right to withdraw your consent.

#### Acknowledging your access and consent to receive materials electronically

To confirm to us that you can access this information electronically, which will be similar to other electronic notices and disclosures that we will provide to you, please verify that you were able to read this electronic disclosure and that you also were able to print on paper or electronically save this page for your future reference and access or that you were able to e-mail this disclosure and consent to an address where you will be able to print on paper or save it for your future reference and access. Further, if you consent to receiving notices and disclosures exclusively in electronic format on the terms and conditions described above, please let us know by clicking the 'I agree' button below.

By checking the 'I Agree' box, I confirm that:

- I can access and read this Electronic CONSENT TO ELECTRONIC RECEIPT OF ELECTRONIC RECORD AND SIGNATURE DISCLOSURES document; and
- I can print on paper the disclosure or save or send the disclosure to a place where I can print it, for future reference and access; and
- Until or unless I notify City of Fontana as described above, I consent to receive from exclusively through electronic means all notices, disclosures, authorizations, acknowledgements, and other documents that are required to be provided or made available to me by City of Fontana during the course of my relationship with you.

TO: HERALD NEWS

EMAIL: LEGALS@FONTANAHERALDNEWS.COM

FROM: FONTANA CITY CLERK'S DEPARTMENT

DATE: October 12, 2022

#### PUBLICATION OF SUMMARY OF PROPOSED ORDINANCE NO 1906.

PUBLISH ONE TIME ONLY ON OR BEFORE <u>OCTOBER 21, 2022.</u> ONE AFFIDAVIT PUBLICATION REQUESTED.

#### SUMMARY OF PROPOSED ORDINANCE NO 1906.

NOTICE IS HEREBY GIVEN that the City Council of the City of Fontana, at a Regular Meeting held on **October 11, 2022**, at City Hall, 8353 Sierra Avenue, Fontana, California, considered adoption of the following ordinance:

Read by title only and waive further reading of and introduce **Ordinance No. 1906**, an ordinance of the City of Fontana, California, approving Master Case No. 22-110 and Municipal Code Amendment (MCA) No. 22-007, amending sections of Chapters 2, 25, 26, and 30 to eliminate the development advisory board (dab); amending Chapter 9 to revise the definition of "sensitive receptors"; amending Chapter 30 to exempt the city from certain zoning regulations for city owned, controlled, or leased properties or facilities; amending Chapter 30 to allow development projects over two acres to develop common space; adding Article XV to chapter 30, creating a no net less density bonus/replacement program; and amending Section 30-489 and Table Nos. 30-489 and 30-453 to rename commercial cannabis to cannabis retail stores and reference special regulations for same, and making minor clarifying modifications to Chapter 33 related to phasing and authorization letters for permit applications and that the reading of the title constitutes the first reading thereof.

A certified copy of the full text of the ordinance is available in the office of the City Clerk of the City of Fontana, 8353 Sierra Avenue, Fontana, California 92335.

CITY COUNCIL OF THE CITY OF FONTANA Acquanetta Warren, Mayor

Ashton R. Arocho Deputy City Clerk TO: HERALD NEWS

EMAIL: LEGALS@FONTANAHERALDNEWS.COM

FROM: FONTANA CITY CLERK'S DEPARTMENT

DATE: October 26, 2022

#### PUBLICATION OF SUMMARY OF ADOPTED ORDINANCE NO 1906.

PUBLISH ONE TIME ONLY ON OR BEFORE **NOVEMBER 4, 2022.** ONE AFFIDAVIT PUBLICATION REQUESTED.

#### SUMMARY OF ADOPTED ORDINANCE NO 1906.

NOTICE IS HEREBY GIVEN that the City Council of the City of Fontana, at a Regular Meeting held on **October 25, 2022**, at City Hall, 8353 Sierra Avenue, Fontana, California, adopted the following ordinance:

Second reading/adopt **Ordinance No. 1906**, an ordinance of the City of Fontana, California, approving Master Case No. 22-110 and Municipal Code Amendment (MCA) No. 22-007, amending sections of Chapters 2, 25, 26, and 30 to eliminate the development advisory board (dab); amending Chapter 9 to revise the definition of "sensitive receptors"; amending Chapter 30 to exempt the city from certain zoning regulations for city owned, controlled, or leased properties or facilities; amending Chapter 30 to allow development projects over two acres to develop common space; adding Article XV to chapter 30, creating a no net less density bonus/replacement program; and amending Section 30-489 and Table Nos. 30-489 and 30-453 to rename commercial cannabis to cannabis retail stores and reference special regulations for same, and making minor clarifying modifications to Chapter 33 related to phasing and authorization letters for permit applications.

A certified copy of the full text of the ordinance is available in the office of the City Clerk of the City of Fontana, 8353 Sierra Avenue, Fontana, California 92335.

CITY COUNCIL OF THE CITY OF FONTANA Acquanetta Warren, Mayor

Ashton R. Arocho Deputy City Clerk